


IMAGE EVALUATION TEST TARGET (MT-3)



Photographic Sciences Corporation

23 WEST MAIN STREET WEBSTER, N.Y. 14580 (716) 872-4503 SIM STATE OF THE S

CIHM/ICMH Microfiche Series.

CIHM/ICMH Collection de microfiches.



Canadian Institute for Historical Microreproductions / Institut canadian de microreproductions historiques



(C) 1986

Technical and Bibliographic Notes/Notes techniques et bibliographiques

origi copy which repre	Institute has atter nal copy available which may be bi th may alter any c oduction, or which usual method of fi	for filming. Fea bliographically u of the images in h may significan	itures of this unique, the itly change	qu'il de c poin une mod	lui a été (et exempi t de vue t image rep ification (crofilmé le possible d laire qui se pibliograph produite, d dans la mé ci-dessou	e se proc ont peut-é nique, qui ou qui peu ithode no	urer. Les ètre uniqu peuvent ivent exig	détails les du modifier ler une
	Coloured covers. Couverture de co				Coloured Pages de	pages/ couleur			
	Covers damaged Couverture endo				Pages da Pages er	imaged/ idommage	ies		
	Covers restored Couverture resta					stored and staurées d			
	Cover title missic Le titre de couve			V		scoloureri colorées,			ies
	Coloured maps/ Cartes géograph	iques en couleur	•		Pages de Pages de				
	Coloured ink (i.e Encre de couleur			V	Showthr Transpar				
	Coloured plates a Planches et/ou il			V		of print va négale de		ion	
	Bound with othe Relié avec d'autr					suppleme nd du mate			•
	Tight binding ma along interior ma La re liure serrée distorsion le long	ergin/ peut causer de l	l'ombre ou de la		Seule éd	tion availa ition dispo	onible		
	Blank leaves add appear within th have been omitt Il se peut que ce lors d'une restau	ded during restone text. Whenever text whenever text is the text of the text o	ration may or possible, these		slips, tiss ensure th Les page obscurci- etc., ont	holly or pa sues, stc., ne best po s totalemo es par un été filmée a meilleure	have been ssible import ou part ou par	in refilme age/ rtiellemen errata, un eau de faç	d to it e pelure,
	Additional common Commentaires s								
			tio checked below uction indiquá ci-d						
10X	14	•x	18X	22X	 	26X		30X	
	12X	16X	20X		24X		28X		32X

The copy filmed here has been reproduced thanks to the generosity of:

Seminery of Quebec Library

ails

du

difier une

nage

rata

elure,

The images appearing here are the best quality possible considering the condition and legibility of the original copy and in keeping with the filming contract specifications.

Original copies in printed paper covers are filmed beginning with the front cover and ending on the last page with a printed or illustrated impression, or the back cover when appropriate. All other original copies are filmed beginning on the first page with a printed or illustrated impression, and ending on the last page with a printed or illustrated impression.

The last recorded frame on each microfiche shall contain the symbol → (meaning "CONTINUED"), or the symbol ▼ (meaning "END"), whichever applies.

Maps, plates, charts, etc., may be filmed at different reduction ratios. Those too large to be entirely included in one exposure are filmed beginning in the upper left hand corner, left to right and top to bottom, as many frames as required. The following diagrams illustrate the method:

L'exemplaire filmé fut reproduit grâce à la générosité de:

Séminaire de Québec Bibliothèque

Les images suivantes ont été reproduites avec le plus grand soin, compte tenu de la condition et de la netteté de l'exemplaire filmé, et en conformité avec les conditions du contrat de filmage.

Les exemplaires originaux dont la couverture en papier est imprimée sont filmés en commençant par le premier plat et en terminant soit par la dernière page qui comporte une empreinte d'impression ou d'iliustration, soit par le second plat, selon le cas. Tous les autres exemplaires originaux sont filmés en commençant par la première page qui comporte une empreinte d'impression ou d'iliustration et en terminant par la dernière page qui comporte une telle empreinte.


Un des symboles suivants apparaîtra sur la dernière image de chaque microfiche, seion le cas: le symbole → signifie "A SUIVRE", le symbole ▼ signifie "FIN".

Les cartes, planches, tableaux, etc., peuvent âtre filmés à des taux de réduction différents. Lorsque le document est trop grand pour être reproduit en un seul cliché, il est filmé à partir de l'angle supérieur gauche, de gauche à droite, et de haut en bas, en prenant le nombre d'images nécessaire. Les diagrammes suivants illustrent la méthode.

1	2	3		

	1
ſ	2
	3

1	2	3
4	5	6



AMERICAN BIOGRAPHY:

AN HISTORICAL ACCOUNTED TO THE OUR

OF THOSE PERSONS

WHO HAVE BEEN DISTINGUISHED IN

M \mathbf{E} R

ADVENTURERS, | DIVINES, STATESMEN, WARRIORS, PHILOSOPHERS, AUTHORS,

AND OTHER REMARKABLE CHARACTERS.

Comprehending a Recital of

The EVENTS connected with their LIVES and ACTIONS.

VOL.

BY JEREMY BELKNAP, D. D.

" Hic manus ob patriam pugnando vulnera paffi : Quique facerdotes casti, cum vita manebat : Quique pii vates, et Phæbo digna locuti : Inventas aut qui vitam excoluere per artes : Quique sui memores alios fecere merendo:"

VIRGIL, Æ

Published according to Act of Congress.

PRINTED at BOSTON, BY ISAIAH THOMAS AND EBENEZER T. ANDREWS. FAUST'S STATUE, No 45, NEWBURY STREET.

> Bibliotheque, Le Séminaire de Québec, 3, rue de l'Université, Québec 4, QUE.

) H

of the star A

TOO TO THE REAL PROPERTY OF THE PARTY OF THE

: i n= 1 (a+ a) ...?

Type to the transfer of the tr


2

ADVERTISEMENT.

NO apology is necessary for the appearance of this work, if its utility be admitted.

My first intention was to place the names in alphabetical order; but, on farther consideration, it was found to be impracticable, unless the whole work were before me at one view. A chronological arrangement appeared, on the whole, equally proper, and more in my power. Should any deviation from the exact order take place, it must be ascribed to a desciency of materials; which however, it is hoped, will be supplied, at some future time.

Boston, January, 1794.



PRELIMINARY DISSERTATION.

On the Circumnavigation of AFRICA by the An-CIENTS; and its probable Consequence, the Population of some Part of AMERICA.

THE first navigators, of whom we have any account, were the Phenicians, who were scattered along the coasts of the Mediterranean and of the Red Sea. As early as the days of Moses, they had extended their navigation beyond the pillars of Hercules, on the western coast of Africa, toward the south; and as far northward as the island of Britain, whence they imported tin and lead,* which according to the universal testimony of the ancients, were not then found in any other country.

From the accounts given in ancient history of the expeditions of Sesostris, King of Egypt, some have been led to conclude, that he made a discovery of all the coasts of Africa.† However this might there is no doubt that he opened, or revived a commercial intercourse with India and Ethiopia, by way of the Red Sea. It hath also been thought, that the voyages of the Phenicians and Hebrews to Ophir, in the time of Solomon, were nothing more nor less than circumnavigations of Africa.†

But

^{*} See Numbers, chap. xxxi, ver. 22.

⁺ Forster's History of Voyages and Discoveries, page 7. 1 Ibid.

But, leaving these, for the present, in the region of conjecture; the earliest regular account which we have, of any voyage round the continent of Africa, is that performed by order of Necho, King of Egypt, and recorded by Herodotus; the most ancient historian, except the facred writers, whose works have come down to our time. His character as a historian is, "candid in his acknowledgment of what is uncertain, and absolute when he speaks of what he knows.' The date of Necho's reign is fixed by Rollin 616 years before Christ. The date of Herodotus' history is placed by Dufresnoy in the third year of the 83d Olympiad, answering to 446 years before Christ. So that he must have penned his narration of this voyage, in less than two centuries after it was performed. I shall give his account at large, in a literal translation, from the Geneva edition of his work, in Greek and Latin, by Stephanus.* In describing the several great divisions of the earth, he speaks thus:

"I wonder at those who have divided and distinguished Lybia,† Asia and Europe, between which there is not a little difference. If indeed Europe agrees with the others in length, yet in breadth it does not seem, to me, worthy to be compared. For, Lybia shews itself to be furrounded by the sea, except where it joins to Asia. Necos, King of the Egyptians, being the first of those, whom we know,

* Lib. iv, chap. 42.

to

⁺ Lybia is the name by which the whole continent of Africa was called by the Greeks.

to demonstrate it. After he had desisted from digging a ditch from the Nile to the Arabian gulf (in which work above twenty thousand Egyptians perished; he betook himself to raising armies and building ships, partly in the north sea* and partly in the Arabian gulf, at the Red Sea, of which they yet show some remains.†) He sent certain Phenicians in ships, commanding them, that having passed the pillars of Hercules, they should penetrate the north sea, and so return to Egypt. The Phenicians therefore loofing from the Red Sea, went away into the fouthern sea, and, directing their ships to land, made a feed time, at the end of autumn, that they might expect a harvest, and might affiduously coast Lybia. Then, having gathered the harvest, they failed. Thus, two years being confumed; in the third year, coming round the pillars of Hercules, they returned to Egypt; reporting things which with me have no credit, but may perhaps with others, that in failing round Lybia they had the Sun on the right hand. In this manner it was first known.

"In the fecond place, the Carthaginians, have faid, that a certain Sataspes, son of Teaspis

c

r

nt

23

13

te

he

46

ed

tu-

ınt

va

ha-

of

in-

ich

ppe

h it

or,

ex-

the

ow,

frica

Ю

^{*} By the north sea is meant the Mediterranean, which lies north of Egypt.

[†] Lib. ii, chap. 48.

^{‡ &}quot;Into whatever part of Lybia seamen came, they waited for harvest, and when they had reaped, they loosed from the shore."

(Note of Stephanus.

[§] i. e. They being in the fouthern hemisphere and sailing north ward, saw the Sun rise on the right hand.

of Teaspis, a man of the Achamenides did not sail round Lybia, when he was fent; but being deterred by the length of the navigation and the folitude of the country, returned home, having not fulfilled the labour which his mother enjoined him. For he had violated a virgin, daughter of Zopyrus, the fon of Megabysus; and for that cause, being by Xerxes condemned to be crucified, his mother, who was fifter to Darius, liberated him; because, the faid, she would impose on him a punishment greater than the King's command. Wherefore it became necessary for him to sail round all Lybia, till he should come to the Arabian gulf. Xerxes consenting to this, Sataspes went into Egypt, and, having there taken a ship and companions, sailed to the pillars of Hercules. Having passed them, and having doubled the promontory of Lybia called Syloes,* he kept a fouthern courfe. Having traversed much of the sea in many months, and finding much more time necessary, he turned about and came back to Egypt. Returning to Xerxes, he reported, that in visiting the remotest coasts, he had feen small men, clothed in Phenician garments; who, at the approach of his ship, sled to the mountains and left their villages; which he entered, and took nothing from them but cattle. He gave this reason for not having sailed round Lybia, that his ship could sail no farther; but was stopped. Xerxes did not believe him, and because he had not performed

^{*} Now called Cape Bojador in the 26th degree of north lati-

performed his engagement, ordered him to undergo his destined punishment."

ait

rde

ed

or

he

by

er,

ſe,

nt it

ia, es

id,

ed m,

II-

ng

ıd-

nd

re-

ad

s;

m-

nd

his

nis

er-

ot

ati-

To the authenticity of this circumnavigation of the African continent, the following objections have been made:

First, it is said that "the vessels which the ancients employed, were so small as not to afford stowage for provisions, sufficient to subsist a crew during a long voyage."

Secondly, "their construction was such that they could feldom venture to depart far from land, and their mode of steering along the coast was so circuitous and slow, that we may pronounce a voyage from the Mediterranean to India, by the Cape of Good Hope, to have been an undertaking beyond their power to accomplish; in such a manner as to render it in any degree subservient to commerce. To this decision, the account preserved by Herodotus of a voyage performed by some Phenician ships employed by the King of Egypt, can hardly be considered as repugnant."*

I have chosen to consider both these objections together, because that each one helps to destroy the

* Robertson's India, p. 175, American edition.

The objections taken from this learned author were not made directly against the voyage mentioned by Herodotus; but rather against the possibility of a passage to India by way of the Atlantic Ocean, and round the African continent. However, as he brings this voyage into view in the same argument, and speaks of it dubiously, it is conceived that his sentiments are not misrepresented in the above quotations.

the other. For if the vessels were so small, as not to contain provisions for a long voyage, this was one reason for the navigators to keep their course near the land; that they might find water, fruits, game and cattle, on the shore, as well as sish, on the shoals and rocks near the coast, for their substitute. And if it was their design to keep near the land, for the sake of discovery, small vessels were best adapted to the purpose; because they could pass over shoals, through small openings, between islands and rocks, which are generally situate near the coasts of great continents. Besides, if the vessels were small, they could carry but small crews, who would not require very large quantities of provision.

But Herodotus has helped us to folve the difficulty respecting provisions, in a manner persectly agreeable to the practice of antiquity, though unknown to modern navigators. They went on shore and sowed corn, and when it was ripe gathered the harvest. This enables us to account for two circumstances attending the voyage of Necho; the length of time employed, and the supply of provision, at

least of bread, consumed in it.

Nor was the fowing and reaping any loss of time; for the monsoons in the Indian ocean would not permit them to proceed any faster. A ship sailing from the Red Sea with the N. E. monsoon, in the summer or autumn, would meet with the S. W. monsoon, in the beginning of December, which must have detained her in some of the harbours, on

not

one

ear.

me.

als

ind

the

ted

als,

ks,

eat

ley

ire

ffi-

tly

n-

re

he

n-

th

at

:;

ot

ie

h

n

the eastern coast of Africa, till the next April. During this time, in that warm climate, corn might be sown and reaped; and any other articles, either of provision or merchandise, might be taken on board. Then the N. E. monsoon would carry her to the southern parts of Africa, into the region of variable winds. This regular course and changing of the monsoons was familiarly known to the navigators of Solomon's ships, and was the cause of their spending three years, in the voyage to and from Ophir. "In going and returning, they changed the monsoon six times, which made thirty six months. They needed no longer time to complete the voyage, and they could not perform it in less."

It is not pleaded, that the voyage of Necho was undertaken for the sake of commerce; or, if the authenticity of it were established, that it would prove the practicability of a voyage from the Mediterranean to India, round the Cape of Good Hope, by the veffels then in use, and the nautical skill then acquired. The voyage of which Herodotus speaks might have been a voyage of discovery; fuch an one as was perfectly agreeable to the genius of the people by whom it was performed, and of the prince, by whose order and at whose expense it was undertaken. "The progress of the Phenicians and Carthaginians, in their knowledge of the globe, was not owing entirely to the defire of extending their trade from one country to another. Commerce was followed by its usual effects, among both those

+ Bruce's travels-B, ii, chap. 4.

those people. It awakened curiofity, enlarged the ideas and defires of men, and incited them to bold enterprises. Voyages were undertaken, the sole object of which was to "discover new countries and to explore unknown feas."* The knowledge acquired in these voyages of discovery might afterwards be fubservient to commerce; and though the Phenicians might not think it convenient, to circumnavigate Africa, more than once, yet that they carried on a commercial intercourse with different parts of that country, and particularly with places fituate on the eastern coast, in the Indian ocean, we have evidence from the facred writings. In the reign of Solomon "the king's ships with the servants of Hiram and the navy of Tharshish every three years brought ivory, + apes and peacocks, besides silver and the gold of Ophir," which is with great reason supposed to be the country now called Sofala on the eastern coast of Africa, in the southern hemisphere; as the learned Bruce, in his late book of travels, has fatisfactorily proved.

The prophet Ezekiel, who was contemporary with Necho, King of Egypt, in the account which he gives of the merchandise of Tyre, enumerates several commodities, which it is well known belong to Africa, "horns of ivory and ebony, and the persons of men." We may form some idea of the strength and materials of the ships of the Tyrians, and of their

^{*} Robertson's America-Vol. I, p. 11, 4th edit.

^{+ 2} Chron. viii. 18, ix. 21.

^{*} Ezekiel, chap. xxvii, ver. 13, 15.

the

old

ole

d to

red

be

ni-

vi-

ied

of

on

viof

of

irs er

on

n

iſ-

of

y

7-

O

h

ity

their skill in navistion, from the following passages in his apostrophe to Eyrus. "They have made all thy ship-boards of fir trees; of Senir; they have taken cedars of Lebanon to make masts for thee; of the oaks of Bainan have they made thine oars. Thy wise men, O Tyrus, were thy pilots. The ancients of Gebal, the wife men thereof were thy calkers. The ships of Tharshish did sing of thee; thou wast replenished and made very glorious in the midst of the feas; thy rowers have brought thee into great waters." Though we have no particular defcription of the fize or model of their ships; yet they certainly had masts, sails and oars; their pilots and calkers were wife men, and they were not afraid to fail in great waters, by which is probably meant the Ocean, in distinction from the Mediterranean.

Of the form and structure of the Grecian vessels we have a more particular knowledge. "They were of inconsiderable burden, and mostly without decks. They had only one mass, and were strangers to the use of anchors." But then it must be remembered, that "the Phenicians, who instructed the Greeks in other useful arts, did not communicate to them that extensive knowledge of navigation, which they themselves possessed in the Phenicians were superior to the Grecian vessels; and we have no evidence from the structure of their vessels or their mode of sailing, to warrant a doubt of the abil-

^{*} Robertson's America-Vol. I, p. 15.

⁺ Ibid. p. 14.

ity of their ships or seamen, to perform a voyage round the continent of Africa in three years.

To an European theorist such a voyage may seem less practicable than to an American. The Europeans have usually employed none but ships of great burdeh, in their trade to India and China; but fince the Americans have visited those countries. floops of fifty or fixty tons have failed round the Cape of Good Hope to China, and round Cape Horn to the northwest coast of America, and across the north Pacific Ocean. If any doubt can yet remain, it may be entirely removed by the recollection of a voyage performed in the year 1789, by Lieutenant Bligh of the British navy; who, being turned adrift by his mutinous crew, traversed the fouth Pacific Ocean, above twelve leagues, in a boat of twenty three feet long, without a deck, in much stormy weather, with scanty provisions; and having passed many dangerous rocks and shoals, among unknown islands, arrived in forty one days at a Dutch settlement in Timor, one of the Moluccas.* The objections then against the reality of Necho's voyage, from the fize, and structure of the Phenician vessels, and the want of provision, are not so formidable on examination, as at the first appearance. T A third

[.] See the printed narrative by Lieut. Bligh.

⁺ Since this differtation was fent to the press I have met with the following account of an adventure which adds to the credibility of the circumnavigation of Africa in small embarkations.

A third objection against the credibility of this early circumnavigation is, that several writers of the greatest eminence among the ancients, and most distinguished for their knowledge of geography, regarded this account rather as an amusing tale, than the history of a real transaction; and, either entertained doubts concerning the possibility of failing round Africa, or absolutely denied it."

that Participally. 1 ". nest lis In 1534 when the Portuguese had established a government in India; Badur King of Kambaya being at war with the great Mogul fought affiftance from the Portuguese and offered them the liberty of building a fort at Diu. As foon as this liberty was granted and the plan of the fort was drawn, James Botello a perfon skilful in the affairs of India, having been in disgrace with John King of Portugal, and being anxious to recever the favour of that Prince resolved to carry the first news of it to him. Haying obtained a copy of the plan he fet out from India in a bark of fixteen feet and a half long, nine broad and four and a half deep; with three Portuguese, two others, and his own slaves. He pretended that he was going to Kambaya, but when he was out at fex, made known his delign to go to Lifbon; at which they were all aftonished. Being overcome by fair words they proceeded on their way, till finding themselves reduced to distress, the slaves agreed to kill Botello; but after killing a fervant they were put to death themselves. With the four who remained, Botello held on his course, doubled the southern cape of Africa and at length arrived at Lisbon; where the bark was immediately burnt; that no man might fee it was possible to perform that voyage in fo small a vessel. The King was greatly pleased with the news, and restored Botello to his favour, without any other reward for so daring an adventure.

See a collection of Voyages and Travels, in quarto, printed at London, 1745, by Thomas Affley. Vol. 1. p. 82.

Eurogreat ; but itries,

feem

d the Cape cross

ction Lieubeing l the

dred withanty rous

ived mor, ainfl and

nt of n, as

with dibil-

20 34

n

^{*} Robertson's India, p. 175.

That the Roman geographers and historians did doubt and disbelieve the story is very evident; and the causes are not far to be sought.

The first was the jealoufy of the Phenicians. "Whatever acquaintance with the remote regions of the earth the Phenicians or Carthaginians acquired, was concealed from the rest of mankind with a mercantile jealoufy. Every thing relative to the course of navigation was a secret of state, as well as a mystery of trade. Extraordinary facts are recorded concerning their folicitude to prevent other nations from penetrating into what they wish ed should remain undivulged."* One of these extraordinary facts is thus related by Strabo. The Romans, being defirous to discover the places, whence the Carthaginians fetched tin and amber. "fent a vessel, with orders to fail in the wake of a Phenician vessel. This being observed by the Carthaginian, he purposely ran his vessel among rocks and fand banks; fo that it was loft, together with that of the inquisitive Roman. The patriotic commander of the former was indemnified for his loss by his country."T

A second reason was the pride of the Romans.

If, as Pope tells us,

"With honest fcorn, the first fam'd Cato view'd with honest connection of

Rome, learning arts from Greece whom she subdu'd;"

the same pride would make their wise men scorn to learn geography or navigation, theoretically, from those who were best able to teach them. It is ac-

knowledged

* Robertson's America, vol. i, p.-13.

+ Forfler's History of Voyages and Discoveries, chap. i.

ns / did

; and

icians.

egions

cquir-

with a

to the

s well

are are

revent

wish-

these

The

places,

mber,

of a

by the

among

gether

triotic

for his

r boôngs pm**ans.**

orn to

from is ac-

knowledged that the Romans "did not imbibe that commercial spirit and ardor for discovery which distinguished their rivals." It must also be observed, that there was but little intercourse between them; and that the Carthaginians were deficient in those sciences for which the Romans were famous. Among the Phenicians and Carthaginians, the study and knowledge of their youth were confined to writing, arithmetic, and mercantile accounts; whilst polite literature, history and philosophy were in little repute; and by a law of Carthage, the study of the Greek language was prohibited; less any communication should be carried on with their enemies."

A third reason was the opinion which the wisest men among the Romans had formed, and to which they obstinately adhered, concerning the five zones, and the impossibility of passing from one hemisphere to the other, because of the torrid zone lying between. This doctrine of the zones is so fully represented by Dr. Robertson, that I need only refer the reader to what he has written on the subject.

But notwithstanding the doubts and the infidelity of the Roman philosophers, and the great defcrence paid to them by this learned and cautious inquirer; there is one circumstance which almost convinced him of the reality of Necho's voyage,

^{*} Robertson's America, vol. i, p. 14.

⁺ Rollin's Ancient History, book ii, part i, fest. 7.

[#] Robertson's America, vol. i, note 3.

as related by Herodotus. It is this, that the Phemicians, in failing round Africa, "had the Sun on their right hand;" which Herodotus, with his usual modesty and candor says, "with me has no credit, though it may with others." On this the Doctor, judiciously remarks, "The science of astronomy was in that early period so imperfect, that it was by experience only, that the Phenicians could come at the knowledge of this fact; they durst not, without this, have ventured to affert what would have appeared to be an improbable fiction." Indeed if they had not known it by experience, there is not the least conceivable reason for their inventing fuch a report; nor even for the entrance of fuch an idea into their imagination. The modest doubt of Herodotus is another argument in favour of the truth and genuineness of it; for as he had no experience to guide him, and the idea was new, it was very proper for him to hesitate in admitting it, though he showed his impartiality by inferting it in his relation.

So much for the voyage performed by the Phenicians under the orders of Necho, which is the first proof produced by Herodotus, of his position, that "Lybia is surrounded by the sea, except where it joins Asia."

His fecond proof is not so conclusive, nor is the design of his introducing it so obvious. It is the relation of a voyage undertaken by Sataspes a Persian, whose punishment was commuted from crucifixion

^{*} Robertson's India, note 54.

fixion to failing round Lybia; which voyage he began, but returned by the fame route, not having completed it. The reason which he gave for returning was, that "his ship was stopped and could fail no farther," which his sovereign did not believe, and therefore put him to death, to which he had before been condemned.

he-

on

fual

dit.

lor,

omy

was

ould

not,

ould

In-

here

vent-

odest

vour

e had

new,

itting

ing it

Phe-

s the

ition,

where

s the

is the

.Percruci-

n

e of

The only evidence which this story can afford is, that the circumnavigation of the African continent was, at that time, thought practicable The mother of Sataspes thought so, or she would not have proposed it; and Xerxes thought so, or he would not have disbelieved the story of the ship being stopped; by which expression was meant that the sea was no farther navigable, by reason of land.

The exact date of this voyage is not alcertained; but as Xerxes reigned twelve years, and died in the year 473 before Christ, it could not have been much more than thirty years, preceding the time when Herodotus published his history.

The voyage of Hanno, the Carthaginian, is thus briefly mentioned by Pliny: "In the flourishing state of Carthage, Hanno having sailed round from Gades [Cadiz] to the border of Arabia, committed to writing an account of his voyage; as did Himileo, who was at the same time sent to discover the extreme parts of Europe." The character of Pliny, as a historian, is, that "he collected from all authors,

Pliny's Natural History, lib. 2, cap. 67.

authors, good and bad, who had written before him; and that his work is a mixture of truth and error, which it is difficult to feparate." Aff instance, in confirmation of this remark, occurs in this very chapter; where he speaks of some merchants, failing from India, and thrown by a tempest, on the coast of Germany. He also mentions a voyage, made by Eudoxus, from the Arabian gulf to Gades; and another of Coelius Antipater,

from Spain to Ethiopia.

Of these voyages, that of Hanno is best authenticated. He failed from Carthage with fixty gallies, each carrying fifty oars, having on board thirty thousand men and women, with provisions and articles of traffic. The delign of this equipment was to plant colonies along the western shore of Africa, which the Carthaginians, from priority of discovery, and from its contiguity to their territory, confidered as their own dominion. Hanno was absent five years, on this colonizing expedition; but there is no certainty of his having proceeded any farther fouthward, than the bay of Benin, in the eighth degree of north latitude. A fragment of his journal, which, at his return, he deposited in the temple of Saturn, at Carthage, is now extant; and though it has been treated as fabulous by feveral authors, ancient and modern, yet, its authenticity has been vindicated by M. Bougainville, in the 26th volume of the Memoirs of the Royal Academy of Inscriptions and Belles Lettres:

fore

and

r in-

in

mer-

tem-

tions

bian

ater,

hen-

gal-

oard

fions

quip-

hore

ority

ter-

Han-

expe-

pro-

y of

h, he

ge, is

d as dern.

M.

elles

Lettres is where a French translation of it is given from the Greek, into which language it was rendered from the original Punic.

Concerning the voyage of Eudoxus, the following account is given by Bruce. He was fent by Ptolomy Euergetes, as an ambassador to India, to remove the bad effects of the King's conduct in the beginning of his reign, who had exterted contributions from merchants of that and other trading countries. Eudoxus returned after the King's death, and was wrecked on the coalt of Ethiopia; where he discovered the prow of a ship, which had fuffered the same fate. It was the figure of a horse; and a failor, who had been employed in European voyages, knew this to have been part of one of those vessels, which traded on the Atlantic ocean; of which trade Gades was the principal port. This circumstance amounted to a proof, that there was a passage round Africa, from the Indian to the Atlantic ocean. The discovery was of no greater importance to any person, than to Eudoxus himself; for, fometime afterward, falling under the displeafure of Ptolemy Lathyrus, and being in danger of his life, he fled; and embarking on the Red Sea, failed round Africa and came to Gades.

This voyage of Eudoxus was treated as a fable by Strabo, the Roman geographer, who wrote about a century and a half after the time when it is faid to have been performed. The true cause of the incredulity

^{*} Travels, book ii, chap. 5. The voyage of Eudoxus was originally written by *Posidonius*, but I have not met with that autho

credulity of him and of other Roman authors in respect to these voyages and discoveries, was the doctrine of the zones; to which they inflexibly adhered, and which entirely precluded all conviction.

These are all the evidences which I have had apportunity to examine respecting the question of the circumnavigation of Africa, and, upon the whole, there appears to be this peculiarity attending the subject, that it was believed by those who lived nearest to the time when the voyage of Necho is said to have been made; and, that in proportion to the distance of time asterward, it was doubted, disbelieved and denied; till its credibility was established beyond all doubt by the Portuguese adventurers in the sisteenth century.

The credibility of the Egyptian or Phenician voyages, round the continent of Africa, being admitted, and the certainty of the Carthaginian voyages and colonies on the western shore of Africa being established; we may extend our inquiry to the probability of what has been advanced by some writers, and doubted or denied by others, the population of some part of America from beyond the Atlantic.

The

^{*} Dr. Forster, in his history of voyages and discoveries (chap. i) refers to three German authors, Gesner, Schlozer and Michaelis, who have written on this subject, and observes, that "the circumnavigate of Africa by the Phenicians and Egyptians is proved almost to admonstration."

The discovery of the Canary islands by the Carthaginians is a fact well attested. Pliny speaks of them as then destitute of inhabitants, but containing (vestigia adisticiorum) the remains of buildings. From this circumstance, it must appear, that they had been inhabited before the Carthaginian discovery. In Plutarch's time, the Fortunate Islands were not only inhabited, but were so celebrated for their fertility; that they were supposed to be the scat of the blessed.

When Madeira and Porto Santo were discovered by the Normans and Portuguese, both were uninhabited. A question then arises, if these islands were sometimes inhabited and at other times deserted, what became of their inhabitants? It must have been some uncommon event which could induce them to abandon so pleasant and fruitful a country without leaving a single family behind. If they perished in the islands, it is still more extraordinary; for it is a most singular circumstance that all the inhabitants of any place should be destroyed and yet the place itself remain. George Glas, who published a history of these islands in 1764, attempts to solve the inquiry thus.*

"Almost two thirds of the Canary islands are covered with calcined rocks, pumice stones, and black ashes, which have been formerly thrown out from volcanos; the remains of which are still to be seen, in every one of these islands. Many of the

natives

ibly conhad

s in

the

the ding liv-

adcian

was

rica y to ome oputhe

aelis, rcum-

^{*} Page 167, 4to.

natives might have been destroyed by these violent eruptions, and the remainder being terrified, might abandon their country, and go in quest of new habitations: but, where they went, is a question not easily solved; though some affert, that they passed over to America." An event exactly similar is said by the same author to have happened about thirty years before he wrote.* "A volcano broke out in the S. W. part of the island of Lancerotta, near the sea, but remote from habitation; which threw out such an immense quantity of ashes and stones, with so dreadful a noise, that many of the natives deserted their houses, and sled to Fuertaventura, another island, for the preservation of their lives."

But, whether we admit the conjecture, that, being thus obliged to quit the islands, they " passed over to America," or not; yet it is extremely probable, that, in some of the ancient circumnavigations of Africa, or in paffing to and from these islands, or even in coasting the continent from the straights of Gibraltar, some vessels might be drawn by currents or driven by tempests, within the verge of the trade wind; "which begins not far to the fouthward of the straights, and blows nine months of the year, on the coast of Morocco." In this case, it would be next to impossible, for those who had met'with any confiderable damage in their masts, fails, or rigging, to run in any other direction, than before the wind to the westward; and this courfe

^{*} Page 200.

course must bring them to the continent, or islands of America.

olent .

night

habi-

easi-

over

faid '

hirty

out

near hrew

mes,

ives

tura, 'es.''

beissed

nely

avihefe

the

awn

erge

the

nths

this

vho

neir

on,

this

In confirmation of this remark, several facts have been adduced by way of proof. One is thus related by Glas; " "A few years ago, a small bark laden with corn and passengers, bound from Lancerotta to Teneriffe, met with some disaster at sea, by which she was rendered incapable of getting to any of the Canary islands; and was obliged to run many days, before the wind, till she came within two days fail of the coast of Caraccas, in South America; where she met an English ship, which supplied the surviving passengers with water, and directed her to the port of La Guiara, on that coast." La Guiara is one of the ports to which the trad from the Canaries is restricted by the King of pain; and the run thither from Teneriffe is generally performed in less than thirty days, with the trade wind.†

Another fact is taken from Gumillat who fays; "In December 1731, whilft I was at the town of St. Joseph in the island of Trinidad, a small vessel of Tenerisse, with six seamen, was driven into that island by stress of weather. She was laden with wine, and bound for one other of the Canary islands; she had provision only for a few days, which, notwithstanding the utmost care, had been expended, and the crew subsisted wholly on wine.

They

^{*} Introduction, page 5.

⁺ ibid. page 329, 333.

[‡] Cited by Edwards, in his history of the W. Indies, vol. i, p. 109.

They were reduced to the last extremity; and were received with astonishment by the inhabitants, who ran in crowds to see them. Their emaciated appearance would have sufficiently confirmed the truth of their story, if the papers, which they produced, had not put the matter beyond all doubt."

A third fact is related by Herrera, the royal Spanish historian. † Columbus in his second voyage to America, having discovered the island of Guadaloupe, "found a piece of timber belonging to a ship, which the seamen call the stern post; which they much admired, not knowing which way it should come thither, unless carried by tempesuous weather, from the Canaries, or from the island Hispaniola," where the Admiral's ship was cast away in his former voyage. Ferdinand Columbus, in the life of his father, t does not directly affert this; but speaks of their finding "an iron pan;" and endeavours to account for it, by faying that the stones there being of the colour of iron, a perfon of an indifferent judgment might mistake the one for the other." Not content with this folution he goes on thus; "though it were of iron, it was not to be admired, because the Indians of the island of Guadaloupe, being Carribbees, and making their excursions to rob, as far as Hispaniola; perhaps they had that pan, of the Christians, or of the other Indians of Hispaniola; and it is possible they might

+ Decad. i, book ii, chap. 7.

[‡] Chapter 47, in Churchill's collections, vol. ii.

; and

nhabi-

rema-

nfirm-

h they

nd all

royal

oyage

Gua-

g to a

which

vay it

lluous

ifland

aft a-

mbus.

affert

pan;"

that;

a per-

e the

ution

it was

ifland

aking

per-

of the

they

might carry the body of the ship the Admiral lost, to make use of the iron; and though it were not the hulk of that ship; it might be the remainder of some other wreck, carried thither by the wind and current from our parts."

The improbability of the Indians having carried "the body or hulk of the ship, which the Admiral lost," from the northern side of Hispaniola, to the eastern fide of Guadaloupe, will appear from the distance; which is not less than two hundred leagues, in a direction opposite to the constant blowing of the wind. Nor will Herrera's conjecture, that the stern post of the Admiral's ship was carried thither by a tempest, be readily admitted, by any who are acquainted with the navigation of the West Indies; for it must have passed through a multitude of islands and rocks; and, without a miracle, could fcarcely have come entire, from fo great a distance in such foul seas. But the difficulty is farther increased, by confidering what Don Ferdinand and Herrera have both afferted; that when Columbus had lost his ship, "he built a fort with the timber, whereof he lost no part, but made use of it all;"* and this fort was afterward burnt by If therefore there be any truth in the flory of the stern post found at Guadaloupe; it must have belonged to some other vessel, either foundered at fea, or wrecked on the shore.

Under

^{*} Life of Columbus, chap. xxxiv. Herrera, book i, chap. 18,

Under the head of fortuitous visits to the Arcerican continent, may be included a circumstance mentioned by Peter Martyr; that not far from a place called Quarequa in the gulf of Darien, Vasco Nunez met with a colony of negroes. From the smallness of their number it was supposed they had not been long arrived on that coast. These negroes could have come in no other vessels but canoes; a circumstance by no means incredible, to those who have read the accounts of Cook, and other navigators of the tropical seas.

To these sacts may be added, the casual discovery of Brazil, by the Portuguese commander, Pedro Alvarez Cabral, in his voyage to India in the year 1500; an account of which is preserved by Dr. Robertson. In order to avoid the calms near the coast of Africa, he stood out to sea; and kept so far to the west, that, to his surprize, he sound himself on the shore of an unknown country, in the tenth degree of south latitude. He imagined at first, that it was some island in the Atlantic Ocean; but proceeding along its coast, for several days, he was gradually led to believe, that a country so extensive formed a part of some great continent."

These instances may serve as so many specimens of the manner, in which America might have proved an asylum, to some of the ancient navigators of

the

⁺ De orbe novo, Decad. iii, chap. 1.

[#] Edwards' hist. West Indies, vol. i, p. 110.

[§] Hist. America, vol. i, p. 151.

Arie.

istance

from

Darien,

From

dithey

Thefe.

ls but

dible,

, and

Sini .

overy.

Pedro

e year

y Dr.

near

kept

found

in the

ed at

cean;

s, he

mens .

prov-

rs of

the African coasts, or of the Canary islands; and being arrived, it would be impossible for them to return. The same winds which brought them hither, continuing to blow from the eastward, would either discourage them from making the attempt, or oblige them to put back if they had made it. No argument then can be drawn from hence, in favour of a mutual intercourse, between this and the old continent. Those who would prove, that America was known to the ancients, must produce better evidence, than they have yet produced, if they contend for any other knowledge, than what was acquired by casual discoverers, who never returned.

The opinion that America was peopled, in part, by the Phenicians, was long fince maintained by Hornius; and, though rejected by many succeeding writers, has been lately revived by Bryan Edwards,* a well informed merchant of the island of Jamaica. He extends the argument no farther, than to the Charaibe nation; who inhabited the Windward Islands, and some part of the southern continent; "whose manners and characteristic features denote a different ancestry, from the generality of the American nations." In support of this opinion, he has produced, perhaps, as much evidence from a similarity of manners and language, as a subject of such remote antiquity can admit.

To this elegant work I must refer the reader, and shall add one only remark, arising from the preceding

^{*} Hist. W. Indies, vol. i, p. 103. 4te.

preceding observations; that if any accession of inhabitants was made to America, by the desultory migration of the Phenician or Carthaginian navigators, it is most rational to look for them between the tropics; the very place where the Charaibes were found.

A Chronological

effion of lefultory an navibetween haraibes

cas

A Chronological Detail of Adventures and Discoveries, made by the EUROPEAN Nations, in AMERICA, before the Establishment of the Council of Ply-MOUTH, in 1620.

11 10 00 0 1 1 1 - 1 1 m 1 1 1

Those marked with (are more particularly enlarged upon in the Lives of the Adventurers.

A. D. BIRON, a Norman, accidentally discovered a country which was afterward called Winland; and is supposed to be a part of the island of Newfoundland.

Crantz. Pontoppidan.

and, it is thought, discovered a new country in the west.

MADOC, prince of Wales, emigrated;
and, it is thought, discovered a new country in the west.

Hakluyt.

An island called Estotiland, was discovered by a fisherman of Frisland; as related by Zeno.

Hakluyt.

1492. CHRISTOPHER COLUMBUS, in the fervice of Spain, discovered Guanahani and other islands, called Bahamas and Antilles.

Ferd. Columbus.

and discovered *Dominica* and other islands, called *Caribbees*. ibid.

JOHN CABOT, with his fon SEBAS-TIAN, in the service of HENRY VII, of England, discovered the island of Newfoundland and some parts of a western Continent;

.

as far northward as lat. 45°, and as far fouthward as lat. 38°.

Hakl yt.

- discovered the western continent, in latitude 10°, N. Ferd. Col.
- OJEDA, a private adventurer, and AM-ERIGO VESPUCCI followed the track of Columbus, and discovered the western continent; of which Amerigo, after his return to Europe, wrote an account, and published it. From which, the continent obtained the name of AMERICA.

Robertson.

bound to India, discovered by accident, the continent of America, in lat. 10° south; which was called *Brafil*.

ibid.

voyage to the new continent, in quest of a passage through it to India.

Ferd. Col.

JOHN PONCE, in the service of Spain, discovered the new continent, in the latitude of 30° N, and called it Florida.

Herrera.

VASCO NUNEZ, a Spaniard, travelled across the isthmus of Darien, and from a mountain, discovered on the other side of the continent an Ocean, which, from the direc-

tion

fouthleyt. e, and n lati-Col. AM-

ack of estern nis repubnt ob-

lon. tugal, t, the which

d. lalt of a

ol. pain. lati-

elled m a of rec.

tion in which he faw it, took the name of the South Sea. Robertson.

1519 HERNANDO CORTEZ, in the fervice of Spain, entered the city of Mexico; and in the space of two years reduced the whole country under the dominion of the north King of Spain:

1520 FERDINAND DE MAGELLANES. Portuguese, in the service of Spain, passed through the strait which bears his name, and failed across the South Sea, to which he gave the name of Pacific. He discovered the Philippine islands, and was there killed in a skirmish with the natives. The ship, under the command of SEBASTIAN DEL CANO, returned to Spain by way of the Cape of Good Hope, and thus performed the first circumnavigation of the Globe.

Life of Magellanes.

2112 114, 6 11 12 1524 JOHN DE VERAZZANI, a Florentine, in the fervice of FRANCIS I, King of France, discovered the new continent in lat. 34° N, failed northward to lat. 41°, where he entered a harbour, which by his description must be that of New-York. Thence he failed E. and N. E. as far as Newfoundland; and called the whole country New-France. Hakluyt.

STEPHEN GOMEZ, in the service 1525 of Spain, failed to Florida, and thence to

Çape

N. W. passage to India. Herrera.

Panama to Peru and began the conquest of that rich and populous country.

Purchas.

PAMPHILO DE NARVAEZ, in the fervice of Spain, failed from Cuba with 400 men to conquer Florida. His purpose was deseated by a tempest, in which he was wrecked on the coast. Herrera. Purchas.

JAMES CARTIER, in the fervice of France, discovered and named the Bay de-Chaleur and the gulf of St. Lawrence.

Hakluyt.

covered the Great River of Canada, and failed up as far as Hochelaga, which he named Montreal. He wintered in a little harbour near the west end of the isle of Orleans,

1536 which he called Port de St. Croix. The next summer he returned to France, carrying some of the natives. Haklust.

from Cuba, with 900 men, to conquer Florida. He traversed the country in va.

rious directions for three years, and died on the banks of the Miffiffipi. The fur-

1543 viving part of his army returned to Cuba.

Herrera. Purchas.

· I w/ c/tus.

of a ra. from quest

1540 CARTIER made a third voyage to Canada, built a fort and began a settle-1541 ment, which he called Charleburg, 4 leagues above the Port de St. Croix. He broke 1542 up the settlement and failed to Newfoundland. Hakluyt.

> ROBERVAL, with three ships and 200 persons, going to recruit the settlement in Canada, met Cartier at Newfoundland, and would have obliged him to return; but he gave him the flip and failed for France. ROBERVAL proceeded up the river St. Lawrence 4 leagues above the island of Orleans, where he found a convenient harbour and place for a fortification. he built a fort, and remained over the winter. The next year he returned to France with his colony.

> During the fucceeding thirty years the passion for discovery took another direction. Adventurers from Europe were feeking a passage to India and China by the N. E. but were prevented from accomplishing their views, by the cold and ice of those inhospitable regions.

> In this interval, the French of Brittany, the Spaniards of Biscay, and the Portuguese, enjoyed the fishery on the banks of Newfoundland, without interruption.

> > Purchas.

C 2

1562

540

25.

in the with rpose . ie was irchas. rice of

e. ıyt. e, difa, and

Bay de.

ich he tle harrleans, The

e, carkluyt. failed

onquer in va. d died e fur-

Cuba. ras.

High Admiral of France, JOHN RI-BALT attempted a fettlement in Florida. He entered a river, in lat 32°, on the first of May; which, from that circumstance, he named the River May, and the entrance he called Port Royal. Here he built a fort, which in honour of Charles IX, of France, he called Fort Charles. After his departure, the people mutinied and returned to France.

Haklust and Purchas.

nent and called the country Carolina, after the reigning monarch of France. This colony was on good terms with the natives; but fuffered by famine. They were relieved by Sir John Hawkins, an Englishman, who offered to carry them to France; but the hope of finding filver induced them to stay, till Ribalt arrived

1565 with feven fail of veffels.

PEDRO MELENDES, in the fervice of Spain, came with a fuperior force, killed Ribalt and most of his company, and took possession of the country, building three forts.

GOURGUES, from France, with the help of the natives, who hated the Spaniards, broke up the Spanish fettlements in Florida, and returned to France, leaving the country defart. *ibid*.

1576

LON, 1576 RIrida. first N. W. passage. ince, rance He made a fecond voyage. 1577 ilt a He made a third voyage. 1578 X, of r his

turnrchas.

ettle-

after

This

: na-

were

Eng-

m to

r in-

rived

rvice

killed

took

three

the

pan-

ts in

ving

l.

All attempts to find a N. E. paffage to India being frustrated, MARTIN FROB-ISHER, in the service of ELIZABETH, Queen of England, failed in fearch of a

These voyages were made to Greenland, and produced no material discovery. failed through a strait which still bears his name, but is now impassable by reason of Hakluyt and Crantz. fixed ice.

. SIR FRANCIS DRAKE being on a cruife against the Spaniards in the South Sea, landed on the continent of America. northward of California, took possession of a harbour, and called the circumjacent country between lat. 38° and 42°, New-Albion. Hakluyt.

SIR HUMPHRY GILBERT, obtain-1579 ed of QUEEN ELIZABETH a patent for all countries not poffessed by any Christian AT-Prince. Purchas.

GILBERT failed to Newfoundland; 1583 took formal possession of it and of the continent of North America, for the Crown of England, In his return his ship foundered, and he was loft.

> SIR ADRIAN GILBERT, obtained of QUEEN ELIZABETH, a patent for the difcovery

discovery of a N. W. passage; to remain Hakluyt. in force five years.

SIR WALTER RALEIGH,* obtained 1584 of QUEEN ELIZABETH, a patent for lands not possessed by any Christian Prince; by virtue of which he sent PHILIP AMADAS and ARTHUR BARLOW to explore the country called by the Spaniards Florida.

ibid.

- Under the authority of GILBERT'S 1585 patent, JOHN DAVIS failed from England in fearch of a N. W. passage.
- 1586 He made a fecond voyage.

1587 He made a third voyage.

> DAVIS explored the western coast of Greenland, and part of the opposite coast of the continent of America; the strait between them bears his name. He also discovered another strait which he called Hakluyt. Cumberland.

1585 SIR WALTER RALEIGH fent RICHARD GRENVILLE to Florida. He landed a colony of 100 people at Roanoak, and returned. ibid.

‡586 SIR FRANCIS DRAKE returning from his expedition against the Spaniards, took the colony on board and carried them to England. ibid.

^{*} See life of John Smith.

SIR RICHARD GRENVILLE arrived after their departure and landed another smaller colony. ibid.

Sir Walter Raleigh sent another company under the command of JOHN WHITE, to colonize the country which Queen Elizabeth called Virginia, in honour of her own Virginity. The fecond colony were not to be found. One hundred and fisteen persons were landed to make a third colony, and the governor returned to England for supplies,

Purchas.

ginia, but finding none of the *third* colony living, returned to England. *ibid*.

JUAN DE FUCA, a Greek, in the fervice of Spain, was fent by the Viceroy of Mexico to discover a N. W. passage, by exploring the western side of the American continent. He discovered a strait which bears his name in the 48th degree of N. latitude, and supposed it to be the long desired passage.

Purchas.

HENRY MAY, an Englishman, returning from the East Indies in a French ship, was wrecked on the island of Bermuda, where he found fwine; from which circumstance, it appeared, that some other vessel had been there before. The company

C 4 built

ERT'S Eng-

main

ined

ands

; by

DAS

e the

l.

It of coast strait also alled t.

SIR
noak,
d.
from
took
m to

R

id.

built a boat of cedar, caulked it, and payed the feams with lime mixed with turtles' fat, and failed to Newfoundland; whence they got a passage to England.

Hakluyt.

or 1594 GEORGE WEYMOUTH failed from England to discover a N. W. passage. He visited the coast of *Labrador*, and failed 30 miles up an inlet in the latitude of 56°; but made no material discovery.

Forster.

1598

DE LA ROCHE obtained, from Henry IV, of France, a commission to conquer Canada, and other countries not possessed by any Christian Prince. He sailed from France with a colony of convicts from the prisons; landed 40 on the isle of Sable. After seven years, the survivors, being 12 in number, were taken off, and carried home to France; where Henry pardoned them, and gave them 50 crowns each, as a recompense for their sufferings.

Purchas. Forfter.

1600

Q. ELIZABETH established, by charter, a company of merchants in England; with an exclusive privilege of trading to the East Indies.

Tablet of Memory.

1602

BARTHOLOMEW GOSNOLD, an Englishman, discovered a promontory on the American coast, in lat. 42°, to which he gave the name of Cape Cod. He landed on an island which he called Elizabeth, and

built

payed es' fat, ce they duyt.

He iled 30 f 56°;

fter. Hen-

1 704

o conot posfailed s from Sable.

ing 12 carried doned ch, as

chargland; ing to

D, an ry on which anded

ilt

built a finall fort; but the fame fummer returned to England. Purchas.

of France, a patent for the planting of L'Acadia and Canada, from lat. 40° to 46°.

SAMUEL CHAMPLAIN failed up the Great River of Canada, and returned to France the fame year. ibid.

DE MONTS failed from France taking CHAMPLAIN and CHAMPDORE for pilots, and POURTRINCOURT who intended a fettlement in America. They discovered and began plantations at Port Royal, St. John's and St. Croix, in the Bay of Funda.

POURTRINCOURT introduced two Jesuits into Port Royal; but some controversy arising, the Jesuits went to Mount Defart and began a plantation there. ibid.

GEORGE WEYMOUTH failed on a fecond voyage to discover a N. W. passage; but falling short, made the land in 41° 30′; thence sailed to 43° 20′, and discovered a great river supposed to be either Kenebeck or Penobscot; took on board sive of the natives and returned to England. He put in at Plymouth; and delivered three of them to Sir Ferdinando Gorges, then Governour of Plymouth. Gorges.

1606 JAMES I, King of England, by patent, divided Virginia into two districts, called North North and South Virginia. The fouthern part, fituate between 34° and 41°, he granted to a London Company; the northern part, fituate between 38° and 45°, he granted to a Plymouth Company. Neither of them were to plant within 100 miles of the other.

Purchas.

1607 CHAMPLAIN, by order of DE MONTS, failed up the River of Canada and fortified Quebec, the name of a strait in the river.

ibid.

HENRY HUDSON, in the fervice of the English East India Company, sailed in quest of a N. W. passage. He attempted to pass to the E. of Greenland, and discovered Spitzbergen. He sailed as far N. as 82°; but, finding the sea obstructed by ice, returned.

Forster.

CHRISTOPHER NEWPORT failed to South Virginia, and began a colony at James town. Edward Wingfield was Prefident, but JOHN SMITH was the life and foul of the colony. Smith. Purchas.

GEORGE POPHAM* failed to North Virginia and began a plantation at Sagada-hock, of which he was Prefident. In the winter, the ships returned to England, leaving 45 persons behind. Their President dying, the next spring they broke up the plantation

* See the Life of F. Gorges.

1608

uthern
grant_
rthern
grant_
ner of
of the

1608

1.609

1610

is. On Ts, rtified

r.

ibid.
ce of
ed in
npted

fcov-V. as

er.
Tailed
Ty at
Was
The life

chas.

Torth

ada
the

dent the

eav.

plantation and went back to England. This winter was remarkably severe both in America and England.

Purchas.

HUDSON, in the fervice of the English East India Company, undertook a second voyage of discovery, and attempted to pass on both sides of Nova Zembla; but the ice being impenetrable, he returned.

Purchas.

NELSON reinforced the colony of South Virginia with 120 people. ibid.

CHAMPLAIN returned to France, leaving Capt. Pierre to command at Quebec.

HUDSON, in the fervice of the Dutch, made a third voyage, and discovered the river which bears his name in lat. 41°.

SIR GEORGE SOMERS bound to South Virginia, was wrecked on Bermuda, whence those islands took the name Somer Islands.

Smith. Purchas.

CHAMPLAIN revisited Quebec and took the command there. Purchas.

HUDSON, in the fervice of the English East India Company, discovered the strait and bay which bear his name; and passed the winter there, intending to pursue his discoveries in the ensuing spring; but his crew mutinied and turned him adrist in his boat with seven others, who were never more heard of.

Purchas. Campbell.

SIR

pinnace at Bermuda, failed to South Virginia; the colony determined to return to England; but, in failing down James' River, met Lord Delaware with a reinforcement, by which they were encouraged to return and refume the plantation. Purchas.

JOHN GUY with a company of 40 perfons began a colony at the bay of *Conception*, in Newfoundland. *ibid*.

SIR THOMAS DALE reinforced the colony of South Virgina with 300 people; and Sir Thomas Gates with 300 more, furnishing them with cattle and swine; and thus that colony was established. ibid.

The colony at Newfoundland was augmented to 60 persons; but was for many years in a very precarious state. Mr. Guy returned to England, and was afterward Mayor of Bristol. Purchas. Oldmixon.

The South Virginia Company having fold the islands of *Bermuda* to a part of their own number, they obtained a distinct charter, and fent a colony of 90 persons thither; their first governor was RICHARD MOOR.

Purchas.

The colony at Bermuda was enlarged by the addition of 400 persons. *ibid*.

SIR THOMAS DALE, Governor of Virginia, hearing that the French had fet-

ng built a uth Virreturn to nes' Riveinforceaged to
Purchas.
40 pernception,

ibid.
reed the
people;
o more,

ibid.
vas augr many

ie; and

r. Guy terward ixon.

ing fold eir own charter, hither;

ias. ged by ibid.

nor of ad fet-

tled within the limits of the northern patent, fent Sir Samuel Argall with a fufficient force to dislodge them; which he did, from Mount Mansel (Desart) St. Croix and Port Royal in the Bay of Funda. These Frenchmen retired to Quebec and strengthened the settlement there. Smith. Purchas. Keith.

the colony of South Virginia, failed for North Virginia, on a fishing and whaling voyage; he ranged the coast from Penob-scot to Cape Cod; and made a map of the country, which he first called New England.

1615 ROBERT BYLOT and WILLIAM BAFFIN failed from England in fearch of a N. W. paffage.

They made mother voyage, and discovered the great northern bay which bears BAFFIN's name. Purchas. Forster.

During this and the two preceding years, war, famine, and pestilence, raged among the natives of New England, by which great numbers were swept off; and the fur trade between them and the Europeans was interrupted.

Gorges.

THOMAS DERMER* failed to New England; found many places, before populous, almost desolate, and the few remaining inhabitants

^{*} See the life of F. Gorges.

46 A CHRONOLOGICAL DETAIL, &c.

inhabitants either fick or but scarcely recovered. In this voyage he sailed through the whole passage between the main land and Long Island and first determined its infular situation.

Gorges.

1620 A Company of ENGLISH PURI-TANS*, who had refided twelve years in Holland, began a colony in New England, which they called New Plymouth. Morton.

MING JAMES It, established at Plymouth, in Devonshire, a Council, for the planting, ruling and ordering of New England; and thus the business of colonization was formed into a system.

Gorges.

* See life of W. Bradford.

t See life of F. Gorges.

AMERICAN

y recovthrough ain land ined its

PURIyears in
England,
Morton.
l at Plyfor the
ew Engnization
Gorges.

CAN



AMERICAN BIOGRAPHY.

I. BIRON.

I HE ancient inhabitants of Norway and Denmark, collectively taken, were distinguished by the name of NORMANS. situation near the coast of the sea, and the advantages which that element presented to them beyond all which they could expect, from a rough foil, in a cold climate, led them at an early period to the science and practice of navigation. They built their vessels with the best of oak, and constructed them in such a manner as to encounter the storms and billows of the northern ocean. They covered them with decks and furnished them with high forecastles and sterns. They made use of fails as well as oars, and had learned to trim

trim their fails to the wind, in almost any direction. In these arts, of building ships and of navigation, they were superior to the people bordering on the Mediterranean sea, who depended chiefly on their oars, and used sails

only with a fair wind.

About the end of the eighth and beginning of the ninth century, the Normans made themselves famous by their predatory excur-England, Scotland, Ireland, the Orkney and Shetland islands, were objects of their depredations; and, in one of their piratical expeditions, (A.D. 861) they discovered an island, which from its lofty mountains, covered with ice and fnow, obtained the name of Iceland. In a few years after they planted a colony there, which was continually augmented by migrations from the neighbouring countries. Within the space of thirty years (889) a new country, situate on the west, was discovered, and from its verdure during the fummer months received the name of Greenland. This was deemed fo important an acquisition, that, under the conduct of ERIC RAUDE, or REDHEAD, a Danish chief, it was foon peopled.

The emigrants to these new regions were still inflamed with the passion for adventure

and discovery. An Icelander of the name Heriolf and his son Biron* made a voyage every year to different countries, so the sake of traffic. About the beginning of the eleventh century (1001) their ships were separated by a storm. When Biron arrived in Norway, he heard that his father was gone to Greenland, and he resolved to follow him; but another storm drove him to the southwest, where he discovered a flat country, free from rocks, but covered with thick woods; and an island near the coast.

He made no longer stay at either of these places than till the storm abated; when by a northeast course he hasted to Greenland. The discovery was no sooner known there, than Leif the son of Eric, who, like his father, had a strong desire to acquire glory by adventures, equipped a vessel, carrying twenty sive men; and, taking Biron for his pilot, sailed (1002) in search of the new country.

His course was southwest. On the first land which he saw, he found nothing but flat rocks and ice, without any verdure. He therefore gave it the name of Helleland, which signifies

* His name is spelled by different authors BIRON, BIORN, BIORN, and BIAERN.

D

Orktheir

iy di-

os and

e peo-

who

l fails

nning

made

ed an cov-

auguring years

was the of

oortiduct inish

were ture nifies rocky. Afterward he came to a level shore, without any rocks, but overgrown with woods, and the sand was remarkably white. This he named Markland, or woody. Two days after, he saw land again, and an island lying before the northern coast of it. Here he first landed; and thence sailing westward, round a point of land, found a creek or river into which the ship entered.

On the banks of this river, were bushes bearing sweet berries; the air was mild, the soil fertile, and the river well stored with fish, among which were very fine salmon. At the head of this river was a lake, on the shore of which they resolved to pass the winter, and erected huts for their accommodation. One of their company, a German named Tyrker, having straggled into the woods, found grapes; from which, he told them that in his country, they made wine. From this circumstance Leif, the commander of the party, called the place Winland dat gode, the good wine country.

An intercourse being thus opened between Greenland and Winland, several voyages were made, and the new country was further explored. Many islands were found near the coast, but not a human creature was seen till

the

the third summer (1004) when three boats a level constructed with ribs of bone, fastened with with thongs or twigs and covered with skins, each white. boat containing three men, made their appear-Two ance. From the diminutive fize of these nd lypeople the Normans denominated them Skrafere he lings,* and inhumanly killed them all but tward. one; who escaped and collected a larger numr river ber of his countrymen, to make an attack on their invaders. The Normans defended their bushes ships with so much spirit, that the assailants ld, the were obliged to retire. h fish.

At the

nore of

er, and

One

yrker,

rapes ;

untry,

e Leif,

place

etween

s were

er ex-

ar the

en till he

ry.

After this, a colony of Normans went and fettled at Winland, carrying on a barter trade with the Skrælings for furs; but a controver-fy arose in the colony, which induced some to return to Greenland. The others dispersed and mixed with the Skrælings.

In the next century (1121) Eric, Bishop of Greenland, went to Winland, with a benevolent design to recover and convert his countrymen who had degenerated into savages. This prelate never returned to Greenland; nor was any thing more heard of Winland, for several centuries.

This

^{*} Cut flicks, chips—D warfs.

This account of the discovery of Winland is taken from Pontoppidan's history of Norway, Crantz's history of Greenland, and a late history of northern voyages by Dr. John Reinhold Forster. The facts are said to have been collected from " a great number of Icelandic manuscripts by Thormond Thorfœus, Adam von Bremen, Arngrim Jonas and many other writers, so that it is hardly possible to entertain the least doubt concerning the authenticity of the relation."

Pontoppidan fays that "they could fee the fun full fix hours in the shortest day;" but Crantz tells us that " the fun rose on the shortest day at eight of the clock," and Forster that "the fun was eight hours above the horizon," from which he concludes, that Winland must be found in the 49th degree of northern latitude; and from its being in a fouthwesterly direction from Greenland, he supposes that it is either a part of Newfoundland or some place on the northern coast of the gulf of St. Lawrence; but whether grapes are found in either of those countries he cannot fay. However, he feems fo fully perfuaded of the facts, that he gives it as his opinion, that the Normans were, strictly speaking, the first

nland

Nor-

John

id to

per of

Chor-

is and

poffi-

g the

ee the

but

hort-

orster

e ho-

Win-

ree of

ina

d, he

und-

st of

rapes

nnot

raded

nion,

, the

-ft

first discoverers of America, nearly five centuries before Columbus.

From a careful perusal of the first accounts of Newsoundland, preserved by those painful collectors Hakluyt and Purchas, and of other memoirs respecting that island and the coast of Labrador; and from inspecting the most approved maps of those regions, particularly one, in the American Atlas, delineated agreeably to the actual surveys of the late celebrated navigator Capt. James Cook, the following observations occur.

On the N. E. part of Newfoundland, which is most directly accessible from Greenland, there is a long range of coast, in which are two bays, the one called Gander Bay, and the other the Bay of Exploits. Before the mouth of the former, among many smaller, there lies one large island called Fogo; and before the mouth of the latter, another, called The New World. Either of these will sufficiently answer to the situation described in the account of Biron's second voyage. Into each of these bays, runs a river, which has its head in a lake, and both these lakes lie in the 49th degree of north latitude.

The earliest accounts of Newfoundland afterits discovery and the establishment of a fishery

on its coasts, have respect chiefly to the lands about Trinity and Conception bays, between the parallels of 48° and 49°. These lands are represented as producing strawberries, whortleberries, raspberries, gooseberries, pears, wild cherries, and hazle nuts, in very great plenty. The rivers are faid to have been well stored with falmon and trouts. The natives, who inhabited a bay lying to the northward of Trinity and came occasionally thither in their canoes, are described as broad breasted and upright, with black eyes, and without beards; the hair on their heads was of different colours; some had black, some brown and others yellow. In this variety they differed from the other favages of North America, who have uniformly black hair, unless it be grown grey with age.

The climate is represented as more mild in the winter than that of England; but much colder in the spring, by reason of the vast islands of ice which are driven into the bays

or grounded on the banks.

On the north eastern coast of Labrador, between the latitudes of 53° and 56°, are many excellent harbours and islands. The seast are full of cod, the rivers abound with salmon; and

and the climate is faid to be more mild than in the Gulf of St. Lawrence.

Nothing is faid in any of these accounts of vines or grapes, excepting that some which were brought from England had thriven well. If any evidence can be drawn from a comparison between the countries of Newsoundland and New-England it may be observed; that all the above mentioned fruits and berries are found in the northern and eastern parts of New-England as far as Nova Scotia, in the latitudes of 44° and 45°; and that grapes, (vitigalpina, vitis labrusca) are known to grow herever these fruits are found.

Du Monts in his voyage to Acadia, in 1608, speaks of grapes in several places; and they were in such plenty on the isle of Orleans in lat. 47° that it was first called the island of Bacchus.* Though there is no direct and positive testimony of grapes in the island of Newfoundland, it is by no means to be concluded that there were none. Nor is it improbable that grapes, though once found there, might have been so scarce, as not to merit notice, in such general descriptions, as were given by the first English adventurers.

lands ween ds are ortle-

wild enty. fored who

their and thout dif-

rown diflmeun-

d in nuch vaft bays

idor, mafeas on;

^{*} It is also said that Mr. Ellis met with the vine about the English settlements at Hudson's Bay; and compares the fruit of it to the currants of the Levant. Morse's Un. Geo. vol. i, p. 64.

The distance between Greenland and Newfoundland is not greater than between Iceland and Norway; and there could be no more difficulty in navigating the western than the eastern parts of the northern Ocean, with such vessels as were then in use, and by such seamen as the Normans are said to have been; though they knew nothing of the magnetic needle.

Upon the whole, though we can come to no politive conclusion in a question of such remote antiquity; yet there are many circumstances to confirm, and none to disprove the relation given of the voyages of Biron.* But if it we allowed that he is entitled to the honour of having discovered America before Columbus, yet this discovery cannot in the least detract from the merit of that celebrated navigator. For there is no reason to suppose that Columbus had any knowledge of the Norman discoveries; which long before his time were forgotten, and would perhaps never have been recollected, if he had

not,

^{*} At my request, Governor WENTWORTH, of Nova Scotia, has employed a proper person, to make inquiry into any vestiges of this ancient colony, which may yet be substituting. I am forry that the result could not be had, before the publication of this volume; but when it comes to hand, it shall be communicated.

not, by the aftonishing exertions of his genius and his persevering industry, effected a discovery of this continent, in a climate more friendly to the views of commercial adventurers.

Even Greenland itself, in the fifteenth century, was known to the Danes and Normans only by the name of lost Greenland; and they did not recover their knowledge of it, till after the English had ascertained its existence by their voyages to discover a N. W. passage to the Pacific Ocean, and the Dutch had coasted it in pursuit of whales.

II. MADOC.

and the state of the second of the

the said of the sa

a file of the one the met

* I the second of the second o

a Scotia, veiliges am forry n of this icated.

New-

[celand

more

an the

h feabeen

agnetic

10 1 100

ome to

y cir-

isprove

Biron.*

to the before in the

cele-

on to

wledge

g bel perhe had ot,

II. MADOC.

. بعد الهيؤة الموهومولي له لأناء مودهم والألا الكانو ويهووه

THIS person is supposed to have discovered America, and brought a colony of his countrymen hither, before the discovery made by Columbus. The story of his emigration from Wales is thus related by Hakluyt, whose book was first published in 1589; and a second edition of it in 1600.

"The voyage of Madoc, the son of Owen Gwynneth, Prince of North Wales, to the West Indies in the year 1170; taken out of the history of Wales lately published by M. David Powel Doctor of Divinitie."

"After the death of Owen Gwynneth, his fons fell at debate who should inherit after him. For the eldest son born in matrimony Edward or Iorweth Drwydion was counted unmeet to govern, because of the maime upon his face; and Howel, that took upon him all the rule, was a base son begotten of an Irish woman. Therefore David gathered all the power he could and came against Howel, and sighting with him, slew him; and afterward enjoyed quietly the whole land of North Wales.

Wales, until his brother Iorweth's fon came to age.

"MADOC, another of Owen Gwynneth his fons left the land in contention between his brethren and prepared certain ships with men and munition, and sought adventures by sea, sailing west, and leaving the coast of Ireland so far north that he came to a land unknown, where he saw many strange things.

"This land must needs be some part of that country of which the Spaniards affirm themselves to be the first finders, since Hanno's time. [* For by reason and order of cosmographie, this land to the which Madoc came, must needs be some part of Nova Hispania or Florida.] Whereupon it is manifest that that country was long [before] by Brittains discovered, afore [either] Columbus [or Americus V sputius] led any Spaniards thither.

"Of the voyage and return of that Madoc there be many fables feigned, as the common people do use, in distance of place and length of time, rather to augment than diminish, but sure it is that there he was. And after he had returned home and declared the pleasant and fruitful

difcovof his ry made igration , whose d a fec-

Owen to the out of by M.

th, his

it after imony ounted upon n him Irish ll the

rward North

^{*} The words included in crotchets [] are omitted in the fecond edition of Hakluyt's voyages.

fruitful countries that he had feen without inbabitants; and upon the contrary part, for what wild and barren ground his brethren and nephews did murther one another, he prepared a number of ships and got with him such men and women as were desirous to live in quietness; and taking leave of his friends, took his journey thitherwards again.

"Therefore it is to be presupposed, that he and his people inhabited part of those countries; for it appeareth, by Francis Lopez de Gomara, that in Acuzamil, and other places, the people honoured the cross. Whereby it may be gathered, that Christians had been there before the coming of the Spaniards. But because this people were not many, they followed the manners of the land they came to, and used the language they found there.

"This Madoc a ving in that western country unto the which he came in the year 1170, left most of his people there, and returning back for more of his own nation, acquaintance and friends, to inhabit that fair and large country, went thither again, with ten sails, as I find noted by Gutyn Owen. I am of opinion that the land whereto he came, was

fome

fome part of [Mexico;* the causes which make me think so be these.

"I. The common report of the inhabitants of that country, which affirm that their rulers descended from a strange nation, that came thither from a far country; which thing is confessed by Mutezuma King of that country, in an oration made for quieting of his people at his submission to the King of Castile; Hernando Cortez being then present, which is laid down in the Spanish chronicles of the conquest of the West Indies.

places used in that country even to this day do argue the same; as when they talk together, they use the word Gwrando, which is hearken or listen. Also they have a certain bird with a white head, which they call penguin, that is white head. But the island of Corroeso, the river of Guyndor, and the white rock of Penguyn, which be all British or Welch words, do manifestly shew that it was that country, which Madoc and his people inhabited."

"Carmina Meredith filii Rhesi mentionem facientia de Madoco filio Oweni Gwynnedd et

part, for heren and preparhim fuch o live in

friends,

- 116 200 22

that he councopez de places, hereby it

paniards.
ny, they

had been

there. western he year and re-

ion, acfair and with ten

. I am me, was

ome

^{*} In the second Edition, the word Mexico is changed for the West Indies; and the two following paragraphs are omitted.

de sua navigatione in terras incognitas. Vixit bic Meredith circiter annum Domini 1477.

Madoc wyf, mwyedie wedd Iawn geneu, Owen Guynned Ni fynnum die, fy enaid oedd Na da mawr, ond y moroedd.

These verses I received of my learned friend, M. William Camden.

The same in English. yet use trusted

"Madoc I am the fon of Owen Gwynnedd,"
With stature large and comely grace adorned.
No lands at home, nor store of wealth me please,
My mind was whole to search the Ocean seas."

In this extract from Hakluyt is contained all the original information which I have been able to find respecting the supposed discovery of America by the Welch. The account itself is consused and contradictory. The country discovered by Madoc is said to be "without inhabitants;" and yet the people whom he carried thither "followed the manners of the land, and used the language they sound there." Though the Welch emigrants lost their language, yet the author attempts to prove the truth of his story by the preservation of several Welch words in the American tongues. Among these he is unfortunate in the

477 - 4

ed friend,

13: 11128: V

dorned,
ne please,
can seas."
contained
nave been
discovery
account

account. The d to be e people he manage they migrants empts to prefervalunate in the

the choice of " penguin a bird with a white head;" all the birds of that name on the American shores having black or dark brown heads, and the name penguin is said to have been originally pinguedine, from their excessive fatness.*

Among the proofs which some late writers have adduced in support of the discovery of America by Madoc is this, that a language resembling the Welch was spoken by a tribe of Indians in North-Carolina, and that it is still used by a nation situate on some of the western waters of the Missisppi. If that part of the account preserved by Hakluyt be true, that the language was lost, it is vain to offer an argument of this kind in support of the truth of the story; but a question may here arise, How could any report of the loss of their language have been transmitted to Europe at so early a period?

An attempt has lately been made to ascertain the truth of this piece of history by Dr. John Williams. I have not seen the book itself, but if the Critical Reviewers may be credited, to no new sacts have been adduced.

It

^{*} See the new Encyclopedia, under the article AMERICA.

⁺ Critical Review for 1791, page 357.

It is remarked by them, that "if Madoc once reached America, it is difficult to explain how he could return home, and it would be more improbable that he should arrive in America a second time; of which there is not the slightest evidence." They also observe, that "if Madoc sailed westward from Wales, the currents would rather have carried him to Nova Scotia than to the southward."

The mentioning of Nova Scotia reminds me of some words in the native language of that country which begin with two syllables resembling the name of Madoc.* A sachem of the Penobscot tribe who lived in the end of the last and in the beginning of the present century bore the name of Madokawando. A village on Penobscot river was called Madawankee. One branch of the river St. John which runs into the bay of Funda is Medocatack and another is Medocscenecasis. The advocates of this opinion may avail themselves as far as they can of this coincidence, but in my apprehension it is too precarious to be the basis of any just conclusion.

After all that has been, or can be said on the subject, we must observe with the Critical

^{*} See Gyles' memoirs of his Captivity in 1689.

oc once in how e more America not the eve, that ales, the him to

reminds
uage of
fyllables
fachem
the end
prefent
ndo. A
MadaSt. John
MedocThe ademfelves
but in
o be the

faid on e Critical

I get a le

cal Reviewers, that, "if Madoc left Wales and discovered any other country it must always remain uncertain where that country is." Dr. Robertson thinks, if he made any discovery at all, it might be Madeira or one of the Azores.*

The book of Hakluyt, in which the original story is preserved, was written in the reign of Queen Elizabeth, and in the time of her controversy with Spain. The design of his bringing forward the voyage of Madoc appears, from what he says of Columbus, to have been, the afferting of a discovery prior to his, and confequently the right of the Crown of England to the fovereignty of America; a point at that time warmly contested between the two nations. The remarks which the fame author makes on several other voyages, evidently tend to the establishment of that claim. But if the story of Biron be true, which (though Hakluyt has faid nothing of it) is better authenticated than this of Madoc, the right of the Crown of Denmark is, on the principle of prior discovery, superior to either of them.

Perhaps the whole mystery may be unveiled, if we advert to this one circumstance, the

E time

^{*} Hist. Amer. vol. i, p. 374.

time when Hakluyt's book was first published. National prejudice might prevail even with so honest a writer, to convert a Welch sable into a political argument, to support, against a powerful rival, the claim of his sovereign to the dominion of this continent.

III, ZENO,

III. ZENO.

olished, n with h fable against

vereigh

T is well known that the Venetians were reckoned among the most expert and adventurous of the maritime nations. In that republic, the family of ZENO or ZENI is not only very ancient, and of high rank; but celebrated for illustrious achievements. Nicolo Zeno, having exhibited great valour in a war with the Genoese, conceived an ardent desire, agreeably to the genius of his nation, to travel; that he might, by his acquaintance with foreign nations and languages, render himself more illustrious and more useful. With this view he equipped a vessel at his own expense, and failed through the straits of Gibraltar to the northward, [A.D. 1380] with an intention to visit Britain and Flanders; but by a storm which lasted many days, he was cast away on the coast of Frisland.

The Prince of the country Zichmni (or as Purchas spells it Zichmui) finding Zeno an expert seaman, gave him the command of his sleet, consisting of thirteen vessels, of which two only were rowed with oars; one was a ship, and the rest were small barks. With

E 2 this

this fleet, he made conquests and depredations in Ledovo and Iloso and other small islands; several barks laden with fish being a part of

his capture.

Nicolo wrote to his brother Antonio Zeno at Venice, inviting him to Frisland, whither he went, and being taken into the service of Zichmni, continued with him sourteen years. The fleet sailed on an expedition to Estland, where they committed great ravages; but hearing that the King of Norway was coming against them with a superior fleet, they departed; and were driven by a storm on shoals, where part of the fleet was wrecked, and the rest were saved on Grisland, "a great island but not inhabited."

Zichmni then determined to attack Iceland, which belonged to the King of Nosway; but finding it well fortified and defended, and his fleet being diminished, he retired and built a fort in *Bress*, one of seven small islands, where he left Nicolo and returned to Frisland.

In the next spring Zeno, with three small barks, sailed to the northward on discovery, and arrived at *Engroenland*; where he found a monastery of Friars, and a Church dedicated to St. Thomas, situate near a volcano, and

heated

ations ands; art of

Zeno hither ice of years. fland, thear-against i and re part re sav-inhab-

celand,
way;
d, and
d built
flands,
ifland.
fmall
y, and
bund a
licated
o, and
ed

heated by warm springs flowing from the mountain.

After the death of Nicolo, which happened in about four years, Antonio succeeded him in the command of the fleet; and the prince Zichmni, aiming at the severeignty of the sea, undertoook an expedition westward, because that some fishermen had discovered rich and populous islands in that quarter.

The report of the fishermen was, that above a thousand miles westward from Frisland, to which distance they had been driven by a tempest, there was an island call Estotiland, which they had discovered twenty fix years before: that fix men in one boat were driven upon the island, and being taken by the inhabitants were brought into a fair and populous city; that the King of the place fent for many interpreters, but none was found who could understand the language of the fishermen, except one who could speak Latin, and he had formerly been cast ashore on the island; that on his reporting their case to the King, he detained them five years, in which time they learned the language; that one of them visited divers parts of the island, and geported, that it was a very rich country,

E 3

abounding

abounding with all the commodities of the world; that it was less than Iceland, but far more fruitful, having in the middle a very high mountain, from which originated four rivers.

The inhabitants were described as very ingenious, having all mechanic arts. They had a peculiar kind of language and letters; and in the King's library were preserved Latin books, which they did not understand. They had all kinds of metals (but especially gold, with which they mightily abounded.*) They held traffic with the people of Engroenland, from whence they brought furs, pitch and brimstone. They had many great forests, which 'supplied them with timber for the building of ships, houses and fortifications. The use of the loadstone was not known; but these fishermen having the mariner's compass, were held in so high estimation, that the King fent them with twelve barks to a country at the fouthward, called Drogio; where the most of them were killed and devoured by cannibals; but one of them faved himself by showing the savages a way of tak-

^{*} This passage is in Hakluyt's translation and the abridgment by Ortelius; but Dr. Forster could not find it in the Italian original of Ramusio.

Northern voyages, p. 189.

ing fish by nets, in much greater plenty than by any other mode before known among them. This fisherman was in so great demand with the princes of the country, that they frequently made war on each other for the sake of gaining him. In this manner he passed from one to another, till in the space of thirteen years, he had lived with twenty five different princes; to whom he communicated his "miraculous" art of fishing with nets.

He thus became acquainted with every part of the country, which he described to be so extensive as to merit the name of a new world. The people were rude and ignorant of the use of clothing, though their climate was cold, and afforded beasts for the chace. In their hunting and wars they used the bow and the lance; but they knew not the use of metal.

Farther to the fouthwest the air was said to be more temperate and the people more civil. They dwelt in cities, built temples, and worshipped idols to whom they offered human victims; and they had plenty of gold and silver.

The fisherman having become fully acquainted with the country meditated a return. Having fled through the woods to Drogio,

E 4 after

dgment original 80.

f the

ut far

four'

ry iney had

; and

Latin

They

gold,

They

iland,

i and

orests.

r the

tions.

own;

iner's

ation.

ks to

ogio;

and

faved

tak-

after three years some boats arrived from Estatished in one of which he embarked for that country; and having acquired considerable property he sitted out a bark of his own and returned to Frisland.

Such was the report of the fifterman; upon hearing of which Zichmin resolved to
equip his fleet and go in search of the new
country; Antonio Zeno being the second in
command. But "the preparation for the
voyage to Estotiland was begun in an evil
hour; the fisherman who was to have been
the pilot died three days before their departure."

However, taking certain mariners who had failed with the fisherman, Zichmni began the intended voyage. When he had failed a small distance to the westward, he was overtaken by a storm which lasted eight days, at the end of which they discovered land, which the natives called Icaria. They were numerous and formidable and would not permit him to come on shore. From this place they sailed six days to the westward with a fair wind; but a heavy gale from the southward drove them four days before it, when they discovered land, in which was a volcano. The air and mild and temperate, it being the height of sammer.

They

rom Efked for afiderahis own

le ; uplved to he new cond in for the an evil ve been depar-

who had gan the a fmall aken by end of natives nd for-o come led fix but a them ed land, mild anmer.

ey

They took a great quantity of fish, of sea fowl and their eggs. A party who penetrated the country as far as the foot of the volcano, found a spring, from which issued "a certain water, like pitch, which ran into the sea." They discovered some of the inhabitants who were of small stature and wild; and who, at the approach of the strangers, hid themselves in their caves. Having sound a good harbour; Zichmni intended to make a settlement; but his people opposing it, he dismissed part of the sleet under Zeno who returned to Frisland.

The particulars of this narrative were first written by Antonio Zeno, in letters to his brother Carlo, at Venice; from some fragments of which, a compilation was made by Francisco Marcolini, and preserved by Ramusio. It was translated by Richard Hakluyt, and printed in the third volume of the second edition of his collections, page 121, &c. From it Ortelius has made an extract in his Theatrum orbis.

Dr. Forster has taken much pains to examine the whole account, both geographically and historically. The result of his inquiry is, that Frishand is one of the Orkneys; that Porland is the cluster of islands called Faro; and that Estland is Shetland.

At first indeed he was of opinion that "the countries described by the Zenos actually existed at that time, but had since been swallowed up by the fea, in a great earthquake."* This opinion he founded on the probability that all the high islands in the middle of the fea are of volcanic original; as is evident with respect to Iceland and the Faro islands in the North Sea: the Azores, Teneriffe, Madeira. the Cape de Verds, St. Helena and Ascension in the Atlantic; the Society Islands, Otaheite, Easter, the Marquesas, and other islands in the Pacific. This opinion he was induced to relinquish, partly because "so great a revolution must have left behind it some historical vestiges or traditions;" but, principally, because his knowledge of the Runic language fuggested to him a resemblance between the names mentioned by Zeno and those which are given to some of the islands of Orkney, Shetland, Faro and the Hebrides.

However presumptuous it may appear to call in question the opinion of so learned and diligent an inquirer, on a subject, which his philological and geographical knowledge must

^{*} Northern voyages, Dublin edition, p. 200.

at "the

ally ex-

n fwal-

uake."*

bability

e of the

nt with

s in the Iadeira.

cention

taheite,

induced

at a re-

e hifto-

cipally,

inguage en the

which

orkney,

ear to

ed and

which

wledge

ust

ty

must enable him to examine with the greatest precision; yet, from the search which I have had opportunity to make, it appears probable to me that his first opinion was right, as far as it respects Frisland, and perhaps Porland. My reasons are these:

1. Dr. Forster says that Frisland was "much larger than Iceland;"* and Hakluyt, in his account of Zeno's voyage, speaks of it as "bigger than Ireland." Neither of these accounts can agree with the supposition of its being one of the Orkneys; for Iceland is 346 miles long and 200 wide. Ireland is 310 in length, and 184 in breadth; but Pomona, the mainland of the Orkneys, is but 22 miles long and 20 wide.

2. Frisland was seen by Martin Frobisher in each of his three voyages to and from Greenland in the years 1576, 1577, and 1578.§ In his first voyage he took his departure from Foula, the westernmost of the Shetland Islands, in lat. 60° 30′, and after sailing W. by N. fourteen days, he made the land of Frisland, "bearing W. N. W. distant 16 leagues, in lat. 61°." In his second voyage he sailed from the Orkneys W. N. W. twen-

[§] Hakluy ., vol. iii, p. 30, &c.

ty fix days, before he came "within making of Frisland;" which he thus describes.

" July 4th. We made land perfect, and knew it to be tailland. Found ourselves in lat. 6001 and were fallen in with the fouthernmost part of this land. It is thought to be in bigness not inferior to England; and is called of some authors West Frisland. I think it lieth more west than any part of Europe. It extendeth to the north very far, as feemed to us; and appeareth by a description set out by two brethren Nicolo and Antonio Zeni: who being driven off from Ireland about 200 years fince, were shipwrecked there. They have in their sea charts described every part. and, for fo much of the land as we have failed along, comparing their charts with the coast, we find it very agreeable. All along this coast the ice lieth as a continual bulwark, and so defendeth the country, that those who would land there incur great danger." + In his third voyage he found means to land on The inhabitants fled and hid the island. themselves. Their tents were made of skins and their boats were like those of Greenland. From these well a henticated accounts of Frisland.

^{*} Hakluyt, vol. iii. p. 62

n making

rfect, and selves in e fouthought to d; and is I think Europe. s feemed n set out o Zeni: bout 200 They ery part. ive failed he coast. ong this ark, and ofe who "+ In land on and hid of skins eenland. unts of

land.

Frisland, and its situation so far westward of the Orkneys and Shetland, it seems impossible that Dr. Forster's second opinion can be right.

3. One of the reasons which led the Doctor to give up his first opinion, that these lands once existed, but had disappeared, was, that so great a revolution must have left some vestige behind. If no person escaped to tell the news, what better vestige can there be, than the existence of shoals or rocks, in the places where these islands once were known to be? In a map prefixed to Crantz's history of Greenland, there is marked a very extensive shoal between the latitudes of 59° and 60°, called "The funken land of Buss." Its longitude is between Iceland and Greenland, and the author speaks of it in these words, "Some are of opinion that Frisland was sunk by an earthquake; and that it was fituate in those parts where the funken land of Buss is marked in the maps; which the seamen cautiously avoid, because of the shallow ground and turbulent waves."*

Respecting Buss Island I have met with no other account than what is preserved by Purchast in his abridgment of the journal of James

^{*} Vol. i, p. 273.

[†] Vol. iv, p. 815, 822.

James Hall's voyages from Denmark to Greenland. In his first voyage [A. D. 1605] he remarks thus, "Being in the latitude of 59°½ we looked to have seen Busse Island; but I do verily suppose the same to be placed in a wrong latitude in the marine charts." In his second voyage [1606] he saw land which he "supposed to be Busse Island lying more to the westward than it is placed in the marine charts," and the next day, viz. July 2d. he writes, "we were in a great current setting S. S. W. which I suppose to set between Busse Island and Frisland over toward America."

ar

ill

in

te

of

ap

ha

al

in

Be

ve

a

ed

0

In a fourth voyage made in 1612 by the fame James Hall, from England, for the difcovery of a N. W. passage, of which there is a journal written by John Gatonbe and preserved in Churchili's Collections,* they kept a good look out both in going and returning for the island of Frisland but could not see it. In a map prefixed to this voyage, Frisland is laid down between the latitude of 61° and 62°; and Buss in the latitude of 57°. In Gatonbe's journal the distance between Shetland and Frisland is computed to be 260 leagues, the fouthernmost

^{*} Vol. vi, p. 260, 268.

k to

1605]

ide of

fland;

placed

" In

which

more

ma-

y 2d,

t set-

ween

meri-

the t

dif-

ere is

pre-

kept

ning

e it.

d is

62°:

ton-

and

the

fouthernmost part of Frisland and the northernmost part of Shetland are said to be in the same latitude. There is also a particular map of Frisland preserved by Purchas* in which are delineated several towns and cities; the two islands of Iloso and Ledovo are laid down to the westward of it, and another called Stromio to the eastward.

In a map of the North Seas prefixed to an anonymous account of Greenland, in Churchill's Collection we find Frisland laid down in the latitude 62°, between Iceland and Greenland.

We have then no reason to doubt the existence of these islands as late as the beginning of the last century; at what time they disappeared is uncertain, but that their place has since been occupied by a shoal, we have also credible testimony.

The appearance and disappearance of islands in the northern sea is no uncommon thing. Besides former events of this kind there is one very recent. In the year 1783, by means of a volcanic eruption, two islands were produced in the sea near the S. E. coast of Iceland. One was supposed to be so permanent, that the King

^{*} Vol. iv, p. 6251

⁺ Vol. ii, p. 378.

King of Denmark sent and took formal posfession of it as part of his dominions; but the Ocean, paying no regard to the territorial claim of a mortal sovereign, has since reabsorbed it in his watery bosom.**

These reasons incline me to believe that Dr. Forster's first opinion was well founded,

as far as it respects Frisland.

He supposes Porland to be the cluster of islands called Faro. But Porland is said to lie south; of Frisland; whereas the Faro Islands lie northwest of Orkney, which he supposes to be Frisland. The learned Doctor, who is in general very accurate, was not aware of this inconsistency.

In the account which Hakluyt has given of Martin Frobisher's third voyage, we find that one of his ships, the Buss of Bridgewater, in her return sell in with land, 50 leagues S. E. of Frisland "which (it is said) was never found before" the southernmost part of which lay in latitude 57°½. Along the coast of this land, which they judged to extend 25 leagues, they sailed for three days. The existence of

* See a new Geographical Grammar, by a Society in Edinburgh, published by Alexander Kincaid. Vol. 1, p. 123.

⁺ Northern Voyages, p. 207.

[‡] ibid, p. 180.

[§] Hakluyt, vol. iii, p. 77, 93.

nal pofbut the ial claim orbed it

eve that founded,

luster of is said the Faro he sup-Doctor, was not

as given we find gewater, ues S.E. as never of which of this leagues, Stence of this v in Edin-23.

180.

this land, Dr. Forster seems to doubt; but yet allows that " if it was then really discovered it must have sunk afterwards into the sea, as it has never been seen again; or else these navigators must have been mistaken in their. reckoning."

If such an island or cluster of islands did exist in the situation described by Frobisher, it might be the Porland of Zeno; for the fouthernmost part of Frisland lay in the latitude of 60° 1/2; the fouthernmost part of this land in 57° in a direction S. E. from it. It was probably called Buss, by the English, from the name of Frobisher's vessel which discovered it.

The only proof which can now be produced of this fact must be the actual existence of rocks and shoals in or near the same place. Of this, it is happily in my power to produce the evidence of two experienced shipmasters, of incontestible veracity, now living. first is Isaac Smith of Malden, near Boston, from whose log book I have made the following extract. "In a voyage from Petersburg to Boston, in the ship Thomas and Sarah, belonging to Thomas Ruffell, Esq. of Boston, Merchant, Thursday, August 11, 1785, course

W. N. W.

W. N. W. wind W. S. W. At 4 A. M. discovered a large rock a head, which for some time we took to be a ship under close reefed topfail. At 7, being within two miles, faw breakers under our lee, on which account wore ship. There are breakers in two places bearing S. E; one a mile, the other two miles from the rock. It lies in lat. 57° 38'; longitude West from London 13° 36'; and may be discovered five leagues off. We sounded and had 56 fathom. The rock appears to be about 100 yards in circumference and 50 feet above water. It makes like a hay stack, black below and white on the top." The other is Nathaniel Goodwin, of Boston, who, in his homeward passage from Amsterdam, on the 15th of August 1793, saw the same rock. According to his observation, (which however on that day was a little dubious) it lies in lat. 57° 48' and lon. 13° 46'. He passed within two miles of it to the fouthward and faw breakers to the northward of it. Its appearance he describes in the same manner with Smith.

From these authorities I am strongly inclined to believe that the shoal denominated "the sunken land of Buss" is either a

part

A. M.

reefed

s, faw

ccount places

miles

: lon-

nd may

led and

about

above

ck be-

other is

in his

on the

rock.

owever

in lat.

within

nd faw

ppear-

with

ly in-

minat-

ther a

art

part of the ancient Frisland or of some island in its neighbourhood; and that the rock and ledges seen by Smith and Goodwin, belonged to the cluster once called Porland. If these conclusions be admitted, there can be no suspicion of siction in the story of Zeno, as far as it respects Prince Zichmni, and his expeditions. Shetland may then well enough agree with Estland, which is described by Hakluyt as lying "between Frisland and Norway."*

The only place which in Zeno's relation is called by the same name, by which it is now known, is Iceland; though there can be no doubt that Engroenland, or Engroveland, is the same with Greenland; where, according to Crantz, there was once a church dedicated to St. Thomas, and situate near a volcano and a hot spring.

But the question is, where shall we find Estotiland? Dr. Forster is positive that "it cannot be any other country, than Winland (discovered in 1001) where the Normans made a settlement." The Latin books seen there by the sisherman, he supposes to have been the library of Eric, Bishop of Greenland, who went thither in the twelfth century to

convert

^{*} Vol. iii, p. 122.

⁺ Crantz's hist. of Greenland, vol. ii, p. 265. Purchas, vol. iv, p. 651.

convert his countrymen. He is also of opinion that this fisherman had the use of the magnetic needle which began to be known in Europe about the year 1302, before the time of the Zenos. He also thinks that the country called Drogio is the same with Florida.

In some of the old maps, particularly in Sanson's French Atlas, the name Estotiland is marked on the country of Labrador; but the pompous description of it by the fisherman, whether it be Labrador or Newsoundland, exceeds all the bounds of credibility, and abuses even the licence of a traveller. The atmost extent of Zichmni's expedition, in consequence of the fisherman's report, could not be any farther westward than Greenland, to which his description well agrees. The original inhabitants were short of stature, half wild and lived in caverns; and between the years 1380 and 1384 they had extirpated the Normans and the monks of St. Thomas.

The discovery of Estotiland must therefore rest on the report of the sisherman; but the description of it, of Drogio, and the Country S. W. of Drogio must be ranked in the sabulous history of America; and would probably

bably have been long fince forgotten, if Christopher Columbus had not made his grand discovery; from the merit of which, his rivals and the enemies of the Spanish nation have uniformly endeavoured to detract.

a delication can be a new to the

and the state of t

and refrance to the second

 v_{i1} , v_{i1} , v_{i2} , v_{i3} , v_{i4}

IV CHRISTOPHER

 F_3

fithe finin the the

with

ly in tiland but hiheround-

bility, veller. litíon, could nland,

The e, half n the

d the

refore t the Counin the

l proly

IV. CHRISTOPHER COLUMBUS.

THE adventures which have been already spoken of were more the result of accident than design; we are now entering on one, founded in science and conducted by judgment; an adventure, which whether we regard its conception, its execution, or its consequences, will always resect the highest honour on him, who projected it.

About the middle of the fifteenth century, when the Portuguese under the conduct of Prince Henry, and afterward of King John II. were pushing their discoveries along the western shore of Africa, to find a passage by the fouth to India; a genius arose, whose memory has been preserved with veneration in the pages of history, as the instrument of enlarging the region of science and commerce, beyond any of his predecessors. CHRISTOPHER CO-LUMBUS, a native of the Republic of Genoa, was born in the year 1447, and at the age of fourteen entered on a feafaring life, as the proper fphere, in which his vigorous mind was destined to perform exploits which should

US.

n al-

acci-

ig on judg-

e re-

con-

hon-

atury,

ct of

wef-

v the

mory

pages g the

d any

CO-

at the

orous

vhich

d

should astonish mankind.* He was educated in the sciences of Geometry and Astronomy, which form the basis of navigation; and he was well versed in Cosmography, History and Philosophy. His active and enterprising genius, though it enabled him to comprehend the old systems, yet would not suffer him to rest in their decisions, however sanctified by time or by venerable names; but determined to examine them by actual experiment, he first visited the seas within the polar circle, and afterward those parts of Africa, which the Portuguese had discovered, as far as the coast of Guinea; and by the time that he had attained the age of thirty seven, he had from his own experience received the fullest conviction, that the opinion of the ancients respecting the torrid and frigid zones was void of any just foundation.

When an old-system is found erroneous in one point, it is natural to suspect it of farther imperfections; and when one difficulty is overcome, others appear less formidable. Such was the case with Columbus; and his views were accelerated by an incident, which threat-

ened '

Herrera's Hift. Amer. vol. i.

^{*} Life of Columbus by his fon Ferdinand, Chap. 4.—See vol. ii. of Churchill's Collection of Voyages.

ened to put an end to his life. During one of his voyages, the ship in which he sailed took fire, in an engagement with a Venetian galley, and the crew were obliged to leap into the sea, to avoid perishing in the slames. In this extremity, Columbus, by the help of a sloating oar, swam upwards of two leagues to the coast of Portugal near Lisbon, and met with a welcome reception from many of his countrymen who were settled there.

At Lisbon, he married the daughter of Perestrello, an old seaman, who had been concerned in the discovery of Porto Santo and Madeira; from whose journals and charts, he received the highest entertainment. Pursuing his inquiries in Geography, and observing what slow progress the Portuguese made in their attempts to find a way round Africa to India, "he began to reslect that as the Portuguese travelled so far southward, it were no less proper to sail westward," and that

It must here be remembered, that India was in part known to the ancients, and that its rich and useful productions had for many centuries been conveyed into Europe, either

it was reasonable to expect to find the desired

land in that direction.

by caravans through the defarts of Syria and Arabia; or by the way of the Red Sea, through Egypt, into the Mediterrancan.* This lucrative commerce had been successively engrossed by the Phenicians, the Hebrews. the Egyptians, the Assyrians, the Palmyrenes. the Arabians, the Genoese and the Venetians. The Portuguese were then seeking it by attempting the circumnavigation of Africa; and their expectation of finding it in that direction was grounded on ancient historical traditions, that a voyage had been formerly made by the orders of Necho King of Egypt. from the Red Sea, round the southern part of Africa to the straits of Hercules; and that the same route had been traversed by Hanno the Carthaginian, by Eudoxus the Egyptian, and others. The Portuguese had confumed about half a century in making various attemps, and had advanced no farther. on the western coast of Africa, than just to cross the Equator, when Columbus conceived his great design of finding India in the west.

The causes which led him to entertain this idea are distinguished by his son, the writer of his life, into these three; "natural reason, the

* Robertson's India. Bruce's Travels.

Venetian eap into les, In lp of a lagues to la met of his lagues of his

ing one

e failed

E W.

en connto and charts,

Africa as the it were ad that

observ-

defired India

d that many

either by the authority of writers, and the testimony of sailors."

By the help of "reason," he argued in this manner: That the earth and sea composed one globe or sphere. This was known by observing the shadow of the earth in lunar eclipses. Hence he concluded that it might be travelled over from east to west, or from It had been explored to the east west to east. by fome European travellers as far as Cipango, or Japan; and as far westward as the Azores or Western Islands. The remaining space. though now known to be more than half, he supposed to be but one third part of the circumference of the globe. If this space were an open sea, he imagined it might be easily failed over; and if there were any land extending eastwardly beyond the known limits of Asia, he supposed that it must be nearer to Spain by the west, than by the east. For, it was then a received opinion that the continent and islands of India extended over one third part of the circumference of the globe; that another third part was comprehended between India and the western shore of Spain; therefore it was concluded, that the eastern part of India must be as near to Spain

ed in this composed known by in lunar it might or from o the east Cipango, e Azores ing space. half, he the cirpace were be easily d extendimits of nearer to For, it e contiover one e globe :

rehended

shore of

that the

o Spain


as

timony of

as the western part. This opinion though now known to be erroneous, yet being then admitted as true, made it appear to Columbus very easy and practicable to discover India in the west. He hoped also that between Spain and India, in that direction, ther found fome islands; by the help as resting places in his voyage, better pursue his main design. The bability of the existence of land in that Ocean, he argued, partly from the opinion of philosophers, that there was more land than sea on the furface of the globe; and partly from the necessity of a counterpoile in the west, for the immense quantity of land which was known to be in the east.

Another source, from which he drew his conclusion, was, "the authority of learned men," who had affirmed the possibility of sailing from the western coast of Spain, to the eastern bounds of India. Some of the ancient Geographers had admitted this for truth, and one of them* had affirmed that forty days were sufficient to perform this navigation. These authorities fell in with the theory which Columbus had formed; and having, as early as 1474, communicated his ideas in writing

^{*} Pliny.



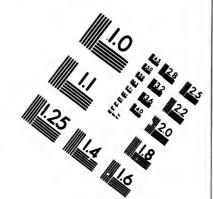
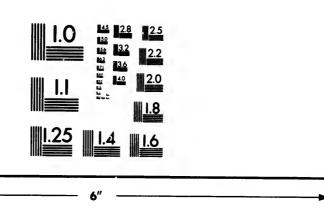


IMAGE EVALUATION TEST TARGET (MT-3)



STATE OF THE SERVICE OF THE SERVICE

Photographic Sciences Corporation

23 WEST MAIN STREET WEBSTER, N.Y. 14580 (716) 872-4503





writing, to Paul a learned physician of Florence, he received from him letters of that date, confirming his opinion and encouraging his defign; accompanied with a chart, in which Paul had laid down the city of Quifay (fupposed to be the capital of China) but little more than two thousand leagues westward from Lisbon, which in fact is but half distance. Thus, by arguing from true principles, and by indulging conjectures partly well founded and partly erroneous, Columbus was led to the execution of a plan, bold in its conception, and, to his view, easily practicable; for great minds overlook intermediate obstacles, which men of fmaller views magnify into insuperable difficulties.

The third ground on which he formed his idea was "the testimony of mariners;" a class of men who at that time, and in that imperfect state of science, were too prone to mix stable with fact; and were often missed by appearances, which they could not solve. In the sea, between Madeira and the Western Islands, pieces of carved wood and large joints of cane had been discovered, which were supposed to be brought by westerly winds. Branches of pine trees, a covered canoe, and two hu-

hat date, ging his which which ay (suput little westward half te e prini partly lumbus ld in its ticable; cobstamagnify

ned his
a class
imperto mix
sted by
ve. In
Western
e joints
re supBranchwo hunan

man bodies of a complexion different from the Europeans and Africans had been found on the shores of these islands. Some navigators had affirmed, that they had feen islands not more than an hundred leagues westward from the Azores. There was a tradition, that when Spain was conquered by the Moora in the eighth century, feven Bishops, who were exiled from their country, had built feven cities and churches, on an island called Antilla; which was supposed to be not more than two hundred leagues west of the Canaries and it was faid that a Portuguese ship had once discovered this island, but could never find it again. These stories, partly true and partly fabulous, had their effect on the mind of Columbus. He believed that islands were were to be found, westward of the Azores and Canaries; though according to his theory, they were at a greater distance than any of his contemporaries had imagined. His candour led him to adopt an opinion from Pliny refpecting floating islands, by the help of which he accounted for the appearances related to him, by his marine brethren. It is not improbable that the large islands of floating ice, driven from the Polar Seas to the fouthward;

or the Fog Banks, which form many fingular appearances refembling land and trees, might have been the true foundation of this opinion and of these reports.*

services that was much pasted but Itali

The following account of a curious deception, extracted from the Gentleman's Magazine, may elucidate the above observations.

"March 4, 1748—9, at two in the afternoon, made land which bore N. E. feven leagues distance by estimation: at five tacked, being about three leagues from faid island, wind E. S. E. latitude by observation 49° 40'; longitude 24° 30', from the Lizard. This island stretches N. W. and S. E. about 5 leagues long, and 9 miles wide. On the south side sine valleys and a great number of birds.

March 5, faid illand bore N. three leagues, N. W. a reef of rocks three miles. This day a ship's mast came along side. On the fouth point of said island is a small marshy island."

"A copy of my journal on board the snow St. Paul, of London, bound from South Carolina to London.

William Otton, Commander."

P. S. Captain Otton thought he few a tent on the island, and would have gone affore, but had unf ately stove his boat some time before.

"Commodore Rodney is commissioned to go in quest of an island, which, according to the report of a master of a ship, and some others, on examination before the Lords of the Admiralty, lies about 50°, N. and about 300 leagues west of England. Capt. Murdock Mackenzie, an excellent mathematician, and author of the sea charts of the Orkney and Lewis islands, attends him in the Culloden, sloop, to bring back an account of what discoveries he may make. As this island lies out of the track of the trade to America, it is supposed to have been missed by navigators to our colonies, though marked in some Dutch maps. If the Commodore discovers it, he is to take possession of it by the name of Rodney's island."

"Friday

fingui trees, of this

i Ital

acted from fervations. and which we tacked, E. latitude zard. This ng, and 9 number of

a reef of fide. On

f London,

ander." fland, and boat fome

define and admiralty, d. Capt. author of him in the coveries he e, trade to ors to our the Command of

riday

. It is not pretended that Columbus was the only person of his age who had acquired these ideas of the form, dimensions and balancing of the globe; but he was one of the few who had begun to think for themselves, and he had a genius of that kind, which makes use of speculation and reasoning only as excitements to action. He was not a closet projector, but an enterprising adventurer; and having established his theory on principles, he was determined to exert himself to the utmost, to demonstrate its truth by experiment. But deeming the enterprise too great to be undertaken by any but a sovereign state, he first applied (as it is said) to the Republic of Genoa, by whom his project was treated as visionary.* He then proposed his plan to Tohn

"Friday, April 10, 1752, Commodore Rodney arrived at Woolwich; he had been cruifing ten days in quest of an island, and the men at the top-mast-head were more than once deceived with what the sailors call fog-banks. About the 6th or 7th day the crew observed branches of trees with their leaves on, and slights of gulls, and pieces of shipwreck, which are generally regarded as certain signs of an adjacent shore, but could not discover any." Gent. Mag. for 1751, p. 235. for 1752, p. 88, 189.

N. B. The island marked in the Dutch maps, could not have been mistaken for this imaginary island, being but a single rock. It is the same that is described in the life of Zeno. Page 82.

This is faid on the authority of Herrera the royal Spanish historian; Ferdinando Columbus, in the life of his father, fays nething

John H. King of Portugal, who, though a Prince of good understanding and of an enterprising disposition, yet was so deeply engaged in profecuting discoveries on the African coast with a view to find a way to India round that continent; and had been at so vast an expenfo without any confiderable fuccess, that he had no inclination to accept the terms which Columbus proposed. Influenced however by the advice of Calzadilla, a favourite courtier, he privately gave orders to a ship, bound to the islands of Cape de Verd, to attempt a discovery in the west; but through ignorance and want of enterprise, the navigators, after wandering for some time in the ocean and making no discovery, reached their destined port and turned the project of Columbus into dicule.

Disgusted with this base artifice, he quitted Portugal, and went to Ferdinand, King of Spain, having previously sent his brother to England to solicit the patronage of Henry VII. But being taken by pirates, and detained several years in captivity, Bartholomew had it not in his power to reveal his project to Henry.

sothing of its but represents his application to the King of Pornight as the first, and gives this reason for it, "because he lived under him." Henry, till Christopher Columbus had succeeded in Spain. Before this could be accomplished, he had various obstacles to fermount; and it was not till after seven years of painful solicitation that he obtained his request.

cn-

gag-

rican

bauo

ex-

that

erms

10W-

ourite

ship,

o at-

ough

viga-

he o-

their

Co-

uitted

ng of

er to

Henry

etain-

v had

Et to

Bysoil

The objections made to the proposal of Columbus, by the most learned men in Spain. to whom the confideration of it was referred. will give us some idea of the state of geographical science at that time. One objection was. How should he know more than all the wife men and skilful failors who had existed fince the creation? Another was the authority of Seneca, who had doubted whether it were possible to navigate the ocean at any great distance from the shore; but admitting that it were navigable, they imagined, that three years would be required to perform the voyage, which Columbus proposed. A third was, that if a thip thould fail westward on a round globe, the would necessarily go down, on the appointe fide, and then it would be impossible to return, because it would be like elimbing up a hill, which no thip could do with the strongest wind. A fourth objection was grounded on a book of St. Augustine,

C

in which he had expressed his doubt of the existence of antipodes and the possibility of going from one hemisphere to the other. As the writings of this Holy Father had received the sanction of the Church, to contradict him was deemed heresy.

For such reasons, and by such reasoners, the proposal of Columbus was at first rejected; but by the influence of John Perez, a Spanish Priest, and Lewis Santangel, an officer of the King's houshold, Queen Isabella was persuaded to listen to his solicitation, and after he had been twice repulsed, to recal him to Court; when she offered to pawn her jewels to defray the expense of the equipment, amounting to no more than 2500 crowns; which sum was advanced by Santangel, and the Queen's jewels were saved. Thus, to the generous decision of a female mind, we owe the discovery of America.

The conditions stipulated between Ferdinand and Isabella on the one part, and Conumbus on the other part, were these: "That he, his heirs and successors, should hold the office of Admiral in all those Islands and Continents which he should discover; that he should be Viceroy and Governor of the same, with

with power of nominating three associates, of whom their majesties should appoint one. That he should have one tenth part of the neat proceeds of all the gold, and silver, precious stones, spice and other merchandise which should be found; that he, or a deputy of his own appointing, should decide all controversies respecting the trade; that he should be at one eighth part of the expense of equipping the first sleet, and should receive one eighth part of the profits."

The necessary preparations being made, and a year's provision laid in, on the 3d of August, 1492, Columbus sailed from Palos, a port of Spain, on the Mediterranean, with three vessels, one of which was called a carrack, and the other two, caravels; having on board, the whole, ninety men. Having passed through the straits of Gibraltar, in arrived at the Canaries, on the 12th of the same month; where he was detained in resitting one of the caravels, and taking in wood and water, till the 6th of September, when he sailed west-ward on his voyage of discovery.

This voyage, which now is confidered as an easy and pleasant run, between the latitudes.

G 2 C That I had to of

y of As ived him

the

the cted; anish of the suad-

m to vels to ount-which d the

Ferdil Co-That ld the l Connat he fame,

th

e owe

^{*} A carrack was a vessel with a deck; a caravel had none.

of 20 and 30 degrees, with a trade wind, was then the boldest attempt which had even been made, and filled the minds of the best seamen with apprehension. They were going directly from home, and from all hope of relief, if any accident should befal them. No friendly port nor human being was known to be in that direction. Every bird which flew in the air, every fish which appeared in the sea, and every weed which floated on its furface, was regarded with the most minute attention, as if the fate of the voyage depended on it. A phenomenon which had never before been observed struck them with terror. The magnetic needle appeared to vary from the pole: They began to apprehend that their compass would prove an unfaithful guide; and the trade wind, which wafted them along with its friendly wings, they feared would obstruct their return.

To be twenty days at sea, without sight of land, was what the boldest mariner had never before attempted. At the expiration of that time the impatient sailors began to talk of throwing their commander into the ocean, and returning home. Their murmurs reached his ears; but his active mind was never at a loss

a loss for expedients, even in the greatest extremity. By soothing, flattery, and artifice,
by inventing reasons for every uncommon appearance, by promising rewards to the obedient, and a gratuity to him who should first discover land, in addition to what the King had
ordered; and by deceiving them in the ship's
reckoning, he kept them on their course for
sixteen days longer. In the night of the 11th
of October, he himself saw a light, which
seemed to be on shore, and in the morning of
the 12th, they had the joyful sight of land,
which proved to be the island of Guanahana,
one of the cluster called Bahamas, in the 25th
degree of north latitude.

Thus in the space of thirty six days, and in the 45th year of his age, Columbus completed a voyage which he had spent twenty years in projecting and executing; a voyage which opened to the Europeans a new world; which gave a new turn to their thoughts, to their spirit of enterprise and of commerce; which enlarged the empire of Spain, and stamped with immortality the name of Columbus.

After spending several months in sailing from one island to another in that wast archipelago, which, from the mistakes of the age

G 3

received

*

acher at ofs

en

£-:

iÉ

ylk

in

the and

was

. 25

een

ag-

ole:

the

with

rust

1300

nt of

ever that

k of

cean,

received the name of the West-Indies. Columbus returned to Spain with the two smaller vessels, (the larger having been wrecked on the island of Hispaniola) leaving behind him a colony of thirty nine men, furnished with a year's provision, and lodged in a fort which had been built of the timber faved from the wreck. During his passage he met with a violent tempest which threatened him with destruction. In this extremity, he gave an admirable proof of his calmness and forefight. He wrote on parchment an account of his discoveries, wrapped it in a piece of oiled cloth, and inclosed it in a cake of wax, which he put into a tight calk and threw into the fea. Another parchment, secured in the same manner, he placed on the stern, that if the ship should fink, the cask might float, and possibly one or the other might be driven on shore, or taken up at sea by some future navigator. But this precaution proved fruitles. He arrived fafe in Spain, in March, 1493, and was received with the honours due to his merit.

The account which Columbus gave of his new discoveries, the specimens of gold and other valuable productions, and the sight of

the

ler

on

im

h a

ich

the

ha

ith

an

ht.

his

iled

ich

the

amo

the

and

on

avi-

less.

193.

his

his

and

of

the natives which he carried from the West-Indies to Spain, were so pleasing that the court determined on another expedition. But first it was necessary to obtain the sanction of the Pope, who readily granted it; and by an imaginary line, drawn from pole to pole, at the distance of one hundred leagues westward of the Azores, he divided between the crowns of Spain and Portugal, all the new countries already discovered or to be discove ered; giving the western part to the former, and the eastern to the latter. No provision however was made, in case that they should meet, and their claims should interfere on the opposite side of the globe. The bull, containing this famous but imperfect line of demarkation, was figned by Alexander VI. on the fecond day of May, 1493; and on the 28th of the same month, the King and Queen of Spain, by a written instrument, explained and confirmed the privileges and powers which they had before granted to Columbus, making the office of Viceroy and Governor. of the Indies hereditary in his family. On the 27th of September following, he failed from Cadiz, with a fleet of seventeen ships, great and small, well furnished with all neces-G.4

faries for the voyage; and having on board a 500 people, with horses, cattle, and implements to establish plantations.

On Sunday the third of November, he difcovered an island, to which, in honour of the day, he gave the name of Dominica. Afterward he discovered in succession other islands, which he called Marigalante, Guadaloupe, Montserrat, Redonda, Antigua, St. Martin's, St. Ursula, and St. John. On the 12th of November he came to Navidad, on the North side of Hispaniola, where he had built his fort, and left his colony; but he had the mortification to find, that the people were all dead, and that the fort had been destroyed.

The account given by the natives, of the loss of the colony, was, that they fell into discord among themselves, on the usual subjects of controversy, women and gold; that having provoked a chief, whose name was Canaubo, he came against them with a superior force, and destroyed them; that some of the natives, in attempting to defend them, had been killed, and others were then ill of their wounds; which, on inspection, appeared to have been made with Indian weapons.

Columbus prudently forbore to make any critical inquiry into the matter; but hafted

pard : ple-1300 330 difthe fternds. upe, in's, th of orth his the 1. 10 the difjects ving ubo. orce,: ives, killnds; been

any afted to establish another colony, in a more eligible fituation, to the castward; which he called Isabella, after his royal patronels while had many difficulties to contend with befides those which unavoidably attend undertakings of fuch novelty and magnitude in Nature indeed was bountiful: the foil and climate produced vegetation, with a rapidity to which the Spaniards had not been accustomed. From wheat fown at the end of January, full cars were gathered at the end of March. The stones of fruit, the slips of vines and the joints of fugar cane sprouted in seven days, and many other feeds in half the time. an encouraging prospect; but the flow operations of agriculture did not meet the views of languine adventurers." The numerous followers of Columbus, some of whom were of the best families in Spain, had conceived hopes of fuddenly enriching themselves, by the precious metals of those new regions; and were not disposed, to listen to his recommendations of patience and industry, in cultivating the earth. The natives were displeased with the licentiousness of their new neighbours; who endeavoured to keep them in awe by a difplay of force. The explosion of fire arms, and

and the fight of men mounted on horses, were at first, objects of terror; but use had rendered them less formidable. Columbus, overburdened with care and satigue, sell sick, and at his recovery, sound a mutiny among his men; which, by a due mixture of resolution and lenity, he had the address to quell. He then endeavoured to establish discipline among his own people, and to employ the natives in cutting roads through the woods. Whilst he was present, and able to attend to business, things went on so prosperously, that he thought he might safely proceed on his discoveries.

In his former voyage he had visited Cuba; but was uncertain whether it were an island or a part of some continent. He therefore passed over to its eastern extremity; and coasted its southern side, till he sound himself entangled among a vast number of small islands, which for their beauty and fertility he called the Garden of the Queen; but the dangerous rocks and shoals, which surrounded them, obliged him to stretch farther to the southward; by which means, he discovered the island of Jamaica; where he sound water and other refreshments for his men, who were almost

were

ender-

over-

k, and

g his

lution

He

imong

ilft he

finess.

at he

is dif-

Cuba:

island

erefore

coaft-

elf en-

flands,

called

gerous

them,

Couth-

d the

er and

were

ft

ives in

almost dead with famine. The hazard, fatigue and distress of this voyage, threw him into a lethargic disorder, from which he had just recovered, when he returned to his colorny and found it all in confusion; from the same causes which had proved destructive to the first.

In his absence, the licentiousness of the Spaniards had provoked several of the chiefs; four of whom had united to destroy them, and had actually commenced hostilities, in which twenty Spaniards were killed. Columbus collected his people, put them into the best order, and by a judicious combination of force and stratagem gained a decisive victory, to which the horses and dogs did not a little contribute.

At his return to Hispaniola, he had the pleasure of meeting his brother Bartholomew, whom he had not seen for several years, and whom he supposed to have been dead. Bartholomew was a man of equal knowledge, experience, bravery and prudence with himself. His patience had endured a severe trial in their long separation. He had many obstacles to surmount, before he could get to England and obtain access to the King. He was at Paris

Paris when he heard of the success of his brother's first enterprize; who had gone on the second, before Bartholomew could get to Spain. On his arrival there, and being introduced to the court, he was appointed to the command of three ships, which were defined to convey supplies to the colony; and he arrived whilst Christopher was absent on his voyage to Cuba and Jamaica. Columbus appointed his brother to command at Isabella, whilst he went into the interior part of the island, to perfect his conquest, and reduce the natives to subjection and tribute.

The Indians were to unused to collect gold dust, in such quantities as their conquerors demanded it, that they offered to plant the immense plains of Hispaniola, and pay an equivalent in corn. Columbus was struck with the magnanimity of the proposal; and in confequence, moderated the tribute. This did not satisfy the avarice of his fellow adventurers, who found means to complain of him to the King's ministers, for his negligence in acquiring the only commodity, which they thought deserved the name of riches. The Indians then desisted from planting their usual quantity of corn, and attempted to subsist chiefly

his

on

t to

tro

the

def-

id he

n his

sap

sella,

the

e the

gold

erors

t the

in e-

with

con-

did

entu-

him

rence

they

The

ufual

blift

chiefly on animal food. This experiment proved injurious to themselves as well as to their conquerors; and it was computed, that within four years, from the first discovery of the island, one third part of its inhabitants perished.

The complaints against Columbus so wrought on the jealous mind of King Ferdinand, that John Aguado, who was fent, in 1495, with supplies to the colony, had orders to act as a spy on his conduct. man behaved with so little discretion, as to feek matter of accusation, and give out threats against the Admiral. At the same time, the ships which he commanded, being destroyed by a hurricane, he had no means left to return: till Columbus, knowing that he had enemies at home and nothing to support him but his own merit, refolved to go to Spain, with two caravels; himself in one, and Aguado in the other. Having appointed proper persons to command the several forts; his brother Bartholomew to superintend the whole, and his brother James to be next in authority; he fet fail on the tenth of March 1496, and after a perilous and tedious voyage, in the tropical latitudes.

latitudes, arrived at Cadiz on the eleventh of

other valuable articles which he carried home, removed, in some measure, the prejudices which had been excited against him. But his enemies, though silent, were not idle; and in a court, where phlegm and languor proved a clog to the spirit of enterprize, they found it not difficult to obstruct his views; which, notwithstanding all discouragements, were still pointed to the discovery of a way to India by the west.

He now demanded eight ships, to carry supplies to his colony, and six to go on discovery. These demands were complied with, and he began his third voyage on the thirtieth of May 1498. He kept a course so far to the southward, that not only his men, but his provisions and water suffered greatly from excessive heat. The first land he made after leaving the Isles of Cape de Verd, was a large island which he named Trinidad, from its appearance in the form of three mountains. He then passed through a narrow strait and whirl-pool into the gulf of Paria; where, observing the tide to be rapid, and the water brack-iss.

western and southern sides of the gulf, was part of a continent; and that the fresh water proceeded from some great rivers.

whiter than those of the islands. They had about their necks plates of gold and strings of pearl; which they readily exchanged for pieces of tin and brass, and little bells; and when they were questioned whence they obtained the gold and pearls, they pointed to the west.

The Admiral's provision not allowing him to stay long in this place; he passed again, through that dangerous strait, to which he gave the name of the Dragon's Mouth; and having satisfied himself, that the land on his left was a continent, he steered to the N. W; discovering Margarita and several other islands in his course; and on the thirtieth of August, arrived at the harbour of St. Domingo, in Hispaniola; to which place his brother had removed the colony in his absence, in consequence of a plan preconcerted between them.

Wearied with incessant care and watching, in this dangerous voyage, he hoped now to enjoy repose; instead of which he found his colony much reduced by deaths; many of

the

i, of

and me, lices But

ile; guor they ws;

way

difvith, hirar to

exafter arge ap-

He hirlervick-

the furvivors fick, with a disease, the peculiar confequence of their debauchery; and a large number of them in actual rebellion. They had formed themselves into a body; they had gained over many of the Indians, under pretence of protecting them; and they had retired to a distant part of the island, which prove ed a resort for the seditious and discontented. Their commander was Francis Roldan, who had been Chief Justice of the colony; and their number was fo confiderable, that Columbus could not command a force sufficient to subdue · them. He therefore entered into a negociation; by offering a pardon to those who would submit, and liberty of returning to Spain to those who defired it. These offers, however impolitic, proved successful. Roldan himself accepted them, and persuaded others to do the same : then, being restored to his office, he tried and condemned the refractory, some of whom were put to death. is and is a continue of the

An account of this mutiny was sent home to Spain by Columbus and another by Roldan. Each had their advocates at court, and the cause was heard by the King and Queen. Roldan and his men were accused of adultery, perjury, robbery, murder, and disturbing the

peace

CI

b

O

ge

cy

ad

C-

ir-

V-

ed:

ho

cit

ous

luc

on,

nitj.

vho

tic,

ted

1C ;

and

om

me ol-

and

eń.

ry;

peace of the whole island; whilst Columbus was charged with cruelty to individuals; aiming at independence, and engrossing the tribute. It was infinuated, that not being a native of Spain, he had no proper respect for the noble families, who had become adventurers; and that the debts due to them could not be recovered. It was suggested, that if some remedy were not speedily applied, there was danger that he would revolt, and join with some other Prince; and that to compass this design, he had concealed the real wealth of the colony, and prevented the conversion of the Indians to the Catholic faith.

These infinuations prevailed on the jealousy of Ferdinand, and even staggered the constancy of Isabella. They resolved to appoint a judge, who should examine facts on the spot; and if he should find the Admiral guilty, to supersed him. For this purpose they sent Francis Bovadilla, a man of noble rank, but whose poverty alone recommended him to the office. Furnished with these powers, he arrived at St. Domingo, when Columbus was absent; took lodgings in his house; invited accusers to appear against him; seized on his effects, and finally sent him and both

H

his

his brothers to Spain in three different ships, but all loaded with irons.

The master of the ship in which the Admiral sailed had so much respect for him, that, when he had got to sea, he offered to take off his setters; but Columbus nobly declared, that he would permit that honour to be done him, by none but his sovereign. In this humiliating confinement, he was delivered to Fonseca, Bishop of Badajos, who had been the chief instigator of all these rigorous proceedings, and to whom had been committed the affairs of the Indies.

Not content with robbing Columbus of his liberty, this prejudiced exclesiastic would have deprived him of his well earned reputation of having first discovered the new continent. With the accusations which Columbus had sent home against Roldan, he had transmitted an account of the discovery of the coast of Paria, which he justly supposed to be part of a continent. Ojeda, an active officer, who had sailed with Columbus in his second voyage, was at court when these dispatches arrived, and saw the draught of the discovery, with the specimens of gold and pearls, which the Admiral had sent home. Being a favourite

15.

13.

ral

at,

off

d.

ne

u

to

he

di

the

9-2 P 17

his

ave

of

nt.

had

ted

of

art

vho

by-

iv-

ith

the

itc

of Fonseea, he easily obtained leave to pursue. the discovery. Some merchants of Seville were prevailed upon to equip four hips; with which, in 1499, Ojeda followed the track of Columbus, and made land on the coast of Paria. Amerigo Vespucci, a Florentine merchant, well skilled in geography and navigation, accompanied Ojeda in this voyage; and by publishing the first book and chart, describing the new world, obtained the honour of having it called AMBRICA. This however did not happen till after the death of Columbus. Several other adventurers followed the same track, and all supposed that the continent which they had feen, was part of Indiana services for a state of the state of the

As foon as it was known, that Columbus was arrived at Cadiz, (Nov. 5, 1500) in the difgraceful situation abovementioned, the King and Queen, ashamed of the orders which they had given, commanded him to be released, and invited him to court, where they apologized for the misbehaviour of their new Governor. and not only promifed to recal him, but to restore to the Admiral all his effects. Columbus could not forget the ignominy. He preserved the fetters, hung them up in his

H 2

apartment,

apartment, and ordered them to be buried in his grave.

Instead of reinstating him in his government according to the original contract, the King and Queen sent Ovando, to Hispaniola, to supersede Bovadilla; and only indulged Columbus in pursuing his darling project, the discovery of India by the west, which he still hoped to accomplish. He sailed again from Cadiz, on the fourth of May, 1502; with sour vessels, carrying one hundred and forty men and boys; of which number were his brother Bartholomew and his son Ferdinand, the writer of his life.

In his passinge to the Caribbee islands, he found his largest vessel, of seventy tons, unsit for the service; and therefore went to St. Domingo, in hope of exchanging it for a better; and to seek shelter from a storm which he saw approaching. To his infinite surprize and mortification, Ovando would not admit him into the port. A sleet of the ships was then ready to sail for Spain, on the second which Roldan and Bovadilla were prisoners. Columbus informed Ovando, of the prognostics which he had observed, which Ovando disregarded, and the sleet sailed. Columbus then

laid

laid three of his vessels, under the lee of the shore; and, with great difficulty, rode out the tempest. His brother put to sea; and by his great naval skill saved the ship in which he sailed. Of the sleet bound to Spain, eighteen ships were lost, and in them perished Roldan and Bovadilla.

The enemies of Columbus gave out that he had raised this storm by the art of magic; and fuch was the ignorance of the age, that the story was believed: What contributed the more to its credit, was, that one of the worst ships of the fleet, on board of which were all the effects which had been faved from the ruined fortune of Columbus, was the first which arrived in Spain. The amount of these effects was four thousand pelos of gold, each of the value of eight shillings." The remark which Ferdinando Columbus makes on this event, so destructive to the accusers of his father. is, "I am fatisfied, it was the hand of Gop. who was pleased to infatuate them; that they might not hearken to good advice; for had they arrived in Spain, they had never been punished, as their crimes deserved; but rather favoured and preferred as being the Bishop's gentra abstracteletate. After

After this storm, and another which followed it, Columbus having collected his little squadron, sailed on discovery toward the continent; and, steering to the southwest, came to an island called Guanania, twelve leagues from the coast of Honduras; where he met with a large covered canoe, having on board feveral pieces of cotton cloth of divers colours, which the people faid they had brought from the westward. The men were armed with fwords of wood, in which sharp flints were strongly fixed. Their provision was maize and roots, and they used the berries of cocoa as money. When the Admiral inquired for gold, they pointed to the west, and when he asked for a strait by which he might pass through the land, they pointed to the east. From the specimens of coloured cloth, he imagined, that they had come from India; and he hoped to pass thither, by the strait which they described. Pursuing his course to the east and south, he was led to the gulf of Darien; and visited several harbours among which was one which he called Porto Bello; but he found no passage extending through the land. He then returned to the westward; and landed on the coast of Veragua; where the beauty and fertility of the country invited him to begin a plantation, which he called Belem; but the natives, a fierce and formidable race, deprived him of the honour of first establishing a colony on the continent, by killing some of his people and obliging him to retire with the others.

C

1

S

ď

e

P

n

1

al

t,

C

O

d

n

e

is

c

-5

0

g e

At fea, he met with tempestuous weather of long continuance; in which his ships were so shattered, that with the utmost difficulty he kept them above water, till he ran them ashore on the island of Jamaica. By his extraordinary address, he procured from the natives two of their largest canoes; in which two of his most faithful friends, Mendez and Fiesco, accompanied by some of his failors and a few Indians, embarked for Hifpaniola. After encountering the greatest difficulties, in their passage, they carried tidings of his misfortune to Ovando, and solicited his aid. The merciles wretch detained them eight months, without an answer; during which time, Columbus suffered the severest hardships, from the discontent of his company, and the want of provisions. By the hospitality of the natives, he at first received such supplies, as they were able to spare; but the

H4

long

long continuance of these guests had diminished their store, and the insolence of the mutineers gave a check to their friendship. In this extremity, the fertile invention of Columbus suggested an expedient which proved fuccessful. He knew that a total eclipse of the moon was at hand, which would be vifible in the evening. On the preceding day, he fent for the principal Indians, to speak with them, on a matter of the utmost importance. Being affembled, he directed his interpreter to tell them, that the Gop of heaven, whom he worshipped, was angry with them, for witholding provision from him, and would punish them with famine and pestilence; as a token of which, the moon would, in the evening, appear of an angry and bloody colour, Some of them received his speech with terror, and others with indifference; but when the moon rose, and the eclipse increased as she advanced from the horizon, they came in crowds, loaded with provision, and begged the Admiral to intercede with his Gon, for the removal of his anger. Columbus retired to his cabin; and when the eclipse began to go off, he came out and told them, that he had prayed to his God, and had received this answer; that

nin-

mu-In

Co-

oved

chof

vifi-

y, he

with

ance.

er to

m he

hold-

unith

tok-

even-

olour.

when

ed as

me in

d the

the

to his

off,

pray.-

wer;

at

that if they would be good for the future, and bring him provision as he should want. Gos would forgive them; and as a token of it, the moon would put on her usual brightness. They gave him thanks, and promised compliance; and whilst he remained on the island there was no more want of provision.

At the end of eight months, Ovando sent a small vessel to Jamaica, with a cask of wine, two flitches of bacon, and a letter of compliment and excuse, which the officer delivered; and without waiting for an answer, weighed his anchor the same evening and sailed back to Hispaniola. The men who adhered to Columbus and were with him on board the wrecks, wondered at the fudden departure of the veffel, by which they expected deliverance. Columbus, never at a loss for an evasion, told them that the caravel was too small to take the whole company, and he would not go without them. This fiction had the defired effect: those who adhered to him resumed their patience; but the mutineers became so insolent that it was necessary to subdue them by force. In the contest ten of them were killed. Porras, their leader, was made prisoner and the others escaped. Bartholomew Columbus

and

and two others of the Admiral's party were wounded, of whom one died.

The fugitives, having lost their leader, thought it bost to submit; and on the next day fent a petition to the Admiral, confessing their fault, and promiting fidelity. This promise they confirmed by an oath, of which the imprecation was fingular ; "they renounced, in case of failure, any absolution from Priest, Bishop, or Pope, at the time of their death; and all benefit from the facraments of the Church; confenting to be buried like heathens and infidels in the open field." The Admiral received their fubmission, provided that Porras should continue prisoner, and they would accept a commander of his appointment, as long as they should remain on the ifland.

At length a vessel, which Mendez had been permitted to buy, with the Admiral's money, at Hispaniola, came to Jamaica, and took them off. On their arrival at St. Domingo (August 13, 1504) Ovando affected great joy, and treated the Admiral with a show of respect; but he liberated Porras, and threatened with punishment the faithful adherents of Columbus. As soon as the vessel was re-

fitted,

1

133

F.

Xt:

g

is

ch

C-:

ma :

ir

of

ke:

he ed

cy

t-

he

ad .

l's

nd

0-

ed

W

t÷

e-...

fitted, the Admiral took leave of his treacherous hoft, and, with his brother, fon, and fervants, embarked for Spain. After a long and diffressing voyage, in which the ship lost her masts, he arrived at St. Lucar, in May

His patrone's Isabella had been dead about a year; and with her, had expired all the favour which he ever enjoyed in the Court of Ferdinand. Worn out with sickness and fatigue, disgusted with the infincerity of his Sovereign, and the haughtine's of his courtiers, Columbus lingered out a year in fruitless solicitation for his violated rights; till death relieved him from all his vexations. He died at Valadolid, on the twentieth of May, 1506, in the 59th year of his age; and was buried in the cathedral of Seville, with this inscription on his Tomb,

A Castilla ya Leon, Nuevo Mundo dio Colon,

Translated thus.

To Castile and Leon,

Columbus gave a new World.

In the life of this remarkable man there is no deficiency of any quality which can constitute

constitute a truly great character.* His genius was penetrating, and his judgment folid. He had acquired as much knowledge of the sciences as could be obtained at that day; and he corrected what he had learned. by his own observations. His constancy and patience were equal to the most hazardous undertakings. His fortitude furmounted many difficulties; and his invention extricated him out of many perplexities. His prudence enabled him to conceal or subdue his own infirmities; whilst he took advantage of the passions of others, adjusting his behaviour to his circumstances; temporizing, or acting with vigour, as the occasion required.

His fidelity to the ungrateful Prince, whom he served, and whose dominions he enlarged, must render him forever conspicuous as an example of justice; and his attachment to the Queen, by whose influence he was raised and supported, will always be a monument of his

gratitude.

To his other excellent qualities may be added his piety. He always entertained, and on proper

^{*} Some of these observations are taken from Dr. Campbell's account of European settlements in America, Vol. I. Chap. viii.

His

ent

dge

hat

ned.

ncy

ard-

int-

ex-

His

due

van-

his

riz-

fion

nom

ged,

an

the

and

his

add-

d on

obell's

. viii.

proper occasions expressed, a reverence for the Deity, and a firm confidence in his care and protection. In his declining days, the confolations of religion were his chief support; and his last words were, "Into thy hands, O Lord, I commend my spirit."

The perfecution and injustice which he suffered, may be traced up to the contract, which he insisted on, before he engaged in the plan of discovery. That a foreigner should attain so high a rank as to be Viceroy for life, and that the honour of an Admiral should be hereditary in his family, to the exclusion of all the nobles of Spain, was more than their pride and jealousy could endure; and they constantly endeavoured to depreciate his merit; the only soundation on which his honours were erected.

There is a story recorded by Peter Martyr, a contemporary historian, which exemplifies their malice, and his ingenuity in rising superior to it. After the death of the Queen, the nobility affected to infinuate, that his discoveries were more the result of accident and good fortune, than of any well concerted measures. One day at a public dinner, Columbus having borne much insulting raillery on that head,

at length called for an egg, and asked whether any of them could fet it upright on its little end. They all confessed it to be impossible. Columbus striking it gently, flatted the shell till it stood upright on the table. The company, with a disdainful fneer, cryed out, "Any body might have done it."-" Yes (faid Columbus) but none of you thought of it; fo I discovered the Indies, and now every pilot can steer the same course. Many things appear easy when once performed, though before, they were thought impossible. Remember the scoffs that were thrown at me, before I put my defign in execution. Then it was a dream, a chimera, a delution; now it is what any body might have done as well as I." When this story was told to Ferdinand, he could not but admire the grandeur of that spirit, which at the same time he was endeavouring to deprefs.

Writers of different countries have treated the character of Columbus according to their prejudices, either national or personal. It is surprising to observe, how these prejudices have descended; and that even at the distance of three centuries, there are some, who affect to deny him the virtues for which he was con-

spicuous,

n

h

to

11

). |1

1-

it,

id

fo

ot

ar

re,

er

I

8 2

hat I."

he

hat

RV-

ted

eir

is

ccs

hce

ect

spicuous, and the merit of originating a discovery, which is an honour to human reason. His humanity has been called in question, because he carried dogs to the West Indies, and employed them in extirpating the natives. The truth is, that in his fecond expedition he was accompanied by a number of gentlemen of the best families in Spain; and many more would have gone if it had been possible to accommodate them. These gentlemen carried with them "horses, asses and other beasts, which were of great use in a new plantation." The conflict which Columbus had with the natives was in confequence of the diforderly conduct of these Spaniards; who, in his abfence, had taken their goods, abused their women and committed other outrages, which the Indians could not endure, and therefore made war upon them. In this war he found his colony engaged, when he returned from his voyage to Cuba; and there was no way to end it, but by purfuing it with vigour. With two hundred Spaniards, of whom twenty were mounted on "horses followed by as many dogs," he encountered a numerous body of Indians, estimated at one hundred thousand, on a large plain. He divided his men into

two parties, and attacked them on two fides the noise of the fire arms, soon dispersed them, and the hories and dogs prevented them from rallying; and thus a complete victory was obtained. In this instance alone, were the dogs used against the natives. They naturally followed their masters into the field. and the horses to which they were accustomed; but to suppose that Columbus transported them to the West Indies, with a view to destroy the Indians, appears altogether idle, when it is confidered that the number is reckoned only at twenty. Excepting in this instance, where he was driven by necessity, there is no evidence, that he made war on the natives of the West Indies; on the contrary, he endeavoured as far as possible to treat them with justice and gentleness. The same cannot be faid of those who succeeded him.

Attempts have also been made to detract from his merit, as an original discoverer of the New World. The most successful candidate, who has been set up as a rival to him, is MARTIN BEHAIM of Nuremberg in Germany. His claim to a prior discovery has been so well contested, and the vanity of it so fully exposed by the late Dr. Robertson, that

[should

Pitit at Bi

tai G

lea

poi tha fan Kin tha poi cro ficu

And I she

affer

I should not have thought of adding anything to what he has written, had not a memoir appeared in the second volume of the Transactions of the American Philosophical Society at Philadelphia, in which the pretentions of Behaim are revived by M. Otto; who has produced some authorities which he had obtained from Nuremberg, an imperial city of Germany, and which appear to him, "to establish in the clearest manner a discovery of America anterior to that of Columbus."

It is conceded that Behaim was a man of learning and enterprise; that he was contemporary with Columbus, and was his friend; that he pursued the same studies and drew the same conclusions; that he was employed by King John II. in making discoveries; and, that he met with deserved honour for the important services which he rendered to the crown of Portugal. But, there are such dissipulties attending the story of his discovering America, as appear to me insuperable. These I shall state; together with some remarks on the authorities produced by M. Otto.

The first of his authorities contains several affertions which are contradicted by other his-

I

tories i

^{*} No. 35, p. 263.

tories; (1.) That Isabella, daughter of John, King of Portugal, reigned after the death of Philip, Duke of Burgundy, surnamed the Good. (2.) That to this lady, when regent of the Dutchy of Burgundy and Flanders, Behaim paid a visit in 1459. And (3.) that having informed her of his designs, he procured a vessel in which he made the discovery of the island of Fayal, in 1460.

It is true that Philip; Duke of Burgundy and Flanders, furnamed the Good, married Isabella the daughter of John I. King of Portugal; but Philip did not die till 1467, and was immediately succeeded by his son Charles, furnamed the Bold, then thirty four years of age. There could therefore have been no interregnum, nor female regent after the death of Philip; and if there had been, the time of Behaim's visit will not correspond with it; that being placed in 1459, eight years before the death of Philip. Such a mistake, in point of fact, and of chronology, is sufficient to induce a fuspicion that the "archives of Nuremberg" are too deficient in accuracy to be depended on as authorities.

With

[v

W

a

ing

Fa

 \mathbf{Dub}

in hermon from me a

^{*} Memoirs of Philip de Comines. Mezeray's and Henault's history of France. Collier's Dictionary.

With respect to the discovery of Fayal, in 1460, M. Otto acknowledges that it is "contrary to the received opinion;" and well he might; for the first of the Azores, St. Maria, was discovered in 1431; the second, St. Michael, in 1444; the third, Terceira, in 1445; and before 1449, the islands, St. George, Graciosa, Fayal and Pico, were known to the Portuguese. However true it may be that Behaim settled in the island of Fayal, and lived there twenty years; yet his claim to the discovery of it must have a better foundation than the "archives of Nuremberg," before it can be admitted.

The genuine account of the settlement of Fayal, and the interest which Behaim had in it, is thus related by Dr. Forster, a German author of much learning and good credit.

d

3,

of

10

h

of

1

re

in

at

of

to

lt's

"After the death of the infant Don Henry [which happened in 1463,] the island of Fayal was made a present of by [his sister] Isabella, Dutchess of Burgundy, to Jobst von Hurter, a native of Nuremberg. Hurter went in 1466, with a colony of more than 2000 Flemings of both sexes, to his property, the isle of Fayal. The Dutchess had provided the Flem-

^{*} Forster's history of voyages and discoveries, p. 256, 257, Dublin edition.

ish emigrants with all necessaries for two years, and the colony foon increased. About the vear 1486, Martin Behaim married a daughter of the Chevalier Jobst von Hurter, and had a fon by her named Martin.—Jobst von Hurter, and Martin Behaim, both natives of Nuremberg, were Lords of Fayal and Pico."*

The date of the supposed discovery of America, by Behaim, is placed by M. Otto, in 1484, eight years before the celebrated voyage of Columbus. In the same year we are told that Alonzo Sanchez de Huelva was driven by a storm to the westward for twenty nine days; and saw an island, of which at his return he gave information to Columbus. From both these supposed discoveries this conclufion is drawn, "That Columbus would never have thought of this expedition to America, had not Behaim gone there before him." Whether it be supposed that Behaim and Sanchez sailed in the same ship, or that they made a discovery of two different parts of America, in the same year, it is not easy to understand from the authorities produced; but

what

fa

ap

B

ha

ha

pr

W

op

^{*} Forster's history of voyages and discoveries, p. 257, 258, 259. + Garcilasso de la Vega's Royal commentaries. Preface. Purchas. vol. v, p. 1454.

what destroys the credibility of this plausible tale, is, that Columbus had formed his theory, and projected his voyage, at least ten years before; as appears by his correspondence with Paul, a learned physician of Florence, which bears date in 1474.* It is uncertain at what time Columbus first made his application to the King of Portugal, to fit him out for a western voyage; but it is certain that after a negociation with him on the subject, and after he had found out the secret and unsuccessful attempt, which had been made to anticipate a discovery; he quitted that kingdom in disgust, and went into Spain, in the latter end of the year 1484. The authority of these facts is unquestioned; and from them it fully appears, that a prior discovery of America, by Behaim or Sanchez, made in 1484, could not have been the foundation of the enterprise of Columbus.

M. Otto speaks of letters written by Behaim in 1486, in the German language, and preserved in the "archives of Nuremberg" which support this claim to a prior discovery. As these letters are not produced, no certain opinion can be formed concerning them; but

r

d

y

ut

ģ9•

ur-

I 3 from

^{*} Life, chap. viii.

from the date of the letters, and from the voyages which Behaim actually performed in the two preceding years, we may with great probability suppose, that they related to the discovery of Congo, in Africa; to which Behaim has an uncontroverted claim.

event, partly from the authorities cited by M. Otto; and partly from others.

Dr. Robertson places the discovery of Congo and Benin in 1483, and with him Dr. Forster agrees. The authors of the modern universal history* speak of two woyages to that coast; the first in 1484, the second in 1485; both of which were made by Diego Cam, + who is faid to have been one of the most expert sailors and of an enterprising genius. From the chronicle of Hartman Schedl. as quoted by M. Otto, we are informed, that Behaim failed with Cam, in these voyages, which are described in the following terms. These two, by the bounty of heaven, coasting along the fouthern ocean, and having croffed

..

-6

1

S. Service

p

110

W

h

-fe

· in

FI

tl

11 Nole xvi. p. 133, 135.

[†] Diego is the Spanish name of James, in Latin Jacobus, and in Portuguese, Jago. Cam is in Latin, Camus or Canus, and in . Spanish, Cano; these different names are found in different authors.

oreffed the equator, got into the other hemisphere; where, facing to the eastward, their Andows projected toward the fouth; and right hand no words could be more completely descriptive of a voyage from Portugal to Congo, as any person may be satisfied by, inspecting a map of Africa; but how could M. Otto imagine that the difcovery of America was accomplished in such a woyage as this? "Having finished this cruize (continues Schedl) in the space of 26 months, they returned to Portugal, with the loss of many of their feamen, by the violence of the climate. This latter circumstance also agrees very well with the colimate of the African coafter but Schedl lays not a word of the discovery of America.

M. Otto goes on to tell us withat the most positive proof of the great services rendered to the crown of Portugal by Behaim, is the recompense bestowed on him by King John II; who, in the most solemn manner, knighted him, in the presence of all his court." Then follows a particular detail of the ceremony of installation, as performed on the 18th of February, 1485, and M. Otto fairly owns that this was a reward for the discovery of Con-

ally contagn has the known finding goods

^{*} See Brookes' Gazetteer, Benin.

and the

go." Now let us bring the detached parts of the story together.

Behaim was knighted on the 18th of February, 148 5, for the discovery of Congo, in which he had been employed 26 months preceding; having within that time made two voyages thither, in company with Diego Cam. It will follow then that the whole of the preceding years, 1484 and 1483, were taken up in these two voyages. This agrees very well with the accounts of the discovery of Congo, in Robertson and Forster, and does not disagree with the modern universal history, as far as the year 1484 is concerned; which unfortunately is the year affigned for Behaim's difcovery of "that part of America called Brafil, and his failing even to the straits of Magel-

The only thing in M. Otto's memoir which bears any refemblance to a folution of this difficulty is this. "We may suppose that Behaim, engaged in an expedition to Congo, was driven by the winds to Fernambouc, and from thence by the currents toward the coast of Guiana." But suppositions without proof will avail little; and suppositions against proof will avail nothing. The

two voyages to Congo are admitted. The course is described; and the time is determined; and both these are directly opposed to the supposition of his being driven by winds and currents to America. For if he had been driven out of his course and had spent "several years in examining the American islands, and discovering the strait which bears the name of Magellan;" and if one of those years was the year 1484, then he could not have spent 26 months preceding February, 1485, in the discovery of Congo; but of this we have full and satisfactory evidence; the discovery of America therefore must be given up.

There is one thing further in this memoir which deserves a particular remark, and that is the reason assigned by M. Otto, for which the King of Portugal declined the proposal of Columbus to sail to India by the west. "The refusal of John II. is a proof of the knowledge which that politic prince had already procured, of the existence of a new continent, which offered him only barren lands, inhabited by unconquerable savages." This knowledge is supposed to have been derived from the discoveries made by Behaim. But, not to urge again the chronological difficulty with which

which this conjecture is embarrassed, I will take notice of two circumstances in the life of Columbus, which militate with this idea. The first is, that when Columbus had proposed a western voyage to King John, and he declined it, "The King, by the advice of one Doctor Calzadilla, refolved to fend a caravel privately, to attempt that which Columbus had proposed to him; because in case those countries were so discovered, he thought himfelf not obliged to bestow any great reward. Having speedily equipped a caravel, which was to carry supplies to the islands of Cabo Verde, he fent it that way which the Admiral proposed to go. But those whom he sent wanted the knowledge, constancy and spirit of the Admiral. After wandering many days upon the fea, they turned back to the islands of Cabo Verde, laughing at the undertaking, and faying it was impossible there should be any land in those feas."* entrans the state of the world fine

Afterward, "the King being sensible how faulty they were whom he had sent with the caravel, had a mind to restore the Admiral to his favour, and desired that he should renew the discourse of his enterprize; but not being

11

^{*} Life of Columbus, chap. xi.

Admiral was in getting away; he lost that good opportunity; the Admiral about the end of the year 1484, stole away privately out of Portugal for sear of being stopped by the King." This account does not agree with the sur position of a prior discovery.

which Columbus had with the people of Listbon, and the King of Portugal, on his return
from his first voyage. For it to happened
that Columbus on his return was by stress of
weather obliged to take shelter in the port of
Lisbon; and as foon as it was known that
he had come from the Indies, the people
throught and hear the news; so that the caravel would not contain them, Some of them
praising God for so great a happiness; others
storming that they had lost the discovery through
their King's incredulity:"

When the King fent for Columbus, the was doubtful what to do; but to take off all suspicion that he came from his conquests, the consented. At the interview, the King offered him all that he stood in need of for the service of their Catholic Majesties, though

he thought, that forasmuch as be had been a Captain in Portugal, that conquest belonged to him. To which the Admiral answered. that he knew of no fuch agreement, and that he had strictly observed his orders, which were not to go to the mines of Portugal, [the gold coast] nor to Guinea."* Had John II. heard of Behaim's voyage to a western continent, would he not have claimed it by priority of discovery, rather than by the commission which Columbus had formerly borne in his service? Had such a prior discovery been made, could it have been concealed from the people of Lisbon? And would they have been angry that their King had lost it by his incredulity? These circumstances appear to me to carry fufficient evidence, that no discovery of America prior to that of Columbus had come to the knowledge of the King of Portugal:

In answer to the question "Why are we searching the archives of an imperial city for the causes of an event, which took place in the western extremity of Europe?" M. Otto gives us to understand, that "from the four-teenth to the sixteenth centuries, the Germans

were

bu

in

all

th

ye A

do

fo

to

du

^{*} Life, chap. xli.

were the best geographers, the best historians and the most enlightened politicians." Not to detract from the merit of the German literati of those ages, I think we may give equal credit to a learned German author of the prefent age, Dr. John Reinhold Forster: who appears to have a thorough understanding of the claims not only of his own countrymen, but of others. In his indefatigable researches into the discoveries which have been made by all nations, though he has given due credit to the adventures of Behaim in Congo and Fayal, yet he has not faid one word of his visiting America; which he certainly would have done, if in his opinion there had been any foundation for it.

LETTERS from PAUL, a Physician of Florence, to CHRISTOPHER COLUMBUS, concerning the Discovery of the Indies.

LETTER I.

To CHRISTOPHER COLUMBUS, PAUL the Physician wisheth health.

I PERCEIVE your noble and earnest desire to sail to those parts where the spice is produced; and therefore in answer to a letter of yours, I fend you another letter, which fome days fince I wrote to a friend of mine, and servant to the King of Portugal, before the wars of Castile, in answer to another he wrote to me by his highness's order, upon this same account; and I send you another ses chart like that I sent him, which will satisfy your demands. The copy of the letter is this.

To FERDINAND MARTINEZ, canon of Lifbon, Paul the Physician wisheth health.

I AM very glad to hear of the familiarity you have with your most serene and magnificent King; and though I have very often discoursed concerning the short way there is from hence to the Indies, where the spice is produced, by sea, which I look upon to be fhorter than that you take by the coast of Guinea; yet you now tell me that his highness would have me make out and demonstrate it, so as it may be understood and put in prac-Therefore, though I could better how it him with a globe in my hand, and make him sensible of the figure of the world; yet I have resolved to render it more easy and intelligible, to show this way upon a chart, such as are used in navigation; and therefore I send

d

ſ

tl

one to his majesty, made and drawn with my own hand; wherein is fet down the utmost bounds of the west, from Ireland in the north, to the farthest part of Guinea, with all the islands that lie in the way. Opposite to which western coast is described the beginning of the Indies, with the islands and places whither you may go, and how far you may bend from the north pole toward the equinoctial, and for how long a time; that is, how many leagues you may fail, before you come to those places most fruitful in all forts of spice, jewels and precious stones. Do not wonder if I term that country, where the spice grows, west, that product being generally ascribed to the east; because those who shall sail westward will always find those places in the west; and they that travel by land eastward will ever find those places in the east. The strait lines that lie lengthways in the chart, shew the distance there is from west to east; the others cross them, shew the distance from north to fourh. I have also marked down in the faid chart, several places in India, where ships might put in upon any storm, or contrary winds, or any other accident unforeseen.

Moreover to give you full information of all those places which you are very desirous to

know;

know; you must understand, that none but traders live or reside in all those islands, and that there is as great number of ships and seafaring people with merchandise, as in any other part of the world; particularly in a most noble port called Zacton, where there are every year a hundred large ships of pepper, loaded and unloaded, besides many other ships that take in other spice.

This country is mighty populous, and there are many provinces and kingdoms, and innumerable cities under the dominion of a prince called the Kham, which name fignifies, King of Kings; who for the most part resides in the Province of Cathay. His predecessors were very desirous to have commerce and be in amity with Christians; and 200 years fince, sent ambassadors to the Pope; desiring him to send them many learned men and doctors to teach them our faith; but by reason of some obstacles the ambassadors met with, they returned back, without coming to Rome.

Besides, there came an ambassador to Pope Eugenius IV. who told him the great friendship there was between those princes, their people, and the Christians. I discoursed with him a long while upon the several matters of

the

la

Of

th

all

ab

pa

ph

1k

th

arı

in

25

is

bri

of

to

and

the grandeur of their royal structures, and of the greatness, length and breadth of their rivers. He told me many wonderful things of the multitude of towns and cities founded along the banks of the rivers; and that there were 200 cities upon one river only, with marble bridges over it, of a great length and breadth, and adorned with abundance of pil-This country deserves as well as any other to be discovered; and there may not only be great profit made there, and many things of value found, but also gold, filver, all forts of precious stones, and spices in abundance, which are not brought into our parts. And it is certain, that many wife men, philosophers, astrologers, and other persons skilled in all arts, and very ingenious, govern that mighty province, and command their armies.

From Lisbon directly westward, there are in the chart 26 spaces, each of which contains 250 miles, to the most noble and vast city of Quisay, which is 100 miles in compass, that is 35 leagues; in it there are ten marble bridges. The name signifies a heavenly city; of which, wonderful things are reported, as to the ingenuity of the people, the buildings

and the revenues. This space abovementioned is almost the third part of the globe. This city is in the province of Mango, bordering on that of Cathay, where the King for the most

part resides.

From the island Antilla, which you call the seven cities, and of which you have some knowledge, to the most noble island of Cipango are ten spaces, which make 2500 miles, or 225 leagues; which island abounds in gold, pearls and precious stones; and you must understand, they cover their temples and palaces with plates of pure gold. So that for want of knowing the way, all these things are hidden and concealed, and yet may be gone to with safety.

Much more might be faid, but having told you what is most material, and you being wise and judicious, I am satisfied there is nothing of it, but what you understand, and therefore I will not be more prolix. Thus much may serve to satisfy your curiosity, it being as much as the shortness of time and my business would permit me to say. So I remain most ready to satisfy and serve his highness to the utmost in all the commands he shall lay upon

me.

Florence, June 25, 1474.

LETTER

you fir ed de

the tru and can

by

grea

glo

form com and in the

and rich need

perf

great

LETTER II.

To CHRISTOPHER COLUMBUS, PAUL the Physician wisheth health.

I RECEIVED your letters with the things you fent me, which I shall take as a great favour, and commend your noble and ardent defire of sailing from east to west, as it is marked out in the chart I sent you, which would demonstrate itself better in the form of a globe.

I am glad it is well understood, and that the voyage laid down is not only possible but true, certain, honourable, very advantageous and most glorious among all Christians. cannot be perfect in the knowledge of it, but by experience and practice, as I have had in great measure, and by the solid and true information of worthy and wife men, who have come from those parts to this court of Rome; and from merchants who have traded long in those parts and are persons of good reputation. So that when the faid voyage is performed, it will be to powerful kingdoms, and to the most noble cities and provinces; rich and abounding in all things we stand in need of, particularly in all forts of spice in great quantities, and store of jewels.

K 2

This

This will moreover be grateful to those kings and princes, who are very desirous to converse and trade with Christians of these our countries, whether it be for some of them to become Christians, or else to have communication with the wise and ingenious men of these parts, as well in point of religion, as in all sciences, because of the extraordinary account they have of the kingdoms and government of these parts. For which reasons, and many more that might be alleged, I do not at all admire, that you who have a great heart, and all the Portuguese nation, which has ever had notable men in all undertakings, be earligerly bent upon performing this voyage.

v. IOHN

the second second second

Şai one bai

he

m

CI

n

in

th

tir lec co Le

cau

in

V. JOHN CABOT SEBASTIAN CABOT

THE economical disposition of Henry VII, King of England, induced him to preferve tranquillity in his dominions, which greatly contributed to the increase of commerce and manufactures; and to bring thither merchants from all parts of Europe. The Lombards and the Venetians were remarkably numerous; the former of whom had a street in London appropriated to them and called by their name.*

Among the Venetians resident there at that time was JOHN CABOT, a man perfectly skilled in all the sciences requisite to form an accomplished mariner. He had three sons, Lewis, SEBASTIAN and Sanctius, ‡ all of whom he educated in the same manner. Lewis and Sanctius became eminent men, and settled, the one at Genoa, the other at Venice. Of Sebastian a farther account will be given.

The famous discovery made by Columbus caused great admiration and much discourse.

[#] Ferster's northern Voyages, p. 266.

in the court of Henry, and among the merchants of England. To find a way to India by the west, had long been a problem with men of science as well as a desideratum in the mercantile interest. The way was then supposed to be opened; and the specimens of gold, which Columbus had brought home, excited the warmest desire of pursuing that discovery.

Cabot, by his knowledge of the globe, fupposed that a shorter way might be found from England to India, by the northwest, ing communicated his project to the King, it was favourably received; and on the fifth of March 1496, a commission was granted to "John Cabot, and his three fons, their heirs and deputies, giving them liberty to fail to all parts of east, west, and north, under the royal banners, and enfigns; to discover countries of the beathen, unknown to christians; to fet up the King's banners there; to occupy and possess as his subjects, such places as they could fubdue; giving them the rule and jurisdiction of the same, to be holden on condition of paying to the King, as often as they should arrive at Bristol, (at which place only they were permitted to arrive) in wares and merchandise, one fifth part of all their gains ;

with .

fi

cile

refr

with exemption from all customs and duties on such merchandise as should be brought from their discoveries."

After the granting of this commission, the King gave orders for fitting out two caravels for the purpose of the discovery. These were victualled at the public expense; and freighted by the merchants of London and Bristol, with coarse cloths and other articles of traffic. The whole company consisted of three hundred men.

With this equipment, in the beginning of May 1497, † John Cabot and his fon Sebaftian sailed from Bristol towards the northwest, till they reached the latitude of 58°; where meeting with floating ice, and the weather being severely cold, they altered their course to the southwest; not expecting to find any land, till they should arrive at Cathay, the northern part of China, from whence they intended to pass southward to India.

On

[†] There is no good account of this voyage written by any contemporary author. It is therefore collected from several who have set down facts without much order or precision. To reconcile their contradictions, and deduce conclusions from what they have related, requires much trouble; and leaves an uncertainty with respect to particular circumstances; though the principal facts are well ascertained.

On the 24th of June, very early in the morning, they were furprized with the fight of land; which, being the first that they had feen, they called Prima Vifta, The defcription of it is given in these words. The island which lieth out before the land, he called St. John, because it was discovered on the day of St. John, the Baptist. The inhabitants of this island wear beafts' skins. In their. wars, they use bows, arrows, pikes, darts, wooden clubs, and flings. The foil is barren in some places and yieldeth little fruit; but is full of white bears and stags, far greater than It yieldeth plenty of fish, and those very great, as feals and falmons. There are foles above a yard in length; but especially there is great abundance of that kind of fish which the favages call Bacalao. (Cod.) In the same island are hawks and eagles, as black as ravens; also partridges. The inhabitants had great plenty of copper,"+

This land is generally supposed to be some part of the island of Newsoundland; and Dr. Forster thinks that the name, Prima Vista, was afterward changed to Bona Vista, now the northern cape of Trinity bay, in Latitude 48.

501.

called the land, Bacalaos; and there is a small illand off the south cape of Trinity bay, which bears that name. Mr. Prince, in his chronology, (citing Galvanus for an authority) says, that the land discovered by Cabot was in latitude 45°. If this were true, the first discovery was made on the peninsula of Nova Scotia; and as they coasted the land northward, they must have gone into the gulf of St. Lawrence, in pursuit of their northwest passage.

The best accounts of the voyage preserved by Hakluyt and Purchas, say nothing of the latitude of Prima Vista; but speak of their sailing northward after they had made the land, as far as 67°. Stowe, in his chronicle, fays it was on the "north side of Terra de Labrador." This course must have carried them far up the strait which separates Greenland from the continent of America.

Finding the land still stretching to the northward, and the weather very cold in the month of July; the men became uneasy, and the commanders found it necessary to return to Bacalaos. Having here refreshed them selves, they coasted the land southward, till they

[†] Reign of Hen, vii. An. 14, p. 872.

they came into the same latitude with the straits of Gibraltar 36°, or according to some, no farther than 38°, when their provisions falling short, they returned to England; bringing three of the Savages as a present to the King. "They were clothed with the skins of beasts, and lived on raw sless; but after two years, were seen in the King's court clothed like Englishmen, and could not be discerned from Englishmen."*

Nothing more is faid of John Cabot, the father; and some historians ascribe the whole of this discovery to Sebastian only; but at the time of this voyage he could not have been more than twenty years old; when, though he might accompany his father, yet he was too young to undertake such an expedition himself. The vo ge having produced no specimens of gold; and the King being engaged in a controversy with Scotland, no farther encouragement was given to the spirit of discovery.

After the King's death, Sebastian Cabot was invited to Spain, and was received in a respectful manner by King Ferdinand and Queen Isabella. In their service he sailed on

a voyage

^{*} Stowe Reign of Hen, vii, page 875, Anno Regni 18,

a voyage of discovery to the southern parts of the New Continent; and having visited the coast of Brasil, entered a great river to which he gave the name of Rio de la Plata. He sailed up this river one hundred and twenty leagues; and sound it divided into many branches; the shores of which were inhabited by numerous people.

After this, he made other voyages, of which no particular memorials remain. He was honoured by Ferdinand, with a commission of Grand Pilot; and was one of the council of the Indies. His residence was in the city of Seville. His character was gentle, friendly and social. His employment was the drawing of charts; on which he delineated all the new discoveries made by himself and others. Peter Martyr speaks of him as his friend, with whom he loved samiliarly to converse.*

In his advanced age, he returned to England, and refided at Bristol. By the favour of the Duke of Somerset, he was introduced to King Edward VI, who took great delight in his conversation, and settled on him a pension of £166. 135. 4d. per annum for

life.

the ome, fions and; to

the but ourt

the hole ut at been hhe

too nimfpe-

aged ther dif-

abot in a and on

^{* &}quot;Familiarem habeo domi Cabotum ipsum, et interdum contubernalem," Decad. iii, chap. vi.

life. He was appointed governor of a company of merchants, affociated for the purpose of making discoveries of unknown countries.* This is a proof of the great esteem, in which he was held as a man of knowledge and experience in his profession. He had a strong persuasion that a passage might be found to China, by the northeast, and warmly patronifed the attempt made by Sir Hugh Willoughby in 1553 to explore the northern seas, for There is still extant a comthat purpose. plete set of instructions drawn and subscribed by Cabot, for the direction of the voyage to Cathay, which affords the clearest proof of his fagacity and penetration. + But though this, as well as all other attempts of the kind, proved ineffectual to the principal end in view, yet it was the means of opening a trade with Russia, which proved very beneficial to the company.

The last account which we have of Sebastian is, that in 1556, when the company were sending out a vessel called the Search-thrist, under the command of Stephen Burrough, for discovery; the Governour made a visit on board;

which

bo cd w ta

W

cr

te

wi

pr

pi

to

m

gr

fee

he

re

be

ge

D

be

^{*} Hakluyt I. 268, III. 10. + Ibid I, 226.

which is thus related in the journal of the

voyage as preserved by Hakluyt.*

"The 27th of April, being Monday, the Right Worshipful Sebastian Cabota came aboard our pinnace, at Gravesend; accompanied with divers gentlemen and gentlewomen; who, after they had viewed our pinnace, and tasted of such cheer as we could make them, went alhore, giving to our mariners right lib-The good old gentleman Maferal rewards. ter Cabota gave to the poor most liberal alms, wishing them to pray for the good fortune and prosperous success of the Search-thrift, our pinnace. And then at the fign of St. Chriftopher, he and his friends banqueted; and made me and them that were in the company great cheer; and for very joy that he had to fee the towardness of our intended discovery, he entered into the dance himself, among the rest of the young and lusty company; which being ended, he and his friends departed, most gently commending us to the governance of Almighty Gop."

According to the calculation of his age by Dr. Campbell, he must at that time have been about eighty years old.

He

He was one of the most extraordinary men of the age in which he lived. By his ingenuity and industry, he enlarged the bounds of science and promoted the interest of the English nation. Dr. Campbell supposes it was he who first took notice of the variation of the magnetic needle.* It had been observed in the first voyage of Columbus to the West Indies; though probably Cabot might not have known it, till after he had made the same discovery.

Lives of Admirals, i. 419.

many of the South

Tags I dig go to

. 1

gi et e i de adir e i de e e e

್ಯಾಗಿ ಅಂದೂ ಸುಮೇತು ಕ ಕ ಕಚ್ಚಿತ ಕ

VI. JAMES

ava
it c
bou
wif
and
of I

cut

the new land

pear mad cove Ven is a

* I from t

at 1 kno

VI. JAMES CARTIER.

THOUGH the English did not prosecute the discovery made by the Cabots, nor avail themselves of the only advantages which it could have afforded them; yet their neighbours of Brittany,* Normandy and Biscay wisely pursued the track of those adventurers and took vast quantities of cod on the banks of Newfoundland.

In 1524, John Verazzani, a Florentine, in the service of France, ranged the coar of the new continent from Florida to Newfoundland, and gave it the name of New France. In a subsequent voyage he was cut to pieces, and devoured by the savages.

It is remarkable that the three great European kingdoms Spain, England and France, made use of three Italians to conduct their discoveries: Columbus, a Genoese; Cabot, a Venetian; and Verazzani, a Florentine. This is a proof that among the Italians there were at that time persons superior in maritime knowledge to the other nations of Europe; though

^{*} It is supposed that the island of Cape Breton took its name from the Bretons, the fishermen of Brittany.

though the penurious spirit of those republics, their mutual jealousy and petty wars, made them overlook the benefits resulting from extensive enterprises, and leave the vast regions of the new world to be occupied by others.

ar

iñ

bi

lo

25

W

ca

CX

of

op

cal

fer:

the

Cai

duc

Yei

wh

a w

(A)T

four

al

in a

they

The voyages of Verazzahi having produced no addition to the revenue of France; all further attempts to perfect his discoveries were laid aside; but the sissery being found conducive to the commercial interest, it was at length conceived, that a plantation in the neighbourhood of the banks might be advantageous. This being represented to King Prancis I, by Chabot the Admiral, James Cartier* of St. Malo, was commissioned to explore the country, with a view to find a place for a colony.

On the 20th of April 1534, he sailed from St. Malo with two ships of fixty tons, and 122 men; and on the tenth of May came in sight of Bonavista, on the island of Newfoundland. But the ice which lay along the shore obliged him to go southward; and he entered a harbour to which he gave the name of St. Catharine; where he waited for fair weather, and satted his boats.

His name is sometimes written Quartier.

⁺ Forster's northern voyages, p. 435.

[‡] Called in some maps Catalina.

As foon as the season would permit he sailed northward, and examined several harbours and islands, on the coast of Newsoundland; in one of which he found such a quantity of birds, that in half an hour, two boats were loaded with them; and after they had eaten as many as they could, five or six barrels sull were salted for each ship. This place was called Bird Island.

Having passed Cape de Grat, the northern extremity of the land; he entered the straits of Bellisse and visited several harbours on the opposite coast of Labrador, one of which he called Cartier's Sound. The harbour is described as one of the best in the world; but the land is stigmatized as the place to which Cain was banished; no vegetation being produced among the rocks, but thorns and moss. Yet, bad as it was, there were inhabitants in it, who lived by catching seals, and seemed to be a wandering tribe.*

In circumnavigating the great island of Newfoundland, they found the weather in general cold; but when they had croffed the gulf in a fouthwesterly direction to the continent, they came into a deep bay, where the climate

was

^{*} Hakluyt, vol. iii, p. 201-211.

was fo warm, that they named it Baye de Chaleur, or the Bay of Heat. Here were several kinds of wild berries, roses and meadows of. grass. In the fresh waters they caught sal-

mon in great plenty.

Having searched in vain for a passage through the bay, they quitted it, and failed along the coast, eastward, till they came to the smaller bay of Gaspè; where they sought shelter from a tempest, and were detained twelve days in the month of July. In this place Cartier performed the ceremony of taking possession for the King of France. A cross of thirty feet high was erected on a point of land. On this cross was suspended a shield, with the arms of France and the words Vive le Roy de Before it, the people kneeled, uncovered; with their hands extended, and their eyes lifted toward heaven. The natives, who were present, beheld the ceremony at first with filent admiration; but after a while, an old man, clad in a bear's skin, made signs to them that the land was his, and that they should not have it, without his leave. then informed him by figns, that the cross was intended only as a mark of direction, by which they might again find the port; and

they

0

ſį

R

di

tii

to

he

th

ed

M

Ki.

inc

of

def

enf

they promised to return the next year, and to bring iron and other commodities.

They thought it proper however to conciliate the old man's good will, by entertaining him on board the ship and making him several presents; by which means, they so prevailed on him, that he permitted Cartier to carry two of his fons, young men, to France, on the security of a promise that he would bring them back, at his return the next fpring.

From Gaspè, he sailed so far into the Great River, afterward called St. Lawrence, as to discover land on the opposite side; but the weather being boisterous, and the current setting against him, he thought it best to return to Newfoundland, and then to France; where he arrived fafe in the harbour of St. Malo on the fifth of September.

The discoveries made in this voyage excited farther curiofity; and the Vice Admiral Melleraye represented Cartier's merits to the King, so favourably, as to procure for him a more ample equipment. Three ships, one of 120, one of 60 and one of 40 tons, were destined to perform another voyage, in the ensuing spring; and several young men of distinction .

L 2

tinction entered as volunteers, to seek adventures in the new world. When they were ready to sail, the whole company, after the example of Columbus, went in procession to church, on Whitsunday, where the Bishop of St. Malo pronounced his blessing on them. They sailed on the 19th of May 1535. Meeting with tempestuous weather, the ships were separated; and did not join again, till Cartier in the largest ship arrived at Bird Island; where he again filled his boats with sowls, and on the 26th of July was joined by the other vessels.

yc

W

yo

ot

in

gu

fen

ple

pla

boa

he

tee

he

can

COU

From Bird Island they pursued the same course as in the preceding summer; and having come into the gulf on the western side of Newsoundland, gave it the name of St. Lawrence. Here they saw abundance of whales. Passing between the island of Assumption (since called Anticosti) and the northern shore, they sailed up the great river, till they came to a branch on the northern side, which the young natives who were on board called Saguenay; the main river they told him would carry him to Hochelaga, the capital of the whole country.

After spending some time in exploring the northern coast, to find an opening to the northward;

northward; in the beginning of September, he failed up the river and discovered several islands; one of which, from the multitude of filberts, he called Coudres; and another, from the vast quantity of grapes, he named Bacchus, (now Orleans.) This island was full of inhabitants who subsisted by fishing.

When the ships had come to anchor between the N. W. side of the island and the main, Cartier went on shore with his two young Savages. The people of the country were at first asraid of them; but hearing the youths speak to them in their own language, they became sociable, and brought eels and other fish, with a quantity of Inc. n corn in ears, for the refreshment of their new guests; in return for which, they were presented with such European baubles as were pleasing to them.

The next day, Donacona, the prince of the place, came to visit them, attended by twelve boats; but keeping ten of them at a distance, he approached with two only, containing sixteen men. In the true spirit of hospitality, he made a speech, accompanied with spoist-cant gestures, welcoming the French to his country and offering his service to them. The

L 3

young

166 CARTIER.

young favages, Taignoagni and Domagaia answered him, reporting all which they had seen in France, at which he appeared to be pleased. Then approaching the Captair, who held out his hand, he kissed it, and laid it round his own neck, in token of friendship. Cartier, on his part, entertained Donacona with bread and wine, and they parted mutually pleased.

The next day Cartier went up in his boat to find a harbour for his ships; the season being so far advanced that it became necessary to secure them. At the west end of the isle of Bacchus, he found "a goodly and pleasant sound, where is a little river and haven; about three fathom deep at high water." To this he gave the name of St. Croix, and determined there to lay up his ships.

Near this place was a village called Stadacona, of which Donacona was the Lord. It was environed with forest trees, some of which bore fruit; and under the trees, was a growth of wild hemp. As Cartier was returning to his ships, he had another specimen of the hospitable manners of the natives. A company of people, of both some met him on the shore of the little river, a sing and dance-

to

tl

af

de

H

fr.

21

ing up to their knees in water. In return for their courtefy, he gave them knives and beads; and they continued their music till he was beyond hearing it.

When Cartier had brought his ships to the harbour and fecured them, he intimated his intention to pass, in his boats up the river to Hochelaga. Donacona was loth to part with him; and invented several artifices to prevent his going thither. Among others, he contrived to dress three of his men in black and white skins, with horns on their heads and their faces befmeared with coal, to make them resemble infernal spirits. They were put into a canoe and passed by the ships; brandishing their horns and making an unintelligible harrangue. Donacona, with his people, pursued and took them, on which they fell down as if dead. They were carried ashore into the woods, and all the savages followed them. A long discourse ensued, and the conclusion of the farce was, that these demons had brought news from the God of Hochelaga, that his country was fo full of fnew and ice, that whoever should adventure thither would perish with the cold, artifice afforded diversion to the French, but

L 4

was too thin to deceive them. Cartier determined to proceed; and on the 19th of September, with his pinnage and two boats, began his voyage up the river to Hochelaga.

Among the woods on the margin of the river were many vines loaded with ripe grapes, than which nothing could be a more welcome fight to Frenchmen, though the fruit was not fo delicious as they had been used to taste in their own country. Along the banks were many huts of the natives; who made signs of joy as they passed; presented them with sish; piloted them through narrow channels; carried them ashore on their backs, and helped them to get off their boats when aground. Some presented their children to them, and such as were of proper age were accepted.

The water at that time of the year being low, their passage was rendered difficult; but by the friendly assistance of the natives they surmounted the obstructions. On the 28th of September they passed the rapids between the islands in the upper part of the lake Angolême, (now called St. Peters) and on the second of October they arrived at the island of Hochelaga; where they had been expected, and preparations were made to give them a

welcome

0

to

welcome reception. About a thousand perfons came to meet them, singing and dancing, the men on one side, the women on the other, and the children in a distinct body. Presents of fish and other victuals were brought, and in return were given knives, beads and other trinkets. The Frenchmen lodged the first night in their boats, and the natives watched on the shore, dancing round their fires during the whole night.

The next morning Cartier, with twenty

five of his company, went to visit the town, and were met on the way by a person of distinction, who bad them welcome. To him they gave two hatchets and two knives, and hung over his neck a cross which they passed through groves of oak, from which the accens were fallen and lay thick on the ground. After this they came to fields of ripe corn, some of which was gathered. In the midst of these fields was situate the town of Hochelaga.

It was of a round form, encompaled with three lines of palifades, through which was one entrance, well fecured with stakes and bars. On the inside was a rampart of timber, to which were ascents by ladders, and heaps

170 CARTIER.

of stones were laid in proper places for defence. In the fown were about fifty long huts builtwith states and covered with bark. In the middle of each hut was a fire, round which were lodging places, floored with bark and covered with skins. In the upper part was a scaffold, on which they aried and preserved their corn. To prepare it for eating, they pounded it in wooden mortars, and having mixed it with water, baked it on hot stones. Besides corn they had beans, squashes and pumpkins. dried their fish and preserved them in troughs. These people lived chiefly by tillage and fishing, and feldom went far from home. Those on the lower parts of the river were more given to hunting, and confidered the Lord of Hochelaga as their fovereign, to whom they paid tribute.

fe

a

t

d

P

When the new guests were conducted to an open square in the centre of the town; the females came to them, rubbing their hands and saves, weeping with joy at their arrival, and bringing their children to be touched by the strangers. They spread mats for them on the grow, whilst the men seated themselves in a large circle on the outside. The King was then brought in a litter, on the shoulders

shoulders of ten men, and placed on a mat next to the French Captain. He was about fifty years old, and had no mark of distinction but a coronet made of porcupine's quills dyed red; which he took off and gave to the Captain, requesting him to rub his arms and legs which were trembling with a palfy. Several persons, blind, lame, and withered with age, were also brought to be touched; as if they supposed that their new guests were messengers from heaven invested with a power of healing diseases. Cartier gratified them as well as he could, by laying his hands on them and repeating some devotional passages from a fervice book, which he had in his pocket; accompanying his ejaculations with fignificant gestures, and lifting up his eyes to heaven. The natives attentively observed and imitated all his motions.

Having performed this ceremony, he defired the men, women and children to arrange themselves in separate bodies. To the men he gave hatchets, to the women beads, and to the children rings. He then ordered his drums and trumpets to found, which highly pleased the company and set them to dancing.

Being

172 CARTIER.

Being desirous of ascending the hill, under which the town was built, the natives conducted them to the summit; where they were entertained with a most extensive and beautiful prospect of mountains, woods, islands and waters. They observed the course of the river above, and some falls of water in it; and the natives informed them that they might fail on it for three months; that it ran through two or three great lakes, beyond which was a sea of fresh water, to which they knew of no bounds; and that on the other fide of the mountains there was another river which ran in a contrary direction to the fouthwest, through a country full of delicious fruits and free from fnow and ice; that there was found fuch metal as the Captain's filver whistle and the haft of a dagger belonging to one of the company which was gilt with gold. Being shewn some copper, they pointed to the northward, and faid it came from Saguenay. To this hill Cartier gave the name of Montreal, which it has ever fince retained,

The visit being finished, the natives accompanied the French to their boats, carrying such as were weary on their shoulders. They were loth to part with their guests, and fol-

lowed

lowed them along the shore of the river to a considerable distance.

On the fourth of October, Cartier and his company departed from Hochelaga. In passing down the river, they erected a cross on the point of an island, which, with three others, lay in the mouth of a shallow river, on the north side, called Fouetz. On the eleventh they arrived at the Port de St. Croix, and found that their companions had enclosed the ships with a palisade and rampart, on which they had mounted cannon.

The next day Donacona invited them to his residence, where they were entertained with the usual sessivity and made the customary presents. They observed that these people used the leaves of an herb [tobacco] which they preserved in pouches made of skins are smoked in stone pipes. It was very offer to the French; but the natives valued is contributing much to the preservation of their health. Their houses appeared to be well supplied with provisions. Among other things which were new to the French, they observed the scalps of sive men, spread and dried like parchment. These were taken from their enemies the Toudamani, who came from

174 CARTIER.

the fouth, and were continually at war with them.

Being determined to spend the winter among these friendly people, they traded with them for the provisions which they could spare, and the river supplied them with fish till it was hard frozen.

In December the scurvy began to make its appearance among the natives, and Cartier prohibited all intercourse with them; but it was not long before his own men were taken with it. It raged with uncontrolled violence for above two months, and by the middle of February, out of one hundred and ten persons, fifty were sick at once, and eight or ten had died.

In this extremity Cartier appointed a day of folemn humiliation and prayer. A crucifix was placed on a tree, and as many as were able to walk went in procession, through the ice and snow, singing the seven penitential psalms and performing other devotional exercises. At the close of the solemnity Cartier made a vow, that "if it would please God to permit him to return to France, he would go in pilgrimage to our Lady of Roquemado." But it was necessary to watch as well as pray. To prevent

vent the natives from knowing their weak and defenceless state, he obliged all who were able, to make as much noise as possible with axes and hammers; and told the natives that his men were all bufily employed, and that he would not fuffer any of them to go from the ships till their work was done. The ships were fast frozen up from the middle of November to the middle of March; the fnow was four feet deep, and higher than the fides of the ships above the ice. The severity of the winter exceeded all which they had ever experienced; the scurvy still raged; twenty five men had fallen victims to it, and the others were so weak and low in spirits, that they despaired of ever seeing their native country.

In the depth of this diffress and despondency, Cartier, who had escaped the disease, in walking one day on the ice, met some of the natives, among whom was Domagaia, one of the young men who had been with him to France and who then refided with his countrymen at Stadacona. He had been fick with the scurvy, his sinews had been shrunk and his knees swollen, his teeth loose, and his gums rotten; but he was then recovered,

and told Cartier of a certain tree, the leaves and bark of which he had used as a remedy. Cartier expressed his wish to see the tree; telling him that one of his people had been affect. ed with the same disorder. Two women were immediately dispatched, who brought ten or twelve branches, and showed him how to prepare the decoction; which was thus, " to boil the bark and the leaves; to drink of the liquor every other day; and to put the dregs on the legs of the fick."*

This remedy presently came into use, onboard the ships; and its good effects were so furprifing, that within one week they were completely healed of the scurvy; and some who had venereal complaints of long standing were also cured by the same means.

The feverity of winter having continued four months without intermission, at the re-. turn

^{*} This tree was called by the natives Ameda or Haneda. Mr. Hakluyt supposes it to have been the Sassafras; but as the leaves were used with the bark, in the winter, it must have been an evergreen. The dregs of the bark were also applied to the fore legs of the patient. From these circumstances I am inclined to think that it was the spruce pine (pinus canadensis) which is used in the same manner by the Indians, and such as have learned of Spruce beer is well known to be a powerful antifcorbutic; and the bark of this and of the white pine ferves as a cataplasm for wounds and fores.

turn of the sun, the season became milder, and in April the ice began to break up. On the third of May, Cartier took possession of the country by erecting a cross, thirty sive feet high, on which was hung a shield, bearing the arms of France, with this inscription: Franciscus primus, Dei gratia, Franco-rum Réx, regnat.

The fame day, being a day of festivity, the two young savages, Taignoagni and Domagaia, with Donacona the chief of the place, came on board the ships; and were partly prevailed on and partly constrained to accompany Cartier to France. A handsome present was made to the Family of Donacona, but it was with great reluctance that his friends parted with him; though Cartier promised to bring him again at the end of twelve months. On the sixth of May they sailed from the Port of St. Croix; and having touched at St. Peter's in Newfoundland, they arrived at St. Malo in France the sixth of July 1536.

Whether Cartier performed his vow to God, the history does not tell us; certain it is, however, that he did not perform his promise to his passengers. The zeal for adventures of this kind began to abate. Neither gold nor

M filver

178 C. A. R. T. I. E. R.

filver were carried home. The advantages of the fur trade were not fully understood; and the prospect of benefit from cultivation in the short summer of that cold climate, was greatly overbalanced, by the length and severity of a Canadian winter. The natives had been so often told of the necessity of baptism in order to salvation, that on their arrival in France, they were at their own request baptized; but neither of them lived to see their native land again.

The report which Cartier brought home, of the fine country beyond the Lakes, had however made such an impression on the minds of some, that, at the end of sour years, another expedition was projected. Francis de la Roche, Lord of Roberval, was commissioned by the King as his Lieutenant Governor in Canada and Hockelaga; and Cartier was appointed his pilot, with the command of five ships. When they were ready to sail, Roberval had not finished his preparations, and was therefore detained. The King's orders to Cartier being positive, he sailed from St. Malo on the 23d of May 1540.

The winds were adverse and the voyage tedious. The ships were scattered, and did not

arrive at the place of their destination till the 23d of August; when they came to the port of St. Croix in the river of Canada.

The first inquiry made by the natives was for their countrymen who had been carried away. The answer was, that Donacona was dead, and that the others had become great Lords, were married in France, and refused to return. Neither forrow nor resentment were shown on this occasion; but a secret jealousy, which had long been working, received strength, from an answer so liable to suspicion.

The history of this voyage being imperfect, it is not possible to say, in what particular manner this jealousy operated. Cartier made another excursion, up the river; and pitched on a place about four leagues above St. Croix to lay up three of his vessels for the winter. The other two he sent back to France, to inform the King of what they had done; and that Roberval had not arrived.

At the new harbour, which he had chosen for his ships, was a small river, running in a serpentine course to the south. On the eastern side of its entrance was a high and steep cliff; on the top of which, they built a fort and called it Charleburg. Below, the ships

M 2

180 CARTIER.

were drawn up and fortified, as they had been in the former winter which he spent here. Not far from the fort were some rocks containing chrystals; which they denominated diamonds; and on the shore were picked up certain specks of a yellow substance, which their imaginations refined into gold. Iron ore was found in abundance; and a kind of black slate, with veins of an apparent metallic substance.

In what manner they passed the winter, the defective accounts which we have do not inform us. In the spring of the following year, Cartier and his company having heard nothing of Roberval; and concluding that they were abandoned by their friends and exposed to perish in a climate the most severe, and among people whose conduct toward them, was totally changed, determined to return to France. Accordingly having fet ail, at the breaking up of the ice, they arrived in the harbour of St. John in Newfoundland, sometime in June; where they met Roberval, who, with three ships and two hundred perfons, male and female, had failed from Rochelle in April; and were on their way to establish a colony in Canada. Cartier went on board Roberval's

Roberval's ship, and showed him the diamonds and gold which he had found; but told him that the hostile disposition of the natives had obliged him to quit the country; which however he represented to him as capable of profitable cultivation. Roberval ordered him to return to Canada; but Cartier privately sailed out of the harbour in the night and pursued his voyage to France.

Mortified and disappointed, Roberval continued some time longer at St. John's before he proceeded, and about the end of July arrived at the place which Cartier had quitted. There he erected a fort, on a commanding eminence, and another at its foot; in which were deposited all the provision, ammunition, artillery, implements of husbandry and other materials for the intended colony.

In September, two vessels were sent back to France, to carry specimens of chrystal, and fetch provisions for the next year; the stores which they had brought being much reduced. By the help of the fish which they took in the river, and the game which they procured from the savages; and by well husbanding their provisions, they lingered out a tedious winter, having suffered much from

M₃ the

the scurvy, of which about fifty of them died. In addition to this diffress, Roberval exercifed fuch feverity in his government, that one man was hanged, several were laid in irons, and some of both sexes underwent the discipline of the whip.

In April the ice began to break up; and on the fifth of June he proceeded up the river; leaving De Royeze, his Lieutenant, to command in his absence, with orders to embark for France, if he should not return by the middle of July.

As the account of the expedition ends here, we can only remark that the colony was broken up; and no farther attempt was made by the French to establish themselves in Canada, till after the expiration of half a century. The last account of Roberval is that, in 1549. he failed with his brother on some voyage of discovery, and never returned.

In this first visit, which the natives of Canada received from the Europeans, we have a striking instance of their primitive manners. Suspecting no danger, and influenced by no fear, they embraced the stranger with unaffected joy. Their huts were open to receive him, their fires and furs to give warmth and

rest to his weary limbs; their food was shared with him or given in exchange for his trifles, they were ready with their simple medicines to heal his diseases and his wounds; they would wade through rivers and climb rocks and mountains to guide him in his way, and they would remember and requite his kindness more than it deserved.

Unhappily for them they fet too high a value on their new guest. Imagining him to be of a heavenly origin, they were extravagant and unguarded in their first attachment, and from fome specimens of his superiority, obvious to their senses, they expected more than ought ever to be expected from beings of the same species. But when the mistake was discovered, and the stranger whom they had adored, proved to be no more than human, having the fame inferior defires and passions with themselves; especially when they found their confidence misplaced and their generous friendship ill requited; then the rage of jealoufy extinguished the virtue of benevolence: and they struggled to rid themselves of him. as an enemy, whom they had received into their bosom as a friend.

M 4

Оņ

184 CARTIER.


On the other hand, it was too common for the European adventurer, to regard the man of nature as an inferior being; and whilst he availed himself of his strength and experience, to abuse his considence, and repay his kindness with insult and injury; to stigmatize him as a heathen and a savage, and to bestow on him the epithets of deceitful, treacherous, and cruel; though he himself had first set the example of these detestable vices.

VII. FERDINANDO

VII. FERDINANDO DE SOTO.

THE travels and transactions of this adventurer are o blittle importance in the history of Amer hat I should not have thought them of much notice; had it not been, that i gentlemen of ingenuity and learning, have had recourse to the expedition of this Spaniard as a means of folving the question respecting the mounds and fortifications, of a regular construction, which within a few years past have been discovered in the thickest shades of the American forest.* Though the opinion feems to have been candidly given up by one of the writers who attempted to defend it; yet, as what was published on the subject may have impressed some persons with an idea that these works were of European fabric, I shall briefly relate the history of Soto's march; and the difficulties which attend

^{*} If the reader wishes to see a particular investigation of this hypothesis, he may consult the American Magazine, printed at New York, for December 1787, January and February 1788, and some subsequent numbers; compared with the Columbian Magazine, printed at Philadelphia, for September and November 1788.



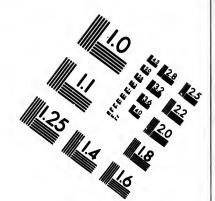
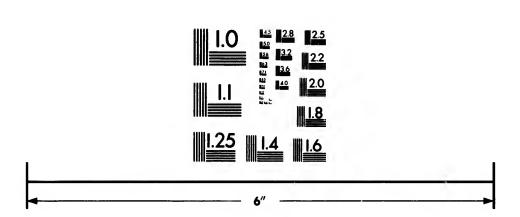



IMAGE EVALUATION TEST TARGET (MT-3)



Photographic Sciences Corporation

23 WEST MAIN STREET WEBSTER, N.Y. 14580 (716) 872-4503

STATE OF THE STATE



attend the supposition that he was the builder of any of these fortifications.

After the conquest of Mexico and Peru, in the beginning of the fixteenth century, the inextinguishable thirst for gold, which had seized the Spanish adventurers, prompted them to fearch for that bewitching metal wherever there could be any prospect of finding it. Three unsuccessful attempts had been made in Florida, by Ponce, Gomez, and Narvaez; but because these adventurers did not penetrate the interior parts of the continent; FERDINAN-DO DE SOTO, Governour of Cuba, who had been a companion of the Pizarros in their Peruvian expedition, and had there amaffed much wealth, projected a march into Florida, of which country he had the title of Adelantado, or President. He sailed from the Port of Havannah May 18, 1539, with nine vessels, fix hundred men,* two hundred and thirteen horses, and a heard of swine, and arrived on the 30th of the same month in the bay of Espiritu Santo, on the western coast of the peninsula of Florida.

Being

^{*} In Prince's Chronology it is faid that Soto had 900 men, but he quotes Purchas for his authority, in whose book the number is "fix hundred."

Being a foldier of fortune and determined on conquest, he immediately pitched his camp and secured it. A foraging party met with a few Indians who resisted them; two were killed, the others escaped, and reported to their countrymen that the warriors of fire had invaded their territories; upon which the smaller towns were deserted and the natives hid in the woods.

Having met with a Spaniard of the party of Narvaez, who had been wrecked on the coast, and had been twelve years a captive with the Indians, Soto made use of him as a messenger to them to inquire for gold and silver; and wherever he could receive any information respecting these precious metals thither he directed his march.

His manner of marching was this: The horsemen carried bags of corn and other provisions; the footmen marched by the side of the horses, and the swine were driven before them. When they first landed they had thirteen semale swine, which in two years increased to several hundreds; the warmth of the climate being savourable to their propagation, and the forests yielding them a plenty of food,

715111

The first summer and winter were spent in the peninsula of Florida, not far from the bay of Apalache; and in the beginning of the following spring, having sent back his wessels to Cuba for supplies, and lest a part of his men at the port, where he expected the ships to return, he marched toward the north and east, in search of a place called Yupaha, where he had been informed there was gold.

In this march he croffed the river Altamaha and probably the Ogechee, and came, as he was informed, within two days journey of the bay of St. Helena, where the Spaniards had been several years before. In all this march he staid not more than a week in any one place.

He then set his sace northward, and have passed a hilly country, came to a district conchalaque, which is supposed to be the country now called Cherokee, on the upper branches of the river Savannah. Thence he turned westward, in search of a place called Chiaha, and in this route he crossed the Allegary ridge, and came to Chiaha, where his horses and men, being excessively satigued, he rested thirty days. The horses sed in a meadow, and and the people lay under the trees, the weath-

This was in the months of May and June. During their abode there, they heard of a country called Chifea, where was copper and another metal of the fame colour. This country lay northward, and a party was fent with Indian guides to view it. Their report was, that the mountains were impassable, and Soto did not attempt to proceed any farther in that direction.

From a careful inspection of the maps in the American Atlas, I am inclined to think that the place where Soto crossed the mountains was within the thirty fifth degree of latitude. In Delisse's map, a village called Canasaga, is laid down on the N. W. side of the Allegany (or as it is sometimes called) the Apalachian ridge of mountains, in that latitude; and Chiaha is said in Soto's journal to be five days westward from Canasagua.

To ascertain the situation of Chiaha we must observe that it is said to be subject to the Lord of Cosa, which is situate on an eastern branch of the Mobille; and Soto's sick men came down the river from Chiaha in boats. This river could be none but a branch of the Mobille; and his course was then

turned

turned toward the fouth. In this march he passed through Alibama, Talife, Tascalusa, names which are still known and marked on the maps, till he came to the town of Mavilla, which the French pronounced Mouville and Mabille. It was then a walled town, but the walls were of wood. The inhabitants had conceived a disgust to the Spaniards, which was augmented by an outrage committed on one of their Chiefs, and finally broke out in a severe conflict, in which two thousand of the innocent natives were slain, and many of the Spaniards killed and wounded, and the town was burnt. This was in the latter end of October.

It is probable that Soto intended to pass the winter in the neighbourhood of that village, if he could have kept on friendly terms with the Indians; for there he could have had a communication with Cuba. There he heard that the vessels which he had fent to Cuba for supplies were arrived at Ochus [Pensacola] where he had agreed to meet them; but he kept this information secret, because he had not yet made any discoveries which his Spanish friends would think worthy of regard. The country

about

about him was populous and hostile, and, being void of gold or silver, was not an object for him to possess at the risque of losing his army, of which above an hundred had already perished. He therefore, after staying twenty eight days for the recovery of his wounded, determined on a retreat.

In this retreat it has been supposed that he penetrated northward, beyond the Ohio. The truth is, that he began his march from Mavilla, a village near the mouth of the Mobille, on the 18th of November, and on the 17th of December arrived at Chicaça, an Indian village of twenty houses, where they remained till the next April.

The distance, the time, the nature of the country, the course and manner of the march, and the name of the village, all concur to determine this winter station of Soto to be a village of the Chickesaw Indians, situate on the upper part of the Yasou, a branch of the Mississippi, about eighty leagues northwestward from Mobille, and not less than one hundred and forty leagues, southwestward from the Muskingum, where the great fortifications, which gave rise to this inquiry, are found. From Chicaga, in the spring,

fpring, he went westward, and crossed a river within the thirty fourth degree of latitude, which he called Rio Grande, and which is now known to be the Mississippi.

On the western side of the Missisppi, after rambing all summer, he spent the next winter, at a place called Aurianque, where he enclosed his camp with a wall of simber, the work of three days only. Within this enclosure he lodged safely during three months; and, in the succeeding spring, the extreme farigue and anxiety which he had suffered, threw him into a fever, of which he died, May 21, 1542, at Guacoya. To prevent his death from being known to the Indians, his body was funk in the middle of a river.

His Lieutenant, Louis de Moleosco, continued to ramble on the western side of the Mississippi, till the next summer, when worn with satigue, disappointment, and loss of men, he built seven boats, called brigantines, on the Mississippi, in which, the shattered remnants, consisting of three hundred and eleven, returned to Cuba, in September 1943.

The place where Soto died is faid to have been on the bank of the Red river, a western branch

Purchas, vol. v, p. 1532 to 1556.

branch of the Miffiffippi, in lat. 31°. The place where the remnant of his army built their vessels and embarked for Cuba is called in the journal Minoya. They were seventeen days in sailing down the river, and they computed the distance to be two hundred and fifty leagues.*

From this account, faithfully abridged from Purchas and compared with the best maps. I am fully perfuaded that the whole country through which Soto travelled on the eaftern fide of the Missifippi is comprehended within Florida, Georgia and South Carolina; and that he rever went farther northward than the 35th degree of latitude, which is diftant two degrees fouthward from any part of the Ohio. The conclusion then is, that he could not have been the builder of those fortingstions, still remaining in that part of the continent, which lies N. W. of the Ohio. Nor indeed can any works which he erected for the fecurity of his camp be subsisting at this time: for the best of them were made of wood, and were intended to cover his men and protect his horses and swine only during one winter.

Mr. Prince, in his chronology, says 400, in figures; but Purchas, from whom he quotes, says "two hundred and fifty."

The works which have so much excited curiosity and conjecture, are far more numerous, extensive and durable. They are sound in various and distant places, in the interior part of the continent, on both sides of the Mississippi; on the Ohio and its branches; on James and Potowmack rivers in Virginia; in the country of the Six Nations, and on the shores of lake Erie; where they are exceedingly numerous.

The most obvious mode of solving the question respecting them, is by inquiry of the present natives. But the structures are too ancient for their tradition; the oldest and wisest men know nothing of their original. The form and materials of these works, indicate the existence of a race of men superior to the present race, in improvement, in design, and in that patience which must have accompanied the labour of erecting them.

Trees which have been found growing on them have been cut down, and, from indubitable marks, are known to have been upwards of three hundred years old; nor were these

the first growth, upon them.

The mounds and ramparts are constructed of earth, and have acquired a firmness and solidity,

idity, which render it probable that they are the work of some remote age and some other people; who had different ideas of convenience and were better acquainted with the arts of desence; and in fact, were much more numerous than the ancestry of those natives, of whom we or our fathers have had any knowledge.

It is to be hoped that the persons who now occupy and are cultivating the lands where these singular buildings are found, will preserve, as far as they are able, some, at least, of these monuments of unknown ages; that as they have long resisted the ravages of time, and may possibly bassle the researches of the present generation, they may subsist unimpaired as subjects of speculation to our posterity.

N 2

16

be

90

nd

al.

di-

to n, n-

on

oirds ele

ted

bl-

VIII. HUMPHREY

The state of the s

The second of the second of the second of

VIII. HUMPHREY GILBERT.

AFTER the discovery of Newfoundland by the Cabots, the passion for adventure, among the English, met with many severe checks. But whilst one adventurer after another was returning home from an unsuccessful voyage, intended to penetrate unknown seas to China; foreigners were reaping the benefit of their partial discoveries.

Within the first forty years we have no account of any attempt made by the English to profecute the discovery of the new continent, except, that in 1536, two vessels containing one hundred and twenty persons, of whom thirty were gentlemen of education and character, under the conduct of "Master Hore of London" made a voyage to Newfoundland; "but they were so ill provided, and knew to little of the nature of the country, that they suffered the extremity of famine. For, notwithstanding the immense quantities of fish and fowl to be found on those coasts; they were reduced fo low as to watch the nests of birds of prey and rob them of the fish which

^{*} Hakluyt, vol. iii, p. 130.

which they brought to feed their young. To collect this feanty supply, with a mixture of roots and herbs, the men dispersed themselves in the woods, until several of them were missing. It was at first thought that they were devoured by wild beafts; but it was found that they met with a more tragical fate; the stronger having killed the weaker and feasted on their flesh. In the midst of this distress. a French ship arriving with a supply of provifions, they took her by force, and returned to England; leaving to the Frenchmen their own fmaller vessels, and dividing the provision between them. Complaint of this act of piracy was made to King HENRY VIII: who, knowing the miseries of the unfortunate crew, instead of punishing them, paid the damage out of his own coffers.

1,

,

C

d

S

Within the succeeding forty years, the English had begun to make some advantage by the sishery; and in 1578, the state of it is thus described.* "There are about one hundred sail of Spaniards who come to take cod; who make it all wet, and dry it when they come home; besides twenty or thirty more, who come from Biscay to kill whales for train.

* Letter of Anthony Parkhurft to Richard Haklust vol is

^{*} Letter of Anthony Parkhurst to Richard Hakluyt, vol. iii, p. 132.

These be better appointed for shipping and furniture of munition than any other nation, fave the English; who commonly are Lords of the harbours. As touching their tonnage, I think it may be near five or fix thousand. Of Portugals, there are not above fifty fail, whose tonnage may amount to three thousand, and they make all wet. Of the French nation are about one hundred and fifty fail; the most of their shipping is very small, not past forty tons; among which some are great and reasonably well appointed; better than the Portugals, and not fo well as the Spaniards: the burden of them may be about seven thou-The English vessels have increased in fand. four years from thirty to fifty fail. The trade which our nation hath to Iceland, maketh. that the English are not there in such numbers as other nations."

The next year [1579] Queen Elizabeth granted to Sir HUMPHREY GILBERT, a patent for the discovering, occupying and peopling of "such remote, heathen and barbarous countries as were not actually possessed by any Christian people."* In consequence of this grant, many of his friends joined him, and preparations

^{*} Hakluyt iii. 135. Forster, 292.

đ

ls

Ė,

-

C

Æ

d

ic

· in c.

S

S

preparations were made for an expedition, which promised to be highly advantageous. But before the fleet was ready, some declined and retracted their engagements. with a few companions, failed; but a violent storm, in which one of the ships foundered, caused him to return. This misfortune involved him in debt; and he had no way to fatisfy the demands of his creditors, but by grants of land in America. By fuch means, the country was not likely to be peopled, nor the conditions of his patent fulfilled. was obliged therefore to fell his estate before he could make another attempt; and, after long folicitation, being affifted by fome friends, he set sail from Plymouth with five ships, carrying two hundred and fixty men, on the eleventh of June 1583; and on the eleventh of July arrived off the bay of St. John, on the eastern coast of Newfoundland.

Thirty fix fishing vessels were then in the harbour, who refused him admittance. He prepared to enter by force of arms; but previously sent in his boat with his commission from Queen Elizabeth; on sight of which they submitted, and he sailed into the port.*

N₄. The

^{*} Stith's history of Virginia, page 6.

The intention of this voyage was to take formal possession of the island, and of the fishery on its banks, for the crown of England. This was done in the following manner:

On Monday the fifth of August, Admiral Gilbert had his tent pitched on shore, in sight of all the shipping; and being attended by his own people, summoned the merchants and masters of vessels, both Englishmen and others, to be present at the ceremony. When they were all assembled, his commission was read, and interpreted to the foreigners. Then a turf and a twig were delivered to him, which he received with a hazle wand. Immediately, proclamation was made, that by virtue of his commission from the Queen, he took possession, for the crown of England, of the harbour of St. John, and two hundred leagues every way round it.

He then published three laws, for the government of the territory, By the first, public worship was established according to the mode of the church of England. By the second, the attempting of any thing prejudicial to her Majesty's title was declared treason, according to the laws of England. By the third,

^{*} Hakluyt iii, 151, 165.

third, the uttering of words, to the dishonour of her Majesty, was to be punished with the loss of ears and the confiscation of property.

The proclamation being finished, assent and obedience were signified by loud acclamations. A pillar was erected, bearing a plate of lead, on which the Queen's arms were engraven; and several of the merchants took grants of land, in see farm, on which they might cure their fish, as they had done before.

y, d

7

n.

38.

n

y, iş

£-

r÷

es.

12.0

7

D-

De

al

A tax of provision, by her Majesty's authority, was levied on all the ships. This tax was readily paid; besides which, the Admiral received presents of wine, fruit, and other refreshments, chiefly from the Portuguese.

This formal possession, taken by Sir Humphrey Gilbert, in consequence of the discovery by the Cabots, is the foundation of the right and title of the crown of England to the territory of Newfoundland and to the fishery on its banks.

As far as the time would permit, a survey was made of the country; one principal object of which was the discovery of mines and minerals. The mineralogist was a Saxon, who is characterized as "honest and religious."

This

This man brought to the Admiral first a specimen of iron, then a kind of ore, which, on the peril of his life, he protested to be silver. The Admiral enjoined secrecy, and sent it on board; intending to have it assayed, when they should get to sea.

The company being dispersed abroad, some were taken sick and died; some hid themselves in the woods, with an intention to go home, by the first opportunity; and others cut one of the vessels out of the harbour and carried her off.

On the twentieth of August, the Admiral, having collected as many of his men as could be found, and ordered one of his vessels to stay and take off the sick, set sail with three ships; the Delight, the Hind, and the Squirrel. He coasted along the southern part of the island, with a view to make Cape Breton and the Isle of Sable; on which last, he had heard that cattle and swine had been landed by the Portuguese, thirty years before.

Being entangled among shoals and involved in fogs, the Delight struck on a sand bank and was lost. Fourteen men only saved themselves in a boat; the loss of the Saxon refiner was particularly noted, and nothing farther

was heard of the filver ore. This misfortune determined the Admiral to return to England, without attempting to make any farther discoveries, or to take possession of any other part of America. On his passage, he met with bad weather. The Squirrel frigate, in which Sir Humphrey failed, was overloaded on her deck; but he persisted in taking his passage in her, notwithstanding the remonstrances of his friends, in the Hind, who would have perfuaded him to fail with them. From the circumstance of his returning from his first voyage without accomplishing its object, it had been reported that he was afraid of the fea; had he yielded to the solicitation of his friends, the stigma might have been indelible.

n

n

2.1

16

cs

e,

ne

ed

al,

ıld

to

ree

ir-

of

on ad

by

ved

nd

m+

her

per

When the wind abated, and the vessels were near enough, the Admiral was feen constantly fitting in the stern with a book in his hand. On the ninth of September, he was feen for the last time; and was heard by the people in the Hind to fay, "We are as near heaven by sea as by land." In the following night. the lights of his ship suddenly disappeared. The people in the other vessel kept a good look out for him, during the remainder of the voyage. On the twenty fecond of September,

they

Whilst his zeal for the interest of the Crown, and the settlements of its American dominions, has been largely commended; he has been blamed for his temerity in lavishing his own and other men's fortunes in the prosecution of his designs. This is not the only instance of a waste of property in consequence of sanguine expectations; which, though ruinous to the first adventurers, has produced solid advantages to their successors.

Dr. Forster has a remark on one of the incidents of this voyage which is worthy of repetition and remembrance. "It is very clear (says he) in the instance of the Portuguese having stocked the Isle of Sable with domestic animals, that the discoverers of the new world were men of humanity; desirous of providing for such unfortunate people as might happen to be cast away on those coasts. The false policy of modern times is callous and tyrannical, exporting dogs to devour them. Are these the happy consequences of the so much boasted enlightened state of the present

age, and refinement of manners peculiar to our time? Father of mercies, when will philanthropy again take up her abode in the breafts of men, of Christians and the rulers of this earth!"

other try, the season was a season of the

- 1 thing of a good took allowing the co

on you are a long to a function where we are

the state of the s

Phone is a New Moure by the company of the fire of

दर हुए । पूर्व के द्वारा अंद के राज क्षेत्र हो साम्ब्यकार

they was the street that a feet with a the month

THE WELL STREET OF ME TO SERVE

En e to Colle

and the second of the second o

that on applement to the first many good year to a

the state of the second of the

n

1

ly

CE

n-

ed

n-

re-

ear

eſe

tic

rld

id-

p-

he

nd

m.

fo

IX. WALTER

IX. WALTER RALEIGH,

THE distinguished figure, which the life of Sir Walter Raleigh makes in the history of England, renders unnecessary any other account of him here, than what respects his adventures in America; and particularly in Virginia; of which colony he is acknowledged to have been the unfortunate founder.

He was half brother, by the mother's fide, to Sir Humphry Gilbert, and was at the expense of fitting out one of the ships of his squadron. Notwithstanding the unhappy fate of his brother, he persisted in his design of making a settlement in America. Being a savourite in the court of Queen Elizabeth, he obtained a patent, bearing date the 25th of March 1584, for the discovering and planting of any lands and countries which were not possessed by any christian prince, or nation.

About the same time the Queen granted him another patent, to license the vending of wine, throughout the kingdom; that by the profits thence arising he might be able to bear

the

the expense of his intended plan of colonization. Further to strengthen his interest, he engaged the affiftance of two wealthy kinfmen, Sir Richard Grenville and William Sanderson.* They provided two barks, and having well furnished them with men and provisions, put them under the command of Philip Amadas and Arthur Barlow, who failed from the west of England, April 27, 1584.

They took the usual route by the way of the Canaries and the West Indies; the reason of which is thus expressed in the account of this voyage written by Barlow+, "because we doubted that the current of the bay of Mexico between the cape of Florida and Havanna had been of greater force than we afterwards found it to be."

Taking advantage of the Gulf stream, they approached the coast of Florida; and on the fecond of July came into shoal water; where the odoriferous smell of flowers indicated the land to be near, though not within fight. On the fourth they saw land; along which they failed forty leagues before they found an entrance.

ts

ly

V-

e,

K-

is

рy

gn

a

he

of

ng

ot

ed

of

he

ar

^{*} Stith's Hifty. of Virginia, p. 7, 8.

⁺ Hakluyt, iii, 246.

trance. At the first opening, they cast anchor (July 13) and having devoutly given thanks to God, for their safe arrival on the coast, they went ashore in their boats, and took possession in the name of Queen Elizabeth.

The place where they landed was a fandy island, called Wococon, about fixteen miles in length and fix in breadth, full of cedars, pines, cypress, sassaras and other trees; among which were many vines loaded with grapes. In the woods they found deer and hares; and in the waters and marshes, various kinds of fowl; but no human creature

was

This island is generally supposed to be one of those which lie at the mouth of Albermarle found, on the coast of North Carolina. Barlow, in his letter to Sir W. Raleigh, preserved by Hakluye, fays, that he, with feven others, went in about "twenty-miles into the river Occam, and, the evening following, came to an islandcalled Roanoke distant from the harbour by which we entered. feven leagues; at the north end thereof was a village." Mr. Stith, who wrote the history of Virginia, and who acknowledges that he had not feen this letter in English but in a Latin translation, supposes, that the island Wococon must lie between cape Hatteras and cape Fear, and that the distance might be 30 leagues. But it appears from Barlow's letter that the boat went in one day and came in the evening to the north end of Roanoke; the diftance is twice mentioned, once in miles and once in leagues. I fee no reason therefore to admit Stith's conjecture in opposition to Stith however appears to have been a very close and accurate inquirer, as far as his materials and opportunity permitted.

was seen, till the third day; when a canoe, with three men, came along by the shore. One of them landed; and, without any sear or precaution, met the Europeans and addressed them in a friendly manner, in his own language. They carried him on board one of their vessels; gave him a shirt and some other trisles, and regaled him with meat and wine. He then returned to his canoe; and with his companions went a sishing. When the canoe was silled, they brought the sish on shore and divided them into two heaps; making signs, that each of the vessels should take one.

C.

d

ly.

es

rs,

ath

nd

ri-

ire.

h lio lina.

luyt,

into

landred

Mr.

dges

nslacape

tues.

day .

dif-

and

The next day, several canoes came; in which were forty or fifty people, and among them was Granganineo, brother of Wingina King of the country; who was confined at home by the wounds, which he had received in battle, with a neighbouring Prince. The manner of his approach was fearless and respectful. He lest his boats at a distance; and came along the shore, accompanied by all his people, till he was abreast of the ships. Then advancing with four men only, who spread a mat on the ground, he sat down on one end; and the sour men on the other. When the English went on shore, armed, he beckened

O

to them to come and fit by him; which they did, and he made figns of joy and friendship, striking with his hand on his head and breast, and then on theirs, to shew that they were all one. None of his people spoke a word; and when the English offered them presents, he took them all into his own possession; making figns that they were his servants, and that all which they had, belonged to him.

After this interview, the natives came in great numbers and brought skins, coral, and materials for dyes, but when Granganimeo was present, none were permitted to trade, but himself and those who had a piece of copper on their heads. Nothing pleased him so much as a tin plate, in which he made a hole and hung it over his breast, as a piece of desensive armour. He supplied them every day with venison, fish, and fruits, and invited them to visit him at his village, on the north end of an island called Roanoke.

This village confifted of nine houses, built of cedar, and fortified with share possibles. When the English arrived there in their boat, Granganimeo was absent; but his wife entertained them with the kindest hospitality, we had their seet and their clothes, order-

p,

ſt,

ille

nd

he

ing

all

1 1

in

and

meo

ade,

op-

him

de a

piece

verv

vited

orth

built

des.

poat,

Cn-

lity,

der-

ed their boat to be drawn ashore and their oars to be secured; and then seasted them with venison, fish, fruits, and homony.* Whilst they were at supper, some of her men came in from hunting, with their bows and arrows in their hands ; on which her guests began to mistrust danger; but she ordered their bows to be taken from them, and their arrows to be broken; and then turned them out at the gate. The English however thought it most prudent to pass, the night in their boat, which they launched and laid at anchor. At this she was much grieved; but, finding all her folicitations ineffectual, the ordered the victuals in the pots to be put on board, with mats to cover the people from the rain; and appointed feveral persons of both fexes to keep guard on the beach during the whole night... Could there be a more engaging specimen of generous hospitality?

These people were characterized as "gentle, loving and faithful; void of guile and treachery; living after the manner of the golden age; caring only to feed themselves, with such food as the soil affordeth, and to defend

^{*} Homony is made of Indian corn beaten in a mortar and separated from the bran; then boiled either by itself or in the broth of meat.

defend sthemselves from the cold, in their thort wilter." new Least between the as and

No farther discovery was made of the country by these adventurers. From the natives they obtained forme undertain account of its geography, and of a ship which had been wrecked on the coast between twenty and thirty years before. They carried away two of the natives, Wanchese and Manteo, and arrived in the west of England about the middle of September.

The account of this discovery was so welcome to Queen Elizabeth, that the named the country Virginia; either in memory of her own virginity, or because it retained its virgin purity, and the people their primitive simplicity.

About this time Raleigh was elected knight of the shire, for his native county of Devon; and in the Parliament which was held in the succeeding winter, he caused a bill to be brought into the House of Commons to confirm his patent for the discovery of foreign countries. After much debate, the bill was carried through both houses, and received the royal assent. In addition to which, the Queen conferred on him the order of Knighthood.*

A fecond

A second expedition being resolved on, Sir, Richard Grenville himself took the command and with feven veffels, large and small, failed from Plymouth, on the ninth of April, 1585.+ They went in the usual course by the Canaries and the West Indies; where they took two Spanish prizes; and, after narrowly escaping shipwreck on Cape Fear, arrived at Wococon

the 26th of June. I

71-

rés

its

en

ind

wo

and

iid-

vel-

the

her

vir-

fim-

35 1

ight

on;

the

be be

con-

reign

was

l the

ueen

d.*

d

The natives came, as before, to bid them welcome and to trade with them. whom they had brought back, proved a faithful guide, and piloted them about from place to place. In an excursion of eight days with their boats, they visited several Indian villages, on the islands and on the main, adjoining to Albemarle Sound. At one place, called Aquascogok, an Indian stole from them a Inquiry being made, the offenfilver cup, der was detected and promised to restore it; but the promise being not speedily performed, a hasty and severe revenge was taken, by the orders of Grenville; the town was burnt and the corn destroyed in the fields, (July 16) whilst

+ Hakluyt, iii. 251.

Mr. Stith mistakes in faying May 26, and Sir William Keith, who copies from him, adopts the same mistake.

214 RALEIGH.

whilst the affrighted people sled to the woods for safety. From this ill judged act of violence, may be dated the missortunes and failure of this colony.

Leaving one hundred and eight persons to attempt a settlement, Grenville proceeded with his sleet to the island of Hatteras; where he received a visit from Granganimeo, and then sailed for England. On the 18th of September he arrived at Plymouth; with a rich Spanish prize which he had taken on the passage.

Of the colony left in Virginia, Ralph Lane was appointed Governor. He was a military man, of confiderable reputation in the feafervice. Philip Amadas, who had commanded in the first voyage, was Admiral. They chose the island of Roanoke in the mouth of Albemarle Sound, as the place of their residence; and their chief employment was to explore and survey the country, and describe the persons and manners of its inhabitants. For these purposes, Sir Walter Raleigh had sent John Withe, an ingenious painter; and Thomas Heriot, a skilful mathematician, and a man of curious observation: both of whom performed

performed their parts with fidelity and fuc-

to

ed

re

nd

of

a

on

(位)

ine

агу

ea-

ndney

of

esi-

to

ribe

nts.

had

and

and

om

The farthest discovery which they made to the southward of Roanoke was Secotan, an Indian town between the rivers of Pamptico and Neus, distant eighty leagues. To the northward they went about forty leagues, to a nation called Chesepeags, on a small river now called Elisabeth, which falls into Chesepeag Bay, below Norfolk. To the westward they went up Albemarle Sounu and Chowan river, about forty leagues, to a nation called Chowanogs; whose King, Menatonona, amused them with a story of a copper mine and a pearl fishery; in search of which they spent much time and so exhausted their provisions,

The drawings which Mr. Withe made were engraven and printed at Frankfort (1590,) by Theodore De Bry. They represent the persons and habits of the natives, their employments, diversions and superstitions. From these, the prints in Beverley's history of Virginia are copied.

Mr. Heriot wrote a topographical description of the country and its natural history, which is preserved in Hakluyt's collection vol. iii, 226. It was translated into Latin, and published by De Bry in his collection of voyages. It has been supposed that Raleigh himself came to Virginia with this colony. This is a mistake, grounded on a mistranslation of a passage in Heriot's narrative. It is thus expressed in English "The actions of those who have been by Sir Walter Raleigh therein employed." Which is thus rendered in the Latin translation, "qui generosum D. Walterum Ralegh, in eam regionem comitati funt." Stith, p. 22.

that they were glad to eat their dogs before they returned to Roanoke.

During this excursion, their friend Granganimeo died; and his brother Wingina difcovered his hostile disposition toward the colony. The return of Me? Lane and his party? from their excursion, gave a check to his malice for a while; but he fecretly laid a plot for their destruction; which being betrayed to the English, they seized all the boats on the island. This brought on a skirmish, in which five or fix Indians were killed, and the rest sled to the woods. After much jealousy and diffimulation on both fides. Winging was drawn into a snare; and with eight of his men, fell a facrifice to the refentment of the English.

In a few days after Wingina's death, Sir Francis Drake, who had been cruifing against the Spaniards in the West Indies, and had received orders from the Queen to visit this colony, arrived with his fleet on the coast; and by the unanimous desire of the people, took them all off and carried them to England, where they arrived in July 1586.

Within a fortnight after the departure of this unfortunate colony, Sir Richard Grenville

re

11-164

ol-

ty;

al-

lot

yed

on

' in

the

ouly

was

his

the

3.

Sir

ainst

had

this

and

took

and,

e of

ville

d

arrived with three ships for their relief. Finding their habitation abandoned, and being unable to gain any intelligence of them , he landed fifty mens on the island of Roanoke, plentifully supplied with provisions for two years, and then returned to England, it is the

- The next year (1987) three ships were sent; under the command of John White, who was appointed Governor of the colony, with twelve Counfellors To them Raleigh gave a charter of incorporation for the city of Raleigh, which he ordered them to build on the river Chesepeag, the northern extent of the discovery. After narrowly escaping shipwreck on Cape Fear, they arrived at Hatteras, on the 22d of July, and fent a party to Roanoke to look for the second colony of fifty men. They found no person living, and the bones of but one dead. The huts were standing: but were overgrown with bushes and weeds. In conversation with some of the natives, they were informed, that the colony had been deftroyed by Wingina's people, in revenge of his death. " to there it to a long of the floor

Mr. White endeavoured to renew a friendly intercourse with those natives; but their jealoufy rendered them implacable. He therefore

fore went across the water to the main with a party of twenty five men, and came suddenly on a company of friendly Indians, who were seated round a fire, one of whom they killed before they discovered the mistake.

Two remarkable events are mentioned as happening at this time; one was the baptism of Manteo, the faithful Indian guide; the other was the birth of a female child, daughter of Ananias Dare, one of the Council; which, being the first child born in the colony, was named Virginia.

By this time (August 21) the ships had unloaded their stores and were preparing to return to England. It was evident that a farther supply was necessary, and that some person must go home to solicit it. A dispute arose in the Council on this point, and after much altercation, it was determined, that the Governor was the most proper person, to be sent on this errand. The whole colony joined in requesting him to proceed, promising to take care of his interest in his absence. With much reluctance he consented, on their subscribing a testimonial of his unwillingness to quit the plantation. He accordingly sailed on the 27th of August, and arrived in England

ith

en-

vho

hey

ilety.

d as

tifm

the

gh-

cil;

olo-

Sept for

un-

re-

rth=

erfon

arofe

huch

Gov-

fent

ed in

take

With

fub-

fs to

d on

land

the following November. The nation was in a state of alarm and apprehension on account of the war with Spain, and of the invincible armada, which had threatened it with an invasion. Sir Walter Raleigh was one of the Queen's Council of war, as were also Sir Richard Grenville and Mr. Lane. Their time was wholly taken up with public consultations, and Governor White was obliged to wait, till the plan of operations against the enemy could be adjusted and carried into execution.

The next spring, Raleigh and Grenville, who had the command of the militia in Cornwall, and were training them for the desence of the kingdom; being strongly solicited by White, provided two small barks, which sailed from Biddeford on the 22d of April 1588. These vessels had commissions as ships of war, and being more intent on gain to themselves, than relief to the colony, went in chace of prizes, and were both driven back by ships of superior force, to the great mortification of their patron, and the ruin of his colony.

These disappointments were a source of vexation to Raleigh. He had expended forty thousand pounds, of his own and other men's

money,

220 R A L E I G H,

money, in pursuit of his favourite object; and his gains were yet to come. He therefore made an assignment of his patent (March 7, 1589) to Thomas Smith, and other merchants and adventurers, among whom was Governor White; with a donation of one hundred pounds, for the propagation of the Christian religon, in Virginia. Being thus different gaged from the business of colonization; he had full scope for his martial genius, in the war with Spain.

His assignees were not so zealous in the prosecution of their business. It was not till the spring of 1590, that Governor White could return to his colony. Then, with three ships, he sailed from Plymouth, and passing through the West Indies, in quest of Spanish prizes, he arrived at Hatteras on the 14th of August, From this place they observed a smoke arising on the island of Roanoke; which gave them fome hope that the colony was there subfifting; on their coming to the place, they found old trees and grafs burning, ofbut no human being. On a post of one of the houses they saw the word Greatun, which gave them fome hope, that at the island of that name they should find their friends.

friends. They failed for that ifland; which lay fouthward of Platteras; but a violent florm arising, in which they lost their anchors, they were obliged to quit the inhospitable coast and return home; nor was any thing afterward heard of the unfortunate colony.

and

fore

h. 7.

ch

- 40

imp

hrift.

den+

be

the

pro-

1 the

could

three

affing

anish

th of

red a

oke;

olony

o the

ning,

one

t the

ds.

The next year (1501) Sir Richard Grenville was mortally wounded in an engagement with a Spanish fleet ; land died on board the Admiral's ship, where he was prisoner.

Raleigh, though disengaged from the busimess of colonizing Virginia, fent five times at his own expense to feek for and relieve his friends; but the perfens whom he employed, having more profitable business in the West Indies, either went not to the place, or were forced from it by Itres of weather it being a tempestuous region, and without any late harbour. The last attempt which he made, wasvin 1602; the year before his imprilonment; an event which gratified the malice of his enemies, and prepared the way for his death; which was much less ignominious to him than to his fovereign, King James I, the British Solomon; successor to Elizabeth, the

This

As a specimen of the language of that time, let the sender take the following extract from Purchas.

This unfortunate attempt to fettle a colony in Virginia, was productive of one thing which will always render it memorable, the introduction of tobacco into England. Cartier, in his visit to Canada, fifty years before, had observed that the natives used this weed fumigation, but it was an object of disgust to Frenchmen. Ralph Lane, at his return in 1,86, brought it first into Europe; and Raleigh, who was a man of gaicty and fashion, not only learned the use of it himself, but introduced it into the polite circles; and even the Queen herself gave encouragement to it. Some humourous stories respecting it are still remembered. Raleigh laid a wager with the Queen, that he would determine exactly, the weight of smoke which issued from his pipe. This he did by first weighing the tobacco and then the ashes. When the Queen paid the wager, the pleafantly observed, that many labourers had turned their gold into smoke; but that he was the first who had converted fmoke into gold.

It.

and I comme a mild on

[&]quot;He [i. e. King James] is beyond comparison a meer transcendent, beyond all his predecessors, princes of this realm; beyond the neighbouring princes of his own time; beyond the conceit of subjects dazzled with so much brightness; beyond our victorious Deborah, not in sex alone, but as peace is more excellent than war, and Solomon than David; in this also that he is, and we enjoy his present sunshine."

It is also related that a servant of Sir Walter, bringing a tankard of ale into his study as he was smoking his pipe, and reading, was so alarmed at the appearance of smoke, issuing out of his mouth, that he threw the ale into his face, and ran down to alarm the family, crying out that his master was on fire.

King James had so refined a taste, that he not only held this Indian weed in great abhormence himself, but endeavoured, by proclamations and otherwise, to prevent the use of it among his subjects. But all his zeal and authority could not suppress it. Since his time it has become an important article of commerce, by which individuals in Europe and America, as well as colonies and nations, have risen to great opulence.

The course of the contract of the contract of the first of the contract of the

Truly of the little of the little of the party of

1.41

the tempine the war is in the John in the last of the

r tranfim; beond the beyond fore exthat he

ony

nich

tro-

in

had

reed

gust

turn

and

nion,

t in-

even

o it.

Rill

1 the

the

pipe.

o and

the

n la-

oke :

erted

X. JOHN DE FUCA.

The section is

WHEN the existence of a western continent was known to the maritime nations of Europe, none great object of their inquity was, to find, through some openings which appeared in it, a passage to India and China. For this purpose several expensive and unsuccessful voyages were made; and every hint which could throw any light on the subject was except sought and attended to, by those who considered its importance;

Houn of Cephalonia in the Adriatic gulf. He had been employed in the service of Spain, in the West Indies, as a mariner and pilot, above forty years. Having lost his fortune, amounting (as he said) to sixty thousand ducats, when the Acapulco ship was taken, by Captain Cavendid an Englishman; and being disappointed of the recompense which he had expected from the court of Spain; he returned in disgust, to his native country, by the way of Italy; that he might spend the evening of his life, in peace and poverty, among his friends.

At Florence he met with John Douglas, an Englishman, and went with him to Venice. There, Douglas introduced him to Michael Lock, who had been Consul of the Turkey company at Aleppo, and was then occasionally resident in Venice. (A. D. 1596.)

In conversation with Mr. Lock, De Fuca gave him the following account of his adventures.

Mexico, as pilot of three small vessels, to discover the straits of Anian, on the western coast of America; through which, it was conjectured that a passage might be found, into some of the deep bays on the eastern side of the continent. This voyage was frustrated, by the misconduct of the commander, and the mutiny of the seamen.

"In 1592 the Viceroy sent him again, with the command of a caravel and a pinnace, on the same enterprize. Between the latitudes of 47° and 48° N. he discovered an inlet, into which he entered and sailed more than twenty days. At the entrance was a great headland, with an exceeding high pinnacle or spired rock, like a pillar. Within the strait, the land stretched N. W. and N.E. and also E. and S.E. It was

P

much

At

ons

in-

ngs

and

five

SV

the

l to,

the

He

n, in

bove

unt-

vhen

ptain

isap-

d ex-

arned

way

ng of

his

226

much wider within, than at the entrance, and contained many islands. The inhabitants were clad in the skins of beasts. The land appeared to be fertile like that of New Spain, and was rich in gold and silver.

"Supposing that he had accomplished the intention of the voyage and penetrated into the North Sea; but not being strong enough, to resist the force of the numerous savages, who appeared on the shores; he returned to Acapulco, before the expiration of the year."

Such was the account given by De Fuca; and Mr. Lock was so impressed with the sincerity of the relation and the advantages which his countrymen might derive from a knowledge of this strait; that he earnestly urged him to enter into the service of Queen Elizabeth, and perfect the discovery. He succeeded so far, as to obtain a promise from the Greek, though sixty years old; that if the Queen would furnish him with one ship, of forty tons, and a pinnace, he would undertake the voyage. He was the more easily persuaded to this, by a hope that the Queen would make him some recompence for the loss of his fortune by Capt. Cavendish.

Mr. Lock wrote to the Lord Treasurer Cecil, Sir Walter Raleigh and Mr. Hakluyt, requesting that they would forward the scheme, and that one hundred pounds might be advanced to bring De Fuca to England. The scheme was approved; but the money was not advanced. Lock was so much engaged in it, that he would have sent him to England at his own expense; but he was then endeavouring to recover at law, his demands from the Turkey company, and could not disburse the money. The pilot therefore returned to Cephalonia; and Lock kept up a correspondence with him, till 1602, when he heard of his death.

Though this account, preserved by Pur-

, and

were

pear-

and

10 4. 10

d the

into

ough,

vages,

red to

year."

Puca;

e fin-

which

cnow-

urged

Eliza-

cceed-

m the

if the

hip, of

lertake

y per-

Queen

or the

Mr.

Though this account, preserved by Purchas,* bears sufficient marks of authenticity; yet it has been rejected as fabulous for nearly two centuries; and is treated so even by the very candid Dr. Forster. Recent voyages however, have established the existence of the strait; and De Fuca is no longer to be considered as an impostor; though the gold and silver in his account were but conjectural.

The strait which now bears his name is formed by land, which is supposed to be the

continent

^{*} Lib, iv, chap. xx, p. 849. + Northern voyages, p. 451.

continent of America on one fide; and by a very extensive cluster of islands on the other. Its fouthern entrance lies in lat. 48° 20' N. long. 124° W. from Greenwich, and is about feven leagues wide. On the larboard fide, which is composed of islands, the land is very mountainous; rising abruptly in high and sharp peaks. On the starboard side, is a point of land terminating in a remarkably tall rock, called the pillar. Within the entrance, the passage grows wider, extending to the S. E. N. and N. W. and is full of islands. On the E. and N. E. at a great distance are seen the tops of mountains; supposed to be on the continent; but the ships trading for furs have not penetrated far to the eastward; the sea otters being their principal object, and the land furs of small consideration. For this reason, the eastern boundary of the inland sea is not yet fully explored. The strait turns to the N. and N. W. encompassing a large cluster of islands, among which is situate Nootka Sound, and comes into the Pacific ocean again in lat. 51° 15', long. 128° 40', This extremity of the strait is called its northern entrance, and is wider than the fouthern. Another

1 a

er.

N.

out

de,

ery

and

oint

ck,

the

. E.

the

the

the

have

e sea

the

this

d sea

ns to

large

tuate acific

° 40'.

orth-

hern.

her

Another strait has been lately seen which is supposed to be that of De Fonte, a Spanish Admiral, discovered in 1640; the existence of which has also been treated as fabulous. The cluster of islands, called by the British seamen Queen Charlotte's, and by the Americans, Washington's islands, are in the very spot where De Fonte placed the Archipelago of St. Lazarus.* The entrance only of this strait has been visited by the fur ships. It lies in lat. 54° 35' and long. 131° W.†

These recent and well established facts may induce us, to treat the relations of former voyages with decent respect. The circumnavigation of Africa by the ancient Phenicians, was for several ages deemed sabulous by the learned Greeks and Romans. But its credibility was fully established by the Portuguese discoveries in the sisteenth century. In like manner the discoveries of De Fuca and De

Fonte

^{*} See the Critical Review, January, 1791.

The formation I am indebted to Captain ROBERT GRAY; who has the last summer, (1793) returned from a second circumnavigation of the globe in the ship Columbia of Boston. He has sailed quite through the strait of De Fuca; and seen the entrance of that of De Fonte. The latitudes and longitudes of these places are taken from a very neat and accurate map of the N. W. coast of America, drawn by Mr. HASWELL, first Mate of the Columbia in her late voyage,

Fonte which have long been fligmatized by geographers as pretended, and marked in their maps as imaginary, are now known to have been founded in truth, though from the imperfection of instruments or the inaccuracy of historians, the degrees and minutes of latitude and longitude were not precifely marked, and though some circumstances in their accounts are but conjectural. Farther discoveries may throw new light on the subject, and though perhaps a N. W. passage, by sea, from the Atlantic into the Pacific may not exist; yet bays, rivers and lakes are fo frequent in those northern regions of our continent that an inland navigation may be practicable.

It has been fuggested that the company English merchants who enjoy an exclusive trade to Hudson's Bay have, from interested motives, concealed their knowledge of its western extremities. Whether there be any just foundation for this censure, I do not pretend to determine; but a furvey is faid to be now making, from which, it is hoped, that this long contested question of a N. W. pass-

age will receive a full folution.

XI. BARTHOLOMEW

XI. BARTHOLOMEW GOSNOLD

ស្នង ១ អា ស្គួស្ស រូបថា ការសំប

HE unfortunate issue of Raleigh's attempt to make a settlement in America, together with the war with Spain, which continued for feveral years, gave a check to the spirit of colonizing. In the beginning of the feventeenth century it was revived by BAR-THOLOMEW GOSNOLD, an intrepid mariner in the west of England. At whose expense he undertook his voyage, to the northern part of Virginia, does not appear; but, on the 26th of March 1602, he failed from Falmouth, in Cornwall, in a small bark, with thirty two men. Instead of going by the way of the Canaries and the West Indies, he kept as far north as the winds would permit, and was the first Englishman who came in a direct course to this part of America.

On the 14th of May they made the land, and met with a shallop of European fabric, in which were eight savages, one of whom was dressed in European clothes; from which they concluded that some unfortunate fishermen of Biscay or Brittany, had been wrecked on the coast.

P 4

The

EW

by

eir

SVE

m-

of

ude

and

ints

may

ugh

the

yet

hofe

in-

y W

ufive

ested

f its

any

preto be

that passThe next day they had again fight of land, which appeared like an island, by reason of a large sound which lay between it and the main. This sound they called Shole Hope. Near this cape they took a great number of cod, from which circumstance they named the land Cape Cod. It is described as a low sandy shore in the latitude of 42°. The Captain went on shore and sound the sand very deep. A young Indian, with plates of copper hanging to his ears, and a bow and arrows in his hand, came to him, and in a friendly manner offered his service.

On the 16th, they coasted the land southerly, and at the end of twelve leagues discovered a point, with breakers at a distance; and, in attempting to double it, came suddenly into shoal water. To this point of land they gave the name of Point Care; it is now called Sandy Point, and forms the southeastern extremity of the county of Barnstable, in Massachusetts.

Finding themselves surrounded by shoals and breakers, they lay at anchor till they had examined the coast and soundings in their boat; during which time some of the natives made them a visit. One of them had a plate

ind,

of a

the

ope.

of med

low

Cap-

very

pper.

s in

nan-

uth-

cov-

and.

r in-

they

call-

stern

e, in

hoals

had

their

atives

plate of of copper over his breast, a foot in length and half a foot in breadth; the others had pendants of the same metal at their ears: they all had pipes and tobacco, of which they were very fond.

In surveying the coast they discovered breakers lying o.F a point of land, which they denominated Gilbert's Point; it is now called Point Gammon, and forms the eastern side of the harbour of Hyennes.

On the 19th they passed the breach of Gilbert's Point, in four and five fathoms of water, and anchored a league or more to the westward of it. Several hummocks and hills appeared, which at first were taken to be islands; these were the high lands of Barnstable and Yarmouth.

To the westward of Gilbert's Point, appeared an opening, which Gosnold imagined to have a communication with the supposed found which he had seen westward of Cape Cod; he therefore gave it the same name shole Hope; but finding the water to be no more than three sathoms deep, at the distance of a league, he did not attempt to enter it. From this opening, the land tended to the southwest; and, in coasting it, they came to

an island to which they gave the name of Martha's Vineyard. This island is described as "distant eight leagues from Shole Hope, five miles in circuit, and uninhabited; full

of wood, vines and berries: here they faw deer and took abundance of cod." . Will to

From their station off this island, where they rode in eight fathoms, they failed on the 24th grand doubled the cape of another island, next to it, which they called Dover cliff: this course brought them into a found, where they wanchored for the night, and the next morning fent their boat to examine another cape, which lay between them and the main, from which projected a ledge of rocks, a mile into the sea, but all above water, and not dan-Having passed round them, they gerous. came to anchor again, in one of the finest founds, which they had ever feen; and to which they gave the name of Gosnold's Hope. On the northern fide of it was the main; and on the fouthern, parallel to it, at the distance of four leagues, was a large island which they called Elizabeth, in honor of their Queen. On this island they determined to take up their abode; and pitched upon a small woody islet in the middle of a fresh pond, as a safe place

e of

ibed

ope,

full

faw

here the

and,

:liff:

here

next

other

nain,

mile

dan-

they

finest

d to

lope.

tance

they

ueen.

e up

oody

fafe

ce

place to build their fort. A little to the northward of this large island lay a small one half a mile in compass, and full of cedars. This they called Hill's Hap. On the opposite northern shore appeared another similar elevation to which they gave the name of Hap's Hill.

By this description of the coast it is evident that the found into which Gosnold entered was Buzzard's Bay. The island which he called Martha's Vineyard, was not that which now goes by that name, but a small island, the easternmost of those which are known by the name of Elizabeth's islands. It is called by the Indians Nenimissett; its present circumference is about four miles, but it has doubtless been diminished since Gosnold's time, by the force of the tides which fet into and out of the bay with great rapidity. Its natural productions and pleasant fituation anfwer well to his description; and deer are frequently seen and hunted upon it: but none were ever known to have been on the great island, now called Martha's Vineyard; which is above twenty miles in length and was always full of inhabitants. For what reason and at what time the name was trans-

ferred

ferred from the one to the other, I have not yet learned.

The cliff named Dover is supposed to be the eastern head of a small island which was called by the natives Onky Tonky, and is now corrupted into Uncle Timmy. The rocky ledge is called Rattlesnake Neck. Hill's Hap consists now of two very small islands called Wicpeckets. There is every appearance that these were formerly united; and there are now a few cedars on them. Hap's Hill, on the opposite part of the main, is a small elevated island, of an oval form, near the mouth of a river which passes through the towns of Wareham and Rochester. It is a conspicuous object to navigators.

The island on which Gosnold and his company took up their abode, is now called by its Indian name Naushaun, and is the property of the Honourable JAMES BOWDOIN, of Boston, to whom I am indebted for these remarks on Gosnold's journal, which is extant at large

in Purchas's collections.*

Near the fouthwest end of Naushaun is a large fresh pond; such an one as answers to Gosnold's description, excepting that there is

by its rty of Bofmarks

in is a ers to here is

no illet in the middle of it. The shore is sandy; but what revolution may have taken place within the space of almost two centuries past, we cannot say.

Whilst some of Gosnold's men laboured in building a fort and store house on the small island in the pond, and a flat boat to go to it; he crossed the bay in his vessel and discovered the mouths of two rivers: one was that near which lay Hap's Hill, and the other, that, on the shore of which the town of New-Bedford is now built.

After five days absence, Gosnold returned to the island and was received by his people with great ceremony; on account of an Indian chief and fifty of his men who were there on a visit. To this chief they presented a straw hat and two knives; the hat he little regarded; but the knives were highly valued. They seasted these savages with fish and mustard, and diverted themselves with the effect of the mustard on their noses. One of them stole a target, but it was restored. They did not appear to be inhabitants, but occasional visitants at the island, for the sake of gathering shell-fish. Four of them remained, after the others

were

237.

were gone, and helped the English to dig the roots of sassafras; with which, as well as the furs which they bought of the Indians, the vessel was loaded.

After spending three weeks in preparing a store house, when they came to divide their provision, there was not enough to victual the ship, and to subsist the planters till the ship's return. Some jealousy also arose about the intentions of those who were going back; and after five days consultation they determined to give up their design of planting, and return to England. On the eighteenth of June they sailed out of the bay through the same passage by which they had entered it; and on the twenty third of July they arrived at Exmouth, in the west of England.

Gosnold's intention was to have remained with a part of his men, and to have sent Gilbert, the second in command, to England, for farther supplies; but half of so small a company would not have been a sufficient number to resist the savages, had they been disposed to attack them.

After his return to England he was indefatigable in his endeavours to forward the fettling fettling of a colony in America, and was one of those who embarked in the next expedition for Virginia, where he had the rank of a Counsellor, and where he died in the year

s the

the

ing a their al the fhip's

t the back: rmin-

nd re-June

fame

nd on

nained t Gil-

d, for

com-

num-

sposed

indee set-

ng

XII. JOHN

हरते, तर है हिन्देन होते पानी जा के ति है कर है है is the collection which the desire in applies the silling in the

of the street of the best of the second Comment of the state of the sta

Still It Trailed and fourth the leafffile office of the boat take the boat is

maken a in all lives by reside the city with it sets they she will broad over the transfer

the tell of the thirty of the tell is a load of which is a comment of the way

a real traction is a replied of the MA

The life to the state of the same of the s

2010 10 11 11

THOUGH the early part of the life of this extraordinary man was spent in foreign travels and adventures which have no reference to America; yet the incidents of that period so strongly mark his character, and give such a tincture to his subsequent actions, and are withal so singular in themselves, that no reader (it is presumed) will censure the introduction of them here as impertinent.

He was born at Willoughby, in Lincoln-shire, in the year 1579. From the first dawn of reason, he discovered a roving and romantic genius, and delighted in extravagant and daring actions among his school sellows. When about thirteen years of age, he sold his books and satchel, and his puerile trinkets, to

raife

* This is determined by an infeription annexed to his portrait on his map of New-England-" Ætat 37. Anno 1616."

This portrait represents him clad in armour and under it are these verses:

"Such are the lines that shew thy face; but those That shew thy grace and glory brighter bee; Thy faire discoveries and sowle overthrowes Of salvages much civilized by thee, Best shew thy spirit, and to it glory win, So thou are brasse without, but golde within."

life reign eferthat and ions. that ie in-

colndawn mant and lows. ld his ets, to aise ortrait on

er it are

raife money, with a view to convey himself privately to fea; but the death of his father put a stop for the present to this attempt, and threw him into the hands of guardians, who endeavoured to check the ardour of his genius, by confining him to a compting house. Being put apprentice to a merchant at Lyna, at the age of fifteen, he at first conceived hopes that his master would send him to sea in his service. but this hope failing, he quitted his mafter. and with only ten shillings in his pocket, entered into the train of a young nobleman who was travelling to France of At Orleans he was discharged from his attendance on lord Bertie. and had money given him to return to England. With this money he visited Paris, and proceeded to the Low Countries, where he enlisted as a foldier, and learned the rudiments of war, a science peculiarly agreeable to his ardent and active genius. Meeting with a Scots gentleman abroad, he was perfuadto pass into Scotland, with the promise of being strongly recommended to King James; but being baffled in this expectation, he returned to his native town, and finding no company there which fuited his tafte, he built a booth in a wood, and betook himself

to the study of military history and tactics, diverting himself at intervals with his horse and lance; in which exercise he at length sound a companion, an Italian gentleman, rider to the earl of Lincoln, who drew him from his sylvan retirement to Tattersal.

Having recovered a part of the estate which his father had left him, he put himself into a better condition than before, and fet off again on his travels, in the winter of the year 1596, being then only seventeen years of age. His first stage was Flanders, where meeting with a Frenchman who pretended to be heir to a noble family, he, with his three attendants, prevailed upon Smith to go with them to France. In a dark night they arrived at St. Valery in Picardy, and, by the connivance of the ship master, the Frenchmen were carried ashore with the trunks of our young traveller, whilst he was left on board till the return of the boat. In the mean time they had conveyed the baggage out of his reach, and were not to be found. A failor on board, who knew the villains, generously undertook to conduct him to Mortaine where they lived, and supplied his wants till their arrival at the place. Here he found their friends, from whom he could gain no recompence; but the report

report of his fufferings induced feveral persons of distinction to invite him to their houses.

Eager to pursue his travels, and not caring to receive favours which he was unable to requite, he left his new friends and went from port to port in fearth of a ship of war. In one of these rambles, near Dinan, it was his chance to meet one of the villains who had robbed him. Without speaking a word, they both drew; and Smith having wounded and difarmed his antagonist, obliged him onfess his guilt before a number of perwho had affembled on the occasion. Satisfied with his victory, he retired to the feat of an acquaintance, the earl of Ployer, who had been brought up in England, and having received supplies from him, he travelled along the French coast to Bayonne, and from thence croffed over to Marfeilles; visiting and observing every thing in his way which had any reference to naval or military architecture.

At Marseilles he embarked for Italy, in company with a rabble of pilgrims. The ship was forced by a tempest into the harbour of Toulon, and afterward was obliged by a contrary wind to anchor under the little island of St. Mary, off Nice, in Savoy. The bigotry of the pilgrims made them ascribe

Q 2 their

but the

di-

bni nd

the

Cyl-

hich

into off

year sof

here

ed to

three

with rrived

onniwere

young ll the

they

reach.

board.

ertook lived,

at the

, from

their ill fortune to the prefence of a heretic on board. They devourly curfed Smith, and his Que a Elizabeth, and in a fit of pious rage threw him into the fat. He fwam to the island, and the next day was taken on board a thip of St. Malo which had also put in there for thelier. The master of the thip, who was well known to his noble friend the earls of Ployer, entertained him kindly, and carried him to Alexandria in Egypt; from thence he coasted the Levant and on his return had the high fatisfaction of a havale engagement with a Venetian ship, which they took and rifled of her vich cargo. Smith was fer on fliore at Antibes with at box of a thousand chequins, (about 2000 dollars) by the help of which he made the tour of Italy, croffed the Adriatic and travelled into Stiria, to the feat of Ferdinand, Archdoke of Austria. Here he met with an English and an Irish Jesuit who introduced him to lord Eberspaught. baron Kizel and other officers of diffinction. and here he found full tope for his genius; for the emperor being then at war with the Turks, he entered into his army as a volunteer. A. Clar of artists of

n

is

ge .

hc

1/2

SEC

129

of

im

he

nad

ent

and

on

and

elp

fled

the

lere fuit

ght.

ion,

ûŝ";

the

vol-

He had communicated to Eberfraught a method of conversing at a distance by signals made with torches, which being alternately shown and hidden a certain number of times, designated every letter of the alphabet. He had foon after an opportunity of making the experiment. Eberspaught being besieged by the Turks in the strong town of Olimpach, was cut off from all intelligence and hope of fuccour from his friends. Smith proposed his method of communication to baron Kizel, who approved it, and allowed him to put it in practice.* He was conveyed by a guard to a hill within view of the town, and fufficiently remote from the Turkish camp. At the display of the fignal, Eberspaught knew, and anfwered it, and Smith conveyed to him this intelligence, "Thursday night, I will charge Level t. J. weblattage the first tilened (On and

The method is this. First, three terches are shown in a dine equi-distant from each other, which are inswered by three others in the same manner. Then the message being written as briefly as possible, and the alphabet divided into two parts, the letters from A to L are signified by showing and hiding one light, as often as there are letters from A to that letter, which you mean. The letters from M to Z by two lights in the same manner. The end of a word is signified by showing three lights. At every letter, the light stands till the other party may write it down and answer by his signal, which is one light.

on the East, at the alarm sally thou." The answer was "I will." Just before the attack, by Smith's advice, a great number of salse fires were made on another quarter, which divided the attention of the enemy and gave advantage to the assailants; who, being assisted by a sally from the town, killed many of the Turks, drove others into the river, and threw succours into the place, which obliged the enemy the next day to raise the siege. This well conducted exploit, produced to our young adventurer, the command of a company, consisting of two hundred and sifty horsemen in the regiment of count Meldrick, a nobleman of Transylvania.

The regiment in which he served being engaged in several hazardous enterprizes, Smith was foremost in all dangers and distinguished himself both by his ingenuity and by his valour; and when Meldrick left the Imperial army, and passed into the service of his native prince, Smith followed him.

At the siege of Regal, the Ottomans derided the slow approaches of the Transylvanian army, and sent a challenge, purporting that the lord Turbisha, to divert the ladies, would sight any single Captain of the Christian troops.

The

The honour of accepting this challenge, being determined by lot, fell on Captain Smith; who, meeting his antagonist on horseback, within view of the ladies on the battlements, at the found of music began the encounter, and in a short time killed him, and bore away his head in triumph to his general the lord Moyzes.

The death of the chief so irritated his friend Grualgo, that he fent a particular challenge to the conqueror, who, meeting him with the same ceremonies, after a smart combat, took off his head also. Smith then in his turn fent a message into the town, informing the ladies, that if they wished for more diverfion, they should be welcome to his head, in cate their third Champion could take it. This challenge was accepted by Bonamolgro, who unhorsed Smith and was near gaining the victory. But remounting in a critical moment, he gave the Turk a stroke with his faulchion which brought him to the ground, and his head was added to the number. For these singular exploits he was honoured with a military procession, consisting of six thousand men, three led horses, and the Turks' heads on the points of three lances. With this ce-

-Q 4

remony

ided nian the ould ops.

he

atof

ter.

and

belled

the

ace,

aife

TO-

and

and fel-

Sift.

en-

nith

hed

val-

erial

tive.

remony Smith was conducted to the pavilion of his general, who, after embracing him, presented him with a horse richly furnished, a fcymitar and belt worth three hundred ducats, and a commission to be major in his regiment. The prince of Transylvania, after the capture of the place, made him a present of his picture fet in gold, and a penfion of three hundred ducats per annum, and moreover granted him a coat of arms bearing three Turks' heads in a shield. The patent was admitted and recorded in the college of Heralds in England, by Sir Henry Segar, garter king at arms. Smith was always proud of this distinguishing honour, and these arms are accordingly blazoned in the frontifpiece to his history, with this motto; and this war.

"Vincere est vivere."

After this, the Transylvanian army was defeated by a body of Turks and Tartars near Rotenton, and many brave men were flain, among whom were nine English and Scots officers, who, after the fashion of that day, had entered into this service, from a religious zeal to drive the Turks out of Christendom. Smith was wounded in this battle and lay among the dead. His habit discovered him

lion

im.

hed.

dred

his:

efter:

elent .

rof i

over.

hree

was .

e of

egar,

read

arms

piece '

1 5

s de-

near

flain,

Scots

had

zeal

dom.

lay

him

to the victors as a person of consequence; they used him well till his wounds were healed, and then sold him to the Basha Bogal, who seat him as a present to his mistress Tragabiguanda at Constantinople, accompanied with a message, as full of vanity as void of truth, that he had conquered in battle a Bohemian nobleman, and presented him to her as a slave,

The present proved more acceptable to the lady than her lord intended. She could fpeak Italian; and Smith, in that language, not only informed her of his country and quality, but converted with her in to pleasing a manner as to gain her affections. The connexion proved to tender, that to fecure him for herfelf and to prevent his being ill used or sold again, the fent him to her brother the Basha of Nalbraitz. in the country of the Cambrian Tartars, on the borders of the sea of Asoph. Her pretence was, that he should there learn the manners and language as well as religion of the Tartars. By the terms in which the wrote to her brother, he suspected her design, and resolved to disappoint her. Within an hour after Smith's arrival he was stripped; his head and beard were shaven, an iron collar was

put

put about his neck; he was clothed with a coat of hair-cloth, and driven to labour among other Christian slaves. He had now no hope of redemption, but from the love of his mistress, who was at a great distance, and not likely to be informed of his misfortune; the hopeless condition of his fellow slaves could not alleviate his despondency.

In the depth of his distress, an opportunity presented for an escape, which to a person of a less courageous and adventrous spirit would have proyed an aggravation of mifery. He was employed in threshing, at a grange, in a large field about a league from the house of his tyrant, who in his daily visits treated him with abusive a language, accompanied with blows and kicks. This was more than Smith could bear, wherefore watching an opportunity when no other person was present, he levelled a stroke at him with his threshing instrument, which dispatched him. Then hiding his body in the straw and shutting the doors, he filled a bag with grain, mounted the Basha's horse, and betaking himself to the defart, wandered for two or three days, ignorant of the way, and fo fortunate as not to meet with a fingle person who might give information

ith a mong hope mift likethe could CA-TI tunity fon of would He e, in a use of edehim with Smith portuhe levng inn hidng the ted the to the ys, ignot; to nt give tion

information of his flight. At length he came to a post erected in a cross road, by the marks. on which he found the way to Moscovy, and in fixteen days arrived at Exapolis on the river Don; where was a Russian garrison, the commander of which understanding that he was a Christian, received him courteously; took off his iron collar, and gave him letters to the other governors in that region. Thus he travelled through part of Russia and Poland, till he got back to his friends in Transylvania; receiving prefents in his way from many perfons of distinction, among whom he particularly mentions a charitable lady, Callamata, being always proud of his connexion with that fex, and fond of acknowledging their favours. At Leipsic he met with his colonel, count Meldrick, and Sigismund, prince of . Transylvania, who gave him 1500 ducats to repair his loffes. With this money he was enabled to travel through Germany, France, and Spain, and having vifited the kingdom of Morocco, he returned by sea to England; having in his passage enjoyed the pleasure of another naval engagement. At his arrival in his native country he had a thousand ducats in his purse, which, with the interest he had remaining

remaining in England, he devoted to feek adventures and make discoveries in NORTH AMERICA.

Bartholomew Gosnold having conceived a favourable idea of America, had made it his business, on his return to England, to solicit affiftance in profecuting discoveries. Meeting with Captain Smith, he readily entered into his views, the employment being exactly fuited to his enterprizing genius. Having engaged Edward Maria Wingfield, a merchant, Robert Hunt, a clergyman, and several others, they prevailed upon a number of noblemen, gentlemen, and merchants, to folicit a patent from the crown, by which the adventurers to Virginia became subject to legal direction, and had the support and encouragement of a wealthy and respectable corporation; which was usually styled the South Virginia company, or the London company, in distinction from the Plymouth company, who superintended the affairs of North Virginia. The date of their patent was April 10, 1606, and on the 19th of the following December, three ships, one of one hundred tons, another of forty, and one of twenty, fell down the river Thames for Virginia. The commander was Christopher

ORTH

1 10 10717 eived a it his folicit Meetentéred exactly ing enrehant. others, olemen, a patent urers to ion, and at of a which compatinction uperin-. The 06, and

ther of he river der was Christopher Newport, an experienced mariner. They had on board the necessary performs and provisions for a colony; and their orders for government were sealed in a box, which was not to be opened till they should arrive in Virginia.

The ships were kept in the Downs by bad weather fix weeks, and afterward had a tempestuous voyage. They took the old route by the Canary and Caribbee illands, and did not make the entrance of Chesapeak Bay till the 26th of April 1607. From the begin ning of their embarkation, there was a jealousy and diffention among the company. Smith and Hunt were friends, and both were envied and suspected by the others. Hunt was judicious and patient, his office fecured him from infult. Smith was ardent and industrious, courteous in his deportment, but liberal in his language. On some suggestions that he intended to usurp the government, and that his confederates were dispersed among the companies of each ship, he was made a prisoner from the time of their leaving the Canaries, and was under confinement when they arrived in the Chesapeak. When the box was opened it was found that Bartholomew Gosnold, John Smith, Edward M. Wingsield, Christopher Newport, John Ratcliff, John Martin, and George Kendal were named to be of the council; who were to chuse a president from among themselves for one year, and the government was vested in them. Matters of moment were to be "examined by a jury, but determined by the major part of the council, in which the president had two voices." When the council was sworn, Wingsield was chosen president, and a declaration was made of the reasons for which Smith was not admitted and sworn among the others.

Seventeen days from their arrival were spent in seeking a proper place for their first plantation. The southern point of the bay was named Cape Henry, and the northern Cape Charles, in honour of the two sons of King James. To the first great river which they discovered they gave the name of their sovereign; and the northern point of its entrance was called Point Comfort, on account of the good channel and anchorage which they found there. On the slats they took plenty of oysters, in some of which were pearls; and on the plain they found large and ripe strawberries.

berries, which afforded them a delicious re-

I. M.

Rat-

1 were

chuse

or one

them.

ned by

part of

ad two

fworn.

decla-

which

ong the

re spent

planta-

bay was

rn Cape

of King

ch they

eir fove-

entrance

t of the

ey found

lenty of

rls; and

e strawerries,

Having met with five of the natives, they invited them to their town, Kecoughtan, where Hampton is now built. Here they were featled with cakes made of Indian corn, and regaled with tobacco and a dance of In return they presented the natives beads and other trinkets. Proceeding up the river, another company of Indians appeared in arms. Their chief, Apamatica, holding in one hand his bow and arrow, and in the other a pipe of tobacco, demanded the cause of their coming; they made figns of peace, and were hofpitably received. On the 13th of May, they pitched upon a peninfula where the thips could lie in fix fathom water, moored to the trees, as the place of their intended fettlement. Here they were visited by Paspiha, another Indian chief, who being made acquainted with their delign, offered them as much land as they wanted, and afterward fent them a deer for their entertainment. On this fpot, they piched their tents, and gave it the name of James-town.

Every man was now employed either in digging and planting gardens, or making nets,

or in cutting and riving timber to relade the ships. The president at first would admit of no martial exercise, nor allow any fortifications to be made excepting the boughs of trees thrown together in the form of a half moon. Captain Newport took Smith and twenty more with him to discover the head of James-river. In fix days they arrived at the falls, and erecting a cross, as they had at Cape Henry, took possession of the country in the name of King James. In this route they visited Powna's TAN, the principal Indian chief, or emperor. His town confisted of twelve houses pleasantly fituate on a hill; before which were three islands, a little below the spot where Richmond is now built. 11 Captain Newport prefented a hatchet to this prince, which he gratefully received, and when some of his Indians murmured at the coming of the English among them, he silenced them by faying "why should we be offended? they hurt us not, nor take any thing by force; they want only a little ground which we can eafily spare." This appearance of friendship was not much relied on, when at their return to James-town, they found that the company had been furprifed at their work by a party of Indians, who had

the

it of:

ifica-

trees

1000

more

river.

erect-

took

King

VHA.

peror.

uantly

three

Rich-

t pre-

ch he

nis In-

Eng-

faying

urt us

want

spare."

much

-town.

urprif-

, who

had

had killed one and wounded seventeen others. A double headed shot from one of the ships had cut off a bough of a tree, which falling among the Indians, terrified and dispersed them. This incident obliged the President to alter the plan of the fort, which was now a triangular palisade with a lunette at each angle; and five pieces of artillery were mounted on the works, which were completed by the 15th of June. It was also found necessary to exercise the men at arms, to mount guard and be vigilant, for the Indians would surprise and molest stragglers, whilst by their superior agility they would escape unhurt.

The ships being almost ready to return, it was thought proper that some decision should be had respecting the allegations against Smith. His accusers affected commiseration, and pretended to refer him to the censure of the company in England, rather than to expose him, to a legal prosecution which might injure his reputation or touch his life. Smith, who knew both their malice and their impotence, openly scorned their pretended pity and defied their resentment. He had conducted himself so unexceptionably in every employment which had been allotted to him, that he had

R

rendered

rendered himself very popular; and his accusers had by a different conduct lost the affections and confidence of the people. Those who had been suborned to accuse him acknowledged their fault, and discovered the secret arts which had been practifed against him. He demanded a trial, and the issue was, that the President was adjudged to pay him two hundred pounds; but when his property was seized in part of this satisfaction, Smith generously turned it into the common store, for the benefit of the colony. Such an action could not but increase his popularity. Many other difficulties had arisen among them, which, by the influence of Smith, and the exhortations of Hunt, their chaplain, were brought to a feemingly amicable conclu-Smith was admitted to his feat in the council, and on the next Sunday they celebrated the communion. At the same time the Indians came in, and voluntarily defired peace. With the good report of these transactions Newport failed for England on the 22d of June, promising to return in twenty weeks with fresh supplies.

The colony thus left in Virginia confifted of one hundred and four persons, in very mis-

affec-Those m acthe feagainst e issue to pay is proaction, mmon such an ularity. among th, and aplain, concluin the elebratme the l peace. **factions** 22d of weeks

accus-

onfisted ry miserable

erable circumstances, especially on account of provisions, to which calamity their long voyage did not a little contribute, both as it confumed their stock, and deprived them of the opportunity of fowing feafonably in the Whilst the ships remained, they could barter with the sailors for bread; but after their departure, each man's allowance was half a pint of damaged wheat, and as much barley, per day: the river, which at the flood was falt, and at the ebb was muddy, afforded them their only drink; it also supplied them with sturgeon and shellfish. kind of food, with their continual labour in the heat of fummer, and their frequent watchings by night in all weathers, having only the bare ground to lie on with but a flight covering, produced diseases among them; which by the month of September carried off fifty persons, among whom was Captain Gosnold. Those who remained were divided into three watches, of whom not more than five in each were capable of duty at once. All this time the President, Wingsield, who had the key of the stores, monopolized the few refreshments which remained, and was meditating to defert the plantation privately in the pinnace, R₂ and

and remove to the West Indies. These things rendered him so hateful to the rest, that they deposed him and elected Ratcliffe in his room; they also removed Kendal from his place in the council, so that by the middle of September, three members only were left.

Ratcliffe, being a man of no resolution nor activity, committed the management of affirs abroad to Smith, in whom his confidence was not misslaced. At the same time the Indians in their neighbourhood brought in a plentiful supply of such provisions as they had, which revived their drooping spirits; and Smith feeing the necessity of exertion to fecure themselves, and provide for the approaching winter, partly by his animating speeches, but more by his example, set them to work in mowing and binding thatch, and in building and covering houses. In these exercises he bore a large share, and in a short time got a fufficiency of houses to make comfortable lodgings for all the people excepting himfelf. This being done, and the provisions which the natives had brought in being expended, he picked a number of the best hands and embarked in a shallop which they and brought from

things

t they

(00ill);

lace in

eptem-

on nor

affirs

ce was

Indians

plenti-

ey had,

s; and

to fe-

proach-

beeches,

work

build-

xercifes

me got

fortable

himself.

ich the

ded, he

nd em-

brought

from

from England, to fearch the country for a-nother fupply.

The party which accompanied Smith in this excursion, consisted of fix men, well armed, but ill provided with clothing and other What was wanting in equipment necessaries. was to be supplied by resolution and address; and Smith's genius was equal to the attempt. They proceeded down the river to Kecoughtan [Hampton] where the natives, knowing the needy state of the colony, treated them with contempt, offering an ear of corn in exchange for a musket, or a sword, and in like proportion for their scant and tattered garments. Finding that courtefy and gentle treatment would not prevail, and that nothing was to be expected in the way of barter, and moreover provoked by their contempt, Smith ordered his boat to be drawn on shore and his men to fire at them. The affrighted natives fled to the woods, whilst the party searched their houses in which they found plenty of corn; but Smith did not permit his men to touch it; expecting that the Indians would return and attack them. They foon appeared to the number of fixty or feverity, formed into a fquare carrying their idol okee, composed of-. R 3

of skins, stuffed with moss and adorned with chains of copper. They were armed with clubs and targets, bows and arrows, and advanced, finging, to the charge. The party received them with a volley of shot, which brought feveral of them to the ground and their idol among them; the rest sted again to the woods, from whence they fent a deputation to offer peace and redeem their god. Smith, having in his hands to valuable a pledge, was able to bring them to his own terms; he stipulated that six of them should come unarmed, and load his boat with corn, and on this condition he would be their friend and give them hatchets, beads and copper. These stipulations were faithfully performed on both fides; and the Indians in addition presented them with venison, turkies, and other birds; and continued finging and dancing till their departure.

The fuccess of this attempt encouraged him to repeat his excursions by land and water; in the course of which he discovered feveral branches of James-River, and particularly the Chickahamony, from whose fertile banks he hoped to supply the colony with provision. But industry abroad will not make

a flourishing

l with

with

nd ad-

rty re-

which

id and

d again

depu-

ir god.

uable a

is own

should

h corn,

r friend

copper.

rformed

addition

es, and

d danc-

ouraged

and wa-

scovered

particu-

se fertile

ny with

ot make

fhing

a flourishing plantation without economy at home. What he had taken pains and rifqued his life to provide, was carelessly and wantonly expended; the traffic with the natives being under no regulation, each person made his own bargain, and by out bidding each other they taught the Indians to fet a higher value on their commodities, and to think themselves cheated when they did not all get the same prices. This bred a jealoufy and fowed the feeds of a quarrel with them, which the colony were in a poor condition to maintain, being at variance among themselves.

The shallop being again fitted for a trading voyage, whilst Smith was abroad on one of his usual rambles, and the people being difcontented with the indolence of Ratcliffe. their president, and the long sickness of Martin; Wingfield and Kendal, who had been displaced, took advantage of Smith's absence, and conspired with some malcontents to run away with the vessel and go to England. Smith returned unexpectedly, and the plot was discovered. To prevent its execution, recourse was had to arms, and Kendal was killed. Another attempt of the same kind was smade by Ratcliffe himself, affifted by

Archer:

R 4

Archer; but Smith found means to defeat this also. He extermined to keep possession of the country, the value of which was daily rising in his estimation; not only as a source of wealth to individuals, but as a grand national object; and he knew that great undertakings could not be accomplished without labour and perseverance.

As the autumn advanced, the waters were covered with innumerable wild fowl; which with the addition of corn, beans, and pumpkins, procured from the Indians, changed hunger into luxury, and abated the rage for abandoning the country. Smith had been once up the river Chickahamony, but because he had not penetrated to its fource, exceptions. were taken to his conduct as too dilatory. This imputation he determined to remove. In his next voyage, he went so high that he was obliged to cut the trees, which had fallen into the river, to make his way through as far as his boat could fwim. He then left her in a fafe place, ordering his men not to quit her until his return; then taking two of them, and two Indians for guides, he proceeded in one of their canoes to the meadows at the river's head; and leaving his two men with

now,

effion daily fource ationertakut:la-.7: were which umpanged ge for been ecause. ptions. atorv. move. hat he d falligh as eft her o quit wo of oceed-

ows at

i men vith

defeat

with the canoe, he went with his Indian guides across the meadows. A party of 300 Indians below, had watched the motions of the boat. They first surprized the straggling crew, and made one of them prisoner, from whom they learned that Smith was above. They next found the two men, whom he had left with the canoe, afleep by a fire, and killed them; then having discovered Smith, they wounded him in the thigh with an arrow. Finding himself thus assaulted, and wounded, he bound one of his Indian guides with his garters to his left arm, and made use of him as a shield, whilst he dispatched three of his enemies and wounded fome others. He was retreating to his canoe, when regarding his enemies, more than his footsteps, he suddenly plunged with his guide into an oozy creek, and stuck fast in the mud. The Indians astonished at his bravery did not approach him, till almost dead with cold, he threw away his arms, and begged them to draw him out, which they did and led him to the fire, where his flain companions were lying. This fight admonished him what he was to expect. Bea ing revived by their chafing his benumbed limbs, he called for their chief, Opechankanow, King of Pamaunkee, to whom he prefented his ivory compass and dial. The vibrations of the needle, and the fly under the glass, which they could see but not touch. afforded them much amusement; and Smith. having learned fomething of their language, partly by means of that, and partly by figns, entertained them with a description of the nature and uses of the instrument; and gave them fuch a lecture on the motions of the heavens and earth, as amazed them, and fuf-. pended for a time, the execution of their purpose. At length, curiosity being satiated, they fastened him to a tree, and prepared to dispatch him with their arrows. At this instant, the chief holding up the compass, which he esteemed as a divinity, they laid afide their arms, and forming a military procession, led him in triumph to their village Orapaxe. The order of their march was thus: they ranged themselves in a single file, the King in the midst, before him were borne the arms taken from Smith and his companions; next after the King, came the prisoner, held by three stout savages; and on each side a file of fix. When they arrived at the village, the old men, women, and children, came

IC

1,

1,

c,

S,

16

/C

10

ſ- ,

r-,

d,

to

1-,

s,

4-

)-

ge,

as

e,

ne.

1-

r,

le

l_

10

out to receive them; after some manœuvres, which had the appearance of regularity, they formed themselves round the King and his prisoner, into a circle, dancing and finging, adorned with paint, furs, and feathers, brandishing their rattles, which were made of the tails of rattlesnakes. After three dances. they dispersed, and Smith was conducted to a long hut, guarded by forty men. There he was so plentifully feasted with bread and venifon, that he suspected their intention was to fatten and eat him. One of the Indians, to whom Smith had formerly given beads, brought him a garment of furs, to defend him from the cold. Another, whose fon was then fick and dying, attempted to kill him, but was prevented by the guard. Smith being conducted to the dying youth, told them that he had a medicine at James-town, which would cure him, if they would let him fetch it; but they had another defign, which was to furprize the place, and make use of him as a guide. To induce him to perform this fervice, they promised him his liberty, with as much land, and as many women, as would content him. Smith magnified the difficulty and danger of their attempt, from the ordnance, mines

mines and other defences of the place, which exceedingly terrified them, and to convince them of the truth of what he told them, he wrote on a leaf of his pocket book, an inventory of what he wanted, with some directions to the people at the fort, how to affright the messengers who went to deliver the letter. They returned in three days, reporting the terror, into which they had been thrown, and when they produced the things for which he had written, the whole company were astonished at the power of his divination by the speaking leaf:

After this they carried him through several nations, inhabiting the banks of the Potow-mack and Rapahanock, and at length brought him to Pamaunkee; where they performed a strange ceremony, by which they intended to divine, whether his intentions toward them, were friendly or hostilet. The manner of it was this: early in the morning a great fire was made in a long house, and a mat spread on each side, on one of which he was placed, and the guard retired. Presently, an Indian priest, hideously painted, and dressed in furs and snake skins, came skipping in, and after a variety of uncouth noises and gestures, drew a circle with

ich

nce

he

in'-

ons

the

ter.

the

and

he

on-

the

eral

-wc

ght

ed a

to

em,

fit

was

on

and

est.

ake

of

icle

with meal round the fire. Then came in three more in the same frightful dress, and after they had performed their dance, three others. They all fat opposite to him in a line, the chief priest in the midst. After singing a fong, accompanied with the music of their rattles, the chief priest laid down five grains of corn, and after a short speech three more; this was repeated till the fire was encircled. Then continuing the incantation, he laid sticks between the divisions of the corn. The whole day was spent in these ceremonies, with fasting; and at night a feast was prepared of the beaft meats which they had. The same tricks were repeated the two following days. They told him that the circle of meal represented their country, the circle of corn the sea shore, and the sticks his country; they did not acquaint him, or he has not acquainted us with the result of the operation but he observed that the gunpewder, which they had taken from him, was laid up among their corn, to be planted the next spring.

After these ceremonies, they brought him to the emperor POWHATAN, who received him in royal state, clothed in a robe of racoon skins, seated on a kind of throne,

elevated

elevated above the floor of a large hut, in the midst of which was a fire; at each hand of the prince, fat two beautiful girls, his daughters, and along each fide of the house, a row of his counsellors, painted and adorned with feathers and shells. At Smith's entrance a The Queen of Apagreat shout was made. matox, brought him water to wash his hands, and another ferved him with a bunch of feathers, instead of a towel. Having feasted him after their manner, a long consultation was held, which being ended, two large stones were brought in, on one of which his head was laid, and clubs were lifted up to beat out his brains. At this critical moment, Poca-HONTAS, the King's favourite daughter, flew to him, took his head in her arms, and laid her own upon it. Her tender intreaties pre-The king consented that Smith vailed. fhould live, to make hatchets for him, and ornaments for her.

Two days after, Powhatan caused him to be brought to a distant house; where, after another threatening, he confirmed his promise, and told him he should return to the fort, and send him two pieces of cannon, and a grindstone; for which he would give him the

country

the

zh-

row

vith

ce a

pa-

nds,

of

fted

tion

ones

head

out

OCA-

flew

laid

pre-

mith

and

m to

after

mise.

, and

rind-

the

country of Capahousick, and forever esteem him as his fon. Twelve guides accompanied him, and he arrived at James-town, the next day. According to the stipulation, two guns and a large grindstone were offered them. but having in vain tried to lift them, they were content to let them remain in their place. Smith, however, had the guns loaded, and discharged a volley of stones, at a tree cover. ed with icicles. The report and effect confounded them; but being pacified with a few toys, they returned, carrying presents to Powhatan and his daughter, of fuch things as gave them entire satisfaction. After this adventure, the young princess, Pocahontas, frequently visited the plantation, with her attendants, and the refreshments which she brought from time to time proved the means of faving many lives, which otherwise would have been loft.

Smith's return happened at another critical juncture. The colony was divided into parties, and the malcontents, were again preparing to quit the country. His presence a third time, defeated the project; in revenge for which they meditated to put him to death, under pretence that he had been the means of murdering the

two men who went with him in the canoe; but by a proper application of valour and strength, he put his accusers under confinement, till an opportunity presented for send-

ing them as prisoners to England.

The misfortunes and mismanagements of this Virginian colony, during the period here related, feem to have originated partly in the tempers and qualifications of the men who were appointed to command, and partly in the nature, and circumstances of the adventure. There could be no choice of men for the fervice, but among those who offered themselves: and these were previously strangers to each other, as well as different in their education, qualities and habits. Some of them had been used to the command of ships, and partook of the roughness of the element on which they were bred. It is perhaps, no great compliment to Smith, to fay that he was the best qualified of them, for command; fince the event proved that none of them, who furvived the first sickness, had the considence of the people in any degree. It is certain that his resolution prevented the abandonment of the place the first year; his enterprizing spirit led to an exploration of the country, and acquainted

e ;

and.

nd-

here

the

who

1 the

ture.

: fer-

lves:

each

ation.

been

ok of

they

mpli-

e best

e the

arviv-

ce of

n that

ent of

g fpi-

, and

ited

his captivity produced an intercourse with the savages; and the supplies gained from them, chiefly by means of his address, kept the people alive till the second arrival of the ships from England. The Virginians, therefore, justly regard him, if not as the father, yet as the saviour of that infant plantation.

In the winter of 1607, Capt. Newport arrived from England in Virginia. The other fhip, commanded by Capt. Nelfon, which failed at the fame time, was dismasted on the American coast, and blown off to the West-Indies. The supplies sent by the company were received in Virginia with the most cordial avidity; but the general license given to the failors, to trade with the favages, proved detrimental to the planters, as it raised the prices of their commodities so high, that a pound of copper would not purchase, what before could be bought for an ounce. Newport himself was not free from this spirit of profusion, so common to seafaring men, which he manifested by sending presents of various kinds to Powhatan, intending thereby to give him an idea of the grandeur of the English nation. In a visit which he made to this prince,

prince, under the conduct of Smith, he was received and entertained with an equal show of magnificence; but in trading with the favage chief, he found himself outwitted. Powhatan, in a lofty strain, spoke to him thus: "It is not agreeable to the greatness of such men as we are, to trade like common people for trifles; lay down therefore at once, all your goods, and I will give you the full value for them." Smith perceived the fnare, and warned Newport of it; but he, thinking to out brave the favage prince, displayed the whole of his store. Powhatan then set such a price on his corn, that not more than four bushels could be procured; and the necesfary supplies could not have been had, if Smith's genius, ever ready at invention, had not hit on an artifice which proved fuccessful. He had fecreted fome trifles, and among them a parcel of blue beads, which, feemingly in a careless way, he glanced in the eyes of Powhatan. The bait caught him; and he earnestly defired to purchase them. Smith, in his turn, raised the value of them, extolling them as the most precious jewels, resembling the colour of the sky, and proper only for the noblest sovereigns in the universe. Powhatan's imagination

imagination was all on fire; he made large offers. Smith infifted on more, and at length suffered himself to be persuaded to take between two and three hundred bushels of corn for about two pounds of blue beads, and they parted in very good humour, each one being very much pleased with his bargain. subsequent visit to Opecankanough, King of Pamaunkee, the company were entertained with the same kind of splendor and a similar bargain closed the festivity; by which means, the blue beads grew into such estimation, that none but the princes and their families were able to wear them.

Loaded with this acquisition, they returned to James-town; where an unhappy fire had confumed several of their houses, with much of their provisions and furniture. Mr. Hunt. the chaplain, lost his apparel, and library in this confiagration, and escaped from it with only the clothes on his back. This misfortune was severely felt; the ship staying in port fourteen weeks, and referving enough for the voyage home, so contracted their stock of provisions, that before the winter was gone, they were reduced to great extremity, and many of them died. The cause of the ship's

S 2

detention

ng to d the fuch four necefnad, if h, had cessful. g them ly in a Powearnith, in

ctolling mbling

for the

hatan's ion

-was

how

the

tted.

hus : fuch

cople

e, all value

, and

detention for fo long a time was this: In fearthing for fresh water in the neighbourhood of James town, they had discovered in a rivulet, forme particles of a yellowith ifingglass, which their ranguine imaginations had refined into gold daft. The zeal for this precious matter was fo ftrong, that in digging, washing and packing it to complete the lading of the ship, all other cares were absorbed. This was a tedious interval to Capt. Smith; his judgment condemned their folly, his patience was exhausted, and his passion irritated, and the only recompense which he had for this long vexation was, the pleasure of fenda ing home Wingfield and Archer, when the thip departed.

The other ship arrived in the spring, and notwithstanding a long and unavoidable detention in the West-Indies, brought them a comfortable supply of provisions. They took advantage of the opening season, to rebuild their houses and chapel, repair the palisades, and plant corn for the ensuing summer, in all which works the example and authority of smith, were of eminent service. Every man of activity was fond of him, and those of a contrary disposition were afraid of him. It

was proposed that he should go into the country of the Monacans, beyond the falls of James-river, that they might have some news of the interior parts to fend home to the company; but a fray with the Indians detained him at James-town, till the thip failed for England, laden chiefly with cedar, but not without another specime 1 of the yellow dust, of which Martin was fo fond, that he took charge of the packages himself and returned to England. An accession of above one hundred men, among whom were several goldfmiths and refiners, had been made to the colony, by the two last ships, and a new member, Matthew Scrivener, was added to the council.

Having finished the nece Tary business of the season, and dispatched the ship, another voyage of discovery was undertaken by Capt. Smith and sourteen others. They went down the river (June 10, 1608) in an open barge, in company with the ship, and having parted with her at Cape Henry, they crossed the mouth of the bay, and fell in with a cluster of islands without Cape Chance, to which they gave the name of Smith's Isles, which they still bear. Then re-entering the bay

 S_3

they

S

In

ur-

in

ng-

had

STEL.

ing,

ling

sed.

th:

pa-

ited.

for

end-

the

gnus

and

eten-

om-

ad-

their

and

n all

y of

man

of la

535 It

they landed on the eastern neck, and were kindly received by Acomack, the prince of that peninfula, a part of which still bears his name. From thence they coasted the eastern shore of the bay, and landed sometimes on the main, and at other times on the low islands, of which they found many, but none They proceeded up the fit for habitation. bay to the northward and croffed over to the western shore, down which they coasted to the fouthward, and in this route discovered the mouths of the great rivers, which fall into the bay on that fide. One in particular, attracted much of their attention, because of a reddiff earth which they found there, and from its refemblance to bole-ammoniac, they gave it the name of Bolus-river, and it is so named in all the early maps of the country; but in the later, it bears the Indian name Patapsco; on the north side of which is now the flourishing town of Baltimore. They failed thirty miles up the Potowmack, without feeing any inhabitants; but on entering a creek found themselves surrounded by Indians who threatened them. Smith prepared for an encounter; but on firing a few guns, the Indians, terrified at the noise, made figns

of

fi

P

th

th

in

ed

an

m

as

he

mi

led

ed

bu

the

gro

tid

wi

on

of peace, and exchanged hostages. One of the company was by this means carried to the habitation of their prince, and the whole were kindly used. They learned hat it was by direction of Powhatan that dians were in arms, and had attempted in the circumstance they were deto suffered that Powhatan, had been informed of this expedition, by the discontented part of the colony whom Smith had obliged to stay in the country when they would have deserted it.

Ć

to

t'-

a

be

cy

ſo

a-

w ey

n= ng

ned


s,

ns

It was Smith's invariable custom, when he met with the Indians, to put on a bold face, and if they appeared desirous of peace to demand their arms, and some of their children as pledges of their sincerity; if they complied, he considered them as friends; if not, as enemies. In the course of this voyage, he collected some furs, and discovered some coloured earths, which the savages used as paints, but found nothing of the mineral kind. At the mouth of the Rappahanock, the boat grounded, and whilst they were waiting for the tide, they employed themselves in sticking with their swords the sisses which were left on the slats. Smith having stuck his sword

S 4:

into



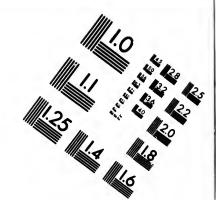
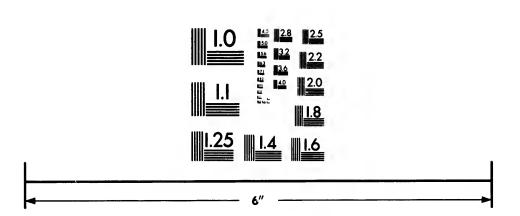


IMAGE EVALUATION TEST TARGET (MT-3)



Photographic Sciences Corporation

23 WEST MAIN STREET WEBSTER, N.Y. 14580 (716) 872-4503

SIM STATE OF THE S





into a stingray, the sish raised its tail, and with its sharp indented thorn, wounded him in the arm. The wound was extremely painful, and he presently swelled to that dogsee, that they expected him to die, and he himself gave them orders to bury him on a neighbouring island. But the surgeon, Dr. Russel, having probed the wound; by the help of a certain oil, so allayed the anguish and swelling, that Smith was able to cat part of the sish for his supper. From this occurrence, the place was distinguished by the name of Stingray-Point, which it still bears.

On the 21st of July, they returned to James-town. Having, with the coloured earths which they had found, disgnifed their boat and streamers, their old companions were alarmed at their approach, with the apprehension of an attack from the Spaniards; this was a trick of Smith's to frighten the old President, who had rioted on the public stores, and was building a house in the woods, that he might seclude himself from the sickly, discontented, quarrelsome company. On Smith's arrival, they signified their desire of investing him with the government. Ratcliffe being deposed, it fell to him of course; and having recommended

ith.

the

and:

hey

AVE.

ing.

gain

tain

that his

ray-

to

ured beir

MELC

nen-

Was.

refi-

and

ho

on-

th's

ting ring

ung

recommended Scrivener to preside in his absince, he entered on another voyage of discovery, being determined to spare no pains for a full exploration of the country

From the 24th of July, to the 7th of Stpl tember, with twelve men in an open barge he ranged the bay of Chefapeak, as fan northward as the falls of Sulquebannah, entering all the rivers that flow into the bay, and examining their thores. In forme places, the hatives were friendly, and in others jealous. Their idea of the firange visitors, was, that they had come " from under the world to take their world from them. " Smith's conftant endervous was to preferve peace with them, but when he could not obtain corn in the way of traffic, he never ferupled to use threats, and in fome cases, violence, and by one or the other method he prevailed for as to bring home a load of provisions for his discontented companions, who without his efforts would not have been able to livey sickness and death were very frequent, and the lateft comers, were male affected by the diforders of the colimate, branch is the recongnum of Managuit

Smith was now established in the presideney, by the election of the council and the request quest of the company; but the commission gave to a majority of the council the whole power. Newport, at his third arrival, brought over two new members, and Ratcliffe having still a feat, though deposed from the presidency, Smith was obliged in some cases to comply with their opinions, contrary to his own judgment, an instance of which will now be exhibited, rise out in the work and are established

The Virginia company in London, deceived by false reports, and misled by their own fanguine imaginations, had conceived an expectation not only of finding precious metals in the country, but of discovering the South Sea, from the mountains at the head of Jamesriver; and it was thought, that the journey thither, might be performed in eig! or ten days. For the purpose of making and capital discovery, they put on board Newport's ship; a barge capable of being taken to pieces, and put together again at pleasure. This barge was to make a voyage to the head of the river, then to be carried in pieces across the mountains, and to descend the rivers which were supposed to run westward to the South Seal To faciliate this plan, it was necessary to gain the favour of Powhatan, through whose

country

Cd m

br

2 1

fc

w] for

as

wl

We

ca ric

of

Po

vai

fio

his

lin

alr

wi

mi

th

far

up

po th

bu

on

ole the

ng

n 1801

ply

WIL

be a

de

eir

an

als

th

esicy

en /

oi-

ip,

nd ge

er,

n-

FC

a.

in 🖫

country the passage must be made; and as means of winning him, a royal present was brought over, confisting of a bason and ewer, a bed and furniture, a chair of state, a suit of fearlet clothes, with a cloak and a crown, all which were to be presented to him in due form; and the crown placed on his head, with as much folemnity as possible. To a person who knew the country and its inhabitants fo well as Smith, this project appeared chimerical, and the means whereby it was to be carried on, dangerous. With a small quantity of copper and a few beads, he could have kept Powhatan in good humour, and made an advantage of it for the colony, whereas a profufion of presents he knew would but increase his pride and infolence. The project of travelling over unknown mountains with men already weakened by fickness, and worn out with fatigue, in a hot climate, and in the midst of enemies, who might easily cut off their retreat, was too romantic even for his fanguine and adventrous spirit. His opinion upon the matter cannot be expressed in more pointed language, than he used in a letter to the company. 44 If the quartered boat was burned to ashes, one might carry her in a bag,

but

but as the is, five hundred cannot, to a navigable place above the falls." His diffent however was ineffectual; and when he found that the voice of the council was for executing it, he lent his affiftance to effect as much of it as was practicable.

ren

ala

WC

In

no

and

col

hor

dle.

TOR

bac

the

the

the

afte

the

by

a9 c

ten

duć

ligh

del

Previously to their fetting out, he undertook, with four men only, to carry notice to
Powhatan of the intended present, and invite
him to come to James-town, that he might
receive it there. Having travelled by land
twelve miles to Werocomeco, on Pamunky
(York) river, where he expected to meet
Powhatan, and not finding him there, whilst
a messenger was dispatched thirty miles for
him; his daughter Poethortas, entertained
Smith and his company with a dance, which
for its singularity, merits a particular defcription.

In an open plain, a fire being made, the gentlemen were feated by it. Suddenly a noise was heard in the adjacent wood, which made them fly to their arms, and seize on two or three old men, as hostages for their own security, imagining that they were betrayed. Upon this the young princess came running to Smith, and passionately embracing him; offered

naviliffent found ecutmuch

nderice to
invite
might
land
unkey
meet
whilf
es for
tained
which

the nly a which two own ayed. oing him;

def+

1-3511

offered herfelf to be killed, if any harm should happen to him or his company. Her affarances, feconded by all the Indians prefent, removed their fears. The noise which had alarmed them, was made by thirty girls, who were preparing for the intended ceremony. Immediately they made their appearance, with no other covering than a girdle of green leaves and their skins painted, each one of a different colour. Their leader had a pair of buck's horns on her head, an otter's skin as her girdie, and another on one arm; a bow and are row in the other hand, and a quiver at her back The rest of them had horns on their heads, and a wooden (word or staff in their hands. With shouting and finging, they formed a ring round the fire, and performed a circular dance for about an hours after which they retired in the same order as they had advanced. The dance was followed by a feast, at which the savage nymphs were as cager with their carefles as with their we tendance; and this being ended, they conducted the gentlemen to their lodging by the light of fire brands. Lied tens, were some billion

The next day Powhatan arrived, and Smith delivered the melfage from his father, Newport

(as he always called him) to this effect. "That he had brought him from the King" of England, a royal present, and wished to see him at James-town, that he might deliver it. to him; promifing to affift him in profecuting his revenge against the Monacans, whose country they would penetrate even to the fea beyond the mountains." To which the favage prince with equal fubtilty and haughtiness, answered, "If your King has sent me a present, I also am a King, and am on my own land. I will stay here eight days. Your father, must come to me, I will not go to him, nor to your fort. As for the Monacans, I dam able to revenge myself. If you have heard of falt water beyond the mountains, from any of my people, they have deceived you." Then with a stick he drew a plan of that region on the ground; and after many compliments the conference ended.

The present being put on board the boats, was carried down James-river and up the Pamunkee, whilst Newport, with fifty men, went across by land and met the boats, in which he passed the river, and held the proposed interview. All things being prepared for the ceremony of coronation, the present was brought

from

1

n

8

n

h

li

8

W

a

þ

2

fe

T

fi

al

la

King: o fee er it ceutvhose. e fea favghtime a own father, nor I am urd of iny of Then on on ts the of States or boats, e Pawent chihe intere ceought

om

ffect.

from the boats ; the bason and ewer were deposited, the bed and chair were set up, the fcaclet fuit and cloak were put on, though not till Namontac (an Indian youth whom Newport had carried to England and brought back again) had affured him that these habiliments would do him no harm; but they had great difficulty in persuading him to receive the crown, nor would he bend his kneed or incline his head in the least degree. After many attempts, and with actual preffing on his shoulders, they at last made him stoop a little and put it on. Instantly, a fignal being given, the men in the boats fired a volley, at which the monarch started with horror, imagining that a defign was forming to destroy him in the fummit of his glory; but being assured that it was meant as a compliment, his fear subsided, and in return for the bauble of royalty received from King James, he defired Newport to present him his old fur mantle and deer skin shoes, which in his estimation were doubtless a full equivalent; fince all this finery could not prevail on the wary chief to allow them guides for the discovery of the inland country, or to approve their defign of visiting it. Thus disappointed they returned

to James town, determined to proceed with out his affiftance.

Smith, who had no mind to go on fuch a fruitless errand, tarried at the fort with bighter invalided to relade the thip, while Newsort with all the council, and one hundred and twenty of the healthieft men, began their transmontane tour of discovery. They proceeded in their boats to the falls at the head of the river perfrom thence they travelled up the country two days and a half, and discovered two towns of the Monacins, the inhabitanta of which fetmed very indifferent toward them lands biod them neither well nor will They took one of their perty princes and led him bound to guide them. ... Having performed this march, they grew weary and returned, taking with a them in their way back certain portions of earth, in which their refiner pretended that he had seen signs of filvers withis was all the flucces of their expedition; for the Savages thad concealed their deorn, and they eould neither perfuade them to fell it, nor find into take to by force . Thus they betarned to James town, wired, dilappointed, hungry and hely and had the additional mortification of being laughed last bio Smith for their values tempt.

The

th-

11691

ha

hey:

and

heir:

TO-

cod

- MP

/CT

bit-

rard

led

m-

tain

his

the hey

And

1 10

and

DOM

N.

The Virginia company had not only a view to the discovery of the South Sea, but also to establishmanufactures in their colony; and for this purpose had sent over a number of workthen from Poland and Germany, who were skilled in the making pot ashes and glass, as well as pitch and tar. Had the country been full of people, well cultivated and provided with all necessaties for carrying on these works, there might have been some prospect of advantage; but, in a new region, the principal objects are sublistence and defence these will necessarily occupy the first adventurers to the exclusion of all others. However, Smith was of for generous a disposition, and so indefatigable in doing what he apprehended to be his duty, and in gratifying his employers, that as foon as Newport returned from his fruitless attempt to find the South Sea, he fet all, who were able, to work, that he might, if possible, answer the expectation of the company. Those who were skilled in the manufactures, he left under the care of the council, to carry on their works; whilst he took thirty of the most active with him, about five miles down the river, to cut timber, and make clapboards; this being, as he well knew, an employment the most T .

A

fc

ti

h

Ь

m

po

ta

E

h

th

ni

fo

W

ke

na

ed

th

po

he

lo

most certain of success. Among these were several young gentlemen, whose hands not having been used to labour, were blistered by the axes, and this occasioned frequent expresfions of impatience and profaneness. punish them, Smith caused the number of every man's oaths to be taken down daily, and at night as many canns of water to be poured inside his sleeve. This discipline was no less fingular than effectual; it so lessened the number of oaths, that scarcely one was heard in a week, and withal it made them perfectly good humoured, and reconciled them to their labour. At his return to the fort, he found, not only that business had been neglected, but much provision consumed, and that it was necessary for him to undertake another expedition for corn. He, therefore, went up the Chickahamony with two boats and eighteen men, and finding the Indians not in a humour for trading, but rather scornful and insolent, he told them that he had come not so much for corn, as to revenge his imprisonment, and the murder of his two men, some time before. Putting his crew in a posture of attack. the Indians fled, and presently sent messengers to treat of peace; for the obtaining which, he made

made them give him an hundred bushels of corn, with a quantity of fish and fowls; and with this supply he kept the colony from starving, and preserved the ship's provisions for her voyage to England. At her departure, she carried such specimens as could be had of tar, pitch, turpentine, soap ashes, clapboards, and wainscot; and at Point Comfort, met with Scrivener, who had been up the Pamaunkee for corn, and had got a quantity of pocones, a red root, used in dying; these being taken on board, Capt. Newport returned to England the third time, leaving about two hundred persons in Virginia.

o

of

id

ed

(s

he

rd

ly

eir

d,

ut

ras

c-

he

en

ur

ıt,

ch

nd

re.

he

to

he

The harvest of 1608, had fallen short both among the new planters and the natives; and the colony was indebted to the inventive genius and indefatigable perseverance of Smith, for their subsistence during the succeeding winter. As long as the rivers were open, he kept the boats continually going among the natives, for such supplies as could be obtained; and he never would return empty, if any thing were to be had by any means in his power. Whilst abroad on these excursions, he and his men were obliged frequently to lodge in the woods, when the ground was

T 2

hard

hard frozen and covered with snow; and their mode of accomodating themselves was, first to dig away the snow and make a fire; when the ground was dried and warmed, they removed the fire to one side, and spread their mats over the warm spot for their bed, using another mat as a screen from the wind; when the ground cooled, they shifted the fire again; by thus continually changing their position they kept themselves tolerably warm through many cold nights; and it was observed, that those who went on this service and submitted to these hardships, were robust and healthy, whilst those who stayed at home were always weak and sickly.

The supplies procured by trading being insufficient, and hunger very pressing, Smith
ventured on the dangerous project of surprizing Powhatan, and carrying off his whole
stock of provisions. This Indian prince, had
formed a similar design respecting Smith;
and for the purpose of betraying him, had invited him to his seat, promising that if he
would send men to build him a house, after
the English mode, and give him some guns
and swords, copper and beads, he would load
his boat with corn. Smith sent him three

Dutch

eir

rft

en

ET.

cir

ng

ien

in;

ion

gh

hat

ted

hy,

ays

in-

ith

iz-

ole

had

h;

in-

he

fter

uns

oad

ree

Dutch carpenters, who treacherously revealed to him the delign which Smith had formed. On his arrival with forty fix men, he found the prince, so much on his guard, that it was impossible to execute his design. Having fpent the day in conversation (in the course of which Powhatan had in vain endeavoured to persuade Smith to lay aside his arms, as being there in perfect fecurity) he retired in the evening and formed a defign to furprize Smith, and his people at their supper; and had it not been for the affectionate friendship of Pocahontas, it would probably have been This amiable girl, at the rifque of her life, stole from the side of her father, and passing in the dark through the woods, told Smith with tears in her eyes of the plot, and then as privately returned. When the Indians brought in the supper, Smith obliged them to taste of every dish; his arms were in readiness, and his men vigilant; and though there came divers fets of messengers one after another, during the night, under pretence of friendly inquiries, they found them fo well prepared, that nothing was attempted, and the party returned in fafety.

T 3

In

In a subsequent visit to Opecancanough, by whom he formerly was taken prisoner, this prince put on the semblance of friendship, whilst his men lay in ambush with their bows and arrows. The trick being discovered by one of Smith's party and communicated to him, he resolutely seized the King by his hair, and holding a pistol to his breast, led him trembling to the ambush, and there with a torrent of reproachful and menacing words, obliged him to order those very people not only to lay down their arms, but to load him with provisions. After this, they made an attempt to murder him in his fleep, and to poifon him, but both failed of success. The chief of Paspiha meeting him alone in the woods, armed only with a fword, attempted to shoot him, but he closed with the savage, and in the struggle both fell into the river; where, after having narrowly escaped drowning, Smith at last prevailed to gripe him by the throat, and would have cut off his head, but the intreaties of the poor victim prevailing on his humanity, he led him prisoner to James-town,

This intrepid behaviour struck a dread into the savages, and they began to believe what he by.

nis ip,

ws by

to ir,

im

1 2

ls,

ot

im

t-

)i-

he

he

ed

ţė,

F 3

n-

by

id,

11-

to

.7

to

at

he had often told them, that, "his God would protect him against all their power, whilst he kept his promise; which was to preserve peace with them as long as they should refrain from hostilities, and continue to fupply him with corn." An incident which occurred about the same time, confirmed their veneration for him. An Indian having stolen a pistol from James-town, two brothers who were known to be his companions were feized, and one was held as hostage for the other, who was to return in twelve hours with the pistol, or the prisoner was to be hanged. The weather being cold, a charcoal fire was kindled in the dungeon which was very close, and the vapour had so suffocated the prisoner, that on the return of his brother at the appointed time, with the pistol, he was taken out as dead. The faithful favage lamented his fate in the most distressing agony. Smith, to confole him, promised, if they would steal no more, that he should be recovered. application of spirits and vinegar, he shewed figns of life, but appeared delirious; this grieved the brother as much as his death. undertook to cure him of this also, on the repetition of the promise to steal no more.

T 4

The

The delirium being only the effect of the splinits which he had swallowed, was remedied by a few hours sleep; and being dismissed, with a present of copper, they went away, believing and reporting that Smith was able to bring the dead to life. The effect was, that not only many stolen things were recovered, and the thieves punished, but that peace and friendly intercourse were preserved, and corn brought in as long as they had any, whilst Smith remained in Virginia.

th

fc

m

h

th

ne

he

er

OF

ca

ry

fit

ſc

CC

fu

W

in

p

P

it

h

He was equally fevere and refolute with his own men, and finding many of them inclining to be idle, and this idleness in a great measure the cause of their frequent sicknesses and deaths, he made an order, "that he who would not work should not eat, unless he were disabled, by sickness; and that every one who did not gather as much food in a day as he did himself, should be banished." A recent attempt having been made, to run away with the boats, he ordered that the next perfon who should repeat this offence should be By firmness in the execution of these laws, and by the concurrent force of his own example in labouring continually, and distributing his whole share of European provisions

The "

ed d

84

to:

d.

nd ...

rn. IA

is .

n-; ·

es:

10. he::}

rý 💉 Ly

A be

t∔ n be...

of is

d ,..

W.F

ıy

visions and refreshments to the fick, he kept the colony in fugh order, that, though many of them murmured at his severity, they all became very industrious; and withal so healthy, that, of two hundred persons, there died that winter and the next spring no more than seven. In the space of three months they had made a quantity of tar, pitch, and pot ashes; had produced a fample of glass; dug a well in the fort; built twenty new houses; provided nets and wiers for fishing; erected a block house on the isthmus of James-town; another on Hog Island; and had begun a fortress on a commanding eminence. As the spring came on, they paid such attention to husbandry, as to have thirty or forty acres cleared and fit for planting; and a detachment had been fent to the fouthward, to look for the long loft colony of Sir Walter Raleigh, but without fuccess.

Such was the state of the Virginia colony, when Captain Samuel Argal arrived on a trading voyage, and brought letters from the company in England, complaining of their disappointment, and blaming Smith as the cause of it. They had conceived an ill opinion of him, from the persons whom he had sent home,

home, who represented him as arbitrary and violent toward the colonists, cruel to the savages, and disposed to traverse the views of the adventurers, who expected to grow rich very suddenly.

There was this disadvantage attending the business of colonization in North America, at that day, that the only precedents which could be had were those of the Spaniards, who had treated the natives with extreme cruelty, and amassed vast sums of gold and silver. Whilst the English adventurers detested the means by which the Spaniards had acquired their riches, they still expected that the same kind of riches might be acquired by other means; it was therefore thought politic, to be gentle in demeanor and lavish of presents toward the natives, as an inducement to them to discover the riches of their country. On these principles the orders of the Virginia company to their fervants were framed. But experience had taught Smith, the most discerning and faithful of all whom they had employed, that the country of Virginia would not enrich the adventurers in the time and manner which they expected; yet he was far from abandoning it as worthless: his aim, was thoroughly

to

it

an

ha

pl

vie

an

ha

tu

ha

po

of

lo

an

fti

ac

pr

W

tu

an

to

fo

ol

ye

W

and the very 344 98 the a, at ould had and hilft s by hes. ches was denaover inci y to ence and that the hich longhly

ta

to explore it; and by exploring, he had discovered what advantages might be derived from it; to produce which, time, patience, expense and labour, were absolutely necessary. He had fairly represented these ideas to his employers, he had spent three years in their service, and from his own observations had drawn and fent them a map of the country; and he had conducted their affairs, as well as the nature of circumstances would permit. He had had a disorderly, factious, discontented, disappointed fet of men, to control, by the help of a few adherents; in the face of the native lords of the soil, formidable in their numbers and knowledge of the country, versed in stratagem, tenacious of refentment, and jealous of strangers. To court them by presents was to acknowledge their superiority, and inflate their pride and infolence. Though favages, they were men and not children. Though destitute of science, they were possessed of reason, and a sufficient degree of art. To know how to manage them, it was necessary to be perfonally acquainted with them; and it must be obvious, that a person who had resided several years among them, and had been a prisoner with them, was a much better judge of the proper

proper methods of treating them, than a company of gentlemen at several thousand miles distance, and who could know them only by report. Smith had, certainly, the interest of the plantation at heart, and by toilsome expen rience, had just learned how to conduct it; when he found himself so obnoxious to his employers, that a plan was concerted to superfede him, and reinstate, with a share of authority, those whom he had dismissed from the service.

The Virginia Company had applied to the King to recal their patent and grant another; in virtue of which they appointed Thomas · Lord de la Warre, general; Sir Thomas Gates, lieutenant general; Sir George Somers, admiral; Sir Thomas Dale, marshal; Sir Ferdinando Wainman, general of horse; and Captain Newport, (the only one of them who had seen the country) vice-admiral. The adventurers having, by the alteration of their patent, acquired a reinforcement both of dignity and property, equipped nine ships; in which were embarked five hundred perfons, men, women and children. Gates, Somers, and Newport, had each a commission, investing either of them who might first arrive, with power to call in the

old

ol

fa

ba

fr

th

fe

V

de

W

w

be

of

pd

th

th

du

CO

fu

ñe

ůr

W

gl

lai

tai

fu

om

ailes

y by

A OF

Kpc-

ites

his

per.

tho-

the

the

mas

mas

ers,

Sir

and

who

ad-

pa-

nity

uch

OFT,

ıcm

the

old and let up the new commission. The sleet failed from England in May 1609, and by fome strange policy the three commanders were embarked in one ship. This ship being separated from the others in a storm, was wrecked on the island of Bermuda; another foundered at fea; and when the remaining feven arrived in Virginia, two of which were commanded by Ratcliffe and Archer, they found themselves destitute of authority; though some of them were full enough of prejudice against Smith who was then in command. The ships had been greatly shattered in their passage, much of their provision was spoiled, many of their people were fick; and the feafon in which they arrived was not the most favourable to their recovery. A mutinous spirit soon broke out, and a scene of confusion ensued; the new comers would not obey Smith, because they supposed his commission to be superseded; the new commission was not arrived, and it was uncertain whether the ship which carried it would ever be seen or heard of. Smith would gladly have withdrawn and gone back to England, but his honor was concerned in maintaining his authority till he should be regularly fuperfeded; and his spirit would not suffer him

to be trampled on by those whom he despised. Upon due confideration, he determined to maintain his authority as far as he was able : waiting some proper opportunity to retire. Some of the most insolent of the new comers. "he laid by the heels." With the more moderate he confulted what was best to be done; and, as a separation seemed to be the best remedy, and it had been in contemplation to extend the fettlements, some were induced to go up to the Falls, others to Naniemond, and others to Point Comfort. Smith's year being almost expired, he offered to resign to Martin, who had been one of the old council, but Martin would not accept the command; he, therefore, kept up the form; and, as much as he could, of the power of government; till an accident which had nearly proved fatal to his life, obliged him to return to England. The time of Fandan and afternament

On his return from the new plantation at the Falls; fleeping by night in his boat; a bag of gun powder took fire, and burnt him in a most terrible manner. Awaking in surprise, and finding himself wrapt in flames, he leaped into the water, and was almost drowned, before his companions could recover

him.

hin

diff

fpi

affa

to

hay

it p

thi

the

foo

app

and

cou aga

abo

mu wh

all

gui

base

any for

no

not

us s

row

mo

to

e;

re.

TS.

ore

be

the

la-

in-

le-

h's

lign

ın-

m⁻

nd.

ra-

arly

ura

roller!

i at

3. 27

rnt

ing

nes,

noft

ver

him. At his return to James-town, in this distressed condition, Ratcliffe and Archer conspired to murder him in his bed; but the affaffin, whom they employed, had not courage to fire a pistol. Smith's old foldiers would have taken off their heads; but he thought it prudent to pass by the offence, and take this opportunity, as there was no furgeon in the country, of returning to England. As foon as his intention was known, the council appointed Mr. Percie to preside in his room; and detained the ship three weeks, till they could write letters, and frame complaints against him. He at length sailed for England, about the latter end of September 1600; much regreted by his few friends, one of whom has left this character of him. "In all his proceedings he made justice his first guide, and experience his second; hating baseness, sloth, pride, and indignity, more than any dangers. He never would allow more for himself than for his soldiers; and upon no danger would fend them where he would not lead them himself. He would never see us want what he had, or could by any means get for us. He would rather want than borrow; or starve, than not pay. He loved action more than words; and hated covetouiness

and

and falsehood worse than death. His adver-

There needs no better testimony to the truth of this character, than what is related of the milerable colony after he had quitted it. Without government, without prudence, careless, indolent, and factious, they became a prey to the insolence of the natives, to the difeases of the climate and to famine. Within fix months, their number was reduced from five hundred to fixty; and when the three commanders, who had been wrecked on Bermuda, arrived (1610) with one hundred and fifty men in two small vessels, which they had built out of the ruins of their ship, and the cedars which grew on the illand; they found the remnant of the colony in such a forlorn condition; that without helitation, they determined to abandon the country, and were failing down the river; when they met a boat from the Lord De la Warre, who had come with a fleet to their relief. By the permation they resumed the plantation, and to him form tunate incident, may be aferibed the full oftablishment of the colony of Virginia.

IA.

wh

the

mii

Wei

of

wit

tion

Dur

but

ferv

eigh

from

the

mak

harb

turn

prefe

royal

the c

Such a genius as Smith's could not remain 11. He was well known in England and

the report of his valour, and his spirit of adventuce, pointed him out to a number of merchants, who were engaged in the American fishery, as a proper person to make discoveries on the coast of North Virginia. In April 1614, he failed from London with two Thips, and arrived at the island of Monahigon in latitude 43%, as it was then computed, where he built feven boats. The design of the voyage was to take whales, to examine a mine of gold, and another of copper, which were said to be there; and if either, or both of these should fail, to make up the cargo with fish and furs. The mines proved a fiction, and by long chasing the whales to no purpose, they lost the best season for fishing; but whilft the feamen were engaged in thefe services; Smith, in one of his boats, with eight men, ranged the coast, east and west. from Penobicot to Cape Cod; bartering with the natives for beaver and other furs, and making observations on the shores, islands, harbours, and head lands; which, at his return to England, he wrought into a map, and presenting it to prince Charles, (afterward the royal martyr) with a request that he would give the country a name, it was for the first time called

Maria main

fors

1:cf+

Œ,

one th

th-

mor

hree

Ber-

and had

the

ound lorn

de-

WETE

boat

ome

and

he

called New-England: The prince also made feveral alterations in the names which Smith had given to particular places. For instance. he had called the name of that promontory, which forms the eastern entrance of Massachuletts bay, Tragabigzanda; after the name of the Turkish lady to whom he had been formerly a flave at Constantinople; and the three islands which lie off the Cape, the Turks Heads, in memory of his victory over the three Turkish champions, in his Transylvanian adventures. The former, Charles, in filial respect to his mother, called Cape Anne, which name it has ever fince retained; the name of the islands has long since been lost; and another cluster to which he gave his own name, Smith's Isles, and which name the prince did not alter, are now, and have for more than a century been called the Isles of Shoals; so that the most pointed marks of his discoveries on the coast of New-England, have, either by his own complaifance to the fon of his fovereign, or by force of time and accidents become obsolete. When he failed for England in one of the ships, he left the other behind, to complete her lading, with orders to fell the fish in Spain. The master, Thomas

Hunt,

Co

uf

ad

in

tha

fid

po

dif

ver

Pod

ing

the him

abo

Hunt, decoyed twenty four of the natives on board, and fold them in Spain for flaves. The memory of this base transaction was long preserved among the Americans, and succeeding adventurers suffered on account of it.

ade

ith

ce,

bry,

IIa-

ame

ech

the

the

ovět

ifyl-

, in

nne,

the

loft

own.

the

e for

es of

f his

have,

n of

acci-

for

other

rders

omas

At Smith's return to England he put in at Plymouth; where relating his adventures, and communicating his sentiments to Sir Ferdinando Gorges, he was introduced to the Plymouth Company of adventurers to North Virginia, and engaged in their service. At London he was invited by the South Virginia company to return to their service; but made use of his engagement with the Plymouth adventurers as an excuse for declining their invitation. From this circumstance it seems, that they had been convinced of his former fidelity, not withstanding the letters and reports which they had formerly received to his disadvantage.

During his stay in London, he had the very singular pleasure of seeing his friend Pocahontas, the daughter of Powhatan. Having been made a prisoner in Virginia, she was there married to Mr. John Rolfe, and by him was brought to England. She was then about twenty two years of age; her person

U 2

was graceful, and her deportment gentle and pleasing. She had been taught the English language and the Christian religion, and baptized by the name of Rebecca. She had heard that Smith was dead, and knew nothing to the contrary, till she arrived in England.

The fame of an Indian princess excited great curiofity in London; and Smith had the address to write a handsome letter to the Queen, fetting forth the merits of his friend, and the eminent services she had done to him and the colony of Virginia. She was introduced by the lady De la Warre; the Queen and royal family received her with much complacency. and she proved herself worthy of their notice and respect. At her first interview with Smith the called him father; and because he did not immediately return the falutation and call her child, she was so overcome with grief, that the hid her face and would not speak for sometime. She was ignorant of the ridiculous affectation which reigned in the court of James; which forbad Smith affuming the title of father, to the daughter of a King; and when informed of it she despised it; passionately declaring, that she loved him as a father, and had treated him as fuch in her

nd ifh pard to nd. reat aden. the the by oyal ncy, otice with le he and with not the the lumof a piled him h' in

er

her own country, and would be his child wherever she went. The same pedantic affectation caused her husband to be looked upon as an offender, for having, though a subject, invaded the mysterious rights of royalty in This marriage, marrying above his rank. however, proved beneficial to the colony, as her father had thereby become a friend to them, and when she came to England, he sent with her Uttamaccomac, one of his trusty counsellors; whom he enjoined to inquire for Smith, and tell him whether he was alive. Another order which he gave him was, to bring him the number of people in England; accordingly, on his landing at Plymouth, the obedient favage began his account by cutting a notch on a long stick for every person whom he faw; but foon grew tired of his employment, and at his return told Powhatan that they exceeded the number of leaves on the trees. A third command from his prince was, to see the God of England, and the King, Queen, and Princes, of whom Smith had told him so much; and when he met with Smith, he defired to be introduced to those personages. He had before this seen the King, but would not believe it; because U_3 the

the person whom they pointed out to him had not given him any thing. "You gave Powhatan (faid he to Smith) a white dog, but your King has given me nothing," Rolfe was preparing to return with his wife to Virginia, when she was taken ill and died at Gravesend; leaving an infant son, Thomas Rolfe, from whom are descended several families of note in Virginia, who hold their lands

by inheritance from her,

Smith had conceived fuch an idea of the value and importance of the American continent, that he was fully bent on the business of plantation, rather than fishing and trading for furs. In this he agreed with his friend Sir Ferdinando Gorges, and the few other active members of the council of Plymouth, but it had become an unpopular theme. One colony had been driven home from Sagadahock by the severity of the season and the deaths of their leaders. Men who were fit for the business were not easily to be obtained, those who had formerly been engaged were discouraged, and it required great strength of mind as well as liberality of purse, to set on foot another experiment. After much trouble in endeavouring to unite persons of opposite interefts,

nad

W-

but

Mr.

vife

lied

mas

me

nds

the

nti-

s of

for

Sir

Live

tit

olo-

c by

of

the

hole

our_

nind

foot

e in

in-

former losses, to new attempts, he obtained one ship of two hundred tons, and another of fifty, with which he sailed in 1615. Having proceeded about one hundred and twenty leagues, they were separated in a storm; the smaller one commanded by Capt. Thomas Dermer pursued her voyage; but Smith having loss his masts was obliged to put back under a jury mast to Plymouth. There he put his stores on board a small bark of sixty tons, and thirty men, of whom sixteen were to assist him in beginning a new colony.

Meeting with an English pirate, his men would have had him surrender; but though he had only four guns, and the pirate thirty six, he distained to yield. On speaking with her, he found the commander and some of the crew to be his old shipmates, who had run away with the ship from Tunis, and were in distress for provisions; they offered to put themselves under his command, but he rejected the proposal and went on his voyage. Near the Western Islands he fell in with two French pirates; his men were again thrown into a panic, and would have struck, but he threatened to blow up the ship, if they would

U 4

not

not fight; and by firing a few running shot, he escaped them also. After this he was met by four French men of war, who had orders from their sovereign to seize pirates. He showed them his commission under the great seal; but they presidiously detained him whilst they suffered his ship to escape in the night, and return to Plymouth. They knew his enterprising spirit, and were asraid of his making a settlement in New-England, so near to their colony of Acadia; and they sufpected, or at least pretended to suspect, that he was the person who had broken up their sishery at Port Royal (which was really done by Captain Argal) the year before.

10

m

of

in

ed

th

an

Fi

of

pr

re

li

W

CC

de

When their cruise was finished, they carried him to Rochelle; and notwithstanding their promises to allow him a share of the prizes which they had taken whilst he was with them, they kept him as a prisoner on board a ship at anchor. But a storm arising, which drove all the people below, he took the boat, with an half pike for an oar, thinking to make his escape in the night. The current was so strong that he drifted to sea, and was near perishing. By the turn of the tide he got ashore, on a marshy island, where some fowlers

ot,

net ·

ers He

eat.

ilft ht.

his . k-

car

uf-

hat

eir'

one

ied

eir

zes

ith

d a

ch .

at,

to

ent

vas

he

me.

fowlers found him in the morning almost dead with cold and hunger. He give them his boat to carry him to Rochelle, where he learned that the ship which had taken him, with one of her prizes, which was very rich, had been driven on shore in that storm, and lost, with her Captain and one half of the men.

Here he made his complaint to the judge of the Admiralty, and produced such evidence in support of his allegations, that he was treated with fair words; but it does not appear that he got any recompence. He met here and at Bourdeaux with many friends, both French and English; and at his return to England, published in a small quarto, an account of his two last voyages, with the depositions of the men who were in the ship when he was taken by the French. To this book he prefixed his map of New-England; and in it gave a description of the country, with its many advantages, and the proper methods of rendering it a valuable acquisition to the English dominions. When it was printed, he went all over the west of England, giving copies of it to all persons of note; and endeavouring to excite the nobility, gentry, and merchants.

merchants, to engage with earnestness in the business of colonizing America. He obtained from many of them fair promises, and was complimented by the Plymouth company with the title of Admiral of New-England. But the former ill success of some too sanguine adventurers, had made a deep impression, and a variety of cross incidents, baffled all his attempts,

However, his experience and advice were of eminent service to others. The open frankness and generosity of his mind led him to give all the encouragement which he could to the business of fishing and planting in New-England; for which purpose, in 1622, he published a book, entitled, "New-England's Tryals" some extracts from which are preserved by Purchas.* No man rejoiced more than himself in the establishment of the colonies of Plymouth and Massachusetts.

When the news of the massacre of the Virginian planters by the Indians, 1622, arrived in England, Smith was all on fire to go over to revenge the insult. He made an offer to the company that if they would allow him one hundred soldiers and thirty sailors, with the necessary provisions and equipments, he would range the country, keep the natives in

awe,

th

Ya

ch

fte

to

g

le

of

ce

m

b

la

ar

g

W

du po

^{*} Vol. v, p. 1837.

was

with

But

e ad-

a va-

apts.

were

ankn to

ld to

lew-

2, he

ind's

fery-

more

colo-

Vir-

rived

over

er to

him

with

s, he

s in

ies, of the hitherto unknown parts of America; and for his own risque and pains would desire nothing but what he would "produce from the proper labour of the savages." On this proposal the company was divided, but the pusillanimous and avaricious party prevailed; and gave him this answer, "that the charges would be be too great; that their stock was reduced; that the planters ought to defend themselves; but, that if he would go at his own expense, they would give him leave, provided he would give them one half of the pillage." Such an answer could be received only with contempt.

When the King in 1624, instituted a commission for the reformation of Virginia, Smith, by desire of the commissioners, gave in a relation of his former proceedings in the colony, and his opinion and advice respecting the proper methods of remedying the defects in government, and carrying on the plantation with a prospect of success.* These with ma-

ny

Agreeably to Smith's advice to these commissioners, King Charles I. at his accession dissolved the company, in 1626, and reduced the colony under the immediate direction of the crown, appointing the governor and council, and ordering all patents and processes to issue in his own name.

ny other papers he collected and published, in 1627, in a thin folio, under the title of, "The General History of Virginia, New-England, and the Somer Isles." The narrative part is made up of journals and letters of those who were concerned with him in the plantation, intermixed with his own observations. His intimate friend, Mr. Purchas, had published most of them two years before in his "Pilgrims."

In 1629, at the request of Sir Robert Cotton, he published a history of the early part of his life, entitled, "The true Travels, Adventures and Observations of Capt. John Smith." This work is preserved intire, in the second volume of Churchill's collections, and from it, the former part of this account is compiled. In the conclusion he made fome addition to the history of Virginia, Bermuda, New-England and the West Indies, respecting things which had come to his knowledge, after the publication of his general history. He stated the inhabitants of Virginia in 1628, at five thousand, and their cattle about the same number. Their produce was chiefly tobacco; but those few who attended to their gardens had all forts of fruit and vegetables in great

abundance

land fish an i did bre con Th

abu

the

COU

from and had raid not eff

ni

wh

A

, in

The

nd.

is

vho

on, His

fh-

Pil-

ot-

t of

en-

h."

ond

it.

cd.

to

ng-

ngs

the

ted

five

me

:0;

ens

eat

abundance and perfection. From New-England, they received falted fish; but of fresh fish their own rivers produced enough, beside an infinite quantity of fowl; as their woods did of deer and other game. They had two brew houses; but they cultivated the Indian corn, in preference to the European grain. Their plantations were scattered; some of their houses were palisaded; but they had no fortifications nor ordnance mounted.

His account of New-England is, that the country had been represented by adventurers from the west of England, as rocky, barren and desolate; but that, since his account of it had been published, the credit of it was so raised, that forty or fifty sail went thither annually on fishing and trading voyages. That nothing had been done to any purpose in establishing a plantation, till "about an hundred Brownists went to New-Plymouth; whose humorous ignorance caused them to endure a wonderful deal of misery, with infinite patience."

He then recapitulates the history of his American adventures in the following terms. Now to conclude the travels and adventures of Captain Smith: How first he plant-

ed

ed Virginia, and was fet ashore with a hundred men in the wild woods; how he was taken prisoner by the savages, and by the King of Pamaunky tied to a tree to be shot to death; led up and down their country, to be shown for a wonder; fatted as he thought for a facrifice to their idol, before whom they conjured three days, with strange dances and invocations; then brought before their Emperor Powhatan, who commanded him to be flain; how his daughter Pocahontas faved his life, returned him to James-town, relieved him and his familhed company, which was but eight and thirty, to possels those large dominions; how he discovered all the several nations on the rivers falling into the bay of Chefapeak; how he was flung almost to death by the poisonous tail of a fish called a stingray; how he was blown up with gunpowder and returned to England to be cured.

"Also how he brought New England to the subjection of the kingdom of Great Brittain; his fights with the pirates, left alone among French men of war, and his ship ran from him; his sea fights for the French against the Spaniards; their bad usage of him; how in France, in a little boat, he escaped

them

fc

R

dr

an

ad

at

So

he

Jo

O

n

dred

aken

g of

ith :

own

fac-

iur -

oca-

eror

in ;

life,

him but

mi-

na-

nef-

by

ay;

and

to

it-

ne

ran

an;

éď

them; was adrift all such a stormy night at sea by himself, when thirteen French ships were split or driven on shore by the isle of Rhee, the General and most of his men drowned; when God, to whom be all honor and praise, brought him safe on shore to the admiration of all who escaped; you may read at large in his general history of Virginia, the Somer islands and New England."

This was probably his last publication, for he lived but two years after. By a note in Josselyn's voyage, it appears that he died in 1631, at London, in the fifty second year of his age.

It would give fingular pleasure to the compiler of these memoirs, if he could learn from any credible testimony, that Smith ever received any recompence for his numerous services and sufferings. The sense which he had of this matter, in 1627, shall be given in his own words. "I have spent sive years, and more than sive hundred pounds, in the service of Virginia and New England, and in neither of them have I one soot of land, nor the very house I built, nor the ground I digged with my own hands; but I see those countries shared before me by those who know them only by my descriptions."

XIII.

ROUTRINCOURT

B A FIRE IN SAME AND BUILTING

and the way of the first the same of styles

CHAMPLAIN:

AFTER the discovery of Canada, by Cartier, the French continued trading to that country for furs, and fishing on the banks of Newfoundland, Cape Breton and Acadia; where they found many excellent and convenient harbours, among which Canseau was early distinguished as a place extremely suitable for the fishery. One Savalet, an old mariner, who frequented that port, had before 1609 made no less than forty two voyages to those parts.*

fa

fo

iñ

m

fo

ed

cl

A

féai

He

Henry IV, King of France, perceived the advantages which might arise to his kingdom from a farther exploration of the northern parts of America; and therefore gave encouragement to those who were desirous of making adventures. In 1598, the Marquis DE LA ROCHE obtained a commission of Lord Lieutenant, and undertook a voyage with a view to establish a colony; consisting of convicts

^{*} Purchas v. 1640.

victs taken out of the prisons. Happening in the course of his voyage to fall in with the isle of Sable, a low, fandy island, lying about twenty five leagues southward of Canseau, he there landed forty of his milcrable crew, to fubfift on the cattle and swine, with which the place had been stocked by the Portuguese. for the relief of shipwrecked seamen. The reason given for chusing this fortorn place, for the disembarkation of his colony, was, that they would be out of all danger from the favages, till he should find a better situation for them on the continent, when he promised to return and take them off. Whether he ever reached the continent is uncertain,* but he never again saw the isle of Sable. Returning to France, he engaged in the wars, was made a prisoner by the Duke of Merceur, and foon after died. The wretched exiles sublisted on fuch things as the place afforded, and clothed themselves with the skins of seals, At the end of seven years, + King Henry, in compassion,

1274

by

hat

of

ia;

ve-

was

ita-

ari-

ore

to

the

om

ern

Ir-

k-

DE

brd

11-

Forster says, that "he made in different parts of it, such refearches as he thought necessary, and then returned to France."
p. 443. Purchas says that "it was his fortune, by reason of contrary wind, not to find the main land, but was blown back to France." Vol. v, p. 1807.

⁺ Purchas fays twelve; this will bring it to the last year of Henry's life, 1610.

compassion, sent a fisherman to bring them home. Twelve only were then alive. The fisherman, concealing from them the generous intention of their fovereign, took all the skins which they had collected as a recompence for his fervices, some of which being black foxes were of great value. The King had them brought before him in their feal skin habits and long beards. He pardoned their former crimes, and made each of them a present of fifty crowns. When they discovered the fraud of the fisherman, they instituted a process against him at law, and recovered large damages; by means of which they acquired fo much property as to enter into the same kind of traffic.

The King also granted to PONTGRAVE DE CHAUVIN, an exclusive privilege of trading at Tadousac, the mouth of the river Saguenay; to which place he made two voyages, and was preparing for a third when he was prevented by death.

The next voyager of any note was SAMUEL CHAMPLAIN, of Brouage; a man of a noble family; who, in 1603, failed up the river of Canada, as far as Cartier had gone in 1535. He made many inquiries of the natives con-

cerning

1

to

11

Č

fo

of

ye

M

pa

of

tie

wi

CO

and

P. 79

m

30

uş

ns

ces

m

its

aer

of

the

ro-

rge

red

me

348

DE g at

ay.;

was

ted

- m m

EL

ble

rof

35-

on-

323

cerning their country, its rivers, falls, lakes, mountains and mines. The refult of his inquiry was, that a communication was formed, by means of two lakes, with the country of the Iroquois toward the fouth; that toward the west there were more and greater lakes of fresh water, to one of which they knew no limits; and that to the northward there was an inland fea of falt water. In the course of this voyage, Champlain anchored at a place called Quebeck, which in the language of the country fignified a strait; and this was thought to be a proper situation for a fort and settlement. He heard of no mines but one of copper, far to the northward. With this information he returned to France, in the month of September.

On the eighth of November in the same year King Henry granted to the Sieur DE Monts, a gentleman of his bed chamber, a patent constituting him Lieutenant General of all the territory of L'Acadia, from the fortieth to the forty sixth degree of north latitude, with power to subdue the inhabitants and convert them to the Christian faith.* This patent

^{*} See the patent, in French, in Hazard's Collection, vol. i. 45, and translated into English, in Churchill's Collections, vol. viii, p. 796.

patent was published in all the maritime towns of France; and De Monts having equipped two vessels sailed for his new government on the seventh of March, 1604; taking with him the aforesaid Samuel Champlain for a pilot, and Monsieur DE POUTRINCOURT who had been for a long time desirous to visit America.

On the 6th of May, they arrived at a harbour on the S. E. side of the peninsula of Acadia vere they found one of their countrymen, Resignol, trading with the Indians without licence. They seized his ship and cargo; leaving him only the poor consolation, of giving his name to the harbour where he was taken; the provisions found in his ship were a seasonable supply, and without them the enterprize must have been abandoned. This place is now called Liverpool.

From Port Rossignol they coasted the peninsula to the S. W. and having doubled Cape Sable came to anchor in the bay of St. Mary, where Aubry, a priest, going ashore, was lost in the woods, and a protestant was charged with having murdered him, because they had sometimes had warm disputation on religious subjects. They waited for him severdays, firing guns and sounding trumpets, but in vain; the noise of the sea was so great that no other sound could be heard. Concluding that he was dead, they quitted the place after sixteen days; intending to examine that extensive bay on the west of the peninsular to which they gave the name of La Baye Francoise; but which is now called the Bay of Funda. The priest was afterward sound alive, but almost starved to death.

th

42

T

fit

ar-

dia

en,

out

(0;

iv-

vas

ere

en-

his

en-

led St.

was

rg-

aey

re-

-15

On the eastern side of this bay they discovered a narrow strait, into which they entered, and soon found themselves in a spacious basion, invironed with hills, from which descended streams of fresh water; and between the hills ran a fine navigable river, which they called L'Equille. It was bordered with fertile meadows, and full of delicate sish. Poutrincourt, charmed with the beauty of the place, determined here to take his residence, and having received a grant of it from De Monts, gave it the name of Port Royal. [Annapolis.]

From Port Royal, De Monts sailed farther into the great bay, to visit a copper mine. It was a high rock, on a promontory, between two bays. [Menis.] The copper, though W 3 mixed

that called Rozette copper. Among these stones they found chrystals and a certain shining stone of a blue colour. Specimens of these stones were sent to the King.

In farther examining the bay they came to a great river which they called St. John's; full of islands and swarming with fish. Up this river they sailed fifty leagues, and were extremely delighted with the vast quantity of grapes which grew on its banks. By this river they imagined that a shorter communication might be had with the Baye de Chaleur and the port of Tadousac, than by the sea.

From the river St. John they coasted the bay, southwesterly, till they came to an island in the middle of a river which Champlain had previously explored. Finding its situation safe and convenient, De Monts resolved there to build a fort and pass the winter. To this island he gave the name of St. Croix; * because

^{*} This is a station of much importance. It has given rife to a controversy, between the United States and the British government, which is not yet terminated. I shall therefore give a description of this island and its surrounding waters, from a translation of Mark Lescarbot's history of the voyages of De Monts, in which he himself was engaged, and therefore had seen the place which he describes. This translation is to be found at large in Churchill's

cause that two leagues higher there were brooks which "came cross-wise to fall within this large branch of the sea."

of

7.7

O

3

P

re

of.

is l-

ır

1¢

id

id

n

re

is

e-

0 2

rn-

de-

fla-

nts,

ace in The winter proved severe, and the people suffered so much by the scurvy, that thirty six of them died; the remaining forty, who were all sick, lingered till the spring (1605) when they recovered by means of the fresh vegetation. The remedy which Cartier had found in Canada was here unknown.

As

Churchill's Collections, vol. viii, 796, and an abridgement of it in Purchas's Pilgrims, vol. v, 1619.

"Leaving St. John's river, they came, following the coast twenty leagues from that place, to a great river, which is properly fea, [i. e. salt water] where they fortified themselves in a little island seated in the midst of this river, which the said Champlain had been to discover and view. And, seeing it strong by nature, and of easy defence and keeping; besides that the season began to slide away, and therefore it was behoveful to provide of lodging, without running any farther, they resolved to make their abode there.

"Before we speak of the ship's return to France, it is meet to tell you, how hard the isle of St. Croix is to be found out, to them that were never there. For there are so many isles and great bays to go by [from St. John's] before one be at it, that I wonder how one might ever pierce so far as to sind it. There are three or four mountains, imminent above the others, on the sides; but on the north side from whence the river runneth down, there is but a sharp pointed one, above two leagues distant. The woods of the main land are fair and admirable high, and well grown, as in like manner is the grass. There is right over against the island fresh water brooks, very pleasant and agreeable; where

As foon as his men were recovered, De Monts resolved to seek a comfortable station in a warmer climate. Having victualled and armed his pinnace he failed along the coast to Norombega, a name which had been given by some European adventurers to the bay of Penobscot; from thence he sailed to Kennebec, Casco, Saco, and finally came to Malebarre, as Cape Cod was then called by the French.

where divers of Monf. De Monts men did their business, and builded there, certain cabbins. As for the nature of the ground it is most excellent, and most abundantly fruitful. For the said Monf. De Monts having caused there some piece of ground to be tilled, and the same sowed with rye; he was not able to tarry for the maturity thereof to reap it; and notwithstanding, the grain, fallen hath grown and increased so wonderfully, that two years after, we reaped and did gather of it as fair, big and weighty as in France, which the foil hath brought forth without any tillage; and yet at this present [1609] it doth continue still to multiply every year.

"The faid illand containeth some half a league in circuit, and at the end of it, on the sea side, there is a mount, or small hill, which is, as it were, a little ifle, severed from the other, where Monf. De Monts his cannon were placed. There is also a little chappel, built after the favage fashion. At the foot of which chappel there is fuch flore of mufcles as is wonderful, which may be gathered at low water, but they are small.

"Now let us prepare and hoist up fails. Mons. de Poutrincourt made the voyage into these parts, with some men of good fort, not to winter there; but as it were to feek out his feat, and find out a land that might like him. Which he having done, had no need to fojourne there any longer. So then, the ships being

pr

to

he

W

tead

hy

did

ana

Wh

up .

did

that

kepi

bein

with

whic

and,

in b

by 1

then

For

muſl

had

rive

Sein

French. In some of the places which he had passed, the land was inviting; and particular notice was taken of the grapes; but the savages appeared numerous, unfriendly and thievish. De Monts' company being small, he preferred safety to pleasure, and returned first to St. Croix, and then to Port Royal; where he found Dupont, in a ship from France, with fresh supplies and a reinforcement of forty

ready for the return, he shipped himself, and those of his company in one of them.

"During the foresaid navigation, Mons. De Monts his people, did work about the fart; which he seated at the end of the island, opposite to the place where he had lodged his cannon. Which was wisely considered, to the end to command the river up and down. But there was an inconvenience; the said fort did lie toward the north, and without any shelter, but of the trees that were on the isse shore, which all about he commanded to be

kept and not cut down.

id

ıſt-

en:

of.

e+

0-

10

and

und

faid

o be

for

rain,

af-

s in

and

ery.

uit,

rall

her,

alfo

t of

ful,

rin-

ood

and

had

ing

"The most urgent things being done, and hoary snowy father being come, that is to say winter, then they were forced to keep within doors, and to live every one at his own home. During which time, our men had three special discommodities, in this island, want of wood, (for that which was in the said isle was spent in buildings) lack of fresh water, and the continual watch made by night, fearing some surprize from the savages, that had lodged themselves, at the foot of the said island, or some other enemys for the malediction and rage of many christians is such, that one must take heed of them much more than of insidels. When they had need of water or wood, they were constrained to cross over the river, which is thrice as broad of every side as the river of Seine."

forty men. The stores which had been deposited at St. Croix were removed across the
bay, but the buildings were left standing.
New houses were erected at the mouth of
the river, which runs into the bason of Port
Royal; there the stores and people were
lodged; and De Monts having put his affairs
in as good order as possible, in the month of
September embarked for France; leaving
Dupont as his lieutenant, with Champlain,
and Champdore to perfect the settlement, and
explore the country.

During the next winter they were plentifully fupplied by the favages with venison, and a great trade was carried on for furs. Nothing is said of the scurvy; but they had short allowance of bread; not by reason of any scarcity of corn but because they had no other mill to grind it than the hand mill, which required

By a gentleman who resided several years in those parts, I have been informed, that an island which answers to this description, lies in the eastern part of the bay of Passamaquoddy; and there the river St. Croix was supposed to be, by the commissioners who negociated the peace in 1783, who had Mitchel's map before them; but, in a map of the coast of New England and Nova Scotia, published in London, 1787, by Robert Sayer, and said to be drawn by Capt. Holland, the river St. Croix is laid down at the western part of the bay; the breadth of which is about six or seven leagues.

age pro the me

thi

to pre Hi wii

Th

fel

ver his the

the

tim cou teen a fl the

the

ages were so averse to this exercise, that they preserved hunger to the task of grinding corn, though they were offered half of it in payment. Six men only died in the course of this winter.

In the spring of 1606, Dupont attempted to find what De Monts had missed, in the preceding year, a more southerly settlement. His bark was twice forced back with adverse winds; and the third time was driven on rocks and bilged at the mouth of the port. The men and stores were saved; but the vessel was lost. These fruitless attempts proved very discouraging; but Dupont employed his people, in building a bark and shallop; that they might employ themselves in visiting the ports, whither their countrymen resort to dry their fish, till new supplies should arrive.

De Monts and Poutrincourt were at that time in France, preparing, amidst every discouragement, for another voyage. On the thirteenth of May, they sailed from Rochelle, in a ship of one hundred and sifty tons; and on the 27th of July arrived at Port Royal, in the absence of Dupont, who had left two men only to guard the fort. In a few days

hç

alarcther rehave iption, ere the

them;

: pubdrawn

at the

feven

Car.

he

ig.

of

ort

ere

irs of

ing

and

ally

id a

the joy on both fides at their meeting.

Poutrincourt now began his plantation; and having cleared a spot of ground, within fifteen days he sowed European corn and several sorts of garden vegetables. But notwithflanding all the beauty and fertility of Port Royal, De Monts had still a desire to sind a better place at the southward. He therefore prevailed on Poutrincourt to make another voyage to Cape Malebarre; and so earnest was he to have this matter accomplished, that he would not wait till the next spring, but prepared a bark to go to the the southward as soon as the ship was ready to sail.

On the 28th of August, the ship and the bark both sailed from Port Royal. In the ship De Monts and Dupont returned to France; whilst Poutrincourt, Champlain, Champdore and others crossed the bay to St. Croix, and thence sailed along the coast; touching at many harbours in their way till they arrived in sight of the Cape, the object of their voyage. Being entangled among the shoals, their rudder was broken and they were obliged to come to anchor, at the distance of

three

th

th

W

W

th

tw

ba

CO

pe

fo

a

an

pa

in

an

pa

ftr

w

10

W

T

an

de

wl fay ats

ras-

1315,

1112

nin.

V-

h-

ort

dia

ore

an-

rn-

ed,

ng,

th-

- 11

the

the

to

ain,

St.

ft :

till

ect

the

rere

of

three leagues from the land. The boat was then Nent ashore to find a harbour of fresh water; which by the information of one of the natives was accomplished. Fifteen days were spent in this place; during which time, a cross was erected, and possession taken, for the King of France; as De Monts had done two years before at Kenebeck. When the bark was repaired and ready to fail, Poutrincourt took a walk into the country, whilft his people were baking bread. In his absence some of the natives visited his people and stole a hatchet. Two guns were fired at them, and they fled. In his return he faw feveral parties of the favages, male and female, carrying away their children and their corn; and hiding themselves, as he and his company passed. He was alarmed at this strange appearance; but much more so, when early the next morning a shower of arrows came flying among his people, two of whom were killed and several others wounded. The favages having taken their revenge, fled; and it was in vain to purfue them. The dead were buried at the foot of the cross; and whilst the funeral service was performing, the favages were dancing and yelling in mock concert,

concert, at a convenient distance, but within hearing. When the French retired on board their bark, the savages took down the cross, dug up the bodies and stripped them of their grave clothes, which they carried off in triumph.

This unhappy quarrel gave Poutrincourt a bad idea of the natives. He attempted to pass farther round the cape; but was prevented by contrary winds; and forced back to the same harbour, where the savages offering to trade, six or seven of them were seized and put to death.

The next day another attempt was made to fail farther; but the wind came against them. At the distance of six or seven leagues they discovered an island; but the wind would not permit them to approach it; they therefore gave it the name of Douteuse, or Doubtful. This was probably either Nantucket or Capawock, now called Martha's Vineyard; and if so, the contest with the Indians was on the south shore of Cape Cod; where are several harbours and streams of fresh water. To the harbour where he lay, he gave the name of Port Fortune.

pe fo

ed

th

by aft

Wa

Cal

the

wi

pal ord

de

cat

he

and

his

dri

fio

tha

his

pu

COL

tre

in

ird

fs.

cit

ri-

ta

to

ıt-

he

to

Jut

to

m.

icy

not

bre

ıl.

a-

nd"

he

al

he

of

It was now late in the season and no prospect appeared of obtaining any better place for a settlement; besides, he had two wounded men whose lives were in danger. He therefore determined to return, which he did by the shortest and most direct course; and after a perilous voyage, in which the rudder was again broken, and the bark narrowly escaped shipwreck, he arrived at Port Royal on the 14th of November.

The manner in which they spent the third winter was focial and festive. At the principal table, to which fifteen persons belonged, an order was established, by the name of L'ordre de bon temps. Every one took his turn to be caterer and steward, for one day, during which he wore the collar of the order and a napkin, and carried a staff. After supper he resigned his accourrements, with the ceremony of drinking a cup of wine, to the next in succesfion. The advantage of this institution was, that each one was emulous to be prepared for his day; by previously hunting or fishing, or purchasing fish and game of the natives, who constantly resided among them, and were extremely pleafed with their manners.

Four

Four only died in this winter; and it is remarked that these were "fluggill and fletful." The winter was mild and fair. On a Sunday in the middle of January, after divine service, they "fported and had music on the river;" and in the same month they went two leagues, to see their corn field, and dired cheerfully in the sunshing.

At the first opening of the spring (1607) they began to prepare gardens; the produce of which was extremely grateful; as were also the numberless fish which came into the river. They also erected a water mill, which not only saved them much hard labour, at the hand mill; but gave them more time for fishing. The fish which they took were called herrings and pilchards; of which they pickled feveral hogsheads to be sent home to France.

In April they began to build two barks, in which they might visit the ports, frequented by the fishermen, and learn some news from their mother country, as well as get supplies for their subsistence. Having no pitch to pay the seams, they were obliged to cut pine trees and burn them in kilns, by which means they obtained a sufficiency.

On

co

CO

M

wa

T

tra

int

ri

tr

wh

pri

for

ers

gra

in

out

at (

hac

laid

it p

Wil

On Ascension day, a vessel arrived from France, destined to bring supplies ; a large Thare of which, the crew had ungenerously consumed in their voyage. The letters brought by this veffel informed them that the company of Merchants, affociated with De Monts, was dicouraged; and that their ship was to be employed in the fishery at Canfeau. The reason of this proceeding was, that contrary to the King's edict, the Hollanders had intruded themselves into the fur trade, in the first of Canada ; having been conducted by a transforman; in confequence of which, the King had revoked the exclusive privilege which he had given to De Monts for ten years. The avarice of these Hollanders was fo great, that they had opened the graves of the dead, and taken the beaverskins in which the corples had been buried. This outrage was so highly resented by the savages at Canfeau, that they killed the person, who had shown the places where the dead were laid. This news was extremely unwelcome, as it portended the destruction of the colony.

Poutrincourt however was so well pleased with his situation, that he determined to re-

turn

onw

re-

1.

tay

ce.

C5.

7)

100

al-

the

ich

the

(h)

led

led

in

ted

DIN

ics

pay

ces

cy

turn to it, though none but his own family should accompany him. He was very desirous to see the issue of his attempt at agriculture, and therefore detained the vessel, as long as he could; and employed his bark in small voyages, about the bay, to trade for furs, and gather specimens of iron and copper to be transported to France. When they were all ready to fail, he tarried eleven days longer than the others, that he might carry home the first fruits of his harvest. Leaving the buildings, and part of the provision with the standing corn, as a present to the friendly natives, he finally failed from Port Royal, on the 11th of August, and joined the other vessels at Canseau; from which place, they proceeded to France, where they arrived in the latter end of September.

Specimens of the wheat, rye, barley, and oats were shown to the King; which, with other productions of the country, animal and mineral, were so highly acceptable, that he renewed and confirmed to De Monts the privilege of trading for beavers; that he might have it in his power to establish a colony. In consequence of which, the next spring several families were sent to renew the plantation,

who

when Itan

give plain that were pater year make rence conne ny of conne port

planta
had be
fent B
a suppl
of the

pany

ing th

them,

Pou

who found that the favages had gathered feven barrels of the corn which had been left standing; and had reserved one for their friends whom they expected to return.

d

)C

er

10

10

10

a-

on

-1:

ey

in

nd

th

nd

re-

vi-

ht

hy.

bn,

The revocation of the exclusive patent given to De Monts, was founded on complaints, made by the masters of fishing vessels, that the branch of commerce in which they When this were engaged would be ruined. patent was restored, it was limited to one year; and on this condition, that he should make an establishment in the river St. Law-De Monts therefore quitted his connexion with Acadia, and the company of Merchants, with whom he had been connected, fitted out two ships for the port of Tadousac, in 1608. The fur trade was of very confiderable value, and the company made great profits; but De Monts finding their interests hurt by his connexion with them, withdrew from the affociation.

Poutrincourt resolving to prosecute his plantation at Port Royal, the grant of which had been confirmed, to him by the King, sent Biencourt, his son, to France, (1608) for a supply of men and provisions. One condition of the grant was, that attempts should be made

X 2

convert the natives to the Catholic faith, it was therefore necessary to engage the assistance of some ecclesiastics. The first who embraced the proposal were the Jesuits, by whose zealous exertions a contribution was foon made for the purpole; and two of their order, Biard and Masse, embarked for the new plantation. It was not long before a controversy arose between them and the proprietor, who faid "it was his part to rule them them on earth, and theirs only to guide him to heaven."* his departure for France, his fon Biencourt. disdaining to be controled by those whom he had invited to refide with him, threatened them with corporal punishment, in return for their spiritual anathemas. It became necesfary then that they should separate. fuits removed to mount Defart, where they planted gardens and entered on the business of their mission, which they continued till 1612 or 1614; when Sir Samuel Argal from Virginia broke up the French lettlements in Acadia. In the encounter one of these Jesuits was killed and the other was made prisoner. Of the other Frenchmen, some dispersed themselves in the woods and mixed with the **favages**

* Purchas v. 1808.

fav rer Ch

fro La tra wei Oc wit con was er v Ifle beça brea com ning the and his The to b it. had

Rog

favages; some went to the river St. Lawrence and threngthened the fettlement which Champlain had made there; and others returned to France.

Two advantages were expected to refult from establishing a colony in the river St. Lawrence: One was, an extension of the fur trade, and another was the hope of penetrating westward, though the lakes, to the Pacific Ocean, and finding a nearer communication One of the vessels sent by the with China. company of merchants, in 1608, to that river, was commanded by Champlain. In his former voyage he had marked the strait above the Isle of Orleans, as a proper situation for a fort; because the river was there contracted in its breadth, and the northern she was high and commanding. He arrived there in the beginning of July, and immediately began to clear the woods, to build houses, and prepare fields and gardens. Here he spent the winter, and his company suffered much by the scurvy. The remedy which Cartier had used, was not to be found, or the favages knew nothing of it. It is supposed that the former inhabitants had been extirpated, and a new people held possession.* X_3

* Purchas v, 1642.

In

In the spring of 1609, Champlain, with two other Frenchmen and a party of the natives, went up the river now called Sorel and entered the lakes, which lie toward the south, and communicate with the country of the Iroquois. To the largest of these lakes Champlain gave his own name, which it has ever since retained. On the shore of another, which he called Lake Sacrament, now Lake George, they were discovered by a company of the Iroquois, with whom they had a skirmish. Champlain killed two of them with his musquet. The scalps of fifty were taken and brought to Quebeck in triumph.

In the autumn, Champlain went to France, leaving Capt Pierre to command; and in 1610 he returned to Quebeck, to perfect the colony, of when he may considered as the founder.

After the death of Henry IV, he obtained of the Queen Regent, a commiffion as Lieutenant of New-France, with very extensive powers. This commission was confirmed by Lewis XIII; and Champlain was continued in the Government of Canada.

The

two

ives.

nter-

, and

luois

gave

tain-

called

were

with

killed

scalps

eck in

and:

erfect

ed as

e ob-

mmif-

very

in was

he

was

The religious controversies, which prevailed in France, augmented the number of colonists. A settlement was made at Trois Rivieres, and a brisk trade was carried on at Tadousac. In 1626, Quebeck began to assume the face of a city, and the fortress was rebuilt with stone; but the people were divided in their religious principles and the Hugonot party prevailed.

In this divided state, (1629) the colony was attacked by an armament from England under the conduct of Sir David Kirk, He failed up the river St. Lawrence and appeared before Quebeck, which was then so miserably supplied, that they had but seven ounces of bread to a man for a day. A squadron from France, with provision for their relief, entered the river; but, after some resistance, were taken by the English. This disappointment increased the distress of the colony and obliged Champlain to capitulate. He was carried to France in an English ship; and there found the minds of the people divided, with regard to Canada; fome thinking it not worth regaining, as it had cost the government vast sums, without bringing any return; others deeming the

the fishery and fur trade to be great national objects, especially as they proved to be a nurfery for seamen. These sentiments, supported by the folicitation of Champlain, prevailed; and by the treaty of St. Germain's, in 1632, Canada, Acadia and Cape Breton were restorted to France.

The next year Champlain resumed his government, and the company of New France were restored to their former rights and privileges. A large recruit of inhabitants, with a competent supply of Jesuits, arrived from France; and with some difficulty a mission was established among the Hurons; and a seminary of the order was begun at Quebeck. In the midst of this prosperity Champlain died, in the month of December, 1635; and was succeeded the next year by De Montmagny.

Champlain is characterized as a man of good sense, strong penetration and upright views; volatile, active, enterprizing, firm and valiant. He aided the Hurons in their wars with the Iroquois, and personally engaged in their battles; in one of which he was wounded. His zeal for the propagation of the Catholic religion was so great that it was a

common

ed d;

12,

יים

ovnce ori-

ith

ion

-m-

In

ied.

was

of

ight

and wars

d in

nd-

the as a

Charlevoix Hift, Nouvelle, France, Tom. i, p. 197, 4to.

e grant saids caou guider et à 19 9 Will at

in the carly fine it a hind the first ac-

dolaw vis xiv. FERDINANDO

The state (1974) dat were the late to be better his was to be a begin to be a survey of principal than a man a little of the bearing

in the same of the second control of the sec

Further J. Problems as V. T. L. Sty. C. T.

that the partial along the following the state of the sta

instruction in subject with some single single

· Programme of Antibelline very general services.

more of a to a received of the

300 M

XIV. FERDINANDO GORGES.

JOHN MASON.

WE know nothing concerning Gorges in the early part of his life.* The first account we have of him, is the discovery which he made of a plot which the earl of Essex had laid to overthrow the government of Queen Elizabeth, the tragical issue of which is too well known to be here repeated. Gorges, who had been privy to the conspiracy at first, communicated his knowledge of it to Sir Walter Raleigh, his intimate friend, but the enemy and rival of Essex.

n

W

m

C

ſc

fi

0

to

n

1

There was not only an intimacy between Raleigh and Gorges, but a similarity in their genius and employment; both were formed for intrigue and adventure; both were indefatigable in the prosecution of their sanguine projects; and both were naval commanders.

During the war with Spain, which occupied the last years of Queen Elizabeth, Gorges, with other adventurous spirits, found full employment

+ Hume.

^{*} In Josselyn's voyage he is called "Sir F. G. of Ashton Phillips, in Somerset." p. 197.

ployment in the navy of their mistress. When the peace, which her fuccessor, James I, made in 1604, put an end to their hopes of honor and fortune by military enterprizes, Sir Ferdinando was appointed Governor of Plymouth, in Devonshire. This circumstance, by which the spirit of adventure might feem to have been repressed, proved the occafion of its breaking out with fresh andour, though in a pacific and mercantile form, connected with the rage for foreign discoveries, which after some interruption, had again wased the English nation.

Lord Arundel, of Wardour, had employed a Captain Weymouth in fearch of a northwest passage to India. This navigator having mistaken his course, fell in with a river on the coast of America, which, by his description, must have been either Kenebeck, or Penobfcot. From thence he brought to England, five of the natives, and arrived in the month of July, 1605, in the harbour of Plymouth, where Gorges commanded, who immediately took three of them into his family. Their names were Manida, Sketwarroes and Tafquantum; they were all of one language, though not of the same tribe. This accident

proved

proved the occasion, under God's providence, of preparing the way for a more perfect discovery than had yet been made of this part of North-America.

Having gained the affections of these savages by kind treatment, he found them very docile and intelligent; and from them he learned by inquiry, many particulars concerning their country, its rivers, harbours; islands, sish and other animals; the numbers, disposition, manners and customs of the natives; their government, alliances, enemies, force and methods of war. The result of these inquiries served to seed a sanguine hope of indulging his genius and advancing his fortune by a more thorough discovery of the country.

His chief affociate in this plan of discovery, was Sir John Popham, Lord Chief Justice of the King's Bench, who, by his acquaintance with divers noblemen, and by their interest at court, obtained from King James a patent for making settlements in America, which was now divided into two districts, and called North and South Virginia. The latter of these districts was put under the care of certain noblemen, knights, and gentlemen, who

were styled the London Company; the former under the direction of others in Bristol, Exeter and Plymouth, who were called the Plymouth Company, because their meetings were usually held there.

By the joint efforts of this company, of which Popham and Gorges were two of the most enterprising members; a ship, commanded by Henry Chalong, was fitted out, and failed in August, 1606, for the discovery of the country, from which the favages had been brought, and two of them were put on board. The orders given to the mafter, were to keep in as high a latitude as Cape Breton, till he should discover the main land, and then to range the coast southward, till he should find the place from which the natives had been taken. Instead of o'oserving these orders, the Captain falling fick on the passage, made a fouthern course, and first arrived at the island of Porto Rico, where he tarried fome time for the recovery of his health; from thence coming northwardly, he fell in with a Spanish fleet from the Havannah, by whom the hip was feized and carried to Spain.

Captain Prynne, in another ship, which sailed from Bristol, with orders to find Chalong,

s l f long, and join with him in a survey of the coast, had better success; for though he failed of meeting his consort, yet he carried home a particular account of the coasts, rivers, and harbours, with other information relative to the country, which made so deep an impression on the minds of the company, as to strengthen their resolution of prosecuting their enterprize.

It was determined to fend over a large number of people sufficient to begin a colony. For this purpose George Popham was appointed president; Raleigh Gilbert, admiral; Edward Harlon, master of ordnance; Robert Davis, serjeant major; Elis Best, marshal; Mr. Seaman, fecretary; James Davis, commander of the fort; Gome Carew, hearcher. All these were to be of the council; and befides these, the colony consisted of 100 men. who were styled planters. They failed from Plymouth in two ships (May 31, 1607) and having fallen in with the island of Monahigon. (August 11,) landed at the mouth of Sagadahock, or Kenebeck river, on a peninfula, where they erected a store house, and having fortified it as well as their circumstances would admit, gave it the name of Fort St. George.

By

Wa Po the and chi to

ſhd

br

req his øbl the Th

cen of

a ti

to the as far He is New fore a no ac

Amer

By means of two natives, whom they brought with them from England, viz. Sket-warroes, fent by Gorges, and Dehamida, by Popham, they found a cordial welcome among the Indians, their fachems offering to conduct and introduce them to the Bashaba or great chief, whose residence was at Penobscot, and to whom, it was expected, that all strangers should make their address.*

The President having received several invitations, was preparing to comply with their request, and had advanced some leagues on his way, but contrary winds, and bad weather, obliged him to return, to the great grief of the sachems, who were to have attended him. The Bashaba hearing of the disappointment, sent his son to visit the President, and settle a trade for surs.

The ships departed for England, in December, leaving behind them only 45 persons of the new colony. The season was too far advanced

^{*} The Bashaba of Penobscot, was a prince, superior in rank to the sachems of the several Tribes. All the sachems, westward, as far as Naumkeeg [Salem] acknowledged subjection to him. He is frequently mentioned in the accounts of the first voyages to New-England; but was killed by the Tarrateens in 1615, before any effectual settlement was made in the country. We have no account of any other Indian chief in these northern parts of America, whose authority was so extensive.

advanced before their arrival to begin planting for that year, if there had been ground prepared for tillage. They had to subfift on the provisions which they had brought from England, and the fift and game which the country afforded. The severity of an American winter was new to them; and though it was observed, that the same winter was uncommonly severe in England, yet that circumstance being unknown, could not alleviate their diffress. By some accident, their store house took fire, and was consumed, with the greater part of their provisions, in the middle of the winter; and in the spring (1608) they had the additional misfortune to lose their President, Captain Popham, by The ship, which their friends in England had by their united exertions, fent over with supplies, arrived a few days after, with the melancholy news of the death of Sir John Popham, which happened while the lay waiting for a wind at Plymouth. The command of the colony now devolved on Gilbert, but the next thip brought an accountro of the death of his brother Sir John Gilbert, which obliged him to return to England, to take care of the estate to which he or the re ct. fueceeded.

di w cli pli the car bo du col

lan

bly line index year leng non Gor diferent tice, thefe yet; he h

many

fucceeded. These repeated missortunes and disappointments, operating with the disgust which the new colonists had taken to the climate and soil, determined them to quit the place. Accordingly, having embarked with their President, they returned to England, carrying with them, as the fruit of their labour, a small vessel, which they had built during their residence here, and thus the first colony, which was attempted in New England, began and ended in one year.

The country was now branded as intolerably cold, and the body of the adventurers relinquished the design. Sir Francis Popham. indeed, employed a ship for some succeeding years in the fishing and fur trade; but he, at length, became content with his losses, and none of this company but Sir Ferdinando Gorges, had the resolution to surmount all discouragements. Though he sincerely lamented the loss of his worthy friend, the Chief Justice, who had zealously joined with him, in these hitherto fruitless, but expensive labours, yet, "as to the coldness of the clime (he says) he had too much experience in the world, to be frighted with such a blast, as knowing many great kingdoms and large territories

Y

ic

g

to

y

in nt

of le

ne.

n Tag

se.

more

more northerly feated, and by many degrees colder, were plentifully inhabited, and divers of them stored with no better commodities than these parts afford if like industry, are and labour, be used."

Such persevering ardor in the face of so many discouragements, must be allowed to discover a mind formed for enterprize, and fully persuaded of the practicability of the under-

talling.

When he found that he could not be feconded in his attempts for a thorough discovery of the country, by others, he determined to carry it on by himself; and for this purpose he purchased a ship, and engaged with a master and crew to go to the coast of New England for the purpose of fishing and traffic, the only inducement which feafaring people could have to undertake fuch a voyage. board this ship he put RICHARD VINES, and feveral others of his cwn fervants in whom he placed the fullest confidence and whom he hired at a great expense to stay in the country, over the winter, and purfue the discovery of it. These persons having left the ship's company to follow their usual occupation on the coast, travelled into the land, as a meeting with

1

b

d

W

 \mathbf{f}

with the favages, who had before returned to America, by their affiftance became acquainted with fuch particulars as Gorges wished to know.

Mr. Vines and his companions were received by the Indians with great hospitality, though their residence among them was rendered hazardous; both by a war which raged among them, and by a pestilence which accompanied or succeeded it.

(..

ly

c-

v-

ed

ır-1 a

ew

ic,

ble

On

nd

he

he

ry,

of

m-

he

ng

This war and pestilence are frequently spoken of by the historians of New England, as remarkable events, in the course of Providence, which prepared the way for the establishment of an European colony. Concerning the war, we know nothing more than this; that it was begun by the Tarratenes, a nation who resided eastward of Penobscot. These formidable people surprized the Bashaba, or chief fachem, at his head quarters, and destroyed him with all his family; upon which all the other fachems who were fubordinate to him, quarrelled among themselves for the fovereignty: and in these dissensions many of them as well as of their unhappy people perished. Of what particular kind the pestilence Y 2

pestilence was, we have no certain* information; but it seems to have been a disorder peculiar to the Indians, for Mr. Vines, and his companions, who were intimately conversant with them, and frequently lodged in their wigwams, were not in the least degree affected by it, though it swept off the Indians at such a prodigious rate, that the living were not able to bury the dead, and their bones were found several years after, lying about the villages where they had resided. The extent of this pestilence was between Penobscot in the east, and Narraganset in the west. These two tribes escaped, whilst the intermediate people were wasted and destroyed.

e

in

if

20

m

di

to

to

H

th fai

la

In

The information which Vines obtained for Sir Ferdinando, though fatisfactory, in one view, produced no real advantage proportionate to the expense. Whilst he was deliberating by what means he should farther prosecute his plan of colonization, Capt. Henry Harley, who had been one of the unfortunate adventurers to Sagadahock, came to him, bringing

Mr. Gookin says, that he "had discoursed with some old Indians who were then youths, who told him, that the bodies of the sick were all over exceeding yellow, (which they described by pointing to a yellow garment) both before they died and afterward." See Collections of Historical Society for 1792. p. 148.

bringing a native of the Island Capawock, now called Martha's Vineyard, who had been treacherously taken from his own country by one of the fishing ships and shown in London as a fight. Gorges received this favage, whose name was Epenow, with great pleafure: and about the fame time recovered Affacumet, one of those who had been fent in the unfortunate voyage of Captain Chalong. These two Indians at first, scarcely understood each other; but, when they had grown better acquainted, Affacumet informed his old mafter of what he had learned from Epenow concerning his country. This artful fellow had invented a flory of a mine of gold in his native island which he supposed would induce some adventurer to employ him as a pilot, by which means he hoped to get home, and he was not disappointed in his expectation.

Gorges had engaged the Earl of Southampton, then commander of the life of Wight, to advance one hundred pounds, and Capablobion another hundred, and also to go on the discovery. With this affistance, Harley failed in June 1614, carrying with him several land soldiers and the two before mentioned Inches, with a third named Wanapé, who

 Y_3

358

had been fent to Gorges from the Isle of Wight. On the arrival of the ship, she was foon piloted to the island of Capawock, and to the harbour where Epenow was to perform his promise. The principal inhabitants of the place, with some of his on a kinsmen.came on board, with whom he held a conference and contrived his escape. They departed, promising to return the next day with furs for Epenow had pretended that if it traffick. were known, that he had discovered the secrets of his, country, his life would be in danger, but the company were careful to watch him; and to prevent his escape, had dreffed him in long clothes, which could easily be laid hold of, if there should be occasion. His friends appeared the next morning in twenty canoes, and lying at a distance, the Captain called to them to come on board, which they declining, Epenow was ordered to renew the invitation. He, mounting the forecastle, hailed them as he was directed, and at the same instant, though one held him by the coat, yet being fir ing and heavy, he jumped into the water, his countrymen then advanced to receive him, and fent a shower of arrows into the ship, which so disconcerted the

if po

th to ga

> ur Sc

CC

Jo co en ho

> an tw

> w a d W ty

fp ba the crew, that the prisoner completely effected his escape. Thus the golden dream vanished, and the ship returned without having performed any services adequate to the ex-

pense of her equipment.

The Plymouth company were much difcouraged by the ill fuccess of this adventure: but the sp rit of emulation between them and the London company proved very ferviceable to the cause in which they were jointly engaged. For these having sent our sour ships under the command of Michael Cooper, to South Virginia, [January, 1615] and Captain John Smith, who had been employed by that company, having returned to England, and engaged with the company at Plymouth, their hopes revived. Sir Ferdinando Gorges, in concert with Dr. Sutliffe, Dean of Exeter, and several others, equipped two vessels, one of two hundred, the other of 50 tons, on board of which (besides the compliment of seamen) were fixteen men who were destined to begin a colony in New England. [March, 1615] When they had failed one hundred and twenty leagues, the large ship lost her masts, and fprung a leak; which obliged them to put back under jury masts to Plymouth. From thence Smith sailed again [June 24] in a bark of sixty tons, carrying the same sixteen men; but on this second voyage, was taken by four French men of war, and carried to France. The vessel of sifty tons, which had been separated from him, pursued her voyage, and returned in safety; but the main design of the voyage, which was to effect a settlement, was frustrated.

The same year (October) Sir Richard Haw-kins, by authority of the Plymouth company, of which he was President for that year, visited the coast of New England, to try what services he could do them in searching the country, and its commodities; but on his arrival, finding the natives engaged in war, he passed along the coast to Virginia, and from thence returned to England, by the way of Spain, where he disposed of the fish, which he had taken in the voyage.

After this, ships were sent every season by the London and Plymouth Companies on voyages of profit; their fish and surs came to a good market in Europe, but all the attempts which were made to colonize North Virginia, by some unforeseen accidents failed of success. Gorges, however, had his mind still invariably bent

cou atte triv prir whe fish viev ing

wh

ly

Der Frei faile the havi pany a shi to n

ed a

the

craf

crs i

bent on his original plan, and every incident which seemed to favour his views, was eager-ly improved for that purpose. Being possess, and of all the information which could be had, and being always at hand, to attend the meetings of the Company, he contrived to keep alive their hopes, and was the prime mover in all their transactions.

About this time Captain Thomas Dermer, who had been employed in the American fishery, and had entered fully into the same views; offered his service to affist in prosecuting the discovery of the country. He was at Newfoundland, and Gorges prevailed on the company, to fend Captain Edward Rocraft, in a ship, to New England, with orders to wait there till he should be joined by Dermer. Rocraft, on his arrival, met with a French interloper, which he seized, and then failed with his prize to South Virginia. In the mean time Dermer went to England, and having conferred with Gorges and the company, on the intended discovery, went out in a ship, which Gorges himself owned; hoping to meet with Rocraft, but was much perplexed at not finding him.

Having

Having ranged and examined every part of the coast, and made many useful observations. which he transmitted to Gorges, he shaped his course for Virginia,* where Rocraft had been killed in a quarrel, and his bark funk. Dermer being thus disappointed of his confort, and of his expected supplies, returned to the northward. At the island of Capawock; he met with Epenow, who knowing him to be employed by Gorges, and fuspecting that his errand was to bring him back to England, conspired with his countrymen, to feize him and his companions, several of whom were killed in the fray: Dermer defended himself with his sword, and escaped, though not without fourteen wounds, which obliged him to go again to Virginia, where he died. The loss of this worthy man, was the most discouraging circumstance which Gorges had met with, and as he himself expresses it, "made him almost resolve never to intermeddle again in any of these courses." But he had in fact so deeply engaged in them, and had so many persons engaged with him, that he could not retreat with honour, whilst any hope

hop pro it v

ia in neit with this

Am

hibi

ny fits; regulathe northwere

ern mad their were

moss an ex

had char

^{*} It is faid that he was the first who passed the whole extent of Long Island Sound, and discovered that it was not connected with the continent. This was in 1619.

f

d

0.

n

0

o of

ŀ,

h

e

C

es t,

d

o

e

y

of

hope of success remained. Soon after this, a prospect began to open from a quarter, where it was least expected.

The patent of 1606, which divided Virginia into two colonies, expressly provided that neither company should begin any plantation within one hundred miles of the other. By this interdiction the middle region of North America was neglected, and a bait was laid to attract the attention of foreigners.

The adventurers to South Virginia had prohibited all who were not free of their company from planting or trading within their limits; the northern company had made no fuchregulation; by this means it happened that the South Virginia ships could fish on the northern coast, whilst the other company. were excluded from all privileges in the fouthern parts. The South Virginians had also made other regulations in the management of their business, which the northern company were defirous to intimate. They thought the most effectual way to do this, was to procure an exclusive patent. With this view, Gorges, ever active to promote the interest which he had espoused, solicited of the crown a new charter, which, by the interest of his friends in court, .

this instrument forty noblemen, knights and gentlemen, were incorporated by the style of "the council established at Plymouth, in the county of Devon, for the planting, ruling and governing of New England in America." The date of the charter was November 3, 1620. The territory subject to their jurisdiction was from the 40th to the 48th degree of north latitude, and from sea to sea. This charter is the foundation of all the grants which were made of the country of New England.

Before this division was made, a number of families, who were styled Puritans; on account of their seeking a farther reformation of the Church of England, which they could not obtain, and who had retired into Holland to avoid the severity of the penal laws against dissenters, meditated a removal to America. The Dutch were fond of retaining them as their subjects, and made them large offers, if they would settle in some of their transmarine territories; but they chose rather to reside in the dominions of their native prince, if they could have liberty of conscience. They had, by their agents, negociated with the South Virginia company, and obtained a permission

to

to

the

gen

yet

con

pea

tern

Div

Aft

Cod

rem whi

thei

not

feafo

fron

here

of g

of o

then

inftr

colo

happ

King

pora

q.

C

>;

19

h

is

re

əf

2-

of

ld

d

st

a.

as

if

ie

in

y 1,

to transport: themselves to America within their limits; but as to the liberty of conscience, though they could obtain no indulgence from the crown under hand and feal, yet it was declared, that "the King would connive at them, provided they behaved peaceably." As this was all the favour which the spirit of the times would allow, they determined to cast themselves on the care of Divine Providence and venture to America. After several disasters, they arrived at Cape Cod in the 42d degree of north latitude, a place remote from the object of their intention, which was Hudson's river. The Dutch had their eye on that place and bribed their pilot not to carry them thither. It was late in the feafon when they arrived; their permission from the Virginia company was of no use here; and having neither authority nor form of government, they were obliged for the fake of order, before they disembarked, to form themselves into a body politic, by a written instrument. This was the beginning of the colony of New-Plymouth; and this event happened (Nov. 11, 1620) a few days after King James had figned the patent for incorporating the council, These circumstances ferved

ferved the interest of both, though then wholly unknown to each other. The council, being informed of the establishment of a colony within their limits, were fond of taking them into their protection, and the colony were equally desirous of receiving that protection as far as to obtain a grant of territory. An agent being dispatched by the colony to England, Sir F. Gorges interested himself in the affair, and a grant was accordingly made (1623) to John Peirce, in trust for the colony. This was their first patent; they afterwards (1629) had another made to William Bradford and his affociates.

One end which the council had in view, was, to prevent the access of unauthorized adventurers to the coast of New-England. The crews of their ships, in their intercourse with the natives, being far from any established government, were guilty of great scentious-ness. Besides drunkenness, and debauchery, some slagrant enormities had been committed, which not only injured the reputation of Europeans, but encouraged the natives to acts of hostility. To remedy these evils, the council thought proper to appoint an officer to exercise government on the coast. The first person

ed m G lik ge ne pa fidmi inf $\mathbf{L}_{\mathbf{0}}$ a c Go for top mo Ply

and bro

Wa Ge Me

cle

person who was sent in this character, was Capt. Francis West; who finding the fishermen too licentious and robust to be controled by him, foon gave up this ineffectual command. They next appointed Capt. Robert Gorges, a fon of Sir Ferdinando. He was like his father, of an active and enterprizing genius, and had newly returned from the Venetian war. He obtained of the council a patent for a tract of land on the northeastern fide of Massachusetts Bay, containing thirty miles in length and ten in breadth, and by the influence of his father, and of his kiniman Lord Edward Gorges, he was dispatched with a commission to be "Lieutenant General and Governour of New England." They appointed for his council the aforesaid West, with Christopher Levet, and the Governour of New Plymouth for the time being. Gorges came to Plymouth in 1623, published his commission. and made fome efforts to execute it. He brought over with him as a Chaplain, William Morrell, an Episcopal clergyman. This was the first essay for the establishment of a General Government in New England, and Morrel was to have a superintendence in ecclesiastical, as Gorges had in civil affairs; but

0

n

le

7.

ls

ď

v,

e

h

d [-

of

he made no use of his commission at Plymouth; and only mentioned it in his conversation about the time of his departure. This general government was a darling object with the council of Plymouth, but was much dreaded by the planters of New England; however, all the attempts which were made to carry it into execution failed of success. Gorges, after about a year's residence in the country, and holding one court at Plymouth, upon a Mr. Weston, who had begun a plantation at Wessagusset, [Weymouth] where Gorges himself intended a settlement, was recalled to England, the supplies

iç

٠ ti

la

rç

ir

a

C

C

fe

Ċ

This Morrell appears to have been a dilivent inquirer into the state and circumstances of the country, its natural productions and advantages, the manners, customs, and government of the natives; the result of his observations he wrought into a poem which he printed both in Latin and English. The Latin is by no means, destitute of classical merit, of which the following lines may serve as an evidence.

"Est locus occiduo procul hine spatiosus in orbe
Plurima regna tenens, populisque incognitus ipsis :
Felix frugiseris sulcis, simul equore felix,
Prædis perdives variis, & slumine dives,
Axe satis calidus, rigidoque a frigore tutus."

The description itself is just and animated, and the English translation (confidering the date of it) is very tolerable. It is printed in the collections of the Historical Society, for 1792, page 125.

fupplies which he expected to have received having failed. This failure was owing to one of those cross accidents which continually be-fel the Council of Plymouth. Though the crection of this board was really beneficial to the nation, and gave a proper direction to the spirit of colonizing, yet they had to struggle with the opposing interests of various forts of persons—

is

h

h

to

1

16

-

1-

d

10

nto

the

em no

nes

ish

2,

The company of South Virginia, and indeed the mercantile interest in general, finding themselves excluded from the privilege of fishing and traffic, complained of this institution as a monopoly. The commons of England were growing jealous of the royal prerogative; and wishing to restrain it; the granting charters of incorporation with exclusive advantages of commerce was deemed a ulurpation on the rights of the people. plaints were first made to the King in council; but no disposition appeared there to countenance them. It happened however, that a parliament was called for some other purposes (February 1624) in which Sir Edward Cook was chosen speaker of the commons. He was well known as an advocate for the liberties of the people, and an enemy to proiectors.

jectors. The King was at first in a good humour with his parliament, and advantage was taken of a demand for subsidies to bring in a

bill against monopolies.

The house being resolved into a committee, Sir Ferdinando Gorges was called to the bar, where the speaker informed him, that the patent granted to the council of Plymouth was complained of as a grievance; that under colour of planting a colony, they were pursuing private gains: that though they respected him as a person of worth and honour, yet the public interest was to be regarded before all personal considerations; and therefore they required that the patent be delivered to the house. Gorges answered, that he was but one of the company, inferior in rank and abilities, to many others; that he had no power to deliver it, without their consent, neither in fact, Being asked where was it in his custody. it was, he faid, it was for aught he knew, still remaining in the crown-office, where it had been left for the amendment of some errors. As to the general charge he answered; he knew not how it could be a public grievance; fince it had been undertaken for the advancement of religion, the enlargement of

, b

ai

W

g

tł

ar

Va

re

al

the bounds of the nation, the increase of trade, and the employment of many thousands of people; that it could not be a monopoly; for though a few only were interested in the bufinels, it was because many could not be induced to adventure where their losses at first were fure, and their gains uncertain; and, indeed, so much loss had been sustained that most of the adventurers themselves were wary; that as to the profit arifing from the fishery it was never intended to be converted to private use, as might appear by the offers which they had made to all the maritime cities in the West of England; that the grant of exclusive privileges made by the crown, was intended to regulate and settle plantations, by the profits arising from the trade, and was in effect no more than many gentlemen and lords of manors in England enjoyed without offence. He added, that he was glad of an opportunity for such a parliamentary inquiry, and if they would take upon themselves the business of colonization, he and his affociates would be their humble fervants as far as lay in their power, without any retrospect to the vast expense which they had already incurred in discovering and taking pos-

Z 2

fession

their then present situation. He also desired, that if any thing further was to be inquired into, it might be given him in detail with liberty of answering by his council.

A committee was appointed to examine the patent and make objections; which were delivered to Gorges; accompanied with a declaration from the speaker that he ought to look upon this as a favour. Gorges having acknowledged the favour, employed council to draw up answers to the objections. His council were Mr. (afterwards Lord) Finch, and Mr. Caltrup; afterwards attorney general to the court of wards. Though in causes where the crown and parliament are concerned as parties. council are often afraid of wading deeper than they can safely return; yet Gorges was satisfied with the conduct of his council, who fully answered the objections, both in point of Liane and Justice; these answers being read, the house asked what further he had to say, upon which he added some observations in point of Policy, to the following effect:

That the adventurers had been at great cost and pains to enlarge the King's dominions; to employ many seamen, handicraftsmen, and

labourers;

lab and ma nat wh of ove not Fre plan mu wel that who into wit grea and had tion

forn the his o

his t

troy

labourers; to fettle a flourishing plantation, and advance religion in those savage countries: matters of the highest confequence to the nation, and far exceeding all the advantage which could be expected ma simple course of fishing, which must be been given over; for that fo valu. ountry, could not long remain unposse . either by the French, Spaniards, or Dutch; fo that if the plantations were to be given up, the fishery must inevitably be lost, and the honour, as well as interest of the nation, greatly suffer; that the mischief already done by the persons who were foremost in their complaints was intolerable; for, in their diforderly intercourse with the favages, they had been guilty of the greatest excesses of debauchery and knavery, and in addition to all these immoralities, they had furnished them with arms and ammunition; by which they were enabled to deftroy the peaceable fishermen, and had become formidable enemies to the planters.

He further added, that he had, in zeal for the interest of his country, deeply engaged his own estate, and sent one of his sons to the American coast, besides encouraging many of his friends to go thither; this he hoped would

 Z_3


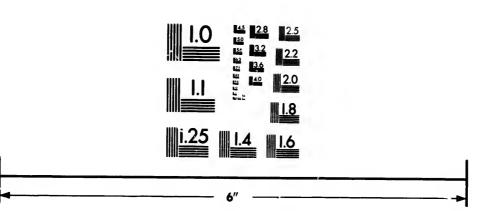


IMAGE EVALUATION TEST TARGET (MT-3)



Photographic Sciences Corporation

23 WEST MAIN STREET WEBSTER, N.Y. 14580 (716) 872-4503 STATE OF THE PROPERTY OF THE PARTY OF THE PA



be an apology for his earnestness in this plea, as if he had shewn less warmth it might have been construed into negligence and ingratitude.

These pleas however carnest and rational, were to no purpose. The parliament prefented to the King the grievances of the nation, and the patent for New-England was the first on the list. Gorges, however, had taken care that the King should be previously acquainted with the objections and answers : and James was so jealous of his prerogative, that though he gave his affent to a declaratory act against monopolies in general, yet he would not recal the patent. However, in deference to the voice of the nation, the council thought fit to suspend their operations. This proved for a while, discouraging to the spirit of adventure and occasioned the recalling Robert Gorges from his government. Post for merocontain of the mountained waits

But the parliament having proceeded with more freedom and boldness in their complaints, than suited the feelings of James, he dissolved them in haste, before they could proceed to measures for remedying the disorders in church and state, which had been the

fubject

subject of complaint; and some of the more liberal speakers were committed to prison. This ferved to damp the spirit of reformation, and prepared the way for another colony of emi-

grants to New-England.

About the same time, the French ambasfador put in a claim in behalf of his court to these territories, to which Gorges was furnmened to answer before the King and council, which he did in so ample and convincing a manner, that the claim was for that time filenced. Gorges then, in the name of the Council of Plymouth, complained of the Dutch, as intruders on the English possesfions in America, by making a fettlement on Hudson's river. To this, the States made anfwer, that if any fuch things had been done, it was without their order, as they had only erected a company for the West Indies. This answer, made the council resolve to prosecute their business and remove these intruders.

Hitherto Gorges appears in the light of a zealous, indefatigable and unfuccefaful adventurer; but neither his labours, expense, nor ill success were yet come to a conclusion. The Article of The Art of the Art

more Z. A made have dependent and

To entertain a just view of Sir Ferdinando Gorges, we must consider him both as a member of the Council of Plymouth, purliing the general interest of American plantations; and at the same time as an adventurer, undertaking a fettlement of his own, in a particular pare of the territory which was subject to the jurisdiction of the council. Having formed an intimacy with Capt. John Mason, Governour of Portsmouth, in the county of Hants, who was also a member of the council; and having (1622) jointly with him procured from the council, a grant of a large extent of country, which they called Laconia, extending from the river Merrimack to Sagadahock, and from the ocean to the lakes and river of Canada, they indulged fanguine expectation of fucce From the accounts given of the country by some romantic travellers, they had conceived an idea of it as a kind of terrestrial paradife, not metely capable of producing all the necessaries and conveniencies of life but as already richly furnished by the bountiful hand of nature. The air was faid to be pure and falubrious; the country pleasant and delightful, full of goodly forests, fair vallies, and fertile plains; abounding in vines, chefnuts, walnuts, and

many

ot

Sc

or N

be

th

of

many other forts of fruit; the rivers flored with fifth and environed with goodly mediows full of timber trees. In the great lake, it was faid, were four illands, full of pleafant woods and meadows, having great flore of ftags, fallow deer, elks, roebucks, beavers and other game; and thele illands were supposed to be commedioully lituate for habitation and traffic, in the midst of a fine lake, abounding with the most delicate fish. This lake was thought to be less than 100 miles distant from the lea coast; and there was some secret expectation that mines and precious stones, would be the reward of their patient and diligent attention to the buliness of discovery. Such were the charms of Laconia!

It has been before observed that Gorges had sent over Richard Vines, with some others, on a discovery, to prepare the way for a colony. The place which Vines pitched upon, was at the mouth of the river Saco. Some years after, another settlement was made on the river of Agamenticus, by Francis Norton, whom Gorges sent over with a number of other people, having procured for them a patent of 12,000 acres on the east side of the river, and 12,000 more on the west side;

fide; his son Ferdinando Gorges being named as one of the grantees; this was the beginning of the town of York. Norton was a Lieutenant Colonel, and had raised himself to that rank from a common soldier, by his own merit. In this company were several artissicers, who were employed in building saw mills, and they were supplied with cattle and other necessaries for the business of getting lumber.

About the same time (viz. 1623) a settlement was begun at the river Piscataqua, by Captain Mason, and several other merchants, among whom Gorges had a share. The principal design of these settlements was, to establish a permanent suffery, to make salt, to trade with the natives, and to prepare lumber for exportation. Agriculture was but a secondary object, though in itself the true source of all opulence and all subsistence.

These attempts proved very expensive and yielded no adequate returns. The affociates were discouraged, and dropped off one after another, till none but Gorges and Mason remained. Much patience was necessary, but in this case it could be grounded only on enthusiasin. It was not possible in the nature of things that their interest should be advance-

ed

ed the citl pre wa teri of 4 mac cou nor difc cam and pun reald fron poun othe

ing ing ing difad their income

then

* S

(3

5.4

271

Ö

833

53

is

5

1 19

11

8 ;

.

y .

1

700 \mathbf{d}_{λ}

S

t

e

ed by the manner in which they conducted their business. Their colonists came over either as tenants or as hired servants. The produce of the plantation could not pay, their wages, and they foon became their own mafters: The charge of making a fettlement in fuch a wilderness was more than the value of the lands when the improvements were made : overfeers were appointed, but they could not hold the tenants under command; nor prevent their changing places on every different: The proprietors themselves never came in person to superintend their interests, and no regular government was established to punish offenders or preserve order. For these reasons though Gorges and Mason expended from first to last more than twenty thousand pounds each, yet they only opened the way for others to follow, and the money was lost to them and their posterity.*

Whilst their private interest was thus sinking in America, the reputation of the council of which were members lay under fuch disadvantage in England as tended to endanger their political existence. As they had been incorporated for the purpole, not merely of

granting

^{*} See History of New-Hampshire, vol. i. Chap. i. ii.

granting lands, but of making actual plantations in America, they were fond of encouraging all attempts, from whatever quarter, which might realize their views and ex-

pectations.

The edclesiastical government at this time allowed no liberty to Crupulous consciences; for which reason many who had hitherto been peaceable members of the national church. and wiffied to continue fuch, finding ther no indulgence could be granted, iturned their thoughts toward America where forme of their brethfen had already made a fettlementa; They first purchased of the council of Plymouth a large territory, and afterward obtained of the crown a charter, by which they were constituted a body politic within the realm. In June 1630 they brought their charter to America, and began the colony of Massachusetts. This proved an effectual fettlement, and the reafone which rendered it forwere the the zeal and ardour which animated their exertions; the wealth which they possessed, and which they converted into materials for a new plantation; but principally the presence of the adventurers themselves, on the spot, where their fortunes were to be expended and their zeal exerted.

The

TI

by

me

of.

the

hac

Wij

in (

far

ny

necl

an

ed a

men

T

this

land

tent

it wa

and

Crow

royal

comi

oath

a lice

A DE

plant

The difference between a man's doing business by himself, and by his substitutes, was never more surely exemplified than in the conduct of the Massachusetts planters, compared with that of Sir Ferdinando Gorges: what the one had been labouring for above twenty years without any success, was realized by the others in two or three years; in five, they were so far advanced as to be able to send out a colony from themselves to begin another at Connecticut; and in less than ten, they sounded an University which has ever since produced an uninterrupted succession of serviceable men in church and state.

-

36

1

bn.

no

eir

eir

ey

HA

the Sti-

ine

ca,

his

ca-

and the

hey

n.

rers

nes

ted.

The great number of people who flocked to this new plantation, raised an alarm in England. As they had manifested their discontent with the ecclesissical government, it it was suspected that they aimed at independence, and would throw off their allegiance to the crown. This jealousy was so strong, that a royal order was made to restrain any from coming hither who should not first take the paths of allegiance and supremacy, and obtain a licence for their removal.

Porefute this jealous cavil against the planters of New-England, we need only to ob-

ferve,

ferve, that at the time when they began their lettlement, and for many years after, the lands which they occupied were objects of envy both to the Dutch and French. The Dutch claimed from Hudson, as far as Connecticut river, where they had erected a trading house. The French claimed all the lands of New England; and the Governour of Port Royal, when he wrote to Governour Winthrop, directed his letters to him as Governour of the English at Boston in Acadia. Had the New England planters thrown off their subjection to the crown of England they must have become a prey to one or the other of these rival powers. Of this they were well aware, and if they had entertained any idea of independency, which they certainly did not (nor did their fuccessors till driven to it by Britain herfelf) it would have been the most impolitic thing in the world to have avowed it, in the presence of neighbours with whom they did not wish to be connected to the street of the street of the state is

This jealousy, however groundless, had an influence on the public councils of the nation, as well as on the sentiments of individuals, and contributed to increase the prejudice which had been formed against all who were con-

cerned

re pa in of enc ed. the tans felf land noti upoi bein thou the the . Was.

bliged to Scotia, by ed as a co and he fo

after

vice o

Popul

cerned in the colonization of New England. The merchants still considered the Council of Plymouth, as monopolizing a lucrative branch of trade. The South Virginia company, difrelished their exclusive charter, and spared no pains to get it revoked. The popular party in the commons regarded them as supporters of the prerogative, and under the royal influence. The high church party were incenfed against them as enemies of prelacy, because they had favoured the fettlement of the Puritans within their territory: and the King himfelf suspected that the colonies in New England had too much liberty to confift with his notions of government. Gorges was looked upon as the author of all the mischief; and being publicly called upon, declared, "that though he had earnestly sought the interest of the plantations, yet he could not answer for the evils which had happened by them." It was extremely mortifying to him to find that after all his exertions and expenses in the fervice of the nation, he had become a very unpopular character, and had enemies on all sides. Charles the fire the supported with the sec To !

B

đ

10

S.

ad

chi

ors

ıld

he

of

to

an

n,

ls.

ch

n-

This manifelly appears from the grant which they were obliged to make to Sir. William Alexander, of the country of Nova Scotia, by virtue of a mellage from the King, which they confidered as a command. This grant was confirmed to him by the King. and he fold it to the French.

To remedy these difficulties, he projected the relignation of the charter to the crown and the division of the territory into twelve lordships to be united under one General Governour. As the charter of Massachusetts stood in the way of this project, he, in conjunction with Majon, petitioned the crown for a revocation of it. This brought on him the ill will of those colonists also, who from that time regarded him and Mason as their enemies. Before the council furrendered their charter. they made grants to fome of their own memberg, of twelve districts, from Maryland to St. Croix, among which the district from Pifcataqua to Sagadahoek extending one hundred and typenty miles northward into the country, was affigned to Gotges. In June 1635, the council refigned their charter, and petitioned the King and the lords of the privy council for a confirmation of the feveral proprietary grants, and the establishment of a general government. Sir Ferdinando Gorges, then three feart years. of age, was the perion nominated to be the General Governor: About this time. Mason. one of the principal actors in this affair, was removed by death: and a ship, which was intended for the fervice of the new government, was issued against the Massachusetts charter, but the proceedings upon it were delayed, and never completed. An order of the King in ecuncil, was also issued in 1637, for the establishment of the general government, and Gorges was therein appointed Governour; but the troubles in Scotland and England, at this time grew very serious and put a check to the business. Soon after, Archbishop Laud and some other lords of council, who were zealous in the assair, lost their authority, and the whole project came to nothing.

15

15

80

Fai

n-i

4~

nd vas

n-

the

ta

nt.

the

on,

was

in-

ent,

Gorges however, obtained of the crown in 1639, a confirmation of his own grant, which was ftyled the Province of Maine, and of which he was made Lord Palatine with the same powers and privileges as the bishop of Durham in the County Palatine of Durham. In virtue of these powers, he constituted a government within his said province, and incorporated the plantation at Agamenticus into a city, by the name of Gorgeana, of which his cousin, Thomas Gorges, was Mayor, who resided there about two years, and then returned to England. The council for the adminstration of government were Sir Thomas

Aa

Josselyn,

Josselyn, Knight, Richard Vines, (Steward) Francis Champernoon (a nephew to Gorges,) Henry Josselyn, Richard Boniton, William Hooke, and Edward Godfrey.

The plan which he formed for the government of his province was this: It was to be divided into eight counties, and these into fixteen hundreds, the hundreds were to be fubdivided into parishes and tythings, as the people should increase. In the absence of the proprietor a lieutenant was to preside. A chancellor was constituted for the decision of civil causes; a treasurer to receive the revenue. a marshal for managing the militia, and a marshal's court, for criminal matters; an admiral, and admiral's court, for maritime causes; a master of ordnance and a secretary. These officers were to be a standing council. deputies were to be elected, one from each county, by the inhabitants, to fit in the same council; and all matters of moment were to be determined by the lieutenant with advice of the majority. This council were to appoint justices, to give licences for the sale of lands subject to a rent of four pence or six pence per acre. When any law was to be enacted or repealed, or public money to be raised, thev

they were to call on the counties to elect each two deputies, "to join with the council in the performance of the service;" but nothing is faid of their voting as a separate house. One lieutenant and eight justices were allowed to each county; two head constables to every hundred; one constable and four tythingmen to every parish; and in conformity to the institutions of King Alfred, each tythingman was to give an account of the demeanor of the families within his tything, to the constable of the parish, who was to render the same to the head constables of the hundred, and they to the lieutenant and justices of the county; who were to take cognizance of all misdemeanors; and from them an appeal might be made to the proprietor's lieutenant and council.

Forms of government, and plans of settlement, are much more easily drawn on paper, than carried into execution. Few people could be induced to become tenants in the neighbourhood of such a colony as Massachusetts, where all were freeholders. No provision was made for public institutions; schools were unknown, and they had no ministers, till in pity to their deplorable state, two went thither from Boston on a voluntary mission,

A a 2

and

and were well received by them. The city of Gorgeana, though a lofty name, was in fact but an inconsiderable village; and there were only a few houses in some of the best places for navigation. The people were without order and morals, and it was faid of fome of them, that "they had as many shares in a woman, as they had in a fishing boat."* Gorges himself complained of the prodigality of his servants, and had very little confidence in his own fons, for whose aggrandizement he had been labouring to establish a foundation. He had indeed erected faw mills and corn mills. and had received fome acknowledgment in the way of rents, but lamented, that he had not reaped the "happy fuccess of those who are their own stewards, and the disposers of their own affairs."

How long Gorges continued in his office as Governour of Plymouth, does not appear from any materials within my reach. In 1625, he commanded a ship of war in a squadron under the Duke of Buckingham, which was sent to the assistance of France, under pretence of being employed against the Genoese. But a suspicion having arisen that they were destined

[#] Hutchinson's Collection of Papers, p. 424.

destined to assist Louis against his protestant subjects at Rochelle, as soon as they were arrived at Dieppe, and found that they had been deceived, Gorges was the first to break his orders and return with his ship to England. The others tollowed his example, and their zeal for the Protestant religion was much applauded.*

When the civil dissensions in England broke out into a war, Gorges took the royal side; and, though then far advanced in years, engaged personally in the service of the crown. He was in Prince Rupert's army at the siege of Bristol in 1643; and when that city was retaken in 1645 by the parliament's forces, he was plundered and imprisoned. His political principles rendered him obnoxious to the ruling powers, and when it was necessary for him to appear before the commissioners for foreign plantations, he was severely frowned upon, and consequently discouraged.

The time of his death is uncertain; he is spoken of in the records of the Province of Maine as dead in June 1647. Upon his decease, his estate fell to his eldest son, John Gorges,

^{*} Hume.

[†] Josselyn says that he was feveral times plundered and imprisoned. p. 197.

Gorges, who, whether discouraged by his father's ill success, or incapacitated by the feverity of the times, took no care of the proviince, nor do we find any thing memorable concerning him. Most of the commissioners who had been appointed to govern the province deferted it; and the remaining inhabitants in 1649, were obliged to combine for their own security. In 1651, they petitioned the Council of State that they might be confidered as part of the commonwealth of England. The next year, upon the request of a great part of the inhabitants, the colony of Massachusetts took them under their protect tion, being supposed to be within the limits of their charter; some opposition was made to this step; but the majority submitted or acquiesced; and considering the difficulties of the times, and the unfettled state of affairs in England, this was the best expedient for their security.

On the death of John Gorges, the propriety descended to his son Ferdinando Gorges, of Westminster, who seems to have been a man of information and activity. He printed a description of New England in 1658, to which he annexed a narrative written by his grand-

father;

to

e

father; from which this account is chiefly compiled; but another piece which in some editions is tacked to these, entitled "Wonder working Providences," was unfairly ascribed to Sir Ferdinando Gorges, though written by a Mr. Johnson of Woburn in New England.

On the restoration of King Charles II. Gorges petitioned the crown, complaining of the Massachusetts colony for usurping the government of Maine, and extending their boundary lines. In 1664, commissioners were fent to America, who finding the people in the Province of Maine divided in their opinions with respect to matters of government, appointed justices in the King's name to govern them; and about the same time the proprietor nominated thirteen commissioners and prepared a fet of instructions which were entered on the records of the province. But upon the departure of the royal commissioners the colony refumed its jurisdiction over them. These two sources of government kept alive two parties, each of whom were always ready to complain of the other and justify themselves.

An inquiry into the conduct of Massachufetts had been instituted in England, and the A a 4. colony

colony was ordered to fend over agents to anfwer the complaints of Gorges, and Mason, the proprietor of New Hampshire, who had jointly proposed to sell their property to the crown to make a government for the Duke of Monmouth. This proposal not being accepted. the colony themselves took the hint, and thought the most effectual way of silencing the complaint would be, to make a purchase. The circumstances of the Province of Maine were fuch as to favour their views. The Indians had invaded it, most of the settlements were destroyed or deserted, and the whole country was in trouble; the colony had afforded them all the affistance which was in their power, and they had no help from any other quarter. In the height of this calamity John Usher, Esq. was employed to negociate with Mr. Gorges for the purchase of the whole territory, which was effected in the year 1677. The fum of twelve hundred and fifty pounds sterling was paid for it, and it has ever fince been a part of Massachusetts. It is now formed into two counties, York and Cumberland; but the District of Maine, as established by the laws of the United States. comprehends

comprehends also the counties of Lincoln, Washington, and Hancock; extending from Piscataqua to St. Croix; a territory large enough, when fully peopled, to be formed into a distinct state.

XV. HENRY

XV. HENRY HUDSON.

The black to the first of the sty of the fight

2 3 0 ...

NOTWITHSTANDING the fruitless attempts, which had been made, to find a paffage to India, by the north, the idea was not given up; but it was supposed, that under the direction of some prudent, resolute and experienced commander, the object might yet be attained. A fociety of wealthy and fanguine adventurers, in England, believed the practicability of the passage; and with a resolution and liberality almost unexampled, raised the money to carry on this expensive undertaking. They gave the command of the expedition, to HENRY HUDSON, a seaman of enlarged views and long experience; in whose knowledge and intrepidity they could fafely confide; and whose enterprizing spirit was exceeded by none, and equalled by few of his contemporaries.*

When the ship, which they had destined for the voyage, was ready, Hudson with his crew, according to the custom of seamen in that day, went to church on April 19, 1607, and there partook of the Lord's Supper. + On

and lata wh

of ifla nor Bu he ice

wh

Green Spir pen to in t

ven and the pril he

ter

^{*} Forster's northern voyages p. 324.

⁺ Purchas iv. 567.

the first of May, he sailed from Gravesend; and on the 21st of June, discovered land, in lat. 73°, on the eastern coast of Greenland, which he called Hold with Hope.

His design was, to explore the whole coast of Greenland, which he supposed to be an island; and, if possible, to pass round it, to the northwest; or else directly under the pole. But having sailed as far as the latitude of 82°, he found the sea obstructed by impenetrable ice; and was obliged to return to England; where he arrived on the 15th of September.

By this voyage, more of the eastern coast of Greenland was explored, than had ever before been known; and the island, afterward called Spitzbergen, was first discovered. It also opened the way to the English, and after them to the Dutch, to prosecute the whale fishery in those northern seas.

The next year,* the same company of adventurers resolved to make another attempt, and sent Hudson again, to find a passage by the northeast. He sailed on the 22d of April 1608. The highest latitude, to which he advanced in this voyage, was 75° 30'. After having made several attempts, to pass be-

tween

^{*} Purchas iv, p. 574.

tween Spitzbergen and Nova Zembla, which he found impracticable; the season was so far spent, and the winds so contrary, that he had not time to try the strait of Waygars, nor Lumley's Inlet; and therefore thought it his "duty, to save victual, wages and tackle, by a speedy return." He arrived at Gravesend on the 20th of August.*

After his return from his second voyage, he went over to Holland and entered into the service of the Dutch. Their East India company fitted out a ship for discovery, and put him into the command. He sailed from Amsterdam on the 25th of March 1609.

The

VO

in

ed

im

cal

We

in

on he

do

bar

shi

Wi

of:

Ca

COL

on

to

he

tur

of A

call

In

† This is faid on the authority of Dr. Forster. The journal says nothing of it. It was written by Robert Juet, his mate.

ibid. 581.

^{*} In the journal of this voyage, written by Hudson himself, is the following remark. "June 15, lat. 75° 7/, this morning one of our company looking overboard saw a mermaid, and calling up some of the company to see her, one more came up, and by that time, she was come close to the ship's side, looking earnessly on the men. A little after, a sea came and overturned her. From the navel upward, her back and breasts were like a woman; (as they say that saw her) her body as big as one of us; her skin very white; and long hair hanging down behind, of colour black. In her going down, they saw her tail, which was like the tail of a porpoise, and speckled like a mackarel. Their names that saw her were Thomas Hilles and Robert Rayner." Purchas iv. 575.

[‡] Smith, in his history of New York, following Oldmixon and other fecond hand authorities, places this voyage in 1608. But as the journals of Hudson's four voyages are extant in Purchas, I take all dates from him.

ch

far

ad

101

bis

V a

on

hc

the

m-

out

om

f, is

one

that

n the

they

very

porwere

irns

and it as take The highest latitude which he made in this voyage was 71° 46'; where he found the sea in the neighbourhood of Nova Zembla so filled with ice, and covered with fogs, that it was impossible to pass the strait of Waygats to the eastward. He therefore tacked and steered westerly, toward Greenland; intending to fall in with Buss Island, which had been seen by one of Frobisher's ships in 1578; but when he came into the latitude where it was laid down, he could not find it.

He then steered southwesterly; passed the banks of Newsoundland among the French ships which were sishing, without speaking with any of them; and sailed along the coast of America. In this route he discovered Cape Cod and landed there; then pursued his course to the south and west; making remarks on the soundings and currents, till he came to the entrance of Chesapeak bay. Here he plied off and on for several days, and then turned again to the northward.

In his return along the coast, on the 28th of August he discovered the great bay, now called Delaware, in the latitude of 39° 5'. In this bay he examined the soundings and

currents,

currents, and the appearance of the land; but did not go on shore.

From this bay, passing along a low marshy coast skirted with broken islands, on the ad of September he saw high hills to the northward; which I suppose were the Neverfinks in New Jersey.

On the 4th of September, he came to anchor in "a very good harbour" in the latitude 40° 30', which is the bay within Sandy Hook. On the 6th, the boat was fent to survey what appeared to be the mouth of a river, distant four leagues. This was the strait called the Narrows, between Long Island and Staten Island; here was a good depth of water; and within was a large opening, and a narrow river, to the west; the channel between Bergen Neck and Staten Island. As the boat was returning, it was attacked by some of the natives, in two canoes. One man, John Colman, was killed; he was buried on a point of land, which, from that circumstance, was called Colman's point. It is probably Sandy Hook, within which the ship lay.

On the 11th, they failed through the Narrows, at 4 found a "good harbour fecure from all winds. The next day, they turned against

a N. W.

W

fa

fic

OL ch

W

pu

in fif

Wa

up the

th

t

y

C

10

1-

1-

de

k.

nat

int

he

ten

r:

wq

er-

bat

of

hn

int

Virs

al.

ar-

o**m** nst a N. W. wind, into the mouth of the river, which bears Hudson's name, and came to anchor two leagues within it. On these two days, they were visited by the natives, who brought corn, beans, oysters and tobacco. They had pipes of copper, in which they smoked; and earthen pots, in which they dressed their meat. Hudson would not suffer them to stay on board by night.

From the 12th to the 19th of September, he sailed up the river; which he sound about a mile wide and of a good depth, abounding with sish, among which were "great store of salmons." As he advanced, the land on both sides was high, till it became very mountainous. This "high land had many points, the channel was narrow, and there were many eddy winds."

puted distances, in each day's run, as set down in the journal, it appears that Hudson sailed fifty three leagues. To this distance, the river was navigable, for the ship; the boat went up eight or ten leagues farther; but sound the bottom irregular, and the depth not more than seven seet. It is evident therefore that

he

he penetrated this river, as far as where the city of Albany now stands.

The farther he went up the river, the more friendly and hospitable the natives appeared. They gave him skins in exchange for knives and other trifles. But as he came down, below the mountains, the savages were thievish and troublesome, which occasioned frequent quarrels, in which eight or nine of them were killed. The land on the eastern side of the river near its mouth, was called Manabata.

On the 4th of October he came out of the river; and without anchoring in the bay, stood out to sea; and steering directly for Europe, on the 7th of November arrived "in the range of Dartmouth in Devonshire." Here the journal ends.

The discoveries made by Hudson, in this remarkable voyage, were of great mercantile consequence to his employers. It has been said, that he "fold the country, or rather his right to it, to the Dutch."* This however is questionable. The sovereigns of England and France said equal claim to the country, and it is a matter which requires some discussion, whether the Hollanders were, at that time, so

^{*} Smith's history of New York, p. 14. Carey's edition.

far admitted, into the community of nations, as to derive rights which would be acknowledged by the other European powers.* However whilft they were struggling for existence among the nations, they were growing rich by their mercantile adventures; and this capital discovery, made at their expense, was a fource of no small advantage to them. They had, for some time before, cast an eye on the fur trade; and had even bribed some Frenchmen, to admit them into the traffic at Acadia and St. Lawrence. The discovery of Hudson's river, gave them at once, an entrance of above fifty leagues into the heart of the American continent; in a situation, where the best furs could be procured without any interruption from either the French or the English. The place indeed lay within the claim of both these nations z Acadia extended from the latitude of 40° to 48°; and Virginia from 34° to 45°; but the French had made several fruitless attempts to pass southward of Cape Cod; and had but just begun their plantations at Acadia and St. Lawrence. The English had made some efforts to establish colonies in Virginia, one of which

ť

0

10

bc

e,

ge

he

nis

ile

en

nis

is

nd

nd

on,

fo

Chalmers' Annals. 568.

which was struggling for existence, and others had failed, both in the fouthern and northern division. Besides, King James, by a stroke of policy peculiar to himfelf, in dividing Virginia, between the North and South Companies, had interlocked each patent with the other; and at the same time interdicted the patentees from planting within one hundred miles of each This uncertainty, concurring with other.* other causes, kept the adventurers at such a distance, that the intermediate country, by far the most valuable, lay exposed to the intrulions of foreigners; none of whom knew better than the Dutch, how to avail themfelves of the ignorance or inattention of their neighbours, in the pursuit of gain.

But whether it can, at this time, be determined or not, by what means the Hollanders acquired a title to the country; certain it is, that they understood and pursued the advantage which this discovery opened to them. Within four years, a fort and trading house were erected on the spot where Albany is now built; and another fort on the S. W. point of the island, where the city of New-York

now

^{*} See page 41, 42. See also Hazard's Collection, vol. 1, page 50.

now stands; by a company of Merchants; who had procured from the States General a patent for an exclusive trade to Hudson's

The transactions between Hudson and his Dutch employers are not stated in the accounts of his voyages. Dr. Forster says that he offered to undertake another voyage in their fervice, but that they declined it, upon which he returned to England; and again entered into the service of the Company, who had before employed him.

a

ý

W

ir

d-

it

1-

n.

fe

W

nt rk

1,

The former attempts for a northern passage having been made in very high latitudes, it was now determined, to feek for one, by paffing to the westward of Greenland, and examining the inlets of the American continent. For this purpose a ship was fitted out, and the command was given to Hudson; but, unhappily, the Company infifted that he should take with him as an affiftant, one Colburne, a very very able and experienced feaman. great confidence in Colburne's skill excited Hudson's envy; and after the ship had fallen down the river, he put him on board a pink, bound up to London, with a letter to the owners, containing the reasons of his con-

B b 2

duct:

duct; and then proceeded on his voyage. [April 22, 1610.] This rash step gave the crew an example of disobedience, which was so severely retaliated on himself, as to prove the cause of his ruin.

He went round the north of Scotland, through the Orkney and Faro islands, and on the 11th of May made the eastern part of Iceland. Sailing along its southern shore, in fight of the volcanic mountain Hecla, he put into a harbour in the western part of the island; where he met with a friendly reception from the inhabitants; but sound great dissensions among his crew, which he could not appease without much difficulty.

Having doubled the southern promontory of Greenland, he steered N. W. for the American continent. In this passage he was so entangled with floating ice, that he almost despaired of getting clear. But at length, with much labour and peril, he forced his way through the strait and into the bay which bear his name. The farther he advanced, the greater were the murmurings among his men. He removed his mate and boatswain and put others into their places. This discipline not only rendered him more unpopular; but inflamed the displaced efficers with bitter resentment against him.

The whole summer having been spent, in examining the eastern and southern extremities of the deep and extensive bay, which he had discovered; in October it was too late to return; the discovery was yet incomplete, and he was loth to leave it. He had taken but half a year's provision from England. It was therefore necessary to husband what was lest, and procure more by hunting; which was done in great plenty, by reason of the numerous slights of sowl, which succeeded each other through the winter.

In November the ship was frozen up. Soon after the gunner died, and a controversy took place about dividing his clothes. Hudson was partial to Henry Green, a young man of a debauched character, whom he had taken on board; and whose name was not on the ship's books. This young man ungenerously took part with the discontented, and lost Hudson's favour.

They had to struggle with a severe winter, and bad accommodations, which produced scorbutic and rheumatic complaints. These were relieved by a decoction of the buds of a tree filled with a balsamic juice; the liquor was drank, and the buds applied to the swelled joints. This is supposed to have been the Populus balsamifera.

B b 3

When

When the spring came on, the birds disappeared, and their provisions fell short. To still the clamour among the discontented, Hudson injudiciously divided the remaining stores, into equal shares, and gave each man his portion; which some devoured at once and others preserved.

The ship being affoat, he began to sail toward the N. W. to pursue the object of his voyage; when, (June 21, 1611) a conspiracy which had been sometime in fermentation, broke out into open mutiny. The displaced mate and boatswain, accompanied by the infamous Green and others, rose and took command of the ship. They put Hudson, his ion, the carpenter, the mathematician, and five others, most of whom were sick and lame, into the shallop; with a small quantity of meal, one gun and ammunition, two or three spears and an iron pot; and then with the most savage inhumanity turned them adrift. This is the last account of Hudson. Whether he, with his unhappy companions, perished by the sea, by famine, or by the savages, is unknown.

The conspirators put the ship about to the eastward and hasted to get out of the bay. Near Cape Digges, they met with seven canoes of the savages, by whom they were attacked,

The perfidious Green was killed, and three others wounded, of whom two died in a few days. The miserable remnant, pursued their course homeward, and suffered much by famine; but at length arrived in Ireland, and from thence got to England.

This account of the unfortunate end of Hudson and the return of the ship, is taken, from a narrative written by Abacuc Pricket,* whom the mutineers preserved, in hope that by his connexion with Sir Dudley Digges, one of the owners, they should obtain their pardon.

The most astonishing circumstance in this horrid act of cruelty, is the oath, by which the conspirators bound themselves to execute their plot; the form of it is preserved by

Pricket, and is in these words.

"You shall swear truth, to GOD, your Prince and Country; you shall do nothing but to the Glory of GOD, and the good of the action in hand, and harm to no man." It is to be hoped, that the absurdity, hypocrify, and blasphemy of this transaction will ever be unparalleled in the history of human depravity !

Purchas, iv, 507.

POSTSCRIPT.

THE author is so much indebted to HAKLUYT and PURCHAS, that he thinks it but just to give some account of them and their writings.

RICHARD HAKLUYT, Prebendary of Westminster, was born in Herefordshire, 1.553. He early turned his attention to geography, and read lectures in that science at Oxford, where he was educated, and where he introduced maps and globes, into the public schools. In 1582 he published a small collection of voyages and discoveries; and going two years after as chaplain to Sir Edward Stafford ambassador to France, he there met with and published a M. S. entitled, The Notable History of Florida, by Laudon-. nierre and other Adventurers. He returned to England in 1588, when he applied himself to collect, translate and digest all the voyages, journals and letters that he could procure, which he published first in one volume, 1589, to which he afterward added two others, and reprinted the first in 1599, and 1600. He man of indefatigable diligence and great integrity; much in favour with Queen Elizabeth's ministry, and largely conversant with

a

with seamen. He died in 1616, and his manuscripts fell into the hands of Mr. Purchas.
[Wood and Northouck.]

A complete set of Hakluyt's Voyages is in the library of the Massachusetts Historical Society.

SAMUEL PURCHAS was born at Thackstead in Essex, 1577, and educated at Cam-He was first vicar of Eastwood in Essex, then rector of St. Martin's London. He published a folio volume entitled, Purchas his Pilgrimage, or Relations of the World and the Religions observed, in all Ages and Places. The third edition of it, is dated 1617. When Mr. Hakluyt's papers fell into his hands he compiled four other volumes, which were printed 1625; they are entitled, Purchas bis Pilgrims. Part i, ii, iii, iv. The whole makes a fet of five volumes. They confist of journals, letters, narratives, translations and abridgements, comprehending all the travels and discoveries made in all parts of the world, and are, with Hakluyt's work, the largest and most authentic collection of the kind, extant for that time. By the publishing of this voluminous work, Purchas brought himself into debt:

debt; and it has been faid that he died in prison; but Northouck says he died in his own house in London, 1628.

A complete set of Purchas's Pilgrims is in the library of Harvard College.

ERRATA.

Page 7. note f read-failing westward faw the meridian sun on the right hand .- 38, dele the marginal note .- 186, line 4, from bottom, for heard read berd .- 190, line 6, for Mabille read Mobille .- 208, note, line 4, for about, read a boat .- 220, line 4, from bottom, dele the first of .- 222, line 6, after weed infert in .- 363, line 6, from bottom, read imitate.

The

w

A. D. 1483 1498

₹547 1559

\$560 1574

1589

1610 1643

\$715

The Succession of Sovereiens of the European Nations.

Henry VII. 1792 Republic. Republic.	A. D. ENGLAND,		Lewis XVJ.	
Henry VIII. Edward VI. J474 Ferdinand V. and Ifabella 1504 Phillip E. 1516 Phillip II. 1508 Phillip III. 1508 Phillip III. 1508 Phillip III. 1508 Phillip IV. 1665 Phillip IV. 1665 Phillip IV. 1665 Phillip IV. 1665 Phillip IV. 1746 Portugal. 1747 Portugal. 1748 Portugal. 1749 Portugal. 1749 Portugal. 1749 Phillip II. 1759 Phillip III. 1759 Phillip IV. 1750 Portugal. 1750 Portugal. 1750 Portugal. 1750 Poter. 1750 Pote		Y	1792	
Edward VI. 1553 Mary. 1504 Perdinand V. and Ifabella 1504 Phillip F. 1516 Charles I. 1516 Charles I. 1598 Phillip II. 1598 Phillip III. 1598 Phillip IV. 1665 Charles II. 1700 Phillip V. 1746 Phillip II. 1759 PORTUGAL. 1481 John III. 1495 Emanuel. 1521 John III. 1557 Sebaftian. 1557 Sebaftian. 1558 Phillip III. 1559 Phillip III. 1559 Phillip III. 1621 Phillip IV. 1621 Phillip IV. 1621 Phillip IV. 1624 Phillip IV. 1625 Phillip IV. 1626 Alphonfo VI. 1589 Henry II. 1640 Ifohn IV. 1750 Ifoh	Henry VIII.		Republic.	11
1553 Mary. 1504 Phillip I. 1505	1547. Edward VI.			
Phillip I.	1553		Ferdinand V. and If	abella
1603 James I. 1506 Charles Charles Charles I. 1508 Philip II. 1508 Philip II. 1600 Charles II. 1600 Charles II. 1700 Philip V. 1746 Ferdinand VI. 1759 Charles III. 1700 Philip V. 1746 Ferdinand VI. 1759 Charles III. 1750 Charles VIII. 1750 Charles VIII. 1750 Charles III. 1750 Charles IX. 1777 Maria Frances Ifabella, 1777 Maria Frances Ifabella, 1777 1750 Charles IX. 1777 Maria Frances Ifabella, 1777 1750 Charles IX. 1777 Charles III. 1778 Charles III. 1777 Charle	¥55 8	,	Phillip F.	11 A
1625 1648 Charles I. 1598 Philip III. 1598 Philip IV. 1658 Charles II. 1660 Charles II. 1700 Philip V. 1746 Ferdinand VI. 1789 Charles III. 1789 Charles IV. 1780 Charles IV. 1780 Charles IV. 1780 Charles III. 1780 Charles III. 1780 Charles III. 1780 Charles IV. 1780 Charles IV. 1880 Charles IV. 1890 Charles	1603		I I Ki	ng ,
Charles I. Commonwealth. Coharles II. Coharles II. Coharles II. Coharles II. Coharles III. Cof Spain Alphonfo VI. Coharles IX. Cof Spain Coharles IX. Cof Spain Coharles IX. Coharles IX. Coharles IX. Coharles IX. Coharles III. Coharles III. Coharles IV. Coharles III. Coharles IV. Coharles III. Coharles IV. Coharles II. Coharles IV. Coharles III. Coharles IV. Coharles IV. Coharles IV. Coharles IV. C	1625		,	np.
Commonwealth. 1653 O. Cromwell. 1621 Philip IV. 1665 Charles II. 1700 Philip V. 1746 Ferdinand VI. 1759 Charles III. 1789 Charles IV. 1880 Charles IV. 1890 Char				
O. Cromwell. 1658 R. Cromwell. 1660 Charles II. 1700 Philip V. 1746 Ferdinand VI. 1759 Charles III. 1759 Charles III. 1759 Charles IV. 1760 Charles VIII. 1757 George III. 1759 Charles IV. 1759 Charles IV. 1760 Charles VIII. 1757 Sebaftian. 1758 Charles VIII. 1758 Charles VIII. 1758 Philip III. 1759 Philip III. 1750 Philip III. 175	Commonwealth.		Philip III.	
R. Cromwell. 1660 Charles II. 1685 James II. 1700 William and Mary 1694 William III. 1701 Anne. 1714 George I. 1727 George III. 1760 George III. 1760 Charles VIII. 1557 Lewis XII. 1559 Francis I. 1550 Charles IX. 1650 Charles IX. 1650 Charles IX. 1650 Lewis XIII. 1589 Henry II. 1589 Henry II. 1589 Henry II. 1589 Henry IV. 1660 Lewis XIII. 1589 John IV. 1656 Alphonfo VI. 1657 Peter. 1704 John V. 1750 John V. 1775 Maria Frances Ifabelia.	O. Cromwell.		Philip IV.	
Charles II. 1746 Ferdinand VI. 1746 Ferdinand VI. 1759 Charles III. 1759 Charles III. 1789 Charles IV. 1781 John III. 1787 John III. 1788 Charles VIII. 1788 Charles VIII. 1789 Charles III. 1780 Charles III. 1780 Charles VIII. 1780 Charles VIII. 1780 Charles VIII. 1780 Charles VIII. 1780 Charles III. 1880 Charles III. 1890	R. Cromwell.		Charles II.	
James II. 1759 Charles III. 1759 Charles III. 1759 Charles III. 1759 Charles III. 1750 C	Charles II.		Philip V.	
William and Mary William III. 1789 Charles IV. PORTUGAL. 1714 George I. 1727 George III. 1760 George III. A. D. FRANCE, 1483 Charles VIII, 1498 Lewis XII. 1515 Francis I. 1547 Henry II. 1559 Francis II, 1560 Charles IX. 1574 Henry II. 1589 Henry IV, 1610 Lewis XIII, 1643 Lewis XIV. William and Mary Charles IV. PORTUGAL. 1481 John II. 1595 Emanuel. 1521 John III. 1557 Sebaftian. Philip II. 1598 Philip III. 1621 Philip IV. John IV. 1656 Alphonfo VI. 1657 Peter. 1704 John V. 1750 John V. 1750 John V. 1750 John V. 1750 John V. 1777 Maria Frances Ifabelia.	James II.			5
William III. Anne. Anne. 1714 George I. 1727 George III. A. D. FRANCE, 1483 Charles VIII, 1498 Lewis XII. 1515 Francis I. 1547 Henry II. 1559 Francis II, 1560 Charles IX. 1574 Henry II. 1589 Henry IV, 1610 Lewis XIII, 1643 Lewis XIV. 1715 Charles IV. PORTUGAL. 1481 John II. 1495 Emanuel. 1521 John III. 1557 Sebaftian. 1578 Philip II. 1598 Philip III. 1621 Philip IV. 1640 Alphonfo VI. 1656 Alphonfo VI. 1750 John V. 1750 Maria Frances Ifabelia.	William and Mar	·y	Charles III.	
Anne. 1714 George I. 1727 George II. 1760 George III. A. D. FRANCE, 1483 Charles VIII, 1498 Lewis XII. 1515 Francis I. 1547 Henry II. 1559 Francis II, 1560 Charles IX. 1574 Henry II. 1589 Henry IV, 1610 Lewis XIII, 1643 Lewis XIV. A. D. PORTUGAL. 1481 John II. 1495 Emanuel. 1521 John III. 1557 Sebaftian. Philip II. 1580 Philip III. 1621 Philip IV. 1640 John IV. 1656 Alphonfo VI. 1750 John V. 1750 John V. 1750 John V. 1750 John V. 1750 Maria Frances Ifabelia.	William III.			,
1714 George I. 1481 John II. 1495 Emanuel. 1521 John III. 1557 Sebaftian. 1580 Philip III. 1589 Francis II. 1580 Philip IV. 1640 Portugal. 1580 Philip IV. 1656 Charles IX. 1580 Henry II. 1580 Charles IX. 1650 Charles IX. 1650 Charles IX. 1650 Henry IV. 1650 Henry IV. 1650 Lewis XIII. 1643 Lewis XIV. 1750 John V. 1			A. D. PORTUGAL.	
1495 Emanuel. 1521 John III. 1557 Sebaftian. 1578 Henry. 1580 Phillip III. 1598 Phillip III. 1599 Phillip IV. 1610 Henry IV. 1610 Lewis XIII. 1621 Henry IV. 1643 Lewis XIV. 1750 Lewis XIV. 1757 Maria Frances Ifabelia. 1777 Maria Frances Ifabelia. 1621 Maria Frances Ifabelia. 1643 Maria Frances Ifabelia. 1645 Maria Frances Ifabelia. 1646 Maria Frances Ifabelia. 1647 Maria Frances Ifabelia. 1648 1648 1649 Maria Frances Ifabelia. 1649 Mari			1481	
1521 John III. 1557 Sebaftian. 1483 Henry. 1580 Philip III. 1598 Philip III. 1599 Philip IV. 1640 Philip IV. 1656 Charles IX. 1589 Henry II. 1589 Henry II. 1589 Henry II. 1656 Alphonfo VI. 1657 Henry II. 1589 Henry IV. 1667 Peter. 1704 John V. 1750 Lewis XIII. 1643 Lewis XIV. Maria Frances Ifabelia. 1777 Maria Frances Ifabelia.	1727	1	1495	
A. D. FRANCE, 1483 Charles VIII, 1578 Lewis XII. 1598 Philip II. 1598 Philip III. 1599 Francis II, 1621 Philip IV. 1640 Charles IX. 1666 Charles IX. 1667 Henry II. 1689 Henry IV, 1610 Lewis XIII, 1643 Lewis XIV. 1750 Maria Frances Ifabelia.	1760		1521	
1483 Charles VIII, 1580 Philip II. 1580 Philip III. 1598 Philip III. 1598 Philip III. 1621 Philip IV. Philip IV. Portugal, and			1557	
1498 Lewis XII. 1580 Philip II. 1598 Philip III. 1598 Philip III. 1621 Philip IV. Portugal. 1640 Portugal. 1640 Portugal. 1656 Alphonfo VI. 1656 Alphonfo VI. 1657 Peter. 1704 John V. 1750 John V. 1750 John V. 1750 Jofeph. 1777 Maria Frances Ifabelia. 1777 Maria Frances Ifabelia.	1483		1578	
1515 Francis I. 1598 Philip III. 1621 Philip IV. 1625 Philip IV. 1640 Philip IV. 1656 Philip IV. 165	1498		1580	. 49
Francis I. 1547 Henry II. 1559 Francis II, 1560 Charles IX. 1574 Henry II. 1589 Henry IV, 1610 Lewis XIII, 1643 Lewis XIV. Philip III. 1621 Philip IV. 1640 Alphonfo VI. 1656 Alphonfo VI. 1750 John V. 1750 John V. 1777 Maria Frances Ifabelia.		•		of Spain
Henry II. 1559 Francis II, 1560 Charles IX. 1574 Henry II. 1589 Henry IV, 1610 Lewis XIII, 1643 Lewis XIV. Philip IV. 1640 John IV. 1656 Alphonfo VI. 1657 Peter. 1704 John V. 1750 Jofeph. 1777 Maria Frances Ifabelia.	Francis I.		Philip III.	and
Francis II, 1560 Charles IX. 1574 Henry II. 1589 Henry IV, 1610 Lewis XIII, 1643 Lewis XIV. John IV. 1656 Alphonfo VI. 1667 Peter. 1704 John V. 1750 Jofeph. 1777 Maria Frances Ifabelia.	Henry II.		Philip IV.	
Charles IX. 1574 Henry II. 1589 Henry IV, 1610 Lewis XIII, 1643 Lewis XIV. Alphonfo VI. 1667 Peter. 1704 John V. 1750 Jofeph. 1777 Maria Frances Ifabelia.	Francis II,		John IV.	
Henry II. 1589 Henry IV, 1610 Lewis XIII. 1643 Lewis XIV. Peter. 1704 John V. 1750 Jofeph. 1777 Maria Frances Ifabelia.	Charles IX.		Alphonfo VI.	
Henry IV, 1610 Lewis XIII, 1643 Lewis XIV. John V. 1750 Jofeph. 1777 Maria Frances Ifabelia,	Henry II.		Peter.	
Lewis XIII, Joseph. 1643 Lewis XIV. Maria Frances Isabelia, 1715	Henry IV,		John V.	
Lewis XIV. Maria Frances Isabella.			1750 Joseph,	
¥715	1643		1777	
	¥715			

ight eard , ,for line

I N D E X.

A

66 | 6 | | 6 | 666 | 6 | 666

` A	~~
`	
ACADIA, its Limits,	323
Africa, Circumnavigated,	. V : 7
Aguado, sent to Hispaniola,	100
America, Peopled in Part from the East,	95
, Named from Amerigo,	115
Argal Samuel, his Voyages,	297, 312
Azores, Discovered,	131
В.	, -0-
Behaim Martin,	129
, Discovers Congo and Benin,	134
Biron,	47
Bligh Lieutenant, his Hazardous Voyage,	
Botello, his Daring Voyage from India to Lisbon,	. 14
Bovadilla, Supersedes Columbus,	- 5
Brazil, Discovered,	113
Breton Cone Named	
Breton Cape, Named, Bufs Island,	159
	. 77
Buzzard's Bay Discovered,	235
Cabot John and Schaftian,	149
Cabral, Discovers Brazil,	28
Canary Islands Discovered,	23
, Volcanos in,	. 24
Cape Cod Discovered by Gosnold,	232
, Visited by the French from Acadia,	328, 332
, by Hudfon,	397
Cartier James,	159
Chaleur Bay, Discovered,	162
Champlain Samuel,	320
, Sails up the St. Lawrence,	323
Builds a Fort at Quebeck,	341
Discovers the Lakes,	342
, Surrenders Quebeck to the English,	343
, his Death and Character,	344
Charaibes, Emigrants from the East,	29
Columbus Christopher,	86
, his Reasons for Seeking India in the Wes	
, his First Voyage,	99
-, his Second Voyage,	,104
, his Third Voyage,	110
his Fourth Voyage,	116
Wrecked on Jamaica,	
, his Death and Charafter,	119
	123, 124 Columbus
•	. Olumbus

109

115

312

131

129

134

47

14

45

113 28

159

77

235

149

28 23

24

232

397

159

162

320

323

341 342

343

344

29

86

90

99

104

110

116

119

124

3, 332

- 2	H		
Hanno, his Voyage,	*		19
Hispaniola, discovered,			104
Homony, described,		7	211
Hudson Henry,		* * **	
's River, discovered,			394
's Bay, discovered,			399
- his Misfortunes and	Death.	- 44	406
4 .5	I. J.		400
Jamaica, discovered,	, , ,	w	106
, Columbus Wrecker	d on.		119
James-town,	,		255
Jesuits Introduced to Port F	Royal.		
Independence of the Colonic	es Sufpetted.	4	340 381
	K.		304
Kirk David, takes Quebeck	•		949
(,()	' L.		343
Laconia, described,			ans
Lane Ralph, Governour of	Virginia.		376
Lawrence St. Bay and Rive	er discovered.		214
Line of Demarkation,	ci discovered,		163
Lisbon, Columbus puts in at			103
Limbon, Columbus pats in ac	' M.		139
Madoc, Prince of Wales,	414.		-0
Maine, Province of		١ .	58
	mant.		385
, its Plan of Government, protected by Massa	neirij neuropa	3	386
, protected by Mana	chuletts,		390
purchased by Massa	Chuletts,		392
Mason John, connected with	n Gorges,		376
, his Plantation at Pil	icataqua,		378
his great Expense as	nd Lois,		379
Mallachusetts Colony Establ	lifned,		380
Mermaid feen,			395
Monfoons, known to the Phe			11
Montreal, discovered and na	med,		172
Monts de,	••		320
, his Patent for Ac	adia,		323
, his Patent for Ac, his Fort at St. Co, quits Acadia,	rọix,		326
, quits Acadia,		41	339
Morell William, first Episco	pal Clergyman in N.	New England,	368
Necho, his Voyage round A	frica,		7
Newfoundland, discovered,			152
· its Productio	ons.		54
State of its I	Fishery.		197
, its Production, State of its I Polleffed by	the English.		200
Newport Christopher, his V	ovages.	273,	
T	-7 -31	Norombega.	

INDEX.	415
Norombega,	328
Normans, their Navigation,	47
O. Vinn of Domenthus	· C:
Opecankanow, King of Pamaunky, Ovando, Governour of Hifpaniola,	265 116
his Cruelty to Columbus,	
P.	119, 121
Paria, Gulf of, discovered,	110
Paul the Physician, his Letters to Columbus,	141, 147
Pestilence among the Indians,	356
Phenicians, the First Navigators,	5
, construction of their Ships,	13
their Mercantile Jealoufy,	
Plymouth, Council of, Established,	364
, embarraffed , diffolved,	383
Calam Fachia	384
Colony Effablished,	, . 365
i ocanomas, laves Captain Sintil,	270
, entertains him with a Dance,	284
, reveals her father's Treachery, , her Voyage to England, , her Death,	293
her Death.	307
Porland,	310 81
Port Royal, Plantation at,	325
Poutrincourt,	320
Powhatan,	256
, his Coronation,	287
Q.	-
Quebeck, named,	223
Fort built, taken by the English,	341
, taken by the English,	343
, reflored to the French,	344
N.	
Raleigh Walter,	206
Roanoke, discovered,	221
Roldan, his Mutiny,	208
S.	112
Sable, Island, stocked with Cattle,	202, 204
convicts landed at,	321
Sagadahock, Colony at,	350
Scurvy, Remedy for,	176
Skrælings,	51
Smith John,	240
, his Encounter with the Turks,	247
, fold as a Slave,	249
, his Escape,	Smith 250
	Siniti

Smith John, his Voyage to South Virginia,	253
taken by the Indians,	265
faved by Pocahontas,	270
, releafed,	271
his Difcoveries	277, 290
made President of Virginia,	281
, made President of Virginia, , his Fame among the Indians,	294
his Singular Discipline.	290, 296
his Return to England,	303
his Return to England, his Voyage to North Virginia,	305
his Writings.	316
his Death,	319
Soto Ferdinando de, his Adventures in Florida.	185
, his Death,	192
$\mathbf{T}_{\bullet}^{\text{min}}$	
Tobacco first known,	. 173
, carried to England,	222
Trinidad, Island discovered,	110
with the state of	ta .
Vineyard Martha's, discovered,	234
Virginia named.	212
, its Topography by Heriot,	215
its Topography by Heriot, first Child born in, Company, their Mistakes, fecond Patent,	218
Company, their Mistakes,	282, 289
fecond Patent,	300
divided into North and South,	348
W. X.	
White John, Governour of Virginia,	217
Winland, discovered,	50
X.	
Xerxes, his orders to fail round Africa,	. 8, 19
Z .	
Zeno,	67
Zones, Doctrine of,	17
(O):	

END OF VOL. 4.

222 110

