doc CA1 EA355 70441 ENG DOCS CA1 EA355 70A41 ENG Smith, Gordon W The Alaska boundary dispute 43209201 , 61644502(E)

REFERENCE

THE ALASKA BOUNDARY DISPUTE by Gordon W. Smith

 l_{ℓ}

EXTERNAL AFFAIRS AFFAIRES EXTERIEURES OTTAWA

JAN 17 1975

LIBRARY / BIBLIOTHÈQUE REFERENCE

Sec.

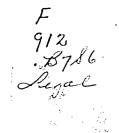
F 912 .B786 Legal

43. 20 9.201

Dept. of Externat Affairs Min. des Affaires extérieures

SEP 29 1988

RETURN TO DEPARTMENTAL LIBRARY RETOURNER A LA BIBLIOTHEQUE DU MINISTERE



5. IN

04 900165

200

50

nur



 \odot

M. R. Smith

EXTERNAL AFFAIRS AFFAIRES EXTERIEURES OTTAWA JAN 17 1975 LIBRARY / BIBLIOTHÈQUE REFERENCE

Gordon W. Smith

THE ALASKA BOUNDARY DISPUTE

November 1970

THE ALASKA DO THAIN DISPUT.

Like the Bering Sea fur sell dispute, the Alaska boundary controversy had its origins in complications associated with the period of Russian dominion in Alaska. Thile explorers from western Europe were moving across the vast expanses of Horth America and up its Pacific coast towards the northwestern extremity of the continent, Russian adventurers were approaching the same region from the opposite direction; and they got there well in advance of their rivals. In 1639, only about sixty years after the great march from Huscovy eastward across Siberia had been started by the Stroganovs and Yermak the Cossack, a small party under Andrei Kopilov is said to have reached the waters of the Pacific and found the post of Okhotsk. The Cossack Simeon Dezhnev in 1640 sailed a vessel around the northeastern extremity of Siberia from the Kolyma River to south of the Anadyr, according to records discovered nearly a hundred years after the event is supposed to have taken place, and he thus proved that Asia did not join North America in that region. There was desultory Russian activity around the Sea of Okhotsk and in Kamchatka Peninsula during the years following, but the next major advance came with the two great voyages of Vitus Bering. Acting on instructions given by Peter the Great just before his death in 1725, this Danish captain with his lieutenant Alexei Chirikov sailed from Kanchatka in 1728 and followed the Siberian coast through Bering Strait, reaching 67°18' N. lat. before turning back. In 1741, after years of delay, they set out from Kanchatka again, and although their two ships became separated they both succeeded in reaching and cruising along the southern coast of Alaska and the Aleutian Islands, thus accomplishing the modern discovery of North America from the Asiatic side.3

After Bering's second voyage Russian explorers and traders sailed from Okhotsk and Kamchatka to Alaskan waters in increasing numbers, and they gradually

138706

...2

· B786

extended their activities along the Meutian chain and to the Mainland. Among the key events were the establishment of the first permanent Russian post at Three Saints May on Modiak Island by Gregory Shelikhov in 1764, the discovery of the Prioilov Islands by Gerassin Pribilov in 1786, and the establishment of a new headquarters, Hikhailovsk (later Hovo Archangelsk), on the island of Sitka by Alexander Paranov in 1799 and afterwards. The Russians were primarily interested in furs, especially those of the sea otter; and in the pursuit of this trade they not only subdued the natives with much brutality but also fell into serious quarrels among themselves. They had also to withstand an increasing challenge from foreign rivals, notably British, Spanish, French, and American; and in the latter part of the eighteenth century Cook, Clarke, Portlock and Dixon, Meares, Vancouver, Perez, Meceta, Quadra, Martinez, Marc, Fidalgo, Malaspina, Caamano, La Pérouse, Marchand, and others were all active in Alaskan waters and demonstrated great interest in the region. 5 In order to eliminate internecine strife arong themselves, to combat the intrusions of foreign interlopers, and to maintain better control and management of the fur trade, several of the leading Russian companies took the initiative and in 1795 consolidated into a single organization. On July 3, 1799, an imperial utase issued by Emperor Paul I confirmed the consolidation and granted the new organization the title "The Russian American Company".

The ukase in effect bestowed upon the Russian American Company a monopoly charter for a period of twenty years over all interprises, including hunting, trading, settlement, and industry, on the coast of America north of 55° N. lat. and the chain of islands extending across the northern Pacific and southward to Japan. The company could make new discoveries not only north of 55° but south as well, and chain and occupy the large discovered as Russian processions if they were not already the property of some other nation. It was to have

judicial, wilktage, and addinistrative authority in the regions named. However, as the Critich pointed out in the Pur Scal Arbitration, and as had been recognized in the United States at an earlier time, the whase was intended primarily to regulate the activities of Russian subjects, rather than to interfere with the rights of Foreigners.⁷

The unase did eliminate must of the quarrelling among the Russian broders the colves, but it had little effect upon foreign traders, mainly British and American, who usua to Alaskan waters in increasing numbers. As a result officials of the Russian Averican Company complained to their government, which endeavoured, without success, to support their cause through the modium of diplomatic protests. In the meantime the Eussian company was trying to extend its our sphere of activity, and in 1312 established Fort Ross at Bodega Day on the California coast, this marking approximately the southern limit of Russian enterprise in the region. Primarily to check the "secret and illicit traffic" of for Lyners, the Experor Alexander I on September 4/16, 1021, issued a sweeping ukase which purported to grant Russian subjects the exclusive right to the "pursuits of commerce, whaling, and fishery, and of all other industry cu all islands, ports, and gulfs including the whole of the northwest coast of America, beginning from Behring's Straits to the 51° of northern latitude," and also the Aleutian Islands and the Kurile and other islands off the Siberian coast, from Bering Strait to Urup Island in the Kuriles at $h_5^{\circ}50^{\circ}$. The ukase also prohibited all foreign vessels not only from landing on all these coasts and islands, but also from approaching them within one hundred Italian miles, on pain of confiscation. Nine days afterwards, on September 19/25, 1921, the tsar issued a second charter

•••·l

to the Russian Averican Company, remaining the monopoly privileges it had been granted in 1799 for a further period of twenty years. However, the area subject to the nonopoly would be governed by the whate of 1/21 rather than by that of 1799, and thus it would extend down the Pacific coast of North America to 51° (i.e., the northern tip of Vancouver Island) rather than just to 55°. 10

Both Fritish and American governments protested strongly against these measures as quickly as possible after receiving official notification of them. Although efforts to coordinate their protests fell through because of the evident conflict between their own claims, neverthelcss the negotiations they carried on separately soon caused the Russian government to begin to moderate its stand. In a letter to Russian Ambassador Pierre de Poletica on February 25, 1822, American Secretary of State John Quincy Adams expressed the concern of the president over the terms of the ukase, and inquired whether he was "authorized to give explanations of the grounds of right, upon principles generally recognised by the laws and usages of nations, which can warrant the claims and regulations contained in it."¹¹ De Poletica's "explanations", given in a letter of February 20, ¹² were firmly rejected by Adams in a further letter of March 30, ¹³ and lengthy negotiations followed which involved mainly a Russian retreat from the position originally adopted. It was while this dispute was in progress, and partly although not wholly because of it, that President Honroe, in his message to Congress on December 2, 1323, proclaimed his famous "doctrine", to the effect that the American continents were "henceforth not to be considered as subjects for future colonization by any European powers!" When the two powers agreed upon a settlement, as embedded in the treaty of April 17, 182%, Russia abandoned her extreme claims, and it was specified that

•••5

the entire Pacific Grean should be open for navigation and fishing by the citizens or subjects of both nations. The treaty also established the parallel of 55° $h0^{\circ}$ 9. lat, as the dividing line between Russian and American settle ents on the northwestern coast of North America and adjacent islands.¹⁵

The Dritish government received official word of the ukase on November 12, 1821, in a letter from Russian Aubassador Baron de Nicolay to Foreign Secretary Lord Londonderry (Castlereagh). 16 Londonderry was advised by King's Advocate C. Robinson to declare Britain's intention of upholding ordinary principles of international law and protesting any infringement of British rights. 17 Ambassador Sir Charles Bagot in St. Petersburg informed him that the main purpose of the ukase was to prevent the "commerce interlope" of American adventurers and that the justification for the measure was supposed to be Article 12 of the Treaty of Utrecht. 18 He then wrote to the new Russian ambassador Count Lieven on January 13, 1822, "to make such provisional protest against the enactments of the said Ukase as may fully serve to save the rights of His Majesty's Crown." Specifically, he said, Great Britain reserved all her rights regarding Russian claims to exclusive sovereignty over the land and exclusive right of navigation in the water, as described in the ukase, and could not admit that non-Russian trade therein was illicit or that Russia could legally prevent foreign ships from approaching within one hundred Italian miles of the coast.

The claims of the Russians, and also those of the Americans in the same region, were of great concern to the Hudson's Eay Company, which had joined with the NorthNest Company in 1621 and in its new form held the former rights of the NorthNesters in the territories west of the Rocky hountains.²⁰ Later in 1821

the new coalition had been given Experial authorization to non-police trade in these same territories.²¹ Deputy Covernor J. H. Pelly wrote uncently to Londemberry on Earch 27, 1922, to put the Company's case before him, 22 and in this and later communiques ²³ be included such supporting evidence which, although not always strictly accurate, was relied upon extensively by the British government in developing its own case.

The Juke of Wellington, she had been appointed to represent Creat Britain in conferences at Vienna and Verona following the suicide of Londonderry in August, 1822, 2 was given verbal assurances by Count Lieven that the Russian emperor "did not propose to carry into execution the Mase in its extended sense", and that Russian ships ' had been directed to cruise at the shortest possible distance from the shore." The new foreign secretary George Canning derived similar impressions from a talk with Count Lieven, and was confident that, so far as their extreme claims at sea were concerned, the Russian government were "propared entirely to waive their pretensions." 26 Wellington was far from satisfied, however, with verbal assurances that left the ukase itself in being; and in a note to Russian foreign secretary Count Hesselro on October 17 he expressed strong objections to the claims of exclusive sovereignty, as set forth in the ukase, over both land and sea. 27 Men Hesselrode replied in rather conciliatory fashion offering to negotiate boundaries but in effect reasserting the terms of the ukase, 20 Wellington countered by restating his objections in a stiff note to Count Lieven: He also wrote, in blunt language more characteristic of the general than the diplomat:

> I must inform you that I cannot consent, on the part of my floverment, to found on that paper the negotiations for the settlement of the question which has arisen between the two floverments on this subject I think, therefore, that

- 6 -

the best node of proceeding would be that you should state your readiness to negotiate upon the whole subject, without restating the objectionable principle of the Wase, which we cannot admit.²⁷

Only one day later Wellington was able to send word to Canning that he had won his point, and that the Russian emperor now desired to no jotiate "upon the whole question of the Experor's claims in North America. $^{n^{30}}$ It soon became evident that Russia was willing to abandon completely her "entravagant assumption of maritime jurisdiction"; but Sir Charles Magot, the Dritish ambassador to Russia, who had been given the responsibility of conducting negotiations. 32 had much greater difficulty in arranging an agreeable disposition of the claims to land. He had been directed by Canning to suggest the parallel of 57° as the dividing line; 33 whereas the Russian officials had spoken among themselves of the 55th degree, or preferably "the southern point of the archipelago of the Prime of Wales and the Observatory Inlet," as the most northerly limit they could concede. ³⁴ In preliminary conversations with Nesselrode and Poletica Bagot indicated that although Britain had always claimed up to 59° N. lat. she would accept a line at 57° , or perhaps at Cross Sound, supposedly at 57^{10}_{2} , with a meridian line drawn north from Lynn Canal at about 135° M. Long.35 Poletica, who had been designated to carry on negotiations for Russia, replied with suggestions that his government would like to fir the line of latitude at 55° or 54°. 36 In the formal talks that followed Bagot modified the British proposals . on three occasions, but he found the Russians adapant, at least so far as the southern boundary was concerned. On the other hand they were less worried about the eastern boundary, and from the start were willing to accept a line that would leave the entire Mackenzie River in Dritish possession. 37 Baget's three modifications were (1) a line through Chatham Strait and Lynn Canal, northwest to the 140th meridian and along that meridian to the Arctic Ocean,

..0

(2) a line through Swener Strait north of Prince of Males Holand to the minland coast, then northwest following the sinuesities of this coast at a distance of ten marine leagues from shore as far as the 140th peridian, and then along this perilian to the Arctic Coean, and (3) a line south and east of Prince of Sales Island through Dixon Entrance and Clarence Strait to Summer Strait, and then as in (2) above. 20 The Russians proposed a line running from the southern extremity of Prince of Males Island to and up Portland Canal, along the mountains paralleling the coast to the 139th meridian, and thence along this meridian to the Arctic Geban.²⁹ Feeling that he had already conceded more than he was authorized to do. Bagot suspended negotiations for the tile being, and on March 29, 1324, wrote to Canning saying that he had "entirely failed" to get an acceptable agreement from the Russians. 40 After receiving advice from the Hudson's Ray Company, 41 Canning decided that it would be wise to bring matters to a conclusion largely on Russian terms, although with some "qualifications". These qualifications were mainly (1) a more definite description of the Russian strip of territory on the mainland, with its width to be limited to a maximum of ten leagues (2) a more westerly meridian of longitude for the boundary in the northwest (3) free use of all rivers flowing through the Russian strip, and of all Russian waters, and (4) trade privileges not inferior to those granted to any other nation.⁴² With new instructions along these lines to guide him Bagot tried once more; but negotiations broke down on his insistence that Britain should have a perpetual right of access to the port of Novo Archangelsk and to navigation and trade along the coast of the strip or lisitre, as well as a temporary right, which was to be reciprocal, to visit all other parts of the northwestern coast. Shortly afterwards Bagot was transferred to a different post, and Canning sent his cousin Stratford Canning to St. Petersburg as special emissary

to finalize an agreement.⁴⁴ With Bagot's last demands put aside, a treaty was framed without great difficulty and signed on February 20, 1025.

Apart from being obliged to how to Russian wishes regarding the southern boundary and the creation of the <u>lisière</u>, the British could point with satisfaction to the acceptance of much of what they wanted in the arrangement that was made. The treaty recentized their freedom to navigate, fish, and trade throughout the Pacific Geean, thus removing the most objectionable feature of the 1321 whose. It limited the breadth of the <u>lisière</u> to a maximum of ten marine longues; it conceded their right to navigate "forever" the rivers flowing through the <u>lisière</u>; and it moved the northwestern boundary westward to the l/lot meridian. It also omitted, at "British insistence, an article in a Russian "counterdraft" of August 21, 1324, which seemed to imply that freedom of navigation in Bering Strait was being conceded "as a boon from Russia". ⁴5

Article 1, regarding freedom of navigation, fishing, and trading throughout the Pacifike, and Article 2, regarding the requirement of permission to land at each other:s establishments, were almost identical with the same articles in the Russian-American treaty of the preceding year. The important provisions for the boundary line were in Articles 3 and 4.

III. The Bine of departmention between the pessessions of the High Contracting Parties, upon the coast of the continent, and the islands of 2010 J. America to the north-west; shall be drawn in the manner following:

> Commencing from the southerresolution of the island called Prince of Males Island, which point files in the parallel of 5% degrees 40 minutes, north latitude, and between the 191st and 133rd degree of west longitude (meridian of Greenwich), the said line shall ascend to the north along the channel called Portland Channel, as far as the point of the continent where it strikes the 56th degree of north latitude; from this last-contioned point the line of demarcation shall follow the summit of the mountains situated parallel to the coast as far as the point of intersection

of the Milot degree of test longitude (of the same soridian); on , Timpling from the sail point of intersection, the said reaction line of the Milot degree, in its prolongation as far as the Presen Ocean, shall form the limit between the Russian and British possessions on the continent of America to the north-west.

IV. Mith reference to the line of demarcation laid down in the proceeding Article it is understood:

lst. That the island called Prince of Vales Island shall belong wholly to Russia.

2nd. That whenever the summit of the countains which extend in a direction parallel to the coast, from the 56th degree of north latitude to the point of intersection of the 1/1st degree of west longitude, shall prove to be at the distance of more than 10 marine leagues from the Ocean, the limit between the British possessions and the line of coast which is to belong to Russia, as above sentioned, shall be formal by a line parallel to the windings of the coast, and which shall never enceed the distance of 10 marine leagues therefrom.⁴⁶

What the treaties of 1824 and 1825 meant to Great Britain, so far as boundary problems were concerned, was that henceforth any such problems north of 54° /0° would be with Russia, and any south of 54° 40° would be with the United States. In this connection it is necessary to recall that in earlier times two other nations, France and Spain, had shown developing interest in this region, but by now their protensions had been eliminated. During the eighteenth century French employers and fur traders led by the Vérendryes had moved westward across the continent and had almost reached the Rocky Mountains; but any further action France might have taken on the other side of the Rockies became an impossibility after the Seven Years War and the Peace of Paris in 1763. Henceforth the possibility of French involvement was limited to whatever fishing and trading interests might develop as a result of pee voyages such as those of In Pérouse and

Marchand. Spain had been the first enopean state to sail in the waters west of North America, and she had gradually entended her activities and aspirations northward by both land and sea; but the treaty of February 22, 1919 with the United States placed the northern boundary of her Facific coast territories along the parallel of h^{∞} . h^7 Her position respecting more northerly regions thus because comparable to that of France.

For Great Britain and the United States the question of boundaries west of the Rocky Hountains involved the whole of the so-called "Oregon country", from the northern limit of Spanish territory to the southern limit of Russian, i.e., as these limits came to be determined, from $h2^{\circ}$ to approximately $54^{\circ}40^{\circ}$. By convention on October 20, 1218, the 49th parallel was established as the dividing line between british and American territories from the Lake of the Jools to the Rocky Mountains, and, since Agreement could not be reached on the territories west of the bountains, it was stipulated that these territories should be open for joint occupation for a period of ten years:

> It is agreed, that any country that may be claimed by either party on the northwest coast of America, westward of the Stony Mountains, shall, together with its harbours, bays, and creeks, and the navigation of all rivers within the same, be free and open, for the term of ten years from the date of the signature of the present convention, to the vessels, citizens, and subjects of the two Powers ...

When it became apparent that no definitive settlement could be made before the ten years had expired, another convention was signed on August 6, 1827, extending the provisions of the above-quoted third article indefinitely, but with the proviso that either party could terminate the arrangement after one year's notice.⁴⁹ The Gregon Treaty of June 15, 1846 fixed the remainder of the boundary by extending it along the 49th parallel from the Rocky Mountains to the middle of the channel separating the continent from Vancouver Island, and thence through the middle of this channel to the Facific Ocean, so as to leave

all of the ishard as dritish territor. ⁵⁰ Apart from the dispute over Sam Juan Ishar, which was settled by arbitration in 1 72, Unitish - and Canadian boundary disputes in this part of the continent ware henceforth to be over the Alaskan Panhandle, first with Russia, and then, after 1 97, with the United States.

Disagreement with Russia was not long in secting after the treaty of 1325 had been signed, not so such over the boundary, how ver, as over the interpretation of the treaty and that it implied for navigation and trade. The Hudson's Bay Company began to construct a chain of pests along the coast north of the Columbia River, and in 1034 sent Chief Freder Fotor Skone Ogden in the brig Dryad to build a fort on the Stilline Diver. Although the forthus to be constructed on British territory, up the river and beyond the point where it flowed into the Russian lisière, Lt. Garombo of the armed ship Chichagov refused, with threat of force, to let Orden proceed. Orden was obliged to retreat without carrying out his assignment, and the Hudson's Day Company appealed to the British government for help, claiming damages of more than £22,000. The Company charged specifically that the Russians had violated three provisions of the 1325 treaty, Article 6 guaranteeing British subjects freedom of navigation for ever in the rivers crossing the lisière, Article 7 guaranteeing for ten years freedon to fish and trade in the coastal waters of the same, and Article 11 renouncing use of force.⁵¹ The British government pressed these charges upon the Russian government, which initially admitted their validity but then tried ingeniously, although with lessening confidence, to avoid admitting the claim for Camages.⁵² Finally, through direct negotiations between the Hudson's Day Company and the Russian American Company in St. Poters' and Manburg, and doubtloss to the great relief of the

...13

- 1 · -



Ressian government, the two companies theoselves were able to take a solutioner. By an accomputed in the Waldourg on Pobruary 6, 1039, the Russian Averian Company leased to the Waldourg on Pobruary 6, 1039, the Russian Averian Company leased to the Waldourg on Pobruary 6, 1039, the Russian Averian Company leased to the Waldourg on Pobruary 6, 1039, the Russian Averian Company leased to the Waldourg on Pobruary 6, 1039, the Russian Averian Company leased to the Waldourg of Spencer, in return for an annual read of 2,000 otter skins plus the quaranteed sale of a variety of consolities including food and more otter skins. The Russen's Day Company also relianguished its claim to damages for the <u>Drand</u> affair.⁵³ The lease was renewed or extended on several occasions for varying lengths of time, in 1369, 1050, 1052, 1055, and 1866, the last to terminate on May 31, 1867.⁵⁴ It was thus still in existence when the sale of Alaska was made. One of the interesting sidelights of the <u>Drawk</u> episode, of considerable consequence for lather events, was that both British and Russian officials in their negotiations not only accepted the existence of the <u>lisière</u>, but seemed to agree that its breadth along the Stilting should be ten marine leagues.⁵⁵

During the Grimean War of the 1850's, through arrangements initiated before hostilities broke out, the two companies maintained an agreement that their possessions on the northwest coast of America should be neutralized. This agreement, satisfactory to both, was approved by both the British and Russian governments, although the British refused to extend it to the adjacent high seas and joined their French allies in attacks upon Russian establishments on the Kuriles and the Siberian coast.⁵⁶

The sale of Alaska to the United States in 1867 brought to an end the provintity of British and Russian territory in North America, and meant that henceforth British and Canadian dealings in this part of the continent would be with the United States. In 1462 the Budson's Bay Company had informed the Russian American Company that it did not plan to renew the lease arrangement;⁵⁷ and though the lease was in fact renewed, it was for a period of only two years,

· · · 14

with every indication that further renewals were coustful.⁵⁰ For this reason and others, including a variety of economic, political, and strategic considerations, the Russian government began to give increasing thought to disposinof its distant colony. It seems evident that the idea of selling it to the United States, far from being new, had been under contemplation for at least several years; nevertheless the actual negotiations for the sale took place rather auickly early in 1.67. At four o'clock in the morning on March 30, 1067, at Mashington, D.C., Secretary of State Seward and Russian Anbassador Earon de Stoeckl signed the document providing for the cession of Alaska to the United States in return for the payment of \$7,200,000 in gold. 60 Ratifications were exchanged on June 20 following, and the formal coremony of the transfer took place at Sitka (Novo Archancelsk) four months afterwards on October 13.61 Article 1 of the treaty specified that the land being transferred comprised "all the territory and dominion now possessed by his said (Russian) Hajesty on the continent of America and in the adjacent islands," and that its eastern limit should be "the line of demarcation between the Russian and the British possessions in North America, as established by the convention between Russia and Great Britain, of February 28-16, 1825, and described in Articles III and IV of said convention." However, the treaty did not specifically retain any other existing arrangements between Great Britain and Russia, and, in fact, Article 6 stated that the cossion was to be "free and mincumbered by any reservations, privileges, franchises, grants, or possessions, by any associated companies, whether corporate or incorporate, Russian or any other ...". After the expiration of its third charter on January 1, 1862, the Russian American Company had existed only "on sufferance", 52 and although steps wore taken to renew the charter in 1866 these were nullified by the cession. 63 Also nullified was

...15

 $-\mathcal{U}_{1}$ -

the still-existing lease of the <u>lisibre</u> by the Hudson's Bay Company, along with new plans by the British company for yet another extension of the lease. Hevertheless Hudson's Bay Company officials apparently assured that the United States would be bound by the Anglo-Russian treaty of 1925 as Russia's successor, and when their steamship <u>Otter</u> was deterred by American regulations and dues from according the Stikine River in 1367, they protested to the British government that the Americans were violating the treaty. They were informed that by the terms of the cession the United States was bound only by the boundary provisions of the 1825 treaty, and that Russian concessions including the right of navigation were no longer in effect.⁶⁵

Apart from the <u>Otter</u> affair, and a few other events such as the expedition of Captain Raymond in 1869 to remove the Hudson's Bay Company from their post at Fort Yukon, the change of ownership in Alaska caused little difficulty over the boundary for a number of years. The transfer of Rupert's Land and the Northwestern Territory to Camada, along with the extension of Eritish Columbia's northern boundary to the 50th parallel, eliminated the Hudson's Bay Company as a political factor in the area almost as thoroughly as the sale of Alaska had eliminated the Russian American Company. There was little American interest in the newly acquired territory, and less American interigration into it, while the majority of Russians of unnixed blood departed. However, as time went on a succession of events focussed attention upon boundary problems once more.

On July 11, 1872, Lieutenant Governor Joseph M. Trutch of British Columbia forwarded to the Dominion government in Ottawa a copy of an address from his legislature, asking that in view of the recent mineral discoveries in the northern part of the province and the undefined state of the boundary with Alaska, steps should be taken to have this boundary properly marked out.

138706

...16

- 15 -

Under instructions from the British government Ambassador Sir Edward Thornton broached the idea of a joint commission in Washington, where it was favourably received; but the proposal fell through because of the unwillingness of Congress to grant the necessary funds for the survey. American officials had suggested that it might be sufficient to locate only a number of particular points, such as those where the boundary line crossed some of the important rivers including the Stikine; but Secretary of State Hamilton Fish feared. rightly, that even this would be considered too expensive by Congress.⁶⁷ In January 1874 the British Columbia legislature presented another address to the lieutenant governor requesting a delimitation of the boundary, and again 68 Trutch sent it to Ottawa, with no more significant result than the first time. However, acting on its own, the Canadian government in November 1873 appointed Captain D.R. Cameron, who was not only Her Majesty's North American Boundary Commissioner but also the son-in-law of Charles Tupper, to report on the cost and time that a joint commission would require to fix the boundary line.⁶⁹ Cameron's report was not submitted until February 1375, and since his estimate of cost ranged from \$425,000 to \$2,230,000, and of time from two to seven years, it was too vague to be of much help. J.S. Dennis, the Surveyor General of Canada, also submitted a report, in February 1874, which accepted the American suggestion that only particular points along the boundary need be fixed, and advised that it was unnecessary then "and it may be for all time" to do more.71

However, this point of view was not to prevail. In a conversation with Ambassador Thornton on September 23, 1375, Secretary Fish informed him of reports from Sitka to the effect that a party of British subjects had settled on the Stikine below the Canadian custom house, and that both

...17

- 16 -

settlement and custom house were on American territory, i.e. within ten marine leagues of the coast. Thornton replied that the occurrence showed the wisdom of the British recommendation that the boundary should be determined without delay, and suggested that both countries send officers to settle the problem.⁷² Trouble arose also over the trading post of a Canadian named Buck Choquette, which was located on the Stikine about two miles above the custom house, and which was left isolated in 1876 when the Canadian authorities for some reason moved the custom house approximately ninety miles upstream. Claiming that his post was clearly within Alaska American officials ordered Choquette to pay duty on his goods or remove them by spring 1877; Choquette refused on grounds that his post was in British Columbia, and held his position for the time being when the American customs official at Sitka, hearing that the Canadian government had ordered a survey of the Stikine, temporarily suspended any attempt at enforcement of his decree. 73 More serious was the case of Peter "Bricktop" Martin, who in 1876 was sentenced to a total of fifteen months imprisonment on two convictions at Laketon in the Cassiar mining district of British Columbia, and then, after momentarily escaping from and wounding his escort while being taken out via the Stikine River to the Victoria jail, was convicted of these new offenses at Victoria and sentenced to an additional twenty one months. Secretary of State Fish demanded the release of Martin on grounds that his escape and recapture had taken place on American territory within the Alaskan Panhandle, a point British and Canadian authorities were not willing to concede. Λ considerable correspondence ensued, with Ambassador Thornton renowing British suggestions for an accurate delimitation of the boundary line. 74 On March 3,

...18

- 17 -

1877, in an attempt to locate the boundary at least at the point in ducation, the Canadian poverment appointed a cavil engineer named Joseph Hunter to make a survey of the lower Stikine;⁷⁵ and his report, composed after a very replic and efficient survey, was handed in the following Jone.⁷⁵ In a separate note be advised that the escape and recapture of Martin had almost certainly taken place on Alaskan coil,⁷⁷ and shortly afterwards, influenced also by a dispatch from Colonial Secretary Lord Carnaryon recommuning Martin's release,⁷³ the Canadian government agreed to set him free.⁷⁹ In February 1976 the American government, that Hunter's demarcation of the boundary at the Stikine should be accepted as a provisional line for that area.⁸⁰

There was confusion and uncortainty not only over the boundary at the Stikine, but also over navigation rights upon it. Then American customs officials in the Panhandle asserted their intention in 1973 of preventing foreign ships from carrying freight through the American part of this river, Thornton protested on grounds that Article 26 of the Uashington Freaty (May 3, 1871) guaranteed free navigation of the Stikine, and also the Yukon and Porcupine, to subjects and citizens of both Great Britain and the United States. In January 1874 Thornton was informed by Fish that the customs officials had been instructed "to act in accordance with the provisions of the Treaty of Mashington". As already noted, "Hudson's Bay Company officials had assumed at the time of the cession of Alaska that their rights under the Anglo-Russian treaty of 1825 would be retained, but were informed by the British government in 1868 that although the United States was bound by the boundary provisions of this treaty, since they were reproduced in the treaty of 1667, other Russian obligations including those connected with navigation had not

...19

-1 -

been passed on. Nevertheless the British government later took the view that although by Article 6 of the 1957 treaty Russia ostensibly revoked the navigation rights granted Britain in 1825, she could not do this legally without British consent: and what had really happened was that Britain herself had admitted the abrogation of these rights by the negotiation of the Treaty of Mashington in 1871 and by the terms of the treaty itself. Therefore whatever British rights of this kind presently existed were derived only from the Treaty of Washington, specifically Article 26.84 British thought and action on this subject were highly unsatisfactory to some Canadian officials, notably Minister of Justice Edward Blake, who maintained that British rights had continued unimpaired and unrestricted after 1667, but had been given away in return for very little in 1871.³⁵ The differences between the relevant sections of the treaties of 1825 and 1871 were in fact of considerable significance, since the carlier treaty gave British subjects unrestricted rights of navigation upon all rivers flowing through the lisière, whereas the later treaty gave them rights of navigation for commercial purposes only, upon only three specified rivers, and also conceded reciprocal rights to American citizens in the Canadian parts of these rivers.³⁰ The British government cited the restriction of navigation in the Mashington Treaty to commercial navigation only as an additional reason for setting Martin free,³⁷ but it does not appear that the broader question of American inheritance of Russian responsibility was ever conclusively settled.

Little of note respecting the boundary occurred for several years, although there were some interested individuals who realized the danger of leaving it unfined. Among these was William H. Dall, then a member of the U.S. Coast and Geodetic Survey, who in April 1884 wrote to Canada's Dr. G.H.

...20

- 19 -

Dawson suggesting, "The matter of the boundary should be stirred up. The language of the Treaty of 1825 is so indefinite that were the region included for any cause to become suddenly of evident value, or if any serious international question were to arise regarding jurisdiction, there would be no means of settling it by the Treaty." He remarked that since there was no natural boundary and since the "long caterpillar" of mountains on Vancouver's charts had no existence as such, the United States would undoubtedly wish to fall back on the wording of the 1025 treaty, i.e., "line parallel to the windings of the coast and which shall never exceed the distance of ten marine leagues therefrom." Even this would be impracticable to trace, therefore determinable boundaries should be agreed upon, and perhaps Dawson would "be able to set the ball in notion on your side". It does not appear that the suggestion as made had any immediate consequences in Canada; but the importance of a settlement was apparent to Hr. Bayard, the new American secretary of state, who after consulting with Dall wrote a letter to Ambassador Phelps in London asking him to suggest to the British government appointment of an international commission to fix the boundary line. ³⁹ President Cleveland also referred to the matter with some urgency in his first annual message to Congress on December 5, 1985. ⁹⁰ Impressed by the new American attitude Lord Salisbury readily agreed to consider Bayard's suggestion;⁹¹ but later, after consultations between British and Canadian officials, word was sent to Washington that the Canadian government would prefer a preliminary survey that could lead to more definitive action afterwards.⁹² In the course of the correspondence which followed Lord Salisbury drew attention to certain remarks made by Lt. Schwatka in his report of his journey through the Yukon and Alaska in 183, which located Fort Selkirk in Alaska, and fixed Perrier's Pass (on the Chilkoot Trail) and ${{1}_{40}}^{\circ}$ west longitude as part of the international boundary. ...21

- 20 -

Ó

Salisbury noted that Fort Solkirk was actually well within British territory and that Great Britain was not prepared to accept Solwatka's two points as fixing the boundary. We also observed, carefully denying that any importance was attached to the orission, that Schwatka had failed to inform British authorities of his desire to traverse British territory.⁹³ Much more significant than the Schwatka affair, however, was the conference held in Jashington in late 1987 and early 1933, to settle North American fisheries rights and other outstanding questions between Great Britain and the United States. It was arranged that Dr. Davison and Mr. Dell should be brought together in Mashington as experts to discuss the Aleska boundary, and it was here, through their discussions, that irreconcilable differences of opinion respecting the boundary were brought into the open. In this development the so-called "Coast Dectrine"⁹⁴ of Donald Cameron, formerly boundary commissioner and now a general, looms very large.

Cameron, who had been appointed an adviser to the Canadian government on the Alaskan boundary and had given the matter such thought, explained his rather facile solution to the Panhandle problem in a lengthy report written in 1805.⁹⁵ The main question involved the interpretation to be given the expression "la côte" ("the coast") as used in the Russo-British convention of 1925. Cameron disposed of the question neatly and in a fashion decidedly favourable to Canada by concluding that "the coast", meant the general coast line of the continent, cutting across both promontories and inlets but going around neither. He put forward his argument plausibly and forcefully:

.... it can easily be shown that the general coast line of the continent, exclusive of inlets, creeks, and similar narrow waterways, is the sense in which the words are used

.... the line, whether warked by mountains or only by a survey line, has to be drawn without reference to inlets

Hone of the inlets between Portland Channel and the

...22

- 31 -

Heridian of $1/10^{\circ}$ M. long. are six riles in width, encepting, perhaps, a short part of Lynn Canal. Consequently, with that possible enception, the width of territory - on the coast assigned under the Convention to Eussia, - may not be measured from any point within the mouths of the inlets. All the waters within the mouths of the inlets are as much territorial waters, according to an universally admitted international law, as those of fresh - water lake or stream would be under analagous circumstances.⁹⁶

Thus, according to Cameron's interpretation of the convention. inlets less than sim miles in width were to be British territorial waters. and accordingly Canada would have access to salt water at a number of places along a relatively narrow Panhandle. This was the Coast Doctrine, "in all its mad beauty," as one commentator has remarked, 97 and it was this solution to the boundary problem which Dawson adopted in seemingly uncritical fashion from his former chief and attempted to sell to Dall in their Mashington discussions in February 1888. It was not difficult for Dall to point out in reply that the history of British-Russian negotiations leading up to the convention showed that "Russia needed, asked, and obtained the possession of the entire undivided coast margin,"95 that if the six-mile principle had been applicable and had been applied consistently most of the offshore islands as well as the inlets would have become subject to British sovereighty, and that if the inlets had been intended to be British property then there would have been no need for any special provisions, such as those in the convention, to enable her to reach those. He went on:

> It is, of course, in view of all the facts, nothing less than preposterous to suppose that Russia would have accepted a treaty which cut her "strip" of mainland into several portions, or that Great Britain, having the right to occupy with trading posts the richest fur region of the archipolago, and represented by the Hedson's bay Coupany, the keenest corporation of that period, should nevertheless not only not assert and use these rights, but on the other hand pay money and other skins for these very privileges to a forcign and competing corporation.⁹⁹

> > ...23

- 22 -

Dall also expressed disagreement with Cameron and Dawson on other points, notably the identification of Fortland Channel or Canal, but the most fundamental disagreement was that described above, respecting the <u>lisière</u>. He put forward his views in several memoranda to Secretary of State Bayard, which were published in U.S. Senate documents¹⁰⁰ and later in the documents of the Alaska boundary case. Obviously the arguments of Dall on the one side and Cameron and Dawson on the other were well known to responsible officials in both Canada and the United States, although probably not to the general public. It seems very unfortunate, in retrospect, that the vacuity and unreality of Cameron's case, and the cogency and logic of Dall's, were not fully appreciated and acknowledged at the time in Canada as well as in the United States, since, had this been the case, much of the trouble over the Alaska boundary might have been avoided.

In the meantime a proposition with even less substance than Cameron's had been adopted and put forward by the Dritish Columbia government. It was based upon a report written in 1884 by Judge John Gray of the supreme court of that province, in which the judge argued that the boundary line should not ascend Portland Channel as Article III of the Russo-British treaty of 1825 said it should, but rather should go through Charence Strait just east of Prince of Wales Island and strike the mainland at 56° M. lat. Thus Revillagigedo Island and a large chunk of the mainland would become part of British Columbia. Gray claimed that the words "Portland Channel" had not really been in Article III of the treaty at all, but rather were a "subsequent interpolation," because, looking at the rest of the article, a line ascending "to the north" from the "southermost point" of Prince of Wales Island would not go up Portland Channel, and even if it did, the channel would not take it "as far as" 56°. It would appear that Cray had an even more vivid imagination

...24

- 23 -

than Cameron, but novertheless, in spite of the transparent inaccuracy of his claim, it was taken seriously by some officials of the Canadian government, and even Dawson recommended that it should be left for the Americans to refute.¹⁰¹

Although the Dall-Dawson discussions had shown the wide divergences between American and Canadian views on the Alaska boundary and had, so to speak, established the lines of battle, little of note developed for several years. On September 10, 1888, after a report had been received by the Canadian government that the Alaskan authorities were about to grant a charter for the construction of a trail from Lynn Canal through White Pass to the interior of Alaska, Dritish Ambassador Sir L. West protested to Secretary of State Dayard that the territory in question was British;¹⁰² but Dayard could only reply that the "wague and indefinite" runour had not come to the notice of his department.¹⁰³ On June 5, 1091, Ambassador Pauncefote called the attention of Secretary Blaine to a published report of the U.S. Coast and Geodetic Survey referring to a planned survey of the frontier "about 35 miles" from the coast, and to the Canadian government's feeling that "the actual boundary line can only be properly cetendined by an International Commission."

In February 1392 a conference took place in Mashington between Secretary of State Blaine, his adviser J.M. Foster, Ambassador Pauncefote, and Canadian ministers Thompson, Foster, and Bowell, its outcome being an agreement for a joint survey of the Alaska boundary line. This agreement was formalized by a convention signed at Washington the following July 22, which provided for a survey of the territory adjacent to the boundary line

... from the latitude of $77^{\circ}20^{\circ}$ north to the point where the said boundary line encounters the 1/1st degree of longitude westward from the meridian of Greenwich ... with a view to the ascertainment of the facts and data necessary to the

...25

- 24 -

permanent delimitation of said boundary line in accordance with the spirit and intent of the existing Treaties in regard to it between Great Pritain and Eussia and between the United States and Russia.106

The convention stipulated that the survey was to be completed in two years, but this allotment of time was found to be insufficient, and so a supplementary convention was signed at Washington on February 3, 1094, extending the time limit to December 31, 1895.¹⁰⁷ As commissioners the British government appointed Canada's chief astronomer M.F. King¹⁰³ and the American government appointed Superintendent of the U.S. Coast and Geodetic Survey T.C. Mondenhall,¹⁰⁹ the latter being replaced by M.W. Duffield in June 1895.¹¹⁰ In accordance with the terms of the convention the survey made no attempt actually to fix the boundary line, and its main value lay in the provision of necessary information about the territory in dispute.

The spectacular gold strike on the klondike River in 1096, and the inevitable rush that followed, gave a new note of urgency to the need for settlement of the boundary problem. The shortest and fastest route to the region from the west coast of both Ganada and the United States passed through the Lynn Ganal and over the Bountain passes to the headwaters of the Yukon, thus emphasizing in dramatic fashion the importance of not only the whereabouts of the frontier but also related questions of access, jurisdiction, customs, and so on. Before long a variety of complaints and runnours of actual or threatened clashes were filtering back to Ottawa and Washington, and it required little imagination to appreciate that the possibility of real trouble had greatly increased.

It was apparent, of course, that the portion of the boundary line running along the List meridian from Hount St. Elias to the Arctic Ocean posed a much smaller problem than the irregular partion extending southeast

...26

- 25 -

from the same mountain, which was supposed to show the limit of the Panhandle to its southern extremity. In the first case it was only a matter of locating a boundary that was defined in such a way that disagreement about it was, if not impossible, at least most unlikely; but in the second it was necessary to reach agreement on where the boundary was supposed to run before the practical problem of marking it on the ground could be undertaken. On June 1, 1895, the Canadian government passed an order in council which took note of the need to determine the location of the 141st meridian, and observed that William Ofilvie had already been dispatched to continue the survey he had begun in 1837-1838, when he had fixed the intersections of the Dalst meridian with the Yukon River and Fortymile Creek. The order also recommended that the cooperation of the United States be sought, preferably in joint action on the survey, or, failing that, in temporary recognition of Ogilvie's work without prejudice to the rights of either country when a joint survey should be made at a later date.¹¹² The British government made this proposition to the United States on August 20, 1095,¹¹³ and after consideration the American government replied favourably on March 11, 1395, proposing however a more limited joint survey that would concentrate initially on fixing principal points along the List meridian. An order in council issued by the new Laurier administration on September 28, 1096, recommended acceptance of the American proposal, observing that the proceeding Conservative government had taken the same view. On January 30, 1: 77, a convention was signed in Washington for "the departation of so much of the Last meridian of west longitude as may be necessary for the determination of the boundary, "115 but the convention was not ratified by the American Senate, and joint action on this

- 26 -

part of the boundary did not take place until after the dispute over the Panhandle had been settled.

The principal ports of entry at the head of the Lynn Canal for miners and boods bound for the Yukon were Dyea and Skagway, which quickly took on boon torn characteristics. The refusal of American officials to allow Canadian vessels use of these ports for landing purposes caused a chorus of Canadian complaints, and on July 22, 1097, Canadian Commissioner of Customs John HeDougald wired the Treasury Department in Mashington asking permission for Canadian goods to pass through to the Yulion without payment of customs duties, on condition that the parties concerned pay for American olffeers to accompany the goods. Assistant Secretary of the Treasury W.D. Howell wired back promptly suggesting that Dyca be made a sub-port of entry under these conditions,¹¹⁷ and a day later was able to send another wire saying that this had been done. About a month later another Canadian request was mude for the same privilege at eliciting the response that this had already been done. 120 Skagway, Needless to say those requests were afterwards used by the United States to buttress her case for ownership of all the land on the shores of the Lynn 121 Canel.

On February 23, 1399, the British government proposed to the American that the determination of the boundary south of Nount St. Elias "should at once be referred to three Corrissioners (who should be jurists of high standing), one to be appointed by each Covernment, and a third by an independent Power, I the correlationers to begin is multiately by fixing the fronther at the boads of inlets used for traffic to the Yahan. The proposal affect that pending this settlement of the boundary a <u>radius vivencia</u> would be viewed with satisfaction by Great Eritain. ¹²² On April 10, 1893,

•••2⁸

A massion for formerform presented to the American sourceary of state a memorandum noting the Ganadian poverment's fear that divergence of views on the boundary would prevent any accouplishment under the 1.09? convention, but their willingness nonetheless to accept a provisional line "at the fatershed at the first sumply north of Dyea" without prejudice to the claims of either party.¹²³ The American government consented to this suggestion in a note dated May 9.¹²⁶ Later in May a series of meetings were held in Washington, at which arrangements were made for the establishment of a joint high correspondent to settle the principal cutstanding problems between Canada and the United States, the Alaska boundary being one of them. A protocol of proceedings and conclusions was signed on May 30, both parties appointe high correspondings and conclusions was signed on May 30, both parties appointe high correspondings and conclusions was signed on May 30, both parties appointe high correspondings and conclusions was signed on May 30, both parties appointe high correspondence to the other a memorandum of its views.

Under the terms of the protocol the joint high commission of sid American and six British appointees held meetings in Quebec City between August 23 and October 10, 1696, and in Mashington between Hovember 9, 1696, and February 20, 1699. Attempts were made to deal comprehensively with the dozen or so subjects listed for discussion on the lengthy agenda, including Berling Sea fur scals and Atlantic ficheries; but it turned out to be impossible to reach agreement on the Alaska boundary question, and on this studbling block the entire conference foundered. Lord Herschell, head of the British-Canadian delegation, had been persuaded, evidently against his better 126 judgment, to put forward a combination of the British Columbia governments and Najor General Cameron's claims in extreme form. These claims had been adopted and given authoritative expression by Canadian Einister of the Interior Clifford Sifton, and would have made the boundary run through Clarence Strait east of Prince of Males Island instead of up Fortland Channel, and

...29

- 31 -

then across the propontories of the coast so as to leave all the major inlets in British (Canadian) possession. Hot surprisingly, the Avericans firsty rejected this proposition. The Canadians were particularly actious to have direct access to salt water from the Yukon, and Herschell proposed that the United States should cede to Canada Pyramid Harbor on Chilkat Inlet at the upper end of the Lynn Canal, with a strip of land along the Chilkat River and Pass to connect the port with the Yukon. The Americans countered with offers of free use of all ports on the Lynn Canal, and a fifty-year lease of Pyramid Harbor and the desired strip. As the impossibility of compromise became increasingly evident the British delegation proposed, on December 16 and repeatedly afterwards, that the entire Panhandle boundary should be Much hageling ensued over the submitted to arbitration by legal experts. terms of the proposed arbitration, with the Americans insisting that the head waters and shore of Lynn Canal should not be subject to determination. The British wanted to associate with an Alaska boundary compremise the proposed abrogation of the Clayton-Bulwer Treaty of 1850 relating to a Panama Canal; but the Americans wanted to keep the issues separate and finally had their way, as Great Britain signed a new treaty on Hovember 18, 1901, providing for American construction of the canal, before the Alaska boundary dispute had been settled.¹³⁰ The Americans had hoped that Lord Merschell would be more reasonable to deal with than the Canadian delegates, whom they expected to be difficult, but as events turned out they found Herschell "more cantankerous than any of the Canadians". Since there appeared to be good prospects for progress on other matters before the commission, the Americans wanted to proceed with these even if the Alaska boundary were left unsettled, but the British-Canadian view was that only a package deal could be accepted.

...30

aa (?) aa

The deadlock on the Alaska boundary being insurnountable, the meetings broke off on February 20, 1897, without achievement.¹³²

- 30 -

On March 20, 1399, Secretary Hay wrote a note to Sic Julian Pauncefote suggesting a provisional boundary line around the head of Lynn Canal "at the water shed on the suggist of White and Chilkoot Passes, and at a point thirty marine miles from Pyramid Harbour on the Chilkat Pass and otherwise known as the Dalton Trail". The suggestion was referred to the Canadian government, which was willing to accept the watershed for White and Chilkoot Passes as a provisional line, but contended that for Chilkat Pass also the boundary should be placed provisionally "at the crest of the mountains nearest to the coast". However, the entire boundary line from Prince of Wales Island to Hount St. Elias should be determined by arbitration. ¹³⁴ On May 13 Hr. Villiers of the Foreign Office, writing on behalf of Lord Salisbury, sent a note to Anbassador Choate informing him that the Canadian government had agreed that the Alaska boundary dispute could be referred to arbitration at once on the lanes of the Venezuela-British Guiana boundary arbitration treaty (thus separating it from the other points at issue), and that they were willing to proceed with these other matters as soon as an arbitration agreement had been made. Lord Salisbury himself wrote a further note on July 1, emphasizing that settlement of the Alaska boundary problem seemed impossible except through arbitration, and proposing formally that the Venezuela treaty should be applied. However, the American government was not inclined to accept the Venezuela treaty as a definitive guide on grounds that, unlike the British-Venezuelan territorial dispute, the dispute over the Panhandle strip was new and no protests over occupied settlements therein had been made until recently. On August 17

....31

Sir Silfrid Laurier, in explaining his cabinet's rejection of a British proposal that Canada should have a perpetual lease of half a square mile on the Lynn Canal and a railway right of way to the Yukon, reiterated the Canadian contention that "the only solution is a reference of the whole matter to arbitration."¹³⁸

After much bargaining over Hay's proposal of Narch 20, 1999, a <u>modus vivendi</u> was agreed upon on October 20 of the same year, for a provisional boundary line about the head of Lynn Canal. On the Dyea and Skagway Trails the line was placed at the summits of the Chilkoot and White Passes respectively, as Hay had suggested, while in the Dalton Pass - Chilkat River region it was to run along the right (south) bank of the little Kleinni River to its junction with the Chilkat, and from there enstward to the superit of a specified provinent peak. The document stated clearly that the arrangement was without prejudice to the claims of either party in the permanent fixing of the boundary.¹³⁹

However, for over three years little progress towards a permanent settlement was made. Negotiations continued in desultory fashion, one of the principal points at issue being the composition of the proposed arbitration tribunal. Early British proposals for such a tribunal had taken a variety of forms (a) "three Commissioners (who should be jurists of high standing), one to be appointed by each Government, and a third by an independent Power"^{14.0} (b) "legal experts" or "legal and scientific experts" without specification as to number^{14.1} and (c) three "eminent" jurists or jurists "of repute", one to be appointed by the United States, one by Great Britain, and the third by the other two.^{19,2} Proposals (b) and (c) had been put forward by the British-Ganadian representatives on the joint high commission in 1892-1899. The American commissioners on the other hand suggested first a commission of

- 31 -



"four members - two to be named by each Government, one to be a legal expert onlice expert of established reputation in the science of geography and geodesy,"^{1/3} and then an arbitral tribunal of "six impartial jurists of repute," three to be nominated by Great Britain and three by the United States. Obviously the basic British-Ganadian and American concepts of the tribunal were radically different, and each side held to its own point of view with tenacity. The British, and more particularly the Ganadians, wanted an oddnumbered tribunal with a neutral member, believing there would be a better chance that such a body would reach a decision, and also that in case of a division there would be a better chance that an impartial vote would determine the majority. The Americans, feeling at heart that reference of the matter to a tribunal would in reality constitute an unwarranted concession on their part, held out for an even-numbered tribunal without a neutral member, $\frac{145}{145}$

The Spanish-American Mar had tonded to draw American attention away from other issues in 1293; the Boer Mar similarly attracted British attention between 1099 and 1902. The stubborn but futile British and Canadian attempt to rolate the abrogation of the Clayton-Bulwer Treaty to the Alaska boundary dispute was another reason for loss of time. There were distracting elections in all three countries in 1900; in Great Britain in October, and in the United States and Canada in Hovember. The assassination of President McKinley in September 1901 threw American affairs into momentary disarray, but the succession of Vice President Theodore Roosevelt to the presidency brought to office a much more belligerent defender of American interests than McKinley had been, who soon made it evident that he felt there was nothing of importance to arbitrate in the Alaska boundary dispute, and

if there was to be a settlement it sust be on American terms.

- 33 -

The uncompromising attitude of President Roosevelt caused concern in both Canada and Great Britain. In March 1902 he gave onlers for the dispatch of additional troops to Alaska, $\frac{17.5}{2}$ and from time to time he made aggressive statements the general tenor of which was to the effect that the Canadians "did not have a leg to stand on" in their Prime Finister Laurier went to London in 1902 to attend contentions. the colonial conference which was meeting that year, and while there, evidently under British prossure, he agreed to accept the American demand that the proposed boundary commission should have an even number of members, all of whom would be appointed by the parties to the dispute. This concession removed one of the major points of disagreement, and henceforth events noved more rapidly. On October 17, 1902, Secretary of State Hay put forward again an earlier American proposal that instead of rendering a decision the neabers of the tribunal "should merely place their reasoned opinions on record."149 When this proposal was referred to the Canadian rovernment, they replied that they "would be disposed to consider it favourably, provided the reference to the Tribunal should include all aspects of the question."150 On receiving word of this from the British government Hay indicated his own concurrence, although he would have to consult the president about it, and he also gave British ambassador Sir Michael Herbert the impression that he would now accept a decision of the judicial tribunal as final. Negotiations now focussed mainly on a draft treaty which would specify precisly the terms of reference under which the tribunal could function, and the points of dispute about the boundary which it would undertake to resolve. On January 23, 1903, Foreign Secretary

••••31

Lansdoume cabled instructions to Mr. Merbert to sign the treaty as it had been framed, ¹⁵² and this was done the following day.¹⁵³

The treaty provided for the immediate appointment of "six impartial jurists of repute," three by His Britannic Majesty and three by the President of the United States, who were to "consider judicially the questions submitted to them," and who would decide all questions by majority vote. Each of the two high contracting parties was to appoint an agent and whatever counsel it wished, and was to pay for their services as well as for the services of its appointees to the tribunal. The written or printed case of each party, accompanied by all documentary evidence, was to be presented within two months of the date of ratification of the treaty; and within two months of this date of presentation, although with provision for a time extension, each party was entitled to present a counter case with additional documentary evidence. Within two months from the expiration of the time allowed for delivery of the counter cases, each party was obligated to present a written or printed argument, which it could support before the tribunal by oral argument of counsel: The tribunal was to assemble in London as soon as possible and, subject to a provision for extension of time by agreement of the two parties, render its decision within three months of the conclusion of the arguments. The decision was to be final and binding, and upon receiving it both parties were to appoint immediately scientific experts to lay down the boundary line in conformity with its terms. Article III of the treaty specified that the tribunal should consider, in settling the questions submitted to it, the treaties of 1825 and 1867, and particularly the third, fourth, and fifth articles of the 1825 treaty, which were reproduced word for word in French from the original text. The specific questions which the tribunal was to decide

- 34 -

•••35

were set down in precise terms in the following article (No. IV), which

thus may be regarded as the key article of the convention.

Article IV. Referring to Articles III, IV, and V of the said Treaty of 1525, the said Tribunal shall answer and decide the following questions:-

- 35 -

1. What is intended as the point of cormencement of the line?

2. Shat channel is the Portland Channel?

3. What course should the line take from the point of commencement to the entrance to Portland Channel?

4. To that point on the 56th parallel is the line to be drawn from the head of the Portland Channel, and what course should it follow between these points?

5. In extending the line of demarcation northward from said point on the parallel of the 56th degree of north latitude, following the crest of the mountains situated parallel to the coast until its intersection with the Last degree of longitude west of Greenwich, subject to the condition that if such line should anywhere exceed the distance of 10 marine leagues from the ocean, then the boundary between the British and the Eussian territory should be formed by a line parallel to the sinuosities of the coast and distant therefrom not more than 10 marine leagues, was it the intention and meaning of said Convention of 1825 that there should remain in the exclusive possession of Russia a continuous fringe, or strip, of coast on the mainland, not exceeding 10 marine leagues in width, separating the British possessions from the bays, ports, inlets, havens, and waters of the ocean, and extending from the said point on the 55th degree of latitude north to a point where such line of demarcation should intersect the 141st degree of longitude west of the meridian of Greenwich?

6. If the foregoing question should be answered in the negative, and in the event of the summit of such mountains proving to be in places more than 10 varine leagues from the coast, should the width of the <u>lisibre</u> which was to belong to Russia be measured (1) from the mainland coast of the ocean, strictly so-called, along a line perpendicular thereto, or (2) was it the intention and meaning of the said Convention that where the mainland coast is indented by deep inlets forming part of the territorial waters of Russia, the width of the <u>lisibre</u> was to be measured (a) from the line of the general direction of the mainland coast, or (b) from the line separating the waters of the ocean from the territorial waters of Russia, or (c) from the heads of the afek-and inlets?

7. But, if any exist, are the mountains referred to as situated parallel to the coast, which mountains, when within 20 marine leagues from the coast, are declared to form the eastern boundary? 154

The selection of the "six impartial jurists of repute" became a matter of bitter controversy and recrimination, and, for Canada, left perhaps the most lasting scars of dissatisfaction and ill feeling. On February 1/ Addassador Herbert sent a cable to the Marquis of Lansdome saying that he had learned that day from Secretary Hay that President Roosevelt would probably appoint as American members of the tribunal Senator Henry Cabot Lodge of Massachusetts, Senator George Turner of Mashington, and Secretary of Mar Elihu Root. Four days later the news was relayed to the Canadian government, which protested strongly on the reasonable grounds that they had agreed to the tribunal on the understanding that the appointees would be "impartial jurists". As a matter of fact all three were eminent lawyers, but they could hardly be considered impartial, since all three were currently political rather than legal in the primary responsibilities. Root, although highly esteemed abroad as well as at home, was circumscribed through being a member of Roosevelt's cabinet; both Lodge and Turner had already publicly committed themselves to the American side of the case; and in addition Lodge was well known as an aggressive Anglophobe and Turner represented the state which had the most direct interest in Alaskan affairs. The British government, although "as much surprised" as the Canadian at the disheartening turn of events, stressed the "difficulty" of the situation and their earnest desire "to have the concurrence" of the Canadian government in dealing with it. In fact they had already foreshadowed their ratification of the treaty in the Speech from the Throne on February 17, before communicating the news of Roosevelt's selections to Ottawa; and the ratifications were duly exchanged in Mashington on March 3, while the situation was still under the consideration of the Canadian government. 159

....37

- 36 -

Partial explanations for Roosevelt's appointments have been offered by suggestions that he first asked at least two, 160 and perhaps of the members of the Supreme Court to serve, and met with refusal all. in each case. Whether he was merely going through the motions is a question; at any rate, he was undoubtedly concerned about the problem of securing the Senate's approval of the treaty, and Lodge recounted afterwards that he had impressed upon the president the virtual impossibility of getting this approval unless the appointments were satisfactory from that body's point of view. Lodge recalled that the treaty had been put in his charge, and when a number of senators, especially several from the Northwest, informed him that they would have to have assurance about American representation on the tribunal, he obtained permission from the president to tell then in confidence whom the appointees would be. This information quietened their objections, and the treaty was ratified by the Senate on February 11. One American who was not pleased with the appointments was Secretary May, who, according to Lodge, "was extremely displaced and protested in the strongest way to the President against Mr. Root, and even more strongly against me, taking the ground that our opinions were already well known, which was also true of Senator Turner."162 Typical of angry Canadian comment was the following, which John W. Dafoe of the Winnipeg Free Press received in a letter written to him "about this time" by Minister of the Interior Clifford Sifton:

> As you have no doubt already sized the matter up, the Dritish Government deliberately decided about a year ago to sacrifice our interests at any cost, for the sake of pleasing the United States. All their proceedings since that time were for the sake of inveigling us into a position from which we could not retire

It is, however, the most cold-blooded case of absolutely giving away our interests, without even giving us the excuse of saying we have had a fight for it, which I know of, and I do not see any reason why the Canaddan press should not make itself extremely plain upon the subject. By view, in watching the diplomacy of

..38

- 37 -

Creat Dritain as affecting Canada for six years, is that it may just as well be decided in advance that practically whatever the United States demands from England will be conceded in the long run, and the Canadian people might as well make up their minds to that now.100

The British government were convinced that it would be useless to press the United States to change the American representatives on the tribunal and extremely unwise to break off negotiations altogether, but they dropped a broad hint to the Canadian government that retaliation might be made by appointing "representatives appropriate to the altered circumstances of the case." The Canadian government declined to accept the suggestions, however, and held to the view that if the case were to be proceeded with "only Judges of the higher Courts, who in the best sense of the words would be impartial jurists of repute, should be chosen. In accord with Canadian wishes the three men appointed were Lord Alverstone, Lord Chief Justice of England, Sir Louis Jetté, former judge of the Superior Court of Quebec and currently lieutenant governor of that province, and J.D. Arrour, judge of the Supreme Court of Canada. On the death of Justice Armour in London, Allen B. Aylesworth, H.C., of the Ontario bar, was appointed to replace him. 167 Clifford Sifton was named agent for the British-Canadian side, with Under Scenetary of State Joseph Pope and Chief Astronomer W.F. Hing to assist him. Senior members of counsel were Attorney General of England Sir Robert Finlay, Solicitor General of England Sir Edward Carson (replacing former Canadian Liberal leader Edward Elake, who was forced to retire because of illness), and Christopher Robinson of Toronto; the junior members, several of whom were destined to achieve distinction in their our right, who Igman P. Suff, Aine Geoffrion, and F.C. Made of the Constian bar, and John A. Sinon and S.A. Nowlatt of the English.

....39

- 3C -

General John M. Foster acted as agent for the United States, with several exports to assist him, and the American counsel were Jacob H. Dickinson, David T. Jatson, Mannis Taylor, and Chandler P. Andercon.

Preparation of the cases, counter cases, and printed arguments occupied approximately simmonths after the exchange of ratifications on March 3. The Dritish-Canadian side sought repeatedly for extensions of time, and for postponements of the date when the oral arguments would begin, but the Americans refused to accouncedate them. Secretary May was personally inclined to grant the requested additional time, 169 but others, including Lodge and the president himself, took the hard line that none should be allowed. 170 May's position because so uncomfortable that he offered his resignation, but the president declined to accept it. 171 Evidently the main reason for the American refusal was that their members of the tribunal wanted to leave Ingland in October so as to be back in the United States for the approaching sessions of Congress - a revealing indication, no doubt, of the "judiciality" of Boosevelt's appointments.

While the preparation of the cases was in progress Roosevelt issued a barrage of letters, statements, and instructions which left no doubt about his own stand. On March 25, 1903, for example, he sent "personal and confidential" instructions to the three American commissioners on the tribunal, in which he described the Canadian claims as untenable and the Canadian position as far from judicial. The question of Canadian Sumership of salt water harbors should not be open for discussion. However, he said, in rather contradictory fashion,

> You will of course impartially judge the questions that come before you for decision There is entire room for discussion and judicial and impartial agreement as to the ownet boundary in any given locality In the principle involved there will

> > ...10

- 39 -

of course be no compromise.

On July 25 he wrote a letter to Mr. Justice Holmes of the U.S. Supreme Court, who was in England at the time, saying that although he wished to make one last effort to reach a settlement through the tribunal. he wanted it distinctly understood that if there was disagreement he would get Congress to give him authority "to run the line as we claim it, by our own people, without any further regard to the attitude of England and Canada." and since he also made clear that Holmes was "entirely at liberty" to pass the information on to Colonial Secretary Joseph Ommberlain Holmes took this extraordinary step. On September 26 he wrote in similar vain to Henry White, secretary of the American embassy in London, and acting on the presumed course of action suggested to him White imparted its contents to Prime Hinister Balfour. He also asserted his willingness to resort to force of arms, and in a letter to Senator Turner remarked that in case of disagreement he was ready to "send a brigade of American regulars up to Skagway and take possession of the disputed territory and hold it by all the power and force of the United States."¹⁷⁶ There can be little doubt, as Philip Jessup remarks, that the British government was made thoroughly aware of the Rooseveltian viewpoint.

In this general atmosphere of anciety, suspicion, and antagonisa, which fortunately did not seem to affect the proceedings themselves, the tribunal met for the first time at the Foreign Office in London on September 3, 1903. On the motion of Elihu Root Lord Alverstone was unanimously elected president of the tribunal, and it was agreed that oral arguments would begin on September 15 and continue thereafter on weekdays, Monday, through Friday,

...41

- 40 -

until finished. Finlay, Robinson, and Carson spoke for the British-Canadian side, Matson, Taylor, and Dickinson for the American, in each case in the order just given, with the first group having the first, third, and fifth places, and the other the second, fourth, and sinth. The printed cases, counter cases, and arguments had been prepared with great care and in great detail, considering the limited amount of time available; and the oral arguments, although unequal as to length and also as to merit, developed the main issues of the controversy thoroughly. The oral arguments ended on October S, and the decision of the tribunal was handed down on October 20.

The printed materials and the oral arguments all devoted considerable attention to the historical background of the case and other relevant or supporting information, but necessarily the major concentration was placed upon the seven specific questions which the tribunal was called upon to answer. It may be convenient here also to concentrate upon these seven questions, which in summary were handled as follows.

1. Regarding the beginning point of the line, there was virtual agreement and consequently little discussion. Article 3 of the 1825 treaty had identified "the southernmost point of the island-called Prince of Males Island" as the spot where the line should begin. The British Case observed that an attempt had once been made by the United States to apply this description to Wales Island at the outlet of Portland Channel, but the attempt was abandoned, and both sides accepted the much larger Prince of Males Island north of Dimon Entrance. A further point of confusion, regarding the choice of the beginning point from two promontories, was eliminated without much difficulty. The southerm entremity of Prince of Males Island was actually

••••1:2

- 41 -

Cape Chacon, while Cape Huzon, although a short distance further south," was the southern tip of nearby Dall Island. However, the British were willing to admit that neither Captain George Vancouver, who surveyed the islands in 1793, nor the negotiators in 1825 realized that Dall Island was separated from Prince of Males Island, and thus they conceded that the more southerly Cape Muzon was the legitimate beginning point according to the intent of the treaty.¹⁷³

2. The second question, regarding the identity of Portland Canal, was the one which more than any other caused disagreement within the tribural, to such an extent that in the end the Canadian members refused to sign the award. The British-Canadian side argued that the true Portland Canalawas the one that had been surveyed and given this name by Captain Vancouver in 1793, and that his identification of it had been known and used by the negotiators who made the treaty of 1825. Vancouver himself had identified it, they said, as the long passage that extended all the way from its upper and close to 56° N. lat. to open water, passing north of Pearse, Wales, Sitklan, and Kannaghunut Islands. Thus these islands were British territory. In making this claim they relied heavily upon a statement in Vancouver's own marrative, where he referred to this passage as "that arm of the sea, whose our ination had occupied our time from the 27th of the proceeding to the 2 d of this wonth which, in honor of the noble family of Bentinek, I named Portland's Canal."17 Their contention was strongly supported by this and other evidence, and, in fact, the other side did not question that Vancouver's route down the passage had taken him north of all four islands. They also held that Vancouver's Observatory Inlet, just south of Fortland Canal, entended all the way from

- 12 -

its inner extremity to the main outlet south of Point Males on Males Island, and cited as their main evidence another statement in Vancouver's narrative, i.e., "The west point of Observatory inlet I distinguished by calling it Point Males." ¹³⁰ They discounted the importance of post-1325 maps and interpretations, saying that these could not have had any bearing upon the negotiations leading up to the treaty in that year. They also maintained that the expressions "Portland Canal" and "Portland Channel", both of which had been used, had the same meaning.¹³¹

The American counsel agreed with the British so far as the upper part of Portland Canal was concerned, but they maintained that in its lower reaches it turned south between Pearse Island and Point Ramsden, and from there to open water was actually what the British called the lower part of Coservatory Inlet. Thus a line drawn through the American "Portland Canal" would give the four islands in question to the United States. To the Americans Observatory Inlet was only that part of the British Observatory Inlet which extended northeast of Point Ransden. They argued that the Portland Canal of Vancouver was of little significance, since there was no con clusive evidence that the negotiators of the 1025 treaty had Vancouver's narrative before then; what was important, they said, was the Portland Canal of the negotiators themselves. Relying mainly upon maps known to have been used by the negotiators, they maintained that these men must have seen Portland Canal either as the entire estuary from mainland to mainland, including the four islands and also the upper part of the British Portland Canal, or simply as the upper part alone, with the large estuary being left unnamed. In either case the boundary line should follow the main passage,

...44

- 43 -

which was that south of the four islands.¹³² Senator Turner raised the further interesting question as to whether Vancouver, in maxing Portland Canal, considered its opening to be the narrow, island-filled passage north of Kannaghunut and Sitklan Islands, through which he sailed, or the shorter, broader, clearer, more navigable Tongass Passage botween Sitklan and Makes Islands, which he saw but did not sail through on his way out of Portland Canal.¹⁸³

Obviously the answer to the third question, regarding the course the 3. line should take from its beginning point to the entrance of Portland Canal, depended largely on the answer to the second. The British-Canadian counsel argued that the words "54 degrees 40 minutes" in Article III of the 1825 treaty were only intended to aid in identifying the beginning point at the southern extremity of Prince of Wales Island, and were not intended to describe the course to be followed. The line between the two points in question should be the shortest and most direct possible, and since a straight line from Cape Muson to the entrance of Portland Canal as interpreted by the British would cut off Cape Chacon and some small islands nearby, it would be necessary to draw two straight lines, one from Cape Muzon to Cape Chacon, and another Gran-Cape Chacon to the channel entrance. The Americans at first simply asked that the line should run "in an easterly direction" to the middle of the entrance of what they conceived to be Portland Channel, but later they advanced the argument that the line was intended to run along the parallel of 5404, which would in fact take it very close to the point they wanted it to reach. 1-5

 h_{\bullet} Regarding the point on the 56th parallel to which the line should be drawn from the head of Portland Channel, and the course this line should

...15

- 1.14 -

follow, this problem had resulted from the false assumption in the negotiations leading up to the treaty of 1825 that Portland Channel extended up to 56°. Actually only a few miles intervened, in a direct line, but the opposing views as to how the discrepancy in the treaty should be resolved differed radically. The British argued "that the point in the 56th parallel to which the line should be drawn is the point from which it is possible to continue the line along the crest of the mountains situated parallel to the coast, and, accordingly, that the point at which the 56th parallel and the crest of the coast mountains coincide is the point in question. " Since they were contending for a very narrow, broken coastal strip, governed by a line of mountain crests very close to water's edge, they located the point in question far to the west of the head of Fortland Canal, actually on Cleveland Peninsula to the northwest of Revillagigedo Island. The intervaning distance was about seventy miles, and they proposed to bridge it by a straight line, which would run only slightly north of due west. The Americans maintained that the logical interpretation of the treaty was that the line should be continued in the direction it was following along Portland Channel until it struck the 56th parallel, without immediate regard to mountains, and that it should then be taken directly to the appropriate mountain top in the coastal chain, which they, of course, located much further inland than the British did. They held that the British line was not only illogical but in violation of the treaty, since it would cross salt water and also a small island north of Revillagigedo Island.

5. The fifth question was long and involved, but in essence it amounted to this: - Was it the intention and meaning of the 1825 convention that Russia should have a continuous strip of coast on the mainland, not more than ten

...46

ي ه ژب، ھ

marine leagues in width, separating the British possessions from salt water? This was clearly the most important question put to the tribunal, and on its answer depended to a very large extent the outcome of the entire controversy. The sixth and seventh questions were obviously closely related to it and largely dependent upon it, hence most of the arguments treated the three together, with most emphasis falling, nevertheless, upon the fifth.

The British-Canadian side argued that the answer to the fifth question should be in the negative. They held that the words "ocean" and "coast" as used in the treaty of 1825 in reference to the boundary must refer to the same line, since where one ends the other begins. However, these words could not have been intended to apply to the water and land of the deep inlets, and so the boundary line must cut across these inlets, making everything on the inner side British. It would be impossible to draw a ten marine league line parallel to all the windings and indentations at the edge of tide water or salt water; on the other hand it would be quite possible to draw it parallel to the "general coast," and since the possible rather than the impossible was contemplated the line should be drawn in this fashion, cutting across both deep inlets and long promontories. This would admittedly have left Russia with a narrow, broken strip, while Britain would have access to salt water in a number of places. However, the only difficulty in accepting this lay in reading into the treaty a controlling principle that British territory should at no point touch salt water, and this principle was nowhere stated in the treaty. The establishment of the lisière had nothing to do with British access to and use of the sea; what Russia wanted was to stop Britain from having liberty to settle and trade near her own establishments on the islands. Russia herself had no settlements

....47

- 46 -

on the mainland in this region and was not in possession of it, and in fact had only Sitka as a genuine possession on the adjacent islands. Maps and documents had no value insofar as they misrepresented or contradicted the treaty; neither had later American acts of possession and administration insofar as they were done in the fact of Canadian protests or while the countries were at issue on the question. Canada had protested certain American actions, but could not be held responsible for not protesting others of which she had known nothing. Canadian admissions of American possession could not be taken also as admissions that mere possession precluded questions of right.¹⁸⁸

The American side argued that the fifth question should be answered in the affirmative, i.e., that the 1825 convention was intended to give, and that it had given, a continuous strip of coast on the mainland to Russia which shut off the British territories from salt water. They maintained that Russia's primary object in the negotiations leading up to the treaty had been to secure such a strip, that Britain in the end had agreed that she should have it, and that the agreement had been written into the treaty and clearly understood on both sides. In purchasing Alaska in 1667 and acquiring all Russian rights therein the United States had relied upon this interpretation of the treaty; and both Russia before 1867, and the United States for fully thirty years afterwards, had acted under the assumption that they had full sovereignty over an unbroken coastal strip, without any formal protest or objection from Great Britain. On the contrary British and Canadian official acts, declarations, and publications after 1825 consistently demonstrated their acceptance and recognition of first Russian and then American title, and the American cases and counsel pointed to the implications in this direction of episodes such

47 -

as the <u>Dryad</u> affair, the lease of the <u>ligibre</u> by the Hudson's Bay Company, the Peter Hartin affair, and the Hunter survey. Governments, geographers, cartographers, and historians, including British and Canadian, had all given either implicit or explicit endersement to the American contention, which was fortified by substantial and continuous measures of occupation and administration. Although American officials had become aware of the Canadian challenge, notably as a result of the Dall-Dawson discussions in 1000, the American government had received no distinct, official announcement of any British claim at variance with the concept of an unbroken <u>lisière</u> until August 3, 1396, on the eve of the meetings of the joint high commission. On the subject of the coast line: -

.... there are but two possible coast lines known to international law. One is the physical coast line traced by the hand of nature, where the salt water touches the land, which exists for the purpose of boundary: the second is the political coast line - that invisible thing superimposed upon the physical coast by the operation of law, which exists for the purpose of jurisdiction.189

In this case there was already a political coast line, which lay outside the archipelago, and so there couldn't possibly be a second political coast lying behind it. In any event, the coast line of relevance here was the physical coast line, where land and salt water met, and there could be no such thing as a general trend of the physical coast line. "Ocean" is to be considered as analogous to "man" in that each word comprehends not only the main body but also the arms or limbs.

6. The British-Canadian side pointed out that the sixth question had to be answered only if two conditions were fulfilled (a) that the fifth question had been answered in the negative, and (b) that the summit of the mountains in question proved to be in some places more than ten marine leagues from the coast. Since they requested the first and anticipated the second, they took

- 23 -

... 49

the view that the sixth question required an answer. It had been badly framed and its wording gave everyone concerned a certain amount of difficulty, but according to their interpretation the alternatives it posed in Parts 1 and 2(a) were essentially the same, and thus there were really three alternatives, 1 and 2(a) together, or 2(b), or 2(c). That is to say, if the above two conditions were fulfilled, the width of the <u>lisière</u> could be measured from the line of the general direction of the mainland coast (1 and 2(a)), or from the line separating the waters of the ocean from the territorial waters of Russia (2(b)), or from the heads of the inlets (2(c)). They held, of course, that the measurement should be taken from the line of the general direction of the mainland coast according to the first alternative, and thus the upper part of the deeper inlets would be British. In cases where the line of mountains cut across the inlets, the waters inside this mark would also be British.¹⁹¹

Since the Americans argued that the fifth question should be answared in the affirmative, it follows that according to their view the sixth question did not require an answer. But if the tribunal should decide against them on the fifth question, and the sixth had to be answered, they held that the width of the <u>lisibre</u> should be measured from the heads of the inlets, in which case the result would be approximately the Same as if they had won the answer to the fifth. They maintained that a boundary line placed according to the British contention would be in direct conflict with the plain intent and meaning of the treaty of 1025, and that it would be utterly unreasonable to suppose that the Russians had conceded such a line to the British, since it would have deprived them of practically every safe harbor and anchorage on the mainland coast. 7. On the question of the existence and identity of mountains forming the eastern boundary, the Dritish-Canadian side contended that there were such

...50

mountains which fulfilled the requirements of the treaty, and that they lay parallel to the general coast all the way along the lisière north of 56°. These nountains were to constitute the boundary within the ten-marine league distance from the coast, and this distance was to be inveked only as a limit to mark the maximum possible breadth of the strip when the mountain chain went beyond it or ceased altogether. It was not necessary that this mountain chain should be completely continuous and unbroken; on the contrary the line it made could continue across rivers, valleys, and inlets. The expression "la crête des montagnes" or "the summit of the mountains" in the 1825 treaty meant the tops of the mountains adjacent to the sea; and the best evidence of this was that although Britain had suggested a line along "the base of the mountains nearest the sea," at Russian insistence the line was moved to the summit of these same mountains. Thus the strip would be very narrow throughout most of its length. The line would connect the summits of appropriate mountains next to the coast, and although it could not be arrued that there was anything definite about the choice of such mountains, nevertheless the treaty clearly meant that this was the way the line should be draim. 193

- 50 -

The Americans brgued that the contracting parties in 1825 intended that the width of the <u>listère</u> should be consistently ten marine leagues measured from tide water, unless within that distance there was wholly or in part a continuous range of mountains extending the full longth of the strip. The negotiators had believed that such a range existed, but in fact it did not, and nothing could be distinguished beyond a veritable sea of mountains. Thus ten marine leagues rather than an imaginary range of mountains became the controlling feature, and should be applied throughout. They maintained that

....51

the other side was distaken in translating "La crête des nontagers" to signify the tops of individual neurotains; rather it signified a continous mountain ridge, which also was non-ordistent. Therefore the proposal to form the boundary line by connecting arbitrarily selected mountain tops was invalid. The other side was also mistaken in assuming that the mountain range nearest the sea, if one existed, should be taken; what was contemplated in 1825 was a principal range farther from the coast, as depicted on the maps of the time.

Running throughout the case, and recurring continually, was the question as to whether Britain, and then Canada, had understood and accepted the concept of the unbroken lisière during the approximately sixty years before it began to emerge clearly as a major issue, and more specifically. the precise point in time when they gave definite and formal notice that they disputed it. As noted above (see comments on the fifth question), the British-Canadian side attempted to establish that in a variety of ways they had made clear their own point of view about the lisière, and had protested against what they regarded as unwarranted American occupation of it. They referred particularly to such matters as Joseph Hunter's survey of the boundary at the Stikine River in 1877, working from "the general direction of the coast,"195 the British government's protest in 1037 regarding Lt. Schwatka's unauthorized fixing of the boundary during his 1363 reconnaissance, 196 Dr. Dawson's firm expression of opinion about the coastal strip during his discussions with Nr. Dall in 1898, the British protest over the projected construction by Americans of a trail from Lynn Canal over the Chite Pass in 1800, 198 the convention of 1392, which dealt with an "existing boundary" that required only "permanent delimitation," and Lord Salisbury's dispatch of July 19, 1898,

- :1 -

which stated clearly the British view that the provisional boundary which had been agreed upon at the head of the Lynn Canal was more than one hundred miles from the ocean. As evidence that the Canadian contention had come to the notice of official circles in the United States. they were able to point out that the president had laid the report of the 1887-1328 conference, with some of the Dawson-Dall documents, before and that the Canadian claims had been referred to in Congress on Congress, at least two occasions. On January 3, 1896, Senator Squire read a report to the Senate about the "pretensions of Canada" to canals, bays, and inlets, and the Canadian claim that the boundary line should "follow an alleged range of mountains arbitrarily crossing and cutting off the heads of bays and inlets, the ownership of which by the United States has hitherto been unquestionable."202 On February 12 of the same year Mr. Pitney, a New Jersey representative, spoke in the House of Representatives of the Canadian claim that "there is a range of mountains very near to the coast of the mainland, and ... a line should be run there near the coast, which would leave in British territory a large part of Taku Inlet, and a large part of Lynn Canal"²⁰³

The Americans contended that the evidence presented by their adversaries was of little or no validity. The point fixed by Hunter on the Stikine had clearly been accepted by the United States as a temporary boundary only; the alleged "protest" over Schwatka's reconnaissance evidently had nothing to do with the coast and coastal waters and if it had any such purpose this was "so artfully veiled as to make it entirely undiscernible"; the Dall-Dawson discussions were entirely unofficial and were clearly understood to be so by both sides; the "protest" over the projected White Pass trail was finally presented only as dealing with a rumor which the American government found so "vague and

...53

- 52 -

indefinite" that it did not take the matter seriously; the British had not put forward their new interpretation of the "existing boundary" at the 1892 conference and there had been no real divergence of opinion on the subject. On the available evidence it was fair to conclude that the British and Canadians, like everyone clse, had accepted the concept of the unbroken lisière for fully sixty years after the convention of 1325, and even when contrary theories were being formulated following the appearance of Cameron's report in 1886 they were put forward in such vague, variable, and unofficial fashion that the United States paid little heed to them. In fact, the first official notification the American government had that the continuous coastal strip was disputed came via Lord Salisbury's note of July 19, 1898, which was evidently communicated to them on August 1 following. 204 The Americans were able to cite an impressive array of documents and statements by British and Canadian officials, some of them quite recent, which indicated not only their acceptance of the unbroken lisière and their failure to protest it, but also their doubts and uncertainties about their own stand.

They cited, for example, a remark by former Minister of the Interior David Mills in the Canadian House of Commons on March 10, 1379:

.... ultimately the points in dispute between the two Governments were disposed of in the Treaty of 1825, which gave to Russia a narrow strip of territory upon the coast south of Hount St. Elias, extending as far south as Portland Channel, upon the express condition that all the rivers flowing through this Russian territory should be open to navigation by Great Britain, for all purposes whatsoever

They interpreted this, of course, as an admission that there was a continuous strip of Russian territory through which the rivers flowed, and which would make almost impossible the existence of British bays and inlets sandwiched between this strip and the Russian islands.

- 53 -

On February 29, 1392, Liberal Senator R.J. Scott, lealer of the opposition in the Senate, spoke as follows in reference to the conference which had just been held in Jashington:

.... There was no dispute as to the boundary of Alaska It was settled in the treaty of 1.25. The line was defined, but not marked out It is purely a question of survey. The terms of the treaty are not disputed.... I have never heard of any dispute as to the interpretation to be given to the treaty, because the treaty is plain and speaks for itself205

On February 11, 1098, the following exchange took place in the House of Commons:

The Minister of the Interior (Mr. Sifton) I believe our contention is that Skaguay and Dyea are really in Canadian territory, but as the United States have had undisputed possession of them for some time past, we are procluded from attempting to take possession of that territory.

Sir Charles Hibbert Tupper. May I be excused for saying that I do not think the hon. Minister meant to say "undisputed possession".

The Minister of the Interior. There have been no protests made. It must be taken as undisputed when there has been no protest made against the occupation of that territory by the United States.

Sir Charles Hibbert Tupper. A claim, I suppose, was made and adhered to?

The Elimister of the Interior. There is nothing in the records to show that any protect has been made - an unfortunate thing for us, but it is a fact...207

A few days later, replying to Hr. Prior's quary about the reported

intention of the American government to send two companies of troops to byea

and Skagway, Prime Minister Laurier remarked:

.... Wy hon. friend is aware that, although this is disputed territory, it has been in the possession of the United States ever since they acquired this country from the Russian Government in 1067, and, so far as my information goes, I as not aware that any protest has ever been raised by any Government against the occupation of Dyea and Skagway by the United States 200

On March 7 of the same year, replying to Sir Charles Tupper's question about the choice of the Stikine River over Lynn Canal for a Yokon railway and anticipated American Crustration of the plan, Sir Wilfrid answered in rather

- 54 -

···55

confused, or confusing, fashion:

.... But if we had adopted the coute by the Lynn Canal, that is to say, had chosen to build a railway from Dyea by the Chilkat Pass up to the waters of the Yukon, we would have to place the ocean terminus of the railway upon what is now American territory. I agree with the statement which has been made on the floor of this house, on more than one occasion, that Dyea, if the treaty is correctly interpreted, is in Canadian territory

Now, I will not recriminate here; this is not the time nor the occasion for doing so; but so far as I am aware no protest has ever been entered against the occupation of Dyea by the American authorities; and when the American authorities are in possession of that strip of territory on the sea which has byea as its harbour, succeeding the possession of the Russians. From time immemorial, it becomes manifest to everybody that at this moment we cannot dispute their possession, and that before their possession can be disputed, the question must be determined by a settlement of the question involved in the treaty. Unday such circumstances, Dyea was practically in American territory at all events, in possession of the Americans

These and other such statements resurrected by the Americans had a decidedly weakening effect on the Canadian case. A reasonable summary of the issue would appear to be that the British and Canadians were right, at least for the period after about 1386, in maintaining that they had raised questions about the <u>lisibre</u> and advanced views regarding it contrary to the American view, and they were also right in insisting that they had made knows these views to American officialdom. On the other hand the Americans were right in maintaining that all evidence pointed to general and official british and Canadian acceptance of the unbroken <u>lisibre</u> for about pinty years after the 1825 treaty, and that although they had been rade aware of contrary views in recent years, they had not received them in formal and official fashion until 1899. On this particular matter, undoubtedly, the Americans had on the whole by far the better of the argument.

As the oral arguments proceeded the irreconcilable differences of opinion within the tribunal itself became increasingly apparent. It was widely assured that in all probability the three American members would vote solidly in favor of American claims, while the two Canadians would likewise vote in favor of Canada's claims. This would mean that the question would be decided by a four to two majority in favor of the United States, or left unsettled by a three to three tie, depending upon the decisions made by Lord Alverstone. He was thus not only the president of the tribunal, but also the central figure in the manoeuvrings and negotiations which went on behind the scenes, and which were directed mainly towards winning his vote.

President Roosevelt's crude efforts to dictate the course of action the American members of the tribunal should follow, and to browbeat the British government, have already been noted. He continued in this vein during the oral arguments, and on October 3 and 5 wrote letters to Root and Lodge respectively, remarking in the one to Lodge, "The plain fact is that the British have no case whatsoever Rather than give up any essential, we should accept a disagreement We must not weaken on the points that are of serious importance."211 Secretary Hay, although trying hard to keep the president within bounds, 212 also sent communiqués to Henry White and Ambassador Choate at the embassy in London, to firm up their resolution on the major issue and to instruct them regarding American procedure. On September 20 he wrote a letter to White, hoping that its contents "might indiscreetly percolate through to Balfour, "213 and telling him in categorical terms that the disputed territory in the coastal strip was American, and that if the tribunal failed to decide the question the United States would not submit it to adjudication

- 56 -

•• 57

again but would simply continue to hold the land.²¹⁴ On October 16 he sent word to Choate, in response to the ambassador's request for instructions, that if the tribunal granted the unbroken coastal strip to the United States the president would accept a decision favorable to the other side on the Portland Canal.²¹⁵ The three American commissioners kept in close contact with one another and also maintained a close liaison with Choate and White at the embassy, so that they all presented a united American front; while Lodge in particular sent frequent communiqués to Roosevelt to keep him informed as to how the case was developing.²¹⁶ Henry White observed afterwards that on the occasions when it was necessary to convey some delicate intimations to Lord Alverstone about the stand he should take, "it was always Cabot who was deputed to do it. He has shown great tact and considerable diplomacy throughout."217 Other accounts, including Lodge's own, do little to dispel the impression that he had an active and influential role in behind-the-scenes proceedings. 218 October 2, having become very worried about the way the oral arguments were proceeding, he wrote anxiously to White, asking him to let Prime Minister Balfour know how serious the situation had become, and suggesting that he try to get Balfour to speak or write to Alverstone in the following vein, "We know you are going to decide this question impartially on the law and facts. We, of course, should not think of seeking to influence your opinions on any point. But it seems right that you should know that a failure to reach a decision would be most unfortunate "219 On the same day Root also wrote to White suggesting that he see Balfour, and although he should avoid saying anything to the prime minister that "might be

- 57 -

misconstrued as being in the nature of a threat" yet "the Foreign Office should know how serious the consequences of disagreement must necessarily be²²⁰ White spent the following weekend at Balfour's country estate, and in a long conversation on October 4 the prime minister said that he attached far more importance to the agreement of the tribunal than to any other current problem, and added that he would consider what he would do. Two days afterwards his confidential secretary told White that he had seen Alverstone twice.²²¹

On October 9, the day after the tribunal heard the last of the oral arguments, Lodge and Balfour had a meeting at White's home, in which both spoke of their extreme anxiety over the consequences of failure to reach a settlement.²²² And on October 14, when it appeared that the six commissioners were deadlocked, Choate had an interview with Lord Lansdowne, in which he pressed very strongly Roosevelt's views upon the foreign secretary, and left satisfied that he and Balfour would emphasize to Alverstone the need for a settlement. According to his account he and Lansdowne made the amazing agreement that if the commissioners failed to settle the question of the boundary line they would undertake to do it themselves.²²³

The foregoing shows the nature and extent of American pressure with sufficient clarity. What about Canadian? From the start it seemed apparent, at least in the American view, that the Canadians would adhere unitedly and stubbornly to their own contention, and would use all possible means to avoid defeat. Lodge wrote to Roosevelt that the Canadians were so "perfectly stupid" that they could not see that "a disagreement deprives them of their only chance to get out of the matter creditably";^{22/4} and in his later recollections he remarked that "the two Canadian representatives would yield absolutely nothing on any point" and "there was no possibility of any agreement whatever between the Canadians, who would assent to nothing, and the American commissioners."²²⁵

59

-58-

-----59

These reports emanated from American sources, of course, and it is conceivable that they could have been distorted, or exaggerated, or inaccurate, in some degree. But in the final states, if not before, Canadian pressure from high political authorities became as blatant and uninhibited as American. On October 7 Sifton cabled Laurier from London:

> I think that Chief Justice intends to join Americans deciding in such a way as to defeat us on every point. We all think that Chief Justice's intentions are unjustifiable, and due to predetermination to avoid trouble with United States. Jetté and Aylesworth are much exasperated, and considering withdrawing from Commission.²³⁰

Laurier replied:

Our Commissioners must not withdraw. If they cannot get our full rights let them put up a bitter fight for our contention on Portland Canal, which is beyond doubt: that point must be decided in Canada's favour. Shame Chief Justice and carry that point. If we are thrown over by Chief Justice, he will give the last blow to British diplomacy in Canada. He should be plainly told this by our Commissioners.231

Any assumption or recognition here of impartiality or judiciality on the part of the Canadian commissioners would be difficult to detect. The

.... 60

same tendency to identify them with the Canadian point of view, and to instruct them, is evident in a later exchange between the same two leaders. On October 17, after the tribunal had made its decisions but before the award had been made public, Sifton sent another cable to Laurier.

> Chief Justice has agreed with American Commissioners. Their decision will be to give us Wales and Pearse Islands, but give Americans two islands alongside, namely, Kanaghannut and Sitklan which command entrance to canal and destroy strategic value Wales and Pearse. Remainder of line substantially as contended for by Americans, except that it follows watershed at White Pass and Chilkoot. Our Commissioners strongly dissent. Decision likely to be Tuesday next. I regard it as wholly indefensible. What is your view? Course of discussion between Commissioners has greatly exasperated our Commissioners who consider matter as prearranged.

Laurier replied by cable the following day:

Concession to Americans of Managhannut and Sitklan cannot be justified on any consideration of treaty. It is one of those concessions which have made British diplomacy odious to Canadian people, and it will have most lamantable effect. Our Commissioners ought to protest in most vigorous terms.²³²

The Canadian commissioners did protest, publicly, "in most vigorous terms," but how much Laurier's message might have had to do with their protest is uncertain.

Thus Lord Alverstone, the key figure in proceedings, was under severe and conflicting pressures from literally all sides - from the American and Canadian members of the tribunal itself, from a variety of external American and Canadian influences including politicians and newspapers, and from his own government. In the circumstances it would have been almost miraculous if he had not reacted to the stresses and strains in some fashion. Mevertheless his conduct of the oral arguments themselves appears to have been consistently impartial, open-minded, courteous, and capable; and anyone reading the lengthy record of the hearings cannot help but be impressed by the quality of his performance. The charge which has been most frequently levelled against him

••• 61

is that he permitted himself to become wrapped up in the bargaining, manoeuvring, and wheeling and dealing that went on behind the scenes, and that he abandoned his assigned role as impartial judge to become a sort of unpire or conciliator between two quarrelling groups, with the purpose of securing a negotiated or compromise agreement rather than rendering his own judicial decision. A leading Canadian commentator has said that he was revealed "not as the inflexible judge but as the adroit and pliable adjuster of difficulties."²³³ The evidence certainly gives some support to the accusation, but, giving full consideration to the situation he found himself in, it is plain that Lord Alverstone was more sinned against than sinning.

- 61 -

On September 13, shortly before the oral arguments began, Alverstone asked Joseph Pope confidentially if he "thought Canada would be satisfied if we could get Wales and Pearse Islands and a mountain line. I said that I feared not. He asked which would they prefer - that or an absolute draw -3 and 3 all round. I said I thought the latter. Personally I would greatly prefer the former, which I thought was all we could expect, but I added people were as unreasonable in Canada as elsewhere and that the inlets were the question." This conversation occurred during a weekend visit, and afterwards Pope wrote of it, "The position, at times, was most embarrassing, and Lord Alverstone very improperly took advantage of old personal friendship to put to me questions he should not have asked I found when I got back to town that Lord Alverstone had been talking to others besides myself, and that his views as to the ownership of the heads of inlets were more or less known."²³⁴

Senator Lodge said in his <u>Hemoir</u> that Alverstone told him on the first day of the oral arguments, "Of course the oral arguments may entirely change my views, but on the cases as presented to us by the agents, Canada has

 \bullet^{\bigcirc}

no case You understand that this is entirely subject to change, which may come from hearing the oral arguments."²³⁵ Henry White wrote to Secretary Hay on September 19 that "Alverstone is getting daily into closer personal touch with Cabot and Root and has already spoken quite freely to them" and "There seems to be unanimity in thinking the Canadians have a good case upon the Portland Canal or dannel, and Alverstone has intimated that he is with us on the main question."²³⁶ On the same day he wrote a similar message to President Roosevelt.²³⁷ The frequent communiqués of Lodge suggest the same willingness on the part of Alverstone to unburden himself and to negotiate. On September 24 Lodge wrote to Roosevelt that Alverstone had told him he felt bound to

> hold that the line goes round the heads of the inlets, which is, of course, the main contention. He takes very decisively the British view on the Portland Canal. He wants to answer question 7, however, by picking out a series of mountains which will reduce the strip running around the heads of all the inlets to as narrow bounds as possible, his idea being, I presume, to try to let the Canadians down as easily as possible in this way, after having decided against them on the main point238

On October 2 Lodge reported to White that Alverstone had told him he was "nearer than ever to our view of question 7, while he is as firm as ever on his main contention of the line going round the head of the inlets which is involved in the reply to question 5"²³⁹

It is quite understandable that the members of the tribunal would exchange opinions among themselves, but all the same one gets the impression of a good deal of loose and uninhibited communication on Alverstone's part, which is difficult to reconcile with his own claim, in a cable to Laurier on October 13, of complete circumspection and silence in the matter. On October 12 Mr. A.C. Bell of Pictou asked in the House of Commons in Ottawa for information about a report in the press that a majority of the Alaska

••• 63

- 62

commission were about to give judgment against the Canadian contention, and that "It is understood that Great Britain's representative on the commission, Lord Alverstone, has privately intimated to diplomatic and colonial office officials that he is convinced that a stronger case is made out by the United States, and that he intends to give judgment 240 accordingly." A cable was promptly sent to London, and on October 13 Laurier read Alverstone's reply in the Commons: "There is not the slightest foundation for statement attributed to me I have made no communication of any kind to any diplomatic or colonial officials, or to any person respecting the case. The report is an absolute fabrication."²⁴¹

Interestingly enough, Mr. Borden asked on October 12 about a somewhat similar indiscretion attributed to Mr. Aylesworth, but Laurier declined to give any credence to the report and apparently no inquiry was made. Neither, apparently, did Aylesworth issue any denial.²⁴²

The six members of the tribunal carried on their deliberations after the oral arguments ended on October 3, in the midst of all this speculation, rumor, pressure, and intrigue, and obviously contributed a good deal themselves to the general atmosphere of anxiety and uncertainty. By October 17 the main decisions had been made, and as noted Sifton sent word of them to Laurier by cable. On October 20 the award was formally pronounced, the substantive part of it being as follows:

In answer to the 1st question -

The Tribunal unanimously agrees that the point of commencement of the line is Cape Muzon.

In answer to the 2nd question -

The Tribunal unanimously agrees that the Portland Channel is the channel which runs from about 55056' north latitude, and passes to the north of Pearse and Wales Islands.

A majority of the Tribunal, that is to say, Lord Alverstone, Mr. Root, Mr. Lodge, and Mr. Turner, decides that the

...64

- 63

Portland Channel, after passing to the north of Wales Island, is the channel between Wales Island and Sitklan Island, called Tongass Channel. The Portland Channel above mentioned is marked throughout its length by a dotted red line from the point B to the point marked C on the map signed in duplicate by the Members of the Tribunal at the time of signing their decision.

In answer to the 3rd question -

A majority of the Tribunal, that is to say, Lord Alverstone, Mr. Root, Mr. Lodge, and Mr. Turner, decides that the course of the line from the point of commencement to the entrance to Portland Channel is the line marked AB in red on the aforesaid map.

In answer to the 4th question -

A majority of the Tribunal, that is to say, Lord Alverstone, Mr. Root, Mr. Lodge, and Mr. Turner, decides that the point to which the line is to be drawn from the head of the Portland Channel is the point on the 56th parallel of latitude marked D on the aforesaid map, and the course which the line should follow is drawn from C to D on the aforesaid map.

In answer to the 5th question -

A majority of the Tribunal, that is to say, Lord Alverstone, Mr. Root, Mr. Lodge, and Mr. Turner, decides that the answer to the above question is in the affirmative.

Question 5 having been answered in the affirmative, question 6 requires no answer.

In answer to the 7th question -

A majority of the Tribunal, that is to say, Lord Alverstone, Mr. Noot, Mr. Lodge, and Mr. Turner, decides that the mountains marked S on the aforesaid map are the mountains referred to as situated parallel to the coast on that part of the coast where such mountains marked S are situated, and that between the points marked P (mountain marked S, 5,000) on the north, and the point marked T (mountain marked S, 7,950), in the absence of further survey, the evidence is not sufficient to enable the Tribunal to say which are the mountains parallel to the coast within the meaning of the Treaty. $\frac{243}{2}$

In essence the award amounted to this. The six commissioners accepted unanimously the point of commencement that both sides had argued for in Question 1, there being no sericus controversy here. They also

....65

accepted unanimously the British contention for Portland Channel, through most of its length, and for Pearse and Males Islands, in Question 2, this involving a rejection by the three American commissioners of the American claim. In all other cases Lord Alverstone joined with the three Americans to outvote the two Canadians. The answers to Questions 3 and 7 did not give decisive victory to either side and might be termed compromises. Those to what was left of Question 2 (i.e., the outlet of Portland Channel and the ownership of Sitklan and Kannaghunut Islands) and to Questions L_0 , f_0 , and f_0 constituted clear-cut American victories.

Aylesworth and Jetté were so displeased with the outcome of the tribunal, and especially with what they regarded as the non-judicial division of the four islands at the entrance of Portland Channel and selection of the mountain line, that they refused to sign the award. They also wrote strongly-worded dissenting opinions, and issued public statements justifying their stand. Alverstone and the American commissioners also wrote their own opinions, Alverstone individually, the Americans as a group.

Aylesworth was bitterly critical of Lord Alverstone for his abandonment of his earlier view, which he had expressed in a memorandum, that the British contention regarding Portland Channel was entirely correct and the four disputed islands should thus all be Canadian, and for his acceptance of the American demand that Tongass Passage should be named the entrance of Portland Channel, thus making Sitklan and Kannaghunut Islands American territory. This, Aylesworth said, "is no decision upon judicial principles; it is a ware comprovise dividing the field between the two contestants nothing hoss than a grotesque travesty of justice."^{21,4} He disputed also the caparity decisions on Questions 5, 6, and 7. In his comments he

...66

_ 65 .

adhered rigidly to the Canadian claims that (1) the 1825 convention had not been designed to give Russia a continuous strip of coast on the mainland (2) the strip should be measured from the general direction of the mainland coast and thus would be broken by the inlets, and (3) the mountain line should run along the tops of the mountains nearest the sea.

Jetta's opinion consisted largely of lengthy and rather pointless repetition of the 1025 treaty, the convention of January 24, 1903, the arguments of the two sides, and the award. In essence, however, he took essentially the same stand on the specific questions as Aylesworth. Regarding the rejority decision to divide the four islands, he found that wit was totally unsupported either by argument or authority, and was, moreover, illogical. $m^{24/5}$ On Question 7 he observed correctly that the decision of the majority to choose certain mountains was adverse to the American contention that the treaty called for a continuous chain of mountains and that no such chain was identifiable. However, he could not accept the arbitrary choice of a mountain line which "although it does not concede all the territory they claimed to the United States, nevertheless deprives Canada of the greater part of that to which she was entitled. $m^{24/6}$

The American convissioners where joint opinions on the second and fifth questions. On Juestion 2 they explained their rejection of both the American contention that Portland Channel lay south of all four disputed islands and the British that it lay north of them, and their opting for Tongass Passage as the "true entrance" of Portland Channel, so that the islands were divided. Their explanation followed essentially the line of reasoning that Senator Turner had indicated in his remarks before the tribunal.²⁴⁷ In accounting for their acceptance of the American argument on the fifth question, i.e. that the 1425 treaty conceded a continuous Russian mainland

...67

_66 .

strip running around the heads of the inlets, they did little more than reiterate the main points made by the American side during the case, with emphasis upon the factors of original understanding and long, unchallenged possession. 248

- .(7) -

The two opinions written by Lord Alverstone were also concerned with the second and fifth questions. He reached the same conclusions as the American commissioners, but his written comments suggest a different line of thought in each case. His approach to the second question is in fact difficult to detect, if one has only his written opinion for guidance. In the fifth it is clear that while he concurred with the Americans in his emphasis upon the importance of the original intent of the 1825 treaty, he was much less impressed than they were with the significance of such things as subsequent actions and mapmakers' interpretations.^{24,9}

However, it was Alverstone's changed decision on Portland Channel and the four islands, and his questionable behavior in connection with this change, which more than anything else provoked Canadian resentment and caused the bitter aftermath that followed. During the course of the oral arguments he had made no secret of his conviction that the British contention regarding Fortland Channel was the correct one and thus the four islands should be Canadian; and his memorandum on the subject, which he apparently read to the other commissioners on October 12,²⁵⁰ embodied this view. And yet, when the vote was taken, he joined with the three Americans to identify Tongass Passage as the entrance of Portland Channel, thus conceding the two small, outer islands to the United States. The usual explanation for this odd turnabout is that the American commissioners, finding the American argument on Fortland Channel untenable and Alverstone stubbornly determined to deny

...69

them as wide a <u>lisière</u> as they wanted, demanded the two outer islands as compensation, and Alverstone's surrender on this point gave the resulting compromise arrangement. He wrote a memorandum afterwards in which he said that one of the American commissioners told him that if the islands were not divided they would not sign the award, and he defended his action on grounds that it was necessary and the two tiny islands were of no value anyway.²⁵¹

Alverstone was subjected to severe public criticism for his compromises on the four islands and the mountain line, by the two Canadian commissioners and by many senior Canadian officials including Sifton and Laurier. Aylesworth and Jetté took the extraordinary step of issuing a public statement criticizing the award and justifying their refusal to sign it, in which they said:

> We do not consider the finding of the tribunal as to the islands at the entrance of Portland Channel or as to the mountain line a judicial one, and we have therefore declined to be parties to the award We have been compelled to witness the sacrifice of the interests of Canada, powerless to prevent it, though satisfied that the course the majority determined to pursue in respect to the matters above specially referred to, ignored the just rights of Canada.²⁵²

Hurt and angered by the storm of criticism that descended upon him, in which the Canadian press enthusiastically joined, Alverstone wrote letters to Jetté, Aylesworth, Laurier and Sifton in which he defended the decisions he had made. The replies he received showed their rejection of his attempts at self-justification, and when Laurier expressed frankly his view that the decision on Portland Channel and the two islands could not be supported on judicial grounds, Alverstone wrote back, "I desire to state most emphatically that the decisions, whether they were right or wrong, were judicial and founded on no other considerations. I alone am responsible for them...."²⁵³ He also commented publicly on the matter in a speech at a dinner in London: "If when

... 69

any kind of arbitration is set up they don't want a decision based on the law and the evidence, they must not put a British judge on the commission."²⁵⁴ In his memoirs published some years afterwards he commented in a general way upon the case and still defended his impartiality:

> I came to the conclusion that I could not support the main contention of Canada as regarded the boundary, and acting purely in a judicial capacity, I was under the painful necessity of differing from my two Canadian colleagues I only came to this decision with the greatest reluctance, and nothing but a sense of my duty to my position influenced me. I mention this because my conduct in giving this decision was the subject of violent and unjust criticism on the part of some Canadians²⁵⁵

In spite of all Alverstone's protests it seems beyond doubt that the decision on Portland Channel and the islands was a last-minute compromise, and that he made it in the face of severe pressure from the American commissioners and perhaps from his own government. A few years afterwards J.S. Ewart, in a viciously worded article which according to one leading commentator has been considered "a classic work of legal reconstruction," 255 put forward a strong argument that the opinion Alverstone ultimately filed espousing a division of the islands was in reality his earlier opinion advocating the award of all four to Canada, but slightly and illogically revised and generally inconsistent with the new conclusion. Evart's basic argument ran thus: "With the change of one word in one clause; the omission of two words in another clause; and the interjection of one whole clause, this second judgment of Lord Alverstone is really his first judgment."257 In spite of the vitriolic and polemical style of the article, Evart's argument, which he set forth in minute detail, certainly had a ring of authenticity. It was shown to be essentially sound in 1914 when F.C. Made, one of the Canadian counsel in the case, published, for the first time according to his own claim, Alverstone's carlier opinion, which conformed essentially to the reconstruction Event had made. 255 Ewart

. . .70

- 69 -

Ó

also charged, recalling a comment in Aylesworth's opinion,²⁵⁹ that in identifying Portland Channel in his second judgment Alverstone had at first written, "The channel which runs to the north of ... the islands of Sitklan and Kannaghunut and issues into the Pacific between Males and Sitklan Islands," and that he had been permitted to eliminate the words "Sitklan and Kannaghunut" so that his award conformed with his second decision and with geographical possibility.²⁶⁰ To reiterate, then, it seems beyond dispute that the opinion Alverstone finally gave was a hasty last-minute compromise, made in the face of severe pressure. There remains the possibility, of course, that it also represented a genuine change of view on his part, and thus could have been based upon judicial considerations.

This brings up again the provocative question posed by Senator Turner during the oral arguments, as to whether Captain Vancouver, when naming Portland Channel, considered its opening to be the passage north of Kannaghunut and Sitklan Islands, out of which he sailed, or Tongass Passage between Sitklan and Wales Islands, which he saw but did not sail through when leaving Portland Channel.²⁶¹ The question appeared to embarrass both Sir Robert Finlay and Sir Edward Carson, who had obvious difficulty finding a satisfactory answer. Turner suggested that although it was quite clear Vancouver had gone out through the northern channel, there was no conclusive evidence as to which route he had taken on his return trip, and it was on the return trip that the name was given. He had not chosen the northern channel of his outward trip because it was the better one, but simply because of the direction he wanted to take, and in fact Tongase Passage was breader, clearer, and more navigable than the other one. The cleatent of the wight also have favored his being opposite

...71

Tongass Passage when the channel was identified. Turner was thus able to cast at least a measure of doubt upon the British contention for the entrance of Portland Channel, and in the final decision, of course, the majority opted for Tongass Passage.

The matter is of some importance, because it was the choice of Tongass Passage that gave Mr. Aylesworth his specific reason, according to his own statement, for refusing to sign the award. In his dissenting opinion he wrote, "It is a line of boundary which was never so much as suggested in the written Case of the United States, or by Counsel, during the oral argument before us. No intelligible reason for selecting it has been given in my hearing. No Memorandum in support of it has been presented by any member of the Tribunal " In a technical way he may have been right, since the suggestion was put forward by a member of the Tribunal rather than of Counsel, and orally rather than on paper, but otherwise the evidence is against him. Further on he continued, "The sole question presented to us for decision on this branch of the case was whether the Portland Channel of the Treaty lay north of the four islands or south of the four, and untilto-day it has been uniformly admitted by everybody that all four of these islands belonged, all together, either to Creat Britain or to the United States." Obviously both parts of this statement are incorrect. This was not the question presented to the Tribunal, as a glance at the treaty will show. The precise wording of the question was simply, "That channel is the Portland Channel?" And Aylesworth's concept of the possible alternative answers had obviously not been "uniformly admitted by everybody." It is difficult to understand how he could have made the above statements, because he was present and made comments on both occasions when Turner raised the issue. (See his Opinion in the case proceedings, pp. 949,950, 955). Regrettably, Aylosworth's view of this aspect of the case has been widely

- 7ļ.

....72

and uncritically accepted by many Canadian writers. James Mhite, for example, wrote in his Boundary Disputes and Treatics (p.940), ".... there was no evidence presented by either nation, nor can any be found, that would indicate that Portland Channel was ever considered as passing between Sitklan and Wales Islands, as decided by the tribunal." Even Sir Joseph Pope, who was at the tribunal, took no note of Turner's suggestion: "At no stage of the proceedings was such a claim ever put forward by the American counsel. Nobody on either side ever suggested such a thing as a division of these four islands."²⁶² Ewart in his categorical fashion stated that Alverstone agreed to locate the channel entrance "at a place for which there was not a tittle of evidence, which the Americans had never claimed, and in favor of which American counsel had not advanced a single argument Division was never thought of or suggested by anybody until the compromise was agreed to."263 However, after remarking elsewhere, "until that moment there had not been a suggestion that the line could possibly run anywhere but north or south of all four islands," Evert adds the footnote, "Mir. Turner's interpolations at pages 77 to 79 do not affect the correctness of this assertion," and thus, having discovered the evidence that destroyed the point he was trying to establish, blithely chose to ignore it. 264 May the Canadians at the tribunal, and especially Aylesworth, failed to give due consideration to this evidence in their savage criticism of this part of the award is a question, but their failure to do so undoubtedly had an unfortunate effect, because it gave rise to a popular Canadian folk-tradition about the division of the islands which is not entirely warranted by the facts.

In time it came to be realized that the importance which both sides then ascribed to Sitklan and Kannaghunut Islands was wholly imaginary,

••• 73

and that in fact the two islands are practically valueless, strate is ally and otherwise. In his opinion Aylesworth described them as being Bof the utnost consequence, for they lie directly opposite to, and command the entrance to, the very important harbour of Port Shapson, British Columbia, 4255 which was then planned as the western terminus of the Grand Trunk Pacific Railway. Others took a similar view. As events transpired, however, the railway was diverted to Prince Rupert, the United States did not fortify the islands, and practically nothing happened to disturb their customary tranquillity, isolation, and insignificance. As a matter of fact word had been sent from Washington that the British contention as to Portland Channel could be conceded, 266 and it would thus appear that in demanding the two outer islands the American commissioners were acting on their own. All told, the furor over Sitklan and Kannaghunut constitutes about the sillest aspect of the entire case, and it is a question who behaved the more discreditably in the affair - the American commissioners for insisting upon having them, or the Canadian commissioners for raising such an outcry over not getting them.

The objections of the Canadian commissioners to the majority's decision fixing the mountain line were much more solidly grounded, and it is unfortunate that they did not concentrate more exclusively upon this aspect of the award. The selection of particular mountain peaks was necessarily quite arbitrary, and any number of alternatives could easily have been found. If the majority had stated frankly that in the absence of adequate information their aim was simply to make as equitable and just a placing of the line as was possible in the circumstances their decision might have been less objectionable, but their categorical assertion that the mountains they chose were "the mountains referred to as situated parallel to the coast" ²⁶⁷

...74

was sheer effrontery, and the fact that they could not complete their own line suggests strongly that the inadequacy of their knowledge about the part they could not locate extended in reality to the part they did locate. The line they chose made an almost equal division of the disputed territory between the Canadian and the American claims, but there would appear to be strong grounds for holding that a just division would have given Canada considerably more. I.e., granting that the strip was intended to be unbroken, it is also clear that it was intended to be narrow, and the best evidence of this is that when the Russians objected to the British proposal for a boundary following the base of the coast mountains because it might go right down to water's edge, they themselves proposed as a corrective a line following the tops of these same mountains.²⁶⁰ As Sir Robert Finlay said in his argument, "You start from the margin of the sea, you go up to the summit of the mountains, and there you have got your <u>lisière</u>."²⁶⁹

Considering all the issues disputed during the case, about the most certain thing is that the convention of 1325 was intended to give Russia an unbroken strip of mainland coast, and that, in consequence, Question 5 as put to the tribunal required a positive answer. And it is here, regrettably, that the performance of the two Canadian commissioners becomes most questionable. Virtually all other matters before the tribunal were genuine issues that required settlement, including the beginning point of the boundary line, the identity of Portland Channel, the course of the line from the beginning point to the entrance of Portland Channel and from the head of Portland Channel to the 56th parallel, the existence and location of the mountain range in the treaty, and the breadth and exact delimitation of the <u>lisière</u>. Unfortunately most of them did not lend themselves to settlement in strictly judicial terms.

...75

- 74 -

But the matter of the unbroken coastal strip was not in reality a legitimate issue, and it would probably have been better if it had not been permitted to assume the status of one. The background of the case shows clearly that President Roosevelt was right in his contention that this was a trumped-up claim on Canada's part, and if, in line with his view that it was not justiciable, he had refused to let it go before the tribunal, he would have given it no more than the treatment it deserved. This in no way excuses his behavior after he had agreed to let it become part of the arbitration, but that is another matter.

The genesis of the "coast doctrine" upon which Canada relied is not in itself surprising, since in any such situation a General Cameron is likely to make his appearance, bring forth an idea that seems to fit the needs of the moment, and give it an aura of substance and legitimacy. What is truly remarkable, however, is the manner in which this peculiar notion percented and infected thought, judgment, and policy in the higher echolons of Canadian officialdon and government, from G.H. Dauson right through to Clifford Sifton, until it became official in every sense of the word. Equally remarkable is the fact that although it was trumpeted loudly in public by leading figures, in private many of them were willing to concode that it lacked validity. There see 3 to be little doubt that laurier and Joseph Pope, 271 among others, realized that the Canadian claim to the inlets was invalid in a legal sense, and that responsible British officials took the same view. The invalidity of the Canadian contention has also been generally recognized by qualified Canadian authorities who have since written on the subject, although some seen to have made this admission more or less

• • • 76

as an afterthought, following the familiar complaints about how badly Canada was treated. It is also worth reiterating, while speaking of aspects of the case which seem incomprehensible today, that the American 4.4. Dall had pointed unerringly to some of the major flaws in Cameron's theory in his discussions with Dr. Dawson in 1860, and the details of these discussions were well known to the Canadian government. If more attention had been paid to his arguments then, a good deal of unnecessary trouble might have been avoided.

H.C. Classen, in his recent study of the subject, makes the following penetrating comment on the issue of the coastal strip, and in so doing shows effectively the foolishness of the Canadian claim:

.... there is no doubt whatever that the United States was right when it claimed that the treaty had conceded to Russia, and thus to the United States, an unbroken strip of mainland coast from the mouth of Portland Channel to the Lalst meridian. When the treaty-makers of 1025 spoke of "sinuosities of the coast" they meant just that; and when they spoke of the "coast" they meant the physical coast and not the abstract, artificial construct of the Canadian claim

To imply, as the Canadian claim did, that the map-makers had for over sixty years misinterpreted the Treaty of 1.25 without being corrected by anyone; that Russia had bargained so tenationally for the longest possible mainlend strip only to leave in the hands of Britain every desirable harbour on that coast and to content itself with the useless promontories; that the Hudson's Bay Company expedition of 1834 was prepared laboriously to work its way up the Stikine in open boats lowered from the <u>Dryad</u> when the ship could have sailed freely up any inlet into British territory; that the treaty would make a special point of conceding to Britain the right to navigate the rivers without mentioning the "territorial" imlets - all this deserves only one description: it was absurd.272

Yet this is the interpretation of the treaty that the two Canadian commissioners, "sitting judicially, and sworn to so determine and answer the questions submitted,"²⁷³ and with all the ascertainable facts before them, decided should be validated, when they refused to join the majority in answering "Yes" to Question 5. And this was by long odds the most important

...77

• C

issue before the tribunal. Is it not in order to ask, then, how impartial, in actual fact, were our "impartial jurists of repute"? Or, if they meant to be impartial, how reputable was their judgment?

The same question may be pursued regarding their over-all performance in the case and the award. The popular Canadian tradition has been that the American commissioners, under instructions from President Roosevelt, upheld the American claims with utwost rigidity from beginning to end, that Lord Alverstone thought only of a settlement and thus had no firm principles or views to uphold, and that the Canadian commissioners were the only ones to look at the case with firmly judicial and impartial eyes. The truth of the matter is considerably different. Lord Alverstone was undoubtedly the most willing to compromise, but he also had the soundest and most impartial judicial appreciation of the case, and in fact the final award was not greatly at variance with his frequently expressed opinion as to what it cught to be. President Roosevelt had told the American commissioners that there should be no yielding on the principle of the lisière, as we have seen, but this was a view they should have taken on purely judicial grounds anyway, and otherwise he, and they, even though stubbornly pro-American in their attitude, seem to have taken the posture that the remaining issues were open for adjudication. The key point here is that of all the questions in dispute only about two, in particular the identity of the upper part of Portland Channel and the existence of the unbroken listère, could be answered judicially and at the same time decisively. Otherwise, as the oral arguments clearly demonstrated, information was so imprecise and incomplete that clear-cut judicial answers were impossible. That being the case, the only approach the tribunal could take to reach a decision, if it was to make one, was to search for the best answers that could be found in the existing circumstances, paying due head to all relevant

...78

facts and evidence; and this in turn might make inevitable certain elements of concession and compromise. The only alternative was to hand the dispute back to the respective governments, for settlement at political or diplomatic level. The tribunal could hardly have been blaned if it had done this, and it may well be consurable in some respects for not having done so. Looking at the award as given, however, the American commissioners in the end did concede a good deal, either by conviction or by compromise, on the issues concerning the identity of Portland Channel (Question 2), the line to Portland Channel (Question 3), the existence of a mountain line (Question 7), and the ten marine leagues and the width of the coastal strip (Questions 5 and 7). On the other hand the Canadian commissioners yielded not one jet or tittle of the Canadian claims, but rather clung inflexibly to the Canadian case throughout, as if they were impervious to argument, evidence, or reason. Their refusal to compromise on judicial principle does them credit, insofar as this really accounts for their stand; but otherwise their stiff-necked, narrow-minded identification of a fair judgment with Canadian interests says little for their impartiality, or judicial perception, or both.

There was plenty of irresponsible and threatening talk on both sides of the 49th parallel during the affair, in both official and unofficial circles, and here again the Canadian tradition of self-righteousness is somewhat at variance with the facts. American intransigence, greed, belligerence, and bluff, insofar as they made themselves evident, were on the whole pretty well matched by Canadian, the major difference being that the United States was in a position to carry out its threats, and Canada was not. This feature, real and dangerous at the time, was often discounted or ignored by anary Canadians, witness Mr. S.E. Gourley of Colchester in the House of Commons in February 1902:

•••79

What we want now is a full discussion in this House so that this ministry will know that the time has come when if they sacrifice one foot of Canada soil we will hang them as high as Haman. If it is necessary to fight the Yankees we will fight them within twenty-four hours, and after six months we will capture their capital and annex their country to Canada.274

When news of the award came the same speaker lectured the House again in the same vein, and had a little help:

.... We are not a weak colony. Six millions of free people would heat the United States single-handed in the contest Mr. Hughes (Victoria). We beat them in 1812, when they were relatively forty times as populous as they are now. Mr. Gourley. Of course. And we could do it again.²⁷⁵

Perhaps, in retrospect, we should thank a beneficent Providence for the much-maligned Lord Alverstone.

Prime Minister Laurier, although expressing disappointment in the outcome of the case, was more concerned about the root problem of Canada's relationship with the Mother Country, and her need for a greater measure of independence in foreign affairs:

> I have often regretted also that we have not in our own hands the treaty-making power, which would enable us to dispose of our own affairs But we have no such power, our hands are tied to a large extent owing to the fact of our connection which has its benefits, but which has also its disadvantages

> It is important that we should ask the British parliament for more extensive power, so that if ever we have to deal with matters of a similar nature again we shall deal with them in our own way, in our own fashion, according to the best light that we have.275

However, it was Henri Bourassa, who had been connected with the joint high commission in 1098 and had obviously made himself familiar with the historical background of the dispute, who in an able summary reduced the case to its most basic features and set them before the House:

.... I think no other conclusion can be drawn by any unbiased nind than that it was clearly the intention of the parties that the strip of land should be uninterrupted, and that Great Britain would not have any right whatever to the inlets that penetrated the coast

Much has been said about the importance of these two little islands, Kannaghunut and Sitklan. As far as their intrinsic value is concerned, I think every body will agree that they are of no value whatever. To speak of their strategic value is to my mind going a little beyond the mark.²⁷⁷

Regarding the substance of the entire award, Canada might fairly have received somewhat more - perhaps the two tiny islands, certainly a larger share of the disputed lisière, possibly, because of what has been called a slip on Lord Alverstone's part, a little more territory in the Chilkat River region. It has been alleged that in drawing the boundary here Alverstone overlooked the modus vivendi line of 1899, and that the American commissioners conveniently neglected to draw his attention to it. However, the modus vivendi line was clearly understood to be provisional only, and since the commissioners were attempting to place the line along mountain tops it is unlikely that Alverstone's oversight, if it was that, would have made any difference. In any case, all these additions would not have given Canada what she really wanted, i.e., an outlet, or some outlets, to salt water. Her counsel at the tribunal, and especially Sir Robert Finlay and Sir Edward Carson, did a magnificent job of presenting her case for the inlets, untenable as it was, in the most favourable light; but it was a hopeless task, and the only way she might have gained the desired access to tidal water would have been through a diplomatic arrangement of the sort that failed to materialize in 1899. It might have been much better if she had sought, through negotiation, a reasonable modification of an existing but disadvantageous situation, instead of pinning her hopes stubbornly on a spurious legal case.

As a final correct, it is obvious now, and should have been obvious then, that Canada's real grievance could not justly be laid at the door of the United States for what had happened since 1367, but rather

....81

- 50 -

concerned what had happened long before. In other words, the real fly in the ointment was the treaty of 1825. Here Britain, interested mainly in securing Russia's withdraval from her extravagant pretensions in North Pacific waters, made the unnecessary concession on the mainland that led to all the trouble. Although the two were not logically related and should not have been associated, it is clear that Britain, anxious to gain the one, was not greatly disturbed about conceding the other, and thus let Russia make off with a large strip on the mainland to which she had no more claim than Britain had. If justice had been done Russia would have received no compensation whatever for abandoning her extreme maritime claims, and the Alaskan coast would have been a separate issue. Here the pretensions were about equal: Britain had no establishments within about two hundred miles on the mainland; Russia had only one real post on the adjacent islands; and noither had established any permanent presence whatever in what became the disputed lisière. Thus, so far as the coast was concerned, both were starting practically from nothing. The British concession was particularly deplorable because, in spite of Russian arguments to the contrary, British ownership of the mainland coast would not in itself have been ruinous to Russia's position on the islands, even if Russia had been clearly entitled to them. On the other hand Russia's deliberate purpose in seeking a coastal strip was to bar forever British access to salt water in the region, and the frustrating effect that this would ultimately have on British commerce and enterprise was obvious enough. Britain's abandonnent of the issue becomes the more incomprehensible, in view of the fact that she was in a favourable strategic position to make larger demands in the region, and to back them up if the need arose. It is rather ironic to reflect that if the Hunison's

- 81 -



Bay Company has had the initiative and foresight to establish even a single post on the upper Stildine River, in the years between 1821 and 1825, the entire outcome might have been changed. Ho doubt the dispatch of a ship or two from the many left idle after the end of the Hapoleonic Jars would have had an even more marked effect. Even without any such devices or threatening devices (which would not, of course, have been in any way exceptional in the diplomacy of the time), a British diplomatic stance as firm and uncompromising as the Russian would in all probability have brought about a result more favourable to Britain, and ultimately to Canada. Here, in truth, was the real nucleus of all the trouble over the Alaska boundary.

FOOTHOTES

- 83 -

1

H.H. Bancroft, History of Alaska, Vol.XXXIII in The Works of Hubert Howe Bancroft (San Francisco: A.L. Bancroft and Co., 1886), p.20.

2

Ъ

9

G.F. Müller, Voyages from Asia to America, trans. by T. Jefferys (London: T. Jefferys, 1764), esp. pp.4-14. Müller, a German historian who was attached to Bering's second expedition, discovered Dezhnev's original account of his expedition in the archives at Yakutsk in 1736. The actuality of Dezhnev's achievement, and the validity of Müller's interpretation of his story, have been strongly attacked, conspicuously in F.A. Golder, Eussian Expansion on the Pacific 1641-1850 (Cleveland: A.H. Clark Co., 1914), pp. 67-95. See <u>ibid.</u>, Appendices A and B, for Müller's account of Dezhnev's voyage and Dezhnev's own report. See also H.H. Bancroft, op. cit., pp.22-24; and T.E. Armstrong, Russian Settlement in the North (Cambridge: University Press, 1965), pp. 23-24. Both of these accept Dezhnev's report and Muller's interpretation of it.

F.A. Golder (ed.), Bering's Voyages, American Geographical Society Research Series No.'s 1 and 2 (gen. ed. W.L.G. Joerg), 2 vols. (New York: American Geographical Society, 1922, 1925). See also H.H. Bancroft, op.cit., pp. 35-98.

H.H. Bancroft, <u>op. cit.</u>, <u>passim</u>; C.L. Andrews, <u>The Story of Alaska</u> (Caldwell, Idaho: Caxton Printers Ltd., 1947); E. Gruening, <u>The State of</u> <u>Alaska</u> (New York: Random House, 1954); S.P. Krasheninnikov, <u>The History of</u> <u>Kamtschatka And the Kurilski Islands</u>, with the Countries Adjacent, trans. by J. Grieve (St. Petersburg, 1754; London, 1764; Chicago: Quadrangle Books, 1962); H.W. Clark, <u>History of Alaska</u> (New York: Macmillan Co., 1930); W. Coxe, <u>Account of the Russian Discoveries between Asia and America</u> (London: T. Cadell, 1787); W.H. Dall, "The Discovery and Exploration of Alaska", in C. Hart Merriam (ed.), <u>Alaska</u>, 2 vols. (London: J. Murray, 1902), II, 185-204.

See summaries of these expeditions in Fur Seal Arbitration, II, Part 1, 26-33, IV, 14-19; Alaska Boundary Tribunal, British Case, pp.6-13; also H.H. Bancroft, op. cit., passim; C.L. Andrews, op. cit., pp. 49-56.

The text of the ukase may be seen in Alaska Boundary Tribunal, Appendix to the Case of His Majesty's Government, I, 5-6; Fur Seal Arbitration, II, Appendix, 14-15; IV, 22-23; also H.H. Bancroft, op. cit., pp. 379-380. For a detailed treatment of the Russian American Company, with a strongly Marxist viewpoint, see S.B. Okun, The Russian-American Company, ed. by B.D. Grekov, trans. by C. Ginsburg (Cambridge: Harvard University Press, 1951).

Fur Seal Arbitration, IV, 21-22, 24-25, citing American State Papers, Foreign Relations, V, 461.



See Alaska Boundary Tribunal, Memorandum for Counsel, No. II, Various Documents Bearing on the Question of the Alaskan Boundary, pp. 20-30, esp. letters from Count Romanzoff to Harris (May 17, 1808), Daschkoff to Smith (Jan. 4, 1810), and Daschkoff to Smith (April 24, 1810).

British and Foreign State Papers (1821-1822), IX, 472-482; Alaska Boundary Tribunal, Appendix to the Case of His Majesty's Government, I, 7-14; ibid., Reports, Treaties, etc., pp. 136-142; ibid., Memorandum for Counsel, No. 11, Various Documents Bearing on the Question of the Alaska Boundary, pp. 7-11; Fur Seal Arbitration, II, Appendix, 16-24; IV, 30-33. See expecially Arts. 1, 2.

> 10 Fur Seal Arbitration, II, Appendix, 24-27.

11

9

Alaska Boundary Tribunal, Memorandum for Counsel, No. II, Various Documents Bearing on the Question of the Alaska Boundary, p. 11.

12

Ibid., pp. 11-12.

13

Ibid., p. 13. See also Fur Seal Arbitration, IV, 38-41.

J.

American State Papers, Foreign Relations, V, 246. See ibid., pp. 432-471, for correspondence between the United States and Russia on the Russian regulations of 1821 and the Convention of 1824.

15

W.M. Malloy (ed.), Treaties, Conventions, International Acts, Protocols, and Agreements between the United States of America and Other Powers 1776-1909 (2 vols., Washington: Government Printing Office, 1910), II, 1512-1514; British and Foreign State Papers (1824-1825), XII, 595-600. See also Alaska Boundary Tribunal, Memorandum for Counsel, No. II, etc., pp. 13-55; Fur Seal Arbitration, II, Part 1, 51 ff., Appendix, 35-37; IV, 38-42.

> 16 Alaska Boundary Tribunal, Appendix to British Case, I, 14-15.

17

Ibid., p. 16. Robinson to Londonderry (Nov. 20, 1821).

18

Ibid., pp. 18-19. Bagot to Londonderry (Nov. 17, 1821). Art. 12 of the Treaty of Utrecht stated that "the subjects of the most Christian King shall hereafter be excluded from all kind of fishing in the said seas, bays, and other places, on the coasts of Nova Scotia, that is to say, on those which lie towards the east, within 30 leagues...." See G. Chalmers, <u>A Collection of</u> <u>Treaties between Great Britain and Other Powers</u>, 2 vols. (London: J. Stockdale, 1790), I, 380-381.



Alaska Boundary Tribunal, Appendix to British Case, I, 20-21. Londonderry to Lieven (Jan. 18, 1822).

20

21

19

For details about the coalition, see E.E. Rich, <u>The History of</u> the Hudson's Bay Company 1670-1870 (2 vols.; London: The Hudson's Bay Record Society, 1958-1959), II, chaps. 16, 17; A.S. Morton, <u>A History of the Canadian</u> West to 1870-71 (London: T. Nelson and Sons Ltd., 1939), pp. 623-643; J.S. Galbraith, <u>The Hudson's Bay Company as an Imperial Factor 1821-1869</u> (Toronto: University of Toronto Press, 1957), pp. 3-13.

Statutes of Great Britain, 1-2 Geo.IV, c.66 (An Act for Regulating the Fur Trade, and Establishing a Criminal and Civil Jurisdiction within certain Parts of North America, July 2, 1821); and Royal License (Dec. 5, 1821). For both act and royal license, see Hudson's Bay Company, <u>Charters, Statutes</u>, Orders in Council, etc., Relating to the Hudson's Bay Company (London: H.B.C., 1960), pp. 93-102, 217. For complete text of royal license, see Report from the Select Committee on the Hudson's Bay Company (1857), pp. 425-427.

22

Alaska Boundary Tribunal, Appendix to British Case, I, 22-23. Pelly to Londonderry (Mar. 27, 1822).

23

Ibid., e.g., pp. 21-25 (Pelly to Canning, Sept. 25, 1822); pp. 63-64 (Pelly to Canning Jan. 8, 1824).

24 <u>Ibid.</u>, p. 23. Bathurst to Wellington (Sept. 14, 1822).

25

Ibid., pp. 23-24. Memorandum by Wellington (Sept. 11, 1822).

Ibid., pp. 28-29. Canning to Wellington (Sept. 27, 1822).

27

28

29

26

Ibid., pp. 29-30. Wellington to Nesselrode (Oct. 17, 1822).

Ibid., pp. 30-32. Nesselrode to Wellington (Nov. 23, 1822).

-

 \geq

Ibid., p. 32. Wellington to Lieven (Nov. 28, 1822).

30

31

Tbid., p. 32. Wellington to Canning (Nov. 29, 1822).

Tbid., p. 40. Canning to Bagot (July 12, 1823). See also ibid., p. 42. Nesselrode to Lieven (June 26, 1823).

...86.

1823).

39

μо

32 Ibid., pp. 34-35. Canning to Bagot (Feb. 5, 1823, and Feb. 25,

33 <u>Ibid.</u>, p. 41. Canning to Bagot (July 12, 1823).

34 Ibid., p. 33. Tuyll to Nesselrode (Nov. 2, 1822). This would be just south of the 55th parallel.

35 <u>Ibid.</u>, p. 45. Bagot to Canning (Aug. 31, 1823). Also p. 48. Bagot to Canning (Oct. 29, 1823).

36 <u>Ibid., p. 48.</u> Bagot to Canning (Oct. 29, 1823). Also pp. 53, 55. Poletica to Nesselrode (Nov. 3, 1823).

> 37 Ibid., pp. 53, 55. Poletica to Nesselrode (Nov. 3, 1823).

38 Ibid., pp. 66-75. Bagot to Canning (March 29, 1824), and Enclosures 2, 4. See also James White, op. cit., pp. 920-923, and map facing p. 938.

Alaska Boundary Tribunal, Appendix to British Case, I, pp. 66-75. Bagot to Canning (March 29, 1824), and Enclosures 1, 3. See also ibid., pp. 75-78. Nesselrode to Lieven (April 17, 1824). This letter indicates the determination of the Russian government to stand by its proposal, which Nesselrode justified on grounds that "we desire to keep and the English Companies want to acquire."

Ibid., pp. 66-67. I cannot agree with the statement in J.S. Galbraith, op. cit., p. 130, that the hypothesis that the Russo-American treaty of April 17, 1824 was a serious embarrassment to the Eritish and a factor in their eventual "surrender" to the Russian case "bears no relationship to fact". It may be true, as he suggests, that Canning had decided to agree substantially to the Russian proposals before the news of the treaty reached him. But this is not the whole story. All three governments knew what was in the offing well before the treaty was signed, and, as the correspondence shows clearly, this knowledge did embarrass the British and stiffen the resolution of the Russians. See Alaska Boundary Tribunal, Appendix to British Case, I, 60-61, where Canning in a letter of January 15, 1824, to Bagot writes, "Your Excellency's despatch No. 48 describes latitude 55° as the point at which M. Poletica appeared to wish that the line of demarcation between Russia and Great Britain should be drawn. By a Memorandum which I have received from Mr. Rush of what his Government would propose as a general settlement, it appears that latitude 55° is the point at which the United States likewise have proposed for that same line of demarcation. This coincidence certainly



argues either a foregone understanding between Russia and the United States, or a disposition on the part of the United States to countenance and promote what they know to be the desire of Russia." See also <u>ibid</u>., p. 77, Nesselrode to Lieven (Apr. 17, 1824): "However, the Washington Cabinet has admitted that our frontier should extend south as far as the 54th degree 40'. They have admitted it by a formal transaction which we have just initialed with its Plenipotentiary; this acknowledgment does not only strengthen our pretentions; but it entails other results which we considered with reason of the utmost interest to us."

41 <u>Ibid.</u>, pp. 78-79, 80-81. Pelly to Canning (Apr. 19, 1824, May 26, 1824).

42 Ibid., pp. 79, 81, 85-86. Canning to Bagot (Apr. 24, 1824); Canning to Lieven (May 29, 1824); Canning to Bagot (July 12, 1824).

43

μh

Ibid., pp. 92-94. Bagot to Canning (Aug. 12, 1824). It should be noted that Canning's letter of July 12 to Bagot instructed him to make approximately these demands. There appears to have been a certain difference, however, in that where he was directed to demand perpetual right to use the rivers, creeks, etc., on the continent, he demanded perpetual right to navigate and trade along the coast of the lisière and islands adjacent. See also ibid., pp. 103-107. Nesselrode to Lieven (Aug. 31, 1824).

Ibid., pp. 112-115. G. Canning to S. Canning (Dec. 8, 1824).

45 <u>Ibid.</u>, pp. 93-94, 95. Bagot to Canning (Aug. 12/26, 1824), and Enclosure, Art. 6. See also <u>ibid</u>., p. 113. G. Canning to S. Canning (Dec. δ, 1824).

16 Ibid., pp. 37-39. See text of treaty also in British and Foreign State Papers (1824-1825), XII, 38-43; Fur Seal Arbitration, II, Appendix, 39-43; IV, 42-44. For an able treatment of the negotiations leading up to the 1824 and 1825 treaties, see S.R. Tompkins, "Drawing the Alaskan Boundary;" The Canadian Historical Review, XXVI, No. 1 (March 1945), 1-24.

47 W.M. Malloy, op. cit., II, 1651-1658; also British and Foreign Papers (1820-1821), VIII, 524-540. See esp. Art. 3.

48 W.M. Malloy, op. cit., I, 631-633; British and Foreign State Papers (1818-1819), VI, 3-5. See esp. Art. 3.

49 W.M. Malloy, op. cit., I, 643-644; British and Foreign State Papers (1826-1827), XIV, 975-976. See esp. Arts. 1, 2, 3.

W.M. Malloy, op. cit., I, 656-658; British and Foreign State Papers (1845-1846), XXXIV, 14-15. See esp. Art. 1. For a detailed treatment of the Oregon boundary dispute, see F.M. Howay, W.N. Sage, and H.F. Angus, British Columbia and the United States: The North Pacific Slope from Fur Trade to Aviation (Toronto: Ryerson Press, 1942), passim, opp. chap. 6. See also H.G. Classen, Thrust and Counterthrust: The Genesis of the Canada-United States Boundary (Don Mills: Longmans Canada Ltd., 1965), pp. 148-216(2). White, Boundary Disputes and Treaties (Toronto: Glasgow, Brook, and Co., 1914), pp.838-8714J.S. Calbrathy, up. eiter, pp. 177-250;

51

Alaska Boundary Tribunal, The Case of the United States, Appendix, p. 265 ff.; ibid., Appendix to British Case, I, 155-156 (Pelly to Palmerston, Oct. 24, 1835).

52 Ibid., The Case of the United States, Appendix, pp. 285-308.

53

Ibid., Appendix to British Case, I, 150-152. See also J.S. Galbraith, op. cit., pp. 135-155, esp. 154.

54 Alaska Boundary Tribunal, British Case, p. 87. See also J.S. Galbraith, <u>op. cit.</u>, pp. 156-174, <u>passim</u>.

55

See C.C. Tansill, <u>Canadian-American Relations</u>, 1875-1911 (New Haven: Yale University Press, 1%), pp. 129-130, and references. See also Alaska Boundary Tribunal, The Case of the United States, Appendix, pp. 274-279. Wrangell to Board of Directors of Russian American Company (April 30, 1835), and Pelly to (Oct. 24, 1835).

56 J.S. Galbraith, op. cit., pp. 163-169; H.H. Bancroft, op. cit., pp. 570-572; S.B. Okun, op. cit., pp. 234-242; <u>Alaska Boundary Tribunal</u>, The Counter Case of the United States, Appendix, pp. 12-21.

57

Alaska Boundary Tribunal, The Counter Case of the United States, Appendix, pp. 27-28. Board of Directors of Russian American Company to Minister of Finance (Jan. 9, 1863).

58

Ibid., p. 32. Minister of Finance to Board of Directors of Russian American Company (Feb. 23, 1863).

59

H.H. Bancroft, op. cit., pp. 590-596; S.B. Okun, op. cit., p. 234 ff.; Alaska Boundary Tribunal, The Case of the United States, Appendix, pp. 324-333.



W.M. Malloy, op. cit., II, 1521-1524; British and Foreign State Papers (1866-1867), LVII, 452-455; International Boundary Commission, op. cit., pp. 208-211; also several volumes of Alaska Boundary Tribunal, e.g., The Case of the United States, Appendix, pp. 17-22; Appendix to British Case, I, 136-138.

61

60

Alaska Boundary Tribunal, The Case of the United States, Appendix, pp. 334-336. Accounts of the transfer by General J.C. Davis (Nov. 12, 1867), and Special Correspondent of the <u>Alta</u>, San Francisco (Oct. 18, 1867).

62

H.H. Bancroft, <u>op. cit.</u>, p. 590. See also S.B. Okun, <u>op.</u> <u>cit.</u>, p. 253.

63

H.H. Bancroft, op. cit., pp. 579-580; J.S. Galbraith, op. cit., p. 173.

64

Alaska Boundary Tribunal, The Counter Case of the United States, Appendix, pp. 32-35. Russian Minister of Finance to Vice Chancellor Gortchakov (March 16, 1867), and Enclosed Memorandum.

65 H.B.C. Arch., A.8/12, 19-22. Lord Kimberley to T.F. Elliot (June 11, 1868), and Enclosure Chief Factor Tolmey to Secretary W.G. Smith (Apr. 29, 1868); Adderley to Kimberley (July 4, 1868). See also J.S. Galbraith, op. cit., pp. 173-174, and 453, fns. 53, 54. And see <u>Alaska Boundary</u> Tribunal, The Case of the United States, Appendix, pp. 448-453.

66 Alaska Boundary Tribunal, Appendix to British Case, I, 162-163.

67 <u>Ibid.</u>, pp. 164-165, 168. Thornton to Granville (Nov. 18, 1872), and Thornton to Granville (Feb. 15, 1873).

68

Ibid., The Counter Case of the United States, Appendix, pp. 49-50. The address spoke of "the boundary of the 30 mile belt of American territory running along a part of the seaboard," and this may account for the fact that it and some related documents were not included in the British case.

...90.



Toid., Appendix to British Case, I, 173.

70 Ibid., pp. 179-182.

69

71

Ibid., pp. 177-178. Dennis to Minister of the Interior (Feb.17,

1874).

72 <u>Ibid.</u>, p. 183. Thornton to the Earl of Derby (Sept. 27, 1875).

73 Ibid., The Counter Case of the United States, Appendix, pp. 69-72, 75. Secretary of the Treasury to Customs Collector at Sitka (July 14, 1876); Collector at Sitka to Choquette (Sept. 19, 1876); Choquette to Brodie (Sept. 29, 1876); Collector at Sitka to Secretary of the Treasury (March 29, 1877); Secretary of the Treasury to Collector at Sitka (Apr. 23, 1877); Collector at Sitka to Secretary of the Treasury (June 15, 1876). See also ibid., Appendix to British Case, I, 191-193, 196. Justice Gray to P.M. Fackenzie (Oct. 16, 1876); Colonial Office to Foreign Office (Dec. 22, 1876).

74 <u>Ibid.</u>, <u>Appendix to British Case</u>, I, 186-235, <u>passim</u>, esp. 186, Fish to Thornton (Nov. 2, 1876); 198-199, Fish to Thornton (Jan. 10, 1877); 202-203 Thornton to Fish (Jan. 15, 1877).

75 <u>Ibid.</u>, pp. 221,-225. Surveyor General Dennis to Hunter (March 3, 1877).

> 76 <u>Ibid</u>., pp. 226-231.

77 <u>Ibid</u>., p. 231.

78 <u>Ibid</u>., pp. 231-232. Carnarvon to Dufferin (Aug. 16, 1877).

79 <u>Ibid.</u>, p. 232. Richards to Plunkett (Sept. 20, 1877), and Enclosure. See also The Counter Case of the United States, Appendix, p. 87. Plunkett to Seward (Sept. 25, 1877). For a good account of the Martin affair, see H.G. Classen, op. cit., pp. 284-288, 304-306.

80 Alaska Boundary Tribunal, Appendix to British Case, I, 241-242. Thornton to Evarts (Jan. 19, 1878); Evarts to Thornton (Feb. 20, 1878).

81 Ibid., The Counter Case of the United States, Appendix, pp. 53-57. Thornton to Davis (July 31, 1873); Thornton to Fish (December 1, 1873), and Enclosures.

Ibid., p. 58. Fish to Thornton (Jan. 2, 1874).

83

My text, supra, at fn. 65.

84

Alaska Boundary Tribunal, Appendix to British Case, I, 232-233. Report by Canadian Minister of Justice R. Laflamme (Sept. 19, 1877), quoting dispatch from Secretary of State for the Colonies.

85 Ibid., pp. 210-211. Report by Canadian Minister of Justice Edward Blake (Feb. 5, 1877), esp. Arts 25-33. See also Canada, <u>House of</u> <u>Commons Debates</u> (March 10, 1879), pp. 230-232.

Art. 6 of 1825 treaty, Art. 26 of 1871 treaty.

87

86

Alaska Boundary Tribunal, Appendix to British Case, I, 231-232. Carnarvon to Dufferin (Aug. 16, 1877).

88

Ibid., p. 248. Dall to Dawson (April 24, 1884).

89

Ibid., pp. 243-255. Bayard to Phelps (Nov. 20, 1885); Phelps to Salisbury (Jan. 19, 1886).

90

C.C. Tansill, <u>op. cit.</u>, pp. 142-143; J.B. Moore, <u>A Digest of</u> <u>International Law</u>, I, 471. Cleveland brought the matter up again in later annual messages, of Dec. 6, 1886, and Dec. 3, 1888. See Moore, <u>Digest</u>, I, 471.

91 Alaska Boundary Tribunal, The Counter Case of the United States, Appendix, p. 91. Salisbury to Phelps (Jan. 26, 1886).

92

94

Ibid., pp. 91-92. Helyar to Bayard (March 12, 1886); Rosebery to Phelps (April 15, 1886).

93 <u>Ibid., Appendix to British Case</u>, I, 256-257. Salisbury to West (Aug. 20, 1887); West to Bayard, and Enclosure (Sept. 14, 1887).

This expression has been used to describe Cameron's thesis, e.g., in H.G. Classen, op. cit., p. 308 ff.

95 Alaska Boundary Tribunal, Reports, Treaties, etc., No. 1, pp. 3-30.

92 -

96 Toid., pp. 21-22.

97

H.G. Classen, op. cit., p. 309.

98

Alaska Boundary Tribunal, The Counter Case of the United States, Appendix, p. 110.

> **9**9 Tbid., p. 111.

100

See ibid., p. 94, citing U.S. Senate Executive Document No. 146, 50th Congress, 2nd session.

101

Alaska Boundary Tribunal, Reports, Treaties, etc., p. 104 (Memorandum of Feb. 3, 1090, by C.M. Dawson), also p. 125 (unsigned Memorandum of Oct. 10, 1892). See also C.C. Tansill, op. cit., pp. 139-141 (citing Report of a Committee of the Honourable the Executive Council of British Columbia on the Question of the Boundary between Canada and Alaska, July, 1884, pp. 1-11, Public Archives of Canada), 151-152, 154-155. The a/m report may be seen in British Columbia, Sessional Papers, Third Session, Fourth Parliament (1885), pp. 451-460.

102

Alaska Boundary Tribunal, Appendix to British Case, I, 263-266, esp. Burgess to Macdonald (June 19, 1888); Tupper to Colonial Office (Aug. 1, 1688) with Memorandum by Maj. Gen. D.R. Cameron; Salisbury to West (Aug. 31, 1888); and West to Bayard (Sept. 10, 1888).

103

Ibid., p. 266. Bayard to West (Sept. 15, 1888). See also British Case, pp. 37-38, 94; also ibid., The Argument of the ibid., United States, pp. 187-190.

104

Ibid., Appendix to British Case, I, 268. Pauncefote to Blaine (June 5, 1891). See also ibid., British Case, pp. 38,98; also ibid., The Argument of the United States, pp. 190-192.

Canada, Sessional Papers, 56 Vict. (1893), XXVI, No. 11, Sessional Paper No. 52, 1-8, esp. 1, 8; also Alaska Boundary Tribunal, The Counter Case of the United States, Appendix, pp. 122-123 (Foster to Hay, Nov. 7, 1899). See also C.C. Tansill, op. cit., pp. 158-159.

106

Alaska Boundary Tribunal, Appendix to British Case, I, 269-270; British and Foreign State Fapers (1891-1892), LXXXIV, 70-72; W.M. Malloy, op. cit., I, 763-765.

107

Alaska Boundary Tribunal, Appendix to British Case, I, 271; British and Foreign State Papers (1893-1894), LXXXVI, 12-13; W.N. Malloy, op. cit., I, 765-766.

108

Alaska Boundary Tribunal, Appendix to British Case, I, 272-273. Earl of Rosebery to W.F. King (March 8, 1893). This appointment had been recommended by the Canadian Government in an order in council (P.C. No. 1396H) of September 12, 1892.

109

Ibid., The Counter Case of the United States, Appendix, pp. 268-269. Foster to Mendenhall (Sept. 8, 1892).

110

Ibid., Appendix to British Case, I, 201. Olney to Gough (June 25, 1895).

111

Ibid., pp. 282-286. See also report by Deputy Minister A.M. Burgess in Canada, Department of the Interior, <u>Annual Report for the Year</u> 1896, pp. xx-xxiii.

112

Canada, Order in Council, P.C. No. 1492 (June 1, 1895). See also Deputy Minister of the Interior A.M. Burgess's Report of Dec. 28, 1895, in Canada, Department of the Interior, Annual Report for the Year 1895, pp. xxxvi-xxxix, where the substance of the order in council is repeated in approximately the same form.

113

Gough to Olney (Aug. 20, 1895). See in collection Alaska Boundary, Canadian Correspondence, Russian Monuments, etc., section entitled "Canadian Correspondence, February, 1886, to February, 1896," pp. 49-50. A summary of this letter is given in J.B. Moore, A Digest of International Law, I, 472. President Cleveland recommended strongly that the U.S. should participate in a joint survey in his annual message on December 2, 1895. See Moore, ibid., I, 472, and C.C. Tansill, op. cit., p. 162, fn. 81.

Canada, Order in Council, P.C. No. 1620J (Sept. 28, 1896), referring to American proposal in letter from Olney to Brutish ambassador (March 11, 1896).

115

Alaska Boundary Tribunal, Appendix to British Case, I, 287-288; also International Boundary Commission, op. cit., pp. 238-240.

116

Alaska Boundary Tribunal, Appendix to British Case, I, 289. McDougald to Howell (July 22, 1897).

117

Ibid., p. 289. Howell to McDougald (July 22, 1897).

113

Ibid., p. 289. Howell to McDougald (July 23, 1897).

119

Ibid., p. 290. Scott toHowell (August 19, 1897).

120

Ibid., p. 290. Howell to Scott (Aug. 20, 1897).

121

Ibid., The Argument of the United States, pp. 196-201, disputing the argument in British Case, pp. 92-97. See the customs regulations published by the American and Canadian governments in late 1897 and early 1898, in British and Foreign State Papers (1897-1898), XC, 434-441.

122

Alaska Boundary Tribunal, Appendix to British Case, I, 291. Pauncefote to Sherman (Feb. 23, 1898).

> 123 Ibid., p. 291.

124

Ibid., p. 292. Day to Pauncefote (May 9, 1898).

125

Ibid., pp. 297-299. The protocol may be seen in W.M. Malloy, op. cit., 1, 770-773. It listed eleven subjects for settlement, the Alaska boundary being Number 3.

126

See H.G. Classen, <u>op. cit.</u>, p. 326, and his undocumented quotation from a letter Herschell wrote in September.



See Canada, Order in Council, P.C. No. 490 (Feb. 28, 1898), with accompanying letter and memorandum by Sifton setting forth these claims, and map lithographed in the Department of the Interior illustrating them. All the foregoing except the map may be seen in Alaska Boundary, Canadian Correspondence, Russian Monuments, etc., "Canadian Correspondence 1896 to 1902," pp. 3-5 (supra).

128

See Alaska Boundary Tribunal, Reports, Treaties, etc., pp. 160-163 (supra), for some of the proposals and counter proposals exchanged by Lord Herschell and Senator Fairbanks, the chairman of the American delegation. The same documents, e.g. an American memorandum of Dec. 20, 1898, and a British of Feb. 2, 1899, show that the British-Canadian delegation had abandoned the British Columbia claim.

129

Ibid., pp. 161, 163-169.

130

British and Foreign State Papers (1900-1901), XCIV, 46-48. Treaty between Great Britain and the United States, relative to the Establishment of a Communication by Ship Canal between the Atlantic and Pacific Oceans (Nov. 16, 1901). See also ibid., pp. 468-470, for unratified convention of Feb. 5, 1900; and pp. 470-473, for the Clayton-Bulwer Treaty of April 19, 1850, which may also be seen in ibid., XXXVIII (1849-1850), pp. 4-8. And see ibid. (1900-1901), XCIV, 478-479, for an explanation by the Marquis of Lansdowne for Britain's reluctance to concede an advantageous arrangement to the United States respecting a Panama Canal, without asatisfactory settlement of the Alaska boundary problem.

131

Secretary Hay to Henry White (Dec. 3, 1898), quoted in C.C. Tansill, op. cit., p. 174.

132

See the excellent account of the 1898-1899 conference in C.C. Tansill, op. cit., pp. 169-189; also H.G. Classen, op. cit., pp. 325-335. President McKinley made the following comment on the failure of the conference, in his annual message to Congress on December 5, 1899. "Much progress had been made by the Commission toward the adjustment of many of these questions, when it became apparent that an irreconcilable difference of views was entertained respecting the delimitation of the Alaskan boundary. In the failure of an agreement as to the meaning of articles 3 and μ of the treaty of 1825 between Russia and Great Britain, which defined the boundary between Alaska and Canada, the American Commissioners proposed that the subject of the boundary be laid aside and that the remaining questions of difference be proceeded with, some of which were so far advanced as to assure the probability of a settlement. This being declined by the British Commissioners, an adjournment was taken until the boundary should be adjusted by the two Governments." J.B. Moore, A Digest of International Law, I, 474; British and Foreign State Papers (1098-1899), XCI, 1267.

133 Alaska Boundary, Canadian Correspondence, Russian Monuments, etc., "Canadian Correspondence 1696 to 1902," p. 16 (supra). Hay to Pauncefote (March 20, 1899).

134 Ibid., pp. 15-16. Canada, Order in Council, P.C. Nc. 1306K (March 30, 1899).

135

Alaska Boundary Tribunal, The Counter Case of the United States, Appendix, pp. 124-125. Villiers to Choate (May 13, 1899).

136

Ibid., pp. 128-129. Salisbury to Choate (July 1, 1899).

137

Ibid., pp. 129-132. Choate to Salisbury (Aug. 9, 1899). See British and Foreign State Papers (1896-1897), LXXXIX, 57-65, for the Venezuela-British Guiana boundary arbitration treaty (Feb. 2, 1897); ibid., (1899-1900), XCII, 466-469, for the rules of procedure adopted by the arbitration tribunal (June 14, 1899); ibid., pp. 160-162, for the tribunal's award (Oct. 3, 1899).

138

Canadian Order in Council, P.C. No. 1525K (Aug. 19, 1899), with accompanying memorandum by Laurier dated Aug. 17.

139

Alaska Boundary Tribunal, Appendix to British Case, I, 305; Alaska Boundary, Canadian Correspondence, Russian Monuments, etc., "Canadian Correspondence 1896 to 1902," pp. 15-19; British and Foreign State Papers (1898-1899), XCI, 116-118; W.M. Malloy, <u>op, cit.</u>, I, 777-778; J.B. Moore, A Digest of International Law, I, 168-169.

1µ0

Alaska Boundary Tribunal, Appendix to British Case, I, 291. Pauncefote to Sherman (Feb. 23, 1898).

1/1

Alaska Boundary Tribunal, Reports, Treaties, etc., p. 161. (Two British memoranda given to Senator Fairbanks Dec. 16, 1898.).

1万5

Ibid., pp. 161-165. (British memorandum presented Feb. 9, 1899, and British draft arbitration treaty submitted Feb. 16, 1899.).

L13 Ibid., p. 163. (Memorandum received from U.S. commissioners Feb. 9, 1899.).

144 <u>Ibid., pp. 167-169.</u> (Counter project submitted by U.S. commissioners Feb. 18, 1899.).

P.C. Jessup, Elihu Root (2 vols.; New York: Dodd, Mead, and Co., 1938), I, 389-390; O.D. Skelton, Life and Letters of Sir Wilfrid Laurier (2 vols.; Toronto: Oxford University Press, 1921), II, 136-138; O.D. Skelton, The Day of Sir Wilfrid Laurier, Vol. XXX in Chronicles of Canada, ed. by G.M. Wrong and H.H. Langton (Toronto: Glasgow, Brook, and Co., 1922), pp. 211-212; J.W. Dafoe, Clifford Sifton in Relation to His Times (Toronto: Macmillan Co., 1931), pp. 215-217.

1776

C.C. Tansill, op. cit., p. 224, citing Root MS, George B. Cortelyou to Secretary Elihu Root (March 27, 1902). See also P.C. Jessup, Elihu Root, I, 391-392, where the point is made that in ordering this action to be taken Roosevelt was concerned mainly with preventing disturbances along the disputed boundary line.

147

C.C. Tansill, op. cit., pp. 224-226, and references.

148

J.W. Dafoe, op. cit., p. 217.

149

Great Britain, Parliamentary Papers, Correspondence Respecting the Alaska Boundary, Cd. 1877 (London: His Majesty's Stationer, Office, 1904), p. 33. Sir M. Herbert to the Marquis of Lansdonce (Oct. 17, 1902).

150

Ibid., p. 34. Minto to Chamberlain (Nr. 18, 1902).

151

Ibid., pp. 34-35. Herbert to J. .sdowne by cable and by letter (Dec. 8, 1902).

152

Ibid., p. 40. Lansdowne to Herbert (Jan. 23, 1903).

153

Ibid., p. 40. Herbert to Lansdowne (Jan. 24, 1903).

154

The text of the treaty may be seen in Cd. 1877, pp. 41-44 (supra); Alaska Boundary Tribunal, Appendix to British Case, I, 1-4; ibid., The Case of the United States, Appendix, 1-6; British and Foreign State Papers (1902-1903), XCVI, 84-89; W.M. Malloy, op. cit., I, 787-792.

155

156

Cd. 1877, p. 44. Herbert to Lansdowne (Feb. 14, 1903).

Ibid., p. 45. Earl of Onslow to Governor General Minto . (Feb. 18, 1903).

157 Ibid., p. 45. Hinto to Onslow (Feb. 21, 1903).

158

Ibid., pp. 45-46. Onslow to Minto (Feb. 26, 1903).

Ibid., pp. 46-47. See also O.D. Skelton, Life and Letters of Sir Wilfrid Laurier, II, 144-145; also British and Foreign State Papers (1902-1903), XCVI, I, where the Speech from the Throne on February 17 is reproduced, containing the following statement: "A Treaty providing for the reference of these questions to an Arbitral Tribunal has been signed and ratified." Obviously the word "ratified" was incorrect at the time.

160

T.A. Bailey, "Theodore Roosevelt and the Alaska Boundary Settlement," The Canadian Historical Review, XVIII, No. 2 (June, 1937), 125, citing Roosevelt Papers, Roosevelt to Arthur Lee (Dec. 7, 1903); P.C. Jessup, Elihu Root, I, 393.

161

Cd. 1877, p. 44. Herbert to Lansdowne (Feb. 14, 1903). See also O.D. Skelton, Life and Letters of Sir Wilfrid Laurier, II, 145.

162

James Unite, "Henry Cabot Lodge and the Alaska Boundary Award," The Canadian Historical Review, VI, No. 4 (Dec, 1925), 334.

163

J.W. Dafoe, op. cit., pp. 221-222.

164

Cd. 1877, pp. 45-46. Onslow to Minto (Feb. 26, 1903).

165

Ibid., pp. 46-47. Minto to Onslow (Mar. 6, 1903).

166

Ibid., pp. 47-48. Onslow to Minto (Mar. 7, 1903); Minto to Onslow (Mar. 7, 1903); Minto to Chamberlain (Mar. 17, 1903).

167

Ibid., p. 49. Minto to Chamberlain (July 23, 1903).

168

Alaska Boundary Tribunal, Protocols, Oral Arguments, with Index, Award of the Tribunal, and Opinions of Its Members (London: Harrison and Sons, 1903), pp. v-vi, 1-2; O.D. Skelton, Life and Letters of Sir Wilfrid Laurier, II, 148; J.W. Dafoe, op. cit., p. 222; C.C. Tansill, op. cit., p. 247, fn. 67. In London Joseph Pope became one of the secretaries of the tribunal, and A.P. Collier served as a member of the British agent's staff.

169

T. Dennett, John Hay: From Foetry to Politics (Port Washington, N.Y.: Kennikat Press, 1963), pp. 359-360. Hay to Roosevelt (July 2, 1903).

170

C.C. Tansill, <u>op. cit.</u>, p. 242, fn. 45, quoting Foster MS, Hay to Foster (July 2, 1903): "I have a vehement letter from the President, started by one from Lodge, protesting against any delay in the Alaska Tribunal."

T. Dennett, op. cit., p. 360.

172

C.C. Tansill, op. cit., pp. 239-240, quoting Mhite NS, Lodge to White (May 8, 1903; <u>Alaska Boundary Tribunal, Protocols</u>, Oral Arguments, etc., p. 2.

173

P.C. Jessup, Elihu Root, I, 395.

174

J.W. Dafoe, op. cit., pp. 224-225; W.R. Thayer, The Life and Letters of John Hay (2 vols.; Boston: Houghton Mifflin Co., 1915), II, 208-211; T.A. Bailey, op. cit., p. 128. The full text of the letter is given in J.B. Bishop, Theodore Roosevelt and His Time Shown in His Own Letters (2 vols.; New York: Scribner's Sons, 1920), I, 259-261.

175

Lord Newton, Lord Lansdowne; A Biography (London: Macmillan and Co., 1929), pp. 264-265; J.W. Dafoe, op. cit., pp. 225-226; T.A. Bailey, op. cit., pp. 128-129; A.L.P. Dennis, Adventures in American Diplomacy 1896-1906 (New York: E.P. Dutton and Co., 1928), pp. 154-155.

> 176 P.C. Jessup, <u>Elihu Root</u>, I, 396.

177 Ibid., I, 400.

178

Alaska Boundary Tribunal, British Case, pp. 45-49.

179

Capt. G. Vancouver, <u>A Voyage of Discovery to the North</u> Pacific Ocean and Round the World (3 vols. plus charts; London: Robinson and Edwards, 1798), II, 371.

180

Ibid., II, 379.

181

Alaska Boundary Tribunal, British Case, pp. 49-63; British Counter-Case, pp. 6-12; British Argument, pp. 1-10; Protocols, Oral Arguments, etc., Arguments of Sir Robert Finlay, pp. 67-167, Christopher Robinson, p. 454, Sir Edward Carson, pp. 559-569.

182

Ibid., The Case of the United States, pp. 103-104; The Counter Case of the United States, pp. 11-28; The Argument of the United States, pp. 19-54; Protocols, Oral Arguments, etc., Arguments of Mr. Taylor, pp. 520-535, Mr. Dickinson, pp. 660-711.

183 <u>Ibid.</u>, <u>Protocols</u>, <u>Oral Arguments</u>, etc., pp. 77-82, 564-565. This point should be emphasized, because in the end the majority of the tribunal voted for Tongass Passage as the entrance of Portland Canal.

...100.

Ibid., British Case, pp. 64-68; British Counter-Case, pp. 12-17; British Argument, pp. 10-17; Protocols, Oral Arguments, etc., Arguments of Sir Robert Finlay, pp. 67-167, esp. 111-124, Mr. Robinson, pp. 453-454, Sir Edward Carson, pp. 569-571.

185

184

Ibid., The Case of the United States, pp. 103-104; The Counter Case of the United States, pp. 11, 13-28; The Argument of the United States, pp. 54-56; Protocols, Oral Arguments, etc., Arguments of Mr. Watson, pp. 387-392, Mr. Taylor, pp. 535-537, Mr. Dickinson, pp. 710-711.

186

Toid., British Case, p. 69. See also British Counter-Case, pp. 17-21; British Argument, pp. 17-23; Protocols, Oral Arguments, etc., Arguments of Sir Robert Finlay, pp. 167-182, Mr. Robinson, pp. 454-455, Sir Edward Carson, pp. 571-575.

187

Toid., The Case of the United States, pp. 103-104; The Counter Case of the United States, pp. 28-31, esp. 29; The Argument of the United States, pp. 56-61; Protocols, Oral Arguments, etc., Arguments of Mr. Watson, pp. 392-396, Mr. Taylor, pp. 537-539, Mr. Dickinson, pp. 711-718, esp. 712, 715,718.

188

Ibid., British Case, pp. 71-76; British Counter-Case, pp. 21-56; British Argument, pp. 24-61; Protocols, Oral Arguments, etc., Arguments of Sir Robert Finlay, pp. 182-326, Mr. Robinson, pp. 455-499, Sir Edward Carson, pp. 575-656. As noted in the text, some of the arguments treated the last three questions together, and even when separated they tended to merge to some extent. See esp. Finlay's summary, pp. 323-326.

189

p. 543. Ibid., Protocols, Oral Arguments, etc., Argument of Mr. Taylor,

190

Ibid., The Case of the United States, pp. 102-105; The Counter Case of the United States, pp. 31-92; The Argument of the United States, pp. 61-204; Protocols, Oral Arguments, etc., Arguments of Mr. Watson, pp. 396-441, Mr. Taylor, pp. 539-557, Mr. Dickinson, pp. 718-835.

191

Ibid., esp. British Case, pp. 76-79; British Argument, pp. 61-63; Protocols, Oral Arguments, etc., Argument of Sir Robert Finlay, pp. 183-184.

192

Ibid., esp. The Case of the United States, pp. 102-106; The Counter Case of the United States, pp. 31-42, 90-92; Protocols, Oral Arguments, etc., Argument of Mr. Dickinson, pp. 718-722, 762.

...101.

Ibid., British Case, pp. 80-83; British Counter-Case, pp. 56-64; British Argument, pp. 63-109; Protocols, Oral Arguments, etc., esp. Arguments of Sir Robert Finlay, pp. 238-239, 268-271, 287-288, 325, Mr. Robinson, pp. 462-464.

194 Ibid., The Case of the United States, pp. 102-106; The Counter Case of the United States, pp. 38-42, 90-92; The Argument of the United States, pp. 99-123, 135-139; Protocols, Oral Arguments, etc., passim, esp. Arguments of Mr. Watson, c.p.416, Mr. Dickinson, c. pp. 763-771.

195 <u>Ibid.</u>, <u>British Case</u>, pp. 31-32; <u>Appendix to British Case</u>, I, 226-231.

196

Ibid., British Case, pp. 36-37; Appendix to British Case, pp. 256-257.

197 Ibid., British Case, p. 37.

198

263-266. Ibid., British Case, pp. 37-38; Appendix to British Case, I,

199

Toid., British Case, p. 40.

200

Tbid., pp. 41-42; Appendix to British Case, I, 297-299.

201

Ibid., British Case, p. 37, citing 50th Congress, 2nd Sess., Sen. Ex. Doc., No. 146.

202

[Jan. 3, 1896). <u>Ibid.</u>, <u>British Argument</u>, pp. 57-58, citing Congressional Record

203

Ibid., p. 58, citing Congressional Record (Feb. 12, 1896).

20h

Ibid., The Counter Case of the United States, pp. 61-74; The Argument of the United States, pp. 165-204; Protocols, Oral Arguments, etc., Argument of Mr. Dickinson, pp. 803-820. See also The Counter Case of the United States, Appendix, 153-154 (Choate to Salisbury, Jan. 22, 1900), where the point is made that Salisbury's claim was forwarded to the American government on August 1, 1898, and received on August 3.

20'5

Ibid., The Counter Case of the United States, Appendix, p. 165, quoting Canada, House of Commons Debates (March 10, 1879), I, 230. (See p.231.)

Ibid., The Counter Case of the United States, p. 70; Appendix, pp. 167-168, quoting Canada, Senate Debates (Feb. 29, 1892), pp. 14-15.

207 <u>Ibid.</u>, Appendix, pp. 168-169, quoting Canada, House of Commons Debates (Feb. 11, 1898), I, 405. (See cols. 407-408).

208

Ibid., p. 170, quoting Canada, House of Commons Debates (Feb. 16, 1898), I, 619.

209

Ibid., pp. 170-172, quoting Canada, House of Commons Debates (March 7, 1898), I, 1274. (See col. 1277).

210

See above, at fn. 173 ff.

211

P.C. Jessup, Elihu Root, I, 398-399, quoting Roosevelt-Lodge Correspondence, II, 61, and Roosevelt Papers.

212

E.g., see T. Dennett, <u>op. cit.</u>, pp. 360-361, giving Hay's letter of Sept. 25 to Roosevelt.

213

Ibid., loc. cit.

214

A.Nevins, <u>Henry White: Thirty Years of American Diplomacy</u> (New York: Harper and Brothers, 1930), p. 198, giving Hay's letter to White.

215

Quoted in C.C. Tansill, op. cit., pp. 257-258.

216

E.g., Lodge to Roosevelt (Sept. 24, 1903), in P.C. Jessup, Elihu Root, I, 397-398, from Roosevelt-Lodge Correspondence, II, 59: "We went over after the session yesterday and had a long talk with Choate on the situation. We all agreed that if Alverstone decided in our favor on the main contention, namely, the heads of the inlets, that we could afford, with a slight modification to accept their Portland Channel...."

217 C.C. Tansill, <u>op. cit.</u>, p. 261, quoting White to Hay (Oct. 20, 1903), White MS. See also A. Nevins, <u>Henry White</u>, p. 201.

218

J. White, "Henry Cabot Lodge and the Alaska Boundary Award," pp. 332-336 (supra).

Lodge to White (Oct.2, 1903), in C.C. Tansill, op. cit., p. 254, quoting Confidential, White MS.

220

219

Root toWhite (Oct. 2, 1903), in C.C. Tansill, <u>op. cit.</u>, pp. 254-255, quoting <u>White MS</u>.

221

A.Nevins, <u>Henry White</u>, pp. 200-201; A.L.P. Dennis, <u>op. cit.</u>, pp. 154-155.

222

A.Nevins, Henry White, p. 200; J. White, "Henry Cabot Lodge and the Alaska Boundary Award," pp. 335-336 (supra).

223

Choate to Hay (Oct. 20, 1903), in A.L.P. Dennis, <u>op. cit.</u>, p. 154; also C.C. Tansill, <u>op. cit.</u>, pp. 258-259, fn. 98.

224

C.C. Tansill, op. cit., p. 24h, quoting Lodge to Roosevelt (July 30, 1903), Selections from the Correspondence of Theodore Roosevelt and Henry Cabot Lodge, 1884-1918, II, 41-43.

225

J. White, "Henry Cabot Lodge and the Alaska Boundary Award," pp. 335, 336 (supra).

226 C.C. Tansill, <u>op. cit.</u>, p. 250, quoting Lodge to Rocsevelt (Sept. 13, 1903), Selections etc., II, 55-57.

227

Hay to White (Sept. 20, 1903), in A. Nevins, <u>Henry White</u>, p. 198.

2**2**8

A. Nevins, Henry White, p. 199.

229

C. C. Tansill, op. cit., p. 254, quoting Lodge to White (Oct. 2, 1903), Confidential, White MS.

230

J.W. Dafoe, op. cit., p. 228; also O.D. Skelton, Life and Letters of Sir Wilfrid Laurier, II, 149.

231

J.W. Dafoe, op. cit., pp. 228-229; also O.D. Skelton, Life and Letters of Sir Wilfrid Laurier, II, 149. In reproducing this message Skelton omits the sentence, "Shame Chief Justice and carry that point."

J.W. Dafoe, op. cit., p. 233.

233

232

Ibid., p. 232.

)

M. Pope (ed.), Public Servant: The Memoirs of Sir Joseph Pope (Toronto: Oxford University Press, 1960), pp. 297, 151-152. H.G. Classen is apparently mistaken in assuming (op. cit., p. 345) that Alverstone on this occasion proposed a division of the four disputed islands, with Canada getting the two larger and the United States the two smaller. It is true that according to Pope's record Alverstone named only Wales and Pearse Islands when asking what would satisfy Canada, but it may well be that he simply did not bother to mention the two smaller islands. Elsewhere Pope wrote, "I desire to record here that Lord Alverstone never, at any time, suggested to me in the most remote manner that he thought Tongass Passage was Portland Channel, or hinted that our case for Wales and Pearse Islands did not cover Sitklan and Kannaghunut Islands." (Op. cit., p. 153).

235

23և

J. White, "Henry Cabot Lodge and the Alaska Boundary Award," p. 335 (supra).

236

A. Nevins, <u>Henry White</u>, p. 197, quoting White to Hay (Sept. 19, 1903).

237

C.C. Tansill, op. cit., p. 249, quoting White to Roosevelt (Sept. 19, 1903), White MS.

238

C.C. Tansill, op. cit., pp. 250-251, quoting Lodge to Roosevelt (Sept. 24, 1903), <u>Selections, etc.</u>, II, 57-59. See also P.C. Jessup, <u>Elihu Root</u>, I, 397-398. In the same letter Lodge said that Alverstone had "opened himself pretty well now" to him and Root.

239

C.C. Tansill, op. cit., p. 254, quoting Lodge to White (Oct. 2, 1903), Confidential, White MS.

270

Canada, House of Commons Debates (Oct. 12, 1903), VI, 13671.

...105.

271

Ibid. (Oct. 13, 1903), VI, 13806.

2/15

Ibid. (Oct. 12, 1903), VI, 13667-13668; (Oct. 13), 13806; (Oct. 14), 13957-13964. Sir Mackenzie Bowell asked about Aylesworth's alleged indiscretion in the Senate. Canada, <u>Senate Debates</u> (Oct. 13, 1903), pp. 1367-1368.

Alaska Boundary Tribunal, Protocols, Oral Arguments, etc., pp. 939-941; Cd. 1877, pp. 49-51; British and Foreign State Papers (1904-1905), XCVIII, 152-155; W.M. Malloy, op. cit., I, 792-794. 244 Alaska Boundary Tribunal, Protocols, Oral Arguments, etc., p. 950. 245 Ibid., p. 970. 246 Ibid., pp. 977, 978. 247 Ibid., pp. 956-957. 278 Ibid., pp. 958-967. 249 Ibid., pp. 945-948. **2**50 J.W. Dafoe, op. cit., p. 230; O.D. Skelton, Life and Letters of Sir Wilfrid Laurier, II, 151-152. 251 J.W. Dafoe, op. cit., p. 232. 252 Quoted in ibid., pp. 232-233. 253 Quoted in O.D. Skelton, Life and Letters of Sir Wilfrid Laurier, II, 157. 254 Quoted in G.W. Smalley, Anglo-American Memories (London: Duckworth and Co., 1911), p. 238. 255 Rt. Hon. Viscount Alverstone, Recollections of Bar and Bench (London: E. Arnold, 1914), pp. 240-241.

256

243

0.D. Skelton, Life and Letters of Sir Wilfrid Laurier, II, 152.

...106.

257 J.S. Ewart, The Kingdom of Canada, Imperial Federation, The Colonial Conferences, The Alaska Boundary, and Other Essays (Toronto: Morang and Co., Ltd., 1908), p. 322.

258 F.C. Wade, Treaties Affecting the North Pacific Coast (Vancouver, 1914), p. 16 ff. In this connection Alverstone's opinion as given here, in the tribunal award, and in Ewart, op. cit., should be compared.

259 Alaska Boundary Tribunal, Protocols, Oral Arguments, etc., p. 950.

260

J.S. Ewart, op. cit., p. 343.

261

Alaska Boundary Tribunal, Protocols, Oral Arguments, etc., pp. 77-82, 564-565.

262

M. Pope, op. cit., p. 153. See also p. 299. See also J.W. Dafoe, op. cit., p. 231.

263

J.S. Ewart, op. cit., pp. 320-322.

264

Ibid., p. 321.

265

Alaska Boundary Tribunal, Protocols, Oral Arguments, etc., It is apparent that Aylesworth here introduced non-judicial p. 950. considerations rather similar to those both he and Laurier accused Alverstone of taking into account. See ibid., p. 971, for a similar statement in Jetté's "Opinion".

266

C.C. Tansill, op. cit., pp. 257-258, quoting Hay to Choate (Oct. 16, 1903). See also H.L. Keenleyside, Canada and the United States: Some Aspects of Their Historical Relations (Rev. ed.; New York: A.A.Knopf, 1952), p. 185.

267

Award of Tribunal, Answer to Question 7.

· 268

Alaska Boundary Tribunal, Appendix to British Case, I, 91. Memorandum from Count Lieven (July 24, 1824): "....It is to be observed that, as a general principle, when a chain (chaine) of mountains serves to define any boundary, it is always the top (cime) of these mountains which forms the line of demarcation. In the case now under consideration the word base ... would appear hardly suitable to secure the delimitation against subsequent disputes, for it would not be impossible ... that the mountains designated as the boundary should extend, by an insensible slope, down to the very border of the coast." And see ibid., pp. 113-114,

for British acceptance of, indeed insistence upon, this proposition. G. Canning to S. Canning (Dec. 8, 1824): "....The Russian Plenipotentiaries propose to withdraw entirely the limit of the lisière on the coast which they were themselves the first to propose, viz., the summit of the mountains which run parallel to the coast....We cannot agree to this change....Where the mountains are the boundary, we are content to take the summit instead of the 'seaward base' as the line of demarcation." In the end the proposal, mutually accepted, was written into Article 3 of the 1825 convention: "....the line of demarcation shall follow the summit of the mountains situated parallel to the coast...."

269

Ibid., Protocols, Oral Arguments, etc., p. 238. On this see also J.S. Ewart, op. cit., pp. 313-318.

270

See, for example, A. Nevins, Henry White, p. 198, quoting Hay to White (Sept. 20, 1903): "....I have heard from Laurier and Pauncefote directly that they know that they have no case."

271

See M. Pope, <u>op. cit.</u>, p. 297, for the following comment in Joseph Pope's record of his conversation on Sept. 13, 1903, with Lord Alverstone: "He told me he thought we had a convincing case on the Portland Channel and also for a mountain boundary. Adding that he feared our case for the heads of inlets was correspondingly weak. All this agreed quite with my own opinion."

272

H.G. Classen, op. cit., pp. 350-351.

273

From Aylesworth's Cpinion.

274

Canada, House of Commons Debates (Feb. 19, 1902), col. 151.

275

Tbid. (Oct. 23, 1903), cols. 14842-14843.

276

Toid., cols. 14814-14817.

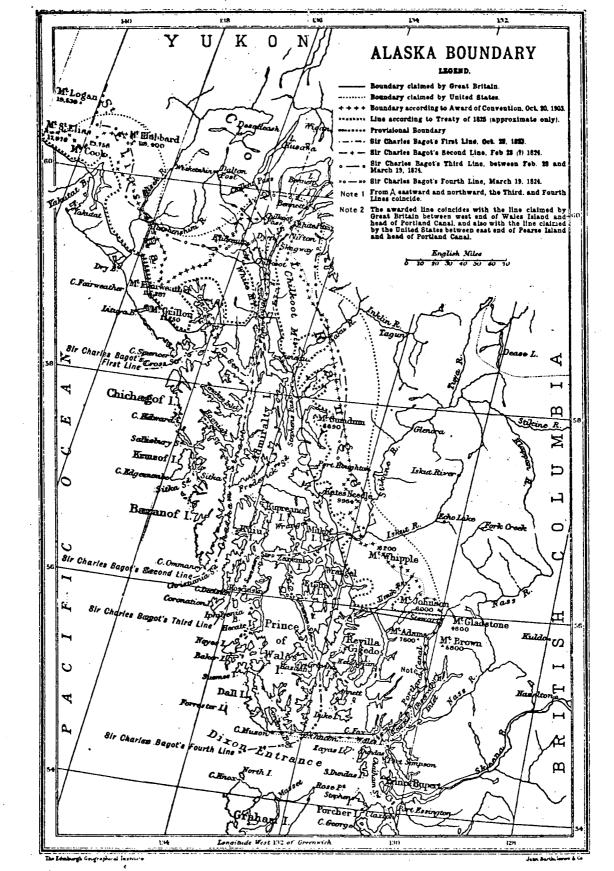
277

Ibid., cols. 14774, 14782.

278

E.g., J. White, Boundary Disputes and Treaties, pp. 957-958.

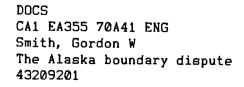
Gordon W. Smith



Prepared by James White, F.R.G.S., expressly for "Canada and Its Provinces."

٢

Ç



|

3

5036 20023848 6



ACCOPRESS 2507

BF - RED	BY - YELLOW	
BG - BLACK	BA - TANGERINE	
BD - GREY	BB - ROYAL BLU	
BU - BLUE	BX - EXECUTIVE	RED
BP - GREEN		
SPECIFY NO.	& COLOR CODE	
ACCO CAN	ADIAN COMPANY	LTD.
TORONTO	CA	NADA