

RY BEPT. OF EXTERNAL AFFAIR.
TERE DES AFFAIRES EXTERIFLIESE

CANADA

FROM SEATO SEA



INTRODUCTION

anada is a land of contrasts. It has golden plains that sweep westward for a thousand miles and merge into a mountainous region five hundred miles wide. Canada is big enough to contain a wasteland a million square miles in size, and also more lakes than any other country. With its narrow cobbled streets one Canadian city, in which French is spoken almost exclusively, resembles a Norman walled town: another, 3,000 miles to the west, has been called "a little bit of old England." Although it contains enough farmland to grow grain for five times its population, Canada is not primarily an agricultural country: it has become a booming industrial nation, most of whose people live in the cities. It is huge in physical size but relatively small in population. In the far north the temperature can drop to 82 degrees below zero Fahrenheit, but on the same parallel of latitude it can also rise to 103 degrees above.

Canadians are themselves a study in contrasts. The two main language groups are English and French and many traditions and customs of both Britain and France have been maintained. This Anglo-French heritage is one of the most important distinguishing features of the country. The two cultures exist side by side, each maintaining a distinct identity, each

supplementing and contributing to the other.

Other ethnic groups have made their own contributions. Areas of Ontario have been settled by Germans and by the Dutch; there are large Ukrainian communities in the western provinces; there is a Muslim mosque in Edmonton, a temple in Vancouver built by Sikhs, and a Russian Orthodox church in Toronto which has ministered to three generations of immigrants from Europe. Thus Canada, while physically part of the new world, has never cut its ties with the old. An independent North American state, it is also an equal partner in the Commonwealth of Nations and is a member of the United Nations and of the North Atlantic Treaty Organization. The development of air travel has given increasing importance to its geographical position. With the exploitation of its natural resources and the growth of its industrial economy, its position as a great trading nation and a world power has become more and more impressive.

It is with these various aspects of Canada—its history and geography, its economic and trading position, its status as a world power, its people and its way of life, its institutions, its culture, its government and its traditions—that this booklet deals.



Her Majesty Queen Elizabeth II reads the Speech from the Throne to open the First Session of Canada's 23rd Parliament. With her is H.R.H. The Prince Philip. Left, Prime Minister John G. Diefenbaker; right, Senator Thomas Haig, Government leader in the Senate

CANADA FROM SEA TO SEA

The Land 4
The People 46
How Canadians Live 60
The Growth of the Nation 74
The Government of Canada 90
The Cultural Fabric 96
The General Economy 120
The Future 134
Maps, Tables, Bibliography 136

ISSUED BY THE

DEPARTMENT OF EXTERNAL AFFAIRS, OTTAWA



Canada's Northland is rich in minerals and in ever-differing scenic beauty

THE LAND

Only the Soviet Union exceeds Canada in size. Stretching almost 4,000 miles from east to west and close to 3,000 miles from north to south, Canada contains 1,500,000 square miles of forest, 500,000 square miles of arable land and one-third of the world's fresh water supply. Its southern boundaries dip down to the latitude of Rome, and its northern islands extend into the Polar ice cap. One of its Atlantic coastal cities, St. John's, is closer to Paris than it is to another Canadian city, Vancouver, on the west coast.

Yet, in spite of its size, Canada is sparsely populated, supporting (in 1957) only about 16,500,000 people on its 3,800,000 square miles of forest, rock, tundra, lake, muskeg, farmland, mountain and prairie. Half its population is clustered within one hundred miles of the Canadian-United States border. Ninety per cent lives within two hundred miles of the same border. On latitudes where European cities thrive (Oslo, Leningrad, Edinburgh) no similar Canadian community exists.

The existence of three great expanses of semi-barren territory—The Canadian Shield, the Arctic and the Western Mountain Ranges—helps to explain why more than three-quarters of the land is uninhabited save for a few tiny settlements.

In the north-east, girding Hudson's Bay, lies the Canadian Shield, a forbidding expanse of Precambrian rock, rounded hills, lakes and swamp, that blankets half Canada. Once a mountain region, it has been worn by eons of erosion. The glaciers of the Ice Age scraped away most of the soil and, except in one glacial clay belt in northern Ontario, little of the area is suitable for agriculture. Although the Shield contains innumerable lakes, navigation is not easy because the rivers are shallow and the natural drainage pattern was disrupted by the moving sheets of ice.

The rugged nature of the Shield makes road and railroad construction extremely expensive. One of the great continental feats of engineering was accomplished in the last century when the line of the Canadian Pacific Railway was blasted through the Pre-

A section of rocky coastline on Canada's east coast



cambrian barrier north of Lake Superior. Even as late as 1957 there was no railway and only one short allwinter highway within the borders of Canada's vast Northwest Territories. largely because of the nature of the terrain. Only on the southern margins of the Shield has there been any real metropolitan settlement.

And yet the Shield is one of Canada's greatest assets. It contains most of the nation's mineral, forest largely to the country's prosperity.

Grounds or tundra covering an area that stretches from the Arctic Ocean almost as far south as the latitude of Copenhagen. Here only a few Eskimos live.

mountains, five hundred miles wide.

Some of these peaks rise to twelve thousand feet, giving interior British Columbia an alpine climate. The best known of these ranges are the spectacular Rockies.

Climate

The poet Kipling called Canada "Our Lady of the Snows", and, in fact, most of Canada has a continental climate with a long, cold winter. and water resources and contributes However, even as far north as the Yukon the summers can be almost To the north are the Barren tropical in their intensity, and there are places on the Pacific Coast that seldom experience the traditional Canadian white Christmas. Semitropical plants, such as magnolias and azaleas, flourish in some Canadian On the west is the great belt of cities, and a stalk of wheat has been known to grow as much as five feet in

Section of the Georgian Bay Islands National Park



a single month as far north as the Mackenzie Valley in the Northwest Territories.

The eastern coastline is chilled by the Labrador current which sweeps down from the Arctic Ocean to bring sub-Arctic conditions as far south as the latitude of London. St. John's, the salty capital of Newfoundland, is actually farther south than Paris, but, because of the icy waters surrounding it, its climate is very different. Spring does not reach it any earlier than it reaches Fort Simpson, a fur-trading post in the Northwest Territories, a thousand miles closer to the North Pole.

Another climatic influence is the great inland ocean of Hudson Bay, a cold expanse of Arctic water, larger than France, that penetrates the heart of the continent. The mean tempera-

The rugged nature of the Canadian terrain makes road and railroad construction difficult and costly







ture of the populated part of the prairies in January is about five degrees below zero Fahrenheit.

The Spirit of the Land


It is not surprising that few Canadians have seen all of Canada; what is surprising is that so many have seen so much. Large numbers of Canadians, especially the English-speaking citizens, have left the place of their birth to settle in other areas of Canada. Almost one-third of British Columbia's residents, for instance, were born elsewhere; one in eight Canadians born in the Atlantic Provinces have moved to other parts of Canada; and it is a long-standing joke that it is difficult to find a native Torontonian in Toronto.

This movement helps to give to the nation a sense of cohesion that is belied by the physical appearance of the land. For Canada looks like several countries rolled into one. The green alpine lakes of the Rockies, ringed by violet slabs of rock, bear no resemblance to the flat prairie country, which stretches for a thousand miles—a golden sea at harvest time. Contrasted with the neat orchard land of the Niagara Peninsula, with its white farmhouses and bright red barns, the tattered coastline of Newfoundland, torn by shrieking gales and shrouded in mists, seems part of another planet. The

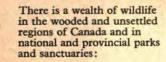
- 1) A farm in Eastern Canada
- 2) A sandy beach in Prince Edward Island
- 3) Gently rolling grasslands in Saskatchewan
- 4) Horseshoe Falls at Niagara Falls, Ontario
 - 5) St. Mary River in Alberta
 - 6), Glacier in British Columbia



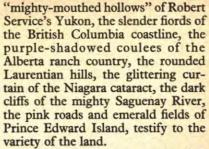








- 1) Mountain goat surveys his domain (Banff National Park, Alberta)
- 2) Buffalo, now protected in Western Canada
- 3) Beaver at work (Jasper National Park, Alberta)
- 4) Loon, often heard, seldom seen. Note loon's necklace
- 5) Bull moose browsing in western lake




It would be wrong to suggest that all Canadian scenery is breathtaking. But even in the monotonous stretches there is grandeur. The stranger who flies across the brooding expanses of the Canadian Shield experiences the thrill of discovery. Here, as far as the eye can see, from horizon to horizon, tens of thousands of rugged little lakes glitter in the sunshine. The native who travels along the rugged shores of Lake Superior senses something of his country's history; the right of way on which he travels was hewn through this cliffland at tremendous cost to help unite the nation.

It takes more than twenty-four hours to cross the Canadian prairies by train, and the scenery changes very little, but the very immensity of this huge stretch of uninterrupted farmland gives visitor and native alike a sense of excitement.


Because the wilderness is only a few hours' drive from the front door of most homes, Canadians live closely with nature. Urban life is played on a narrow stage behind which stands the backdrop of the frontier. A Canadian editor once remarked, "every Canadian at some time in his life has felt the shiver of awe and loneliness which comes to a man when he stands alone in the face of untamed nature."


The autumn hunting trip, the





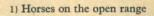




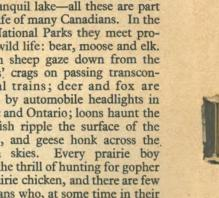


spring fishing week-end, the winter skiing excursion, the summer cottage by a tranquil lake—all these are part of the life of many Canadians. In the great National Parks they meet protected wild life: bear, moose and elk. Bighorn sheep gaze down from the Rockies' crags on passing transcontinental trains: deer and fox are startled by automobile headlights in Ouebec and Ontario; loons haunt the lakes, fish ripple the surface of the streams, and geese honk across the autumn skies. Every prairie boy knows the thrill of hunting for gopher and prairie chicken, and there are few Canadians who, at some time in their lives, have not dangled a line for bass or pickerel, pike, trout, or grayling.

Canadians are perhaps more conscious than most peoples of the interplay of the seasons, for their country's climate is one of sharp extremes. The summers are usually blazing hot. Even as far north as Fort Smith, a Hudson's Bay trading centre in the Northwest Territories. the thermometer has risen to 103



2) Wildfowl abound in Canada



degrees Fahrenheit. The Eastern Canadian autumn is considered the loveliest season of the year. The maples turn with the first frost to gaudy shades of scarlet, orange and maroon, the sumacs to a brilliant crimson and the birches and aspens to pure yellow, so that the entire countryside seems to be aflame.

The winters are invigorating and long. Temperatures on the prairies can go as low as sixty degrees below zero Fahrenheit, but in most other settled parts of Canada they do not often dip far below the zero mark. Most Canadians welcome the arrival of winter, for the crisp, cold days bring a vigour to life which is part of the challenge of the land itself.

Spring comes tardily and is of brief duration: almost overnight the melting snow swells creeks and rivers and even before the snow has gone the hardy crocus gives promise of the warmer days ahead.

Regions of Canada


Because of its enormous size and its complicated geographical structure, Canada may be divided in various ways. Political divisions only roughly approximate geographical and economic regions. A large province, such as Ontario, straddles two different geographical areas; a tiny province, such as Prince Edward Island, forms only a small part of a large economic unit.

Politically, Canada is divided into ten provinces and two northern territories which bear only a rough relationship to the economic regions of the country, which are the Atlantic Seaboard, the St. Lawrence Lowlands, the Prairies, the Pacific Coast and the Frontier.

3) Bear greeting visitors to National Park in Western Canada







The Atlantic Seaboard

Age and tradition and the harsh elements have left their mark upon the landscape and people of the Atlantic provinces. Wind and sea have sculptured the giant needle's eye of Percé Rock in Gaspé and the scores of picturesque bays. The tidal bore of the Petitcodiac River and the reversing falls of Saint John are produced by the spectacular tides of the Bay of Fundy. The historic citadel of Halifax, the ruins of Louisburg, a famous French bastion, and the ancient harbour of St. John's, Newfoundland, put an imprint of civilization upon the rugged, windswept coastline and the washboard contours of the low Appalachian hills. All these attract thousands of tourists every year.

Traditionally the economy of these provinces has been based on the forest, the farm and the sea, though recently minerals have become increasingly important. New Brunswick is almost eighty per cent forested. Nova Scotia draws a great part of its sustenance from the sea. Canada's smallest province, Prince Edward Island, in the Gulf of St. Lawrence, is a veritable kitchen garden; more than eighty-five per cent of its land is arable. The economy of Newfoundland, the newest Canadian province, is historically based on cod from the

famous Grand Banks.

The economy of each province,

however, is much more diversified than this synopsis suggests. Nova Scotia, for instance, is famous for its apples and other farm products; in-

Much of the economy of the Atlantic Provinces is based on the sea. Here a catch is being handled at Halifax, N.S.



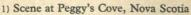


- 1) Fishermen making a successful haul
- 2) Eaton Canyon Falls, Labrador – Ungava area
- 3) Some of Canada's finest apples come from the Annapolis Valley in Nova Scotia







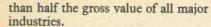


deed half its land is suitable for agriculture. Prince Edward Island is noted for fox fur and lobsters as well as for the quality and size of its potatoes. Newfoundland is a large pulp and paper producer.

In addition, the three larger provinces have sizable mineral deposits. The soft coal mines of Nova Scotia and the iron ore deposits at Bell Island in Newfoundland maintain a steel industry concentrated around Sydney on Cape Breton Island in Nova Scotia. Three spectacular base metal finds in New Brunswick, all made since 1952, are having a marked effect on that province's economy-still dominated by lumber whose products in 1955 totalled more



2) St. John's Harbour, Nfld.




One of the most dramatic developments has been in Newfoundland. This Province is split into two sections: the island, Newfoundland, lying well out in the Atlantic, and Labrador, a much larger land mass on the mainland, whose vast resources of minerals (chiefly iron), pulpwood and hydro-electric power are only now being exploited. Manufacturing has developed more slowly in the Maritimes than in other parts of Canada. There are sugar refineries at Dartmouth, Nova Scotia, and Saint John, New Brunswick, a textile industry in both provinces, and some light manufacturing.



3) Oxen team near Digby Neck, N.S.

4) Shipbuilder in the Atlantic Provinces





The St. Lawrence Lowlands

The St. Lawrence Lowlands might be called the cradle of Canada. The long arm of the great river and the five Great Lakes which it drains form a water highway that enters the continent's heart. This was the ancient route of the fur traders and missionaries who made possible the eastwest flow of population on a continent where most natural routes run north and south. On the shores of this huge river and these lakes Canada had its beginning, and the tourists who travel from Quebec to Niagara Falls can see evidence of this everywhere.

They can see it in the narrow twisting streets of Quebec, one of the few cities in North America that has a distinctly European look, and in the characteristic farms running back from the river. They can see it in the

stone buildings of classic design that distinguish Kingston, Ontario, and in the restored logs of old Fort York within the modern city of Toronto. They can see it in the effigies, busts, monuments and memorial plaques in public buildings and on city streets that commemorate the wealth of historic incidents along this remarkable seven-hundred-mile stretch of riverland. The statue of Champlain, the great French founder and explorer who first reached the Great Lakes, rises above the streets of Quebec City; the stone figure of Brock, the British general who turned back a

- 1) Vacationers on the Gaspé coast
- Products of Quebec forests are processed in the shadow of the Parliament Buildings, Ottawa




1) Newsprint for the world press

2) Logging on the Gatineau River in Quebec Province









3) A bumper crop of buckwheat

- 4) Government House, residence of the Governor General, at Ottawa
- 5) Haying on an Ontario farm



5



1) Montmorency Falls near Ile d'Orleans bridge, Quebec

2) Tobacco farm near Delhi, Ontario

3) Montreal, Quebec, Canada's largest city, seen from the slopes of Mount Royal





United States military advance on Canada in 1812, stands high on a column at Queenston Heights near Niagara Falls.

If the Lowlands tell the story of Canada's past, they also probably hold the key to its future. The country's largest cities, Montreal and Toronto, each with a population exceeding a million, lie in this area, as does Ottawa, the National Capital. The greater portion of the country's manufacturing industry is also located here. On certain sections of the

4) Uranium mine at Blind River, Ontario



modern highway between Niagara Falls and Oshawa, Ontario, the factories and industrial plants stand side by side mile after mile. They make sweaters and buttons, tinned milk and whiskey, roller bearings and plastic table tops, automobiles and steel girders, aircraft and cheese—almost everything that Canadians eat, wear, use, drive, or make for export.

In the Lowlands are concentrated most of the main industrial and population resources of Canada's two largest provinces, Quebec and Ontario. Both these provinces are also enormously wealthy in natural resources, Quebec producing the largest volume of hydro-electric power in Canada and Ontario the largest amount of mineral wealth. Ouebec mines seventy per cent of the world's asbestos; Ontario is the world's greatest source of nickel. Both are gold producers; both have huge pulp and paper industries. Ontario is responsible for half of Canada's manufacturing, Quebec for about one-third.

Beyond the factories and the booming cities and along the superhighways lies some of Canada's richest agricultural land. Although Ouebec has become a highly industrialized province, almost two-fifths of its male working force still follows the ancient farming tradition. And the great wedge of southern Ontario's Niagara Peninsula is still the nation's largest orchard, producing peaches, apples, pears, grapes, cherries, and plums (for a section of the peninsula is on the same latitude as northern California). Much of the land along the escarpment that fronts Lake Ontario, however, has now been given over to manufacturing, a change that has been accelerated by the construction of the St. Lawrence Seaway.

The Prairies

Save for the common blessing of a rich and productive soil, the Canadian Prairies bear little resemblance to the St. Lawrence Lowlands. After the busy industrial cities and towns in Ontario and Quebec the almost empty plains, stretching endlessly to the horizon, are a striking contrast.

The cities are smaller here. Winnipeg, Canada's fourth largest city, exceeds 350,000 in population, but only two others, Edmonton and Calgary, have more than 100,000 residents; Regina, the capital of Saskatchewan, has 90,000. Most of the people live in smaller communities strung out along the lines of the railroads like beads on a string. The smallest of these settlements may consist of only a house or two flanked by a cluster of barns and sheds protected by a clump of trees; the larger ones are often dominated by the familiar row of grain elevators whose functional architecture is distinctively North American.

The plains slope gently toward the Rockies so that Calgary, in the foothills, is 2,700 feet higher than Winnipeg, 800 miles to the east. On the rolling and generally treeless country between these two points is grown the world's finest hard wheat. The average crop is 450 million bushels, but in a good year as much as 700 millions have been harvested.


Here are the "wide-open spaces". Saskatchewan wheat farms and Alberta ranches often encompass several square miles. The people are used to travelling great distances and


Harvest time on the Prairies as the earth yields up its golden store of wheat

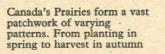














the prairie farmer battles the elements in his efforts to produce a cash crop





■ 1) Oil wells dot the Prairie wheat fields

working long hours. The city streets are broad and the rivers long. The Saskatchewan-Nelson river system flows for 1,600 miles from the mountains to Hudson Bay, bisecting the three Prairie Provinces.


It was this rich agricultural land that attracted the immigrants who poured into Canada from Europe and helped to populate the Prairies in the first decade of the twentieth century. As a result, Canada has become one of the world's great wheat-exporting countries. But, although Manitoba, Saskatchewan and Alberta are known as the Prairie Provinces, the cultivated plains really form a small fraction of their total area. As do most Canadian provinces, they stretch into the unsettled northland and draw much of their sustenance from it. Manitoba, for example, lies partially within the Canadian Shield and recent mineral discoveries, such as the copper-nickel deposits at Lynn Lake and Moak Lake, are becoming important in the province's economy. One of the big post-war developments in Saskatchewan has been the discovery, on the northern boundary of the province at Beaverlodge, of large uranium deposits which now account for about forty per cent of Canada's uranium.

The significant change in the prairie economy, however, has been brought about by continued discoveries of oil in all three provinces but largely in Alberta, whose Turner Valley District has been a producer since 1914. Ninety per cent of Canada's oil comes from this province, where production has been increasing year

by year since the discovery of the Leduc field near Edmonton in 1947. By 1953 oil had replaced gold as Canada's most important mineral, and it is expected that the three Prairie Provinces may eventually produce about half as much oil as the entire United States. Pipelines have already been built and more are being constructed to carry both oil and natural gas to the industrial markets of Eastern Canada and the Pacific Coast. In 1956 the Prairies produced 127 million barrels of oil. The Athabasca tarsands of northern Alberta, still unexploited, are estimated to contain at least 250,000 million barrels of oil and total prairie reserves are ten times as great.

2) Storage silos near Regina, Saskatchewan 3) Grain elevators at High River, Alberta





The Pacific Coast

The train traveller, quitting the Prairies, spends almost a full day in the cloud-topped mountain belt of British Columbia before plunging into a wet and luxuriant forest world. Here the Douglas fir and red cedar soar to enormous heights, straight as church spires and older than historic Canada. Underneath these evergreen giants lies a thick and sometimes impenetrable tangle of matted undergrowth that bears testimony to the heavy rainfall and temperate climate of the coastal strip.


The climate of the coast has been

compared with that of England; this is perhaps why many immigrants from Great Britain settle in Vancouver on the mainland and in Victoria, the capital of British Columbia, on the southern tip of Vancouver Island. Both cities have little winter snow, although the annual rainfall in Vancouver is 54.5 inches. In Victoria, golf can usually be played on Christmas Day and flowers bloom in December. Most of British Columbia's population is clustered in this verdant southwest corner, although pockets of settlement are to

1) One of British Columbia's many towering trees

2) Beauty of winter in Mount Revelstoke National Park, British Columbia






1) Mount Robson, British Columbia

be found in the narrow but fertile valleys that run north and south between the mountain ranges—in the Okanagan, famous for its orchards; in the Kootenay, a mining and smelting region; and in the Fraser Valley, a mixed farming area. Another settled area is the Cariboo, once famous for its gold, now known for its cattle and sheep ranches.

The presence of tall peaks and tall timber on the one hand and the ever-changing ocean on the other has made British Columbia one of Canada's most beautiful provinces. Mountain and lake resorts, guest ranches, fishing and hunting lodges and beach





2) Kemano power development, nestled amid towering British Columbia mountains

3) Vancouver, British Columbia, Canada's gateway to the Orient

4) Plywood from British Columbia forests





areas are linked by winding scenic highways that attract tourists from all parts of the continent.

The industrial coastal strip is nurtured by a great hinterland region. Although British Columbia ranks third among Canadian provinces in manufacturing, its economy is still largely based on its natural resources, the chief of which is coastal timber. The enormous stands of Douglas fir, some of the trees three hundred feet high and ten feet thick, together with cedar, spruce, pine and hemlock, provide the province with forty per cent of its income. Indeed, ninety per cent of British Columbia is suitable for little else than lumbering: there is forest everywhere, even in the settled areas, to the delight of the tourist driving along the scenic Malahat Drive outside Victoria, or through Vancouver's Stanley Park.


The economy of the Pacific Coast Region is sustained by three other main resources: first, the minerals of the Cordilleran region (British Columbia ranks third among mineral-producing provinces in Canada); secondly, the great fishing industry, chiefly salmon, which earns the province sixty million dollars a year; and thirdly, hydro-electric power, still largely undeveloped. British Columbia's mountains hold an enormous water reserve that gives it the second highest hydro-electric potential in Canada.


1) Lumber storage depot, Port Alberni, Vancouver Island, British Columbia

2) Mechanized sight-seeing in British Columbia

3) With an abundance of water power, British Columbia ranks third among Canada's provinces in manufacturing







South Nahanni River in the Northwest Territories, the winding route of the Alaska Highway, the storied goldfields of the Klondike, the blue expanse of Great Bear Lake, the bald Arctic islands imprisoned in the frozen sea—all these form part of the Frontier.

Here one senses again the vastness of Canada. A single Arctic island, Baffin, is twice the size of New Zealand. A single river, the Mackenzie, is half as long again as the Danube. Two northern lakes, Great Bear and Great Slave, are each larger than The Netherlands. One system of mountains, the Mackenzies, covers an area as large as Great Britain.

This frontier country extends to the very margins of some of the principal cities and Canadians are always conscious of its presence. The Laurentian hills form part of it, and these can easily be seen from Parliament Hill in Ottawa or from Dufferin Terrace on the ancient citadel of Quebec City. In Edmonton, Alberta's capital, bush pilots and uranium prospectors arrive with bales of fur or sacks of ore samples. In Vancouver, a schoolboy sunning himself on the beach is only a few hours away from ski slopes in the coastal mountains where the snow can be four feet deep even in June.

Along the southern edge of the

The Frontier

If there is variety in the thin strip of populated land that runs for four thousand miles along the Canada-United States border, there is even more contrast in the unsettled areas

that comprise four-fifths of the country. The mountain regions and the northland contain within them several separate worlds, each quite different. The treeless tundra or Barren Grounds, the knife-sharp peaks of the great St. Elias Range in the Yukon, the dizzy canyons of the

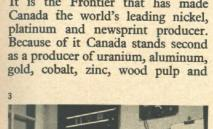
- 1) Eskimos on Baffin Island, Northwest Territories
- 2) Water transportation is vital to Canada's Northland
- 3) Eskimos play an increasingly valuable role in Canadian development. Eskimo radio operator at Cambridge Bay, Northwest Territories

Frontier there are some fairly large communities-such as the pulp and paper towns of the Province of Ouebec (Shawinigan Falls has a population of more than twenty-five thousand), the mining towns of Ontario (Sudbury, the great nickel centre has upwards of forty thousand), or the interior communities of British Columbia (Trail, the smelting city, has almost twelve thousand). North of the fifty-fifth parallel of latitude only one settlement (Yellowknife in the Northwest Territories), exceeds three thousand in population.

But the size of the population bears no relation to the wealth of the Fron-



tier, for here are concentrated most of Canada's mineral, hydro-electric power, timber and pulp resources. It is the Frontier that has made





hydro-electric power, fourth as a producer of lead.

The Frontier can roughly be divided into five areas:

The Yukon is perhaps the bestknown section of the Canadian North. The gold mining region of the Klondike has produced some \$300 million since 1896, and the base metal mines at Keno provide large quantities of silver, lead, and zinc. Plans are underway to harness the headwaters of the Yukon River, which is believed capable of producing more than three million kilowatts of hydro-electric power, one and one half times as much as the Canadian installation at Niagara.

The Mackenzie Valley of the Northwest Territories lies east of the Yukon. Its main resource has been fur-muskrat, beaver, stone marten,



fox. There is some farming, and such surprising crops as watermelon, corn and tomatoes are often grown successfully, but transportation costs have so far made large-scale agriculture

impractical.

Two new resources, still largely undeveloped, are oil and base metals. During the Second World War there were sixty-one producing wells at Norman Wells. Exploration by several companies now suggests that oil reefs are to be found for most of the length of the Mackenzie. The biggest mineral find along the Mackenzie system



н



has been a belt of lead-zinc ore, on the south shore of Great Slave Lake, thought to be one of the largest on the continent.

The Arctic Archipelago comprises a vast agglomeration of treeless islands that extend north from the harsh Arctic Coast to the seas surrounding the Pole. These islands cover more than half a million square miles and vary in size from tiny dots on the cold sea to huge masses such as Baffin Island, which is almost a thousand miles long and contains mountains six thousand feet high and ice caps a quarter of a mile thick. Only a few white men occupy these islands, whose summer temperatures rarely rise

1) Aerial view of Churchill, Manitoba

2) "Land of the Midnight Sun"

above fifty degrees Fahrenheit. This is the land of the Eskimo. So far the main resources here have been fur and fish.

The Cordilleran Belt consists of three great mountain systems—on the west the Coastal Mountains, on the east the Rockies and Mackenzies, and in the centre a series of ranges of which the picturesque Selkirks are the best known. This mountain belt, five hundred miles wide, contains ninety-seven peaks higher than ten thousand feet. Here are to be found the great National Parks that attract thousand's of tourists; the best known. Banff and Jasper, whose enormous icefields, towering peaks and green lakes have made them year-round playgrounds.

The resources of the Cordilleras are varied and not yet fully developed. The Coastal Mountains are gold producers; the Rockies contain large Canadian miners must be prepared for any emergency. Here a mine rescue team at the Frood-Stobie mine at Copper Cliff, Ontario, receives instructions during a regular training period.



2) Iron mines at Steep Rock, Ontario. This new Steep Rock development involved the draining of a 15-mile long lake and the drilling of a 2,000-foot tunnel through solid rock



deposits of coal. The Selkirks are known for base metals, and the great Sullivan Mine of the Kootenay district is one of the largest lead-zinc producers in operation. The most spectacular new project has been the establishment of an aluminum industry at Kitimat on the Pacific Coast. Here, an immense hydroelectric potential was exploited by tunnelling through the Coastal Mountains and tapping the water storage of the interior. This may give British Columbia its third largest city and the success of the project will undoubtedly encourage other electrometallurgical industries to move farther north.

The Canadian Shield, sweeping in an enormous arc around Hudson Bay, covering parts of six Canadian provinces, most of the Northwest Territories, and roughly half the country, is now recognized as the treasure chest of Canada. Its southern borders are outlined by a series of boom towns, each dependent on one of the varied resources of this bleak rockland. The Shield produces ninetyfive per cent of Canada's copper, eighty-four per cent of its iron, seventy-five per cent of its pulp and paper, and all its nickel, cobalt, platinum, titanium, and uranium.

Some of the Shield's resources, such as gold, nickel, lead, silver, zinc,

pulp and paper, and hydro-electric power, have been known and exploited for years. Others, such as iron, titanium, and uranium, have only recently been developed.

The Shield's pulp and paper production provides Canada with its greatest industry, accounting for thirty-four per cent of the value of its exports. Most of it is concentrated in the Provinces of Ontario and Quebec.

Two recent iron discoveries, one at Steep Rock, Ontario, the other on the Quebec-Labrador border, are expected to affect greatly the Canadian economy of the future. The Quebec-Labrador iron development was made possible by the investment of \$235 millions, much of which went to build a 360-mile railroad across the Shield north from the St. Lawrence River. The Steep Rock development involved the draining of a fifteen-mile-long lake and the drilling of a two-thousand-foot tunnel through solid rock.


The rivers that pour down from the Shield can yield millions of horse-power. Some, such as the Ottawa, the St. Maurice and the Saguenay, have already been developed and support large industries. The harnessing of the Bersimis in Quebec is expected ultimately to produce approximately a million and a half kilowatts. Even more spectacular is the Hamilton River in Labrador whose Grand Falls, like the Yukon River, may ultimately produce three million kilowatts of hydro-electric power.

But great sections of the Shield are still only imperfectly explored and developed and much of the future of the nation may rest in resources still undiscovered in this vast area.

THE PEOPLE

eographical position and histori-





I cal background have combined to impart to Canadians certain distinctive and, they believe, recognizable national characteristics. While they are typically of the New World, they have not completely cut their formal ties with the Old. Canadians do not think of themselves as Europeans, nor do they call themselves Americans. They differ from both, while having something in common with each. An observant visitor notices several

things about Canada and its people. He notices that in dress and manner they are generally North American and that their newspapers, sports events and entertainments are strongly influenced by those of the United States. He also notices that many of their institutions are British in character and that the appellation "Royal" is frequently used in naming a yacht club, a theatre, a ballet company or a military unit.

He notices something else. Canada is a country of two main languages and cultures. Packaged goods in daily household use bear instructions in both French and English. Banknotes, stamps and government documents are printed in both languages. The business of the Senate, the House of Commons and the federal courts is conducted bilingually. This Anglo-French relationship is a fundamental aspect of life in Canada.









French-Speaking Canadians

The two-language pattern was established almost two centuries ago following the British conquest of Quebec. The French, who first settled Canada, retained their language, religion, culture and traditions. Today their descendants make up more than thirty per cent of the population.

Although most French-speaking Canadians live in Quebec, there are also large numbers in New Brunswick, Ontario and Manitoba and varying concentrations in the other

provinces.

With its twin-spired churches, its wayside shrines, its distinctive rural architecture, its regional cuisine and its Gallic spirit, Quebec is quite different from other Canadian provinces. There is an impression of history here, and of established tradition, that is not found in the newer parts of Canada. Almost all Frenchspeaking families trace their ancestry back to the earliest settlers; the steep streets of Quebec City have an old European look; the long narrow farms along the St. Lawrence are reminders of another age when each farmer needed river frontage. Ouebec is predominantly a Roman Catholic province; members of various religious orders are familiar sights on the streets of the cities and the curé is a prominent figure in village life. Quebec's schools, universities, civil courts and labour unions differ significantly from their counterparts in the other provinces.

French Canada has a cultural life of its own distinct from that of English-speaking Canada but related to that of France. Its own radio and television networks produce original programmes that range from popular amateur talent shows to highly sophisticated plays. It has its theatre, literature, music; its newspapers and magazines. Plays and revues dealing with contemporary life are produced in the Montreal theatres, popular tunes composed in French Canada are whistled in the streets, novels by French Canadian authors are widely read.

But the two cultures, which seem so distinct, sometimes merge. Frenchand English-language drama companies compete regularly in national festivals. Art galleries throughout the country display the work of painters from all parts of the country. Many books originally written in one language are translated into the other. Television and radio programmes originally produced for French Canada are often seen or heard on Englishspeaking stations. A television dramatic series based on the life of a French Canadian explorer, Pierre Radisson, was produced in both languages. A popular dramatic serial dealing with the life of a Frenchspeaking family in Quebec was also produced in English for television viewers in other parts of the country. Thus, the two main cultural streams enrich Canadian life.

French-speaking Canadians trace their ancestry back to the earliest settlers from France. Retaining their religion and their traditions, they have a distinctive culture which enriches

Canadian life



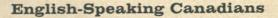












The other Canadian provinces are mainly English-speaking. Most recent statistics indicate that 47.9 per cent of all Canadians are of British stock. The Atlantic Provinces have the highest proportion (almost seventy-five per cent) and, next to Quebec, the Prairie Provinces have the lowest (forty-five per cent). During the American Revolution large groups of pro-British settlers (known as United Empire Loyalists) fled the Thirteen Colonies for the British havens of New Brunswick and southern Ontario and they and their descendants have had an influence out of all proportion to their numbers.

More than three million of the population are of Scottish and Irish descent. Many of the early fur traders and explorers were Scottish. Three of them, Mackenzie, Fraser and Thompson, gave their names to three of Canada's great rivers. Such place names as Inverness and Glengarry tell their own story of Scottish settlement. In part of Nova Scotia, Cape Breton Island, the Gaelic tongue is in current use; here the kilt is a familiar sight and the traditional Highland games an annual event. In business, public life, agricultural settlement, and education the Scottish people have played a leading part. Some of the country's banks and universities were founded by Scottish immigrants and many of their presidents today are of Scottish blood.

The Irish came to Canada during the terrible potato famine of the nineteenth century and settled in large numbers in New Brunswick and Ontario. Irish lumbermen played an especially colourful part in the early development of the country.








The Indians of Canada are experiencing the impact of the nationwide expansion and are playing a role of growing importance in the Canadian economy:

- 1) This Indian girl is a qualified laboratory technician in the St. Boniface, Manitoba Hospital
- 2) Jimmy Sewid, of Alert, British Columbia, left, operates a salmon fishing fleet off the West Coast
- 3) Eskimo grandmother Manny and grandson John L., at Chesterfield Inlet, Northwest Territories





Immigration

Canada is not the melting pot that the neighbouring United States is frequently said to be. It has been called, more correctly, a mosaic. Within the national community the Anglo-French relationship has established a pattern which is being followed by the smaller ethnic groups. Thus Canada resembles a patchwork; the components contributing to the whole while at the same time retaining some of their European characteristics.

Germans today make up the third largest ethnic group in Canada and are followed by Ukrainians, Scandinavians, Dutch and Poles. At the

1) Immigrants crowd the deck of this vessel as it arrives in Canada

2) Canada is a church-going country in which full religious freedom is enjoyed time of the 1951 census, these five groups made up fourteen per cent of the total population. Native Indians and Eskimos make up only about one per cent.

Since the Second World War a new wave of immigration has added further variety to the Canadian mosaic; in the years 1945 to 1957, almost 1,700,000 people from more than forty countries settled in Canada. Of these the largest numbers came from the British Isles. Other important countries of origin, in descending numerical order, are Germany, Italy, and The Netherlands. Many thousand of Hungarians have found refuge in Canada.

It is symbolic of the changing economy that the goal of these new Canadians is no longer the agricultural lands of the Prairies as it was for earlier waves of immigrants. More than half of the new arrivals have settled in industrial Ontario.


Religion

The diversity in national origin is paralleled by a similar diversity in religion. Forty-three per cent of the people are Roman Catholics, and French Canadians make up almost three quarters of this number. The largest Protestant denomination is the United Church, a union of Methodists, Congregationalists and some Presbyterians; the next largest is the Anglican. Presbyterians, Baprists and Lutherans and members of the Jewish faith rank next in numbers. Other faiths flourish, including Greek and Ukrainian Orthodox, Mormon, Pentecostal, Christian Scientist and Jehovah's Witnesses. In addition there are several secluded sects such as the Doukhobors, Hutterites and Amish, who fled to Canada from religious persecution and are settled in tightly-knit communities across the land.

Canada is a church-going country and still retains a good deal of its nineteenth century puritanism. Sunday is a quiet day, with most places of business and entertainment closed.























Places of worship of all denominations are centres of community activity in every part of Canada







Canadians enjoy one of the highest material standards of living in the world. By the mid-1950's the average annual income of a Canadian family of four had approached \$4,500. Friday had replaced Saturday as pay day and the two-day week-end had become generally standard.

More than half of all Canadian families now own an automobile and virtually every household has one or more radios; one in three has a television set; two out of every three own

their own homes.

The housewife does most of her own work, because domestic servants have become a rarity. But she has mechanical servants to help her. Four out of five housewives, for instance, have an electric washing machine; fifty-one per cent own vacuum cleaners. The man of the house too is likely to do a good deal of work once assigned to servants. Many have workbenches in the basement, equipped with power tools for doing various kinds of carpentry and handiwork, and many paint their own houses.

Shopping trips are made, to a large extent, by automobile. In many rural areas the traditional "general store", a cluttered emporium whose merchandise ranges from biscuits to television sets, is still the centre of the community although its numbers are dwindling. But in the cities and suburbs it has been replaced by its modern counterparts, the department store, the shopping centre and the "supermarket". In these retail outlets the shopper can buy almost every article of merchandise in current use.

As each year goes by the Canadian finds himself with more leisure. He uses it in hundreds of different ways. The great sports spectacles—hockey




HOW CANADIANS LIVE

in the winter, baseball in the spring and summer, football in the autumn—draw hundreds of thousands. Bowling, tennis and golf are popular sports. Young people (and some older ones too) enjoy dancing and the country "square dance" of pioneer times is again very popular. Television, reading and record playing occupy many free hours.



- Many Canadians live in homes similar to those shown here
- 2) An example of the use of wood in Canadian domestic architecture
- 3) A modern Canadian kitchen





3)-5) Attractively packaged foodstuffs are displayed in supermarkets. Shoppers serve themselves and pay cashiers on leaving the stores



Many Canadians, especially in rural areas, still trade at the traditional "general store", but in cities and suburbs the department store, the shopping centre, and the "supermarket" attract the shoppers

- 1) Personal service from the owner of the general store
- 2) This shopping centre is representative of many now in business throughout Canada

















Recreation



Canadians in increasing numbers spend their leisure time enjoying the natural playgrounds with which the country is richly endowed. Canadian sports attract thousands as participants and spectators

An enormous amount of time and Social Benefits energy is devoted to community activity. Hundreds of thousands belong to the various service organizations and fraternal societies which meet regularly and engage in projects for raising funds for charitable purposes. One-third of all the wage earners and salaried workers in Canada belong to labour unions. Hundreds of thousands more belong to professional societies, civic associations, religious lay groups and various other private years. clubs connected with their vocation, their hobbies, their community or supplemented in two ways; by more their church. There are, for instance, 275,000 parents of school-age children who are members of the parentteacher movement to promote better understanding between home and school.


Canadians today are healthier than at any period in their history and this is, no doubt, partly the result of a wide variety of provincial and federal social benefits. The nation has the second lowest death rate in the world and the sixth highest birth rate. In half a century the life expectancy for men has increased from 48 to 66 years and for women from 51 to 71

Government social legislation is than 500 privately-supported charitable institutions, and by private

- 1) A meal in a camp at the Lakehead
- 2) Canadian hospitals provide skilled nursing
- 3) School of Nursing, Ottawa Civic Hospital







industry through pension, hospital, a further sum to aged persons of surgical and health plans. By 1957, proven need. Needy persons between the number of Canadians enrolled in sixty-five and sixty-nine may receive hospital plans of various kinds was fifty-five dollars if they have lived in approaching four million and a national Canada for at least ten years. If hospital insurance plan was being need is established, blind Canadians organized by the Federal Government in co-operation with the provinces.

are the Family Allowances and Old Age Pensions. All children under sixin Canada for a year are eligible for Family Allowances which amount to six dollars monthly for each child under ten and eight dollars for chilallowances are not taxable.

pension of fifty-five dollars monthly. Some provinces supplement this with

and those who have been totally and permanently disabled, and who are The most important federal benefits over the age of eighteen, also receive a pension of fifty-five dollars a month.

Organized labour has played an teen whose parents have been resident important part in bringing about the large body of labour legislation for the benefit of the wage-earner. (There are about 1.3 million members of labour unions in Canada, most of them dren between ten and sixteen. The affiliated with the Canadian Labour Congress). Provincial and federal Every Canadian aged seventy or legislation provides for minimum over who has been a resident for at standards for hours, wages and a least ten years receives a federal variety of working conditions, though most workers enjoy higher than the minimum standards. The post-war





period has brought a steady improvement in wages and in conditions of work. The trend towards a five-day, 40-hour working week has become general. There are labour relations acts in all provinces to promote collective bargaining and to settle labour disputes.

Since 1941, the Federal Government has operated a contributory scheme of compulsory unemployment insurance and a nation-wide free employment service. With certain exceptions all wage or salary earners making less than forty-eight hundred dollars a year, and others working on a piece-work basis, contribute to the scheme on the basis of their earnings. Weekly benefits range from six dollars to thirty.

Every province has a workmen's compensation law to protect those disabled by industrial accident or disease caused by conditions of work.

The amounts paid are determined by the worker's earnings and the seriousness of the accident; they can go as high as \$4,000 a year. If a workman is killed as a result of his job, his widow and dependants are paid fixed monthly sums.

High standards are enjoyed by the Canadian wage earner, who is protected by enlightened legislation in all provinces:

- 1) This working man and his family enjoy an outing at a picnic ground
- 2) Management and labour work together to solve problems. Here a labour representative speaks in behalf of his fellow workers

Montreal, Quebec; Toronto, Ontario; Vancouver, B.C.; and Winnipeg, Manitoba, are Canada's four largest cities:

- 1) Toronto by night
- 2) Vancouver, with Granville Street bridge in foreground
- 3) Winnipeg, on the banks of the Red River
- 4) Aerial view of Place d'Armes, Montreal


Major Canadian Cities














Street in Arvida



Square in Ham



Street in Dawson Creek



Main street in Charlotteto



Smaller Canadian Communities

Part of business section, Kenora





Montreal Harbour about 1875 and today

THE GROWTH OF THE NATION

The story of Canada is one of not only with the net but with -Brebeuf, the Jesuit martyr, dying for his faith in the fires of the chanting Iroquois; Acadians, driven from their green farmland into bitter exile; the voyageurs in their buckskin, breasting the rapids and lugging their ing and partly French-speaking to crushing loads across rock and muskeg; Simpson, the fur explorer, landing at a remote trading post with all the splendour of an eastern potentate; Franklin, the Arctic explorer, perishing on a frozen island in the shadow of the Pole; the Mounted Police in their scarlet tunics, policing the plains; the Klondike stampeders, pouring down the Yukon in a crazy armada of homemade scows.

The story begins in legend, nearly a thousand years ago, with a storm at sea. A Viking ship blown wide of its course emerges from the mists of the Atlantic and sights new land. Word of a strange continent drifts with the winds and Leif Ericsson, A Norseman, becomes the first European visitor to North America. For three centuries Norse colonies exist on the mainland-exactly where has never been determined—only to disappear, leaving a legend of "Helluland", the country of big flat stones, and "Vinland", a more verdant region farther south.

Then, in the wake of Columbus, seeking the spices and gold of the Orient came John Cabot, a determined Genoese, sailing from Bristol in the year 1497. He sighted the harsh shoreline of Newfoundland, claimed it for England, and reported with glowing enthusiasm that "the sea is covered with fishes which were caught

drama and high adventure, il- baskets". Since that day these waters luminated by scenes of great bril- have seldom been empty of ships harliance and sometimes of great terror vesting the rich cod banks of Newfoundland.


> Now the drama of the struggle for the New World is about to begin, and the story that follows helps to explain why Canada is partly English-speakthis day.

New France

The English occupied the Atlantic seaboard while the French settled along the great St. Lawrence and through this gateway laid claim to half the continent. Jacques Cartier, an adventurous Breton, was the first. In 1534 he established New France by planting a cross at Gaspé Harbour, and in later voyages he pressed on up the mysterious and beckoning river to the present site of Montreal.

The French quickly realized that a fortune in furs could be taken from the new land. The greatest explorer of all, Samuel de Champlain, founded the first permanent settlement in 1604 at Port Royal in what is now Nova Scotia. Four years later on a great cliff overlooking the St. Lawrence he founded Quebec, which became the stronghold of French influence and power in North America.

For a quarter of a century the indomitable Champlain roamed the hinterland, vainly seeking the elusive northwest passage which might lead him to the wealth of China; Lachine, just west of Montreal, perpetuates the memory of that wistful hope. The warlike and powerful Iroquois could not stop Champlain: he killed two of their chieftains in his first brush with



them. Then he pushed as far west as Lake Huron and established an alliance with the Iroquois' enemies, the Hurons.

Settlement slowly followed Champlain's explorations. Trois Rivières was founded in 1634, Montreal in 1642. Then terror struck and destruction followed.

This statue of Samuel de Champlain, the great explorer, overlooks the Ottawa River, historic waterway up which he travelled when he discovered Lake Nipissing in 1615

The terrifying war machine of the Iroquois confederation fell upon the Huron encampments and virtually destroyed them. The Jesuit missions, outposts of French influence, were reduced to ashes and the priests them-

Benjamin West's Death of Wolfe on the Plains of Abraham, Quebec, 1759. The original of this much-copied famous historical painting is in the collection of the National Gallery of Canada, Ottawa

selves were subjected to the agony of martyrdom at the stake. New France had depended for its economic life on the fur trade with the Hurons; now that trade was extinguished and the newly-established settlements were themselves menaced. The colony fought for its existence.

The saviour of New France was neither explorer nor trader but a coldly brilliant statesman, a draper's son named Jean Baptiste Colbert, the First Minister of Louis XIV. He swept aside the rule of the chartered fur companies in 1663 and established a Royal Government. The great Governor of New France, Comte de Frontenac, through a combination of military vigour and diplomacy, made peace with the Indians and won back



the Acadian settlements on the Atlantic that had fallen into the hands of the English attackers from the south. The English recaptured Acadia in 1710, but the French settlers there continued to trouble them so much that after six decades of warfare the English felt it necessary to expel them and disperse them to the south. Newfoundland remained under English rule, although the French established a foothold in 1662 and tried to occupy the whole island. The Treaty of Utrecht in 1713 gave the island to Great Britain, but French subjects retained certain fishing rights.

The French regime in Canada lasted until 1760. The King himself ruled through a Sovereign Council whose chief officers were the Governor, the Intendant and the Bishopthe first responsible for defence, the second for trade and administration, the third for spiritual welfare. Although these authorities often quarrelled, the system worked. Settlers continued to arrive, land was cleared and cultivated, and small industries came into being. The first Intendant, Jean Talon, a man of immense ability, must be given much of the credit for this; under his immigration policy the population more than doubled.

All this time the fur trade flourished as those adventurers of forest and river, the coureurs de bois, roamed far into unexplored territory. By 1670 the French had reached James Bay in the north, the entrance to Lake Superior in the west, and the Mississippi to the south. And the Sieur de la Salle did not stop until he had reached the Gulf of Mexico. Thus France laid claim to half a continent.

Meanwhile, in 1670, the British founded the Hudson's Bay Company under the patronage of Prince Rupert, the King's brother, and began to compete with the French in the north just as other British colonies were competing along the coast of New England to the south. The fur trade of a continent became the great prize in a prolonged struggle—a struggle that became more bitter as Anglo-French rivalries increased in Europe.

Still the French pushed westward. In the 1730's de La Verendrye reached the prairies and his sons pressed as far west as the Black Hills of Dakota.

By mid-century France and Britain were poised for the final act of the drama. The climax came in 1759 at Ouebec, the capital of the scattered French possessions and the symbol of French power. Beyond the city walls on the Plains of Abraham, the history of Canada reached a turning point. It is a dramatic and exciting tale: approaching up river under cover of darkness, Wolfe, the British general, led his men up the shadowed cliffs to attack the citadel; Montcalm, the great French commander, sallied forth at dawn to meet the challenge. Both leaders died in the bloody conflict that followed, but it was Wolfe who, even as he expired, was victorious. Today a single monument at the spot honours both generals, a symbol of mutual respect between two races whose destinies were linked at that moment.

There were sixty thousand French colonists at that time. Their descendants today number nearly 5,000,000 and form almost one-third of the nation.

The Hundred Years to Confederation

The Peace of Paris in 1763 formally ended the war and, after a period of military occupation, the Quebec Act of 1774 confirmed French traditions. French civil law was retained, but English criminal law was introduced. The earlier system of land tenure continued and the Roman Catholic church was granted recognition.

The next year the American Revolution began. There were overtures made to Canada, especially to the French colonists, and even military forays across the border-but without success; the country remained British. Indeed the connection was strengthened by the arrival of forty thousand United Empire Lovalists, refugees who had refused to join in the revolution. These steadfast people, many of them shopkeepers, government officials or professional men, established new settlements in what are now the Provinces of New Brunswick, Ouebec and Ontario.


Slowly these people and other immigrants who had come seeking free land began to change the political structure of the nation. Their demand for representative government was recognized in the Constitutional Act of 1791 establishing elected legislatures. Canada was divided into two provinces, Upper and Lower Canada, now Ontario and Quebec. The provincial governors still retained control through their appointed executive councils, but the first faltering step toward selfgovernment had been taken-and once taken there was no looking back. The political history of Canada from that time on is the story of a people moving toward self-government and

choosing to achieve it by peaceful methods.

While all this was going on, the west and the north were alive with fur-capped men in canoes, as trade and exploration progressed. Furs were the prize and after 1763 the competition for them grew fierce; the wellestablished "Governor and Company of Gentlemen Adventurers of England trading into Hudson's Bay" now had to contend with the North West Company, an energetic coalition of Montreal fur trading houses, who eventually were to combine with the Hudson's Bay Company, Many of these men were Scots. One of them, a Highlander of great tenacity, Alexander Mackenzie, paddled north from Great Slave Lake in 1789, down a great unknown river now bearing his name which led him to the Arctic Ocean. But Mackenzie was bitterly disappointed, for he was seeking the "Western Sea". He knew no rest until in 1793, after a journey of "inexpressible toil", he reached the shores of the Pacific, becoming the first to cross the new continent.

The settlers followed slowly behind the explorers, and industry followed the settlers. A Scottish nobleman, Lord Selkirk, envisaged the possibilities of permanent settlement in the west and, although bitterly opposed by the fur traders, succeeded in establishing a small colony in the Red River Valley near the modern city of Winnipeg. And, with European timber supplies cut off from England by the Napoleonic wars, the North American provinces, especially the Maritimes and Quebec, developed a logging

Sir Alexander Mackenzie reached the shores of the Pacific in 1793, the first white man to cross the new continent



industry. Soon pine and spruce supplanted fur in economic importance and an allied shipbuilding industry began to flourish on the Atlantic seaboard.

Thus were the foundations laid for the second great wave of immigration. Between 1815 and 1850 some eight hundred thousand settlers arrived from the British Isles, mostly from famine-ravaged Ireland. This was more than double the total population of all British colonies in North America in 1800.

Responsible Government

Meanwhile both Upper and Lower Canada were facing political unrest. Many of the governors, strong-willed and arbitrary, acted in direct opposition to the will of the elected assemblies. In 1837 there were two brief revolts. One, in Lower Canada, was led by Louis Joseph Papineau, a reformer who believed that many measures of the British Government were unfair to his French-speaking compatriots. The other, in Upper Canada, was led by William Lyon Mackenzie, an editor and politician, who charged that the ruling clique or "Family Compact" was governing in a manner contrary to the wishes of the people. These twin uprisings were swiftly quelled but they resulted in an investigation of the administrative needs of the troubled colony.

The new Governor who made this investigation was a sensitive aristocrat—John Lambton, Earl of Durham. His report, presented in 1839, was a milestone in the nation's development. It recommended legislative union of Upper and Lower Canada and the ultimate union of all British North America. It also recommended "re-

sponsible government" for the colonies: that is, one headed by a governor who, although appointed by London, would act only on the advice of a government responsible to the people of Canada.

The first recommendation, the union of the two Canadas, was implemented in 1841. Responsible government followed more slowly. In 1849 another remarkable Governor, Lord Elgin, was faced with a highly controversial bill allowing compensation for property losses suffered during the rebellions of 1837. Rejecting demands of the Opposition in the Legislature that he refer the matter to the British Government, he determined to endorse the policy of the Cabinet, with its elected majority, and signed the bill. Tumultuous scenes, culminating in the burning of the Parliament Buildings, took place in Montreal. But the British Colonial Office sustained his decision, and responsible government has never since been seriously challenged in Canada.

Confederation

The American Revolution had split British North America. To the south was a united and independent nation. To the north, stretching from the fur trading posts of the Pacific Coast to the fishing, farming and lumbering communities of the Atlantic, was a series of isolated colonies whose only common bond was a continuing allegiance to Great Britain.

By the middle of the nineteenth century a few imaginative leaders had seen the vision of a single nation incorporating these scattered settlements and stretching from Newfoundland to Vancouver Island.



The Fathers of Confederation

These aspirations had sound economic as well as political justification. There was the scheme for a railway to join the Atlantic seaboard with Upper and Lower Canada; there was also the need to link the western settlements with the established eastern communities to ensure their mutual development. More important was the feeling that all would benefit under some form of economic and political union. But the chief factor, perhaps, was the belief that only a strong transcontinental union could prevent encroachment and possibly eventual absorption by the expanding United States.

Maritime federation was already in the air, and in 1864 the Governments of Nova Scotia, Prince Edward Island and New Brunswick called a meeting in Charlottetown to discuss the matter. The newly united provinces of Upper and Lower Canada asked, and were granted, permission to state views regarding confederation of all British colonies in North America. As a result of these and later discussions, in Quebec and in London, the British North America Act of 1867 created a union of four provinces: Quebec (Lower Canada), Ontario (Upper Canada), Nova Scotia and New Brunswick. The new nation inherited from its component parts full internal autonomy to be exercised through a federal structure reflecting its varied ethnic and regional requirements.

It took four score years for the dream of a country extending from sea to sea to reach final reality. Two years after Confederation, Canada purchased the entire northwest from the Hudson's Bay Company and from this frontier realm formed new provinces - Manitoba in 1870, Saskatchewan and Alberta in 1905. The promise of a transcontinental railway had brought the Pacific colony of British Columbia into Confederation in 1871. Prince Edward Island joined in 1873. In 1895 Britain ceded the Arctic regions to Canada and, in 1949, Confederation of all British territory in North America was completed with the entry of Newfoundland.

The Emergence of a Sovereign Nation

Sir John A. Macdonald, the first Prime Minister and one of the chief architects of modern Canada, was a colourful figure. In retrospect, his vision seems almost clairvoyant.

Macdonald's "National Policy" of transcontinental railways, protective tariffs and western settlement reflected and advanced the nation's determination to establish itself as an independent political entity in North America. The completion of the Canadian Pacific Railway in 1885 opened the west for rapid expansion. Until that time, this had been nearly empty country thinly sprinkled with trading posts, a few small settlements, and bands of buffalo-hunting Indians. The railway changed all that. In a single decade between 1901 and 1911 nearly two million immigrants, large numbers of them from central Europe, entered Canada. Most of them settled on the black farmland of the Prairies to produce a new Canadian staple, wheat.

In these early decades of national life, Canadian statesmen were beginning to voice the objective, later realized, of complete national autonomy, both internal and external, within the framework of a British Commonwealth of Nations. By 1900, the Prime Minister, the eloquent Sir Wilfrid Laurier, could say with pride: "I claim for Canada this: that in the future Canada shall be at liberty to act or not to act . . and that she shall reserve to herself the right to judge whether or not there is cause for her to act . . "

The story of the next half century is the story of Canada's gradual evolution to the position of an international power. As early as 1880 Canada sent a representative to Paris. He was a spokesman for the new nation but not a diplomat in the official sense; the country's relations with foreign powers were then still conducted by the United Kingdom. Canadian representatives played a part in diplomatic negotiations, however, and as time went on Canadian participation increased. By 1909 Canada had reached a stage in its development when a Department of External Affairs became necessary. At first the

Department served as little more than the channel of communication between United Kingdom and Canadian agencies on matters of external policy. But, as time went on, its importance increased and Canada began to take a more active part in those external matters which affected it directly.

The First World War marked the beginning of a new era in Canada's international relations. Its small permanent forces expanded two hundredfold in four years and its industrial development was accelerated to the point where more than \$1,000,000,000 worth of war material was shipped overseas. When peace came, two Ministers of the Borden Government signed the Treaty of Versailles on behalf of Canada. When the League of Nations was being formed, Canada led the British Dominions in a successful claim for individual membership. In 1923, Canada signed its first bilateral treaty (with the United States).

This new status was formally defined at an Imperial Conference in 1926, when the Balfour Declaration stated that the nations of the Commonwealth were "equal in status, in no way subordinate one to another in any aspect of their domestic or external affairs, though united by a common allegiance to the crown, and freely associated as members of the British Commonwealth of Nations." Five years later these principles were incorporated in the Statute of Westminster.

Gradually, responsibility for the conduct of Canada's external affairs moved to Ottawa. The Governor General ceased to be the agent of the United Kingdom Government and became instead the personal represen-

tative of the Sovereign. Communications between the two governments, which had once been conducted through the Governor General, were now on a direct basis; both countries appointed High Commissioners to act as their representatives in mutual negotiations. Representation abroad gradually increased in importance: in 1925, Canada appointed an advisory officer to represent it at international conferences in Geneva; in 1927, it opened its first diplomatic mission abroad, the Canadian Legation in Washington; when, by its own act, Canada declared war on September 10, 1939, it had established six offices abroad.

Just as the First World War had heralded a new era in Canada's relations with the world, so the Second World War marked a further step forward. Canada's mobilization was prodigious. Four out of ten men between the ages of eighteen and fortyfive were in service. Canadian forces were among the first to land in Nazi Europe-at Dieppe-and were in the forefront of the assaults on Sicily, Italy and Normandy. The Royal Canadian Navy, increased from 1,700 to 95,000 in strength, served throughout the world. Total casualties in all services numbered 97,000. Canada developed, administered and largely financed the Commonwealth Air Training Plan, which trained more than 130,000 aircrew members for the air forces of Commonwealth countries.

In spite of its heavy manpower commitments, Canada was able to step up its industrial production until it placed second among the exporting nations of the allied coalition. Fourfifths of these exports were war goods



1) Lieutenant-General E. L. M. Burns, Commander of the United Nations Expeditionary Force, takes the salute from Canadians serving with the Force in the Middle East

for the Allies and, under the Mutual Aid Act of 1943, were given free to any wartime ally. The total of these and other wartime gifts to the Allies from Canada came to \$4,000,000,000. Canada alone of all the allied nations did not accept United States Lend-Lease assistance; it paid cash for all materials received from the United States. The war cost the nation \$19,000,000,000.

Side by side with new international prestige came economic and industrial growth. Canada's economy, originally based on furs and fish, and later on timber and grain, was fundamentally changed in the twentieth century. Aircraft opened up the north and mineral production became important. More important, Canada became a manufacturing country and after the war the trend toward industrialization increased. New discoveries of iron, oil and uranium, new hydroelectric developments in British Columbia and Quebec, focussed the eyes of the world on Canada. The nation's increasing interest in international affairs showed that it was prepared to assume the new responsibilities which its growing power brought with it.

Canada's International Relations Today

The rapid development of Canada's participation in international affairs is illustrated by the statistics of its diplomatic representation abroad. By the end of 1939, Canada had but ten missions abroad. In 1957 the number exceeded sixty. Canada had Embassies in thirty-three countries and High Commissioners' Offices in eight Commonwealth countries. There were four Canadian Legations abroad, twelve Consular offices and three permanent missions to international organizations. A Canadian mission was maintained in Berlin and, as a member of the International Truce Commissions in Indochina since 1954, Canada has assigned diplomatic personnel to Phnom Penh, Vientiane, Hanoi and Saigon.

Canada took an active part in the establishment in 1950 of the Colombo

Plan for aid to under-developed countries in South and South-East Asia and by 1957 had committed \$196.8 million to the Plan. As one of the charter members of the United Nations, Canada has served as a member of the Security Council, of the Economic and Social Council and of all the Specialized Agencies of the United Nations. Canadian troops fought in Korea under the United Nations flag and form part of the United Nations Emergency Force in the Middle East.

Canada has also supported the North Atlantic Treaty Organization since it was formed in 1949 by a group of nations resolved to "unite their efforts for collective defence and for the preservation of peace and security". As a member nation, Canada has not only carried out its obligations

under the Treaty but has also been particularly interested in those provisions under which the NATO countries undertook to "strengthen their free institutions, by bringing about a better understanding of the principles upon which these institutions are founded, and by promoting conditions of stability and well-being".

A measure of Canada's growing responsibilities in world affairs can be found in the record of its post-war financial assistance abroad, through the United Nations and other agencies. By 1957, this amounted to more than \$4,000 million. This is equivalent to \$250 for every man, woman and child in Canada—or almost \$1,200 for every Canadian family: an amount equal, in many parts of the country, to a down payment on a new house.

As a member of the North Atlantic Treaty Organization, Canada plays an important role in its deliberations. Seen here are heads of governments of member nations, meeting in Paris



1) Vietnamese agriculturist trains in Canada under Colombo Plan Technical Assistance Program

2) Canadian printer in Korea teaching skills to Korean printing shop technician





3) Hon. Sidney E. Smith, Canada's Secretary of State for External Affairs, addresses the United Nations General Assembly





4) Canada's permanent representative to the United Nations, C.S.A. Ritchie, exchanges views with the Cambodian delegate

5) A group of Indian scientists who have been studying in Canada under the auspices of the Colombo Plan, say goodbye to Nik Cavell, the former Colombo Plan administrator for Canada



THE

GOVERNMENT OF CANADA

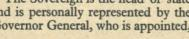
European experience and North American geography both have influenced the manner in which Canada is governed. Like Great Britain, Canada has a parliamentary form of government. One of the major documents giving legal expression to the Canadian form of government is the British North America Act of 1867. Canada has followed the British pattern inasmuch as this Act is supplemented by a wide variety of other statutes together with many longestablished usages and conventions of government, all of which properly form part of the constitutional system. The federal structure of the state, however, owes something to the example and experience of its southern neighbour. The British North America Act is not as specific as the United States Constitution (it makes no mention for instance of Canada's cabinet system of government) but it does lay out in general terms the functions of, and the distribution of legislative authority between, the central parliament and the provincial legislatures. In case of doubt, the courts decide. Thus, matters concerning the country as a whole, such as defence, trade and commerce, banking and transportation, are handled by the Federal Government. But the Provinces are responsible for such local matters as property and civil rights, health, education and municipal institutions.

and is personally represented by the Governor General, who is appointed, provincial election.


usually for a five-year term, on the advice of the Canadian Government. In each province there is a Lieutenant-Governor appointed by the Federal Government.

The Canadian Parliament is composed of the Queen, the appointed Senate, and the elected House of Commons. The members of the House of Commons are elected (from 265 constituencies in 1957) for a maximum term of five years. The House can, of course, be dissolved at any time if the Prime Minister so "advises the Governor General". Dissolution and an election also occur if the government loses the "confidence" -in other words, the majority support—of the House on a major issue.

Almost all members, except the occasional independent, belong to one of four national political parties. One or the other of the two older parties, Conservative (now Progressive Conservative) and Liberal, has been in power almost continuously since Confederation. These parties take their names and many of their traditions from British political parties, but the resemblance is not exact. Two newer parties also compete for support from the electorate. The Co-operative Commonwealth Federation (CCF) was founded in 1932 and corresponds, roughly, to the social democratic parties of Europe. The Social Credit party, initially a group of monetary The Sovereign is the head of state reformers, came into prominence in 1932, when it won a victory in a







The government is formed by the party or combination of parties gaining the largest number of seats in the 265-seat House of Commons. The leader of the majority party becomes Prime Minister and selects the members of his executive or Cabinet from among his supporters, who are normally Members of Parliament. Ministers, individually and collectively, are responsible to the electorate through the House of Commons. Each government department is headed by a Cabinet minister and is staffed by civil servants recruited and promoted by an independent Commission.

The Senate, or Upper House, provides, in the words of Sir John A. Macdonald, an opportunity for "sober

1) The House of Commons, Ottawa

2) The Senate, Ottawa





second thought" in legislation. It consists of 102 members appointed for life by the government. Representation is on a regional basis; each of the principal territorial divisions -the Western Provinces, Quebec, Ontario, and the three older Atlantic Provinces-send 24 members to the Senate; Newfoundland sends six. The Senate's chief function is the review of legislation passed by the elected House. It may also initiate legislation, except for money bills, and no measure can become law until passed by the Upper House as well as by the Commons.

Except for Quebec, which has an appointed Legislative Council, the provincial legislatures are made up of

single elected chambers which function in the same way as the House of Commons. Municipal government is administered by elected city, town or county councils headed by mayors or reeves.

Justice is administered by federal, provincial and municipal courts. Judges, except those in municipal courts, are federally appointed.

The Criminal Code of Canada is based largely on British law; the province of Quebec has retained its own civil code, a direct descendant of the Coutume de Paris. In other provinces the law respecting persons and property is based on the Common Law of England. The Supreme Court of Canada is the final court of appeal.

Edmonton, Alberta







Victoria, British Columbia



Regina, Saskatchewan



Winnipeg, Manitoba





Halifax, Nova Scotia




Charlottetown, Prince Edward Island

Toronto, Ontario



Quebec City, Quebec





Fredericton, New Brunswick

The Provincial Legislative Buildings

THE CULTURAL FABRIC

In its formative years Canada was too busy rolling back the frontier to develop consciously, in any great measure, a distinctive culture. Thus, many of the arts have been largely derivative, reflecting already established trends in Europe and the United States.

Between the First and Second World Wars a change came about, especially in painting and literature, which was stimulated by a sense of wonder about the people and the land. Canadians turned inwards and a feeling of deliberate self-examination is apparent in the arts of the period.

Since the Second World War a new trend has started; the feeling of excitement about the country still persists but, side by side with this, a new approach to aesthetic expression can be detected in art, literature, music and drama. Canada has become more self-assured and articulate and this is reflected in the arts. New maturity can be seen everywhere in the astonishing growth of interest in things cultural.

A milestone was reached on March 28, 1957 when an act of parliament provided for the establishment of a Canada Council for the encouragement of the arts, humanities and social sciences. The objects of the Council are "to foster and promote the study and enjoyment of, and the production of works in, the arts, humanities and social sciences." In

this act, the expression "the arts" includes architecture, the arts of the theatre, literature, music, painting, sculpture, the graphic arts and other similar creative and interpretive activities. Although the act does not define humanities or social sciences, it is generally understood that the former includes all broadly cultural subjects which are covered in a university curriculum-not only the classics-but also philosophy, history, logic, literature, rhetoric, mathematics and languages, while the latter may be taken to include economics, psychology, sociology, political science, geography and law.

Shortly after its establishment, the Council announced a substantial scholarship programme and awarded grants to a number of organizations and individuals engaged in the fields which are its concern. One of the Council's early activities was to establish a Canadian National Commission for the United Nations Educational, Scientific and Cultural Organization.

Painting

In the 1920s, seven landscape artists labelling themselves the Group of Seven broke sharply with the European tradition that had influenced early local painters such as Cornelius Krieghoff, Paul Kane and Homer Watson, and set out to paint the Canadian outdoors in a highly personal style. These men, some of whom are still alive and painting, trekked across Canada from the Barren Grounds to the Atlantic Coast, capturing the rugged beauty of the Canadian Shield, the cold glaciers of the Arctic islands, the needle-sharp peaks of the Rockies,

ON THE FOLLOWING EIGHT PAGES A PORTFOLIO OF PAINTINGS BY EIGHT CANADIAN ARTISTS



Bruno Bobak: Reeds

Ozias Leduc, 1864-1955

J. A. Fraser, 1838-1898

Jean-Philippe Dallaire, 1916-


Jean-Paul Riopelle, 1923-

Fritz Brandtner, 1896-


Alfred Pellan, 1906-

Stanley Cosgrove, 1911-

F. H. Varley, 1881-



OZIAS LEDUC Neige dorée Collection: The National Gallery of Canada, Ottawa




FRITZ BRANDTNER
City From a Night Train
Collection:
The National Gallery of Canada


JEAN-PHILIPPE DALLAIRE Composition (Femme assise) Collection: The National Gallery of Canada, Ottawa




JEAN-PAUL RIOPELLE Knight Watch Collection: The National Gallery of Canada, Ottawa

ALFRED PELLAN
Bouche rieuse
Collection:
The National Gallery of Canada ,Ottawa





STANLEY COSGROVE
Landscape
Collection:
The National Gallery of Canada, Ottawa



the windswept pines and flaming maples of northern Ontario.

The Group was influenced by Tom Thomson, a woodsman and guide, whose great canvas "The West Wind" is one of the best known of all Canadian paintings. Attacked as daubers and modernists in their early years, the Group had won recognition long before they disbanded in 1933. It was succeeded by the Canadian Group of Painters comprising more than forty artists. The Group's influence is still felt strongly in the treatment of landscape, especially in the paintings of British Columbia's forest scenes by Emily Carr, artist, essayist and recluse, whose work has received international recognition since her death in 1945.

Just as the Group of Seven reacted against the traditional style of painting, so a variety of new movements in Canada represents a revolt against their romanticism. The expressionism of Jack Shadbolt and the gay geometric forms of B. C. Binning on the West Coast are good examples of this trend. So is the

work of a new Toronto group, Painters Eleven, and of a rising school of Quebec artists influenced by the non-objective paintings of Alfred Pellan and Paul-Emile Borduas.

Today more and more Canadians are becoming familiar with their artists' work, seeing it through travelling exhibitions sponsored by the National Gallery, through low-cost reproductions, and through special documentary films.

Sculpture

It was in French-speaking Canada that the first sculptors worked, largely under religious influence. Family studios, which handed their craft down through the generations, carved in wood to provide interior decoration for the churches.

In English Canada, scupture did not make its debut until the nineteenth century and then took the form of stone monuments and heroic statues. In more recent years, however, a breaking away from earlier





F. H. VARLEY
Moonlight Scene From Ferry-Boat, Vancouver 1937
Collection: C. S. Band, Toronto



traditions can be noticed. Modern European influences are to be found in the sculpture of Frances Loring, who won the national competition for a statue of Sir Robert Borden. Canada's Prime Minister during the First World War. Critics have seen in the animal and landscape reliefs of the late Emmanuel Hahn a parallel to the work of the Group of Seven in painting. Another contemporary figure in Canadian sculpture is Louis Archambault of Montreal, whose huge Bronze Bird attracted wide attention and controversy when exhibited in England. Archambault, previously known for his work in ceramics, was chosen to design the large three-dimensional mural as part of the Canadian pavilion at the Brussels International Fair, 1958.

Music and Ballet

Canada's contribution to music has been relatively recent and limited, but its post-war development has been considerable. In 1957 thirtythree symphony orchestras were giving regular performances; many were carrying on the pioneering work of Dr. Wilfrid Pelletier, founder of "Les Matinées Symphoniques", who had been the first to establish concerts for young people with commentaries by the conductors. Two ballet groups, neither of which existed before the war, the National Ballet of Canada and the Royal Winnipeg Ballet, were making coast-to-coast tours and visiting large centres in the United States.


A section of Louis Archambault's ceramic relief sculpture for the Canadian pavilion at the Brussels International Exposition, 1958



A young member of the Montreal Junior Symphony

The works of three hundred and fiftysix composers, most of them contemporary, had been catalogued. A new opera company had sprung up in Toronto and was providing a regular season with a repertoire of more than twenty operas. Singers such as Lois Marshall, Raoul Jobin, Pierrette Alarie, Leopold Simoneau and Maureen Forrester were gaining an international reputation comparable to that of Edward Johnson and Madame Albani, world-famous Canadian vocalists of earlier generations. Pianists such as Glenn Gould, and musicians such as Dr. Healy Willan, one of the world's great composers of sacred music, were winning acclaim in Europe and the United States. The Winnipeg Music Festival, with twenty thousand contestants, was celebrating its thirty-sixth birthday as one of the largest of its kind.

This musical growth is attributable partly to the increasing maturity in every section of Canadian life and partly to the arrival in Canada of composers and artists from other countries. Canadian music has for generations been largely derivative, but in recent years younger composers are breaking away from the twin traditions of French and English music to develop an idiom more truly native. Thus new Canadians such as Oscar Morawetz are enriching the musical life of Canada, while native-born composers such as Clermont Pepin, John Weinzweig, Barbara Pentland, Harry Somers, Alexander Brott, John Beckwith and Jean Coulthard-Adams are experimenting with new forms of musical expression. Behind them they have the English tradition in music expressed




in the work of Sir Ernest MacMillan and Dr. Healy Willan and the French tradition of Georges-Emile Tanguay, and of Claude Champagne, who has made much use of the French Canadian folk song.

Great influence on Canadian musical development has been exerted by the Canadian Broadcasting Corporation, whose patronage has made it possible for many artists and composers to continue to work in Canada, and by the National Film Board, whose composers (such as Maurice Blackburn, Robert Fleming, Eldon Rathburn and Louis Applebaum) have added a new range of expression to Canadian music.

Literature

There is discernible in Canadian literature a pre-occupation with the Canadian scene and an interest in self-discovery similar to that apparent in the paintings of the Group of Seven. Many novelists focus their attention on the depiction of a particular aspect of the Canadian scene or on the illumination of a peculiarly national or regional problem. Consciously set in a Canadian background are the novels of Thomas Raddall, whose settings are the Atlantic seaboard, of Roger Lemelin, who writes of French Canada, and of W. O. Mitchell, whose canvas is the



- 1) Canada has two professional ballet companies: the National Ballet of Canada and the Royal Winnipeg Ballet, some of whose members are shown here during rehearsal
- 2) Glen Gould, the internationally known young Canadian pianist, has given concerts all over the world
- 3) Great numbers of choral groups exist all over Canada

prairies. Some authors, notably Hugh MacLennan, have chosen as themes such national or local problems as relations between Canadians and Americans or between French and English Canadians. From Ringuet's classic study of rural French Canada, Trente Arpents, to Mordecai Richler's strangely powerful novel of Jewish life in Montreal, Son of a Smaller Hero, the interest and appeal of these novels lie in the skill with which their authors have depicted Canadian life and character. But regionalism, though a characteristic feature of Canadian novels, is not the only one. The works of many contemporary French Canadian novelists, Gabrielle Roy, Yves Thériault, Robert Elie and André Langevin, for example, and writers such as Morley Callaghan. Mazo de la Roche, and Ethel Wilson, have a Canadian background too, but their primary concern is with the study of human nature. Yet another group of novelists, among whom are Lionel Shapiro, Thomas B. Costain, Brian Hearne and David Walker, write of broad human problems in a cosmopolitan setting. The humour of Stephen Leacock was universal, and if Paul Hiebert's esoteric satire, Sarah Binks, can best be appreciated by those with some knowledge of Canadian cultural pretensions, the wit of Robertson Davies and Robert Thomas Allen has a wide appeal.

In works of non-fiction similar interest in self-discovery is evident. Examples are Bruce Hutchison's *The Unknown Country*, a sensitive sketch that remains among the best general books on Canada, and Pierre Berton's *The Mysterious North*. Many historians have successfully combined detailed research with a genuine


talent for literary expression. This can be seen in Donald Creighton's two-volume study of Sir John A. Macdonald, in A. R. M. Lower's From Colony to Nation, in Bruce Hutchison's Struggle for the Border, and in Thomas B. Costain's The White and the Gold.

Poetry, also once regional in inspiration, has become more varied in impression and content. Nineteenth century poets, such as Bliss Carman, Charles G. D. Roberts and Duncan Campbell Scott, sang the praises of Canadian nature; much of the contemporary work of E. J. Pratt-for example Brébeuf and his Brethren - is epic in scope and Canadian in theme, but a large group of younger poets, including A. M. Klein, D. V. LePan, Earle Birney, P. K. Page, Robert Choquette, Alain Grandbois, Rina Lasnier and many others, have gone farther afield and show marked originality and individuality in subject matter and in style.

Theatre

Only since the war has a professional theatre, nurtured to a great extent by radio and television experience, grown up in Canada. In Toronto the New Play Society has presented a series of plays written by Canadian dramatists (such as Lister Sinclair and Robertson Davies) as has another repertory group, the Crest Theatre. In Montreal the great French-speaking actor and producer, Gratien Gélinas, has maintained a professional theatre. A newer French-speaking group, the Théatre du Nouveau

The permanent home of the Shakespearean Festival at Stratford, Ontario









Monde, was the first Canadian group invited to participate in the Paris Drama Festival.

These enterprises have been fed by a large number of amateur groups, which compete annually at the Dominion Drama Festival, and a host of semi-professional theatres, such as Vancouver's Theatre Under the Stars and the Montreal Repertory Theatre.

But the most venturesome theatrical development has been the Shakespearean Festival at Stratford, Ontario. The Festival began in 1953 and in a single summer season established itself and won an enviable inter- company is now considered one of

national reputation. Under the direct he best classical companies in the tion first of Tyrone Guthrie, of English-speaking world. Its produc-London's Old Vic Theatre, and later tion of Henry V, which combined of Michael Langham, the Stratford the talents of French and English-



With the Shakespearean Festival at Stratford, several professional drama groups, and enthusiastic amateur organizations in all provinces, Canadians have many opportunities to enjoy good theatre





Tom Patterson, left, founder of the Stratford Festival, chats with Gratien Gelinas, prominent Montreal actor and producer

speaking actors, gained plaudits at the Edinburgh festival in 1956 as did its stylized version of Oedipus Rex, later filmed and shown at the Cannes Festival.



Handicrafts

Since the Ojibway Indians first daubed birch bark with red ochre, Canada has had its native handicrafts and some of these have been preserved and extended over the years. Certain Indian skills in leather, beadwork and basketry are still practised. On the West Coast one man continues to carve totem poles and a few others weave Chilkat blankets of cedar bark fibre and spun goat wool.


Eskimo sculpture exhibited in many parts of the world has attracted widespread attention. These dynamic carvings in soapstone and walrus

1) Indian totem pole in British Columbia

ivory have great charm and the demand far exceeds the supply. Some of the skills and crafts of the early settlers have been maintained and developed.

To these traditional crafts some new skills have been added. There has been new interest in ceramics. In New Brunswick, for instance, two craftsmen of Danish origin make pottery of great beauty. In Alberta, a wood carver produces abstractions from native juniper roots. The variety and quality of handicrafts have been enriched by the skills and traditions which newcomers have brought from Europe.

2) Craftsmen fashioning delicate pottery



2



National Film Board productions are seen by large cinema and television audiences in Canada and overseas

Films

Feature-length fiction films are rarely produced in Canada but, generally speaking, Canadian artists have found a ready acceptance by foreign film producers. Canadian documentary films are outstanding, owing largely to the efforts of the National Film Board, which circulates motion pictures, film strips and still photographs of cultural, national and international interest.

The Board has won well over one

hundred international awards since 1942. These range from Hollywood "Oscars" to the Grand Prix at the Cannes Film Festival. Twenty-three of these awards have gone to films made by Norman McLaren, a gifted animator who draws, paints and scratches, directly on film, harmonies of sound and design.

This pioneering public film production has stimulated many private companies in the field of the commercial documentary, several of which have also gained top awards in international competition.

Radio and Television Architecture

The publicly-owned Canadian Broadcasting Corporation has become a vital force in Canadian life. It commissions original music, poetry, drama and opera and provides scope for Canadian artists in their own country. It provides news, weather forecasts and crop information to tiny settlements in the hinterland as far north as the Arctic Circle. Some of its programmes, especially in the dramatic and documentary fields, have gained international acclaim. The Canadian Broadcasting Corporation has consistently won top awards in competition with United States networks. Its Wednesday Night radio programme—an entire evening of music, drama, commentary, or recital of mature appeal—is unique on the continent and has had its counterparts in various television programmes.


International Service

The international branch of the Canadian Broadcasting Corporation

broadcasts on shortwave to foreign countries a total of ninety hours weekly in English, French, Swedish, Czech, Slovak, Russian, Hungarian, Ukrainian and Polish. The service offers to foreign broadcasters free transcriptions in English, French and Spanish dealing with many aspects of life in Canada. Musical transcriptions of Canadian compositions and performers are also available. Programmes are broadcast not only to foreign countries but also to northern Canada and to Canadian troops in Europe.

The first effective and original expressions of Canadian architecture were the igloo and the tepee; following those, the log cabin. However, Canadian architects have borrowed heavily from their neighbours in the United States and their forbears in Europe. The Georgian and Regencystyle houses of Toronto, the Normanesque dwellings of Quebec, the Gothic and classical influence in the facades of many public buildings are all part of old-world traditions. The United States' influence can be seen in the low spacious houses of the West Coast and in the newer factories and industrial buildings of Eastern Canada. But in some communities notably in Vancouver, one of the least traditional of all Canadian cities—regional styles of architecture are developing.

Architecture is young in Canada and architects are still feeling their way toward a combination of aesthetic appeal and distinctive style, with the solution of problems of local climate, terrain and materials.





Buildings of Canada's Past., ... and Present









Education in Canada is compulsory until the ages of fourteen or sixteen, depending on the province, and ninety-seven per cent of all Canadians can read and write. Indeed, many children begin some kind of schooling at the age of three or four (at nursery school) and some continue with postgraduate university courses until they are past thirty. There are more than thirty thousand schools in Canada. The traditional one-room school of the rural areas, the ultra-modern structures of the newer suburbs, the ivy-covered edifices of the universities, all form part of the network of educational institutions across the land. While most schools are easily accessible, some students must travel by bus for several miles, and in parts of northern Ontario children attend a school on wheels, a railway car that moves from community to commu-

EDUCATION



nity. In isolated northern areas students also take courses by correspondence. Free education is available to all children from the age of six. Most schools are co-educational.

Schools and universities extend their facilities and services to the whole community. The schools provide gathering places for meetings, socials and dances and together with the universities play an important role in the national life.

The school year usually starts at the beginning of September and runs until the end of June. The university term is shorter—usually from October to May—but summer courses and other branches of study ensure that the universities' doors are seldom closed.

Under the terms of the British North America Act responsibility for education is vested in the provinces. There is therefore no federal department of education but there are ten provincial departments, each with exclusive jurisdiction over all matters relating to education in its own province. Separate schools are provided for religious minorities in some provinces - Protestant in Quebec, Roman Catholic in others. Several religious denominations operate Newfoundland schools under government grants. Relatively few students attend private schools-between two and three per cent in the English-speaking provinces and about twelve per cent in Quebec. In spite of the multiplicity of educational systems and authorities, co-operation between provinces together with the work of national educational associations has produced more uniformity than might be expected; a child can move from a school in British Columbia to one in

Ontario, for example, without any great disruption. The French-speaking schools of Quebec, however, differ considerably from the others.

Education in the Northwest Territories and the Yukon is the responsibility of the Federal Government of Canada and of the government of the territories. It is provided in different centres in schools owned by the Federal Government, by missions, by mining companies or by municipal authorities. At present there are 31 federally-operated schools and 36 other schools over which the federal Department of Northern Affairs and National Resources exercises jurisdiction.

Class activity outside a modern school



Elementary and Secondary Schools

A pupil spends seven, eight or nine school years at elementary or "public" school. Except in Quebec, these are largely co-educational. The pattern of study at secondary school is a flexible one. A girl, for instance, may take a domestic science course or instruction in typing; a boy may train for a trade. Special courses such as music and art often form part of the curriculum. Outside school hours a student may be a member of the school orchestra or a reporter for the school paper, a properties man in the school dramatic society or a defenceman on the school hockey team. The high school, like the university, is in many ways a miniature world of its own with its own student government, its

own press, and its own organizations.

Private secondary schools in Englishspeaking Canada generally follow the pattern of their British counterparts. In Ouebec there are several kinds, but the classical college, with its emphasis on classical studies and character training, is typical.

Teacher Training

Elementary school teachers are trained for one or two years at a teacher's college or "normal school" following high school graduation, or at a university teacher-training centre. A high school training certificate normally requires a university degree, and more and more elementary school teachers are also being university trained. Many teachers supplement their training with special summer courses.





Universities and Colleges

There are more than 30 universities in Canada and about 250 colleges affiliated with them. Some are supported by provincial and federal grants, some by provincial grants only, and others by religious institutions; all derive a small part of their income from private endowment. The smaller colleges may cater to fewer than a hundred students, the larger universities to more than ten thousand. Most are co-educational. Some of the smaller colleges offer only a year or two of education and a limited curriculum. The larger universities offer a wide variety of subjects and grant doctorates as well as bachelor's and master's degrees.

There is a university in most large

1) Courtyard of the Ontario College of Education, Toronto

2) Priests who have been marking examination papers in the Grand Seminary of Ouebec's historic Laval University pose for a photograph by the massive circular staircase

cities in Canada. Students who come from out-of-town live in residence on or near the campus. The majority take some form of part-time or summer employment to help pay costs of board and tuition fees. University fees in the past several years have been steadily rising but this increase has been to a great extent offset, at least for gifted students, by an increasing number of bursaries and scholarships. By 1955 the universities of Canada were faced with what the President of the University of Toronto called "the crisis of numbers". So many young Canadians wanted to go to college-and could afford to go-that leading educators were faced with complex expansion and financial problems.

The oldest university in Canada is Laval, in Quebec City, established in 1635. The largest is Toronto, with its several affiliated colleges. The largest in French-Canada is the Université de Montreal. Many universities are noted for their particular fields of study: thus, British Columbia for courses in forestry and mining engineering; Queen's at Kingston, Ontario, for its mining faculty; Dalhousie in Nova Scotia for its law school; and McGill and Toronto for their medical faculties.



Adult Education

Provincial departments of education and university extension departments are continually broadening the scope of adult education in Canada, and organizations such as the Canadian Association for Adult Education are active in wide programmes centred on the education of people for enlightened community service. It is possible to learn a trade or craft or to study for a degree through the courses now offered to adults in night lectures and by correspondence.

Immigrants are encouraged to take courses in language and citizenship held throughout Canada and, if classes are not available, may receive self-teaching materials for either English or French on application to the Department of Citizenship and Immigration. More than sixteen hundred such classes were held during the

One of Canada's many new library buildings

winter of 1955-56 and almost thirtyfive thousand immigrants took advantage of them. Many take further courses in such specialized subjects as drama, writing, music, and so on.

Public libraries for adults and children are found in every province. They circulate books, films, gramophone records, pictures and occasionally works of art. They give reference service and in some areas serve as community centres. Travelling libraries, known as "bookmobiles", are used in both town and country. The National Library in Ottawa has microfilmed the catalogues of many universities, research and public libraries.

SCIENCE

Ccientific research in Canada has a well-established tradition dating back to the days of Sir William Osler, the great physician and teacher; Sir Ernest Rutherford, who did his early research in radioactivity at McGill; Sir Charles Edward Saunders, whose development of Marquis wheat was an important factor in the economy of the Canadian Prairies; and Sir Frederick Banting, one of the discoverers of insulin. Today government departments, universities and private industries are united in a programme of research that includes such diverse enterprises as attempts to master the Arctic environment and investigations into certain processes of the human mind.

University Research

University research is financed by government grants, scholarships and fellowships as well as by foundations, industrial corporations and private donors. Medical research at hospitals and universities gets similar support, and active programmes are in progress in each of twelve Canadian medical schools. Outstanding contributions have been made by the Connaught Laboratories in Toronto, which co-operated in the development of the Salk vaccine for poliomyelitis; by the Montreal Neurological Institute, whose director, Dr. Wilder Penfield, has achieved world recognition for his work on the human brain; and by the Institute of Experimental Medicine and Surgery at the University of Montreal, where Dr. Hans Selye has earned an international reputation for his theories in the area of human stress.

The National Research Council

It is the National Research Council, established in 1917, that has had perhaps the greatest effect on scientific research in Canada. This is the principal scientific arm of the Federal Government, although various other departments also carry on research projects. The National Research Council gives scholarships (more than three thousand up to 1957), coordinates national research through a network of committees, and operates its own laboratories.

The Second World War brought a tremendous expansion in the National Research Council, which now employs six hundred scientists and eighteen hundred other workers. Its annual budget is twenty million dollars and its laboratories are organized into divisions dealing with applied biology, pure chemistry, applied chemistry, pure physics, applied physics, building research, mechanical engineering, radio and electrical engineering and medical research.

The Council's interests are very broad. They range from the wartime development of thirty kinds of radar equipment to the more recent invention of an automatic system for de-icing aircraft. Development of new building materials and new clothing fabrics, research into the problems of snow and permafrost, suppression of industrial noise, investigations into the potential use of seaweed—all these diverse research projects come within its scope.

Atomic Research

An outgrowth of the wartime atomic energy project of the National Research Council is a publicly-owned company called Atomic Energy of Canada Limited. This company was formed to exploit the discovery of nuclear fission for peacetime use in industry, agriculture, medicine and other fields.

Established at Chalk River, not far from Ottawa, the company employs twenty-four hundred persons and in the first ten years of its operation spent about \$160,000,000 of public funds. Three reactors, employing uranium and heavy water, were in operation by 1957 and plans were being laid for the first Canadian power-producing reactor designed to generate electricity for industrial use. It is to this end that the company's main energies are now directed.

One of the company's big projects has been the production of large quantities of radioactive isotopes for use in industry, agriculture and medicine. Another has been the development of the cobalt therapeutic unit for use in cancer treatment. The company is now able to equip about thirty hospitals a year with these units, which have been installed not only in Canada but in the United States, in six European countries and in Burma under the Colombo Plan.

In 1955, Canada, under the Colombo Plan, offered to help in the construction in India of an NRX-type reactor similar to the one at Chalk River. The offer was accepted and the Canada-India Reactor (CIR), a joint Indian-Canadian enterprise with costs and responsibilities shared by both countries, has as a result been constructed near Bombay.





DEFENCE

Defence has become an inescapable part of the national life in Canada. The reasons for this lie in geography. Canada is midway between Europe and Asia, and midway between the Soviet Union and the United States. Its territory, in fact, is in the path of the shortest air routes linking five continents.

The Department of National Defence is responsible for all matters pertaining to defence. Enlistment in the three armed services (of which the army is the largest) is on a voluntary basis. A part-time reserve force supplements the regular forces.

A Defence Research Board concen-

trates on research problems of particular importance to Canada's defence. Besides such matters as anti-sub-marine warfare, new weapons, and aeronautical electronic and medical research, continuing investigations into Arctic and sub-Arctic warfare are conducted at Defence Research National Laboratories.

A Civil Defence programme has been developed under a federal coordinator but operates within the framework of government at the federal, provincial and municipal levels. Each province is a self-contained unit, divided for purposes of civil defence into mutually supporting areas.

- 1) The cobalt beam therapy unit attacking cancer cells
- 2) Part of the NRX reactor at Chalk River, Ontario
- 3) HMCS "St. Laurent", a modern Canadian destroyer escort



3



THE GENERAL ECONOMY

With its wealth of natural resources and its small population, Canada produces far larger quantities of goods and raw materials than it can sell to its own people. This is the most significant feature of its economy and explains why its trade is greater on a per capita basis than that of most other leading trading nations. In total volume of trade only the United States, Great Britain and the Federal Republic of Germany exceed it.

Canada's domestic economy is affected by the fact that many of its raw materials are far from their natural markets. Alberta, for instance, has the second largest coal reserves in the world, some 47,000 million tons, vet it cannot sell this fuel in the industrial markets of central Canada because it is cheaper for Ontario manufacturers to import coal from Pennsylvania. Much of the mineral wealth of the North remains unexploited because of high transportation costs. In order to maintain a transcontinental economy certain raw materials, which must be sold competitively on world markets but which must be carried thousands of miles to ocean ports, enjoy especially low freight rates. Grain, ore and pulpwood fall into this category.

Today almost seventy per cent of the country's total production goes into manufacturing and construction. It now takes fewer Canadians to run the farms and thus hundreds of thousands are released for other work.

Canada leads the world in the production of newsprint, most of which is exported When Canada became a nation in 1867 eighty-one per cent of the population was rural; that figure has now dropped below thirty-nine per cent. Nevertheless, in the past fifty years wheat production has increased seven-fold, partly as a result of scientific research which has made it profitable to farm "marginal" land and partly because of the mechanization of the farms. The scarlet "combines" sweeping across the golden prairies at harvest time have become a familiar and thrilling spectacle to thousands of Canadians.

Industry

Canada ranks first among the nations of the world in the production of newsprint, nickel, asbestos and platinum; second in the world's output of wood pulp, gold, aluminum, zinc, uranium and hydro-electric power; third in silver and sawn lumber; and fourth in wheat, copper and lead.

Recent discoveries of vast new sources of energy—oil, natural gas, uranium—together with the continued expansion of low-cost hydroelectric power, which is basic to the aluminum, pulp and paper, electrometallurgical and electro-chemical industries, have greatly advanced Canada's industrial base. Of great importance also is the opening of previously inaccessible resources of minerals and the application of new methods of discovering, exploiting and transporting the ore.

The growth of large-scale manufacturing in Canada dates from the First World War, which made heavy demands on the metal-working in-



dustry. Between 1919 and 1939, many new industries were established and new skills acquired. During the Second World War secondary industry expanded very rapidly. The continued expansion of the Canadian economy is illustrated by the rise in the gross national product from \$12,000 million in 1948 to \$29,000 million in 1956 and by the increase of the index of industrial production from 171.9 to 284.4 during the same period. The annual value of Canadian manufactured products is now more than the combined value of the products of agriculture, forestry, fisheries, mines and electric power. In 1956, the manufacturing industries employed 1,436,000 workers out of a total labour force of 5,674,000 people; agriculture, at one time the largest employer of labour in Canada, had a total of only 794,000 workers in the same year. Canada's manufacturing depends to a large extent on its own natural resources and many types of processing industries are located close to the source of the original product. However, the main centres of Canadian industry are the southern parts of Ontario, Ouebec and British Columbia.

Canadian prosperity still depends on export trade, though by no means to the extent that it did a generation ago. Twenty-three cents out of every dollar earned by Canadians comes from the production of raw materials or manufactured goods for export and this means that Canada is acutely sensitive to any shift in the prosperity of those countries which are its customers. A serious depression or substantial tariff increases in these countries can still hurt Canada badly.

Steel production in central Canada

There are two other important features of Canada's trading position. One is that Canada has almost always bought more goods than it has sold: this unfavourable balance of trade has resulted in annual deficits as large as \$1,250 million. Another is its increasing dependence on the United States as its greatest single customer. Until recent years the United Kingdom bought two-thirds of Canada's exported goods, but following the Second World War, when sterling was no longer convertible into dollars, this trade diminished. Ten years after the war the United States was taking sixty per cent of Canada's exports and the United Kingdom less than twenty per cent. Canada in 1957 made about three-quarters of its total purchases in the United States and only about ten per cent in the United Kingdom. The two North American neighbours have become the world's greatest mutual customers.

A shift in the United States economy, then, would be felt instantly in Canada and it is for this reason that Canada has been doing its best to increase its trade with the United Kingdom and to establish new trade outlets in Europe, Asia and South America.

In recent years trade with both Western Germany and Japan has assumed an increasing importance. These two countries now rank third and fourth among the nations with which Canada does business.

Obviously Canada's imports and exports are governed also by its climate and geographical position. It does not need to import any large quantities of grain, beef, fish, furs or wood products, all of which are major exports. But the produce of warmer climates, such as coffee, oranges, cot-



ton and natural rubber, must be purchased abroad. Canada is self-sufficient in many minerals, but imports large quantities of bauxite which is transformed into aluminum in frontier areas where hydro-electric power is abundant and cheap; aluminum has become an important Canadian export.

Since the 1920s there has been a considerable change in the make-up of Canada's imports and exports—a change which reflects its growing power as an industrial nation and the mining boom along the frontier. Farm and marine products once constituted almost two-thirds of its exports; now they form less than one-third, while minerals have become increasingly important.

The proportion of machinery and other iron and steel products imported by Canada has increased to the extent that the country is now one of the world's largest importers of steel products, as well as of manufactured goods and fuels.


1) Automobile assembly line

2) Synthetic rubber in production

3) A giant from British Columbia's forests







Transportation

and Communications

No one who travels from coast to coast can fail to realize the importance of transportation to the life of Canada. A narrow strip of populated land, four thousand miles long, could scarcely have developed as a political entity before the era of the railroad. Moreover, as most production takes place at some distance from the sea and as one-third of Canada's total production is designed for export, a well-integrated transportation system is vital.

Large navigable waterways extend inland in Canada. Here an English freighter docks at Hamilton, Ontario

The Railways

Canada has more miles of railroad per capita than any country in the world and a total mileage of more than fifty-eight thousand. Its history, indeed, is tied up with its railways and every schoolboy knows the story of Sir William Van Horne, the builder of the Canadian Pacific, who in the 1880's thrust his line through mountain walls and erected dynamite factories along the right of way to blast aside the Precambrian barrier.

There are two transcontinental railway systems in Canada, the Canadian Pacific, a private company, and the publicly-owned Canadian National, the nation's largest corporation and employer. The CPR was



Mountainous barriers had to be overcome as Canada's railroads were pushed through to the Pacific Coast. Here a modern diesel unit hauls a freight train through the Rocky Mountains

built to link the newly-confederated provinces of Eastern Canada with the new western province of British Columbia. Its builders received from the Federal Government a large cash subsidy and a grant of millions of acres of land laid out in alternate sections along a 20-mile wide belt of the main line. The rest of this land was offered free to settlers and, as a result, an unprecedented wave of immigration and economic expansion followed in the Canadian West. Enthusiasm rose, real estate values soared, immense new cities were planned, and two new transcontinental rail lines, the Canadian Northern and Grand Trunk Pacific, were begun and rushed to completion. The railway builders were over-optimistic, for the

western land boom collapsed. The Government was forced to take over the two new railroads, which were merged in 1923 to form the nucleus of the present Canadian National system.

Inland Shipping


The \$300 million St. Lawrence-Great Lakes canal system carries more shipping than any other in the world. The completion of the Welland Canal in 1932 made it possible for grain carriers some 640 feet long to travel the length of the Great Lakes.


This traffic will be greatly extended by the completion in 1959 of the St. Lawrence Seaway, which will

turn the lake cities into seaports and make it possible for all but the world's largest ships to steam two thousand miles inland. The most important task in building the Seaway has been the canalization of the 113-mile stretch of the International Rapids above Montreal.

It is estimated that fifty million tons of freight will move annually through the Seaway; this would amount to a five-fold increase, more freight than is carried by the Panama and Suez canals combined. The allied St. Lawrence Power Project will provide more than three quarters of a million kilowatts of additional power to Canadian industry and an equivalent amount to the neighbouring United States.

- 1) Elevators at the Lakehead store millions of bushels of grain for shipment through the Great Lakes-St. Lawrence system
- 2) The St. Lawrence Seaway system permits ocean going vessels to travel into the heartland of Canada—above, a Transport Department vessel makes first official run through a new lock at Iroquois, Ontario, at the western tip of the Seaway







Trans-Canada Highway near Ashcroft, British Columbia

Motor transportation

There are almost 200,000 miles of surfaced roads in Canada, ranging from small asphalt-covered feeder roads to great concrete superhighways. Although railways and airlines preceded transcontinental road development it is now possible to drive from one end of Canada to the other on the Trans-Canada Highway. From Edmonton or Vancouver motorists can take their cars far into the North over the 1,523-mile Alaska Highway, a good gravel road that crosses five mountain ranges to its eventual destination at Fairbanks, Alaska. Another all-weather road from the railhead in northern Alberta stretches for 386 miles as far as Great Slave Lake in the Northwest Territories.



Bus service on the Alaska Highway in British Columbia

Although there are still many frontier regions not served by any road, the settled areas are well supplied and this highway development has stimulated Canada's tourist traffic. United States tourists alone, most of them motorists, return to Canada more than \$300 million, or almost three quarters of the amount which Canadian visitors spend annually in the United States.

The increasing size of Canadian cities with their outlying suburban areas, combined with the distances between communities, has made the automobile an important supplement to public methods of transportation. The average automobile owner drives about 12,000 miles in a year and there are more than three million private passenger cars on the road. More than 300,000 new cars are sold every



Clover leaf speeds travel at Ontario intersection

year and this number has been increasing. In addition there are about one million commercial vehicles, including large fleets of freight-carriers which supplement the railway system.

Air transportation

The bush pilot, roaming the lonely northern skies in a single-engine plane, has become a Canadian folk-figure. Because the frontier is stippled with lakes that make perfect winter and summer landing places, this form of transportation is ideally suited to the country. It had its beginning shortly after World War I when Canadian veterans of the Royal Flying Corps returned home. Their exploits in the North soon captured the imagination of the nation and as




Cement bridge spanning a river in Saskatchewan

early as 1924 a regular freight and passenger service was established in northern Quebec. It was the bush plane that touched off the great northern mining boom of the thirties following the discovery of pitchblende and silver at Great Bear Lake.

These independent private companies were the parents of Canada's two great air services. Trans-Canada Air Lines, a public corporation, was created in 1937 and within two years was operating a daily service which spanned the nation. Its air routes within Canada and to the United States, Bermuda, the Caribbean, Mexico and Europe now cover some 23,000 miles.

Canadian Pacific Airlines was formed in 1942 from a group of smaller privately-operated lines; its primary job was to serve Canada's







- 1) The helicopter is the most versatile carrier in many areas of Canada
- 2) Section of the 2,250-mile Trans-Canada Pipe Lines natural gas transmission network is lowered into position
- 3) The Canadian Broadcasting Corporation television cameras relay to Canadians a great variety of programs
- 4) Prime Minister Nehru of India speaks over the Canadian Broadcasting Corporation's radio network

northern territories. This company has since become one of the greatest air carriers in the world. Its total service mileage exceeds 40,000 and its aircraft fly to Asia, Australasia, South America and across the polar regions to Europe.

In addition to these two giants there are almost two hundred other commercial companies licensed to conduct scheduled or non-scheduled services. The northern bush pilot, now flying Canadian-designed and built aircraft especially adapted to frontier conditions, continues to play an important and colourful role.

Canada has become an international port of call for many of the world's great airways. The Canadian Government played a major part in the establishment of the International Civil Aviation Organization, whose permanent headquarters, together with those of the International Air Transport Association, are in Montreal.

Communications

Telephone lines and radio stations have come to be as important as the rail and air lines as a means of knitting together the various regions of Canada. There is a telephone for every four Canadians and each one is used, on an average, almost five times a day. Only two other countries, the United States and Sweden, have more telephones per capita than Canada. Trans-Atlantic communication by cable telephone was established in 1956.

There are about 180 radio stations in communities from Newfoundland to Vancouver Island, including a score or more operated by the publicly-owned Canadian Broadcasting Corporation. The Corporation, a national service responsible to Parliament, operates three national radio networks (two English and one French) and two television networks (French and English). Many of the privately oper-

ated stations act as outlets for its programmes. Television, since its introduction in 1952, has made rapid strides. As in radio, publicly owned network stations are supplemented by privately owned outlets in various communities. The National Film Board, also publicly owned, specializes in the production of documentary films. The Board makes about 250 films a year, about half of them for television.

There are about 80 daily newspapers in Canada published in the English language and about a dozen published in French. The dailies are supplemented in the smaller communities by almost a thousand weekly newspapers published in English, French and some 18 other languages. Almost all Canadian dailies and some weeklies receive basic world and national news through The Canadian Press, a co-operative news-gathering association with more than 90 members.




THE FUTURE

The centenary of Confederation will not be celebrated until 1967 but, in the short span of years which constitute the history of modern Canada, the country has developed and changed in a way which could not have been foreseen at Confederation. A number of sparsely populated settlements scattered in a vast expanse of territory have been welded into a cohesive nation, with a strong sense of national identity, a prosperous and expanding economy and an enviable international reputation.

While most Canadians are acutely conscious and proud of their heritage, they are not much inclined to dwell on the achievements of the past, being primarily preoccupied with the present and the future. Canadians live in an atmosphere of opportunity and endeavour and one in which physical, cultural and economic frontiers are never far removed. It is to the greater mastery of these frontiers that the Canadian today devotes his main efforts.

Canadians hope that the rate of Canada's progress, material and cultural, will not slacken in the future. They realize, however, that the destiny of the country may be determined by developments beyond its borders. Whatever happens, rich potentialities offer a challenge to the intelligence and vigour of the Canadian people. Granted foresight and unfailing effort, granted a peaceful and favourable world climate, Canada looks to a future of achievement and well-being, enriched by the flavouring of a culture which has as diverse sources as the origins of its people.





CANADA

(polar projection)

TEMPERATURE TABLES

Station	Height Above Sea		TEMPERATURES (Fahrenheit)			
Station	ft.	Annua	Jan.	July		
Gander, Nfld.	482	39.2	19.0	62.1		
St. John's	1			1		
(Torbay), Nfld.	463	1	23.9			
Goose Bay, Nfld.	144	31.7	0.0	61.2		
Charlottetown,	100	100	100	000		
P.E.I.	186	42.5	18.8	66.6		
Annapolis Royal, N.S.	10	44.8	24.4	65.3		
Halifax, N.S.	83	44.4	24.4	65.0		
Sydney, N.S.	197	42.8	22.7	65.0		
Chatham, N.B.	112	39.7	12.4	66.1		
Fredericton, N.B		41.2	14.2	66.6		
Saint John, N.B.	119	42.0	19.8	61.8		
Arvida, Que.	375	36.6	4:2	65.2		
Lennoxville, Que	498	41.6	13.2	66.6		
Montreal, Que.	187	43.7	15.4	70.4		
Fort William, Ont	644	36.8	7.6	63.4		
Kapuskasing, On		33.4	-0.1	63.2		
Ottawa, Ont.	260	41.6	12.0	68.6		
St. Catharines,						
Ont.	347	48.4	26.7	71.7		
Toronto, Ont.	379	47.0	24.5	70.8		
Churchill, Man.	43	18.8	-16.4	55.0		
The Pas, Man.	890	31.4	-6.2	64.9		
Winnipeg, Man.	786	36.6	0.6	68.4		
Prince Albert, Sask.	1 414	24.0	1 2	cr n		
	1,414	34.0	-1.3	65.3		
Regina, Sask. Beaverlodge,	1,884	30./	2.3	66.6		
Alta.	2,500	36.1	9.7	60.2		
Calgary, Alta.	3,540	39.0	15.8	62.4		
Edmonton, Alta.	2.219	36.8	7.7	62.9		
Medicine Hat.	2,215	50.0	11	02.3		
Alta.	2,365	42.2	13.7	70.2		
Cranbrook, B.C.	3,013	41.2	15.6	64.4		
Nelson, B.C.	2,035	45.8	24.4	67:2		
Penticton, B.C.	1,121	48.0	26.7	68.7		
Prince George,	200	100	1			
B.C.	2,218	38.9	14.6	59.6		
Victoria, B.C.	228	50.2	39.2	60.0		
Dawson, Y.T.	1,062	23.8	16.0	59.8		
Coppermine,	10		10.0			
N.W.T.	13	11.7	19.0	49.0		
Fort Good Hope, N.W.T.	214	17.0	-21.0	50 0		
14.44.1.	214	11.01.	-21.0	JJ.0		

POPULATION OF

Estimated as of

YEAR	CANADA	NEW- FOUND- LAND	PRINCE EDWARD ISLAND	٥
1921	8,788		89	1965
1931	10,376		88	1
1941	11,507		95	
1951	14,009	361	98	
1952	14,459	374	100	
1953	14,845	383	101	
1954	15,287	395	101	
1955	15,698	406	100	
1956	16,081	415	99	
1957	16,589	426	99	

CANADA BY PROVINCES, 1921-57

June 1 for Intercensal Years

(in thousands)

NOVA	NEW BRUNSWICK	QUEBEC	ONTARIO	MANITOBA	SASKAT- CHEWAN	ALBERTA	BRITISH COLUMBIA	YUKON	N.W. TERRI- TORIES
524	388	2,361	2,934	610	757	588	525	4	8
513	408	2,874	3,432	700	922	732	694	4	9
578	457	3,332	3,788	730	896	796	818	5	12
643	516	4,056	4,598	776	832	939	1,165	9	16
653	526	4,174	4,788	798	843	973	1,205	9	16
663	533	4,269	4,941	809	861	1,012	1,248	9	16
673	540	4,388	5,115	823	873	1,057	1,295	10	17
683	547	4,517	5,266	839	878	1,091	1,342	11	18
695	555	4,628	5,405	850	881	1,123	1,399	12	19
702	565	4,758	5,622	860	879	1,160	1,487	12	19

POPULATION IN CANADA

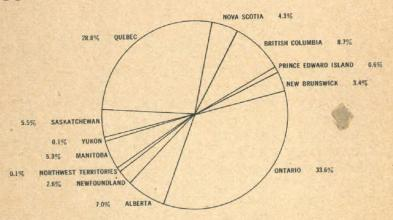
(Based on 1956 Census Population Totals for Cities Proper and Census Metropolitan Areas)

Metropolitan Areas)	
	POPULATION
Montreal, Quebec	1.109,439
Greater Montreal	1,620,758
Toronto, Ontario	667,706
Greater Toronto	1,358,028
Vancouver, B.C.	365,844
Greater Vancouver	665,017
Winnipeg, Man.	255,093
Greater Winnipeg	409,121
Hamilton, Ont.	239,625
Greater Hamilton	327,831
Edmonton, Alta.	226,002
Greater Edmonton	251,004
Ottawa, Ont.	222,129
Greater Ottawa	345,460

ESTIMATES FOR URBAN CENTRES

	POPULATION		POPULATION
Calgary, Alta.	181.780	Victoria, B.C.	54.584
Greater Calgary	200,449	Greater Victoria	125,447
Ouebec, Que.	170,703	Saint John, N.B.	52,491
Greater Ouebec	309.959	Greater Saint John	86,015
Windsor, Ont.	121.980	Brantford, Ont.	51,869
Greater Windsor	185,865	Trois-Rivières, Oue.	50,483
London, Ont.	101,693	Oshawa, Ont.	50,412
Greater London	154,453	Hull, Que.	49,243
Halifax, N.S.	93,301	Kingston, Ont.	48,618
Greater Halifax	164,200	Sudbury, Ont.	46,482
Regina, Sask.	89.755	Sarnia, Ont.	43,447
Verdun, Que.	78,262	Peterborough, Ont.	42,698
Saskatoon, Sask.	72,858	St. Catharines, Ont.	39,708
Kitchener, Ont.	59,562	Fort William, Ont.	39,464
Sherbrooke, Que.	58,668	St. Laurent, Que.	38,291
St. John's, Nfld.	57,078	Port Arthur, Ont.	38,136
Greater St. John's	77.991		

PERCENTAGE DISTRIBUTION OF TOTAL POPULATION BY PROVINCES 1956



ORIGINS OF THE POPULATION OF CANADA Census Year 1951

W12-00-1	ORIGIN	NUMBER	PERCENTAGE
British Isles		6,617,449	
English		3,630,344	25.9
Irish		1,439,635	10.3
Scottish		1,547,470	11.0
French		4,319,167	30.8
German		619,995	4.4
		152,245	1.1
Jewish		181,670	1.3
Netherlands		264,267	1.9
Polish	.,	219,845	1.7
Scandinavian		283,024	2.0
Ukrainian		395,043	2.8
Native Indian and Eskim	0	165,607	1.2
Others*		-	5.6

*(A total of groups each comprising less than one per cent.)

SOME BOOKS RELATING TO CANADA

The Land, The People, The Government

- Putnam, Donald Fulton, ed. Canadian Regions, a Geography of Canada. London, Dent, 1952.
- Zimmer, Norbert. Canada, ein Wegweiser für Auswanderer. Hannover, Verlag Norbert Zimmer "Der Weg ins Ausland", 1951.
- *Bruchési, Jean. Canada. Toronto, Ryerson Press; Paris, Nathan, 1956.
- Chapin, Miriam. Atlantic Canada. Toronto, Ryerson Press, 1956.
- Wilson, Clifford P., ed. North of 55°; Canada from the 55th Parallel to the Pole. Toronto, Rverson Press, 1954.
- Harrington, R. W., and Wilson, Clifford P. Northern Exposures, Canada's Back-woods and Barrens Pictured in Monochrome and Colour. Toronto, Nelson,
- *Native Trees of Canada. 5th ed. Ottawa, Oueen's Printer, 1956.
- Taverner, Percy A. Birds of Canada. Ottawa, Queen's Printer. New ed. in preparation.
- *The Canadian Scene. Ottawa, Queen's Printer, 1955.
- *Also available in French.
- Wade, Mason. The French Canadians, 1760-1945. Toronto, Macmillan, 1955.
- Jenness, Diamond. Indians of Canada. 3rd ed. Ottawa, Queen's Printer, 1955.
- Leechman, John Douglas. Native Tribes of Canada. Toronto, Gage, 1956.
- Dawson, Robert MacGregor. The Government of Canada. 2nd ed. Toronto, History University of Toronto Press, 1954.
- Lamontagne, Maurice A. Le fédéralisme canadien; évolution et problèmes. Quebec, Presses universitaires Laval, 1954.
- Crawford, Kenneth Grant. Canadian

- Municipal Government. Toronto, University of Toronto Press, 1954.
- Martin, Chester B. Foundations of Canadian Nationhood. Toronto, University of Toronto Press, 1955.
- Winkler, Ernst, and Bernhard, Hans. A mari usque ad mare; Kanada zwischen gestern und morgen. Berne, Kümmerly & Frey, 1953.
- Brown, George W., ed. Canada. Toronto, University of Toronto Press, 1950.
- Bruchési, Jean. Canada, réalités d'hier et d'aujourd'hui. 2nd ed. Montreal, Éditions Beauchemin, 1954.
- Pearson, Lester B., and others. Canada: Nation on the March. Toronto, Clarke, Irwin, 1953.
- Gilmour, G. P., ed. Canada's Tomorrow; Papers and Discussion. Toronto. Macmillan, 1954.
- Brown, George W. Canadian Democracy in Action. Toronto, Dent, 1952.
- Corry, James Alexander. Democratic Government and Politics. 2nd ed. Toronto, University of Toronto Press,
- Lower, Arthur R. M. This Most Famous Stream; the Liberal Democratic Way of Life. Toronto, Ryerson Press, 1954.
- Sandwell, Bernard K. La nation canadienne. Monaco, Éditions du Rocher, 1954.
- Angus, Henry Forbes. Canada and the Far East, 1940-1953. Toronto, University of Toronto Press, 1953.
- Siegfried, André. Le Canada, puissance internationale. New ed. Paris, Colin.

- Frégault, Guy. La Guerre de la Conquête. Montreal, Fides, 1955.
- Creighton, Donald Grant. The Empire of the St. Lawrence, 1760-1850. Toronto, Macmillan, 1956.

- Collard, Edgar Andrew, Canadian Yesterdays. Toronto, Longmans, Green,
- Lower, Arthur R. M. Colony to Nation: a History of Canada. Toronto, Longmans, Green, 1946.
- Careless, J. M. S. Canada, a Story of Challenge. Cambridge, University Press, 1953.
- Creighton, Donald Grant, Dominion of the North. Toronto, Rev. ed. Macmillan, 1957.
- LeBourdais, Donat Marc. Nation of the North; Canada since Confederation. London, Toronto, Methuen, 1953.
- Keenleyside, Hugh L., and Brown, Gerald S. Canada and the United States: Some Aspects of Their Historical Relations. New York, Knopf, 1952.
- Lower, Arthur R. M. Canada, Nation and Neighbour. Toronto, Ryerson Press, 1952.
- Craig, Gerald Marquis, ed. Early Travellers in the Canadas, 1791-1867. Toronto, Macmillan, 1955.
- Innis, Harold Adams. The Fur Trade in Canada; an Introduction to Canadian Economic History. Rev. ed. Toronto, University of Toronto Press, 1956.
- Stanley, George F. G. Canada's Soldiers, 1604-1954; the Military History of an Unmilitary People. Toronto, Macmillan, 1954.
- *Official History of the Canadian Army in the Second World War. Ottawa, Queen's Printer.
 - v. 1. Six Years of War; the Army in Canada, Britain and the Pacific, by C. P. Stacey. 1955.
 - v. 2. The Canadians in Italy, 1943-1945, by G. W. L. Nicholson.
 - v. 3 and v. 4 to be published.
- Spettigue, Douglas. The Friendly Force. Toronto, Longmans, Green, 1956.
- Ellis, Frank Henry, Canada's Flying Heritage. Toronto, University of Toronto Press, 1954.
- Creighton, Donald Grant. John A. Drolet, Antonio. Bibliographie du roman

- Macdonald. Toronto, Macmillan, 1952-55. 2v.
- Hutchison, Bruce. The Incredible Canadian; a Candid Portrait of Mackenzie King. New York, Longmans, Green.

Economics

- Roberts, Leslie. Canada: the Golden Hinge. Toronto, Clarke. Irwin, 1952.
- Gardner, Gérard. Considérations sur la valeur économique du Grand-Nord canadien. Montreal. École des Hautes Études commerciales, 1952.
- Springs of Canadian Power ondon, Royal Institute of International Affairs, 1953.
- Currie, A. W. Economics of Canadian Transportation. Toronto, University of Toronto Press, 1954.
- LeBourdais, Donat Marc. Canada's Century. Rev. ed. Toronto, McClelland & Stewart, 1956.
- Easterbrook, W. T., and Aitken, H. G. J. Canadian Economic History. Toronto, Macmillan, 1956.

Arts & Letters

- Klinck, Carl F., and Watters, R. E., eds. Canadian Anthology, Toronto, Gage, 1955.
- Smith, A. J. M., ed. The Book of Canadian Poetry; a Critical and Historical Anthology. 2nd ed. Chicago, University of Chicago Press, 1948. A new ed. will appear shortly.
- Birney, Earle, ed. Twentieth Century Canadian Poetry; an Anthology. Toronto, Ryerson Press, 1953.
- Carman, Bliss, ed. Canadian Poetry in English. Toronto, Rverson Press, 1954.
- Percival, W. P. Leading Canadian Poets. Toronto, Ryerson, 1948.
- Rièse, Laure, ed. L'âme de la poésie canadienne française. Toronto, Macmillan,

- canadien-français, 1900-1950. Quebec, Presses universitaires Laval, 1955.
- O'Leary, Dostaler. Le roman canadienfrançais (étude historique et critique). Montreal, Cercle du Livre de France,
- Marion, Séraphin. Origines littéraires au Canada français. Ottawa, Editions de l'Université, 1951.
- Pacey, Desmond. Creative Writing in Canada: a Short History of English-Canadian Literature. Toronto, Rverson Press, 1952.
- Phelps, Arthur Leonard. Canadian Writers. Toronto, McClelland and Stewart, 1952.
- Weaver, Robert, and James, Helen, eds. Canadian Short Stories. Toronto. Oxford University Press, 1952.
- Hamilton, Robert M. Canadian Quotations and Phrases, Literary and Historical. Toronto, McClelland and Stewart,
- McInnes, Graham Campbell. Canadian Art. Toronto, Macmillan, 1951.
- Duval, Paul. Canadian Water Colour Painting. Toronto, Burns & Mac-Eachern, 1954.
- MacDonald, Thoreau. The Group of Seven. 3rd ed. Toronto, Ryerson Press, 1952.
- Duval, Paul, Canadian Drawings and Prints. Toronto, Burns & MacEachern, 1952.

- MacMillan, Sir Ernest C., ed. Music in Canada. Toronto, Published in cooperation with the Canadian Music Council (Conseil Canadien de Musique) by the University of Toronto Press, 1955.
- Davies, Robertson, and others, Thrice the Brinded Cat Hath Mew'd: a Record of the Stratford Shakespearean Festival in Canada, 1955. Toronto, Clarke, Irwin, 1955.

Reference Books

- *The Canada Year Book. Annual. Ottawa, Oueen's Printer.
- *Canada: the Official Handbook of Present Conditions and Recent Progress. Annual. Ottawa, Queen's Printer.
- Canadian Almanac and Directory. Annual. Toronto, Copp Clark.
- Encyclopedia Canadiana. Ottawa, The Canadiana Co., 1957-58. 10 vol.
- Canadian Who's Who. Toronto, Trans-Canada Press. New ed. published at intervals.
- Who's Who in Canada, Toronto, International Press.
- *Atlas of Canada. Ottawa, Queen's Printer.
- *Canada, Descriptive Atlas. Ottawa, Queen's Printer, 1951.

ACKNOWLEDGEMENTS

This booklet is published by authority of the Honourable Sidney E. Smith, Secretary of State for External Affairs.

Acknowledgement is made to the following persons and organizations who have participated in its production:

Text: Pierre Berton, Toronto Design: Paul Arthur, Ottawa

Type-setting: Howarth and Smith Monotype Limited, Toronto

Printer: Murray Printing & Gravure, Toronto

Photo-Engravers and Electrotypers Limited, Toronto; Colour Plates:

Rapid Grip and Batten Limited, Montreal

Art and Assembly: Art Section, Department of Public Printing, Ottawa Maps:

Surveys and Mapping Branch, Department of Mines and Technical Surveys

Photographs:

Aluminum Company of Canada

Michael Bach Ken Bell David Beir

British Columbia Electric

Company Ltd

Business and Industrial Photographs Ltd

Canadian Broadcasting Corporation

Canadian Government Travel Bureau

Canadian National Railways Canadian Pacific Railway

Capital Press

Central Mortgage and Housing

Corporation

Department of Citizenship and Immigration

Max Fleet

Fleury and Arthur

Ford Motor Company of Canada Gardiner, Thornton, Gathe and

Associates Rosemary Gilliat

Alex Grav Richard Harrington

Hudson Bay Company

George Hunter

Graham Warrington Edmond Cloutier, C.M.G., O.A., D.S.P., Queen's Printer and Controller of Stationery, Ottawa, Canada, 1958.

International Nickel Company

of Canada Yousuf Karsh

Herb. Knott and Company Ltd

Armour Landry Louis Lanouette

Malak

Ulric Marotz Herbert L. McDonald

Gilbert A. Milne and Company Ltd.

National Film Board of Canada The National Gallery of Canada

R. Nelson

Newton Photographic Associates

Limited

Wm Notman Collection The Ontario Department of Travel and Publicity

Panda Photographs Philip Carter Johnson

Photographic Surveys Corporation

Limited

Public Archives of Canada

Leo Rosenthal

Harry Rowed, O'Neill and Associates Limited

The St. Lawrence Seaway Authority

Thos. Nelson and Company United Nations Organization

CANADIAN REPRESENTATION ABROAD

High

Commissioners Australia, Canberra

Ceylon, Colombo Ghana, Accra India, New Delhi Malaya, Kuala Lumpur New Zealand, Wellington Pakistan, Karachi South Africa, Pretoria United Kingdom, London

Ambassadors

Argentina, Buenos Aires Austria, Vienna Belgium, Brussels Brazil, Rio de Janeiro Chile, Santiago Colombia, Bogota Cuba, Havana Denmark, Copenhagen Dominican Republic, Ciudad Trujillo (resident in Havana) France, Paris Germany, Bonn Greece, Athens Haiti, Port-au-Prince (resident in Havana)

Indonesia, Djakarta Iran, Teheran Ireland, Dublin Israel, Tel Aviv Italy, Rome Japan, Tokyo Mexico, Mexico City Netherlands, The Hague Norway, Oslo Peru, Lima Portugal, Lisbon

Spain, Madrid Sweden, Stockholm Switzerland, Berne Turkey, Ankara United Arab Republic, Cairo

U.S.S.R., Moscow U.S.A., Washington Uruguay, Montevideo Venezuela, Caracas Yugoslavia, Belgrade

Ministers

Plenipotentiary Czechoslovakia, Prague Finland, Helsinki

(resident in Stockholm) Iceland, (resident in Oslo) Lebanon, Beirut Luxembourg, (resident in Brussels) Poland, Warsaw

Other

Representatives

Germany, Berlin North Atlantic Council, Paris

O.E.E.C., Paris United Nations, New York Geneva (European

Office)

Consulates and Consuls-General

Brazil, Sao Paulo Germany, Hamburg Iceland, Reykjavik (Honorary) Philippines, Manila U.S.A.

Boston, Mass. Chicago, Ill. Detroit, Mich. Los Angeles, Cal. New Orleans, La. New York, N.Y. Portland, Maine, (Honorary)

San Francisco, Cal. Seattle, Washington

Commercial

Representatives Australia, Melbourne and Sydney

Belgian Congo Leopoldville Guatemala Guatemala City Hong Kong India, Bombay

Jamaica, T.W.I. Kingston Malaya, Singapore Rhodesia and Nyasaland

Salisbury South Africa, Cape Town

and Johannesburg Trinidad, T.W.I. Port-of-Spain

United Kingdom, Belfast and Liverpool



























The coats of arms of the provinces and territories of Canada, from sea to sea