CIHM Microfiche Series (Monographs)

ч ў,

ICMH Collection de microfiches (monographies)



Canadian Institute for Historical Microreproductions / Institut canadien de microreproductions historiques



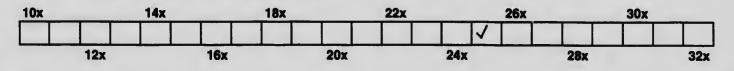
Technical and Bibliographic Notes / Notes techniques et bibliographiques

The Institute has attempted to obtain the best original copy available for filming. Features of this copy which may be bibliographically unique, which may alter any of the images in the reproduction, or which may significantly change the usual method of filming are checked below. L'Institut a microfilmé le meilleur exemplaire qu'il lui a été possible de se procurer. Les détails de cet exemplaire qui sont peut-être uniques du point de vue bibliographique, qui peuvent modifier une image reproduite, ou qui peuvent exiger une modification dans la méthode normale de filmage sont indiqués ci-dessous.

$\overline{\Lambda}$	Coloured covers /		Coloured pages / Pages de couleur
	Couverture de couleur		
			Pages damaged / Pages endommagées
	Covers damaged /		
	Couverture endommagée		Pages restored and/or laminated /
			Pages restaurées et/ou pelliculées
	Covers restored and/or laminated /		
	Couverture restaurée et/ou pelliculée		Pages discoloured, stained or foxed /
			Pages décolorées, tachetées ou piquées
	Cover title missing / Le titre de couverture manque		
			Pages detached / Pages détachées
	Coloured maps / Cartes géographiques en couleur		r ages detached / r ages detachees
Ľ	Coloured maps / Calles geographiques en couleur		Showthrough / Transparence
_	Coloured ink (i.e. other then blue or black) /	Ľ	Showthrough / Transparence
	Coloured ink (i.e. other than blue or black) /	_	Our lite of a later in the
	Encre de couleur (i.e. autre que bleue ou noire)		Quality of print varies /
			Qualité inégale de l'impression
	Coloured plates and/or illustrations /		
	Planches et/ou illustrations en couleur		Includes supplementary material /
			Comprend du matériel supplémentaire
	Bound with other material /		
	Relié avec d'autres documents		Pages wholly or partially obscured by errata slips,
			tissues, etc., have been refilmed to ensure the best
	Only edition available /		possible image / Les pages totalement ou
	Seule édition disponible		partiellement obscurcies par un feuillet d'errata, une
			pelure, etc., ont été filmées à nouveau de façon à
	Tight binding may cause shadows or distortion along		obtenir la meilleure image possible.
	interior margin / La reliure serrée peut causer de		obtenn la memeure mage possible.
	l'ombre ou de la distorsion le long de la marge		Opposing pages with varying colouration or
	intérieure.		discolourations are filmed twice to ensure the best
	interieure.		
	Blank leaves added during restorations may appear		possible image / Les pages s'opposant ayant des
	within the text. Whenever possible, these have been		colorations variables ou des décolorations sont
			filmées deux fois afin d'obtenir la meilleure image
	omitted from filming / II se peut que certaines pages		possible.
	blanches ajoutées lors d'une restauration		
	apparaissent dans le texte, mais, lorsque cela était		
	possible, ces pages n'ont pas été filmées.		
	Additional comments /		

This item is filmed at the reduction ratio checked below / Ce document est filmé su taux de réduction indiqué ci-dessous.

Commentaires supplémentaires:



The copy filmed here has been reproduced thenks to the generosity of:

National Library of Canada

The images appearing here are the best quality possible considering the condition and legibility of the original copy and in keeping with the filming contract specifications.

Originel copies in printed peper covers are filmed beginning with the front cover and anding on the last page with a printed or illustrated impression, or the back cover when appropriate. All other original copies are filmed beginning on the first page with a printed or illustrated impression, and anding on the last page with a printed or illustrated impression.

The lest recorded freme on each microfiche shell contain the symbol \longrightarrow (meaning "CON-TINUED"), or the symbol ∇ (meaning "END"), whichever applies.

Meps, pletes, cherts, etc., mey be filmed st different reduction ratios. Those too large to be entirely included in one exposure are filmed beginning in the upper left hand corner, left to right and top to bottom, as many frames as required. The following diagrams illustrate the method:

2

L'exempleire filmé fut reproduit grâce à le générosité de:


Bibliothèque nationale du Canada

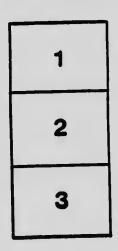
Les images suiventes ont été reproduites avec le plus grand soin, compte tenu de la condition et de le netteté de l'exempleire filmé, st sn conformité avec les conditions du contret de filmage.

Les exempleires origineux dont le couverture en pepier est imprimée sont filmés en commençant par le premier plet et en terminent soit par la dernière page qui comporte une emprsinte d'Impression ou d'Illustretion, soit par le second plet, selon le ces. Tous les autres exampleires origineux sont filmés en commençant par le première page qui comporte une empreinte d'Impression ou d'Illustretion et en terminent per le dernière page qui comporte une telle empreinte.

Un des symboles suivents appereitre sur ls dernière image de cheque microfiche, selon le ces: le symbole — signifie "A SUIVRE", le symbole V signifie "FIN".

Les certes, plenches, tebleeux, etc., peuvent être filmés à des taux de réduction différents. Lorsque le document est trop grand pour être reproduit en un seul cliché, il est filmé à partir de l'engle supérieur geuche, de geuche à droite. et de heut en bes, en prenent le nombre d'imeges nécesseire. Les diegremmes suivents Illustrent le méthode.






1	2	3
4	5	6

MICROCOPY RESOLUTION TEST CHART


(ANSI and ISO TEST CHART No. 2)




APPLIED IMAGE Inc


1653 East Main Street Rochester, New York 14609 USA (716) 482 - 0300 - Phone (716) 288 - 5989 - Fax















e Laurentian topography of the district, the southern portion of Harrington flat, Rouge river, and the Bell power plant.



CANADA

DEPARTMENT OF MINES HON. ES. L. PATENAUDE, MINISTER; R. G. MCCONNELL, DEPUTY MINISTER.

GEOLOGICAL SURVEY

MEMOIR 98

No. 81, GEOLOGICAL SERIES

Magnesite Deposits of Grenville District, Argenteuil County, Quebec

BY M. E. Wilson



OTTAWA Government Printing Bureau 1917

No. 1685



CONTENTS.

CHAPTER I.

	PAGE
Introduction	
General statement	
Magnesite	. 3
Preparation of magnesite	. 4
Uses of magnesite	
Foreign sources of supply	-
Austria-Hungary	
Greece	
United States	
Other Canadian magnesite deposits	
Production	
History of magnesite mining in Grenville district	. 17

CHAPTER II.

4

e	neral geology
	General statement
	Basal complex
	General statement
	Grenville series
	Buckingham series
	Metamorphic pyroxenite
	Granite-syenite gneiss
	Late Pre-Cambrian intrusives
	General statement
	Diabase
	Granite, quartz syenite, syenite, and quartz syenite porphyry
	Palæozoic
	Pleistocene
	Glacial
	Marine clay and sand

CHAPTER III.

nesite deposits		• • • • • • •	• • • • • •	• • • •	• • • •	•••
Distribution and geological relationshi	ps		• • • • •	• • • •	• • • •	• • •
General character				• • • •		• • •
Structure						• • •
Deformation						•••
Mineralogy						•••
Origin						
Determination of lime content of mag	nesite and	magnesit	e-dolo	mite		
Explanation of tables and outcrop ma						

CHAPTER IV.

PAGE

Desci	riptions of properties	37
1	Lot 13, range I, Harrington township, Dobbie mine	37
1	Lot 18, range XI, Grenville township, Shaw mine	38
I	Lot 15, range XI, Grenville township	41
I	Lot 15, range X, Grenville township	51
1	Lot 15, range IX, Grenville township, McPhee property	52
1	Lot 13, range IX, Grenville township	58
1	Lot 16, range IX, Grenville township	59
1	Lot 11, range VIII, N. Grenville township, Campbell property	59
I	Lot 12, range VIII, N. Grenville township	59
1	Lot 11, range VIII, S. Grenville township	60
1	Lot 12, range VIII, S. Grenville township	60
1	Lot 9, range XI, augmentation of Grenville	60
١	Lot 21, range I, Harrington township	61
1	Lot 7, range X, Grenville township	61

CHAPTER V.

Summary and conclusions	62
Tilandanatana	

	mustrations.	
Map 1675	Diagram showing magnesite deposits, lot 15, range XI, Grenville	
1674	township, Argenteuil countyin pr Diagram showing magnesite deposits, lot 15, ranges IX and X, Grenville township, Argenteuil county	x Ket
1679	Diagram showing magnesite outcrops, Grenville township, Argen- teuil county	
Plate I.	View looking westward from rocky knob on lot 25, range X, Grenville township, showing the Laurentian topography of the district	niece
II.	Weathered surface of crumpled sillimanite-garnet gneiss and quartz-	
III.	ite, lot 22, range I, Wentworth township Banded crystalline limestone, exposed in bed of West river, lot 20,	65
IV	range I, Wentworth township Knob of crystalline limestone containing nodular inclusions of peg-	67
1.4.	matite and pyroxene syenite, occurring east of the Scotch road, lot 18, range IX, Grenville township	69
v.	Granite gneiss interbanded with and intruding pyroxenic gneisc of	
VI.	the Buckingham series Weathered surface of magnesite-dolomite, lot 15, range IX,	71
	Grenville township	73
VII.	A. Calcined Grenville magnesite-dolomite	75
	B. Calcined Grenville magnesite, showing inclusions of dolomite .	75
VIII.	A. Calcined Grenville magnesite-dolomite B. Grenville magnesite-dolomite calcined in a reducing at-	77
IX.	mosphere Disseminated grains of serpentinized diopside forming parallel	77
X.	bands in Grenville crystalline limestone, Buckingham, Quebec Kiln and mill. North American Magnesite Company on the McPher	79

ii

			PAGE
Figure	1.	No. 3 pit, Scottish Canadian Magnesite Company	2
	2.	Diagrammatic section across south face of pit in magnesite deposit, lot 18, range XI, Grenville township	

et

се

 AND ST

iii



Magnesite Deposits of Grenville District, Argenteuil County, Quebec.

CHAPTER I.

INTRODUCTION.

GENERAL STATEMENT.

As a consequence of the present war the supplies of numerous mineral materials formerly imported into Canada and United States from abroad have been partly or completely cut off and for this reason special attention has been directed to the investigation of deposits of these minerals occurring on this continent. Among the minerals of this class one of the most important is the magnesium carbonate, magnesite, the world's supply of which was formerly derived almost entirely from deposits in Austria-Hungary and Greece. The restricted importation of this material, especially during a period of unprecedented activity in the metallurgical industries, has brought about a complete transformation in the market conditions in America for magnesite.

The almost complete dependence of the American consumer on foreign sources of supply of magnesite prior to the war and the readjustment which is now taking place is indicated by the statistics of importation and domestic production in the table on pages 12 and 16. In 1913, the year preceding the outbreak of war, 172,591 short tons of calcined magnesite and 22,872 tons of crude magnesite were consumed in United States, of which (only 9,632 tons of crude) less than 3 per cent was produced at home; whereas in 1915 the total consumption of magnesite in United States was 26,574 short tons of calcined and 80,267 short tons of crude, of which approximately 23 per cent was domestic production. Likewise, the production of magnesite in Canada increased from 515 tons valued at \$3,335 in 1913 to 55,413 tons having a value of \$563,829 in 1916.

Up to the present time (March, 1917) the increase in the domestic production in North America has been derived almost entirely from Canadian deposits situated a few miles north of Ottawa river in the Grenville district, Quebec, and from scattered occurrences in the state of California in United States. Though the Canadian magnesite contains more lime than the California magnesite and in that respect is of inferior quality, in every other respect it has many advantages over the California product. Some of the most important of these advantages are the following:

(1) The Canadian deposits individually are much more extensive and easier to work than those in California.

(2) The California deposits taken as a whole are so limited in extent that even if worked to full capacity they could furnish only a small part of the magnesite needed in United States.¹

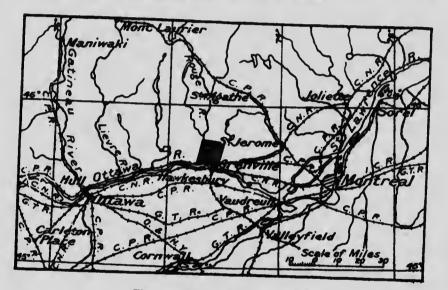


Figure 1. Location of Grenville area.

(3) Since the principal manufactories consuming magnesite are situated in the eastern part of the continent and the freight rate for magnesite between California and points in eastern United States is \$10 per ton, the Canadian deposits are much more advantageously situated with respect to the magnesite market.

(4) The cost of labour is considerably higher in California than in Quebec.

(5) At the present time (March, 1917) the actual cost of Canadian magnesite laid down in the principal magnesite markets of United States is from one-half to one-third less than that for California magnesite, a difference which will probably be further increased with the construction of tramways from the Canadian deposits to the railway.

¹ Mineral resources of United States, pt. 2, 1914, p. 571.

aliare ive

in

]

In view of the preceding considerations it is probable that for many purposes the California magnesite could not seriously compete with Canadian product in the eastern part of either United States or Canada, provided the Canadian deposits could supply the demand.

This memoir is a brief account of the results of an examination of the Grenville magnesite deposits made by the writer in the course of field work during the field season of 1916; supplemented in the introductory chapter by information of general interest to those engaged in the magnesite mining industry.

MAGNESITE.

Magnesite, the name usually applied to the carbonate of magnesia $(MgCO_3)$ as found in nature, is a chemical compound consisting of 47.6 per cent oxide of magnesium, magnesia (MgO), and 52.4 per cent carbon dioxide (CO_3) . It is somewhat heavier and harder than calcite, having a specific gravity of 3 to 3.12 and a hardness of 3.5 to 4.5. When free from impurities it has generally a brilliant snow white appearance, but in some of its occurrences, owing to the presence of disseminated impurities, it is yellow brown or grey in colour. Magnesite is almost insoluble in cold hydrochloric acid or sulphuric acid, but dissolves readily with effervescence in warm acids. When subjected to high temperatures a gradual decomposition of the mineral into magnesia and carbon dioxide takes place between temperatures of 300 and 600 degrees centigrade.¹ The resulting magnesia is exceedingly refractory, however, having a fusion point of approximately 2,500 degrees centigrade.²

Deposits of magnesite are widely distributed throughout the world and are generally regarded as belonging to one or other of two types, the massive or the crystalline. Massive magnesite, the most common type, is a fine-grained compact variety usually found in veins or masses in serpentine which has resulted from the alteration of magnesia-rich rocks of the peridotite family. To this group belong the Grecian deposits, nearly all the deposits in California, the recently discovered deposits in Bridge River district of British Columbia, and numerous other deposits found in various parts of the world. The crystalline variety of magnesite has been so named because of its coarsely crystalline texture. The principal deposits of this class, so far discovered, are those in Austria-Hungary

13000° C. according to Moissan.

2500° according to O. Ruff, Zeitschr. Anorg. Chem., vol. 82, 1913, p. 373.

2800° " C. W. Lanolt, Jour. Wash. Acad. Sc., vol. 3, 1913, p. 315.

¹Brill, O., Ucber die Dissociation der Karbonate der Erdalkallen und des Magneslumkarbonate, Zeitrchrift f. Anorg. Chem. vol. 45, 1905, pp. 277-292.

Grunberg K., Beitrag. zur Kenntnis der naturlichen kristallistierten Karbonate, des Calciums, Magnesiums, Eisens and Mangans. Zeitschr. f. Anorg. Chem., vol. 80, 1911, p. 337.

^{1910°} C. " Goodwin-Malley, Jour. Am. Electrochemical Soc. vol. 9, 1906, p. 89.

and the Canadian deposits at Grenville. In both of these localities the magnesite occurs as masses in limestone or associated sediments which have been rendered crystalline by the intense metamorphism to which they have been subjected.

PREPARATION OF MAGNESITE.

Crude Magnesite. Crude magnesite, as the name implies, is the crude magnesium carbonate as produced at the mine with merely as much of the serpentine, qu tz, dolomite, calcite, or other impurities removed as can be culled away in mining the material or by cobbing.

Caustic Calcined. When crude magnesite is calcined at a red heat (approximately 1,100 degrees centigrade¹) a product is obtained known as caustic calcined magnesite. This material consists of magnesia (MgO) in which about 2 to 4 per cent of carbon dioxide has been retained. It slakes in contact with water and combines with magnesium chloride to form a hard vitreous material known as oxychloride or Sorel cement.

Dead Burned. If, on the other hand, magnesite is calcined at a white heat (approximately 1,700 degrees centigrade)² a product known as dead burned magnesite is obtained. This material contains less than 1 per cent carbon dioxide, is exceedingly refractory, and chemically inert. It does not slake in air or in water, but tends to disintegrate in contact with steam.⁹

USES OF MAGNESITE.

The peculiar and v ried properties of magnesite and its derived products have led to its use in a great variety of industries. Among the most important of these industrial applications are the following:

Refractory Material. Owing to the high fusion point and chemical inertness of the oxide of magnesium, magnesite is one of the principal minerals used in the metallurgical and other industries where highly refractory material is required. For this purpose dead burned magnesite is generally used either in the form of brick or sand. As brick it is used for lining open-hearth steel furnaces, welding, heating, and melting furnaces, copper converters, electrical furnaces, reverberatories, settlers, ar maces for refining lead. In the crushed form, it is used for lining tottoms of open-hearth furnaces, for lining rotary kilns, and in making

cibles and cupels. Caustic calcined magnesite is also used to a limited

¹. Min. Eng., No. 93, 1914, p. 2351. ¹ the non-ferrous minerals," 1914, p. 10. stetal. and Chem. Eng., vol. 12, 1914, p. 620.

¹ Morganroth, L. C., Bull. /

[&]quot; Gowling, W., "The meta"

^{*} According to R. H. Younga.

extent as a refractory material in fireproof paint, and in mixtures with crude magnesite and other material in furnace linings.

Recently the Steel Company of Canada, has been using calcined Grenville magnesite mixed with 10 to 40 per cent furnace slag as a lining for open-hearth steel furnaces, with satisfactory results. The chemical composition of the slag is as follows:

Silica																												9.81	
Alumina																												1.78	
Oxide of iron																												17.29	
Lime			• •								•	•	•	• •					•		•		•	•	•	•	•	51.97	
Magnesia		•	• •	•		•	•	•		•	•	•	•	• •				•	•	•	٠		٠	•	•	•		6.74	
Phosphoric acid		•	• •	•	•	•	•	•	•	•	•	•	•	•	• •	• •	•	•	•	•				-	•	•	•	2.70	
Sulphur	•	•	• •	•	•	٠	٠	•	•	•	•	•	•	• •		• •	•	•	•	•					•	•	•	0.24	7
Oxide of manganese	•	• •		• •	• •	•	•	•	•	•	•	•	•	• •	• •	• •	•	٠	•	•	•	•	٠	٠	•	•	+	3.01	

The ma..ner in which the mixture is prepared and placed in the furnace is as follows:

The crude magnesite as it arrives from the mine is calcined for eight hours in a furnace holding approximately 9 tons of the crude material, about 3 tons of coal being consumed in this operation. The calcined magnesite is then broken down with hammers to fragments one-half inch or less in diameter and mixed with the crushed slag in proportions ranging from 15 to 40 per cent slag and 85 to 60 per cent magnesite.

When a furnace is to be lined it is heated to a temperature above the melting point of the slag (2,700 degrees to 2,800 degrees Fahrenheit), and small charges of the mixture of slag and partially calcined magnesite are thrown in and spread out uniformly over the furnace bottom at intervals of 15 minutes. In this manner the lining is built up on the furnace bottom to the depth required. If carefully laid and intimately mixed this bottom will last for a considerable length of time without repair, and is equal in every respect to bottoms prepared from Austrian magnesite.

Prior to the present war it was stated by manufacturers of magnesite brick generally that refractory brick could not be manufactured from magnesite containing more than a very small percentage of lime, but the following analysis of a magnesite brick obtained from one of the principal purchasers of Canadian magnesite seems to indicate that such is not the case, and that Grenville magnesite is being used in large proportions, if not entirely, for this purpose.

SiO ₂ Fe ₃ O ₈ Al ₂ O ₃ CaO MgO 10.26 6.67 2.98 8.70 71.75 loss on ignition 0.0				CaO 8.70	MgO 71-75	loss on ignition 0.05
---	--	--	--	-------------	--------------	-----------------------

1 20

It is also reported that a mixture of dead burned Grenville magnesite, caustic calcined Grenville magnesite, and magnesium chloride is now being satisfactorily employed as a furnace lining to replace magnesite brick.¹

¹ Roast, H. J., "The development of Canadian magnesite," Annual meeting, Can. Min. Inst., 1917.

Oxychloride or Sorel Cement. A mixture of finely ground caustic calcined magnesite and magnesium chloride known as oxychloride or Sorel cement has been used extensively in recent years as sanitary flooring, stucco, artificial marble, tile roofing, and other structural material. The use of magnesite for this purpose is based on the fact that when wet with a solution of magnesium chloride of a certain concentration it sets as a hard vitreous cement. As a flooring, this material when properly mixed and laid is much superior to any other variety of cement. It can be coloured, takes a good polish, is waterproof and fireproof, and does not pulverize to dust. Certain practical difficulties have been encountered, however, in procuring a raw material of uniform quality and in consequence the floors have not always been satisfactory. In practice it is generally customary to add certain materials such as wood, serpentine, talc, pround quartz, asbestos, and other substances to the mixture as filler, the resultant mixture being sold under a great variety of trade names such as artificial marble, asbestolith, asbestos floors, compolite, compostone, kellastone marbeloid, monolith, petrified wood, sanitary floors, scagliola, stonewood, tileine, and velvetile.

<

Manufacture of Wood Pulp by the Sulphite Process. Considerable amounts of magnesite are consumed in the manufacture of chemically prepared wood pulp, for use in the manufacture of paper. The preparation of wood pulp by this process consists in boiling the wood with a chemical reagent which will serve as a disintegrating agent. For this purpose either sulphurous acid or calcium or magnesium bisulphite are generally used. The magnesium bisulphite is generally preferred, however, because of its greater stability and because of its greater solvent action on wood resins.

Manufacture of Carbon Dioxide. Considerable quantities of carbon dioxide were formerly manufactured from magnesite, but limestone or coke is now generally used for this purpose. Carbon dioxide is manufactured from crude magnesite by calcination and the recovery, purification, and compression of the carbon dioxide gas evolved, the residual caustic magnesia being sold as a by-product. In practice it has been found, however, that in order to obtain the most efficient results in the manufacture of carbon dioxide the crude magnesite has to be calcined at a lower temperature than that required to produce caustic calcined magnesite, that is, the residue contained too much carbon dioxide. On this account the use of magnesite for the manufacture of carbon dioxide is decreasing.

Since the calcination of the crude magnesite effects a reduction in weight of nearly 50 per cent it has been generally found to be more economical to calcine the magnesite at the mine and reduce the cost of shipment, and usually no attempt is made to save the carbon dioxide in this operation. "Cold Water" Paint. Because of its refractory qualities caustic calcined magnesite is now used in the manufacture of fireproof paint. For this purpose a finely ground mixture of caustic calcined magnesite and magnesium chloride is prepared and is mixed with cold water for explication.

Metallic Magnesium. Prior to the war the world's supply of metallic magnesium was largely produced in Germany where it was manufactured from marnesium salts obtained from the salt deposits at Stassfurt. It is now being produced in considerable quantities in France, England, United States, and Canada. Owing to the increased demand for the metal for military purposes and restricted importation the price of magnesium rose rapidly in United States after the outbreak of the war from \$1.40 per pound to \$5 to \$10 per pound in 1914. During 1915 the prevailing price in New York was \$5 per pound, but it has since fallen considerably, present quotations being \$3.50. The importation of magnesium into United States before the war according to the statistics of the Department of Trade and Commerce was 38,000 pounds per annum. This, according to Dr. W. M. Grosvenor,¹ was considerably less than the actual consumption, the magnesium being imported by some manufacturers under other names. The normal consumption in United States for domestic purposes is stated by Dr. Grosvenor to be 50,000 pounds per year, an amount approximately equivalent to 90,000 tons of crude magnesite. The total production of ...etallic magnesium in United States in 1915 was 87,500 pounds valued at about \$440.000.*

The usual process employed in Germany for the manufacture of magnesium was by the electrolysis of the fused double chloride MgCls Kcl. It is said that it can also be made by the following processes: the reduction of magnesium chloride with metallic sodium; the reduction of the oxide with carbon; the electrolysis of magnesia; the reduction of fused chloride with aluminum; the reduction of the oxide or carbonate to slag forming residues; and other processes.⁶

In Canada, metallic magnesium is now being manufactured electrolytically from magnesite by the Shawinigan Electrometals Company at Shawinigan,⁴ Quebec. The details of the process employed have not been published, but Canadian magnesite is being employed⁵ as the crude material.

The principal use of metallic magnesium is as an alloy with aluminum (magnalium) copper, nickel, zinc, lead, iron, bismuth, and other metals.

¹ Metal. and Chem. Eng., vol. 14, 1916, p. 262.

⁹U.S. Geol. Surv., Mineral Resources, 1915, pt. 1, p. 737.

³ Greavenor, Dr. W. M., Metal. and Chem. Eng., vol. 14, 1916, pp. 262-264.

⁴Stansfield, Dr. A., "Electric furnaces as applied to non-ferrous minerals," Min. Jour. (Lond.) vol. 113, 1916, pp. 233-234.

^{*} Letter from Dr. A. Stansfield.

Of these alloys, that with a uminum has been found to be exceptionally valuable. An addition of 2 per cent of magnesium to aluminum doubles its tensile strength, quadruples its resistance to jar or shock, and reduces its cost of machining over 50 per cent.¹ Magnesium is also used for scavenging alloys and for the illumination in flashlight photography and fireworks, and for military purposes in star shells, shrapnel trailers, etc.

Magnesium Sulphate. Large quantities of magnesium sulphate (Epsom-salt) are consumed in United States and Canada annually, the larger part of which prior to the war was imported from Germany, where it was produced as a by-product from the Stassfurt salt deposite. It can also be manufactured by treating magnesite or dolomite with sulphuric acid and is produced in this manner in United States. Magnesium sulphate is used chiefly for medicinal purposes, in tanning leather, in cotton manufacture, and in chemical laboratories.

Magnesium Chloride. The magnesium chloride consumed in America was formerly imported almost entirely from Germany, but is now being produced in United States by treating magnesite or serpentine with hydrochloric acid. It is also obtained as a by-product from the bitterns of salt refineries. Magnesium chloride is used in the manufacture of oxychloride cement, in the manufacture of cold water paint, in the manufacture of cotton goods, and in chemical laboratories.

Light Magnesium Carbonate (magnesia alba levis). The light or basic magnesium carbonate (MgOH, 3MgCO₃) can be prepared from magnesium sulphate or chloride, but is also manufactured from magnesite and dolomite. This product is used as a toilet preparation, for medicinal purposes, and as a heat insulator on boilers, pipes, etc.

Miscellaneous Uses. There are numerous other minor uses to which magnesite and its derivatives are applied. It is used as carbonate to prevent scale in boilers, where sulphurous waters are used; as carbonate in tooth paste; as oxide in dynamite; as oxide in the rubber industry, and as hydrate (milk of magnesia) for medicinal purposes.

FOREIGN SOURCES OF SUPPLY.

Although deposits of magnesite are known to occur in numerous localities throughout the world, the principal part of the world's production, prior to the war, was derived from only two countries, Austria-Hungary and Greece. The deposits in United States are also of interest in this connexion, however, since a large part of the magnesite mined in Canada is exported to that country.

Austria-Hungary. Magnesite is known to occur in numerous widely scattered localities in Austria-Hungary, but the deposits on which mining operations are being carried on are limited to the central part of

¹ Grosvenor, Dr. W. M., Metal and Chem. Eng., vol. 14, 1916, p. 263.

9

the province of Styria (Steigermark) in Austria and to northwestern Hungary. In the first locality the most important deposits occur near the town of Veitsch. The largest deposits in northwestern Hungary lie between the towns of Jolsva and Nyusta.

The magnesite found in Austria-Hungary is mainly a grey to drab variety, occurring in association with tale, quartz, dolomite, calcite, pyrite, and other minerals as enormous lenticular masses several hundred feet in diameter. The larger part of the impurities contained in the magnesite are removed in practice by cobbing at the mine and by sorting after the product has been calcined; so that except for the iron which it contains a magnesite of a fair degree of purity is produced. It is said that the Austro-Hungarian magnesite, owing to the iron which it contains, is more readily reduced to the dead burned state and that the iron oxide contained in the product serves as a binder in making furnace linings and in the manufacture of magnesite brick, and that on this account, except where a more highly refractory material is required, Austro-Hungarian magnesite is preferred.¹ Analyses follow:

	I	П	Ш	IV	v
SiO ₂	0.45	0.76	5.83	0.74	0.74-0.76
Al ₂ O ₃	trace	0.14	0.48	0.39	0.39-0.27
Fe ₂ O ₃	3.65	5.72	1.54	3.27	3.27-3.43
Mn ₂ O ₂	trace	0.94			
CaO	0.97	0.32	4.52	0.20	1.20-0.90
MgO	43.82	43.06	39.54	44.80	44.80-45.00
CO2	50.44	49.81	47.99	50.10	50.10-50.20
Total	99.33	100.25	99.90	99.50	

Chemical Analyses of Typical Austro-Hungarian Magnesite.

Veitsch, Fortschritte der Min., Krist. und Pet., vol. 4, 1914, p. 29.

П. Britenau, I1I.

2

2

s

5

-

e

e

e

n

C

n

n

a

g h

16

of 1-

r 11 te T

:h to te

ıd

us

0-

a-

st

ed

lv

ch

of

Dienten, Eicheiter C. F., Jahrb. d.k.k. geol. R.A., 1907, p. 927. Jolsva, Fortschritte der Min., Krist., und Pet., vol. 4, 1914, p. 32.

IV. V.

Nyustya, Bull. 355, U.S.G.S., 1908, p. 56.

Because the Austro-Hungarian magnesite deposits are closely associated with Palæozoic marine sediments it was formerly assumed that the magnesite was of sedimentary origin; but the closer study of the deposits during recent years has lead to the conclusion that they are in reality metamorphic deposits formed by the action on Palæozoic limestone² of magnesium carbonate solutions, derived from basic intrusives.

¹ Morganroth, L. C., "The occurrence, preparation, and use of magnesite," Bull. Am. Inst. Min. Eng., 1914, No. 93, pp. 2345-2352.

* Rumpf, J., "Ueber kristallisierte magnesite aus den nordöstlichen Alpen, Tschermak's Mineralogische Mitt., 1873, p. 263,

- Weinschenk E., Grunzuge der Gesteinskunde, Freiberg vol. 2, 1905, p. 315.
- Redlich, Karl A., Fortschritte der Min. Krist. und Pet. vol. 4, 1914, pp. 9-42.

Kern, A., Der Magnesit und Seine technische Verwertung, Glüchauf, 1912, pp. 271-275.

The quantity of calcined magnesite exported from Austria-Hungary during the years 1909 to 1913 was as follows:

	Metric tons.
1909	125,666
1010	
1910 1911 1912	
1913	

Greece. Magnesite is found at a number of localities in Greece, but the important deposits are situated on the island of Euboea, where it occurs associated with serpentine in numerous masses and veins up to 50 feet or more in width and several hundred feet in length. The magnesite is of the massive variety and contains the usual associated quartz, dolomite, and other impurities. The larger part of these are cobbed out in mining the material, however, so that a product of exceptional purity is produced. Analyses follow:

Analyses of Typical Grecian Magnesite.

SiO ₂ Al ₂ O ₃ Fe ₂ O ₃ CaO MgO	$ \begin{array}{c} 0 \cdot 20 \\ 0 \cdot 20 \\ 0 \cdot 20 \\ 0 \cdot 51 \\ 47 \cdot 11 \\ 51 \cdot 77 \end{array} $	$ \begin{array}{r} 0.90 \\ 0.86 \\ 1.53 \\ 45.45 \\ 51.26 \end{array} $	$\begin{array}{c} 0.38 \\ \{0.15 \\ 0.08 \\ 1.68 \\ 46.09 \\ 51.51 \end{array}$	$ \begin{array}{r} 1 \cdot 63 \\ 0 \cdot 17 \\ 1 \cdot 19 \\ 1 \cdot 44 \\ 45 \cdot 75 \\ 49 \cdot 88 \end{array} $
<u>CO2</u>	98.99	100.00	99.89	100.06

Since the Euboean magnesite deposits are all situated in close proximity to the seashore, under normal conditions Grecian magnesite has the advantage of cheap water transportation to the principal magnesite markets of the world. Production was as follows:²

Production of Magnesite in Greece for the Years 1911 to 1913.

	1911	1912	1913
Crude Calcined Dead burned	long tons 27.892 22.987 6.422	long tons 36+519 30+645 5+408	net tons 9 517 31-815

United States. Magnesite is known to occur in numerous localities in United States, but the only deposits of sufficient extent to be of com-

¹ Hogg, James, Trans. Inst. Min. Eng., vol. 46, 1913-1914, pp. 128-148.

^{*} Rousch, G. A., Mineral Industry, 1914.

mercial importance, so far discovered, occur in the state of California.¹ There they are found in numerous widely scattered localities throughout the coast range and on the western slope of the Sierra Nevadas, extending from Mendicino county in the north to Riverside county in the south, a distance of approximately 500 miles. Deposits of considerable size are said to occur in eleven different counties in this territory, but up to the outbreak of the war mining operations on most of the properties had scarcely passed the prospect stage. The most important deposits are situated in Tulare, Sonoma, and Santa Clara counties, a considerable part of the total production of the state being derived from deposits in the vicinity of Porterville, Tulare county.

With the exception of certain deposits of magnesite near Bissel in Kern county, which occur associated with clays and clay shales and on that account are regarded as of sedimentary origin, all the Californian magnesite deposits occur as irregular veins, masses, or stockworks in serpentine resulting from the alteration of magnesian igneous rocks. Though in some localities veins and masses of magnesite 20 feet or more in width are mesent, most of the deposits consist of numerous anall veins; and, in consequence, a considerable portion of the material mined requires hand sorting and the proportion of waste rock is large.

The chemical composition of typical samples of Californian .nagnesite is indicated in the following table:

	I	II	Ш	IV
Silica Alumina Ferric oxide Lime. Magnesia Carbon dioxide	$\begin{array}{c} 2 \cdot 28 \\ 0 \cdot 03 \\ 0 \cdot 26 \\ 1 \cdot 32 \\ 45 \cdot 17 \\ 50 \cdot 74 \end{array}$	7.67 0.26 0.29 0.04 43.42 48.08	$\begin{array}{c} 0.73 \\ 0.14 \\ 0.21 \\ 0.40 \\ 46.61 \\ 51.52 \end{array}$	4.73 0.12 0.08 0.43 44.73 49 40
Total	99.80	99.76	99.61	94.53

Chemical Analyses of Californian Magnesite.

H.

Porterville, Tulare county, Bull. 355, U.S.G.S., 1908, p. 56. Red Slide, Sonoma county, Bull. 355, U.S.G.S., 1908, p. 26. Red Mountain, Santa Clara county, Bull. 355, U.S.G.S., 1908, p. 36. Near Winchester, Riverside county. IV.

The preceding analyses indicate that in chemical composition the Californian magnesite differs little from the Grecian magnesite; but the higher cost of production and transportation has made it difficult for he Californian magnesite to compete with the Grecian product even on

U

t

it

0

e-

z.

d

al

xihe ite

ties

m-

¹Deposits of magnesite of possible commercial is sportance have recently been reported to occur near St. Thomas in Clark county, Nevada, and in the northern part of the state of Washington. Eng. and Min. World, vol. XL1V, 1916, p. 482, and Eng. and Min. Jour., vol. C111, 1917, p. 601.

the Pacific coast of United States, considerable Grecian magnesite being sold there annually in competition with the local output. The price of Californian magnesite in San Francisco during the years preceding the war ranged from \$8 to \$12 per ton for crude, and from \$25 to \$30 per ton for unground calcined, and from \$35 to \$40 for ground calcined; during the same period Grecian magnesite sold f.o.b. New York at \$7 to \$8 per ton for crude, \$17.50 to \$20 per ton for unground, and at \$25 to \$30 for ground. Since the principal industries in which magnesite is used are situated in the eastern part of United States, and the freight rate between the Pacific and Atlantic coasts is \$10 per ton by rail, and \$7 per ton by water, it is impossible for the Californian magnesite to compete with the foreign product in the eastern market under normal conditions.

The production of magnesite in United States for the years 1911 to 1915 inclusive, as given in the report of the United States Geological Survey, was as follows:

	Short tons.	Value. \$16,326
1911		
1012	10,512	84,096
1913		77,056
1914		124,223
1915		274,491

The importation of magnesite and magnesia for the years 1911 to 1915 as given under these headings in the represent of the United States Department of Commerce was as follows: g of e n g er or r e n y he

to al

to tes

10,451 2,757 16,050 232,071 255,140 value 1915 47 24 1,780 26,574 49,768 tons 1,323,194 19, 342 2, 527 53, 768 value 41 1914 80 23 6,913 121,817 13,354 tons 1,672,565 \$ 10,034 4,880 32,884 United States Imports of Magnesia and Magnesite. value 1913 167,099 13,240 27 35 4,062 tons 1,265,339 104,326 16,326 2,727 41,739 value 1912 52 30 5,352 125,252 17,905 tons 1,109 770 76,097 **\$** 13,694 2,867 22,559 value 1911 122,07512,97446 25 2,975 tons Magnesia Calcined (medicinal)... Carbonate (medicinal)... Carbonate (Epsom-salt).. Magnesite Calcined not purified... Crude......

13

4

٠

OTHER CANADIAN MAGNESITE DEPOSITS.

The occurrence of magnesite in numerous widely scattered localities in Canada is recorded in the reports of the Canadian Geological Survey, but the meagre information given with regard to most of the occurrences indicates that most of the deposits are of too limited extent or are too remote to be of commercial importance. In New Brunswick a vein of magnesite several feet wide is said to occur in grev chloritic schist on the bay shore of St. John county near West Beach.¹ In Quebec, magnesite is found (in addition to the Greuville district) associated with serpentine and talc in Sutton and Bolton townships, Brome county. One of these deposits on lot 17, range IX, Bolton township,² is stated to be 20 yards wide. In Ontario, a blue ferruginous magnesite occurs in association with finely crystalline pyrite on Lac des Mille Lacs,³ Algoma district. In British Columbia, the presence of magnesite is recorded at Illecillewaet in the Kootenay district,⁴ on Germansen creek in the Omineca district^b, at 108-Mile House on the Caribou road in the Lillooet district.⁶ and in the vicinity of the town of Atlin. in the Atlin Mining Division.7 In Yukon Territory ferruginous magnesite was observed by Mr. R. G. McConnell on Big Salmon river, a tributary of the Lewes river, and on Yukon river about 11 miles above the outlet of Indian river. In the first mentioned locality the magnesite occurred in a band 50 feet thick in association with dark, partly altered slates, greenish schists, and serpentine.8 Magnesite is also reported to occur in sedimentary beds on the Yukon-Alaska boundary north of Porcupine river.9

In the Atlin Mining Division of British Columbia both magnesite and hydromagnesite were observed by Gwillim, but the extensive masses of hydromagnesite occurring in the vicinity of the town of Atlin are the most important. These deposits are superficial beds of fine powdery white hydromagnesite having a thickness ranging from 8 feet to 6 feet and covering areas up to 18 acres in extent.¹⁰

Analyses of this material made by Mr. N. L. Turner of the Mines Branch gave the following results:

⁷ Gwillim, J. C., Geol. Surv., Can., Ann. Rept., vol. X11, 1899, p. 72A and p. 46B.

¹ Balley, L. W., and Matthews, G. F., "Preliminary report on the geology of southwestern New Brunswick," Geol. Surv., Can., Rept. of Prog., 1870-1871, p. 237.

^{*} Geology of Canada, 1863, p. 457.

Geol. Surv., Can., Ann. Rept. new ser., vol. 1X, 1896, p. 95 S.

⁸ Geol. Surv., Call., Ann. Rept., new ser., vol. 1, 1889, pt. M., p. 22.

⁴ Geol. Surv., Can., Ann. Rept., new ser., vol. 1X, 1896, p. 96S.

⁸ McConnell, R. G., "Report on an exploration of the Findley and Omineca rivers," Geol. Surv., Can., Ann. Rept., vol. V11, 1894, p. 25.

⁸ Geol. Surv., Can., Ann. Rept., vol. 11, 1898, p. 10.

⁸ Geol. Surv., Can., Ann. Rept., vol. 11, 1898, pp. 16-17R.

⁸ Cairnes, D. D., Geol. Surv., Can., Sum. Rept., 1911, p. 33.

¹⁹ Young, G. A., Geol. Surv., Can., Sum. Rept., 1915, pp. 50-61.

	Anai	yses	of	H	ya	romagnes	ile j	from	Atlin,	B . C .	
--	------	------	----	---	----	----------	-------	------	--------	-----------------------	--

SiO ₂	. 1.86	0.90	0.54	0.74	0.96
Al ₃ Ô ₃	. 0.67.	0.10	0.17	0.35	0.23
Fe ₂ O ₃		0.09	0.11	0.15	0.12
FeO		0.45	0.64	0.66	0.53
CaO		0.82	0.68	0.32	0.16
MgO		42.35	42.19	42.85	43.04
CÚ2		36.10	36.17	36-35	36-21
H ₂ O +	18.02	18.95	19.05	19+10	19.26
Total	100.45	99.76	99.55	100.52	100-51
H ₂ O –		1.61	1.35	1.21	9.34

ies ey, ces oo of the ite ine ese

ion

ct.

aet

ct₿,

the

ton

nell

ver

ned

ion

1e.8

the

ınd

s of

ost

iite

and

nes

runs-

Can.,

A number of hypotheses to account for the origin of the hydromagnesite have been proposed by those who have studied the deposits in the field. Gwillim suggested that the material has been deposited from springs, an hypothesis which seemed to be supported by the results of analyses of water from the springs of the district, since these were found to include considerable magnesia. Robertson¹, who examined the deposits in 1904, concluded, however, that the hydromagnesite was a product resulting from the weathering of magnesia-rich rocks directly underlying the deposits. Young², on the other hand, pointed out that the deposits have not the tuffaceous structure of spring deposits and do not rest on magnesia-rich rocks but on soil, and concluded, therefore, that there are valid objections to the hypotheses of Gwillim and Robertson, and suggested that the hydromagnesite represents material deposited on the bottoms of ponds which have disappeared since the deposition occurred.

It is estimated by Young that two groups of deposits occurring in the outskirts of the town of Atlin contain approximately 180,000 tons of hydromagnesite.

Recently C. W. Drysdale³has discovered magnesite near the northwest end of Liza lake in Bridge River district, Lillooet mining division, British Columbia. The magnesite found in this locality is a buff yellow massive variety occurring as masses and veins in serpentinized magnesian rocks and is thus similar in character and origin to the deposits of California.

15

¹ Robertson, W. F., Rept. of Minister of Mines, B.C., 1915, pp. 82-83.

^{*} Geol. Surv., Can., Sum. Rept., 1915, pp. 55-61.

³ Geol. Surv., Can., Sum. Rept., 1915, p. 83, and 1916, p. 48.

Analyses of the magnesite made by Mr. N. L. Turner of the Mines Branch resulted as follows:

	7.46	4.08
SiO ₂	0 33	0.59
Al ₂ O ₈	0.23	0.39
FeO	0.56	
Fe ₉ O ₄		0.95
CaO		3.25
	42 43	42.20
MgO	17 00	10 00
CO ₂	0.50	
$H_2O+\dots$	0.58	
H ₁ O –	0.10	1
Total	100-34	99.62

Analyses of	Magnesite,	from Brid	ge River,	B.C.
-------------	------------	-----------	-----------	------

The outcrop from which the above representative samples were taken measured 52 feet by 48 feet, indicating that the deposits are extensive. They are situated at a distance of over 30 miles from the nearest point on the Pacific and Great North-Eastern railway, however, and are, therefore, too remote to be profitably mined at present.

A deposit of magnesite has recently been discovered near Orangedale, Inverness county, Cape Breton island. The magnesite is a brown crystalline variety having the following composition:

SiO 0 · 30	Al ₂ O ₃ 1 · 01	Fe ₂ O ₂ 1 · 71 Total, 96 · 67	MgCO ₃ 90·80	CaCO ₃ 2.85
		1.1601, .0 01		

When visited by A. O. Hayes of the Geological Survey in the summer of 1916 an outcrop about 100 square feet in area was exposed, protruding through sand and clay. Since that time 30 tons of magnesite have been mined from the deposit by the Nova Scotia Steel and Coal Company which has acquired possession of the property.

PRODUCTION.

The production of magnesite in Canada since the year 1908 as compiled by the statistical division of the Department of Mines is as follows:

Year.	Tons.	Value.
1908	. 120	840
1909		2,508
1910		2,160
1911	. 991	5,531
1912		9,645
1913	515	3,335
1914	. 358	2,240
1915	. 14,779	126,584
1916	55, 413	563,829

HISTORY OF MAGNESITE MINING IN GRENVILLE DISTRICT.

Following the discovery of the magnesite, Messrs. McAllister and Boshart procured options on a large part of the territory in which the magnesite was known to occur, and made trial shipments of the material to consumers of magnesite, but the prices offered were too low for profitable operation, and no further attempts were made to market the material until the year 1907, when Mr. T. J. Watters purchased the mining rights for the north half of lot 18, range XI, Grenville township, from the Government and organized the Canadian Magnesite Company to operate the property. Later this company also acquired the mining rights for lot 15, range IX, Grenville, from Mr. McPhee, and erected a 10-ton keystone kiln on this lot for the purpose of calcining the magnesite at the mine, thus reducing the cost of haulage to the railway at Calumet, 11 miles distant. Mining operations were continued by the Canadian Magnesite Company on lot 15, range IX, in a small way, until the year 1914, when the property of the Canadian Magnesite Company was taken over by the North American Magnesite Company. Since that time mining has been actively prosecuted, both crude and calcined magnesite being shipped.

In 1915 Mr. S. Melkman of Montreal organized the Scottish Canadian Magnesite Company to mine magnesite on lots 15, ranges X and XI, Grenville township, under contract with the Grenville Lumber Company, to which these properties belonged. Magnesite mining was commenced in the month of August, 1915, by this company and has been continued up to the present. Since that time the Scottish Canadian Magnesite Company has acquired the controlling interest in the Grenville Lumber

are the ver,

nes

ale, own

mer ling een any

s is

¹ Geol. Sur., Can., Ann. Rept., vol. X111, 1900, pt. R., pp. 14-19

Company and has constructed a light railway 14 miles in length connecting their deposits with the Canadian Pacific railway at a point about 2 miles east of Grenville station.

In October 1916, Mr. A. Lannigan and Mr. J. Milway of Calumet discovered a deposit of magnesite on lot 13, range I, Harrington township, which has since been acquired and operated by the International Magnesite Company of Montreal.

Some development work on magnesite prospects has also been performed by Messrs. Boshart and Fitzsimmons during the past year and a few tons of magnesite shipped. The larger part of these shipments were derived from boulders, however, and not from the magnesite in place.

CHAPTER II.

GENERAL GEOLOGY.

GENERAL STATEMENT

The rocks occurring in the Grenville district when classified in a general way according to their age and structure fall into four definite groups:

(1) A basal group of Pre-Cambrian rocks which have all been more or less deformed and metamorphosed.

1

e

(2) Intrusive igneous rocks of late Pre-Cambrian age.
(3) Approximately flat-lying sandstone shale and sandstone of early Paleozoic age.
(4) Unconsolidated gravel, sand, and clay of Pleistorene and Recent age.

Arranged in tabular form the succession of formations in the district in detail is as follows:

Quaternary	Champlain	Marine clay and sand.
	Glacial	Boulder clay, gravel, and sand
Palæozoic	Chazy	Sandstone, shale, and lime- stone.
	Beekmantown	Limestone,
	Potsdam	Sandstone.
Late Pre-Cambrian		Granite, quartz syenite, syen- ite.
		Diabase.
Early Pre-Cambrian		Granite-syenite gneiss.
	•	Metamorphic pyroxenite.
	Buckingham (igneous) series	Pyroxene sycnite. Pyroxene diorite. Pyroxene gabbro. Pyroxenite.
	Grenville series	Quartzite, garnet-sillimanite gneiss, c1_talline limestone.

Table of Formations.

BASAL COMPLEX.

General Statement.

The basal con:plex, the oldest of the four great groups into which the rocks of the Grenville district have been subdivided, is composed of a heterogeneous assemblage of sedimentary and igneous rock types

0

which, though not all contemporaneous in age, have all been partly or completely transformed to a crystalline or foliated condition as a result of the regional metamorphism to which they have been subjected. In this respect they are strikingly in contrast with the rocks that succeed them in that the latter are not metamorphosed and retain all the characteristics by which they were originally distinguished. If classified merely on the basis of age, the rocks of the complex must be regarded as belonging to only three groups: (1) a group of recrystallized marine sediments cc stituting the Grenville series; (2) a group of igneous pyroxenic rocks of intermediate composition intruding the rocks of group 1, constituting the Buckingham series; and (3) batholithic masses of granite and syenite gneisses intrusive into the rocks of groups 1 and 2. but the metamorphic action of the pyroxene gneisses of group 2 on the limestone member of the Grenville series has transformed considerable masses of this rock into diopside and related minerals forming a fourth common rock type generally known as "pyroxenite."

The rocks of the Grenville series, being the least resistant to crosive agencies of all the rocks in the district are generally found to underlie the valleys, whereas the granite gneisses which are least easily eroded, form all the prominent hills (Plate I).

Grenville Series.

The oldest rocks recognized to be present in the Grenville district belong to what is generally known as the Grenville series. It is believed that the rocks of this series were originally laid down as alternating beds of shale, sandstone, and limestone, but, owing to the intense metamorphism to which they have been subjected, the shale has been recrystallized to sillimanite-garnet gneiss (Plate II), the sandstone to v treous quartz, and the limestone to crystalline limestone (Plates III and IV). The reasons for this conclusion are: (1) chemical analyses of the sillimanite-garnet gneiss member of the series show that this rock has in every detail the chemical composition of a shale and thus the three rock types, sillimanite-garnet gneiss, quartzite, and crystalline limestone have respectively the composition of the three dominant members of marine sedimentary series of the well sorted types, and (2) these rocks occur interstratified with one another in a manner similar in every respect to the way normal marine sedimentary deposits usually occur.

Buckingham Series.

The Buckingham series is a group of igneous pyroxenic rocks found widely distributed throughout the Pre-Cambrian of southern Quebec and eastern Ontario. In the district where the series was originally desy or sult In ceed harified arded arine eous s of asses ad 2. a the rable ourth

e the form

erry in order in the secryreous IV). sillias in rock stone errs of rocks every r.

found uebec v des21

cribed members of the series occur ranging in composition from pyroxene granite to peridotite; but in the Grenville district only pyroxene syenite, pyroxene diorite, pyroxene gabbro, and pyroxenite were observed. These have been intruded in the Grenville series partly as thin bands injected between the beds or along the planes of foliation and partly as large lenticular bosses. Since their intrusion they have been subjected to intense deformation and are generally r^{-1} e or less foliated, the gueissoid structure being especially well developed in the thin *lit par lit* injections.

Metamorphic Pyroxenite.

The rocks of this class generally occur as irregular discontinuous masses or bands, elongated in the direction of the strike of the garnet gneiss, quartzite, limestone, pyroxenic gneisses, and other rocks with which they are associated. The pyroxenite in its most typical occurrences is mainly composed of a pale green to white massive or granular pyroxene having approximately the composition of diopside, throughout which red or blue microcline commonly occurs as scattered crystals or in pegmatitic masses. With the pyroxene are associated a great variety of other minerals of which the following are the most common: scapolite, calcite, phlogopite, apatite, tourmaline, green amphibole, pyrite, chalcopyrite, titanite, fluorite, quartz, and prehnite. These minerals may occur as individual crystals scattered through the pyroxenite, as encrustations on the walls of geodal cavities, as inclusions in calcite, or as irregular veins. From the study of the character and relationships of the pyroxenite in the Grenville and other districts it has been concluded that this rock is a secondary type, formed from the crystalline limestone of the Grenville series by the action of pegmatitic solutions derived from the intrusives of the Buckingham series.

Granite-Syenite Gneiss.

The granite and syenite gneisses composing the third member of the basal complex are the most widespread of all the rocks found in the district, occurring as enormous batholiths and small masses and bands which have intruded their way through the rocks of the Grenville and Buckingham series. Lithologically, the granite and syenite gneisses are pink to grey rocks consisting of granular feldspar or granular feldspar and quartz with biotite or hornblende or biotite and hornblende together as the ferromagnesian constituent. In places the rocks of this group are fine-grained and aplitic in appearance, and in other localities they are exceedingly coarse and porphyritic throughout wide areas.

The relationships of the masses of granite gneiss and syenite gneiss to the older rocks into which they were intruded seem to indicate that these masses made room for themselves in two principal ways: (1) by thrusting aside the oldet rocks; and (2) by *lit par lit* injection. That the batholiths magnetee in the themselves in part, in the first manner, is indicated (1) by the d³ trabutive of the older rocks in the form of belts and scalloped-shaped areal theorem to the batholiths and (2) by the manner in which the foliation, banding, and bedding in the intruded rocks tend to parallel the batholithic margin. This parallelism is especially well developed in the easily deformed limestone member of the Grenville series. The second mode of intrusion was evidently a widespread phenomenon, for throughout the larger part of the batholithic masses of granite and syenite there are numerous included bands of garnet gneiss, quartzite, and pyroxenic gneiss ranging in width from a fraction of an inch to several hundred feet, which are penetrated by numerous transverse dykes emanating from the adjoining granite and syenite (Plate V).

LATE PRE-CAMBRIAN INTRUSIVES.

General Statement.

The rocks occurring in the Grenville district, which have been classed as late Pre-Cambrian, are igneous intrusions which are lithologically different from the rocks of the basal complex and unlike the rocks of the basal complex have not been greatly deformed or otherwise metamorphosed. On the other hand, no rocks of similar character have been observed to intrude the Palæozoic sediments which overlie the Pre-Cambrian in the southern part of the district. It is probable, therefore, that these intrusives are not only considerably younger in age than the basal complex but also are older than the Palæozoic and are, therefore, late Pre-Cambrian in age. They include two separate types of intrusives: (1) diabase dykes and (2) a single stock-like mass of granite, quartz syenite, syenite, and quartz syenite porphyry.

Diabase.

The rocks of this class occur as numerous approximately east-west trending dykes of diabase ranging from less than a foot to several hundred feet in width, which form part of a widely extended dyke system which parallels the southern margin of the Laurentian plateau for a distance of at least 150 miles in this region. The diabase is a typical, fine-grained to coarse variety consisting of labradorite, augite, and scattered grains of ilmenite.

Granite, Quartz Syenite, Syenite, Quartz Syenite Porphyry.

Extending along the margin of the Laurentian plateau to the northeast of the town of Grenville there is an elliptical-shaped mass of rock by the atopner end vell ille ead s of eiss, an ins-V).

been holoocks wise have Prefore, the fore, ives: uartz

ately everal dyke ateau e is a ugite,

northf roc**k** approximately 8 miles in length and 5 miles in width, which has been intruded abruptly across the rocks of the basal complex, and which for the purpose of description might be designated the Grenville stock. In composition, the mass consists mainly of grey to pink, medium-grained feldspar and dark green hornblende with varying porportions of quartz so that all intermediate types between a granite and a syenite are present, although on the whole the granite is most abundant. Within the granite and syenite there are alto aumetous masses of fine-grained, dark grey, to pink aphanitic quartz syenite perplayry. The relationships of these masses in places is son (what obscure, ! at at other points they are cut across by numerous dynamics of the granite syenite indicating that in part, at least, they are included blocks and older in age than the granite syenite.

Though the Grenville stock is not found in actual contact with either the diabase dykes or the Palaeozoic sediments occurring in the district, it is probable, as was concluded by Sir William Logan, who studied the mass in 1853, that it is younger than the former and older than the latter; for the diabase dykes, although abundant throughout other portions of the region, have nowhere been observed to penetrate the stock, whereas dykes similar in composition to the granite syenite of the stock have not been observed to intrude the Palaeozoic sediments which outcrop in close proximity to the stock on the south. It would seem probable, therefore, that the Grenville stock is very late Pre-Cambrian in age.

PALÆOZOIC.

That portion of the Grenville district which lies adjacent to Ottawa river and south of the Laurentian escarpment is underlain by approximately flat-lying beds of Palæozoic shale, sandstone, and limestone, which protrude here and there as ledges in the stream bottoms or as low east-west trending escarpments. The formations represented by these sediments named in ascending order include the Potsdam, the Beekmantown, and the Chazy.

PLEISTOCENE.

Glacial.

In common with the whole territory formerly covered by the Labradorean continental glaciers, the bedrock surface of this region is covered by an irregular mantle of glacial debris. This consists in the main of scattered boulders and irregular knobs or ridges of gravel and sand, in many parts of which deep undrained depressions occur.

Marine Clay and Sand.

Throughout all the lower portions of the Grenville district the glacial and older formations are overlain by stratified clay and sand which contain marine shells and which form extensive flats (Plate I) in the depressions within the Laurentian plateau. These marine deposits are found up to elevations of 735 feet above sea-level.¹ The character of these deposits varies considerably from point to point, but in the main, the clay beds predominate at the bottom and the sand at the top. In the vicinity of Ottawa river, the sand occurs in extensive areas, in places with a typical desert-like duned surface.

According to elevations on Hawkesbury sheet published by the Department of Militia and Defence.

CHAPTER III.

MAGNESITE DEPOSITS.

DISTRIBUTION AND GEOLOGICAL RELATIONSHIPS.

The deposits of magnesite so far discovered in the Grenville district are found in four principal localities; the north end of lot 15, range IX, the south end of lot 15, range XI, and the north end of lot 18, range XI, Grenville township; and lot 13, range I, Harrington township.

At all of these points, the magnesite occurs associated with serpentine, dolomite, and other minerals in lenticular outcrops protruding through the marine clay and sand which, in this district, as everywhere in the Laurentian highlands adjoining the lower Ottawa and lower St. Lawrence, occupies the bottoms of the major valleys. On lot 15, range IX, Grenville township, the magnesite deposit is adjoined on the west by Grenville quartzite, and on the east at a distance of about 400 feet, outcrops of pyroxenic syenite belonging to the Buckingham series occur. On lot 15, range XI, Grenville township, the conditions are very similar to those on lot 15, range IX, Grenville quartzite occurring on the west and pyroxenic gneiss on the east, but between the pyroxenic gneiss and the magnesite several outcrops of metamorphic pyroxenite are present. On the Shaw property, lot 18, range XI, Grenville township, garnet gneiss belonging to the Grenville series occurs to the east of the deposit, metamorphic pyroxenite to the south, and crystalline limestone to the northwest. On lot 13, range I, H "ton township, the adjoining outcrops consist of pyroxenic gneiss, c in limestone, and garnet gneiss. In general, therefore, it may be such the magnesite in all of its occurrences is found in association with the metamorphosed group of sediments, viz., crystalline limestone, garnet gneiss, and quartzite, composing the Grenville series, and that in three localities it is found in close proximity to outcrops of the pyroxenic rocks o' the Buckingham series.

GENERAL CHARACTER.

The magnesite found in the Grenville district is a glistening cream white to milk white or grey materia¹ irring in extensive masses associated with bands or lenses of dark green to light yellow serpentine. Serpentine also occurs disseminated in the magnesite in places and the magnesite nearly everywhere contains more or less included dolomite. Mcreover, since dolomite (CaCO₃ MgCO₃) contains 30 per cent of lime, the magnesite generally contains a certain amount of lime also, the

the ind sits ter in, In

3

25

percentage present varying in proportion to the amount of dolomite which the magnesite contains. In a few localities the dolomite included in the magnesite is more coarsely crystallized, and is whiter in colour than the surrounding material, and can be distinguished in this way, but, throughout the great mass of the deposits, magnesite and dolomite are so similar in appearance that the presence of dolomite is difficult to detect.

The intimate manner in which dolomite is disseminated through the magnesite is made evident in several ways. Where the magnesite outcrop has been exposed to atmospheric agencies, dolomite, being more soluble than the magnesite, dissolves away more readily, so that the weathered surface presents an irregularly pitted appearance, the magnesite forming the prominences and the dolomite occupying the bottoms of the depressions. This feature is well exhibited in Plate VI. The presence of dolomite in the magnesite can also be detected by treating the mixture with cold concentrated hydrochloric acid, effervescence occurring where the dolomite is present. The relationship of the dolomite to the magnesite can best be observed in the material after it has been calcined in a kiln or furnace without access of air (deoxidizing atmosphere), the dolomite assuming a white and the magnesite a pink colour as a result of this operation. A number of specimens of magnesite collected by the writer were sawn and calcined in the ceramic laboratory of the Mines Brunch of the Department of Mines by Mr. H. Frechette (Plates VII and VIII). It will be observed that in these specimens the dolomitic portions appear to be included in the magnesite and possess a most irregular outline.

STRUCTURE.

In highly crystalline metamorphosed rocks, such as comprise the Grenville magnesite deposits, structural features are not everywhere apparent; but, in some of the deposits, parallel planes of parting, banding, and other features are conspicuous. The outcrops in which the magnesite is found are all elongated in a direction approximately parallel to the trend of the bedding of the quartzite and garnet gneiss belonging to the Grenville series which outcrop in the vicinity of the deposits; likewise, within the deposit the elongation of the masses of serpentine, the strike of the planes of parting, and the banding, which characterize the magnesite, all trend in a direction parallel to the longer direction of the outcrop and the strike of the adjoining Grenville sediments.

The banded structure generally present in the magnesite arises in part from variations in the colour of the magneside and in part from variations in the proportion of disseminated serpentine which it contains. The width of the successive bands is exceedingly variable ranging from less than an inch to one foot, although on the whole the wider bands are nite ded lour but, are t to

of serpentine.

bugh esite nore the esite the ce of **cture** here ignein a dolf this vriter unch /III). ppear

the the where ading, nesite trend Grenwithin of the nesite, op and

ises in t from ntains. g from nds are

-

most common. It was observed that the proportion of serpentine in the bands changed in places when followed along the strike of the bands and, that at some points, the banded magnesite passed by a gradual increase in the proportion of disseminated serpentine into solid masses

The most conspicuous structural feature exhibited by the magnesite deposits is their prevailing lenticular form. Along the eastern margin of the main pit on the McPhee property (lot 15, range IX, Grenville township) there is a northeasterly trending lens (sample area 97, Map 1679) of medium to coarse-grained, white dolomite, 60 feet long and 10 feet wide; 50 feet to the south of this lens there is a parallel trending lens (sample area 114, Map 1679) of coarse grey dolomite, 100 feet long and 20 feet wide, in which pyrite and zinc blende are disseminated. Both of these lenses apparently lie on the eastern flank of a still larger lens; for, their axial planes, as well as the banding in the adjoining magnesite, dip 75 degrees towards the southeast, whereas 50 feet westward the dip of the banding and planes of parting in the magnesite are 75 degrees towards the northwest. A still more striking example of the lenticular form is that exposed in the west face of the northern pit on the same property. At the south end of this face the banding and parallel planes of parting in the magnesite have approximately an east-northeast strike and a dip gradually curving downward towards the north-northwest. At the north end of the face 80 feet farther to the north the strike is approximately east and the dip curves downward toward the south at the top of the face but reverses back to the northward at the bottom. On the face of this pit, therefore, there is apparently exhibited a cross section of the lower portion of a large distorted lens.

DEFORMATION.

That the magnesite deposits have been intensely faulted, crumpled, and otherwise deformed is indicated by numerous slickensided surfaces, dislocations in the banding along planes of fracture, and variations in the strike and dip of the banding and planes of parting. One of the most striking evidences of deformation in the deposits was observed near the west side of the pit on No. 3 outcrop, lot 15, range XI, Grenville township. At this point there is a dyke of biotite-pyroxene syenite, 6 inches in width, which has been crumpled into a closely compressed anticline. The magnesite exposed in the southern pit on No. 2 outcrop on the same property was also observed to be granulated in places—another evidence of intens leformation. It is probable that the ler ficular structure so common in the magnesite deposits is also the result of deformation, since the banding in the magnesite adjoining the lenses everywhere conforms to the margin of the lens. This feature is exceptionally well shown where the magnesite adjoins a crumpled lens of serpentine in sample areas Nos. 41 and 42, on the No. 1 outcrop on the Scottish Canadian property (Map 1679).

MINERALOGY.

The minerals observed to be present in the magnesite deposits, named in the order of their abundance, are as follows: magnesite, serpentine, dolomite, diopside, phlogopite, quartz, talc, pyrite, sphalerite, magnetite, and graphite. The character and mode of occurrence of each of these are briefly described in the following sections.

Magnesite (MgCO₃: magnesium 47.6, carbon dioxide 52.4 per cent). Magnesite or magnesium carbonate as found in the Grenville district is a glistening cream white, snow white, milk white, or grey, fine-grained material having a specific gravity of 3.00 and a hardness of 3.5. The general character and mode of occurrence of the mineral have been described in previous sections.

Serpentine $(3MgC. 2SiO_2. 2H_2O: magnesia 43, silica 44.1, water 12.9 per cent)$. The serpentine found in the magnesite deposits occurs partly in masses or bands of various sizes up to several hundred feet in length and 50 feet in width and partly as round grains disseminated through the magnesite or magnesite-dolomite. It may be dark green or almost black, emerald green, blue green, yellow green, yellowish brown or wax yellow in colour, is exceedingly fine-grained, and possesses a waxy lustre. In the larger masses it commonly contains considerable finely disseminated amber brown mica.

Dolomite ($CaCO_3MgCO_3$: magnesia 21.7, lime 30.4, carbon dioxide 47.9 per cent). The dolomite associated with the Grenville magnesite occurs partly as small grains or aggregates of grains intimately disseminated through the magnesite, and partly as large irregular masses or lenses included in the magnesite. Corresponding to these two modes of occurrence there is a marked difference in the physical character of the mineral: for, while the disseminated dolomite is generally fine-grained and glistening and similar in appearance to the magnesite, the large masses are coarsely crystallized with a well developed rhombohedral cleavage.

Diopside $(CaMg(SiO_3)_2: lime 25.9, magnesia 18.5, silica 55.6 per cent)$. Extensive masses of the variety of pyroxene known as diopside are included in the magnesite deposits in a number of localities, especially near the contact of the magnesite with the Grenville quartzite which adjoins the deposits in places. The mineral as found in these masses is not strikingly different in appearance from the magnesite. It can be distinguished, however, by its somewhat greater specific gravity, rectangular cleavage, vitreous lustre, light pale green colour, and subtranslucency.

nown mple dian #8

osits, sererite, each

cent). ct is a ained The been

water occurs eet in rough lmost r wax waxy finely

lioxide ite ocninatlenses occurineral : listenses are

ide are ecially which masses can be r, rectd subPhlogopite (composition variable approximately, silica 40, alumina 17, magnesia 27, potash 11, fluorine 2, water 3 per cent). Phlogopite, or amber mica, as far as was observed, is confined entirely to the large masses of serpentine in which it occurs in the form of finely disseminated flakes. It is a typical light amber variety quite similar in every respect to the phlogopite found in association with the contact pyroxe-

nite in other parts of the same region. Quartz (SiO₂). Masses of quartz were observed to be present in the magnesite deposits, at the north end of No. 1 outcrop on lot 15, range XI, Grenville; at the southwest end of the main pit on the McPhee property; and on the northwest margin of the pit opened by Messrs. Fitzsimmons and Boshart at the south end of lot 16, range IX, in Grenville township. It is possible that aii of these occurrences are merely beds or masses of Grenville quartzite, since extensive outcrops of this rock adjoin the deposits.

Talc $(3MgO.4SiO_2.H_2O: magnesia 31.7, silica 63.5, water 4.8 per cent)$. The talc found in associaton with the magnesite deposits is char .cterized by the waxy lustre and light greenish grey colour which usually characterize that mineral. It occurs chiefly with serpentine, filling fractures in the diopside masses.

Pyrite (FeS₂: iron $46 \cdot 6$, sulphur $53 \cdot 4$ per cent). Pyrite or iron pyrites occurs very commonly in the magnesite deposits in the form of irregular grains or cubes disseminated through the large serpentine masses and the dolomitic portions of the deposits. It is not generally present in the magnesite itself, nor in those portions of the deposits in which the proportion of dolomite is small.

Sphalerite (ZnS: zinc 67, sulphur 33 per cent). Sphalerite or zinc blende was observed at a few points in the magnesite deposits associated with the disseminated pyrite in the form of irregular, brownish-black grains. It has been found in abundance at only one point, namely, along the southeastern margin of the main pit on the McPhee property (lot 15, range IX, Grenville township). There, a iens of coarse grey dolomite, 100 feet long and 20 feet wide, occurs in which sphalerite intimately intergrown with pyrite is disseminated.

Magnetite (FeO: iron 72.4, oxygen 27.6 per cent). The presence of magnetite, magnetic iron oxide, was noted at a few points in the dolomitic portions of the magnesite deposits. It occurs in the form of octahedral grains up to one-half inch in diameter disseminated through the masses of coarsely crystallized dolomite.

Graphite (Carbon). Graphite is not commonly present in the magnesite deposits, but was observed to be finely disseminated through a zone of serpentinous dolomiue-magnesite in the bottom of the main pit on the McPhee property.

ORIGIN.

The deposits of magnesite found throughout the world are all regarded as having originated in one or other of three ways. The Grecian magnesite deposits, most of the magnesite of California, and many other deposits found in various parts of the world, are believed to have been formed by the decomposition of serpentine, the serpentine in its turn being a decomposition product derived from olivine-pyroxene rocks (peridotites). The transformation of the serpentine is presumed to take place according to the following formula:

$3MgO.2SiO_2.2H_2O+3CO_2 = 3MgCO_3+2SiO_2+2H_2O.$

Magnesite deposits occurring near Bissel in California and in the valley of Muddy river near St. Thomas in Clark county, Nevada,¹ on the other hand, are said to be of sedimentary origin. The Austria-Hungarian deposits were also formerly thought to be of sedimentary origin, but are now generally regarded as the product resulting from the replacement of limestone by magnesian bearing solutions. A classification of the known deposits of magnesite according to genesis would, therefore, include:

(1) Deposits formed by the decomposition of serpentine.

(2) Sedimentary deposits.

(3) Deposits formed by replacement of limestone.

The study of the character and relationships of the Grenville magnesite deposits seems to indicate that these deposits belong to class 3 and are thus similar in origin to the Austria-Hungarian magnesite.

Decomposition of Serpentine. Since the Grenville magnesite deposits contain considerable serpentine, it might be presumed that the magnesite is an alteration product derived from the serpentine, and thus belongs genetically to the deposits of class 1. Magnesite deposits derived from serpentine, however, are generally characterized by the following features: (1) The serpentine is itself an alteration product derived from roc¹.s of the peridotite family, (2) the magnesite occurs as veins or veinlets or irregular masses in the serpentine, and (3) the magnesite is usually traversed by veins of chalcedony and quartz. In the case of the Grenville magnesite deposits, on the other hand, there is no evidence anywhere in the district that peridotite was ever present in association with magnesite deposits, while there is much positive evidence indicating that the serpentine has originated by replacement of limestone in the manner described in section 3 below; the magnesite does not occur as veins traversing the serpentine, and except for a few isolated masses a few feet in diameter, quartz is entirely absent from the deposits. It is improbable

¹ Min. and Eng. World, vol. 44, 1916, p. 482.

Min. and Sc. Press, vol. 114, 1917, p. 238.

are all s. The a, and leved to ntine in yroxene resumed

e valley ne other ngarian but are cement of the erefore,

magnes 3 and

deposits agnesite belongs ed from eatures: oc¹.s of nlets or usually e Grenywhere magnehat the manner s veins few feet obable

therefore, that the magnesite masses composing the Grenville deposits are directly related genetically to the serpentine with which they are associated.

Sedimentary Deposition. The rocks adjoining the magnesite deposits, in so far as they are exposed, consist in the main of quartzite, garnet gneiss, and crystalline limestone belonging to the Grenville series. The association of the magnesite with these metamorphosed sediments might, therefore, indicate that the deposits were of sedimentary origin; but the Grenville series originally consisted of interstratified beds of shale, sandstone, and limestone, sediments differing in no respect from well sorted marine deposits laid down during more recent geological periods; and, it is generally assumed on the basis of both geological and chemical evidence that magnesium carbonate would not be deposited in large masses under such .onditions.¹

However it has been suggested by Daly² that in Pre-Cambrian time conditions of marine deposition were strikingly different from those prevailing at a later stage in geological history, the ocean loing nearly limeless. But the very existence of the Grenville series, which includes a large proportion of limestone, seems to disprove this hypothesis. The Grenville series had originally a minimum areal extent of at least 150,000 square miles and whether the thickness of nearly 18 miles assigned to the series in eastern Ontario by Adams and Barlow^a be an excessive estimate or not, the wide extent of the series and the fact that the floor upon which the series was laid down has nowhere been observed seem to indicate that the thickness is at least many thousand feet. Furthermore, the Grenville series throughout the greater part of its extent has been intimately intruded by pyroxene gabbro, pyroxene diorite, anorthesite, and related rocks, by which the limestone member has been partly or completely metamorphosed to diopside, serpentine, phlogopite, and many other magnesian silicates; and the larger part of the analyses of Grenville limestone, contained in geological publications, has been made from specimens collected without regard to these geological relationships or the possibility that the magnesian content of the rock had been increased by contact metamorphism. Yet despite this random selection of material many of the analyses of Grenville limestone show the magnesia content to be less than 2 or 3 per cent.⁴ It must be concluded, therefore,

¹ Van Hise, C. R., U.S.G.S. Mon. 47, 1904, pp. 802, 808.

Clarke, F. W., "Data of Geochemistry," U.S.G.S., Bull. 491, 1911, pp. 534-545.

Johnstoa, J., "The solubility product constants of calcium and magnesium carbonate," Jour. Am. Chem. Soc., vol. 37, 1915, p. 2001.

Redlich, Karl A., Die Bildung des Magnesits und sein naturliches.

Vorkommen, Fortschritte der Min., Krist. und Petr. vol. 4, 1914. pp. 9-42.

^{*} Bull. Geol. Soc. Am., vol. 20, 1909, pp. 153-170, Am. Jour. Sc., vol. 23, 1907, p. 93.

Geol. Surv., Can., Mem. 6, 1910, p. 33.

⁴ Miller, W. G. and Knight, C. W., "The Pre-Cambrian geology of southeastern Ontario," Bur. o Mines, Ont., 1914., pp. 21, 77, 86.

Frechette, H., Mines Branch, Dept. of Mines, Can., Sum. Rept., 1914, pp. 36-37.

that in so far as the deposition of magnesium carbonate is concerned, conditions of deposition in early Pre-Cambrian time in the Grenville district were probably not essentially different from those in more recent geological epochs, and, if this were the case, it is very improbable that the magnesite deposits are of sedimentary origin.

32

Replacement of Limestone. Among the more important data that might be cited in favour of the hypothesis that the magnesite contained in the Grenville magnesite deposits has been deposited by replacement of limestone are the following:

(1) In the section of the memoir in which the structure of the magnesite deposits was described, pages 26 and 27, it was pointed out that the magnesite was banded in places, the difference in the bands being partly due te difference in colour and partly to variations in the proportion of disseminated serpentine in different bands; but, the Grenville limestone commonly exhibits a banding strikingly similar to this, the only difference being that in the case of the limestone the disseminated grains in many places consist of diopside or partly serpentinized diopside as well as serpentine (Plate IX.¹) The similarity of this phenomena in both the limestone and magnesite seems to indicate that there is, in some way, a close genetic connexion between the magnesite and the Grenville limestone.

(2) In numerous localities not only in the Grenville district but throughout a considerable part of the region in which the Grenville series is found, the ω_3 stalline limestone member of the series contains nodular masses of ergentine, or diopside partly altered to serpentine, which in some cases are several hundred feet in diameter. The presence of such masses in the limestone can scarcely be explained by any other hypothesis than that they have been formed from the limestone by silication.

(3) In many localities throughout the region in which the Grenville series is found, there are also extensive masses of rock generally known as "pyroxenite" with which the mica and apatite deposits of eastern Ontario and Quebec are associated. These masses are composed of diopside, scapolite, phlogopite, apatite, feldspar, quartz, calcite, tremolite, actinolite, serpentine, tourmaline, chabazite, stilbite, zircon, vesuvianite, and other minerals of similar character. It is believed from the association of these masses with limestone, from the abundance of lime silicate and pegmatitic minerals which they contain, and, from the high lime content of the deposits as a whole, that they have been formed from the limestone through the agency of pegmatitic magnesia-rich solutions.²

¹ The photograph reproduced as Plate IX was taken at the town of Buckingham, situated 50 miles to the west of the Grenville district, but exhibits a feature which can be observed almost everywhere in the Grenville limestone.

^{*} Trans. Can. Min. Inst., vol. 19, 1916, pp. 349-370.

Geol. Surv., Can., Sum. Rept., 1915, pp. 156-168.

ned, ville cent that

stone.

that ined nent

the out peing proiville , the nated pside mena is, in I the

but nville ntains ntine, sence other ne by

nville wn as ntario pside, ctinoe, and iation ce and ontent estone

50 miles where in (4) In places masses of dolomite occur associated wit' serpentine contained in the limestone, and in a few localities the dolomite can be seen to be distributed irregularly along fractures traversing the lime-

(5) The rocks of the Grenville series have been intruded almost everywhere by bosses and thin *lit par lit* injections consisting of pyroxene gabbro, pyroxene diorite, pyroxene syenite, diorite pegmatite, and syenite-pegmatite, and it would, therefore, seem probable that the solutions by which the limestone was transformed into diopside and other minerals emanated from these intrusives.

(6) The association of diopside and phlogopite with the Grenville magnesite deposits indicates that there is a genetic relationship between the magnesite deposits, the masses of diopside and serpentine found in the limestone of the Grenville series, and the metamorphic "pyroxenite," and that they have all been formed in some way by the transformation or replacement of limestone.

On the whole, therefore, there is considerable positive evidence in support of the hypothesis that the magnesite deposits have been formed by the silication and replacement of Grenville crystalline limestone; and, on this assumption it is possible, from the character and relationships of the deposits, to outline approximately the manner in which this transformation took place.

The probable order of events by which the magnesite deposits of the Grenville district were formed was as follows: (1) silication of limestone to diopside and the formation of phlogopite in places, (2) formation of serpentine in places, (3) replacement of limestone by dolomite, (4) replacement of dolomite by magnesite, and (5) the alteration of diopside to serpentine.

As regards the origin of the serpentine associated with the magnesite deposits, it is difficult to determine whether this mineral replaced the limes directly or indirectly through the alteration of diopside, and both or mese possibilities have, therefore, been included as stages 2 and 5 in the formation of the magnesite deposits. In the case of the inclusions of serpentine, which occur associated with the Grenville limestone, there is direct evidence to indicate that the serpentine has been derived from diopside, but this transformation presumably takes place according to the following equation:

 $3CaMg (SiO_2)_2 + 3CO_2 + 2H_2O = 3MgO, 2SiO_2, 2H_2O + 4SiO_2 + 3CaCO_2$

and should, therefore, be accompanied by the setting free of considerable quantities of quartz, whereas as far as was observed quartz is not present in association with the serpentine of the magnesite deposits.

From the occurrence of the dolomite as scattered inclusions in the magnesite, it would appear that the replacement of the limestone by

0

magnesite was effected in a manner somewhat similar to that originally suggested by Redlich for the magnesite deposits of Austria-Hungary, namely, by two chemical reactions, dolomite being formed in the first reaction and the magnesite in the second.1 The second reaction was not carried to completion, however, throughout the Grenville magnesite deposits and in consequence included remnants of dolomite remain disseminated through the magnesite.

The reactions according to Redlich were as follows:

(1) $CaCO_3 + MgCO_3 = MgCaCO_3 + CaCO_3$. (2) $MgCaCO_3 + MgCO_3 = 2MgCO_3 + CaCO_3$.

DETERMINATION OF LIME CONTENT OF MAGNESITE AND MAGNESITE-D JLOMITE.

Physical Characters. In mining the magnesite from the Grenville deposits it is customary to remove the dolomitic material as far as possible from the ore by cobbing; and, since in this operation the presence of the dolomite is determined only by such differences in appearance as distinguish magnesite from dolomite, the relationship of the lime content of the magnesite-dolomite to its physical character is of practical importance. From the determinations of the percentage of lime contained in the samples described in Tables I to VIII, the following general conclusions are inferred.

Cream-white, medium to fine-grained, glistening magnesite usually contains less than 7 per cent CaO.

Snow-white, medium or fine-grained glistening magnesite usually contains less than 11 per cent CaO.

Milk-white, medium or fine-grained glistening magnesite usually contains less than 12 per cent CaO.

Grey magnesite is generally more highly dolomitic than either cream-white, snow-white, or milk-white materia... but there are a few striking exceptions to this rule.

Dull white material is dolomite and contains approximately 30 per cent CaO.

Coarsely crystalline material (that is, material exhibiting cleavage faces generally greater than one-fourth inch in diameter) is usually dolomite and contains approximately 30 per cent CaO.

Action of Concentrated Hydrochloric Acid. Since dolomite is much more soluble in hydrochloric acid than magnesite, the percentage of dolomite contained in the Grenville magnesite can also be approximately determined from the behaviour of the material when treated with cold concen-

¹ Techermak's Mineralogishe Mitt. 1907, p. 499.

Redlich has since modified his original suggestion with regard to the mode of origin of the Austro-Hungarian magnesite and now regards the replacement of limestone by magnesite as the first operation, and the formation of dolomite as the second.

ally fary, first not esite main

nville ar as esence as lime actical e coneneral

sually

sually

isually

either a few

ely 30

eavage usually

ch more olomite deterconcen-

be Austrooperation, 35

trated hydrochloric acid. In practice it was found that the acid had usually no apparent effect on fine to medium-grained magnesite-dolomite in which less than 7 per cent of lime was present, that a feeble effervescence in widely separated spots occurred on magnesite-dolomite containing less than 12 per cent CaO, and that more than a feeble effervescence in widely separated spots indicated that the percentage of lime present was greater than 12 per cent. It was also found, however, that coarsely crystalline material did not effervesce as readily as fine-grained magnesite dolomite.

Calcination. The percentage of CaO contained in the magnesitedolomite can also be approximately determined by means of the difference in colour of the magnesite and dolomite after the material has been calcined. Thus in the case of the cut face of the specimen of magnesitedolomite shown in Plate VII B, the total area of the inclusions of dolomite amounts to approximately 8 per cent of the area of the whole face, and since dolomite contains approximately 30 per cent of CaO, the specimen contains approximately 2½ per cent CaO. This determination is probably within one-half per cent of the CaO content actually present, for the specimen shown in Plate VII B was selected as the best grade of material represented in area No. 117 on the McPhee property (lot 15, range IX, Grenville township), the lime content of which was determined by chemical analysis to be 3.93 per cent (Table VII, p. 55).

EXPLANATION OF TABLES AND OUTCROP MAPS.

For the purpose of determining the variation in quality, the extent, and the relationships of the magnesite and magnesite-dolomite contained in the Grenville deposits, the outcrop maps shown in Map 1679 were prepared by means of the plane-table, alidade, and chain. In preparing these maps, those parts of the outcrops underlain by magnesite and magnesite-dolomite were subdivided into numbered areas, material of the same physical character and quality being included as far as possible in the same area. From each of these areas average samples were procured by collecting chips from each square foot of surface. Since in practice, however, it is customary to remove serpentine and dolomitic material from the ore as far as possible by cobbing, cobbable material of this class was not included in the samples. The physical character and the lime content, etc., of the samples collected from the various areas are indicated in Tables I to IV, VI, and VII, accompanying the descriptions of the various properties.

In these tables, colour, lustre, grain, percentage of material cobbed, and composition of material cobbed are indicated. Under the heading grain, the magnesite is classified as fine, medium, or coarse, according as its grains are less than $\frac{1}{6}$ of an inch, $\frac{1}{6}$ to $\frac{1}{6}$ of an inch, or greater than $\frac{1}{6}$ of an inch in diameter, respectively.

In Tables V and VIII a summarized statement of the number of feet of magnesite, magnesite-dolomite, and serpentine contained in diamond drill cores obtained in lot 15, range XI, and lot 15, range IX, Grenville township, is included.

CHAPTER IV.

DESCRIPTIONS OF PROPERTIES.

GENERAL STATEMENT.

In the following chapter the deposits of magnesite and magnesitedolomite so far discovered in the Grenville district are described and the tonnage of magnesite and magnesite-dolomite known to be present in each deposit estimated. A list of the lots on which the various deposits occur and of the owners of these lots is included in the following table:

List of	Properties.	
---------	-------------	--

Lot	Range	Township	Owner
13 18 15 15 15 13 16 11 12 11 12 9	1 11 11 10 9 9 8, N 8, S 8, S 8, S	Harrington. Grenville. " " " " " Augmentation of	International Magnesite Co., Ltd. North American Magnesite Co., Ltd. Scottish Canadian Magnesite Co., Ltd. """ North American Magnesite Co., Ltd. Fitzsimmons and Boshart. Campbell. Fitzsimmons and Boshart. ""
21 77	1 10	Grenville. Harrington. Grenville.	

LOT 13, RANGE I, HARRINGTON TOWNSHIP, DOBBIE MINE.

The Dobbie magnesite mine, the property of the International Magnesite Company, lies near the north end of lot 13, range I, Harrington township, and near the eastern margin of the broad flat which adjoins Rouge river in the southwestern part of Harrington township.

The outcrop in which the magnesite is found has an areal extent of approximately 300 by 200 feet, but at the time the deposit was visited by the writer in January 1917, only an area 25 by 50 feet, where mining operations had been commenced, was visible through the heavy cover of snow. The part of the deposit being mined averaged 7.5 per cent CaO.¹ It consisted in part of glistening white magnesite and, in part, of medium to coarse-grained, grey material containing disseminated grains of dark green serpentine.

¹ According to analyses by J. T. Donald and Co. of Montreal.

37

han

r of

l in IX,

A series of samples from an area about 100 feet square on the surface of the outcrop was collected and analysed by J. T. Donald and Company of Montreal and was found to carry the following lime content:

An average sample from a shipment of magnesite from the property was also found to have the following composition:¹

Silica	1.60
Iron oxide and alumina	1.81
Lime	7.89
Lime	10.25
Magnesia	10.70
Loss on ignition	19.12

The quality and extent of the magnesite already known to be present on this property seem to indicate that the quantity of ore actually present may be extensive, but much development work is required before this can be positively determined. All that can be stated at present with regard to the deposits is that, on the basis of certain assumptions inferred from the study of the magnesite deposits as a whole, it is calculated that at least 25,000 tons of magnesite ore is present. The data on which this estimate is based are as follows:

Known horizontal extent of deposit, 10,000 square feet. Assumed depth, 50 feet. Assumed proportions of magnesite present in deposit, 60 per cent. Number of cubic feet of magnesite in one ton, 12.

Accompanying the magnesite there is also probably present at least 8,000 tons of magnesite-dolomite.

A number of camp buildings have been erected on the property.

LOT 18, RANGE XI, GRENVILLE TOWNSHIP, SHAW MINE.

This property is situated at a distance of approximately 15 miles from the Canadian Pacific railway, and, on this account, is operated only in the winter, when the cost of transportation to the railway by sleigh is \$2.50 per ton as compared with a cost of \$4.50 in the summer. At the time the outcrop was examined by the writer in July 1916, the surface of the magnesite was so covered by broken rock, left at the close of the previous winter's operation, that magnesite in place could not be seen except along the southern face of the pit and in a low ledge projecting through the rock debris near the north end of the deposit.

The rock outcrop in which the magnesite is found originally formed a low northeasterly trending ridge, but it has been excavated down to the same elevation as the surrounding flat except at its south end where a face from 10 to 20 feet high remains, out of which an extension of the

¹ According to analyses by J. T. Donald and Co., of Montreal.

face any

(11) 5-77

erty

esent ually efore with erred that this

least

miles l only sleigh c. At e surose of ose of ot be ecting

wn to here a of the main pit from 15 to 20 feet wide has been excavated southward for a distance of 50 feet. A diagrammatic section across the face of this extension is shown in Figure 2. It is stated by Mr. Broadbent, who examined the deposit in 1900, that the magnesite is intersected by a small dyke of porphyrite.³ This dyke was not observed in place by the writer, but a number of fragments of black aphanitic diabase porphyry were observed on the dumps which were probably derived from the intrusion referred to by Mr. Broadbent.

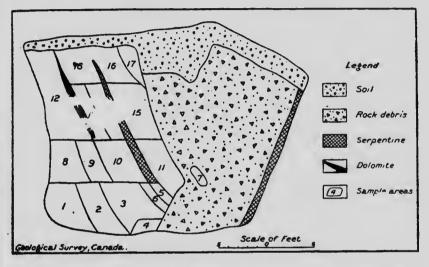


Figure 2. Diagrammatic section across south face of pit in magnesite deposit, lot 18, range XI, Grenville township.

Descriptions of the physical characters and the chemical analyses of samples from the magnesite deposit on the Shaw property are included in Table I. Samples Nos. 1 to 17 were collected from areas on the south face of the southern extension of the main pit as shown in Figure 2. Sample 18 was taken from a mass of magnesite exposed near the north end of the eastern face of the southern extension of the main pit, and samples 19 to 22 were taken from the projecting ledge of magnesite exposed near the north end of the deposit. Sample 23 represents the average of a small pile of ore remaining in the middle of the pit. The remaining samples (Nos. 24-35) were collected from the surface of the outcrop by Mr. Broadbent in 1900 and were described by him in the report of the section of chemistry of the Geological Survey for that year.

¹ Geol. Surv., Can., Ann. Rept. vol. XIII, 1900, pt. R, p. 15.

Since the Shaw property was examined by the writer a single diamond drill hole has been drilled on the property to a depth of 64 feet with the following result:

Number of feet	Number of feet	Number of feet
containing less than	containing more	of serpentine.
13 per cent CaO 23	than 13 per cent CaO 23	171

At a depth of 35 feet a marked increase in the per cent of lime occurred in this core, but this may possibly be due to the fact that a lens of dolomitic material was encountered at this point.

Owing to the poorly exposed condition of the magnesite deposits at the time it was examined, and the absence, except for the single drilling record, of information with regard to the depth to which the deposit extends, the data necessary for even an approximate estimate of the total tonnage of magnesite present on the Shaw property are not available; but, on the basis of certain minimum assumptions, an estimate of the approximate number of tons of magnesite in sight can be obtained. The data on which such an estimate can be based are the following:

Approximate superficial extent of deposit, 15,000 square feet.

Assumed average depth to which deposit extends, 25 feet.

Proportion of magnesite averaging 10 per cent CaO in deposit, 50 per cent. Proportion of magnesite averaging 16 per cent CaO in deposit, 20 per cent.

Proportion of serpentine in deposit, 30 per cent.

From the preceding information it can be calculated that there is present in the deposit approximately 15,000 tons of magnesite averaging 10 per cent lime and 6,000 tons of material averaging 16 per cent lime.

It is, of course, possible that the deposit extends to a greater depth than 25 feet; but, in view of the results obtained from the single hole drilled, a greater depth could not be safely assumed in making a definite estimate of the tonnage. Similarly, it is possible that the superficial extent of the deposit may eventually prove to be greater than 15,000 square feet, but further development work is required before this can be determined. The percentages of serpentine and magnesite present in the deposit were determined partly from the information contained in Table I and partly from the known general character of the magnesite deposits of the district as a whole.

A two-story camp building having accommodation for about twenty men has been erected on the property.

diafeet Τ

lime lens

ingle the te of not mate ined.

ere is aging lime. lepth hole finite ficial 5,000 s can ent in ed in nesite

about

4

able 1.	Physical Character and Chemical Composition of Samples of Magnesite from Outcrop on North Half of Lot 18, Range XI, Grenville Township.
---------	--

No.	Colour	Lustre	Grain	CaO	MgO	Equivalent to		Silica and insoluble
						CaCO	Maria	matter.
1	snow-white		fine	8.77	40.28	15.60	84-18	0.50
2	snow-white	glistening	fine	6.83	40-48	12.20	84.60	2.90
3	anow-white	Iglistening	fine	7.96	40.66	14.21	84.98	0.88
4	white	dull	fine	14-90	34.38	26.00	71.86	2.16
5	white	glistening	fine	11-87	31.82	21.20	66.50	22.00
6	blue-grey	dull.	fine	11.96	38.02	21.35	79.26	0.10
7	now-white	glistening	medium.	11.25	37.78	20.40	78.96	1.50
8	snow-white	glistening	medium	12.19	35.70	21.78	74-61	6.10
9	white			8.33	39.40	14-87	82-34	2.32
10	white	glistening	medium to	14.31	35.74	25-55	74-70	0.50
11	white	glistening		0.87	37.02	1.55	77.58	26.40
12	white		medium granulated	11.17	37.36	19.94	78.08	2 · 20
13	white	glistening	medium	9.80	35.08	17.50	73.32	28.04
14	GTEV	dull	fine	15.86	33.08	28.32	69.14	2.00
15	grey white	dull	granulated	9.95	37.94	17.77	72.30	2.38
16	white		fine compact	10.48	36.46	18-71	76.20	3.30
17	snow-white			10.44	37.60	18.64	78.58	0.90
18	cream-white			8.58	39.56	15-32	82.64	0.80
19	pink		fine	11.76	36.10	21.00	75.44	2.24
20	cream-white	dull to glist-	fine	17.50	32 · 12	31.25	67 . 12	0.64
21	snow-white	dull	fine to medium	16.98	29.60	30.32	62 • 20	11-40
22	snow-white	listening	fine	6.45	40-54	11.52	84.72	2.36
23	Average sample	fr.ota ore olle		10.16	38.02	18.14	79.46	1.84
24	hlue-white		crystalline	9.00	37.35	16.07	77.62	
25	blue-white		fine	10-58	33-45	18.89	74-68	
26	milk-white			8.75	38-17	15.57	78.08	
27	milk-white		fine	6.04	36.73	10.78	77.16	
28	blue-white		fine	8.96	36-22	16.00	76.09	
29	grey to reddish . white			7.36	36.61	13.14	76.97	
30	greyish-white		fine	1.88	23.66	30-14	49.71	
31	greyish-white an reddish-white	d		24	53.93	19.71	75-69	
32	grey-white		coarse		39.36	12.36	82.72	
33	blue-white	• • • • • • • • • • • • • • • • • •	medium	6.	40-46	10.80	85.00	
34	snow-white	••••••••••••	medium	centage	45.36		95 - 50	
28	Average sample	from surface o	OUTCTOD		36.68	16.28	77.07	

Analyses 1-23 by Mr. H. A. Leverin of the Mines Branch, Department of Mines, Ottawa. Analyses 24-34 hy Mr. F. G. Walt, Geol. Surv., Can., Ann. Rep., 1900, pt. R, pp. 14-17.

LOT 15, RANGE XI, GRENVILLE TOWNSHIP.

On this lot a series of three exposures of magnesite, magnesitedolomite, and serpentine, occur along the eastern margin of the flat which extends southward from Grenville lake at the south end of the lot. These outcrops numbered from south to north are known as Nos. I, II, and III respectively. The descriptions of the physical character and lime content of samples from the surface of these outcrops have been tabulated in Tables II to IV, while the proportions of magnesite, magnesite-dolomite, and serpentine contained in diamond drill cores obtained in drilling operations on the property by the Harbison-Walker Refractories Company of Pittsburg are summarized in Table V.

Outcrop No. I.

Magnesite of No. 1 quality is known to occur along the southern and southwestern margin of this outcrop, and in the vicinity of diamond drill hole No. 15. A summation of the proportions of magnesite, magnesite-dolomite, and serpentine exposed in the southwestern portion of the deposit (outcrop No. I, and table II) is as follows:

	Per	cent.
Magnesite		62
Magnesite-dolomite		8
Serpentine		30

A similar summation for the diamond drill cores obtained in this area and from hole No. 15 (see table V) is as follows:

0

	Per	cent.
Magnesite		66
Magnesite-dolomite	••	12
Serpentine	• •	22

It can be safely assumed, therefore, that in these portions of the outcrop the proportion of magnesite containing less than 12 per cent lime is at least 60 per cent. From the examination of the various deposits in the district it is inferred that, as a rule, the quality of the material obtained from a drill hole will be maintained horizontally for a distance of at least one-fourth the depth of the hole in either direction along the strike of the deposit and one-eighth the depth of the hole in either direction at right angles to the strike.

On the basis of these assumptions the following data are available from which the number of tons of magnesite in sight in No. I outcrop can be estimated:

Superficial area of deposits adjacent to diamond drill holes Nos. 11, 8, and 10, 4,800 square feet.

Proved depth to which deposit descends in area adjacent to drill holes Nos. 11, 8, and 10, 50 feet.

Total horizontal extent of deposits adjacent to diamond drill holes Nos. 12, 13, 20, and 15, 20,000 square feet.

Proved average depth to which deposit descends in the vicinity of diamond drill holes, Nos. 12, 13, 20, and 15, 180 feet.

Proportion of magnesite containing less than 12 per cent CaO in deposit, 60 per cent. Proportion of magnesite-dolomite in deposit, 10 per cent. Number of cubic feet of magnesite in 1 ton, 12.

The tonnage of material present in the deposit is, therefore, as follows:

	Magnesite.	dolomite
Adjacent to drill holes Nos. 11, 8, and 10 Deposits in the vicinity of holes Nos. 12, 13,	12,000 tons	2,000 tons.
Deposits in the vicinity of holes Nos. 12, 13, 20, and 15	180,000 tons	30,000 tons
	192,000 tons	32,000 tons.

hern ond gnethe

this

f the cent rious f the for a ction hole

ilable tcrop

nd 10, 11, 8, 13, 20, d drill er cent.

re, as

tee ons.

ons ons.

In those parts of No. I outcrop not included in the above estimate there is exposed approximately 7,000 square feet of rock surface composed as follows:

1.1

Magnesite, 8 per cent. Magnesite-dolomite, averaging 16 per cent CaO, 62 per cent. Serpentine, diopside, and quartz, 30 per cent.

Most of these areas are scattered over the surface of the outcrop, and it is only in the vicinity of diamond drill hole No. 18 that a mass of magnesite-dolomite of workable dimensions is known to occur. At this point approximately 5,000 tons of magnesite-dolomite are present.

Tobis 11. Physical Character and Lime Content of Samples of Magnesile from Outcrop No. 1. Lot 15, Range X1. Grenoille Township.

No.	Colour	Lustre	Grain	Per cent of coh.	Material cohbed	Per cent of CaO	Per cent of CaO in ma- terial cohbed
1	rusty-white	ebining	coarse	nji		22.00	
2	white-grey	glistening	fine	25	grey magnesite- dolomite	9.661	15.00
34	white	dull to glistening . glistening	coarse fine	nil nil		22 · 001 9 · 001	
5	white		fine	nil		18-001	
6	snow-white	glistening	fine	nil		9.001	
7		-		40	coarse white dolo-	10.00	24.00
8	cream white			nil		7.00	
9	cream white			nil		6.961	
0 1	white to grey	-	fine to medium	25	grey magnesite- dolomite	13.001	18-00
2	white white.	slistening and shining	coarse	20	coarse white dolo- mite	12.001	26.00
3	grey to white	anining	coarse	níl		13.001	
3			008788	nii	• • • • • • • • • • • • • • • • • • • •	20.001	
ŧ.	white to grey	glistening	fine	nll		14-261	
5	grey-white	glistening	fine	nil	coarse white dolo- mite	19.90	28.00
57	grey-white			nil		13-35	
	grey-white	glistening	fine	nii		14-001	
-21	snow-white	glistening	fine	nii			
		glistening to dull	fine	nii		15-001	
-24	grey	giistening to dull	nne	20	duli white dolomite		29.00
	white to grey	duit to gustening	medium	nil 20		15-001	
5	milk-white to grey	glistening to dull	fine to medium	nil	serpentine	11.66*	
7	white to grey	glistening and dull	medium	10	serpentine	12.001	
3	grey-white	glistening	fine	nfi		11.00	
•	white	dull to glistening	medium to	níl		18.00	
D	snow-white	glistening	fine	20	vellow serpentine	13-001	
1	white	shining	medium to coarse	nii		18.001	
2	milk-white to snow- white	shining	medium to coarse	10		19.30	
	grey	shining	coarse	nil		22.001	
	white	gustening to dull	fine	50	serpentine	11.001	
£	grey-white	duli	fine	nll		15-001	
5	snow-white	gustening	hne	nll		9.001	
	white	glistening	hne	nil		12.001	
		dun to summig	coarse	nil		20.001	
•	white	glistening		5	duli white and grey dolomite	9-741	
2	speckled grey	shining to dull	coarse	nil	domine	21.30	
	snow and milk-white	glistening	fine		erpentine	11.001	
	snow-white	glistening.	line l	níl		8.001	
2	snow-white	glistening	fine	nit		4 - 642	

4	4	
-	Т	

Table II .- Continued.

No.	Colour	Lustre		Per cent of cob.	Material cobbed	Per cent of CaO	Per cent of CaO in ma- terial cobbed
	grey to snow-white	glistening to dull	6pe	25	erpentine	12.001	
44		glistening	medium	50	erpentine	19.001	
45			fine	5 0	erpentine	7.001	
46		glistening	medium	25	erpentine	14.004	1
47	grey. snow-white to blue grey	elistening	fine			8.001	
48	snow-white to blue giey	glistening	fine			9.001	
49		glistening	fine.	nil		9.001	
50		glistening	fine	nil			
51		giistening	fine	nil		8-141	
52	grey to snow-white	glistening	fine.	25	serpentine	10.001	
53	snow-white	alistening	6ne	nil		3.001	
54	mow-white	glistening	medium	5	serpentine		
55	grey	alistaning	fine	nii		8-861	1
56	snow-white	Siletaning	medium	50	coarsely crystalline	10.001	28.00
57	grey to snow-white	Strateming	The crosses state		white dolomite		
	snow-white to milk-white	latterantes	610	10	green serpentine	9.001	
58	snow-white to mus-white	listening	fine	5	coursely crystallin:	7.00	27.00
59	snow-white	Ribectreig			white dolomite	1	
	speckied grey	itub os peletde	medium	nii		. 14-001	
60	speckled grey	alletening to dull	fine	nil			
61	speckled grey	siletening to dum.	medium to	nil		17.001	
62	grey	. Surcume	COBLER				
	grey	dull to elistening	medium to	nii		. 14.004	
63	grey	. dun co guerenneg	CONTRE				
		. shining	medium	nil		. 16.001	
64	white speckled grey	duti to shining	fine to	nil		15.001	
65	speckled grey	dun co emme	COBTRE			1	
	grey and snow-white	distaning and	fine and	nil		. 15.6~	- F
96	grey and mow-white	shining	COBTRE			1	1
	grey	alistening	medium	nil		. 14.00	
67	grey	distanta to	medium to	25	erpentine	13.001	
68	grey	shining	COBLEE			1	
	I grey to white	dull to glistening.	medium to	nil		. 16.004	
09-7	I grey to white	-laan to sustening.	coarse			1	25-00
	white and speckled gre	valietening	medium	25	coarse doiomite		
72	grey	dull to glistening	fine	nil			
73	white to grey	alistening to	fine	nil		. 13.00	
74						10.76	
75	snow-white	alistening	. 600	nii			
76					serpentine		
					serpentine	7.16	
77	snow-white	glistening	fine	5	serpentinous doio-	1.10	
/8					mite-magnesite	10.00	
79	mow-white	glistening	. fine	20	green serpentine		
80	snow-white	glistening	. fine	10	green serpentinous	10.00	10.00
00					material		
81	Average sample from pl	ile of ore (containi	nig approxim	ately 90	0	8.74	2
01						0.14	
82	A second second from the	la lof ora (containin	1728 4 1010 (4) 44441	LIDELY L.OU	0	0.92	2
94	and another for the first	m sample area 82.					

¹ Fatimated. ³ Determined by Miss D. M. Stewart, Mines Branch, Department of Mines.

Outcrop No. II.

Magnesite and magnesite-dolomite are known to occur in this outcrop at four points. (See map 1679 and Tables III and V). On the basis of assumptions similar to those made in the case of No. I outcrop, the number of tons of magnesite and magnesite-dolomite in lition is estimated as follows:

sight in each of these localities is esti- Locality	Tons of magnesite. 9,000	Tons of magnesite- dolomite. 1,500
Adjacent to diamond drill hole No. 23 Adjacent to diamond drill holes, Nos. 22, 24, and 25 Adjacent to diamond drill holes Nos. 27 and 28	27,500 2,500	17,000 200
	39,000	18,700

45

No.	Colour	Lustre	Grain	Per cent cob.	Material cobbed	Per cent CaO	Per cent of CaO in ma- terial cobbed
1 2 3	grey snow-white to milk-white white to grey	dull. glistening glistening and dull	fine fine fine	nil 20 nil	serpentine dull white serpentin- ous material	20 · 00 ² 10 · 00 ¹ 13 · 00 ¹	
4	snow-white	glistening	fine	50 nil 20		11-00 ¹ 10-00 12-00	22 00
6 7	snow-white to grey snow-white	glistening	hne granu-	2	serpentine grey magnesite dol- omite	14-70	15.00
8 9 10	snow-white	glistening of ore excavated fr glistening	om plt at 9	nll nil		11-00 ¹ 9-35 ⁹ 9-00	
11 12	average tample from pile snow-white	glistening	fine fine	ni1 nil	serpentine	10-37 ¹ 16-00 ¹	
13	snow-white	gustening	nne	50	grey magnesite-dol- omlte	11-00 ¹ 13-49 ⁹	14-00 14-00
14 15	snow-white	and the second		2	grey magnesite-dol- omite magnesite-dolomite	9-001	13.00
16	snow-white		I medition		dull grey magnesite- dolomite	12.001	15.00
17 18	snow-white snow-white snow-white	glistening	fine		dull grey dolomite	11.001 12.001	20.00
19 20	snow-white			nil		11-42 ⁸ 12-00 ¹	1
20			medium	25	coarse grey magnes-	10.001	15-00
22	grey and plnk	and shining glistening	medium fine	25	Ite-dolomite grey magnesite-dol-	9.18	14.00
23 24	snow-white	glistening	fine	nii 75	omite coarse grey magnes- ite-dolomite	10.001 9.001	15.00
25	grey and snow-white			ł	grey magnesite-	10·001	15.00
26	grey	shining and glist- ening	medium to	25	dolomite grey magnesite- dolomite	13·00 ¹	16.00
27	snow-white to milk-white	shining and glist- ening		40	grey magnesite- dolomite	9.001	14.00
28	white	shining	medium to	nil		13·001	
29 30	snow-white	glistening	fine	nil 2	coarsely crystalline magnesite-dolo- mite	10-001 9-781	15.00
31 32 33	snow-white snow-white snow-white	glistening glistening glistening	fine fine	nil nll 5	grey magnesite-	7.001 8.001 13.001	
34 35	snow-white	glistening	fine	nll 10	dolomite grey magnesite-	9.001 10.001	14.00
36	snow-white			nil	dolomite	7.001	
37	snow-white	glistening	fine	nil		9.00 ¹	
38 39	snow-white	glistening	fine	30 40	dull white dolomite grey magnesite-	7 · 00 ¹ 9 · 00 ¹	24.00 15.00
40	cream-white and grey	glistening	fine	50	dolomite grey magnesite- dolomite	9.00 ¹	15.00
41	white and grey	glistening	fine	25	grey magnesite- dolomite	13-001	14.00
42	cream-white and grey	glistening	fine	. 50	grey magnesite- dolomite	8.68	13.00
43	cream-white and grey	glistening	1		grey magnesite- dolomite	9.001	13.00
44	snow-white			1	grey magnesite- dolomite	10.001	14.00
45	grey to cream-white	glistening	. fine	. 30	erpentine	12.001	

Table 111. Physical Character and Lime Content of Samples of Magnesile from Outcrop No. 11, Lot 15, Range X1, Grenville Township.

er cent of aO ln ma-rial cobbed

28.00 27.00

this On No. I ite in

esite-

¹ Estimated. ⁹ Determined by Miss D. M. Stewart, Mines Branch, Department of Mines.

1

11

Deposis adjacent to drill hole 23. Horizontal extent, 2,100 square feet. Proved depth, 90 feet, Composition: magnesite, 60 per cent; magnesite-dolomite, 10 per cent; serpentine, 30 per cent.

Deposit adjacent to diamond drill holes, Nos. 22, 24, and 25. Horizontal extent, 6,500 square feet, Proved average depth, 135 feet, Composition: magnesite, 40 per cent; magnesite-dolomite, 25 per cent; serpentine,

35 per cent.

Deposits adjacent to diamond drill holes i. us. 27 and 28. Horizontal extent hole 27, 600 square feet, and hole 28, 600 square feet. Proved depth, 50 feet,

Composition: magnesite, 50 per cent; magnesite-dolomite, 5 per cent; serventine, 45 per cent.

Number of cubic feet of magnesite and magnesite-dolomite in 1 ton, 12.

Unexposed Area Between Outcrops II and III.

In the unexposed area between outcrops II and III there are three diamond drill holes (see table v) which have disclosed the presence of approximately 90,000 tons of magnesite-dolomite.

The data on which this estimate is based follow:

Horizontal extent, 20,000 square feet.

Proved depth, 80 feet.

Composition: magnesite-dolomite, 70 per cent; serpentine, 30 per cent; number of cubic feet of magnesite-dolomite in 1 ton, 12.

Outcrop No. III.

There is exposed in outcrop No. III (see outcrop III on Map 1679 and Table IV), approximately 25,000 square feet of rock surface composed as follows:

Magnesite, 65 per cent, Magnesite-dolomite, 15 per cent, Serpentine, 30 per cent.

The eight drill cores Nos. 1 to 7 and 29, obtained from discond drill holes in the deposit and its vicinity (see Table V), are comp. ed as

follows:

Magnesite, 60 per cent, Magnesite-dolomite, 13 per cent,

Serpentine, 27 per cent.

In calculating the number of tons of magnesite and magnesitedolomite present in No. 3 outcrop it can be assumed, therefore, that the deposit as a whole contains at least 60 per cent magnesite, and 13 per cent magnesite-dolomite.

Since diamond dril ole No. 29 was drilled in the clay flat outside the outcrop the horizontal extent of the magnesite ore known to be present in outcrop No. III can be enlarged to include the material in the vicinity of this drill hole.

On the basis of the foregoing deductions the following data are available from which the number of tons of magnesite and magnesitedolomite in sight in outcrop No. III and its vicinity can be estimated:

Horizontal extent, 30,000 square feet. Proved average depth, 125 feet. Proportion of magnesite, 60 per cent. Proportion of magnesite-dolomite, 13 per cent. Number of cubic feet of magnesite and magnesite-dolomite in 1 ton, 12.

The tonnage of magnesite and magnesite-dolomite in the deposit is therefore, as follows:

Magnesite, 187,500 tons. Magnesite-dolomite, 40,600 tons.

The preceding estimates of the tonnages of magnesite and magnesite-dolomite present on lot 15, range XI, Grenville, stated in summarized form are as follows:

	Magnesite	Magnesite- dolomite.
	tons	tons
Number 1 outco p	192,000	37,000
Number II outcrop	39,000	18,700
Number II outcrop Between outcrops II and II1		90,000
Number IV outcrop	187,000	40,600
Total	418,000	186,300

lap ace

en-

ine,

ine,

ree

iber

as

itethe per

ide ent ity 1

Table IV.	Physical Character a	Grenville	les of Megnesile from Outeroj Township.	No. 111, Lot 15, Range X1.
-----------	----------------------	-----------	--	----------------------------

No.	Colour	Lust	Grain	Per cent of cob	Material cobbed	Per cent CaO	Per cent Call in material cobbeds
1	cream-white.snow-white.	glistening	fine	20	grey magnesite- dolomite	5-004	13.00
2	and grey pink. cream-white, and	glistening		25	dolomite grey magnesite- dolomite	7.004	13 00
3	cream-white and snow- white, grey	glistenin;	ι. α <i>ε.</i>	50	dolomite grey maknesite- dolomite	8.001	13.00
4	grey	gliat n	ne ro ne um	nil		16.001	
5	cream-white, mow-white, and grey		1.1H	40	grey and duil mag- nesite-doiomite	9.00	12.00
6	cream-white and snow- white		fin		grey magnesite- dolomite	5-951	12-00
7	pink, cream-white, and grey	glisteni ¹ .	i - n riti	15	grey erpentinous magnesite-dolo- mi*e	6 - 001	12.00
8	white	shining	· 10	5.0	mire erpentine	12-001	
9	cream-white and anow- white	glistentug	1 +	p.1		8-521	
10	cream-white, pink, and snow-white	gilsten		i.i	••••••	6.004	
11	cream-white and snow- white		1	t 40	coarsely crystallised and grey magnesite- dolomite	7-00 ⁴	14-00
12	cream-white and snow- white	giistening	fin	5	grey serpentinous magnesite-doiomite	8-001	12 00
13	anow-white to cream- white		fine	10	grey and coarsely crystallised mag- nesite-doiomite	7.00	12.00
14	cream-white to milk- white	glistening	fine			5 - 251	
15	cream-white to snow- white	gilstening	fine	1		6 · 001	
16	enow-white and milk- white	giistening	fine		grey and coarse mag- nesite-doiomite	3.001	13.00
17	snow-white and grey	gilstening	fine	10	coarse and grey mag- nesite-dolomite	8.001	14.00
18	snow-white to grey	gilstening	fine		coarse, duil-white and grey magnesite- doiomite		16.00
19	snow-white to grey		fine		coarse, duil-white and grey magnesite- dolomite	9-004	17.00
20	grey	glistening and dull			light green serpen-	13 · 00 ¹	
21	grey	glistening to duil	fine	. 25	iight green serpen-	12 · 001	
22	pink to grey	gilstening	fine	. 10	grey magnesite-dol-	9.001	13.00
23	cream-white to milk- white and grey	giistening	fine		grey magnesite-doi- omite		13-00
24	snow-white to grey	-	. fine		dull grey magnesite- dolomite		15.00
25	grey to snow-white	duil to glistening	fine	. 50	grey magnesite-dol- omite 25%, yellow serpentine 25%		18.00
26	en.www.white to grey				grey magnesite-dol- omite 15%, serpen- tine 20%		15.00
27 28	snow-white to milk-white	glistening	fine	. nli . 5	coarse and grey mag- nesite-dolomite	10.881	14.00
29	spow-white	glistening	. fine	. 20	coarse, shining, and dull-white magnesite-dolomite		14-00
30	grey.	glistening to dull	. fine	. 25	serpentine	15.00	
31 32	milk-white to grey snow-white to milk-white	glistening to dult.	fine	nil 5	duli white and shin- ing magnesite-dol- omite	14-59 ¹ 10-00 ¹	18-00
33	snow-white to milk-white	glistening		5	coarse dolomite	10.001	25.00
34	snow-white and milk- white	glistening	fine	. 25	coarse, duil-white. and grey magnesite- dolomite	11.001	15.00

ŧ

Range XI.

49

Table IVContinued.	Tabi	10 8	V	Contin	wed.	
--------------------	------	------	---	--------	------	--

	F				and the second second	and a second sec		
er cent Cs0 n material cobbed [‡]	No.	Colour	Lustre	Grain	Per cent of cob.	Material cobbed	Percent of CaO	
13.00	35	snow-white to milk-white	slatening	ńne	60	coarse, shining, dull- white, and grey magnesite-dolomite,	10-004	18.00
1.1 00	34	snow-white	glistening	fine	5	coarse, shining, and grey magnesite-	11 001	15 60
13-00	37	annw-white and red	glistening	fine	25	doiomite coarse, shining, and grey magnesite-doi-	9-00F	14-00
						omite		
12.00	38	grey	i shining i	fine to coarse	25		14 001	1990 - 1990 - 1990 - 1990 - 1990 - 1990 - 1990 - 1990 - 1990 - 1990 - 1990 - 1990 - 1990 - 1990 - 1990 - 1990 -
12-08	30	speckled grey	glistening	fine and coarse	nii		13 411	••••••
12.00	40	cream-white, milk-white, and grey	slistening and	fine to coarse	5	dull-white dolomite	13 004	22.00
	41	cream-white to snow-	glistening	fine	5	serpentine	6-001	• • • • •
	42	snow-white and milk-	glistening	fine	nil		8-17*	E
	43	snow-white and arry	glistening	fine	25	duil-white magnes- lte-doiomite	9-0-3	t7 00
14-06	44	grey	duil to glistening	fine to	nil		14 004	į
	45	snow-white	glistening	fine	nit		10-722	
12 00	47	snow-white to grey		fine		• • • • • • • • • • • • • • • • • •	10-004	
12-00	48	snow-white and milk- white	glistening		1	····	0 001	10.00
	49	snow-white and grey			1	coarse doinmite 25%.	12 001	20.00
	50 51	snow-white snow-white, milk-white and grey	glistening	fine.	ni1 20	serpentine. coarse, grey magnes- ite-dolomite		18-00
13-00	52	snow-white, milk-white and grey	glistening	fine	ail		10.001	
	53	mourmhite	glistening	fine	nil		9-622 9-372	
14·00 16·00	54 55	snow-white. snow-white, milk-white and grey	glistening	fine	nil 25	coarse, grey, serpen- tinous magnesite-	10.001	15.00
	56	milk-white and grey	glistening	fine	25	dolomite serpentine	9.001	
17.00	57 58	milk-white and grey snow-white	guatening	nnc	1 111	grey magnesite-dol-	10.001	15.00
	59 60	grey snow-white and milk-	glistening	fine	nil	omite	13-001 10-64*	
	61	white snow-white and milk					9 001	
13-00	62	white milk-white and grey					11 841	1
13.00 3	63 64	snow-white	glistening	fine	. nil		tt 00 [±]	
15-00		milk-white	shining	COBrac				
18-00	65 66	milk-white and grey		fine to medium	5 nil	dark green ærpen- tine		
		snow-white and milk white	1					
15-00	67 68	snow-white and milk- white	glistening	fine fine	. nil		8-569	
14-00	69	snow-white and milk- white	glistening and shining	fine to medium	25	coarse, grey, and ser- pentinous inagnes ite-dolomite	9.001	16.00
14-00	70	milk-white		fine to medium	5	serpentine	10-001	
	71	snow-white	shining glistening	fine	. 75	grey, serpentinous magnesite-dolomite	10-001	17.00
18.00				1	1	magnesice-dolomite	1	

¹ Estimated. ² Determined by Miss D. M. Stewart, Mines Branch, Department of Mines.

25-00 15-00

No.	Depth	Magnesite con-	Magnesite-dolo-	Serpentine	Total
of	of soil	taining less than	mite containing	and	depth of
hole		12 per cent CaO ¹ ,		diopside,	hole,
	1	feet	cent CaO ¹ , feet	feet	feet
	feet	leet	ieet	leet	leet
			Oulcrop No. I.		
8	nil	35	5	20	60
9	5	nil	12	33	50
10	nil	24	nil	26	50
11	nil	8	14	28	50
12	nil	104	15	36	155 140
13	nil	110	5	25	140
14	nil	nil	nil	100 32	175
15	10	117	16 27	32	100
16	nil	nil		73	80
17	5	nil	nil 51	75 29	80
18	nil	nil nil		nil	20
19	20	104	n ⁱ l 36	20	180
20	20	104	30	20	100
			Outcrop No. II.		
21	nil	nil	nil	50	50
22	nil	4	77	44	125
23	2	51	5	32	90
24	nil	102	16	22	140
25	nil	40	4	46	90
26	nil	nil	nil	60	60
27	nil	25	32	47	75
28	nil	26	2	47	75
		Unexposed area b	etween outcrops II	and III.	
29	5	88	31	18	142
30	11	nil	92	35	138
31	17	nil	22	17	56
32	20	nil	34	18	72
			Outcrop No. III.		
1	nil	67	1	52	120
2	nil	83	34	23	140
3	nil	75	30	2	107
4	nil	33	4	23 2 3	40
5	nil	66	2	30	98
1 2 3 4 5 6 7	nil	75	2 5	30 25	105
7	nil	nil	nil	60	60

 Table V. Summary Description of Diamond Drill Cores from Magnesite Deposits on Lot 15, Range XI, Grenville Township.

"Estimated.

=

In mining the magnesite on the property the ordinary open-cut quarrying method with boom derricks and hoists is employed (Plate XI). The large masses of serpentine and dolomitic material encountered in the pits are unloaded into cars and transferred to the dumps directly. The magnesite on the other hand, is transferred to cobbing platforms where it is broken and cobbed.

The equipment on the property includes a number of boilers having a total capacity of 350 horse-power, 3 air compressors, 4 double drum hoists, 4 derricks, numerous drills, pumps, and other necessary machinery.

~

Camp buildings for the accommodation of 200 men have been built on the property and a light railway 14 miles in length has been constructed to the deposits from a point on the Canadian Pacific railway 2 miles east of Grenville station. In laying this railway long ties were used so that in the future if necessary it could be transformed to a broad gauge track. The necessary light locomotives and cars for the operation of the railway have also been procured.

LOT 15, RANGE X, GRENVILLE TOWNSHIP.

Deposits of magnesite or magnesite-dolomite are known to occur in two localities on this property. One of these deposits lies at the north end of the lot and near the west side of the railway leading to the pits of the Scottish Canadian Magnesite Company on the adjoining iot in range XI. The other deposit occurs at the south end of the lot adjoining the deposits of the North American Magnesite Company on lot 15, range IX. The northern deposit occurs in association with an outcrop of diopside which extends for nearly 600 feet along the eastern edge of a ridge of garnet gneiss and quartzite. It consists largely of dolomite and, while material of better quality may possibly underlie the clay flat adjoining the deposit, in its exposed portions at least it is not sufficiently extensive to be of commercial value.

The southern deposit on this property lies on the northern edge of the ridge of magnesite, magnesite-dolomite, and serpentine, which outcrops at the north end of the McPhee property (lot 15, range IX, Grenville township). The extent and geological relationships of the occurrence are indicated in outcrop No. 4, on Map 1679, and the physical character and lime content of samples collected from the surface of the deposit are given in Table VI. Of the exposed portion of the outcrop, 35 per cent consists of magnesite containing less than 12 per cent CaO; 55 per cent consists of magnesite-dolomite containing more than 12 per cent CaO; and the remaining 10 per cent consists of serpentine. Since the portion of the deposit hidden by rock debris underlies the bottom of the pit where the material of best quality probably occurs, it may be assumed that the proportion of magnesite relative to magnesite-dolomite and serpentine present in the exposed portions of the deposit is at least not less than that for the whole deposit; and from the following data the tonnage of magnesite in the deposit can be estimated.

Area, 30,000 square feet.

on

al

C,

t

of

-cut

XI).

the

The re it

ving rum

lery.

Percentage of magnesite containing less than 12 per cent CaO, 35.

Percentage of magnesite-dolomite containing more than 12 per cent CaO, 55. Assumed depth, 25 feet. Quantity of magnesite, 2,500 tons.

Quantity of magnesite-dolomite, 4,000 tons.

A few tons of magnesite were mined from this deposit by the Scottish Canadian Magnesite Company, owners of the property, during the winter of 1915, but since that time no work on the deposit has been attempted.

I able VI.	of Magnesite on Lot 15, Range X, Grenville Township.

. Contact of Complex of Machanite from Outerate

No.	Colour	Lustre	Grain	Per cent of cob.	Per cent of CaO
1 2 3 4 5 6 7 8	speckled-grey snow-white milk-white milk-white speckled-grey speckled-grey milk-white milk-white and	dull glistening glistening dull glistening to dull glistening glistening	fine fine fine fine fine fine fine fine	nil 75 nil nil nil nil nil nil	18.00 ¹ 12.00 ¹ 11.56 ⁸ 12.00 ¹ 18.00 ¹ 15.00 13.78 ³ 14.00
9	grey milk-white and grey speckled and	glistening dull	fine fine	nil	11.00 15.00
11	grey snow-white and milk-white	glistening	fine	nil 10	10 · 29 ²
10	grey speckled and grcy snow-white and	duli	fine	nil	15.00

' Estimated.

Determined by Miss D. M. Stewart, Mines Branch, Department of Mines.

LOT 15, RANGE IX, GRENVILLE TOWNSHIP, MCPHEE PROPERTY.

The principal deposit on this property occurs at the extreme north end of the lot. At this point a ridge of magnesite and magnesite-dolomite approximately 1,000 feet long and from 100 to 300 feet wide extends northeasterly along the east shore of Whiterock lake. The physical character and the lime content of samples from the surface of this ridge are given in Table VII, and the proportions of magnesite, magnesitedolomite, and serpentine contained in the diamond drill cores (drilled by the Harbison-Walker Refractories Company of Pittsburg) are summarized in Table VIII. The sample areas to which the numbers in Table VII refer are shown in outcrop V on Map 1679. The geological relationships of the deposit are shown in Map 1674.

Northern Part of Ridge.

In the northern part of the ridge there is a total area of approximately 75,000 square feet, of which 10,000 square feet (areas 1 to 53, outcrop V, Map No. 1679) are composed as follows:

Magnesite containing less than 12 per cent CaO, 25 per cent. Magnesite-dolomite containing more than 12 per cent CaO, 40 per cent. Serpentine, 35 per cent. In the six diamond drill cores drilled in this part of the ridge (see table VIII) the proportions of magnesite, magnesite-dolomite, and serpentine are as follows:

> Magnesite, 17 per cent. Magnesite-dolomite, 57 per cent. Serpentine, 26 per cent.

It might be pointed out in this connexion, however, that at least ten additional diamond drill holes would be required before the extent and quality of the material contained in the northern part of the ridge on the McPhee property can be regarded as fully determined.

Since the areas on the surface of the ridge from which samples were taken (Nos. 1 to 53) are widely separated, it is probable that the average percentages of magnesite and magnesite-dolomite obtained in these samples are closer to the percentages actually present (in the upper parts of the ridge at least), than the average obtained from the diamond drill cores. If, in estimating the number of tons of magnesite and magnesitedolomite present in the northern part of the ridge, therefore, the lower average obtained for each constituent (17 per cent for magnesite and 40 per cent for magnesite-dolomite) be assumed to be present, it is reasonably certain that the resultant estimates will represent the minimum number of tons actually present.

The data from which a minimum estimate can be made follow:

Horizontal extent, 75,000 square feet. Proved average depth, 100 feet. Assumed average proportion of magnesite, 15 per cent. Assumed average proportion of magnesite-dolomite, 40 per cent. Number of cubic feet of magnesite and magnesite-dolomite in 1 ton, 12.

On the basis of the preceding data it is estimated that 94,000 tons of magnesite and 250,000 tons of magnesite-dolomite are present in the northern part of the McPhee outcrop; but, until a market is procured for the magnesite-dolomite, it is probable that not more than 25,000 tons of the 94,000 tons of magnesite in the above estimate could be profitably mined.

Southern Part of Ridge.

In the southern part of the outcrop on the McPhee property there is an exposed area of 32,000 square feet, composed approximately as follows (see areas 54 to 135, outcrop V, map No. 1679, and table VII):

Magnesite, 70 per cent. Magnesite-dolomite, 20 per cent. Serpentine, 10 per cent.

Within this area two diamond drill holes, Nos. 39 and 40, have been drilled. Of these No. 39 was drilled to a depth of 180 feet, but No. 40 was started only a few feet to the east of an eastward dipping lens of

53

orth omite tends vsical ridge esiteed by rized vized vII ships

the

iring

been

crop

it of

001 001

568

001 001

00

78² 00

00

00

292

00

ately tcrop

dolomite (see Map 1679 area 97) and in consequence dolomite was encountered at a depth of 15 feet, and after proceeding 9 feet in this material drilling was discontinued. There is, therefore, no information available with regard to the extent of the magnesite on the southern part of the McPhee outcrop at depth except in the vicinity of drill hole 39, and, on this account, the following estimate of tonnage in sight is probably somewhat lower than the actual amount present.

On the basis of the usual assumptions the tonnage of magnesite and magnesite-dolomite in sight in the southern part of the McPhee outcrop can be determined from the following data:

Adjacent to hole No. 39:

Horizontal extent, 5,000 square feet. Proved depth, 200 feet.

Assumed proportion of magnesite, 70 per cent. (Table VIII.)

Assumed proportion of magnesite-dolomite, 15 per cent. (Table VIII.)

Not adjacent to hole No. 39:

Horizontal extent, 27,000 square feet. Assumed depth, 50 feet. Assumed proportion of magnesite, 65 per cent. (Table VIII.) Assumed proportion of magnesite-dolomite, 15 per cent. (Table VIII.) Number of cubic feet of magnesite and magnesite-dolomite in 1 ton, 12.

The number of tons of magnesite and magnesite-dolomite present is, therefore, as follows:

Locality	Magnesite,	Magnesite- dolomite,
	tons	tons
Adjacent to hole 39	58,300	12,500
Adjacent to hole 39 Portion not adjacent to hole 39	58,300 73,100	16,900
Total	131,400	29,400

In the southern part of the McPhee property a small mass of magnesite was observed in association with diopside on the west side of the road to the property at a point approximately 300 yards south of the main outcrop, and farther southward on the east side of the road dolomite is exposed for a width of approximately 20 feet. While these occurrences are of interest in that they indicate the possible occurrence of magnesite underlying the clay flat at these points, the material actually exposed is not of sufficient extent to be of commercial importance.

A summarized statement of the tonnage of magnesite and magnesitedolomite known to be present on the McPhee property is as follows:

	Magnesite,	Magnesite- dolomite,
	tons	tons
Northern part of outcrop	94,000	250,000
Southern part of outcrop	132,400	29,400
Total	226,400	279,400

unrial able the on bly

and rop

t is,

.

nethe the ite ces site d is

ite-

,

No.	Colour	Lustre	Grain	Per cent of cob.	Material cobbed	Per cent of CaO	Per cent of CaO in ma- terial cobbed
1 2	grey	glistening to duli glistening to dull	fine	nll		14-001	
				25	duli white magnesite- dolomite		28.00
3	white	shining	medium	nti nii		13-00 ¹ 15-00 ⁸	
5	mow-white	glistening	crystalline fine to medlum	25	dull white magnesite-	13.001	28.00
6	white	glistening to dull	fine to medium	nii	dolomite	17.001	
7	mow-white	glistening	fine to medium	nii		17 . 78	
8	enow-white	glistening to dull	fine to medium	nii		10.26*	
9	snow-white	glistening	fine to medium	nll		10.00	
10	enow-white	giistening	fine to medium	5	grey magnesite-doi-	11.001	17.00
11	snow-white	glistening	fine to medium	25	grey magnesite-doi-	11.00	18-00
12	snow-white	glistening	fine to medium	4	grey, serpentinous magnesite-dolom- ite	12.004	16-00
13	mow-white	shining and	fine to medium	25	grey, serpentinous magnetite-dolomite	13.004	16-00 16-00
14	mow-white	shining and	fine	nll		12.00	
15	snow-white and speckled grey speckled grey			nii		13.681	
16		glistening and dull	medium	nii	•••••	15.001	
17	mow-white and grey	shining	coarse	25	grey, serpentinous magnesite-dolomite	14.001	28.00
18	snow-white and milk- white	shining dull	medium fine to	25 nil	grey erpentinous dolomite	12.00 ¹ 18.00 ¹	
20	snow-white and pink	glistening	medium fine	nii		11.00	
21	enow-white	glistening	medium to	nll		12.13	
22	white	đull	fine to medium	nll	• • • • • • • • • • • • • • • • • • • •	16.004	
23 24	encw-white and pink	glistening	fine	nii nii		13.001 13.599	
25 26	grey to white	shining. dull to glistening	medlum	nii		15.001	1
27			medium	nlt		14-001	
28	snow-white and pink	dull	fine fine to medium	nii		16-00 ¹ 10-16 ¹	
29	milk-white and grey	shining	medlum	nii		14-001	1
30 31	milk-white and grey snow-white to milk-white	glistening to	fine	25 nii	serpentine	13.00 I 13.00I	
32	grey	shining glistening to dull	fine to medium	50	grey magnesite-	12.001	16.00
33	mow-white to mllk-white	gilstening	fine	nll	dotomice	7.76	
34 35	snow-white to milk-white	gilstening	fine	nti		8.001	
86-37	snow-white to milk-white snow-white to milk-white	glistening	fine. medium to	25 nll	grey serpentitie	9.00 ¹ 11.00 ¹	
38 39	snow-white and grey	glistening	fine	nii		13-949	
40	grey snow-white to cream- white	dult	fine to	nli nii		10.001 8.539	
41 42	snow-white	glistening	medium fine fine to	nii nii		9.001 13.001	
43	grey and snow-white	glistening, shining, and dull	medlum	nii		12.001	
44	grey and mow-white	and dull glistening	medium fine to	30	grey,serpentinous	11.15	18-00
45	grey	glistening and	medium	nil	magnesite-dolomite	17.001	10.00
46		shining glistening and		_			
46	enow-white	glistening and shining	fine and medium	nii	• • • • • • • • • • • • • • • • • • • •	12.004	

Toble VII. Physical Character and Lime Content of Samples of Magnesite from Magnesite Oulcrops on Lot 15, Range IX, Grenville Township.

55

ς	6	
.,	v	

Table VII.-Continued.

No.	Colour	Lustre	Grain	Per cent of coh.	Material cohbed	Per cent of CaO	Per cent of CaO in ma- terial cobbed
47	grey	giistening	medium	nil	•••••	17.001	
48	miik-white to grey	shining	fine and medium	nil		15-001	
49	anow-white, milk-white, and grey		fine to medium	10	yellow serpentiae	12.001	
50-51 52	cream white, milk-white. cream white to milk- white	giistening glistening and shining	granulated fine fine to medium	nil nii		11.001 10.44 ²	
53	cream-white, medium to	glistening and	fine to medium	nil		12.001	
54		shining glistening	fine	25	grey magnesite-dol- omite	11.001	16.00
55	white cream-white to milk-	glistening		20	grey serpentinous magnesite-dolomite	12.001	
56	white and grey cream-white and miik- white	giistening	fine	15	ite 10%, yeliow serpentine 5%		16-00
57 58	snow-white, milk-white,	giistening giistening and	nne to	nil 30	grey, serpentinous	9.001 13.001	18-00
59	and grey	shining	medium fine to	nil	magnesite-dolomite	9·20 ²	
60	snow-white and grey	giistening	medium fine	nil		10.001	
61 62	miik-white cream-white and miik- white	giistening	fine	nil 20	yellow serpentine and grey magnesite	9.001 8.001	
63	cream-white and milk-	glistening	fine	10	doiomite grey magnesite-dol-	8.001	13.00
64	white snow-white and grey	gilstening	fine to	nil	omite	9.971	
65	cream-white and grey	glistening	fine and	nil		10.001	
66	snow-white, milk-white,	glistening	fine	10	grey,serpentinous magnesite-doiomite	9.001	13.00
67	snow-white to milk-white		medium	nil		8.001	
68	milk-white	glistening	fine.	nii		14-052	
69 70	snow-white and grey	Rimecultik	meanum to	10 nii	••••••	11.001 9.001	
71	cream-white to anow- white	glistening	fine to	10	grey, serpentinous magnesite-dolomite	8.001	15.00
72	cream-white and snow- white	1	fine to medium	3	yellow serpentine	17.272	
73	snow-white	gilstening	fine		coarse, white dolom-		28.00
74 75	grey snow-white and milk- white	glistening to dull gilstening	fine	20	coarse dolomite 15%, serpentine 5%		
76 77	cream-white to grey	giistening	fine		coarse dolomite	10.004	25.00
78	white and grey	shining and duil	medium to	25	yeliow serpentine	15.001	
79	anow-white, milk-white, and grey		fine	20	grey magnesite-doi-		13.00
80	cream-white, milk-white, and anow-white			nil		9.001	
81 82	snow-white and grey cream-white, snow-white, and milk-white	glistening glistening	fine fine	10	yeilow serpentine yeilow serpentine	8.001 8.001	
83	snow-white, mik-white .	glistening	medium	nil		6 001	
84	snow-white and milk- white	giistening	fine			5-612	
85	snow-white and milk- white	giistening			duil white magnesite doiomite	1	26.00
86	snow-white and milk- white	giistening	medium	nil		9.00 ¹	
87	anow-white, milk-white .	giistening		. 20	serpentine10%. coarse dolomite, 10%	10.001	28 00
88	enow-white and grey	glistening and duit	fine	. nil	10%	12.232	

E	~
Э	۰.

Toble VII.-Continued.

of No.	Colour	Lustre	Grain	Per cent of cob.	Materiai cobbed	Per cent of CaO	Per cent of CaO in ma- terial cobbed
hed 89	anow-white, mlik-white, and grey snow-white and grey	giistening and dull		tO	grey serpentinous magnesite-dolomite	10.001	15.00
90 91	snow-white and grey	gilstening and shining	fine medium	ii nli		9-001 13-001	
92	snow-white, milk-white, and grey		fine	nii		10.001	
93	grey and snow-white	gilstening and shining	fine and coarse	nii		14-00	
- 94	grey		coarse and	nil		18-001	
95	cream-white, snow-white,	giistening	fine	5	green serpentine	9-001	
0 96	and grey cream-white, snow-white, and grey		fine	nli		8-001	
97 98	white	glistening and	coarse	nll nii	•••••	22-00 ¹ 10-00 ¹	
0 00	and grey snow-white, milk-white,	shining glistening	medium fine	nil			
100	and cream-white snow-white and grey	glistening		nli	•••••	6-00	
0 101		-	coarse		•••••	9 001	
	cream white and milk- white		fine	5	• • • • • • • • • • • • • • • • • • • •	6.071	
102	and grey milk-white and grey		fine	nil	•••••••••••••••••	7.001	
103-104		glistening	fine and medium	nil	•••••	10.001	
105	snow-white			5	coarse dolomite con- taining pyrite	7.801	
0 106	mow-white and milk- white	glistening	fine	nii		8-00t	
107 108	snow-white and grey	glistening	fine fine and	10 25	serpentine	10-00 ⁴ 12-00 ⁴	
0 109	mow-white and grey	gilstening	medlum fine and medlum	25	dull white dolomita.	10.004	t8-00
110	snow-white and grey	glistening	fine	nil		9-001	
	1 milk	glistening	fine and medium	nii	•••••	9 - 491	
112 113	milk-white	glistening	medium .	nii	• • • • • • • • • • • • • • • • • • • •	9 00L	
114	grey. milk-white	shining	medium to	nii nii		25-001	
0 1.6	cream white, snow-white.	shining glistening and	coarse fine	nil		6-071	
117	and grey snow-white	shining glistening	fine and	nii		3.931	
0 118	snow-white and milk-	gilstening	medium	nii		7 001	
119	white snow-white and milk-	glistening	medlum	nii		9.001	
120	white		and fine	25	yeilow serpentine.	10.001	
10 121	white milk-white	glistening	fine and	nil	yenow serpentine.	10.00	
122-	snow-white and milk-	glistening	medium				
0 123	white snow-white		medium	nil		10 001	
125	snow-white and grey	glistening	fine	nii 5	green serpentine	8-001 9-001	
1	mow-white and milk- white	glistening	fine	10	green serpentine	10 00 ¹	
127-128			fine and medium	nil		11.00	
129	and grey	-	fine	10	grey serpentine	10·001	
130 131-	snow-white and grey	dull and glistening	fine	nii	grey magnesite-doi-	16-00 ¹ 11-00 ¹	14-00
n 132	and grev	-	medium	-	omite		1.00
133 134	snow-white	glistening	fine	nil 10	grey magnesite-dol-	10-001 9-001	14-00
135	snow-white and milk-	glistening	6	nii	omite	9.001	

¹ Estimated. ² Determined by Miss D. M. Stewart, Mines Branch, Department of Mines.

No. of hole	Magnesite containing less than 12 per cent CaO, feet	Average CaO content of magnesite	Magnesile- dolomite containing more than 12 per cent CaO, feet	Serpen- tine,	Total depth of hole, feet
33	23	9.09	86		
	21	10-48	53	31	140
34 35	i i	9.60		10	85
36	Ó	11.47	28	43	80
37	15	10.80	30	46	85 57
38	15		35	7	
39	1404	9.95	79	6	100
40		7.40	32	7	180
4(1	15	7.33	9		24

Table VIII. Summary Description of Diamond Drill Cores from Magnesite Deposit on Lot 15, Range IX, Grenville Township.¹

The magnesite is mined at the McPhee property as elsewhere in the district by the open-cut method. The magnesite is cobbed as broken down at the pit's face and loaded directly into wagons (or sleighs in winter) and the waste rock is carted to the dumps.

The equipment on the property includes a 10-ton keystone kiln, four retort furnaces, a mill for grinding the calcined magnesite, a cableway for hoisting the ore into the kiln (Plate X), a number of boilers, steam drills, pumps, and other machinery necessary for quarrying operations. Camp buildings having accommodation for 100 men have been erected on the property and a road 11 miles in length has been constructed from the magnesite deposit to the Canadian Pacific railway at Calumet.

LOT 13, RANGE IX, GRENVILLE TOWNSHIP.

The southern part of this lot is occupied by a high ridge of garnet and granite gneiss on the northern slope of which, adjoining the clay flat which extends along Magnesite creek, outcrops of dolomite are exposed. One of these deposits, situated on the east side of the lot about 200 feet to the north of the road crossing the property, is approximately 40 feet long and 20 feet wide; and another occurring about 100 yards farther down the hill to the northwest is exposed for 30 feet in the bottom of a The dolomite contained in these deposits is a coarsely crystaltrench. line white variety containing disseminated grains of wax yellow serpentine and flakes of graphite. Since dolomite has little or no commercial value. these deposits are of importance at the present time only in so far as they indicate the possible occurrence of magnesite in their vicinity. If, in the future, a market for dolomite should be procured, they might become valuable; but additional development work would be required to prestheir extent.

Analyses by J. T. Donald and Co., Montreal.

LOT 16, RANGE IX, GRENVILLE TOWNSHIP.

This lot lies on the eastern margin of a batholithic mass of granite gneiss and, except at points along its eastern boundary where embayments in the batholithic margin occupied by rocks of the Grenville series occur, is entirely underlain by gneiss. The most extensive area of rocks belonging to the Grenville series, on the property, underlies a drift covered depression at the southeast corner of the lot and it is in association with these rocks that a mass of dolomite and magnesitedolomite has been discovered.

At the time the property was examined by the writer in August, 1916, the only indications of magnesite at this point were a few large boulders of magnesite in the drift and a northeasterly trending ledge of quartzite and diopside about 3 feet wide and 20 feet long, exposed in the bed of a small creek. There was a parallel, drift-covered ridge about 40 feet wide and 300 feet long adjoining this outcrop on the southeast, however, which had the elliptical form and conformable trend common to all the magnesite deposits. A pit was excavated in the drift by Messrs. Fitzsimmons and Boshart with the result that a deposit of magnesitedolomite and dolomite containing included masses of diopside was disclosed. When the deposit was visited by the writer in January, 1917, a pit approximately 30 feet square had been excavated, the bottom of which was underlain entirely by this material, but up to that time no No. 1 magnesite had been discovered.

LOT 11, RANGE VIII, NORTH, GRENVILLE TOWNSHIP, CAMPBELL PROPERTY.

At a distance of 100 feet to the north of the road which crosses the south end of this lot a dolomitic magnesite was exposed along the whole length of the bottom of a 50-foot trench. This dolomitic magnesite is a medium-grained, uniform, white, crystalline material containing disseminated grains of wax-yellow serpentine. The lime content of the dolomitic magnesite has not been determined chemically, but the physical character indicates that it probably contains at least 20 per cent.

LOT 12, RANGE VIII, NORTH, GRENVILLE TOWNSHIP.

The deposit of magnesite-dolomite on lot 12, range VIII north, Grenville township, consists of a group of large boulders situated near the south end of the lot at a point a few hundred fect east of Calumet creek and about 400 feet northwest of the dolomitic magnesite exposed in the bottom of a trench on lot 11. Whether the boulders comprising this deposit have been derived from the underlying bedrock cannot be positively determined, but their similarity to the bedrock a few hundred feet eastward indicates that such is possibly the case.

Deposit

Fotal pth of hole, feet 140 85 80 85 57 100 180

in the proken ghs in

24

e kiln, cableoilers, rrying have been uilway

garnei uy flat posed. 0 feet 0 feet arther n of a ystalentine value, s they in the scoppreve A sample of the boulder material, collected by R. L. Broadbent, was analysed by R. A. A. Johnston of the Geological Survey with the following result:

Magnesium carbonate	66-38 per	cent
Calcium carbonate	23.06	4
Magnesia in other form than carbonate.	4-86	46

LOT 11, RANGE VIII, SOUTH, GRENVILLE TOWNSHIP.

Dolomitic magnesite is exposed in the bottoms of a pit 25 feet square and a trench 20 feet long, on the western slope of a drift covered ridge, near the northwest corner of this lot, and about 200 yards south of the dolomitic magnesite exposed in the bottom of trench on the Campbell property. The material exposed at these points is similar in every respect to the dolomitic magnesite found on the adjoining Campbell property and indicates that there is possibly a very extensive area of this material in that locality.

LOT 12, RANGE VIII, SOUTH, GRENVILLE TOWNSHIP.

An enormous boulder of fine, white glistening magnesite also occurs on lot 12, southwest of the exposure on lot 11, and about 200 feet west of Calumet creek. The larger part of the boulder is buried in clay and sand so that neither its whole extent nor its relationships to the underlying bedrock have been determined.

A shipment of 52 tons of magnesite derived from this boulder was made by Messrs. Fitzsimmons and Boshart during the summer of 1916.

LOT 9, RANGE XI, AUGMENTATION OF GRENVILLE.

Serpentinized dolomitic magnesite occurs on this lot on the east shore of Papineau or Commandant lake. At the point examined by the writer the dolomitic material formed a low point about 100 to 200 feet wide and several hundred feet long projecting northward between a small bay and the main expanse of the lake.

An average sample collected by the writer from the deposit and analysed by H. A. Leverin of the Mines Branch had the following composition.

CaCos MgCOs Insol			 	 						 					63.66	
	Tota	1	 						•						100.36	

A deposit of similar material was reported to occur inland from the lake, but was not examined by the writer.

LOT 21, RANGE I, HARRINGTON TOWNSHIP.

Near the north end of this lot a triangular shaped mass of crystalline limestone belonging to the Grenville series projects into Rouge river forming what is generally known as Marble rapid. On the west the limestone adjoins a ridge of Grenville quartzite and along this contact there is a highwater channel so that the limestone mass becomes an island during periods of flood.

This insular mass of limestone has an approximate length of 250 feet and a width of 100 feet. It consists of medium-grained, crystalline limestone containing disseminated grains of wax yellow and reddish brown serpentine, and numerous nodular or lenticular masses of serpentine and coarse white dolomite. At one point an included mass of crystalline porous calcite was also observed. The disseminated serpentine is concentrated in bands which trend in a northeasterly direction and dip to the northwest thus conforming in their strike and dip to the structure of the adjoining quartzite. Near the north end of the mass a crumpled lens of graphitic coarse, white dolomite about 12 feet long was observed to be enclosed in banded limestone, the crumplings in which conformed to the plications in the dolomite mass, thus indicating clearly that the present form of the dolomite mass has resulted from deformation.

As far as was observed there is no magnesite in this locality and the amount of dolomite present is very limited. The deposit is of interest, however, in that its lenticular and banded structure is strikingly similar to that of the principal magnesite deposits of the district.

LOT 7, RANGE X, GRENVILLE TOWNSHIP.

Magnesite in place was not observed on this lot, but a number of boulders of fine glistening white magnesite of excellent quality occur near the north end of the property, which are of interest because they indicate the presence of an undiscovered deposit of magnesite in the district.

In the Grenville region the direction of glacial movement was approximately from north to south so that all boulders of magnesite which have been transported are found south of the deposit from which they were derived. It is obvious, therefore, that the boulders found on lot 7, range X, Grenville township, have not been derived from any of the known deposits in the district, but from an undiscovered deposit occurring either at the north end of lot 7 or northward in the direction of Green lake.

ent, the

lare lge, of mpvery bell this

eurs vest and der-

was of

east the feet n a

and

the

CHAPTER V.

SUMMARY AND CONCLUSIONS.

Some of the more important results of the study of the character, extent, and relationships of the Grenville magnesite deposits briefly stated are as follows:

The deposits are of early Pre-Cambrian age and occur in association with the metamorphosed group of sediments (crystalline limestone, sillimanite-garnet gneiss, and quartzite) known as the Grenville series.

All of the deposits so far discovered in the district occur in the major valleys in which stratified marine clay and sand have been deposited. Through this material the deposits outcrop in ridges or groups of ridges up to 1,000 feet in length and 300 feet in width.

The ridges in which the magnesite is found are composed mainly of magnesite, dolomite, serpentine, and diopside. The proportion of magnesite free from dolomite or dolomite free from magnesite in the deposits, however, is small, these minerals occurring for the most part intimately intermingled in varying proportions.

The deposits have all been so intensely deformed since their formation that masses of serpentine, dolomite, and other variations which they contain have been squeezed out into lenses.

The study of the character and relationships of the deposits has led to the conclusion that they are of metamorphic origin, and have been formed by the replacement of the limestone member of the Grenville series through the agency of magnesia-rich solutions.

While the magnesite everywhere includes more or less dolomite, diamond drilling and other development work have shown that extensive masses of magnesite are present in which the lime content resulting from the presence of the dolomite averages from 7 to 10 per cent.

Property	Magnesite contain- ing less than 12 per cent CaO, tons	Magnesite-dolomite containing more than 12 per cent CaO, tons
Lot 13, range I, Harrington township	25,000	8,000
Lot 18, range X1, Grenville township	15,000	6,000
Lot 15, range XI, Grenville township Lot 15, range X, Grenville township	418,000	186,300 4,000
Lot 15, range IX, Grenville township	226,400	279,400
Total	686,900	483,700

A summarized statement of the number of tons of magnesite and magnesite-dolomite in sight in the various properties is as follows:¹

¹ It must be noted in this connexion that these estimates have no definite relationship to the amount of magnesite present on the various properties since some deposits have been more extensively developed by diamond drilling and other development operations. Of the above total, however, there is approximately 69,000 tons of magnesite on lot 15, range IX, and 10,000 tons on lot 15, range XI, that could not be profitably mined unless a market for magnesite-dolomite was procured.

Since the magnesite and magnesite-dolomite are, on the whole, less resistant to erosion than either the serpentine or the rocks of the Grenville series with which the deposits are associated, it is probable that the outcrops in which the magnesite occurs have little or no relationship to the actual distribution of the magnesite and that extensive masses of magnesite occur underlying the clay flat adjoining the outcrops.

Since the magnesite deposits are generally associated with the rocks of the Grenville series and since these rocks usually underlie valleys, the most favourable localities for prospecting for magnesite are the valleys, and especially those valleys where limestone and other members of the Grenville series are known to be present.

The occurrence of boulders of magnesite in localities where they could not possibly have been derived from the known occurrences of the material indicates that there are other undiscovered deposits of magnesite in the district.

63

er, fly

ion nc,

jor ed. ges

of neits, ely

orich led

een ille

ite, ive om

ite nan O,

and

ount






Weathered surface of crumpled sillimanite-garnet gneiss and quartzite, lot 22, range 1, Wentworth township. (Page 20.)





Randed crystalline limestone exposed in hed of West river, lot 20, range 1, Wentworth township. (Page 20





Knob of crystalline linestone containing nodular inclusions of pegmatite and pyroxent sycnite, occurring cast of the Scotch road, lot 18, range IN, Grenville township. (Page 20.)







Gramite griciss interlyinded with and incruding pyroxenic gricles of the Buckingham series. Note the numerous dykelets of gramite connecting across the bands of pyroxenic griefs. (Page 22.)





PLATE VL.



Weatherest surface of magnesite-dolonite, lot 15, range 1N, Grenville township. (Page 26,




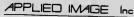




MICROCOPY RESOLUTION TEST CHART

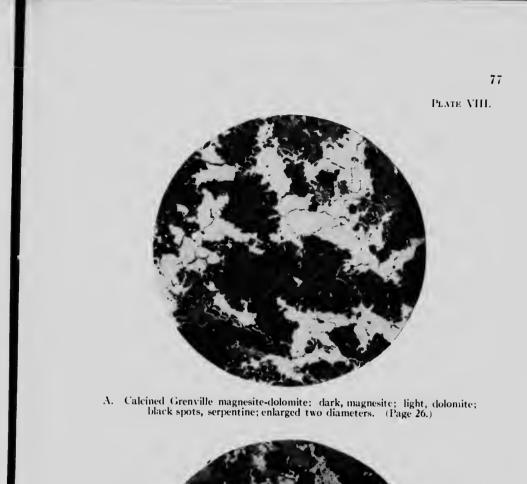
(ANSI and ISO TEST CHART No. 2)





1653 East Main Street Rochester, New York 14609 USA (716) 482 - 0300 - Phone (716) 288 - 5989 - Fax







B. Grenville magnesite-dolomite calcined in a reducing atmosphere; enlarged two diameters. (Page 26)








Disseminated grains of serpentinized diopside forming parallel kinds in Grenville crystalline linestone, Buckingham, Quebec. (Page 32.)





Kiln and mill, North American Magnesite Company, on the McPhee property, lot 15, range LN, Grenville township. (Page 58.)







INDEX.

85

۸.

ms, F	. D),		······································	2
phibol	e				
lyses	of		n magi	Care	
		Grecian n	If Rucar	Adda B C	
		hydromag	nesite	from Athn, D.C.	
#	#	magnesite	brick	The second	
44			from	Dobbie mile.	
46	- 66			Dooble in the 15 range IX. Grenvine th	· ۱
	- 66			Orangedale, N.S	
	- #6			Orangedale, N.S. outcrop No. 1, lot 15, range XI, Grenville tp	
	- 46			outcrop No. 1, lot 15, reason XI. Grenville tp	. 45,
	- 46			outcrop No. 1, lot 15, range XI, Grenville tp outcrop No. III, lot 15, range XI, Grenville tp outcrop on north half of lot 18, range XI, Grenvill	e
				tp	
		alag Ste	I Com	pany of Canada	
atite		typical .	BUILTON .	Hungarian magnesite.	

в.

Barlow, A. E.	19
The standard standa	14
Nation to Que	17, 59, 60
Basal complex. Bolton tp., Que Boshart, W. P.	15
Boshart, W. P. Bridge River district, B.C.	3.14
Bridge River district, B.C Bridge Columbia magnesite	17 30 60
British Columbia magnesite	
British Columbia magnesite. Broadbent, R. L	
Buckingham series	
Broadbent, R. L. Buckingham series	

C.

	U .		
			3
Calcination.		 	
alcination.		 	
Calcination Calcite Californian magnesite		 	
Californian magnesite		 	
alloinal magneett		 	
Californian magnesite. Campbell property.		 	
Campbell property Canadian Magnesite Company		 	
Canadian Magnesite Company		 	
Carbor dioxide, manufacture of		 	
Carbon dioxide, manufacture of		 	********
Caustic calcined magnesite.		 	A REAL PROPERTY.
Chalcopyrite		 	
Chalcopyrite		 	
Cold water putter		 	
Commandant lake Crude magnesite		 	
Coude magnesite		 •••••	
Clude magnesses			

D.

Daly, R. A Dead burned magnesite	
Dead burned magnesite	
Dead burned magnesite Deformation	
Diabase	
Diopside	
Dobbie mine	25, 26,
Dolomite	25, 26,
Donald, I. T. and Company	

86		
Drill cores from magnesite deposits on lot 15, range 1X, Grenville tp.	PAG	-
Drysdale, C. W.		5
E.		
Epsom-salt.		•
F.		
Fitzsimmo.'s, Mr	59, 6	0
FNL	1	11
Frechette, I ³ Frechette, I ³		1
Fusion point		
G.		
Germansen creek, D.C.		14
Glacial		13 22
	3	21
Condito		29 30
Grecian magnesite	,	17
		20 25
township. township.		61
* * 13, * 1X		58 52
* * 15. * X		51
* * 15, * XI * * 16, * 1X		41 59
4 4 4 19 4 YT		38
Grosvenor, W. M. Gwillim, J. C.	14.	15
Gwillim, J. C	,	
H.		
Harbison-Walker Refractories.	41,	52
		25 37
		61
Hayes, A. O		16 17
History of magnesite mining in Grenville district		••
I.		
Illecillewaet, B.C.		14
Illecillewaet, B.C International Magnesite Company.		37
automational welling of the state		
J.		
Johnston, R. A. A		60
Journation of the second s		
L.		
Lac des Mille Lacs, Ont		14
Tentioules form		27
Leverin, H. A. Lime content.	•	34
Logan, W., Sir.	•	23

87	
М. Р	AGE 17
McAliister, W. B. McConneii, R. G. mcPhee, D. a property. Magnesite, crystailine. a massive. a mineralogy of. Magnesium carbonate, light. a chioride. a metailic. a metailic. a metailic. a metailic. a metailic. a massive. Marine clay and sand. Mairne clay and sand. Metamorphic pyroxenite. Microcine. Mineraiogy.	14 17 27 3 28 8 7 8 29 61 24 17 21 21 28
N.	
New Brunswick magnesite. North American Magnesite Company. Grenville tp., lot 11, range VIII. 12, range VIII. Nova Scotia magnesite. Steel and Coai Company.	14 17 59 50 16 16
0.	
Ontario magnesite. Orangedaie, N.S. Origin Oxych'oride.	14 16 30 6
P.	23
Paiseozoic. Papineau lake. Phiogopite. Pleistocene. Pre-Cambrian intrusives. Prehnite. Preparation of magnesite in Austria-Hungary. Production of mag	4 10 16 10 12 37 37 1, 27, 29
0.	
Quartz syenite	21, 22 22 14

87

guebec magnesite.

R.	PAGE
Redlich, Mr. Refractory material. Replacement of limestone. Robertson, W. F.	32
S.	

88 R.

	21
capolite17	52
capolite	, 32
cottish Canadian Magnesite Company	20
· property	31
edimentary deposition	. 28
	30
decomposition of	: 39
	1 30
decomposition of	
Shawinigan Electrometals Company	0
	8
	60
	29
	7.8
Sphalerite Stassfurt salts	1,0
Stassfurt salts	5
	52
	26
	26
	62
" banded Summary and conclusions	
Summary and conclusions	14
	22
Sutton tp., Que	

т.

	19
able of formations	29
	34
alc Tests for lime	26
" magnesite	21
	21
itanite	
Fourmaline	. 10
Fourmaline	


U.

United States magnesite	10
" miscellaneous	-

w.

Wait, F. G	17 17 14 52 6
Wait, F. G.	11
Watters, T. J West Beach, N.B	14
West Beach, N.D.	54
West Beach, N.B Whiterock lake Wood pulp by the sulphite process, manufacture of	U
У.	
Veren C.A.	15
Young, G. A Yukon, magnesite	**
Ζ.	
Zinc blende	27
Zinc blende	








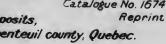


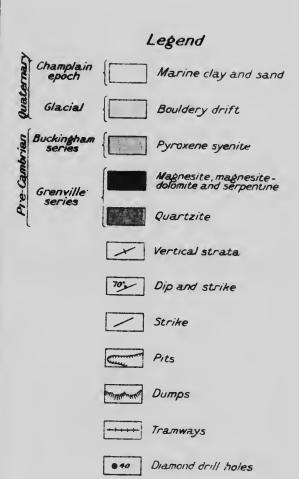
Diagram showing magnesite deposits, Lots 15, ranges IX and X, Grenville township, Argenteuil

Scale of Feet 100 50 200 300

To accompany Memoir by ME. Wilson.


















Diagram showing magnesite outcrops in Grenville town Scale of Feet 90 P



Feet 190 150

