M25 M4 M8

IMAGE EVALUATION TEST TARGET (MT-3)

A PARTIE OF THE PROPERTY OF THE PARTIE OF TH

STERIL STATE OTHER



CIHM/ICMH Microfiche Series.

CIHM/ICMH Collection de microfiches.





Technical Notes / Notes techniques

The i

The li

The of films instit

Maps in on uppe botto follo

The Institute has attempted to obtain the best original copy available for filming. Physical features of this copy which may alter any of the images in the reproduction are checked below.		L'Institut a microfilmé le meilleur exemplaire qu'il lui a été possible de se procurer. Certains défauts susceptibles de nuire à la qualité de la reproduction sont notés ci-dessous.		
\square	Coloured covers/ Couvertures de couleur		Coloured pages/ Pages de couleur	
	Coloured maps/ Cartes géographiques en couleur		Coloured plates/ Planches en couleur	
V	Pages discoloured, stained or foxed/ Pages décolorées, tachetées ou piquées	V	Show through/ Transparence	
\square	Tight binding (may cause shadows or distortion along interior margin)/ Reliure serré (peut causer de l'ombre ou de la distortion le long de la marge intérieure)		Pages damaged/ Pages endommagées	
	Additional comments/ Commentaires supplémentaires			
	Bibliographic Notes	/ Notes bibl	iographiques	
	Only edition available/ Seule édition disponible		Pagination incorrect/ Erreurs de pagination	
	Bound with other material/ Relié avec d'aures documents		Pages missing/ Des pages manquent	
	Cover title missing/ Le titre de couverture manque		Maps m.'ssing/ Des cartus géographiques manquent	
	Plates missing/ Des planches manquent			
	Additional comments/ Commentaires supplémentaires			

ire ains le la

nt

The images appearing here are the best quality possible considering the condition and legibility of the original copy and in keeping with the filming contract specifications.

The last recorded frame on each microfiche shall contain the symbol → (meaning CONTINUED"), or the symbol ♥ (meaning "END"), whichever applies.

The original copy was borrowed from, and filmed with, the kind consent of the following institution:

National Library of Canada

Maps or plates too large to be entirely included in one exposure are filmed beginning in the upper left hand corner, left to right and top to bottom, as many frames as required. The following diagrams illustrate the method:

Les images suivantes ont été reproduites avec le plus grand soin, compte tenu de la condition et de la netteté de l'exemplaire filmé, et en conformité avec les conditions du contrat de filmage.

Un des symboles suivants apparaîtra sur la dernière image de chaque microfiche, selon le cas: le symbole → signifie "A SUIVRE", le symbole ▼ signifie "FIN".

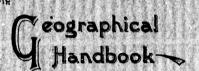
L'exemplaire filmé fut reproduit grâce à la générosité de l'établissement prêteur suivant :

Bibliothèque nationale du Canada

Les cartes ou les planches trop grandes pour être reproduites en un seul cliché sont filmées à partir de l'angle supérieure gauche, de gauche à droite et de haut en bas, en prenant le nombre d'images nécessaire. Le diagramme suivant illustre la méthode :

1	2	3
	1	
	2	
	3	
1	2	3
4	5	6

PRI





OF-

THE " GOUNTY

- GREY. -




By N. W. CAMPBELL, INSPECTOR OF PUBLIC SCHOOLS


PRICE 25c. - Free to Schools With Map of Grey County.

PUBLISHED BY JNO, MITCHELL

AT 'THE HANOVER POST' BOOK AND JOB OFFICE, HANOVER, ONT

Content according to Get of the Parliamen Toplands





PRI

Geographical Handbook



-OF-

THE "COUNTY "OF



By N. W. CAMPBELL, INSPECTOR OF PUBLIC SCHOOLS, SOUTH GREY.

PRICE 25c. - Free to Schools With Map of Grey County.

PUBLISHED BY JNO. MITCHELL

AT THE HANOVER POST' BOOK AND JOB OFFICE, HANOVER, ONT.

Geographicai
Hardbook-

be ha an of cor wa Ge tion

fac

the

Cer Mig W.

prej

Shalinter the s J. P. of th

for n

inco



40 % ALMOOO % BAL

a VIII

- AND STREET

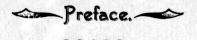
By N. W. CAMPHELL, INSPECTOR OF PUBLIC SCHOOLS,

воитн сику.

RELUE 25c. - Free to Schools With Map of Grey County.

PUBLISHED BY JND. MITCHELL

AT STAE MAGGIURE FORT BOUR AND THE OFFICE, HANGER, ONE.



HE STUDY of Geography, appealing as it does to the pictorial or imaginative faculty, must ever be a subject of unusual interest to the child-Especially is this the case when it is taught by some natural, hence, scientific method. One such method is recognized to be, "beginning with the known to the pupil and proceeding to the unknown by easy and logical steps." In order to this, the study of the child's surroundings becomes a necessity at an early age. After the School Section and Township have been studied, the County comes next in order. As the County is larger, and has a more complex organization, an extended and somewhat fuller study of it serves to prepare the way for the wider course which embraces countries. continents and the world itself. Heretofore, the necessary information concerning the County of Grey was not available to teachers, hence some difficulty was experienced in preparing Second Class pupils for this wider course in Geography as well as for the local Geography required at promotion examinations. It is hoped that this little handbook will supply all the geographical facts of the county which teachers may find advisable to teach, or pupils find useful to learn.

THE

PHILE Ye.

AF TO TA

The acreage of the different municipalities was taken from the maps in the Registry Office and from the last official County Valuation, made in 1883.


The population of most of the Townships was taken from the Dominion Census of 1891; that of the Towns and Villages from local sources or from Might's Gazetteer and Directory of Ontario (1893.) This latter work, and W. W. Smith's Gazetteer of Grey County (1865) were frequently consulted in the preparation of these notes.

Thanks are due to R. J. Doyle Esq., Owen Sound, for facts concerning Shallow Lake in Keppel; to the Reeves of many of the Townships for points of interest relative to their respective municipalities, particularly the nature of the surface, soil and products; to John Rutherford Esq., County Clerk and S-J. Parker Esq., County Treasurer, for assistance in obtaining a true account of the early history of the County, to the Registrars of North and South Grey for more accurate information concerning Municipal boundaries and to many other personal friends for information without which the pamphlet would be incomplete.


the transfer of the transfer, amount again and a photosist or longing and whether and is been most a building day and, I was glassings. Their contractional and their some return on the server That Superior course was I amount that the X was in Interest re the the weight the the wider enemy which appraises constroin and worker it will blowed and are the result in a track of en die er en en fille der was not a offable to tendant both benfer some millionaty all factors that a state of the days a book for the contracting of the contract of delines nelson with the the sugar edging on the left of the the lies of the handsory to call and almost live shoutheast that the said of the said had stone to a supplied by her was now board and again to a loss to a con-

the are out the different municipalities was taken from the reage to 1989) in all and the state of the first and the first and the state of the state of the state of the state of The countries of scort of the Tranships was taken the Description the second which of the Toyet and Villager lyder man be noted to We have Jame you will be seen of Orange (1808) and the training the court seek the With the state of the of the divine the same was the same the same of the same

The about the course of the trace of the state of the sta of late And Many Land West and Late and the Court of the Art of th freedom with a granding on many and of conceases them to produce to the state and a star burst of the County to the Beautitude of Shorth and South Goog Them of his seinmines landament maker our los merchaire our actour to all thou, a tilgume ast dealer that are police timber that see starts account refer



Mobampbell.



Contents.

Gounty In Greye

1.	Position and Bounderies	1
2.	Physical Features and Scenery	ı
∖3.	Early Settlement and Surveys	2
1.	Early History	3
	Gravel Roads	
6.	Educational	•
7.	Rivers 7	1
8.	The Railways 9	,
9.	Municipalities)
10.	Local Courts	•
11.	County Officials	•
12.	Mode of Appointment of various other Officers24	STATES
13,	Table of Distances	
14,	Appendix	NAMES OF THE
15.	Index	SECTION SECTION

the control of the second of t

with a secretary for the property of the property of the foreign of the secretary of the se

ENTERED according to Act of the Parliament of Canada in the year One
Thousand Eight Hundred and Ninety-Five by N. W. CAMPRELL in the
Office of the Minister of Agriculture,

A. Barry Serviceson and Burrers

12. Mode of Appointment of various other Officers

14. Appendix

Ont
he Nor

0.073511

Dufferi

GHE wat

14 103

as of sot scenery, westerly shore of tance, of coast line entrance dividing 'Colling' the Bea more pa

> altitude lake."

The County of Grey.

Charles, longer burge, Hill 2

dde off companies winanian bywar.

Position and Boundaries.

The COUNTY of Grey occupies the central part of the upper lake region of Ontario lying between Lake Huron and Lake Simcoe, usually known as he Northern Peninsula. It is bounded on the North by Georgian Bay, on the East by the counties of Simcoe and Dufferin, on the South by the counties of Dufferin and Wellington and on the West by the County of Bruce.

Physical Features and Scenery.

SHEED SHEET SEE THE SECRET OF SECRET SHEET SHEET SHEET SHEET SHEET

mortinary stept, dann hade a Secretary lang traff or telegraphy, and survey

The SURFACE of the County presents a pleasing picture of "woods and waters, fertile slopes, mountains and valleys." It cannot be said of Grey as of some of the Western Counties of the Province, that there is "no fine scenery." Several heights of land run in almost parallel ridges in a south westerly direction, backwards into the Northern Townships from near the shore of Georgian Bay. Affearly writer thus describes these: "From a distance, on Georgian Bay, three 'mountains' are conspicuously visible in the coast line of Grey; the heights in rear of Cape Rich and Vail's Point at the entrance of Owen's Sound—the 'St. Vincent Mountain' in rear of Meaford, dividing the valley of the Big Head River from the valley of the Beaver—and 'Collingwood Mountain' in the Township of that name, dividing the valley of the Beaver from the area drained by the Nottawasaga. The latter ridge, more particularly designated as the Blue Mountains attains the not insignificant altitude of 1500 feet above the sea or over 900 feet above the level of the lake." The view from these heights is exceedingly varied and picturesque. In

in the year One

the Western and Southern Townships, except Proton, the surface is undulating or hilly and is not wholly wanting in attractive scenery. The high plateau to the South east, occupied by the Townships of Osprey, Proton, Melancthon (in Dufferin Co.) and part of Artemesia is generally level. This upland, rising in the South of Osprey to a height of 1200 or 1250 ft. above Georgian Bay or about 1300 feet above the sea, and forming the watershed between the four lakes—Huron, Erie, Ontario and Simcoe—is interspersed with stretches of cedar and tamarac swamp out of which the headwaters of the various rivers "ooze in sluggish rivulets," or rise at once from springs which form "magnificent fountain heads." It is but necessary to trace the course of the Grande, Nottawasaga, Saugeen and Beaver Rivers, which have their sources in this plateau to show that here is to be found the highest point in Southern Ontario.

Pest by the condition of Stacco and Dufferin, on the south by the countries of States and Surveys, and States are supported in the support of the support of

be Northern Positionle.— It is tour

Ontario lying netwoon Lake Huron and Lake Simeon, asually Lnown as

North in Convinn Bay, on the

GHE TERRITORY comprising the County of Grey (including the Township of Melancthon) was a real "Canadian Wilderness" up to the year 1830. In this year, the four Eastern concessions of Melancthon were surveyed, but for some ten years later, it is said, the Township "had not a single resident." In the spring of 1834, the first clearing, within the limits of the present county was made on Lot 37, Concession 11, in the Township of St. Vincent. In the same year, and on this clearing, the first house was built and the first crop (potatoes) raised. During the next two years, considerable additions were made to the St. Vincent settlement, and another was established in the Township of Collingwood. "By the time of the breaking out of the Rebellion in 1837 each of these Townships had sufficient population to send a number of volunteers to the front."

In 1836 Euphrasia was surveyed and in the same year, the Government acquired from the Indians by treaty the Western half of the County except Keppel and Sarawak. In 1837, the first line of the Garafvaxa Road was run by Charles Rankin Esq., P.L.S. The Rebellion put an end to all further development till about 1840, when the work of surveying was begun and carried on till about 1850 or 1851 when all the Townships except Keppel and Sarawak were surveyed. Keppel was surrendered by the Indians in 1855 when it was

imme
ing t
The i
tende
Sarai
in the

Ps: Luneb along The n Home justice tory ly county This w A line Eaphra ern ha and th The To lington probabl where t ional C

Th on the 1 in the s pleted a 1854, h The high plateau to roton, Melancthon (in This upland, rising in leorgian Bay or about een the four lakes—retches of cedar and tous rivers "ooze in "magnificent foungrande, Nottawaes in this plateau to Ontario.

be Korthern Penns

Sittings and yet traff

BLOW but should

ing the Township
he year 1830. In
urveyed, but for
le resident," In
present county
/incent, In the
d the first; crop
additions were
ad in the Townte Rebellion in
number of vol-

e Government County except Road was run ill further dei and carried and Sarawak when it was immediately surveyed and put upon the market. The Newash Reserve fronting the Sound was ceded in 1857 and similarly dealt with by the government. The name was changed from Newash to Sarawak by Lord Bury (Superintendent of Indian Affairs) in honor of Major Brooke, the English "Rajah of Sarawak." The names, Kappel, Albemarle, Brooke, and indeed many others in the county may be accounted for in the same way.

thank body a fisher was been been but in 1 117 Samuelle was a thirty of the basel

the symbol richted to pail and for little wilder wat nearmers and before the

profitmation or the Priorisance Province of Catario, on the Rich of James;

There's was all to want council but the country was along gulder, 1831 and the country was a fact that the country was a fact that there is a fact that the country was a

OS EARLY as 1788, the Governor General of Canada, issued a proclama. tion constituting the following judicial Districts in Upper Canada, viz., Luneburg, Mechlenburg, Nassau and Hesse, comprising the settled territory along the St. Lawrence River and the Lakes westward to Lake St. Clair. The names of these districts were changed in 1791 or '92 to Eastern, Midland, Home and Western. In each district was appointed a judge and a sheriff and justice was administered in courts of common pleas. Any unorganized territory lying contiguous to a county already formed was usually attached to such county, and with it formed part of one or other of the districts referred to. This was the case with the area now occupied by the present County of Grey. A line running north and south along the western boundary of St. Vincent, Euphrasia, Artemesia and Proton divides the county into two parts, the eastern half of which was for a number of years attached to the County of Simcoe and the Home District of which York (Toronto) was the judicial headquarters. The Townships of the Western half, were, when organized, attached to Wellington County in the District of Waterloo. Afterwards, Osprey, Proton and probably Melancthon were separated from Simcoe and attached to Wellington where they remained until the final organization of the territory as a Provisional County in 1852.

The first Provisional Council of Grey was held at the Village of Sydenham on the 15th of April, 1852. The Second and last Provisional Council was held in the same place in 1853. In this year also the County Buildings were completed and the County entered upon its independent municipal existence in 1854, having now finally separated from the united counties of Wellington.

Waterloo and Grey, to which it was attached for some years. The first meeting of council after the separation from Wellington was held at the Village of Syden ham on January 23rd, 1854.

At this time the County consisted of fifteen Townships, viz., Artemesia, Bentinck, Collingwood, Derby, Egremont, Euphrasia, Gleneig, Holland, Melancthon, Normanby, Osprey, Proton, St. Vincent, Sullivan and Sydenham. In 1855, as before stated, Keppel, and in 1857 Sarawak were added. The County included these seventeen Townships until the formation of Dufferin County, by proclamation of the Lieutenant Governor of Ontario, on the 24th of January 1881, when Melancthon was detached and became part of the new County. From this time forward, the municipal history of Grey is "set in clearer light" and need not here be further dealt with. The names of the different Wardens with dates of office are here appended for reference:—

WARDENS OF GREY COUNTY.

United County, Stice

wastirred baltimenters

James Beachell, 1852-8; Richard Carney, 1854; W. K. Flesher, 1855-6-7; George Jackson, 1858-59-60; W. K. Flesher, 1861-2: George Jackson, 1863; John McDonald, 1864; W. K. Flesher, 1865; Thomas Gamey, 1866; W. K. Flesher, 1867; S. J. Lane, 1868-9 and '70; James Edge, 1871; S. J. Lane, 1872; H. Reid, 1873; James Patterson, 1874; George Jackson, 1875; Joseph Rorke, 1876; Robert McGhee, 1877; James Murdoch, 1878; C. E. Barnhart, 1879; Finlay McRae, 1880; W. S. Christoe, 1881; C. R. Sing, 1882; D. McNichol, 1883; John Cameron, 1884; John Chisholm, 1885; Victor Lang, 1886; N. Reid, 1887: John Clark, 1888; R. McNaught, 1889; Charles Moffat, 1890; Thomas Gilray, 1891; James Cochrane, 1892; Samuel Rogers, 1893; Charles Lemon, 1894; George Binnie 1895.

and with the indicate the country and becomes and the country of t

and a A of the facility of the same Section of the property of the same of

or feed to an applicable of the country and the property of the applicable of the ap

The Garafraxa Road.—In 1840—41, John McDonald Esq., of Goderich, the Canada Company's Surveyor, was employed to lay out a tier of lots on each side of the Garafraxa Road. The line finally adopted by him diverged in certain points from that run by Mr. Rankin in 1837 (see p.2) The new line

rthur Fownsl which still kn 1841, a by the cettler.

> stretch Glenelg connect of it in Esq., a road, in thence ton the in Sime "Free thave be

2.

Line) w the Gar. Berkele, Cooksvil to give a and Toreach sid

because gravelled practical fair cond nature of meets the

ers. The first meet-

el menunci

18, viz., Artemesia, nelg, Holland, Melund Sydenham. In dded. The County Jufferin County, by 24th of January f the new County. It in clearer light" different Wardens

Than THEM HIGH

Lungaline 2. Mer hier

ditalitency mut

lesher, 1855-6-7; re Jackson, 1863; sy, 1866; W. K. 171; S. J. Lane, n, 1875; Joseph C. E. Barnhart, g, 1882; D. Mc-Victor Lang, '; Charles Mof-Samuel Rogers,

Permitanit baca

Parlimeters of the

Legion Companie

miles it aldedong

war, rest, apply

Michigan Daniel

P. Date with the

of Goderich, tier of lots on him diverged The new line the one now used. It extends from Guelph to Owen Sound through Fergus, rithur, Mount Forest, Durham and Chatsworth. It was so called from the Cownship of Garafraxa, from which it started at a point near Fergus, and which was then the most Northerly Township settled along the route. It is till known as the Owen Sound road in Wellington County. Before the end of \$41, a considerable portion of the Road was settled, the lots being disposed of y the government on the "Free Grant" principle of 50 acres free to each settler.

- 2. THE DURHAM ROAD.—In 1848, the Durham Road was laid out. It stretched across the southern part of the Townships of Osprey, Artemesia, Glenelg and Bentinck, from Nottawasaga westwards, and was intended to connect Lake Simcoe at Barrie with Lake Huron at Kincardine. The portion of it in the County from Durham eastward was surveyed by David Gibson Esq., and that west of Durham by Mr. Brough. Just east of Priceville, the road, instead of going on its old course turns to the N. E. towards Flesherton thence through Maxwell to Singhampton on the county line. From Singhampton the road takes a northerly course towards Duntroon and Collingwood Town in Simcoe County. Along the Durham road in Grey County the lots were "Free Grants" of 50 acres to actual settlers, and from 1849 may be said to have been fully settled.
- 3. THE TORONTO AND SYDENHAM ROAD, (Now usually, the Toronto Line) was surveyed in 1848. It extends diagonally across the County from the Garafraxa Road at Chatsworth in a direct line through Holland Centre, Berkeley, Markdale, Flesherton, and (near) Dundalk, to Brampton thence to Cooksville where it strikes the Dundas Road into Toronto. It was intended to give as direct communication as possible between Sydenham (Owen Sound) and Toronto, hence its name. In 1849 three Ranges of lots were laid out on each side and 50 acres given free to settlers.
- 4. THE NORTHERN ROAD or the Owen Sound and Collingwood Road, because at an early date the only road between these two towns. Before it was gravelled however in 1860, it was a poor road except in winter and "scarcely practicable for loaded teams." The portion through Sydenham is yet only in fair condition and on account of the scarcity of good gravel, and the rocky nature of the roadbed it is difficult to keep in good repair. At Owen Sound, it meets the Owen Sound and Saugeen Road which extends direct west through

Durby, to Southampton on Lake Huron, a distance of 22 miles.

The portions of these four leading roads, within the County—over 150 miles in length—were gravelled in 1859-60 at a cost of about \$300,000. Although this was burdensome to the early settlers, it is the special glory of the County of Grey that there is not a single toll-gate within its limits. In December 1879 these roads were turned over by the County to the Township Municipalities to be kept by them in perpetual repair.

Educational.

-

©DUCATIONALLY, the County of Grey is not behind the older counties except perhaps in the number of High Schools. There are now (1895) however, two,—a High School in Meaford, with four Teachers, and a Collegiate Institute in Owen Sound with nine Teachers. Both these institutions hold a foremost place in the Province among similar institutions, not only in the number of students in attendance and success at examinations but also in the general character of the work done in all the departments of Secondary Education. There is, however, room for another High School somewhere in the Southern part of the County.

The Northern Business College which has its home in Owen Sound, has under the able management of C. A. Fleming Esq., the energetic Principal and proprietor, become one of the foremost of its kind in the Province.

There are three Inspectoral Divisions—West, East and South Grey. West Grey comprises the Townships of Keppel, Sarawak, Derby, Sullivan, Sydenham and Holland, and the Town of Owen Sound. East Grey comprises St. Vincent, Euphrasia, Collingwood, and the Town of Thornbury. South Grey, the seven southern Townships and the Towns of Durham and Meaford. The P. S. Inspectors are Mr. Thomas Gordon, Owen Sound, for W. Grey; Mr. A. Grier, Thornbury, for E. Grey and Mr. N. W. Campbell, Durham, for S. Grey.

There are at present in the County, including the towns, nearly 300 P. S. teachers and about 10 Separate School teachers employed.

ZAU rancl flows 1 the Ma rises b throug meets Ospres passin then t Sauge Euphr where branch through then t little b trout st on the remont Proton, partiall over 10

north e form a to Euge below i Bay at the Sou

distance & or Plaster and Entering Library and State and Administration

miles.

he County—over 150 about \$300,000. Alspecial glory of the is limits. In Decemthe Township Muni-

e older counties exe now (1895) hownd a Collegiate Intutions hold a forenly in the number so in the general indary Education.

Owen Sound, has orgetic Principal rovince.

d South Grey.

Verby, Sullivan,
Grey comprises
rnbury. South
ham and MeaSound, for W.
Campbell, Dur-

arly 300 P. S.

ant trie out of each month. I have the of his was inverted in training their officers are to see the contract of the contract of the second section of the contract of the con

AUGBEN.—The Saugeen River crosses the Garafraxa Road in five forks or branches, the sources of which are some distance apart. (1) The south ranch (wrongly known as the Maitland) rises in the south east of Proton and flows through Cedarville, Mount Forest, Ayton and passing near Neustadt joins the Main branch a short distance west of Hanover. (2) The Beatty Saugeen rises by various branches in eastern Egremont and Western Proton and flows through Holstein and (near) Orchardville westward through Normanby till it meets the S. fork, south of Hanover. (3) The Main branch rises in the South of Osprey, and flows westward through Artemesia, Proton, Glenele Bentinck, passing in its course Wareham, Priceville, Durham and Hanover in the county. then through Bruce County to Southampton on Lake Huron. (4) The Rocky Saugeen rises in Artemesia, near Flesherton Station and flows northward into Euphrasia then southward, past Markdale, through Glenelg and into Beutinck where it joins the Main branch about 5 miles N. W. of Durham. (5) The North branch (often called the Sable) rises in eastern Holland and flows westward through Williamsford thence south westerly through Sullivan to Scone. It then takes a north westerly direction till it falls into the Main Saugeen, a little below Paisley. All the branches of the Saugeen are among the best trout streams in the Province. Hayward's Falls, a favorite picnic resort, are on the Rocky Saugeen branch, about 8 miles from Durham. Normanby, Egremont, Glenelg and Bentinck are wholly drained by the Saugeen River and Proton, Melancthon, Osprey, Artemesia, Euphrasia, Holland and Sullivan are partially drained by it. The total length of the main branch is considerably over 100 miles.

BEAVER.—This is the largest river wholly in the County. It rises in the north east of Osprey by several branches which join and within a few miles form a considerable mill stream. It then passes Feversham and flows S. W. to Eugenia in Artemesia, where after the descent of the Falls and the rapids below it turns to the N. E. through Eugenia and Collingwood to Georgian Bay at Thornbury. Before reaching Eugenia it receives a large feeder from the South, and at the foot of the rapids, the Boyne river which rises a short

distance S. of Flesherton Station. The Eugenia Falls are 70 feet high and are the most romantic natural wonder in the county. Below the Falls, are the rapids which have a descent of several hundred feet within a mile or two. The rugged scenery of the gorge below the Falls is perhaps unrivalled in Western Ontario. Kimberley, Heathcote and Clarksburg are the only villages, on its lower course.

BIG HEAD.—(So called from a remarkably large skull found at its mouth by the first surveying party, or from an Indian Chief bearing that name) Rises in two forks: the Eastern, two miles S. of Walter's Falls, near the townline between Holland and Euphrasia; the Southern or Western, not far from the centre of Holland. The Eastern source is a fine spring which with several feelers, forms at Walter's Falls a sufficiently large stream to furnish power for several mills. On each of the forks of the Big Head is a Falls 20 or 30 feet in height, that on the western fork being known as Philip's Falls and that on the eastern taking the same name as the village. Around these the scenery is picturesque and beautiful. The two forks unite in Sydenham then flow N. E. to Georgian Bay at Meaford, a distance of about 20 miles.

SYDENHAM.—Rises in a small lake (Williams') in Holland 2 miles east of the Garafraxa Road and 14 miles from Owen Sound where it empties into the bay after a course of nearly 20 miles. It crosses the Garafraxa Road about two miles north of Williamsford. Three miles S. of Owen Sound in Derby Township are Inglis' Falls, of which the "people of the town and neighborhood are justly proud." The Falls are about 70 feet high but the descent is broken and irregular. In high water, the effect is striking and beautiful. Just above the Falls are situated Inglis' Mills—saw, woollen and flour. Several other saw mills are driven by the Sydenham in its course.

SABLE.—(properly, Aux Sable of the North). Rises a little south of the centre of Sullivan, and flows with a westerly course into Bruce County, then northerly passing Invermay and Tara to Lake Huron south of Chief's Point and the Fishing Islands. The Sable drains Shallow Lake and several other lates in Keppel.

INDIAN.—A small sluggish stream, which, rising in Bass Lake in Keppel flows in a south easterly direction through Sarawak, into Owen Sound Bay about 4 miles from the Town. It is chiefly noticeable on account of its Fslls, 40 feet high, one-half mile from its mouth.

POT

8. W

ar the
ottawat
out 2

low th
ing &
bay t
rming :
MAI
Ospre;
imcoe C

PRE

ws N.

gwood

the 7 Meaford, of 1854-1 turing 18 The cont in 1887.

THE
and Brue
widened
over by t
corner a:
Proton 8
worth, tl
county...

are 70 feet high and low the Falls, are the ithin a mile or two. erhaps unrivalled in are the only villages,

all found at its mouth
ag that name) Rises
the townline ben, not far from the
which with several
o furnish power for
Falls 20 or 30 feet
as Falls and that on
these the scenery is
un then flow N. E.

d 2 miles east of the es into the bay afed about two miles
rby Township are
prhood are justly
en and irregular,
ove the Falls are
per saw mills are

tle south of the ce County, then of Chief's Point d several other

Lake in Keppel on Sound Bay nt of its Falls, POTTAWATAMIR (Has several spellings.)—A small stream which rises in a S. W. of Derby, flows N. E. about 14 miles and falls into Owen Sound Bay ar the Town, forming the north western boundary of the Town-plot. The ottawatamic Falls, over which the water descends by two leaps 20 or 30 feet are bout 2 miles from Owen Sound and are during high water, "very pretty." how the Falls, are situated Jones' saw mill, Wright's catmeal mill and long & Leslie's saw mill and Door and Sash Factory. From these mills to bay the valley is about half a mile wide with precipitous and rocky sides, rming a sheltered place for gardens and orchards.

MAD.—A branch of the Nottawasaga River, which rises by several streams
Osprey and Melancthon. Passing Singhampton it descends rapidly into
moce County and joins the Nottawasaga near Angus.

PRETTY.—This is a small stream that rises at Rob Roy in Osprey and ws N. E. past Nottawa village, thence northward t. he bay east of Colngwood Town.

The Railways.

THE NORTHERN—Enters the County on the Shore of Georgian Bay, from the Town of Collingwood and passes through Craigleith and Thornbury to Meaford, its present terminus. This road was opened for traffic in the winter of 1854-5, as far north as Barrie. The extension to Collingwood was made luring 1855 and that to Meaford by the North Grey Extension Co., in 1872. The control of the Northern R.R. was taken over by the Grand Trunk R. Co., in 1887.

THE OWEN SOUND BRANCH C.P.R.—formerly called the "Toronto Grey and Bruce" was chartered in 1868, built about 1870, completed in August 1878, widened by the G.T.R. Co., and run by it for nearly two years [1882-3] and taken over by the C.P.R. Co., in 1838. The Road enters the County near the S. E. corner at Dundalk, and follows the general direction of the Toronto line, through Proton Sta., Flesherton Sta., Markdale, Berkeley and Holland Centre to Chatsworth, then turns north to Owen Sound—a distance of about 40 miles in the county.

THE DURHAM BRANCH G.T.R .- formerly "The Georgian Bay and Wel- ham, lington R.R." This line extends from Palmerston and Mount Forest (both in Fiver, on Wellington Co.) through Holstein and Varney (flag station) to Durham a dis-horthern tance of 16 miles in the county. The Road was chartered in 1878 under the the 1st s direction of a local company but in 1881, it was taken over by the G.T.R. Co., and opened for traffic in 1882. Him was bound, because our safe'd out wold

THE OWEN SOUND BRANCH G.T.R., -recently changed from "Wiarton Branch" G.T.R. The Road was known first as the Stratford and Huron R.R., and since 1881 as the Georgian Bay and Lake Eric division G.T.R. It was chartered (or an old charter was revived) in 1872 or '73 and opened for traffic in 1882. Enters the county from Harriston, at Alsfeldt (flag station) and proceeds north to Ayton, thence N.W. to Neustadt, Hanover and Elmwood. 14 ies N. of Elmwood it crosses the county boundary line, into Bruce Co., and runs northward to Wiarton. The Owen Sound extension, opened in 1894, joins the original main line at Park Head.

Municipalities.

ZALE NORTHERN AREstors the Lenter of the Shore of Georgian Burg from OT PRESENT, there are 22 municipalities in the County-4 Towns, 2 Villages, and 16 Townships. Besides these there are two Police Villages-Chatsworth and Flesherton, but, as they are included in their respective Townships for Municipal purposes, they will require no minute description apart from these Townships burnet added several state was M. H. and trad to the to lorther at l.

THE TOWNS.

OWEN SOUND-(pop. 8500, acreage 5400). The County Town, Incorporated as a Town on 1st January 1857 when its name was changed from Sydenham to Owen Sound. The Town is romantically situated on both sides. of the Sydenham River where it enters Owen Sound Bay. It appears as if it were originally part of the Townships of Derby and Sydenham but in reality it never formed a part of either. It is a government survey for a town plot. It however breaks into the regular formation of both.

The Town-rlot is bounded on the east by the 10th concession line of Syd-

Its

about L.S., On probably reasons ine fron rom Ton cnown a nie riv Clectric foundries carried o of all ki shipped. teamshi built.

The with gas Times, 08 astablishe Rutherfo

> MEA Bay at th Incorpora flour, woo factory. fruit evar Fish, gra is exceller the Upper

r by the G.T.R. Co.,

clow the Palla, are

nged from "Wiarton ord and Huron R.R., ion G.T.R. It was d opened for traffic ag station) and proand Elmwood. 11 to Bruce Co, and ened in 1894, joins

Sarve T Lawrence

eorgian Bay and Wel- nham, on the north and north west by Owen Sound Bay and the Pottawatamie fount Forest (both in liver, on the west by the 3rd concession line of Derby and on the south by the on) to Durham a dismorthern limit of Lot No. 14 in the 11th and 12th concessions of Sydenham and ed in 1878 under the the 1st and 2nd concessions of Derby, and a nowing new cases and additional of the concessions of the concession of the concess

> Its eastern limit is 45 miles long from north to south and its southern limit about 32 miles from east to west. It was laid out by Chas. Rankin Esq., .L.S., about 1835, at the bottards ske bott agreem A took approximated

On account of the ridge of high land on each side of the bay the harbor is probably one of the best sheltered on the upper lakes. For this and other reasons the town was made the connecting link between the C.P.R. Steamship ine from Port Arthur and intermediate points, and the O.S. Branch C.P.R., rom Toronto. It has recently been made the terminus of what was heretofore known as the Wiarton Branch of the G.T.R. The Sydenham and Pottawatanie rivers furnish power for flour, oatmeal and woollen mills and for the Electric Light plant. There are also saw, shingle and planing mills, two foundries, a tannery, and a furniture and bent chair factory. Ship building is carried on to a considerable extent and there is a Dry Dock for ship repairs of all kinds. Grain, flour, live stock and the products of the factories are shipped. A large C.P.R. Elevator aids the transshipment of grain from the teamships to the Railway. A general and Marine hospital has recently been The M. and M. W. Birand L. Mind moreos and naturo electivisti in his examinate

The town is provided with an excellent system of waterworks and is lighted with gas and electricity. It has three newspapers with steam presses: The Times, established in 1853; The Advertiser, established in 1862 and The Sun. established in 1890. Besides these, the Northern Business College and John Rutherford's Sons have Book and Job printing offices.

MEAFORD-(pop. 2000, acreage 1500). Meaford is situated on Georgian Bay at the mouth of the Big Head River, nearly 20 miles east of Owen Sound. Incorporated on 1st January 1875. The river supplies power, and there are flour, woollen and saw mills, a foundry, two tanneries, a ribbon and carpet factory, a wire mat factory, three planing and Door and Sash Factories and two fruit evaporators. It is the terminus of the N. & N.W. Division of the G.T.R. Fish, grain, fruit, produce, leather and machinery are shipped. The harbor is excellent and is a port of call for all steamers running from Collingwood to the Upper Lakes. There are two weekly newspapers. The Mirror and The

-4 Towns, 2 Vilolice Villagesrespective Towniption apart from oils to lettinos 94 l

BEHTHER SHE

Town. Incorchanged from d on both sides appears as if it but in reality it a town plos taus mode ultrow

Tear ni

n line of Syd-

Monitor. The town is lighted with Electricity and a good system of Waterworks is now in course of construction and within the year (1895) will be in operation.

The name MEAFORD was given to the village by W. R. Gibbard Esq., P. L.S., when he surveyed it in 1845, after the country seat of Admiral Jervis, Earl St. Vincent, in whose honor the Township of St. Vincent also was named.

DURHAM—(pop. 1300, Acreage 1100) is situated on the main branch of the Sangeen River (which supplies power) where it crosses the Garafraxa Road. Incorporated as a town on 1st January '73. It has two foundries; flour saw, woollen and planing mills; a tannery; two door and sash factories, and two weekly newspapers, The Chronicle and The Grey Review. The South Grey Registry Office is situated here — Thomas Lauder Esq., Registrar. Durham is the Northern terminus of the Durham Branch G.T.R., by which grain, live stock, produce, square timber, poles, wood, etc., are shipped. The town has an electric light plant driven by water power.

THORNBURY—(pop. 1000, Acreage 960) is situated on Georgian Bay stathe mouth of the Beaver River, which supplies power. Incorporated as a town on the 2nd May 1887. It contains saw, shingle, flour, oatmeal and woollen mills, a tannery, a planing mill, a door and sash factory, and two weakly newspapers, The Union Standard and The Herald. The Harbor is good and steamers call at intervals during the season. The N. and N.W. Branch G.T. R., has a station here and by it are shipped fruit, grain, live-stock and the produce of the mills. The town is lighted with electricity and is an excellent and healthful Summer Resort.

del has wall of real of THE VILLAGES, I sold it locat to fadding of

MARKDALE—(pop. 900, Acreage 950) is situated on the Toronto Line, between Glenelg and Artemesia, 26 miles south east from Owen Sound, and not far from the Rocky Saugeen branch of the Saugeen River. Incorporated as a village on 1st January 1889. It has woollen, flour and saw mills; a foundry; a basket factory, and a weekly newspaper, The Standard. It is a leading station on the O.S. Branch C.P.R., by which grain, wood, poles, produce and live stock are shipped.

DUNDALK—(pop. 800, acreage 440) is situated or the high upland in Proton, about one-half mile from the Toronto Line, 40 miles S.E. of Owen-Sound. Incorporated as a village on 1st January 1887. It is the highest

posts, r contain mills, s in the

Harania The Villa The Kranderta the king tanner is holsteria ped with village in the control of the control of

AR'
Rankin
more lev
usually |
river, ps
is well w
(pop. 356
on Boyn
woollen a
paper, T
flour and
the Falls
planing t
been bui

BE

od system of Watersar (1895) will be in

t. Gibbard Esq., P. t of Admiral Jervis, t also was named.

he main branch of see the Garafraxa two foundries; flour ish factories, and eview. The South r Esq., Registrar. G.T.R., by which are shipped. The

sake togic change

Georgian Bay s.t porated as a town meal and woollen and two weskly broom is good and W. Branch G.T. restock and the d is an excellent

bedsield, be sand

Rest by facilities on

e Toronto Line, wen Sound, and r. Incorporated w mills; a found. It is a leadpoles, produce

bigh upland in S.E. of Owen is the highest tation on the O.S. Branch, C.P.R., and ships large quantities of poles, wood, posts, rough grains, live stock and other products of the farm and dairy. It contains two saw mills, a woollen mill, a sash and door factory, two planing mills, and a weekly newspaper, The *Herald*. It is probably the largest station in the County for the shipment of cheese, grain and stock, and the largest hipping station for cedar in the Province.

HANOVER [pop. 1900] is probably the largest unincorporated village in the Province. It was first called Adamstown but was changed in 1856 to Hanover. The village contains some of the most in portant manufacturing establishments. The Knechtel Furniture and Cabinet factory and the Hanover Furniture and Undertaking Co's Factory are among the largest and best equipped factories of the kind in the Province. There are besides, flour, saw and woollen mills, two tanneries, a foundry, a felt factory, a sash and door factory, a mattress and upholstering factory and other industries. A weekly newspaper, The Post equipped with steam presses, is one of the largest newspapers in the County. The village is lighted with electricity.

THE TOWNSHIPS,

ARTEMESIA—(pop. 4092, acreage 67,722) was surveyed in 1849-50 by C. Rankin Esq. The surface in the north is somewhat uneven and hilly but more level towards the south. The soil is either gravelly or heavy clay and is usually pronounced good. Two branches of the Saugeen river, and the Beaver river, pass through the Township. With these and their feeders the Township is well watered. It contains the villages of Flesherton (pop. 800), Priceville (pop. 350), Flesherton Station (pop. 150) and Eugenia (pop. 200.) Flesherton on Boyne River (a tributary of the Beaver) which furnishes power, has flour, woollen and saw mills, a stave factory, a machine shop and a weekly newspaper, The Advance. Priceville, on the Saugeen which furnishes power, has flour and saw mills, a tannery, etc. Eugenia is built on the Beaver river near the Falls. It has magnificent water power, which is used for saw, shingle and planing mills, and for a large! Hoop and Veneer factory which has recently been built.

BENTINCK—(pop. 5323, acreage 75,878) was surveyed in 1850 by John

Stoughton Dennis, Esq. Bentinck is well watered by the Saugeen River and its branches. Numerous spring creeks cover the Township as a net work The surface in the west is rolling or level; in the east rather hilly. The soil is generally gravelly and stony in the east and south but in the centre and There west it is heavy clay or sandy loam with considerable tracts of stony soil and cloamsome patches of swamp. The grater part of the villages of Hanover [see p. 13] and Elmwood, both on the Owen Sound Branch G.T.R., is in the Township of Bentinck. Elmwood [pop. 300] has flour, planing and saw mills, and a broom handle and cheese box factory.

COLLINGWOOD, -(pop. 3932, acreage 66,844) was surveyed in 1833 by Charles Rankin Esq. The Township of Collingwood is traversed by the Blue Mountains which stretch through the centre of the Township from the southern upland of Osprey, northward to near Georgian Bay, east of Thornbury. The surface is thus divided into two slopes, eastern and western, the former watered by the Beaver and Indian Rivers with their branches, and the latter by small streams flowing into the Nottawasaga River and Bay. The soil is mostly heavy clay, both on the "mountains" and in the valleys. The south east is very rough and stony, and several stony stretches follow the bay along the north. The lower part of the Beaver Valley is sometimes known as Queen's Valley and is noted for its mild and salubrious climate. The following excerpt from a paper by Mr. C. W. Hartman, of Clarksburg, on "Fruit Growing in the Beaver Valley" will be of more than passing interest. "The valley extends from Thornbury to Eugenia Falls, and is productive of excellent fruits. Over 50,000 barrels of apples are gathered in the Valley every year. President Grant of Queen's College, Kingston, speaks of this place as being a very excellent reach growing district. The climate is all that can be desired and the soil is well watered by healthy streams. An electric railway is spoken of to connect Thornbury with Mount Forest, and so form a short highway to Buffalo for the traffic in fruits. A carload of plums is shipped daily from the Valley during the season. This place is noted as a fruit grower's paradise."

Besides fruit, grain and live stock are largely produced. Clarksburg (pop. 300), Heathcote (pop. 100). Ravenna (pop. 100) and Craigleith are the villages. Clarksburg one mile south of Thornbury on the Beaver River, which supplies power, has flour, saw and woollen mills, a basket factory, a foundry and a weekly newspaper, The Reflector.

Derby Towns tricts i shipped a potte

> EI Ranki line, c north e with al three n thus ru others westwa curve t Beaver N.W. 8 central is rollin Valley by the [See u [pop. 1: villages ship are E

by Mr. ern par he Saugeen River and of Hanover [see p. 13] is in the Township of v mills, and a broom

surveyed in 1833 by aversed by the Blue hip from the southern of Thornbury. The , the former watered I the latter by small The soil is mostly The south east is the bay along the known as Queen's ne following excerpt "Fruit Growing in The valley extends llent fruits. Over y year. President being a very excelbe desired and the ay is spoken of to nighway to Buffalo ly from the Valley tradise."

ced. Clarksburg raigleith arc the aver River, which actory, a foundry

me Saugeen River and DERBY (pop. 2200, acreage 40,665) was surveyed in 1846 by C. Rankin raship as a net work Esq. The Township was named at the time of survey after (the then) Lord ather hilly. The soil Derby. The surface is generally level, though some parts are somewhat hilly. but in the centre and There are large tracts of pretty level, and very good land—clay and friable racts of stony soil and loam—in the centre and west of the Township. In the east, the soil is stony nd the aspect rougher especially along the courses of the Sydenham and Potawatamie Rivers. Along the upper course of the Pottawatamie River, there is considerable swamp land which furnishes cedar and other soft timbers. The Township is favorably situated for fruit and is one of the best agricultural districts in the county, hence, large quantities of fruit, grain and live stock are shipped. Kilsyth (pop. 100,) the only village of importance, has a saw mill and a pottery-ware manufacture.

> EUPHRASIA [pop. 3567, acreage 72,000] was surveyed in 1836 by Mr. Rankin. The Beaver River enters Euphrasia about the middle of its south line, crosses the Township in a north easterly direction and passes out near the north east corner forming a broad valley [called the Cuckoo or Queen's Valley,] with about a mile of slope on each side at the south, and widening to two or three miles as the river proceeds northward. The ridges on each side, which thus run almost parallel to the river are in places rocky and precipitous but in others the slope is gradual. At the north, the Western ridge turns in a curve westward towards Walters' Falls. The Rocky Saugeen passes in an irregular curve through the south western corner. The surface and soil west of the Beaver presents three distinct divisions: The northern part is hilly (in the N.W. a series of rocky bluffs extend with good productive clay soil. The central part is largely occupied with rough swamp land. The southern part is rolling land with soil gravelly loam. The cultivable parts in the Beaver Valley are good clay soil. The Cuckoo Valley, being sheltered from exposure by the ridges on each side is favorably situated for the production of fruit. [See under Collingwood]. Rocklyn [pop. 100] with a saw mill and Kimberley [pop. 125] with one flour, two saw and two shingle mills are the only important villages. Epping, Goring and Heathcote [in part] with saw mill in this Township are the other villages.

> EGREMONT—(pop. 8904, acreage 72,322,) was surveyed from 1846 to 1850 by Mr. Kerr. The surface of Egrement, along the north western and northern parts is hilly. The central part is generally level, sometimes flat and the

southern and eastern parts, rolling. The Township is well watered by the two southern branches of the Saugeen river, which are fed by many spring creeks making excellent grazing and farming land. "The soil is variable, at times sandy, occasionally gravelly, often a friable loam and sometimes though not often heavy clay." Holstein (pop 300,) a station on the G.T.R., the most important village, is on the Beatty Saugeen which furnishes power for flour and saw mills. Dromore (pop. 125,) with saw, shingle, feed and planing mills, a Broom handle factory, and an excellent Hall for public meetings, Yeovil and Orchardville (pop. 150) with flour and saw mills are the other villages. The products are generally those of the farm and mills.

GLENELG—(pop. 3318, acreage 68,300,) was surveyed by Mr. Dennis in 1850. The surface of Glenelg presents a somewhat rough appearance. The whole Township is hilly—the south east being rather rolling than hilly—with considerable wooded tracts in the northern parts. In the centre and south west, the soil is gravelly clay or clay loam in a good state of cultivation. Much of the soil is stony but on account of the numberous spring streams which flow through almost every hollow and valley, it makes excellent grazing land. The products are mainly timber, grain and stock. Traverston on the Rocky Saugeen, which furnishes power for flour and saw mills is the only village within the township. On its western side however are Durham and Dornoch, and on the eastern, Markdale and Priceville, all on the boundry line, All parts of the Township are this within easy reach of town or village.

HOLLAND—(pop. 3602, acreage 90,300) was surveyed in 1849 and '50 by Mr. Rankin. The Township of Holland is somewhat hilly with a generally rough, uneven and sometimes rocky surface. Some stretches of cedar swamp are found along the streams. In the central and southern parts the soil is stony and gravelly but in the north belt, some 3 or 4 miles in width, it is clay or loam and is usually productive and fertile. "The Township is well watered by many springs, some small lakes, and several mill streams, that, running in different directions, form the head waters or become tributary to the Big Head, Sydenham or Saugeen Rivers." Berkeley (pop. 150) and Holland Centre [pop. 200] on the Toronto Line and Chatsworth [pop. 600] on both sides of the Garafraxa Road where it is joined by the Toronto Line are important

ce

by

stations on the C.P.R., from which large quantities of poles, wood, lumber and the usual agricultural products are shipped. Chatsworth has a foundry, two tauneries, saw and planing mills and a weekly newspaper, The News. Walter's Fulls [pop. 300] on the east branch of the Big Head River which supplies excellent water power for four, saw and woollen mills is also a prosperous village. The falls are about 30 feet high. Massie and Strathaven, each with saw and flour mills are the other villages.

KEPPEL-[pop. 3774, acreage 87,535] was surveyed in 1855 by Mr. Ran-Several rocky ridges of considerable height extend through the eastern and northern parts of Keppel. These are in two main well-defined ranges or lines:-one, beginning at the south end near Owen Sound and extending northward along the west side of the Indian River until near its source, where the range breaks, crosses the river in a north easterly direction, then turns in a semicircular curve to the S.W. back to the east side of the river; the second, beginning in Sarawak and extending northward along the shore to Cape Commodore, thence westward with occasional breaks as far as Oxenden. The surface of the western part of the township is stony and in places swampy with good rolling land towards the N.W. In the N. and E., the land on the ridges is a series of table-lands, while below the ridges it is rolling and sloping. The soil in the N, and E, is a heavy clay and in the W, a sandy loam, Keprel has a number of small lakes many of which are drained by the Sable River [which see]. The most important of these is Shallow Lake near the South of the Township, Shallow Lake, is 9 miles from Owen Sound by the road, 3 from Hepworth and 21 from Park Head. It is 600 acres in extent and has been recently drained at a cost of about \$9000, so that it is now dry except during the spring and autumn freshets. The clay which forms the bed of the lake is in two layers, the upper shallow and lighter in color, being largely composed of carbonate of lime, the lower, a deeper and darker clay. By a proper mixture of these two clays Portland Cement of the very best quality is produced. Putty for window glass, fire proof paints, brick, tiles and other such articles are also manufactured from this lime deposit. The lake is owned by R. J. Doyle Esq., Owen Sound, through whose energy and perseverance, a company—the Owen Sound Portland Cement Company—was formed to develop this growing and profitable industry. A considerable village—Shallow Lake [pop. 200] with two saw mills has grown up around the Cement works.

meetother

The

e two

pring

e, at

lough

most

r for

and

-with south ration. which land. Rocky village rnoch,

沙水

'50 by nerally swamp soil is a clay attered ning in a Big Iolland h sides portant

The other villages are, Hepworth [pop. 500] on Sable River with saw and shingle mills; and a weekly newspaper, The fournal; Oxenden on the Stour River or Gleavon Creek with four and saw mills; North Keppel on Colpoy's Bay, a post of call for the Georgian Bay steamers and Kemble [pop. 100] a thriving village, 12 miles from Owen Sound.

NORMANBY-Toon, 5006, acreage 68,1991 was surveyed in 1841, 45 and '51 by John McDonald Esq. and David Gibson Esq. The south branch of the Sangeen River crosses the Township diagonally from Mount Forest to Hanover, and divides it into unequal parts, the N.E. being much the larger. This branch is joined S. of Hanover, by the Little or Beattie Saugeen which crosses the Township centrally from Orchardville, westwards. These rivers provide excellent drainage. The surface of the north and east is rather rough and uneven with many sandy or gravelly hills interspersed occasionally with swampy flats, some miles in extent. The central and south western parts are level or undulating land, 'lying handsomely," The prevailing soil in the level parts is clay, in excellent state of cultivation and very productive. The soil in the uneven parts is generally gravel or gravelly clay with occasional sandpatches of no very great extent. Two villages, Ayton (pop. 500) and Neustadt (pop. 650) lie wholly within the Township, and are stations on the G.B. and T. E. division G.T.R. Neustadt, on Meaux creek which supplies power, has flour, flax, saw and woollen mills; a foundry, tannery and brewery. Grain, fruit, live stock and the products of the mills are shipped. Ayton on the S. branch, Saugeen River which supplies power, has saw, shingle and planing mills, a stave factory and a weekly newspaper, The Advance. The flour mill which was burned some years ago is in course of rebuilding and when comoleted will be one of the best of its kind in the Province. Large quantities of dairy and creamery products are shipped in addition to the usual farm products commercial of carbaness of hime, the lower, a decisir and darker clas-

OSPENY, (ppp. 3314, acreage, 79,556; was surveyed in 1849 and '50 by C. Rankin Req., This Township is a high spland with the surface level except in the north east through which, spure, from the, 'Blue, Mountains' extend making, it rough and hilly. In the south is a large "Huckleberry March" in ones, which is the source of the main branch of the Sangeen River. "Springs abound in the Rownship; some of them magnificent fountain heads; making pools that never freeze, many gards across with hard bottoms of marly lime.

stone, and forming unit streams at since." Near the south best corner is to be found the highest land in the Western Peninsula of Ontario, actually measured. Some surveyors have made it 1248 feet above Georgian Bay. The soft is rich clay foam on a gravelly subsoil. The three or four concessions to the north are in parts very stony with some swamp land along the streams. The villages are Maxwell. Feversham Bedjeros, 'Varcham, McIntyre, Rob Roy and Singhampton (in part). Maxwell (pop. 150) near the Beaver River has a woollen mill. Feversham (pop. 150) on the Beaver River (which furnishes power) his flour, saw, and oatmeal mills. Warcham has saw and shingle, mills. Singhampton (pop. 300) on the County, Line is situated at the Mad River, which supplies power. It has four, saw, woollen and shingle mills.

PROTON-(p.p. 3297, acreage 81,182) was surveyed in 1850 by David Gibson Esq. The ranges along the Toronto Line were laid out in 1849 . The surface of Proton is almost an unbroken level largely covered with swampland, The land between the swamps is generally excellent with clay soil and hardwood timber. The "Hog's Back." a narrow snake-like ridge or hack-home. sometimes rising from 20 to 50 feet above the contiguous level, runs irregularly from the north to the south of the Township, two to four miles from the western boundary. This furnishes abundance of good gravel for the roads within reach. Preton requires large expenditures for drainage, but when once properly drained, it promises to be one of the hest Townships in the Province. The roads have of late years vastly improved and are already among the best in the County except in Spring and Fall. Wheat is not much grown but the yield of other grains is abundant. Large supplies of telegraph poles and such light timbers are still produced annually. The S. branch of the Saugeen drains the south west; the main branch the north, and the Grand River which passes through the corner of the Township, the south east. The only villages are Cedarville (pop. 150), on the south branch of the Saugeen with saw, feed and shingle mills, and Hopeville (pop. 100) with feed and shingle mills, nearer the centre of the Township. evirtual flow as nor hate willovere at free ort; a social flame to review burg

SARAWAK—(pop. 1201: acreage 10,518) was surveyed in 1857 by C. Rankin Esq. Sarawak (fermerly the Newash Reserve), one of the smallest Tawnships in the Province, is favorably situated on the western shore of Owen Sound Bay. The ridge of high land running from the couth of Keppel extends into Sarawak and continues, with some breaks, northwards at a short distance

santities
tal farm
50 by C.
except in
nd makh" in or

making

rly lime

w and

Stour

Dolpov's

1001

tollen

45 and

mch of

to Han-

. This

CTOSSES

provide

gh and

y with

arts are

he level

e soil in

d sand-

leustadt

R. and

ver. has

Grain.

1 the S.

planing

our mil

en com-

from the shore. The soil is fairly good, though in some places rather stony for easy cultivation. Indian River rises in Bass Lake, Keppel, and flows S.E. diagonally through the Township, to O S. Bay, about 4 miles from the Town. Sarawak has two villages—Brooke and Presqu' Isle. Brooke (pop. 750) at the south end, 1½ miles from O.S., contains saw, planing and flour mills. Presqu' Isle (pop. 100) at the extreme north is a beautiful summer resort and a port of call for steamers trading in Georgian Bay. The Pottswatamie River forms the boundary line between Sarawak and Owen Sound.

ST. VINCENT-(pop. 3494, acreage 63,388) was surveyed in 1833 by Charles Rankin Esq. The surface is generally rolling with sometimes long and steep grades. A range of hills running E. and W. across the Township. south of Meaford; a second range, running N. and S. along the boundary between St. Vincent and Sydenham; and a third short range (Hog's Back) in the extreme north running E. and W. along Georgian Bay are the principal uplands in the Township. Near Cape Rich is Mountain Lake, a favorite summer resort. The only river of importance is the Big Head which passes through the Township in a N. E. direction to Georgian Bay at Meaford. In the south end the soil is clay loam and very productive; in the north heavy clay with some loam, not so productive ; in the central parts lighter clay with occasional sand levels abounds. Along the shore there are considerable stretches of stony land. The villages are Bayview, Griersville and Centreville but they are small and of little importance. The climate, owing to proximity to the Bay, is moderate and therefore favorable for the growth of fruit, of which large quantities are other grains is absorbert. Larger supplies of telegraph reles and such betrogen

SULLIVAN—(pop. 3423, acreage 73,100) was surveyed in 1844, Charles Rankin Esq., laying out the northern part, and J. S. Dennis Esq., the southern part. The north western half of Sullivan is undulating rather than hilly; the soil, a good clay sufficiently friable for easy cultivation and average production. The south east half is rougher and more hilly, broken by cedar swamps and several small lakes; the soil is gravelly and not so well cultivated except in a few sections near Chatsworth where some of the best farms in Sullivan are to be found. The Township is well watered by three rivers; the Suble in the west, the Sydenham in the east and the N. branch of the Saugeon in the south. The villages are Desbero', Mooresburg, Keady, Peabody, Chatsworth (in part) and Williamsford [in part]. Desbero' (pop. 150) has flour, saw, planing and

shingle mills. \ 'lliamsford [pop. 300] on the Garafraxa Road, has flour, saw and woollen mills. Mooresburg [pop. 100] has saw and shingle mills.

SYDENHAM-[pop. 3903, acreage 73,268] was surveyed by Chas. Rankin Esq., in 1842 and '43. The surface of Sydenham presents considerable inequality. "A high upland separates Sydenham and St. Vincent; and the Township is traversed in its central part by a couple of rocky ridges [and a streak of rocky land belonging to each | running N. E. and S. W." Between these ridges, the surface is undulating and in places hilly. The soil along the Bay Shore, along the Lake Shore Road and in the Irish Block is clay loam and well adapted for agricultural purposes. South of the gravel road the most productive parts are about Bognor and Hoath Head. The other parts of the Township are rocky or stony and are hence less productive. The southern part is drained by the Big Head River and its branches and the northern by several small streams flowing into Georgian Bay. The chief villages are Woodford (pop. 100) with saw and flour mills; Bognor (pop. 200) with flour, saw and shingle mills: Annan (pop. 100) with flour mill; Leith with shingle, saw and flour mills and Hoath Head with a saw mill. There are several other smaller villages. Agricultural products, chiefly hay, stock and grain are the principal articles of export.

These sixteen Townships, four Towns and two Villages comprising the County of Grey aggregate altogether over 1,000,000 acres of land, thus forming one of the largest organized counties in the Province,

The County is at present represented by six Members of Parliament three in the Provincial Legislature and three in the Federal or Dominion Parliament.

The Electoral divisions for the two Houses are as follows:-

FEDERAL—North Grey, comprising the Townships of Derby, Holland, Keppel, Sarawak, Sullivan and Sydenham and the Town of Owen Sound; East Grey, comprising the Townships of Collingwood, Euphrasia, Melancthon (in Dufferin Co.), Osprey, Proton and St. Vincent, the Towns of Meaford and Thornbury and the villages of Dundalk and Shelburne (out of Melancthon); South Grey, comprising the Townships of Artemesia, Bentinck, Egrement, Glenelg and Normanby, the Town of Durham and the Village of Markdale.

The census of 1891 gives the total population of these as follows:—North Grey, 23,672; East Grey, 26,344; South Grey, 16,607.

26341

ony for

S.E.

Town.

at the

resqu'

port of

forms

333 by

s long

nship.

try be-

in the

plands

ner re-

gh the

th end

h some

d sand

r land.

Il and

derate

es are

harles

uthern

y; the

roduc-

wamps

except

an are

in the

south.

n part)

ng and

253-

23672

PROVINCIAL-North Grey, comprising the Townships of Keppel, Sarawak. Derby, Sydenham, St. Vincent, and the Towns of Owen Sound and Meaford : Centre Grey, comprising the Townships of Collingwood, Osprey, Artemesia, Euphrasia, Holland and Sullivan, the Town of Thornbury and the Village of Markdale; South Grey comprising the Townships of Proton, Egremont, Normanby, Glenelg and Bentinck, the Town of Durham and the Village of Dundalk. of rocky land belowering to each require N. R. and S. W.

has med with a should delta out in the beat more what one much sound they been did have levery wit to differ I season a familiation of hat, the flew

Bears trained to professor and how the trained of the part of the Health and the Control backers W and control to the Said and a state of the said was to the same of obsolve from were curry thin that meet magnetic calling book had were the book with the case the control of the mill; tells with ablay a saw and their mills and Houth Hoad with a saw mill. There are sound other smaller villages:

allid Sounds of loss southleban seasons and southle

As neutring products, bloody hay, was it and grain are the inflatinal articles Local Courts. bese sixteen Townships.

nd two Villages comprising the

uod1 : (40

finoi

skine

Besides the County Court, Surrogate Court and Court of General Sessions, the meetings of which are held in the County town, meetings of the Division Court are held at the following places in the County :thruk in the Provincial Landdatara and three in the Polend in Provincian

Where Court held.	Name and P. O. Address of Clerk, property of the contract of t
OWEN SOUND	Benjamin Allen, Owen Sound.
DURHAM TO SHIP THE	David Jackson, Durham.
MEAFORD WOT AGE	Thomas Plunkett, Meaford.
THORNBURY	Thomas J. Rorke, Heathcote.
DUNDALK FLESHERTON }	Abram S. Vandusen, Flesherton, John McDonald, Chateworth.
HANOVER	Duncan Campbell, Hanover,
MARKDALE 768-91	Richard L. Stephen, Markdale.

Mode of Accountment of Various other Officers.

with the of the Capitality States of

eaford; emesia, illage of it, Norllage of

door to

Anni Ok

al Ses-

of the

Santh C

11.7

Gran 2

remark[1] seturoperate symbology but some office of some soft and another country officials.

The following is a list of the officials of the County for 1895. Of these all except the Warden and County Auditors may be called permanent officers, for they are appointed during good behavior or "during pleasure." The Warden and Co. Auditors are appointed Annually.

The Warden, Co. Treasurer, Co. Clerk, Co. Auditors and Public School Inspectors (see page 6) are appointed by the County Council; the Judges by the Governor-General of Canada acting under the advice of the Dominion Government; the Governor or Keeper of the gaol by the Sheriff subject to the approval of the Lieutenant-Governor of Ontario, and the other officers by the Lieutenant-Governor under the advice of the Provincial Government.

old moves the description of the the three three

Soul WARDEN, soul saffed ad local George Binnie Esq. 110 and the office and CO. TREASURER, A Salome S. J. Parker Esq. Co. CLERK, toeles stand out John Rutherford Esq. ed thes next si introles asold Robert Edgar Esq. Co. Auditors, shell ad a Thos Hanbury Esques off if steteeles nost a SENIOR CO. JUDGE. John Creasor Esq. Coustables are of JUNIOR CO. JUDGE. D. Morrison Esq. mode of accountness, John Miller Esq. KEEPER OF THE GAOL, Charles H. Moore Esq. SHERTER! Lestalogue seldatero! of the Peace at any CO. COURT CLERK. George Inglis Esq. sland, such appointmen Co. CROWN ATTORNEY. A. G. McKay Esq. patnings of avalous CLERK OF THE PEACE, Wm. Armstrong Esq., has add you're smit REGISTRAR N. GREY, Thomas. McKnight Esq. REGISTRAR S. GREY, Thomas Lauder Esq. 10 2001 and bar

Mode of Appointment of Various other Officers.

Justices of the Peace, Police and Stipendiary Magistrates, Division Court Clerks, Bailiffs and Provincial Constables are appointed by the Lieutenant-Governor in Council.

One or more Coroners in and for every County, City and Town in the Province of Ontario and for any provisional district or County, or for any portion of the territory of Ontario, may be appointed by the Lieutenant-Governor whenever he thinks fit.

Jurors for service at the several sessions of the Courts during the ensuing year are selected by two Committees or Boards as follows:—First, a body of men, known as "County Selectors," and composed of the Judge or Judges, the Mayor of a city if any in the county, the Warden, the Treasurer, the Sheriff or in his absence the Deputy Sheriff shall meet annually on the 15th day of September for the purpose of determining the number of Jurors both Grand and Petit and for the High Court and Inferior Courts respectively, to be returned for each Municipality in such county.

Secondly, Another body of men composed of the Mayor or Reeve, the city, town, village or township Clerk, and the Assessor or Assessors shall assemble annually on the 10th day of October, to select by ballot from the list of those qualified as shown by the Voter's Lists, the number of Jurors both Grand and Petit required for the respective courts by the County Selectors.

An alphabetical list of the names of those selected is then sent by the Selectors in the several municipalities to the Clerk of the Peace for the county.

Constables are of four classes or kinds here distinguished according to mode of appointment.

1. County High Constables and Co. Constables appointed by the Justices of the Peace at any sitting or adjourned sitting of the Court of General Sessions, such appointment to continue at least for one year, and from year to year unless the appointee claims exemption in which case he shall be released at any time after the end of the first year. These Constables may also be appointed by County Judges subject to notification by the Judge to the Clerk of the Peace and by the Clerk of the Peace to the Court of General Sessions.

Division Lieuten-

rs.

he Provortion of or when-

body of lges, the e Sheriff h day of h Grand to be re-

the city, assemble of those rand and

by the for the

rding to

Justices eral Seser to year ed at any appointed he Peace

REN

 Temporary Constables, appointed by a county or district Police Magistrate, to hold office for not more than thirty days, and subject to immediate notification to the Provincial Secretary—the appointment may be revoked by the Magistrate or Provincial Secretary within the thirty days.

3. Provincial Constables, appointed by the Lieutenant-Governor, either permanently or for such a period as he may think fit, such constables to have authority to act in any part of the Province. The Lieutenant-Governor may also appoint Constables for any unorganised territory in the Province.

4. Special Constables appointed by any two or more Justices of the Peace, for any emergency that may arise, to hold office for such time as to the said Justices seems necessary for the preservation of the public peace or for the protection of the inhabitants and the security of property in such territory or place during such emergency.

All members of the House of Commons and of the Legislative Assembly are elected directly by the people by ballot. Members of Municipal Councils, viz: Mayors and Aldermen in Cities; Mayors, Reeves and Councillors in Towns; and Reeves and Councillors in Villages and Townships are elected annually in the same way. Deputy Reeves are sometimes elected as such directly by the people and sometimes by the Councils of which they are members. The other Municipal officers are the Clerk, the Treasurer, the Auditors, the Assessor, and the Collector. These are appointed by the Councils,—Clerks and Treasurers during the pleasure of the Council, Auditors, Assessors and Collectors annually.



a. Itali per are Constables, appointed by a nontry or district Pulse Wage.

Table of Distances.



The following table showing the distance of each place named from Owen Sound, the County Town, may be found useful. Only approximate accuracy is claimed for it, but it is believed that most of the distances are correct to within a mile. The distance given is along the nearest open road, not "as the crow flies," nor that given in Railway Folders. For ease of reference the places are given alphabetically.

Place	Miles.	Place Mil	08.
Allanford	12	Lamlash	32
Allan Park		Lauriston	
Annan lack des M. Sa		Leith	7
Ayton		Louise	28
Berkeley			26
Bognor	16	Maxwell	39
Brookholm	111	Meaford	19
Cedarville	1. disp. 51 000	Mooresburg	
Chatsworth		McIntyre	15
Clarksburg	28	Neustadt	
Desboro'		North Keppel	18
Dornoch	19 adi	North Keppel Orchard.	36
Dromore		Oxenden	18
Dundalk		Priceville	
Durham		Proton Station	38
Elmwood	33	Presqu'Isle	9
Eugenia		Ravenna	34
Feversham	42	Rob Roy	15
Flesherton	30	Rocklyn	28
Hanover		Shallow Lake	9
Heathcote		Strathaven	16
Holland Centre		Thornbury	27
Holstein		Traverston	28
Hopeville	43	Walter's Falls	20
Keady		Wareham	10
Kemble		Williamsford	14
Kilsyth		Woodford	
Kimberley		grant at the bear supporting to the later.	

uı aı

sh an

Est. 50. Prory Lives of xibneqqA. a samble for Five York Inc.

the day of the Retern of the Write Amelicancy the House, walfeet in his words

The Constitution of both Houses of Parliament, Federal and Provincial, is set forth in the British North America Act, 1867, a copy of which should be in the hands of every teacher. Sections, 91, 92 and 93, which specify the powers of the Federal Parliament and the Provincial Legislatures respectively should be carefully noted and at least some of the more important taught in every school. A few Sections are here given for the benefit of those who have not a copy of the Act.

n Owen

tracy is

within

ie crow

places

Miles.

...32

....25

....18

....38

....16

27

....20

....40

....14

....10

Sec. 9. The Executive Government and Authority of and over Canada is hereby declared to continue and be vested in the Queen.

Sec. 15. The Command-in-Chief of the Land and Naval Militia, and of all Naval and Military Forces, of and in Canada, is hereby declared to continue and be vested in the Queen.

Sec. 17. There shall be One Parliament for Canada, consisting of the Queen, an Upper House styled the Senate, and the House of Commons.

The Governor-General is appointed by, and is the representative of the Queen The Senate shall consist of Seventy-two Members, and not more than Seventy-eight (Sec. 28) who shall be styled Senators, and who shall, subject to certain provisions, hold their places in the Senate for life (Sec. 29). Senators are appointed by the Governor-General in the Queen's name, by Instrument under the Great Seal of Canada (Sec. 24).

Sec. 34. The Governor-General may from Time to Time, by Instrument under the Great Seal of Canada, appoint a Senator to be Speaker of the Senate, and may remove him and appoint another in his stead.

Sec. 37. The House of Commons shall, subject to the Provisions of this Act; consist of One hundred and eighty-one Members, of whom Eighty-two shall be elected for Ontario, Sixty-five for Quebec, Nineteen for Nova Scotia, and Fifteen for New Brunswick.

The Governor-General shall summon and call together the House of Commons (Sec. 38).

The House of Commons, on its first assembling after a General Election, shall elect one of its Members to be Speaker, who shall preside at all its meet-

ings (Sec. 44 and 46).

Sec. 50. Every House of Commons shall continue for Five Years from the day of the Return of the Writs for choosing the House (subject to be sooner dissolved by the Governor-General) and no longer.

There shall be a readjustment of the Members of the House, after the completion of each decennial Census (the last in 1891), to take effect at the termination of the then existing Parliament. In making such readjustment, the two following Rules (Sec. 51) mainly govern:—

- 1. Quebec shall have the fixed Number of Sixty-five Members ;
- 2 There shall be assigned to each of the other Provinces such a number of Members as will bear the same Proportion to the Number of its Population (ascertained at such Ceusus) as the Number Sixty-five bears to the Number of the Population of Quebec (so ascertained).

Sec. 58. For each Province there shall be an Officer, styled the Lieutenant-Governor, appointed by the Governor-General in Council by Instrument under the Great Seal of Canada.

A Lieutenant-Governor holds office for five years except for cause when he is removable by the Governor-General in Council (Sec. 59).

Sec. 60. The Salaries of the Lieutenant-Governors shall be fixed and provided by the Parliament of Canada.

Sec. 69. There shall be a Legislature for Ontario, consisting of the Lieutenant-Governor and of One House, styled the Legislative Assembly of Ontario.

By Sections ?7 and 70, the Legislative Assembly of Ontario was composed of eighty-two members. By the last Revised Statutes of Ontario (1887) the number of Electoral Districts was made eighty-eight, eighty-seven of which returned one member each and the eighty-eighth, Toronto, returned three Members, making in all at present ninety members.

Every Legislative Assembly of Ontario shall continue for four years (subject to dissolution by the Lieutenant-Governor) and no longer (Sec. 85),

Sec. 96. The Governor-General shall appoint the Judges of the Superior, District and County Courts in each Province, except those of the Courts of Probate in Nova Scotia and New Brunswick.

Sec. 99. The Judges of the Superior Courts shall hold office during good

ears from

after the feet at the djustment,

WATE .

h a number Population Number of

d the Lieu-Instrument

t for cause

ixed and pro-

of the Lieuly of Ontario. vas composed io (1887) the on of which d three Mem-

ur years (subc. 85). the Superior, the Courts of

e during good

behavior, but shall be removed by the Governor-General on address of the Senate and House of Commons.

The following extract from Bourinot's Constutional History of Canada, p. 172, emphasizes a fact of supreme importance to every true Canadian. "The independence of the judiciary has been for very many years recognized in Canada, as one of the fundamental principles necessary to the conservation of public liberty. The judges are not dependent on the mere will of the executive in any essential respect, nor on the caprice of the people of a province for their nomination and retention in office, as in many of the states of the American republic. Their tenure is as assured in Canada as in England, and their salaries are not voted annually, but are charged permanently upon the civil list. In case it is necessary to provide a salary, or increase of salary, for a judge, the proper course is for the government to proceed by bill."

behavior, but shall be removed by the Governor-General on address of the Senate and House of Commons.

The following extract from Bourinet's Constituonal History of Canadia, y. 172, emphasizes a fact of supreme importance to every true Canadian, without andependence of the judiciary has been for very many years recognized in Canada, as one of the fundamental principles necessary to the conservation of public liberty. The judges are undependent on the ners will of the executive in any essential respect, nor on the caprice of the people of a province for their nomination and retention in office, as in many of the states of the American republic. Their tennes is as assured in Canada as in England, and their arbaries are not voted annually, but are charged permanently upon the civil list. In case it is necessary to provide a salary or increase of salary, for a judge the proper classes is for the government to proceed by bill."

Bullion and Committee Committee Committee (Committee Committee Com

The second transfer and the second se

Together the comment and the comment of the first of the comment o

Tours, containing sound on an artificiant of the artificiant working for from again that of

Paris Die Christian der Sant Sant State State State der Sant State State

But, 89. The author of the Coperator Coperation State of the Carter pro-

Index

behavior,
Sonate an
Phe 1
The 1
Tre, cmpl
172, cmpl
Canada, s
public time
nominatio
aries are p
In case it
In case it
line proper

TRANSPORTER OF THE PROPERTY OF	Page.	Page,
Adamstown,	13	Courts, Local, 22
Alsfeldt,	10	C. P. Railway,
Altitude of County,	2, 19	Craigleith, 14
Annan.	21	Crown Attorney, 23
Appendix,	27	Cuckoo Valley, 15
Appointment of Officers,	24, 25	Derby, 15
Artemesia,	13	Desboro, 20
Attorney, Co.,	23	Distances, Table of, 26
Auditors, Co.,	23	Division Courts, 22
Aux Sable River,	8	Dornoch. 16
Ayton	18	Dromore, 16
Badjeros,	19	Dufferin. 4
Bailiffs.	24	Dundalk, 12
Bass Lake,	8	Durham, 12
Bay Shore,	21	Durham Br. G. T. R., 10
Bay View,	20	Durham Road, 5
Beatty Saugeen,	7	Educational, 6
Beaver River,	7	Egremont, 15
Beaver Valley,	14	Electoral Divisions, 21
Bentinck,	13	Elmwood, 14
Berkeley,	16	Epping, 15
Big Head River,	8	Eugenia, 13
Blue Mountains,	14	Eugenia, Falls, 8
Bognor,	21	Euphrasia, 15
Boundaries,	fi	Federal Districts, 21
Bourinot Dr., Extract from,	29	Federal Parliament, 21
Boyne River,	13	Feversham, 19
British N. A. Act,	27	
Brooke,	20	Flesherton, 13 Flesherton Station, 13
Cape Rich,	20	
Cedarville,	19	Gaoler, 23
Centreville,	20	Garafraxa, 2, 4
Chatsworth,	16	General Sessions, 22
		Georgian Bay & Lake Erie Ry., 10
Clarksburg,	14	Georgian Bay & Wellington Ry., 10
Clerk, County,	23	Gleason Creek, 18
Clerk, Co. Court,	23	Glenelg, 16
Clerk of Peace,	23	Goring, 15 Grand Trunk Ry., 10
Clerks, Division Court,	22	Grand Trunk Ry., 10
Collegiate Institute,	6	Grand River, 2, 19
Collingwood,	14	Gravel Roads, 4
Colpoy's Bay,	18	Griersville, 20
Commodore, Care,	17	Hanover, 13
Commons, Members of,	25	Hay vard's Falls, 7
Constables,	24, 25	Heathcote, 14, 15
Coroners,	24	Hepworth, 18
County Buildings,	3	Hesse, 3
County Court,	22	High Schools, 6
County Officials,	23	History, Early, 3

INDEX, -CONTINUED.

	Page.		Page.
Hoath Head,	22	Officials, County,	22
Hog's Back,	19, 20	Orchardville,	16
Holland,	16	Osprey.	18
Holland Centre,	16	Owen Sound	10
Holstein,	16	Br. C. P. R.,	about 19
Home District,	3	Br. G. T. R.,	10
Hopeville,	19	Oxenden,	18
Houses of Parliament,	21, 27	Park Head,	10, 17
Huckleberry Marsh,	18	Parliament, Members of,	21
Indian River,	3, 14, 20	Peabody,	20
Inglis' Falls,	8	Peace, Clerk of,	23
Inspectoral Divisions,	HIDOTERIA 6	Physical Features,	ded xale.
Irish Block,	21	Police Magistrates,	24
Judges,	23	Police Villages,	10
Jurors,	24	Portland Cement,	17
Justices of Peace,	. 24	Position of Co.,	ad sead
Keady,	20	Pottawatamie R.,	9
Kemble,	18	Presqu' Isle,	20
Keppel,	17	Pretty R.,	9
Kilsyth.	15	Priceville,	13
Kimberley,	15	Proton.	19
Knechtel Furniture Co.,	13	Provisional Council,	3
Lake Shore Road,	Butter of 2	Provincial Legislature,	28
Legislature, Provincial,	21	Provincial Ridings,	22
Leith,	21	Queen's Valley,	14
Local Courts.	22	Railways,	Journa 9
Luneburg.	B deral	Ravenna,	14
Mad River,	latain 9	Registrars,	23
Magistrates,	24	Registry Office,	12
Markdale,	12		20
Massie,	17	Rich, Cape, Rivers,	, ozloca fi
Maxwell,	19	Rob Roy,	19 19
Meaford.	ii	Rocklyn,	1212-1015
Malanethon.	is made 12	Rocky Saugeen,	7, 15
Members of Parliament,	21	Sable R.,	wedland
Mooresburg,	20	Sarawak,	19
Mountain Lake,	20		2, 7
Municipalities,	10	Saugeen R.,	
Municipal Officers,	23, 25	Scenery, Selectors of Jurors,	24
Nassau,	3	Settlement of Co.,	24
Neustadt,	18		17
Newash Reserve,	3, 19	Shallow Lake,	
Normanby,	18	Sheriff,	23
Northern Business College,	18 7011 A 6	Singhampton,	19
Northern Railway,	annya G	Stipendiary Magistrates,	24
	isdination i	Stour R.,	delen 18
North Konnel	18	Stratford & Huron Ry.,	10
North Keppel,	THE REAL PROPERTY AND ADDRESS.	St. Vincent,	20
Nottawa,	9	Strathaven,	17
Nottawasaga R.,	2, 14	Sullivan,	20
Officials, Appointment of,	23, 25	Surface of Co.,	1

INDEX -CONCLUDED.

24 10

20

9 14

12

19

15 7, 15

8

24

18

10

20

A Maleki

direct

tes,

ty., Athorno

Himtl grant

Cantily Court,

define collen

and delem

gradada 19 2,7 but Pega 24 poragnillo 23 19

10,

Will Middle

	Page.	the we will be the true to the tenth of	Page.
Surveys, early,	2	Vail's Point,	1
Surrogate Court,	22	Villages,	12
Sydenham,	21	Walter's Falls,	17
Table of Distances;	26	Warden,	23
Thornbury,	12	Wardens, List of,	4
Toronto Grey & Bruce Ry.,		Wareham,	19
Toronto Line.	9 5	Waterloo District,	3
Towns,	10	Wiarton Br. G. T. R.,	10
Townships,	13	Williamsford,	20, 21
Townships, List of,		Williams' Lake,	8
Traverston,	0 88 4	Woodford,	21
Treasurer, Co.,	23	Yeovil,	16

South ANTEN AVOIDUDE IN CAREEU SCHOOL IN SHOOTER where the representations of the building to the second



seen in the school room Mounted by expert merbanies

subsected for grante care being shift that they refree greats are

World in Homispheres, size 6 tees of in \$ 6 fb. ; Enceye Listerage between group to second the British have

desirés. Torono, anie, Alres, America, Morra America Conta Marci, a sise Diaz 47 inches, frinçai saus, amo Conta filma, ani est en l'écten Sentes, sua Diagrafia a fron the contended to their he evants doors and more englished

Charles The Sound Sonial Assessed Assessed

MARIUFACTURERS ANDIM.

GUA JADIMSHO TO ENSTRUM IL PHYSICAL ASPANATOR

EXECUTE OF WHATEST A THE THE PERSON OF

MUNITER FOR CATALOGUE,

THE MAP AND SCHOOL SUPPLY C2. L'T'D, 31 King St. East, Toronto, Ont.

* Established 1880.

Publishers of CANADIAN SERIES of SCHOOL WALL MAPS.

HE MAPS of this series are beautifully colored and revised to date. Towns and natural features have each a special character of lettering. Hills are printed in different color from outline, giving greater clearness. Coast lines are bold so as to be easily seen in the school room. Mounted by expert mechanics on strong cotton with roller and moulding. The series consists of Dominion of Canada, size 5 feet x 9 feet; World in Hemispheres, size 6 feet 6 in. x 9 ft.; Eastern and Western Hemispheres of above mounted separately if desired. Europe, Asia, Africa, America, North America, South America, size 56 x 47 inches. British Isles, size 5 ft. 6 in. x 4 ft. 4 in. United States, size 5 ft. 5 in. x 4 ft.

Most complete stock always on hand of Astronomical, Classical. Physical, Scriptural, Ancient, Botanical, Philosophical and Physiological Charts and Maps.

CANADIAN - SERIES - GLOBES.

General School Supplies at Lowest Prices.

MANUFACTURERS AND IM-PORTERS OF CHEMICAL AND PHYSICAL APPARATUS, &c.

WRITE FOR CATALOGUE.

MAPS.

lave are ving sily nics eries Bet: tern y if rica. size 4 ft.

and

ical, hil-

BES.

AND IM-CAL AND S, &c.

To Attend The

OWEN SOUND, ONT.,

If You Desire to get A Good Business Education.

Hundreds of young men and women have taken a business course during the past ten years who are now successful in business or filling lucrative positions. The business course of study is by far the most thorough and complete in Canada, There is as much in a junior department as in the entire course of many of the so-called business colleges. Our short hand course is thorough and complete.

Send for a copy of the Annual Annoucement containing full particulars. It is sent free to any address,

C. A. FLEMING,

PRINCIPAL.

R AGNEW. MEAFORD.



JEWELLER, STATIONER FANCY GOODS. LAND, LOAN AND INS. AGENT. CONVEYANCING.

ALWAYS ON HAND A LARGE SUPPLY OF SCHOOL BOOKS AND SCHOOL SUPPLIES.

Teachers and School Officers will find it Profitable to Call Before Purchasing Elsewhere.

MARRIAGE LICENSES, MONEY TO LOAN,

LOCAL MANAGER BELL TELEPHONE Co.

PRICES RIGHT.

Remember The Place

AGNEW'S BOOK

MEAFORD.

Jeachers! Jrustees!!



Whether you do or not, send to this office for a sample of these aids to efficiency and progress. They are the thermometers of the school. We have supplied Durham Chatsworth, Orchardville and other schools.

SCHOOL OR PRIVATE STATIONERY

Supplied in Blank or Printed. Teachers' Agreements 6c, per pair at the

The Grey Review

PAPER, PUBLISHED IN

CHAS. RAMAGE, Prop.



Economy, 1 Ontario Mutual Life | Equity,

Established 1870.

Head Office: WATERLOO, ONT.
Dominion Deposit, \$100,000.

Assurance in Force Jan. 1st, 1895	\$18,767,698
New Assurances written in 1894	2,881,854
Cash Income for 1894	659,989
Cash Income for 1894 Reserve for Security of Policy-holders. Dec. 31, '94	2,566,560
Assets, December 31, 1894.	2,865,560
Surplus over all Liabilities, December 31, 1894	277,747

The 20-Year SURVIVORSHIP DISTRIBUTION POLICY now offered embraces the newest features and is the best form of Protection and Investment money can buy. It has no equal. Guaranteed values, attractive options and liberal conditions.

SPECIAL FEATURES

Cash and Paid-up Values guaranteed on each Policy.
 All dividends belong to and are paid to Policy holders only.
 No restriction on travel, residence or occupation.
 Death claims paid at once on completion of claim papers.

Stability, 1. E, Bewman, Wm. Hendry, W.H. Riddel, Progress

HIGH SCHOOL PUPILS &

THE PAY YOU TO DEAL AT-

Ireland's Book Store
OWEN SOUND.

Always a full Stock of up-to-date Texts and Supplies kept, and

TRUSTEES & TEACHERS

Should remember that for Maps, Globes, Chalk, Foolscap, Ink, Pencils, Chalk Erasers, and Public School Supplies of all kinds IRELAND LEADS THE VAN with The Best Goods and Lowest Prices.

ALL CONCERNED TAKE NOTE WE SELL BOOKS, STATIONERY, FANCY GOODS, SPORTING GOODS, WALL PAPER, WINDOW SHADES, ECYS' WAGONS, BABY CARRIAGES 4C. AT CLOSEST PRICES.

W. K. IRELAND & Co.

NEXT DOOR TO BANK OF HAMILTON, OWEN SOUND.

to efficiency Ve have sup-

RY

pair at the

·UBLISHED IN

M, ONT.

URNITURE URNOT STON. ONT

The Public School

Drawing Manual

A COMPLETE QUIDE TO SELF-INSTRUCTION IN DRAWING,

By Dr. J. H. McFaul

PRICE 50 CENTS.

Invaluable to Teachers attending Model Schools, Normal Schools, Art Schools, and the School of Pedagogy, both in the preparation of Drawing for the Class-Room and for their

FINAL EXAMINATION.

This Manual supplies a long felt want to those engaged in TEACHING DRAWING.

A most helpful work to pupils in High Schools, Private Schools and the senior department of Public Schools.

THE MANUAL IS DIVIDED INTO TWO PARTS.

PART 1.—Contains the definitions of terms employed, and full explanations supplemented with nineteen illustrative charts (white on black) for teaching drawing, (a) to dictation, (b) from printed copies, (c) geometric design by analysis and synthesis, (d) conventionalization of plant forms and their application in practical design, (e) construction, or working drawings, pattern making etc., (f) shading, (h) a great variety of examination problems in the different department of drawing—types of those given for several years to pupils in the Public and High Schools, Art Schools, Model and Normal Schools in the Province of Ontario.

PART II.—Contains (a) the drawing exercises in each of the six books of the Public School Drawing Course in the form of problems, with their dictation and hints as to the successive stages in drawing them, (b) suggestive problems to be drawing alternate fields on each page of the drawing book, or on the black board, or on blank paper, at the option of the teacher.

THE CANADA PUBLISHING CO., LIMITED.

9 WELLINGTON ST. WEST, TORONTO.

Ci

Schools, preeir

hist one has

ed in

senior de-

xplanations. ching draw-reis and syn-in practical iding, (h) a of drawing— Schools, Art

ooks of the ctation and olems to be ck board, or

IMITED TORONTO.

To the state of th LIST OF BOOKS Published By The

Or of which they secure Special Editions. Prices Subject to Change without notice.

- ARMSTRONG'S ARITHMETICAL PROB-LEMS.—For use in senior classes.
 7th Edition
- BOOK-REEPING BLANK No. 7, for Public School Leaving Examination. prepared under the direction of J. A. Wismer, B.A.
- Book-REEPING BLANK No. 8.—For Primary, Examination and Part 1.
 Commercial Diploma Course with notes. Prepared under the direction of J. A. Wismer B.A.
- Bourinot's How Canada is Govern-ED,—Cloth 100
- CHAMBERLAIN'S CANADIAN BIRDS. Illustrated-An account of a number of the Common Birds of Eastern Canada, their plumage,neste,eggs habits, etc., by Montague Cham-berlain. Boards
- COPY BOOK OF BUSINESS FORMS AND ACCOUNTS.—No. 1. For Senior 3rd and Junior 4th Book Classes. By McAllister, Clare & Slater.
- COPY BOOK OF BUSINESS FORMS AND ACCOUNTS. No. 2.—For 4th class and Entrance to Collegiate Insti tutes and High Schools. By Mc-ALLISTER & CLARE
- COPY BOOK OF BUSINESS FORMS AND Accounts. No 3--With Forms of Cheques, Drafte, Bills of Exchange etc., in tint. For Collegiste Inst-itutes and High Schools. By Mc-Allister, Clare and Slater.
- CUTHBERT'S EXERCISES IN ARITHMET-IC Part 1, 25c, part 2, 35c. Ans's to problems contained in Parts 1 and 2 of Cuthbert's Exercises 6
- FLETCHER'S BUSINESS BLANKS FOR COMMERCIAL CLASSES.

- GRADUATED EXERCISES .- For Grammatical Analysis and parsing, by J. A. Freeman, B.A. 90 23
- MARTIN's Simple Rules in Arithmetic For use in 2nd Book Classes 0 10
- MARTIN's Student's History Notes. 0 15 MERCHANT'S Botanical Note Book.— New Edition, illustrated, Contain-ing blanks for description of plants, leaves and flowers
- Moir's Map Geography.—Containing 12 coloured Maps 0 26 Moir's British History Notes 0 15
- Public School Speller and Word Rook.—Enlarged Edition. Part IV. contains Latin and roots. By G. W. Johnston
- SMITH'S LANGUAGE EXERCISES.—For pupils in 1st, 2nd, and 3rd Book Classes.
- Stories From Canadian History.— Some of which are based upon Stories of New France, by Miss Machar and T. G. Marquis. The volume contains 17 stories from Cartier to Tecumseh. Edited by T. G. Marquis, M.A. Boards,
- Strang's Exercises In False Syntax and other forms of Bad English. By H. I. Strang, B. A.
- Strang's Practical Exercises in Eng-lish Composition 0 25
- White's Practical Problems in Arith-metic.—For Istand and 3rd classes New Edition. Cloth,
- White's Progressive Problems in Arithmetic.—For Fourth class and Entrance candidates.

Can be obtained from all Booksellers or upon receipt of Price, from

The Gopp Clark Co. L'd., Toronto.

SCHOOL BOOKS A full Stock, Includ-

ing Liquid Slating, Cray-

SCHOOL SUPPLIES ons, &c. kept on hand.

Estimates furnished and prompt Attention Given all Orders for

Globes and Other Requisites AT LOWEST POSSIBLE CITY PRICES.

We carry the largest stock in South Grey of Presentation and Prize Books of All kinds.

ORDERS BY MAIL SOLICITED.

Special Discount to Teachers and School Boards.

MACFARLANE & CO., DURHAM,

DRUGGISTS & BOOKSELLERS.

Ocean and Railway Tickets to all points at lowest rates. Write Us.

Olds Book

353 Yonge Street,

I SELL NEW AND SECOND HAND BOOKS.

Every kind of Book that Teachers require. Public and High School Books, University and College Books, Books for School of Pedagogy and Normal School, in fact any Educational Book may be had by sending a post card to the address below,

AT TEN PER CENT. OFF THE REGULAR PRICE POST PAID.

FRANK PORTER, 353 YONGE ST.,

Includg, Grayhand.

aisites

ation and

KSELLERS.

NTO.

KS.

blic and High ks for School Educational ddress below,

NOE ST.,

to ad may

GAGE'S - -'Excelsior' School Globes.



BEAUTIFULLY PRINTED

. . IN COLORS.

The water is printed in blue and ocean currents in white. The principal lines of ocean steam communication and the submarine telegraph cables are clearly indirated.

On Handsome Cast-Iron and Walnut Stands. Diameters-6, 9 and 12 in,

Only upon the Globe can the teacher present to the pupil the whole earth in its natural form. The Globe is consequently a most important, and indeed, an INDISPENSABLE AUXILIARY in geographical instruction. The teacher needs one and cannot get along without it.

PRICES OF 'EXCELSIOR' GLOSES.

6-inch, plain	\$2.00
6-inch, full meridian	3.00
9-inch, plain	5.50
9-inch, full meridian	6.57
9-inch, full mounted	10.00
12-inch. plain, mounted	7.50
12-inch, full meridian	9,00
12-inch, full mounted	14.00

LIBERAL DISCOUNT TO THE TRADE. ILLUSTRATED CATALOGUE
MAILED FREE ON APPLICATION.

GAGE'S 'EXCELSIOR' SERIES OF

-WALL MAPS.

Four Prize Medals. International Exhibition London, '84 and '85.

Europe, North America, Mercator's World, Asia, South America, England, Africa, Hemispheres Scotland, Ireland, Australia, United States [including Mexico and principal parts of Canada.]

New Map of the Dominion and New Map of Ontario. Just Issued. Price \$4.50 each. All the leading cities and towns are shown by bright red spots. Only such names are found on the map as are required for teaching. The different Railway Systems of Canada are shown by clear and distinctive markings. Outlines and rivers are printed in blue and hills in brown, leaving the black solely for names.

THE W. J. GAGE CO., L'T., TORONTO.

MAP OF GREY COUNTY.

Every School as well as every home in Grey should have one of these Maps. The Map shows every concession, side road, farm, river, creek &c,

in the county. It was Copyrighted according to act of Parliament of Canada in the year 1894 by J. Mitchell at the Department of Agriculture. Anyone infringing on this copyright will be prosecuted.

PRICE OF MAP \$3.00.

If U wish an up 2 date newspaper in addition to UR home paper send for

The Hanover Post +

It is a big paper for a \$. Address,

JOHN MITCHELL,
HANOVER, ONT.

NTY.

have one of these, river, creek &c.
n the county. It
was Copyrighted
according to act of
Parliament of Canada in the year
1894 by J. Mitchell
at the Department
of Agriculture.
Anyone infringing
on this copyright
will be prosecuted.

PRICE OF MAP \$3.00.



The Hanover Post +

LL, HANOVER, ONT.

