FIFTEENTH YEAR

WHAT THE PATRONS ASK FOR

Brautford, Sept. 13.—This morning fire destroyed L. Taylor's livery stable, Dalhouse-street. Twelve horses were burned to death. A quantity of harness and some buggies were lost. Two stablemen sleeping in the building were rescued with much difficulty. The fire spread to the adjoining building, occupied by Perley & Secord'as a carriage repository; the roof of this building was also destroyed.

Seeks Divorce From An Indian Wife.

Ottawa, Sept. 13.—The Canadian Gazette of Saturday next will contain a notice of application from Sergeant-Major Morthwest Mounted Police, for divorce from his wife Mary, a Blood Indian woman, now living on an Indian reserve in the Northwest Territories, on the ground of desertion.

Are you depressed? Is your digestion not quite right? Try Adams Tutti Fruts, the will desight you.

Imported O car Amanda 5c., Alive nothers the Alive Bolingd's Famous East Kent a will be satisfied with any other. Halliday's famous East Kent ale is recognized by every competent judge as the local field of the statement of the will soon depart, but it is safe to say the few of them will soon depart, but it is safe to say the few of them will soon depart, but it is safe to say the few of them will soon depart, but it is safe to say the few of them will soon depart, but it is safe to say the few of them will soon depart, but it is safe to say the few of them will soon depart, but it is safe to say the few of them will soon depart, but it is safe to say the few of them will soon depart, but it is safe to say the few of them will soon depart, but it is safe to say the few of them will soon depart, but it is safe to say the few of them will soon depart, but it is safe to say the few of them will soon depart, but it is safe to say the few of them will soon depart housened and none who have tried East Kent a will be satisfied with any other.

Halliday's famous East Kent a will be satisfied with any other.

Halliday's famous East Kent a will be satisfied with any other.

Halliday's famous East Kent a will be satisfie

mokers try Alive Beliard's 5c, Specials ow Orleans, Sept. 13.—Samuel Calderone was shot and fatally wounded by his pointer dog this morning, while out hunting near this city. He shot a bird, stood his gun against a fence and climbed over it to get his game. The dog attempted to climb the fence also, and and doing so caught his feet on the trigger and discharged the gun, sending a load of shot into Calderone's left side, near the heart. He explained the accident to those who found him, but became speechless soon afterward, and was taken to the Charity Hospital, where the wound was pronounced fatal.

mittel suicide to-night, it is believed that is believed that he was actuated by a desire to est known to have embezzied the funds of the order.

It will come as a welcome announcement to householders that a general reduction in the price of coal came into effect yes form the collection box of the charty he was actuated by a desire to est known to have embezzied the funds of the order.

It will come as a welcome announcement to eliant thirst.

Believed the Massier to est of the Majest Queen Victoria.

A Drug Store Burgled.

Plattsville, Sept. 14.—Last evening burgler and stole for majest plants of the Majest Queen Victoria.

A Drug Store Burgled.

Plattsville, Sept. 14.—Last vening burgler and stole for

nity be repealed.

No Coalition or Affiliation.
The following resolution was passed by a standing vote of all the members:
Resolved, That we pledge ourselves to vote and act unitedly on all questions declared by the Patron members to be Patron questions; and we hereby declare our determination to resist all attempts at coalition or affiliation with either of the existing parties.

GOOD ROADS.

The Executive of the Association Report

The Stock consists of school

The Stock consists of school

The Stock sand Stationery at Bankrupt Prices

Mr. Nicholas Garland has bought the stock of Willia mson & Co., who carried on the large stationery and bookstore business in King-street west, just beyond the leading bookstores of Canada for a great many years back. Mr. Garland bought the stock at about 30 cents on the dollar and will sell it at less than half the original cost.

The Stock consists of school

The Association Report

The Executive of the Association Report

The Stock consists of school

The Association Report

The Executive of the Association Re

Suicide to Avoid Exposure.

Buffalo, Sept, 13.—E. H. Dennison of Olean, N.Y., state treasurer of the Select Knights now in convention here, committed suicide to-night. It is believed that he was actuated by a desire to escape exposure, as he is known to have embezzied the funds of the order.

WAR IN THE BLACK REPUBLIC

and none who have tried East Kent ale will be satisfied with any other. Halliday's famous East Kent ale is re-cognized by every competent judge as the

RAIN COULD NOT STOP THEN COSGROVE WAS MURDERED-

FRIDAY MORNING SEPTEMBER 14 1894.

"The Cross-Roads of Life."

"The Cross-Roads of Life," a new melodrama, with Edmund Collier, the heroic actor and at one time an exponent of tragic roles, will be next week's attraction at Jacobs & Sparrow's Opera House. The story of the play is one which has running through it a strong heart interest and the climaxes are sufficiently exciting to arouse the enthusi-

Arlington Hotel.

Bocckh's Brush Display.

In addition to their elaborate display of flexible bridled brushes, which Charles Bocckh & Son are showing in the Main Building, they have on exhibition a patent cradle churn, which is very easy to clean and easy to operate. The cradle churn is operated with half the labor required by any revolving churn. This churn is guaranteed to make the best granulated butter in as short a time, and with much less labor, than any other churn in the market. Bocckh & Son also show the improved "Jersey" butter mould, which met with great favor in the eyes of the visitors on Farmers' Day. Charles Bocckh & Son are located in Bay-street, Toronto.

The Mendellsohn Piane.

Many Americans visited the music pa.

A charming Nevel Just Issued From a Canadian Press.

A book very much after the style of the "Pansy." "Else" and "Annie S. Swan" books, yet slightly more like some of the best works of fiction of the day, has just been published in a Canadian Edition.

This book is entitled "Hill Crest," and is by Mrs. Flewellyn, a native Canadian, and is now for sale by John P. Mc-Kenna, Bookseller, 80 Yonge-street. The charming descriptions, the quaint character sketches, the abundance of incident, combine to make this book one which is sure of a quick and increasing sale. Its moral tone is much above the average of the fiction of the day. For this reason it will suit the hammock and the fireside, as well as all public, private and Sunday school libraries.

New York Tickets.

Charles E. Burns, tourist agent, is issuing through tickets via Nisgara River line to New York over any road, or down one way and back another. Apply 77 Yongestreet, third door above King.

Ask for Dewar's Scotch Whisky as supplied to Her Majesty Queen Victoria.

A Drug Store Burgled.

Plattsville, Sept. 14.—Last evening burglars broke into William Jutz's drug store and stole \$5 from the collection box of the Presbyterian Church, some cigars and \$20 from the store, and left by the front door. They effected an entrance by removing the lock of the office window.

Arlington Hotel.

House. The story of the play is one which play is one which as trunning through it a strong heart interest and the climaxes are sufficiently exciting to arouse the enthusiasm of the considerable elaboration of scenic detail, and it is said some of the settings are really of a very fine order. One of the principal scenes is plant to melodrama. There will be considerable melaboration of scenic detail, and it is said some of the settings are really of a very fine order. One of the principal scenes is genuine willow pesterday, and all expressed surplies at the excellence of the tone and the mendelssohn planos. Americans visited the music particular prise at the excellence of the tone and the will be actually of a very fine order. One of the principal scenes is genuine willow pesterday, and all expressed surplies at the excellence of the tone and the willow scene is genuine willow pesterday, and all expressed surplies at the excellence of the tone and the will be actually of a very fine order. One of the principal scenes is genuine willow pesterday, and all expressed surplies at the excellence of the tone and the excel

THE POLITICAL CLOSE SEASON.



MR. M'CARTHY (waiting for fishing to open)—"This cold pro-tracted rain renders a wait of this kind very uneatisfactory, to say the least."

Madrid, Sept. 13.—A terrific hurricane has, passed over the southwest coast of Spain, wrecking many small vessels. The town of Gata was partly decreased by the storm.

The stands of the control of the con SALE OF LAND FOR TAXES.

Barrie, Sept. 13.—George Whitebread, aged 60, principal of the west ward school, and for over thirty years a public school teacher in this county, died very suddenly last night at 11 o'clock at his residence. The indirect cause of death was asthma, which produced a proplexy

London, Sept. 13.—James A. the historian, is ill. He cannot Imported large Virginia, 3 for 25c.

aged 76 years.
Funeral services from W. H. Stone's

FOUGHT FORTY-EIGHT HOURS

WITHOUT DECIDING . WHETHER

JOHN OR THE JAP WAS VICTOR. coorted Japanese Defeat-China Pouring 24.000 Men Into Tien-Tsin-More War-

ships Ordered to Wel-Hal-Wei-Chinese

Awaiting Reinforcements Before At Shanghai, Sept. 18 .- A big battle had been fought between the Chinese and Ja-panese near Kai-Cheng, Corea. The enabout Sept. 2. Native newspapers of Sept. 10 say the fight lasted two days, that it was still undecided when the news was forwarded to the native press,

news was forwarded to the native press.

The Chinese papers of Sept. 12 announce that General Yeh, the Chinese commander, reports having gained a victory over the Japanese. It is supposed here, however, that the Chinese have met with a reverse at Pinz Yang. A private despatch received here confirms the news that more fighting has occurred, with undecided result.

Warships Gathering at Wei-Hal-Wei.

London, Sept. 13.—A despatch to the Central News from Shanghai says that three Chinese warships which were ordered from Amoy to strengthen the Pi-Yang fleet have arrived at Wei-Hal-Wei. A number of torpedo boats from the south have also reinforced the fleet. The whole southern squadron is now at Wei-Hal-Wei, in readiness to cope with the Japanese in the event of their appearing in the Gulf of Pechill.

Another despatch from Shanghai says a report is in circulation that there has been two days fighting near Kai Chong, in which neither side gained any advantage.

The Corean division of the Chinese army

In which neither side gained any advantage.

The Corean division of the Chinese army has crossed the Kulin River and occupied the city of Sunning, where it will await the advance of the main army before attacking the Japanese right.

24.000 Troops Sent to Tien-Tsin.

Twenty-four thousand troops from the provinces of Chi-Li and Liang-Kiang have been ordered to the defence of Tien-Tsin. Of these 15,000 men have already arrived, and the remainder will reach Tien-Tsin at the end of the month.

Whyshim Ordered to Pet Vare

Warships Ordered to Pei Yang.

The Hupao says that the Chinese admiralty has decided to order the transfer from the Yangtse coast to Pei-Yang of all war ships of large tonnage and armament. These warships will be accompanied by a number of torpedo boats from the squadrons at Foo-Chow, Canton and Nauking.

Coreans Rise Against Japan.
London, Sept. 13.—A despatch from the Shanghai correspondent of The Times says: "Fusan reports say that the whole of South Corea has risen against the Japanese, and it is feared that armed rebels will attack Fusan. Two thousand Japanese troops have arrived at this port.

A HOT TIME IN MICHIGAN. Towns in Danger From Forest Fires—One Death Reported.

Bessemer, Mich., Sept. 13,—The Gogebic Powder Compaany's mill is in imminent danger of destruction from forest fire, which the department has been fighting for the last 24 hours, in the face of a strong wind.

To see the crowd with pleasure wriggle, But-I hate to hear a nice girl giggle, They giggle every time they meet,
They clasp each other's hands with wige
gling,
And fill the summer air with giggling.

Fetherstonhaugh & Co., patent solicitors and experts, Bank Commerce Building, Toronto Fine and Warm.

Minimum and maximum temperatures & Battleford, 48-50; Medicine Hat, 38 - 40f Prince Albert, 50-64; Qu'Appelle, 48-63; Winnipeg, 56-80; Toronto, 51--66; Montareal, 46-70; Quebec, 44--66; Halifaz, 42-70, PROBS: Moderate to fresh southeast to rooms, 349 Yonge-street, Friday, September 14, at 2.30 p.m.

SITUATIONS VACANT. OVERNESS WANTED —A YOUNG ENG-lishwoman, for a boy and girl of 7 and 5.

HOTEL FOR SALE.

MEDICAL. DISEASES OF WOMEN - DR. TURVER - Consultation rooms 1243 Queen-street west: good accommodation for patients; write oc call between 1 and 4 p.m. Telephone 1950. e7

onald, A. H. Briggs, M.A., LL, B.

AIDLAW, KAPPELE & BICKNELL, BARI risters and Solic.tors, Imperial Bank Buildgs, Toronto, William Laidlaw, Q.C.; George
appele, James Bicknell, C. W. Kerr.

LLAN & BAIRD, BARRISTERS, ETC.,
Canada Life Buildings (1st floor), 40 to 46
ug-street west, Toronto; money to loan, W. T.
an, J. Baird.

BELL TELEPHONE OF CANADA PUBLIC OFFICE. Long Distance Lines.

Persons wishing to communicate by telephone with other cities and towns in Canada will find convenient rooms at the General Offices of the Bell Telepone Company, 37 Temperaucestrect. Open from 7 a,m, to midnight, Sundays, included. METALLIC CIRCUITS. SOUND-PROOF CABINETS.

The Toronto World. THE WORKING OF CLAY AND LIME NO. 83 YONGE-STREET TORONTO. A One Cent Morning Paper.

COVERED BUGGIES AND FENDERS. in favor of fenders for the atreet cars one lime in Ontario. They were deserving, he would imagine that nothing is wanting but an ample supply of these appliances to preto.

E PATENT LEVEL TREAD HORSEpower, Abel's make, short time in use,
G. T. Pendrith. SI Adelaide west, ToUGH-MIXING MACHINES — BARREL
Mixers, two and three-spindle Tub Mixers,
ess. G. T. Pendrith. SI Adelaide west, ToWCH-MIXING MACHINES — BARREL
Mixers, two and three-spindle Tub Mixers,
ess. G. T. Pendrith. SI Adelaide west, ToMixers, two and three-spindle Tub Mixers,
ess. G. T. Pendrith. SI Adelaide west, ToMixers, two and three-spindle Tub Mixers,
ess. G. T. Pendrith. SI Adelaide west, ToMixers, two and three-spindle Tub Mixers,
ess. G. T. Pendrith. SI Adelaide west, ToMixers, two and three-spindle Tub Mixers,
ess. G. T. Pendrith. SI Adelaide west, ToMixers, two and three-spindle Tub Mixers,
ess. G. T. Pendrith. SI Adelaide west, ToMixers, two and three-spindle Tub Mixers,
ess. G. T. Pendrith. SI Adelaide west, ToMixers, two and three-spindle Tub Mixers,
ess. G. T. Pendrith. SI Adelaide west, ToMixers, two and three-spindle Tub Mixers,
ess. G. T. Pendrith. SI Adelaide west, ToMixers, two and three-spindle Tub Mixers,
ess. G. T. Pendrith. SI Adelaide west, ToMixers, two and three-spindle Tub Mixers,
ess. G. T. Pendrith. SI Adelaide west, ToMixers, two and three-spindle Tub Mixers,
ess. G. T. Pendrith. SI Adelaide west, ToMixers, two and three-spindle Tub Mixers,
ess. G. T. Pendrith. SI Adelaide west, ToMixers, two and three-spindle Tub Mixers,
ess. G. T. Pendrith. SI Adelaide west, ToMixers, two and three-spindle Tub Mixers,
ess. G. T. Pendrith. SI Adelaide west, ToMixers, two and three-spindle Tub Mixers,
ess. G. T. Pendrith. SI Adelaide west, ToMixers, two and three-spindle Tub Mixers,
ess. G. T. Pendrith. SI Adelaide west, ToMixers, two and three-spindle Tub Mixers,
ess. G. T. Pendrith. SI Adelaide west, ToMixers, two and three-spindle Tub Mixers,
ess. G. T. Pendrith. SI Adelaide west, ToMixers two and three-spindle Tub Mixers,
ess. G. T. Pendrith. Si Adelaide west, ToMixers t ADIES' PATENT LEATHER SHOES \$1.25; I men's tan Bals. \$1.50, worth \$1.75 wholese; trunks and valiess away below wholesaid cos; a large assortment of ladies' canvases, all colors. Maple Hall, 137 and 139 Kington and colors. Maple Hall, 137 and 139 Kington and colors.

The part of the pa

water. It is argued by some that if we stop draining our sewage into the bay our water supply will not be polluted even though bay water should mix with that taken from the lake. The trunk sewer will make the water of the bay a great deal purer than it is, but it will not render it fit for drinking, even though tdijuted with lake water. On the though tdijuted with lake water. On the strength of the sex of the latter will not be received from Mr. Tyrrell until he has crossed the Barren Grounds. hough diluted with lake water. On the other hand, if a proper connection is made between the lake and the pumping well, the

The call between 1 and 2 ages accommodate for possess the control between 1 and 2 ages accommodate for possess the control of the proper connection is made to the possess that the pumping well, the control of the pumping well, t

LEGAL CARDS.

LEGAL CARDS.

A RNOLD & IRWIN, BARBISTERS, SOLITIONS, VICTORIAN OF TORONGO, VICTORIAN OF TORONGO, VICTORIAN OF THE STATESTER, SOLITION OF THE STATESTER SOLITION OF THE STATES

Some persons have periodical attacks of Kappele, James Bicknell, C. W. Kerr.

A LLAN & BARRISTERS, ETC., Canada Life Buildings (ist floor), 40 to 40 to 40 king-street west, Toronto; money to loan, W. T. Allan, J. Baird.

M ODOWALL THOMSON, BARRISTER, SOLI.

M ODOWALL THOMSON, BARRISTER, SOLI.

M Citor, Notary, etc., room 79 Canada Life Building, 46 king-street west, Toronto. Telephone 2238.

TIPE PROPER OF CANADA

Some persons have periodical attacks of Canadian cholera, dysentery or diarrhea, and have to use great precautions to avoid the disease. Change of water, cooking and green freait is sure to bring on the attacks. To such persons we would recommend Dr. J. D. Kellogg's Dysentery Cordinate of Barrie was elected in his place. A committee was appointed to Interview Lieutmend Dr. J. D. Kellogg's Dysentery Cordinate of the chair. The Finance Committee presented is report. Showing disbursements to the amount of \$1687.75. The resignation of the treasurer, Mr. George Graham, of the discussion of the treasurer, Mr. George Graham, of Dowall THOMSON, BARRISTER, SOLI.

M CDOWALL THOMSON, BARRISTER, SOLI.

M CON ALL THOMSON, BARRISTER, SOLI.

M COLOR TH

Milal as being the best medicine in the market for all summer complaints. If a few drops are taken in water when the symptoms are noticed no further trouble will be experienced.

Western Excursion.

On Sept. 11, 25 and Oct. 9, the Wabash Reilway will sell round trip tickets at about single fare to points in the Northwest, west and southwest. All tickets good for 20 days from date of sale. Full particulars at Wabash Office, N.E. cor.King and Yonge-streets, Toronto. J. A. Richardson, Canadian passenger agent. d Mother Graves' Worm Exterminator is pleasant to take; sure and effectual in detroying worms. Many have tried it with best results.

Oct. Outer with a view of securing the new drill shed for the spring horse show.

Personal.

Personal.

Personal.

Thomas Pearson of the Stock Yards (00, Montreal, is in the city.

Mr. R. Q. Morris, Royal Artillery, Agra, India, son of the late Hon. Alexander Morris, is in town.

Among the arrivals in the city last ingint was Mr. John B. Trollope of London, England, son of Anthony Trollope, who is or a tour around the world.

Dr. Low's Worm Syrup cures and removes whom so fall kinds in children or adults.

Price 25c. Sold by all dealers.

246

Western Excursion.

On Sept. 11, 25 and Oct. 9, the Wabash Reilway will sell rounderstraps, does not touch hips, or understraps, does not inconvenience wearer in the least. Price: Single \$5, double \$8. May be fitted properly at Charles Cluthe's, 134 kings in the city last no understraps, does not touch hips, or understraps, does not touch hips, or understraps, does not touch hips, or understraps, does not inconvenience wearer in the least.

The Columbia Wire Truss will hold any rupture with perfect comfort. It has no understraps, does not touch hips, or understraps, does not inconvenience wearer in the least.

The Columbia Wire Truss will hold any rupture with perfect comfort. It has no understraps, does not inconvenience wearer in the least.

The Columbia Wire Truss will hold any rupture with perfect comfort. It has no understraps, does

WOMAN'S SIX AGES.

on Coney's Pier All the world's a stage,
At the session of the Ontario Mining
Institute, held at Parliament Buildings
last night, Director of Mines Blue read a
paper on "The utility and value of some
Her acts being six ages.

All the world's a stage,
And all the men and dwomen merely players;
Whether it be the painted scene mid garniah light
or on the golden sands of Coney's Isle,
They have their exits and their entrances,
And every woman on the shore plays many parts,
Her acts being six ages.













In this she mends
The pantaloons and weilds the chastening slipper,
And to the sands of Coney carries the basket,
Her youthful hose, well saved, a world too tight
For her big shanks, and in the surf
No more the aim of manly eyes,
Eut of one pair, alone, who says:

"Gh, darling mamma, what a guy you are!"

"JEST DYIN' FOR LUB."



"DAT'S IT, SAH!" heart I'll thank yo' all de rest o'my 'na letter.''
"You love her as you have never
"You love her as you have never

"You love her as you have never loved before or can again?"

"I does, sah. If dat lady wants me to jump off de roof o' dis hotel, I'ze perfeckly willin."

"And I may add that unless she gives you her heart and hand you propose to pine away and die?"

"Dat's it, sah pine away and die. Come down might ard on de pine away an' die part." an' die part."
"You offer her your undivided affections and will put forth every effort to make her life one long and blissful

dream?"
"Dat's it—dat's it. Shoo, but how de white folks kin talk in a letter! Yo' jest write one fur me, sah, an' dat cook an' me will be ingarged befo' night."

In half an hour he returned for the letter, which he said he was going to send into the kitchen by one of the girls. An hour later he returned with it in his hand and said: hand and said:

"Boss, did yo' 'dress dis letter to Miss Linda Brown?"

"Boss, did yo dress distetter to also Linda Brown?"

"Yes. There's the name right there."

"Would it be too much trubble fur yo' to scratch dat name out an' put in Miss Libby Jones?"

"But what's that for?"

"Kase de cook what I was perishin' fur was dun married last night, an' I has concluded to transfix my ondyin' affeckshuns to de head chambermaid. Jest change de name, an' doan' scratch out dat pinin' away or de blissful dream. Sorry to trubble yo', boss, but if yo'll do dat I'll be ingaiged in de bonds o' wedlock befo' dey gits de soup on de dinner table."

trial, and you will not regret it. Suspects Arrested.

Joseph Ramsay was arrested yesterday by Acting Detective Macdonald on a charge of vagrancy. It is thought that Ramsay is a half-brother of the lad Milton, who was arrested for picking pockets a few days ago. William Coleman, alias Cudney, was also gathered in as a suspicious crook. Will Investigate This Death.

Coroner Johnson has issued a warrant for an inquest to be held Saturday evening, to enquire into the circumstances surrounding the death of Mrs F? S. Palmer who, it is claimed, died because of lack of proper medical attendance. lack of proper medical attendance.

Local Jottings.

What are you looking for, a fall suit and overcoat, the latest style. Go to Watson's, 88 King-street east.

The delegates to the New York State Hotelkeepers' Convention at Niagara Falls next week will, on Sept. 21, visit this city. They will be entertained by the Toronto Hotelkeepers' Association and a reception will take place in Exhibition Park.

Mrs. John Jolly of Bathurst-street.who

Mrs. John Jolly of Bathurst-street, who was hurt by the premature explosion of a mortar at the Exhibition grounds, was

seriously cut and bruised, but was not injured internally and her speedy recovery is expected. Mrs. Agnes Wyllie, aged 74, arrived from Mrs. Agnes wylnie, aged 42, arrived roll.

Elmira, N.Y., to pay a visit to J. M.

Grant, Parkview-avenue. Mrs. Wyllie had hardly entered the house when she was stricken with a fit of apoplexy. Dr.

Hastings was summoned, but the lady died in a few hours.

died in a few hours.

By permission of Colonel Mason and officers the Royal Grenadier band, under the direction of Mr. Waldron, will play the following program in Queen's Park this (Friday) evening from 8 to 10: March, Illinois Battleship, Yule; valse, Renee, Toski; selection, Faust, Gouñod, Andante, from Surprise Symphony, Haydn; overture, Zampa, Herold; Reminiscences of Rossini, Godfrey; Paraphrase, Adeste Fideles, Beyer; Reminiscences of all nations, Godfrey; galop, Vivat, Faust.

The Toronto College of Music has ofall nations, Godfrey; galop, Vivat, Faust.

The Toronto College of Music has offered three scholarships, which have been
accepted by the Public School Board. One
scholarship is for vocal music, one for
piano and one for stringed instruments. Strey are open to all pupils under 16 who
attended the public schools during the
year ending June 30, 1894. No pupil will be
allowed more than one scholarship.
The preliminary examinations will be con-The preliminary examinations will be conducted by Mr. Perrin and Mr. Cringan in ducted by Mr. Perrin and Mr. Cringan in Church-street school as follows: First, for the stringed instruments, violin or cello, at 4 o'clock on Friday, Sept. 14; second, on Saturday, Sept. 15, at 9 o'clock for the piano; third, at 10.30 on Saturday, Sept. 15, for vocal music. Some people laugh to show their pretty teeth The use of Ivory White Tooth Powder makes people laugh more than ever. It's so nice. Price 25c: Sold by druggists.

WALTER BAKER & CO.



SOLD BY GROCERS EVERYWHERE. WALTER BAKER & CO. DORCHESTER, MASS.

First It Was for the Cook, but a Few Minutes Later It Was the Chambermaid.

As I sat in a hotel reading room, close to a window opening out on a voranda, a colored man appeared at the window and looked so wistful that I asked him if he wanted anything of me. He looked all around to see that no one else was near and then whispered:

"I'ze jest dvin' fur lub o' de gal who cooks fur dis hotel."

"Well, have you told her so?"

"No, sah. but I wants to tell her in a letter. Hain't got de couraige to talk to her."

"And you want me to write the letter?"

"I does, sah. Boss, if yo'll write me a letter what will personate dat lady's returned a verdict of guilty on each of the three charges. The prisoner was then arraigned on two other charges, one of having on July 16 stolen a cow from Fred Piper, and also of having on Aug. 19 stolen a cow from Robert Pinder.

A lady in Syracuse writes: "For about the planations were of No Avail.

William John Thompson, ex-county constable, was charged at the sessions yesterday with having stolen a buggy and set of harness from J. W. Snider, a set of harness from J. W

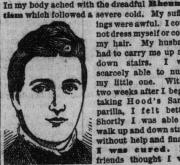
A lady in Syracuse writes: "For about seven years before taking Northrop & Lyman's Vegetable Discovery and Dyspeptro Cure, I suffered from a complaint very prevalent with our sex. I was unable to walk any distance, or stand on my feet for more than a few minutes at a time, without feeling exhausted; but now, I am thankful to say, I can walk two miles without feeling the least inconvenience. For female complaints it has no equal."

The Eaton Bankrupt Stock.

There was an immense rush of customers yesterday at Botsford's new store in Yonge-street, where the bankrupt stock of Eaton & Co. is being sold. All his customers from the west end who knew him of old flocked up to Yonge-street to share in the bargains offered, and new buyers from all over the city were there also, The store was crowded all day and Mr. Botsford is more than satisfied with the success that has already followed his venture.

We knew this long before your properties of the store was crowded all day and the success that has already followed his venture.

Every Bone



ings were awrii. I could not dress myself or comb my hair. My husband had to carry me up and down stairs. I was scarcely able to nurse my little one. Within two weeks after I began taking Hood's Sarsanavilla. I felt better. parilla, I felt bet Shortly I was able walk up and down stair without help and finally

Mrs. J. Blackburn going to be a cripple, Hood's same Cures

and Eye Glasses.

The old-fashioned method was only one style of frame without regard to the formation of the features. Not so now, however. Our fitting room is supplied with all the most improved styles of frames, "Saddle Nose Bridge," "Riding Bow," "Rimless," "Bausch's Pat." "Fox's Pat.," "Eclipse,"
"Parallel Bars," etc., and our Expert Optician fits accordingly with-out extra cost over the old method. Also very complete line of Lorgnettes. Reading Glasses, Chate-

laine Spectacle Cases, etc. Ryrie Bros. JEWELERS,

Cor. Yonge & Adelaide-sis.

TENDERS AT A RATE ON THE DOLLAR will be received by Alexander DeLaporte. Trustee by mail at 23 Front-street east, up to Saturday, Sept. he 15th, on the stock of R. Hamilton, grocer, 144 Queen-street east, city. consisting of Groceries \$463.35, Chattels and Fixtures \$385.10. The lowest or any tender not necessarily accepted. Stock and inventory may be seen at 144 Queen-street east any day between 2 and 8 o'clock.

TENDERS FOR STEEL RAILS.

Sealed tenders addressed to the undersigned, and endorsed "Tenders for Steel Rails," will be received up to noon on Tuesday, 16th October next, for the supply of—

1000 tons of 50-lb. Steel Rails to be delivered C.I.F. on the Prince Edward Island Railway wharf at Summerside, Prince Edward Island.

300 tons 56-lb Steel Rails to be delivered C.I.F. on the Intercolonial Railway wharf at Richmond (Halifax), Nova Scotia.

3000 tons of 67-lb. Steel Rails to be delivered on the lutercolonial Railway (Princess Pier) wharf, at Levis, opposite Quebec.

(Princess Pier) wharf, at Levis, opposite Quebec.
All the above to be delivered in month of June, 1895.
Specifications, Conditions, Forms of Tender and all other information will be furnished on application at this office, or at the office of the High Commissioner for Canada, London, England.

By order,
J. H. BALDERSON,
Secretary.

Secretary. Dept. of Railways and Canals, Ottawa, 22nd August, 1894.

COME AND SEE

The Largest Shoe House in Canada, The Largest Shoe Business in Canada

WE SELL AS WE BUY.

We knew this long before we built the Largest Shoe House in Canada.

Our prices are the result of close figuring n many thousands of pairs of shoes.

See Our Advertisement Table Military and To-Day For These Boots:

Women's Astrachan Dongola buttoned boots (warranted), welts and fair stitch, patent tips......\$1 25 Women's Astrachan Dongola lace boots, welts and fair stitch, slip or single soles..... 1 0

Men's Astrachan Dongola lace boots, slip soles, G welts...... 1 5 Men's Astrachan Dongola Congress, slip soles, G weits...... 1.50

STORE OPEN EVERY NIGHT THIS WEEK UNTIL 10 O'CLOCK.

Guinane Bros. Monster Shoe House

214 YONGE-STREET.

VERY HARD To get good butter, but we manage to keep our customers supplied with the best.

R. BARRON Groceries, Etc.

726-728 Yonge-st. (Cor. of Czar.)

- - 1893 - -WHT THE JUDGES SAY OF DUR EXHIBIT. TORONTO CARPET MANUFAC

TURING CO., Lf. CANADA.

DEPARTMENT H. -MANUFACTURES. Exhibitor-Toronto Carpet Manu

Mew principles in fabrication, imparting unusual stability and weight to finished product. Tenacious grasp of pile, obtained by exceeding care in the process of tying-in the formative knots, numbering one hundred to the square inch. An improved method of backing which insures evenuess of foundation and grateful wearing qualities.

(Signed) JOHN R. KENDRICK, Approved: H. I. KIMBALL, Everybody Says (Signed)
Approved: JOHN BOYD THACHER, Chairman Executive Committee on Awards.

Copyist: M.E.D. Date: May 9, 1894. RUPTURE. CURED WITHOUT OPERATION

You'll Never Strike Such Shoes at Such Prices Again.

FRIDAY THE DAY

Piccadily
dies' Goat Peoble Button, sewed.....
isses' Chrome Kid Button, spring heel, Misses' Chrome Rid Eutron, spring need, patent tip...
Misses' Goat Pebble Button, spring toe or heel, sizes 11 to 2...
Girls' Oil Pebble Button, spring heel....
Gents' American Calf Bals. or Congress, Philadelphia, narrow square toe....
Boys' Boston Calf Bals., hand rivetted, sizes 1 to 5...
Youths' ditto, sizes 10 to 18...

NO MISSING SIZES. George McPherson

Canada's Greatest Shoe Store. 186 YONGE-STREET. AMUSEMENTS.

TO-DAY, FRIDAY. THE LAST OF CANADA'S

Great Industrial Fair FOR 1894.

The last day of-all. Every department open till 10 p.m. A special extra display of Fireworks and Slege of Algiers.

Hiuminations and all other attractions as usual. The last opportunity to see this great National Show and all its features.

Grand parade of all prize animals at 2 pm.

Bioycle Races commencing at 1 o'clock. Bicycle Races commencing at 1 o'clock.

Don't forget that this is the best day of all.

TO-MORROW **Scottish Games**

Of the 48th Highlanders. ROSEDALE LAGROSSE GROUNDS At 2 p.m.

GRAND OPERA HOUSE. MONDAY, SEPT. 17. Mats. WED. and SAT.

A FEAST OF FUN. RUSSELL'S COMEDIANS AND
America's Greatest Dancer, AMELIA GLOVER

A REVIEW. A NIGHT OF LAUGHTER Prices-\$1. 75, 50 and 250, GRAND OPERA HOUSE.

TO-NIGHT MAT AND NIGHT SOL SMITH RUSSELL As Dr. Pangloss, LL.D. and A.S.S., IN THE OLD CLASSIC COMEDY THE HEIR AT LAW

EXT WEEK ACADEMY - Most Comfortable. Best Street Car Service Week of Sept. 10, the Thrilling Comedy A CRACKER JACK." Secure your seats. Prices 15 to 50c. Matiness 25c. Next attraction—"Lost in New York."

MASSEY MUSIC HALL Two Concerts To-Day By THE Imperial Russian Court Orchestra Matines at 2.30. Admission 10c.

In the evening at 8 the orchestra will be assisted by Mr. Alf. D. Sturrock, baritone, and Mr. Arthur Blakely, soloist, on the new electric organ.

Admission to all parts 25c.

JACOBS & SPARROW'S OPERA House. Prices always the same—15c, 25c, 25c and 50c. TO-NIGHT THE INIMITABLE MR. JOHN KERNELL MOFADDEN'S ELOPEMENT."

Next week - Mr. Edmund Collier in "The cross Roads of Life." THE AUDITORIUM High-Class Variety. ADMISSION 100.

Matines Every Day. This Week Only. Adults IOc. Children 5c. ESTATE NOTICES.

NOTICE TO CREDITORS-IN THE Matter of the Estate of William Tucker, Deceased. Exhibitor—Toronto Carpet Manu facturing Co.

Address—Toronto, Ont.

Group—103. Class—649.

Exhibit—Ingrain Carpet, Axmins—ter Carpet.

——AWARD——

"INGRAIN CARPET."

The high standard of manufacture which the owners have adopted. Extra-super ingrain, strictly standard in the number of Enas," apparent in the dissection of warp. The high grade of Alling yarns employed and careful attention to weaving minuties.

Execoding, in weight per yard, the commercial standard governing extra-super ingrain; also tastefulness of design, and for matching qualities incident to even selvedge and general uniformity.

Mew principles in fabrication, imparting unusual stability and weight to finished product. Tenacious grasp of pile, obtained by exceeding care in the process of tying—in the formative knots, numbering one hundred to the square inch. An improved method of backing which insures evenness of foundation and grateful wearing qualities.

Tucker, Deceased.

Notige is hereby given, pursuant to the R.S.O., 1887, chap. 110 and amending acts, that all persons having claims against the estate of William Tucker, late of the City of Toronto, in the County, of York, and Province of Ontario, but-cher, deceased, who died on or about the tenth day of July, 1894, at Toronto are, on or before the 17th day of September, 1894, required to send by post prepaid, or delivered to send by required to send by post prepaid, or delivered to send by pos

WEBB'S BREAD Is the Best. Telephone 3907.

447 Yonge st.

78 Yonge, near King.

THE WILKINSON TRUSS
Leading Surgeons of this City Say it is the Best.
Satisfaction Guaranteed or Money Refunded.
B. LINDMAN,

The Wilkinson TRUSS Choice Crop of New Roses Just in Can send Flower and Funeral Emblems to any part of the Dominion with safety.
Telephone 1461. Greenhouse 1454.

PAPE'S FLOWER DEPOT, Rossin House Block, King-st. West

THE TORONTO WORLD: FRIDAY MORNING! SEPTEM	Ulann to Carting and
WARD IContinued. WARD IContinued.	Continued. WARD IContinued.
Description of Property Canada to be Sold for Att	The series of Taxes.
Description of Property to be Sold for Ar- rears of Taxes.	Charges or Charges Orbarges Orbarges Orbarges
1889 1890 16 Lot No. 7, 50 x 150, north side Queen-street,	1890 . 1890 . 25 x 116 3-12, north side 1891 . 1892 75 44 . 1 88 2 00 ; 79 32 1892 88 97 2 12 2 00 . 89 09
239 Lôt No. 24, plan 514, 30 1891 1892 25 19 88 2 00 28 07 1892 25 19 88 2 00 28 07 10 1893 15 14 1 28 2 00 17 52 east of Kenliworth-ave. Walter Reid	1889 1890 1890 1890 1890 1890 1890 1890
243 Lot No. 23, plan 514, 30 1891 1892 110 Lot No. 10, 1893 15 14 38 2 00 27, south John Jones 1891 1892 15 14 38 2 00 23 99 1893 15 14 38 2 00 23 99 1893 15 14 38 2 00 25 1895 1895 1895 1895 1895 1895 1895 189	1895 539 19 13 48 2 00 554 67 25 x 115, south side Simpson-avenue CJ Smith 1892 75 07 1 88 2 00 78 95.
1890 1891 P45 Lot No. 22, plan 514, 30 1892 1892 1892 1893 110 Lot No. 16, Block D, plan 826, 30 x \$6, south John Jones	1891 1892 1892 448 57 11 21 2 00 461 78 143 Lot No. 64, plan M 95, 1890 1891 1892 1893 1892 1893 1893 1894 1895 1895 1895 1895 1896 1896 1896 1896 1896 1896 1896 1896
1888 110 Lot No. 17. Block D, 1890 1891 110 Lot No. 17. Block D, 1891 1891 1892 1893 1894 Lot No. 34, plan 702, 50 Sam S Mutton. 1891 1893 1894 Lot No. 34, plan 702, 50 Sam S Mutton. 1899 1895 1896 R H Bowes. 6 1890 1890 1891 1892 1893 1894 Lot No. 34, plan 702, 50 Sam S Mutton. 1899 1898 1898 1898 1899 1899 1899 189	1890 Simpson-avenue CJ Smith 1892 76 07 1 89 1891 1892 143 Lot No. 65, plan M 95, 1890
avenue	143 Lot block C, plan M 1890 95, 50 x 115, south side 1891 350 18 3 75 2 00 155 93
1889 115 Lot No. 45, plan 702, 34 1891 1892 1892 1892 1892 1892 1892 1892	1889 142 Lot No. 66, plan M 95, 1890 1890 1890 1891 1891 1891 1891 1891
189 189 1891 1892 1892 1892 1892 1892 18	Simpson-avenue CJ Smith, 1892 15 06 1 51
116 Lot No. 48, plan 702, 36 1891 st., west of Woodbine-avenue Jas H Whyte	1900
S6 Lot block B, 25 x 120, south side Myrtie- Sam. S. Mutton 1892 27 70 69 2 00 30 39 15 Lot No. 6, 50 x 123, north side Queen-street	1890 141 Lot No. 70, plan M 95,
gan-avenue, south of 1892 1893 80 97 2 02 2 00 84 99 197 Lot No. 43, plan 702, 50 x 150, wilson-street JL Lawrence 1893 80 97 2 02 2 00 84 99 197 Lot No. 43, plan 702, 50 x 150, north side Queen-street, west of Kenilworth-ave JL Thompson.	1 05 - 114 0.19 south side
20 x 110, west side Lo- 1882 1889 1889 1889 1889 1889 1889 1889	1891 75 07 1 87 2 00 78 94 Simpson-avenue C J Smith 1892 75 06 1 31 1892 75 07 1 87 2 00 78 94
1889 Lot No. 119, plan 15 E. 1881 1889 1891 1892 174 48 4 36 2 00 180 84 1892 1893 174 48 4 36 2 00 180 84 1892 1893 174 48 4 36 2 00 180 84 1892 1893 1893 1893 1893 1893 1893 1893 1893	1891 75 07 1 87 2 00 78 94 Simpson-avenue CJ Smith 1892 75 00 2 3 3 3 4 1892 75 07 1 87 2 00 103 36 1890 1890 1890 1890 1890 1891 1891 1891
20 x 110, west side Lo- 20 x 110, west side Lo- 1891 20 x 110, west side Lo- 1892 20 x 110, south side Lo- 21 x 110, south side Lo- 22 x 110, south side Lo- 25 x 110, south side Lo- 26 x 110, south side Lo- 27 x 110, south side Lo- 28 x 110, south side Lo- 29 x 110, south side Lo- 20 x 110, south side Lo- 25 x 110, south side Lo- 26 x 110, south side Lo- 27 x 110, south side Lo- 28 x 110, south side Lo- 29 x 110, south side Lo- 20 x 110, south side Lo- 27 x 110, south side Lo- 28 x 110, south side Lo- 29 x 110, south side Lo- 20 x 110, sout	1890 1891 1892 1890 1891 1890 1891 1892
198 Lot No. 123, plan 15 E, 1890 20 x 110, west side Lo- 20 x 10, we	1892 87 83 2 19 2 00 92 02 25 x 114 7-12, south side Simpson-avenue Jas F Coleman. 1893 98 76 2 46 2 00 103 23 1890 1891 1892 150 12 3 75 2 00 155 87 141 Lot No. 76, plan M 95,
1890 Lot No. 124, plan 15 E, 1890 11 33 Simpson-avenue CJ Smith	1890 25 x 114 7-12, south side 1893 98 88 2 47 2 00 , 103 85 1891 79 92 2 00 2 00 83 92 1892 79 92 2 00 2 00 83 92
1890 177 Lot No. 27, plan 865, 20 1891 1892 1892 1893 1894 1894 1895 1896 1897 1890 1891 1892 1893 1894 1895 1896 1897 1898 1898 1898 1898 1899 1899 1899	1890 1891 1892 75 07 1 88 2 00 78 95 25 x 113 11-12, south side Simpson-avenue Jas F Coleman. 1893 97 80 2 44 2 00 102 24
177 Lot No. 16, plan 865, 20 x 139 11-12, east side Logan-avenue Logan-avenue James Woods, 1891 47 40 1 18 2 00 50 58 house thereon, north 1891 side Natalle street n.w. Ele'n'r Kennedy 1892 cor. Blong-street James Woods, 1891 47 40 1 18 2 00 50 58 C J Smith	1890 1891 1892 75 07 1 88 2 00 78 95 Simpson-avonue Jas F Coleman 1892 1893 97 79 2 44 2 00 102 23 1890 1890 1890 1890 1890 1890 1890 1890
1890 1891 1890 1891 1891 1892 1893 1894 1895 1895 1896 1897 1898 1898 1898 1899 1890 1890 1890 1891 1890 1891 1890 1890	1891 1892 75 07 1 88 2 00 78 95 Sparkhall-avenue Frank M Water 1891 53 57 1 34 2 00 56 91
1890 No. 35, south side of Cath. Walls 1893 Napier-street	1891 1892 1893 99 16 2 48 2 00 103 64 Sparkhall-avenue Frank M Wade. 1890 1891 38 04 95 2 00 40 99 130 Lot No. 11, plan 764, 60 The side Henry O'Brien. X 109, north side Henry O'Brien. X 109, no
176 Lot No. 1, plan 707, 40 1890 1891 1890 1890 1890 1890 1890 189	1891 1891 1891 1891 1891 1891 1891 1891
avenue James Rodgers. 1890 1890 1890 1890 1891 1891 1890 1891 1891 1891 1891 1891 1891 1891 1891	1890 1891 1892 1893 99 17 2 48 2 00 103 65 Sparkhall-avenue E A Macdonald 1892 Sparkhall-avenue E A Macdonald 1892 1895 37 82 94 2 00 40 76
avenue James Rodgers 1655 165 17 165 1850 1890 1890 26 x 114, north side C I Smith	1890 1891 1892 1893 1893 1894 1895 1895 1896 1897 1897 1898 1898 1898 1898 1898 1898
x 100, east side Logan- Thomas Hislop 1893 149 71 3 74 2 00 165 45 side Pape-avenue, Geo W Badgerow 1893 102 98 2 57 2 00 107 55 cor Hazelwoodsay Geo W Badgerow 1893 102 98 2 57 2 00 107 55 147 Lot No. 10, plan M 95,	1890 1891 1892 1892 1893 1890 1890 1890 1891 1891 1891 1891 1892 1893 1893 1894 1895
176 Lot No. 26, plan 865, 20 1891 1892 1893 1893 1894 1895 1895 1896 1890 1890 1890 1890 1890 1891 1891 1892 1893 1893 1894 1895 1896 1890 1890 1890 1890 1890 1890 1890 1890	1890 1891 1892 98 21 2 45 2 00 102 66 146 north side Smith- street
177 Lot No. 28, plan 800 24 5-12 x 134, E side Lo- gan-avenue John McKay 1892 108 39 2 71 2 00 113 10 plan 549, east side Pape- ave., commencing about 1891 1892 91 feet south of Aus- tin-avenue	1890 1891 1891 75 08 1 87 2 00 78 94 247 Lot N, plan 680, 54 x 1890 146 north side Smith- 1892 75 08 1 87 2 00 78 94 146 north side Smith- street James Wolfrey. 1892 113 58 2 84 2 00 118 42
Logan-avenue, n.e. cor. 1891 27 98 70 2 00 30 68 1891 185 Lot No. 5, plan 549, 1891 1892 185 Lot No. 5, plan 549, 1892 185 Lot No. 5, plan 549, 1892 185 Lot No. 5, plan 549, 1893 217 92 8 45 2 00 225 37 116, south side 25 mpson-avenue with the contraction of t	1890 1891 1892 75 08 1 87 2 00 78 94 247 Lot O, plan 680, 62 x 1890 1891 146, north side Smith street I B Johnston 1892 130 44 8 26 2 00 135 70
186 North part 10t No. 25, 1890 1890 1890 1890 1890 1891 1891 1892 1891 1892 1891 1892 1891 1892 1891 1892 1893 189	1890 1891 1892 75 08 1 87 2 00 78 94 106 Lot No. 59, plan 682, 25 x 100, south side Vic. toria-avenue
1889 103 Vacant land, 6-10 acre, 1891 east side of Logan-avenue	1890 1891 1892 75 42 1 88 2 00 , 79 30 107 Lot No. 53, plan 682, 1891
way	1890 1891 1892 75 42 1 88 2 00 79 30 107 Lot No. 54, plan 682, 1891 1892
1889 1890 1890 1890 1890 1890 1890 1890	1891 75 42 1 88 2 00 79 30 Victoria-avenue John Hillstyll 1890
cor. Highland-avenue A. R. Education. 46 6-12 x 110, west side J C Masson 1893 303 72 7 59 2 00 313 31 25 x 114, lotter 1893 303 72 7 7 59 2 00 313 31 25 x 114, lotter 1893 303 72 7 7 59 2 00 313 31 25 x 114, lotter 1893 303 72 7 7 59 2 00 313 31 25 x 114, lotter 1893 303 72 7 7 59 2 00 313 31 25 x 114, lotter 1893 303 72 7 7 59 2 00 313 31 25 x 114, lotter 1893 303 72 7 7 7 7 7 7 7 7 7 7 7 7 7 7 7 7 7 7	1892 75 42 1 88 2 00 79 30 28 x 100, south side of the state of the st
side Logan-avenue A. H. Rundie 45 5-12 x 110, west side Pape-avenue Thos Ashton 1891 62 39 1 56 2 00 . 65 95 Simpson-avenue CJ Smith 1889 Block A, 39 4-12 x 120, H Williams 1892 25 50 x 114, north side	25 x 100, south side with the state of the s
24 x 120, west side Paper WA Luke 1893 88 33 2 21 2 00 92 54 1892 88 33 2 21 2 00 92 54 1890 1890 1890 1890 1890 1890 1890	1890 1891 48 91 1 22 2 00 52 15 157 Lot No. 12. plan 616,
179 Lot No. 45, plan 718, 24 x 120, west side Pape- avenue S W Chandless: 1889 103 Lot No. 4, plan 688, Block F, 40 x 120, east H. H. Williams 1893 90 32 2 26 2 00 94 58 1893 106 00 2 65 2 00 110 65 25 x 114, north side Simpson-avenue CJ Smith	1890 1891 1892 75 42 2 88 2 00 79 29 1894 11, north side Victor-avenue, commencing about 269 4-12 feet east of Broadviewave J F Coleman 1893 149 17 3 73 2 00 154 90
#ide Logan-avenue A. H. Rundle 1889 103 Lot No. 3, plan 688, block F, 40 x 120, east H H Williams 1893 1892 1893 1894 1895 1895 1896 1897 1898 1898 1899 1890 1891 1891 1892 1893 1893 1893 1894 1895 1895 1895 1896 1897 1898 1898 1899	1890 48 91 2 22 2 00 52 13 154 Lot No. 1, plan 516, 1890 1891 1892 1892 1892 1892 1892 1892 1892
B42 Lot No. 6, plan 688, 1889 Block F, 41 x 120, east	1891 48 91 1 22 2 00 52 13 154 Lot No. 2, plan 516, 1890 1891 1892 Victor - avenue, east Victor - avenue, east J. F. Coleman 1892 200 80 5 02 2 00 207 82
1890 230 Lot No. 1, Block F, plan 1891 1892 149 Lot No. 36, plan M 95, 688, 41 x 120, east side 149 Lot No. 36, plan M 95, 1892 149 Lot No. 316, poorth side	1890 1890 1890 1890 1890 1890 1890 1890
20 x 110, west side Pape- W Creelman 1892 181 86 . 4 54 2 00 188 40 Simpson-avenue US Smith 1895 181 86 . 4 54 2 00 188 40 Lot No. 37. plan M 95, 25 x 115, north side	1890 48 92 1 22 2 00 52 14 516, 60 x 110, north 1891 1892
688, 40 x 120, ease 1893 156 33 3 91 2 00 102 24 412 Lot No. 23, plan 40 E. James Pape 1891 1892 1893 1893 181 86 4 54 2 00 188 40 419 Lot No. 38, plan M 95, avenue	of Broadview-ave J F Coleman 1895 200 54
x 119, south side Langiery avenue, west of How Theo. Marteus 1892 1890 1890 1 149 Lot No. 39, plan M 95, 25 8-12 x 115 6-12, N side 25 8-12 x 115 6-12, N side Simpson-avenue	1890 1891 1892 77 30 1 93 2 00 81 23 Eta T avenue Chas Fleming 1893 202 35 5 05 2 00 209 49 Broadview-avenue Chas Fleming 1893 202 35 5 05 2 00 209 49 Broadview-avenue Chas Fleming 1890 246 Lot No. 31, plan 516, 1890 1891
1889 1889 1889 1889 1889 1889 1889 1889	1891 1892 150 39 3 76 2 00 156 15 tor - avenue, east of W H Mulana 1893 199 02 4 97 2 00 208 96 1892 150 39 3 76 2 00 156 15 Broadview-avenue J F Coleman 1893 199 02 4 97 2 00 208 96 1890 1890 1890 1890 1890
1890 110 Let No. 19, Block D, 1890 1890 1890 1891 1891 1892 1893 1894 1895 1895 1896 1897 1898 1898 1898 1898 1899 1899 1899	1891 75 41 1 88 2 00 79 29 tor - avenue, east of W H Mulkins 1893 199 01 4 97 2 00 205 99 1890 1890 1890 1890 1890 1890 1890 1
1689 1890 1890 1890 1890 1890 1890 1891 1891	1891 90 70 . 2 26 2 00 . 94 96 Broadview-avenue, east of W H Markitan 1893 199 01 4 97 2 00 208 98 1892 90 70 . 2 26 2 00 . 94 96 Broadview-avenue, east of W H Markitan 1893 199 01 4 97 2 00 208 98
avenue J D Spears J D Spears 25 x 116 3-12, north side Simpson-avenue CJ Smith.	1891 75 43 1 88 2 00 79 31 tor - avenue, east of W Rithkins 1892 1892 75 43 1 88 2 00 79 31 Broadview-avenue Chas Fleming 1893 202 47 5 06 2 00 209 53 153 Lot No. 11, plan 834, 1890 1891 25 x 100, S side of Vic-
### 1880 1880 1890	1890 1891 1892 75 43 1 88 2 00 79 31 163 Lot No. 12, plan 834, 1890 25 x 100, south side Vic- 25 x 100, south side Vic- 25 x 100, south side Vic- 26 x 100, south side Vic- 27 x 100, south side Vic- 28 x 100, south side Vic- 28 x 100, south side Vic- 29 x 100, south side Vic- 20
110 Lot No. 10. Block side Maplewood-avenue Jos A Huntley. 1893 23 77 59 2 00 26 36 15 Lot No. 3, 50 x 150, 1891 151 Lot No. 3, 50 x 150, 1892 163 163 164 165 165 165 165 165 165 165 165 165 165	1891 1891 188 2 00 79 32 Logan-avenue Ernest Brooks 1893 29 56 74 2 00 32 30 1891 25 x 100, south side Vic. 1891 25 x 100, south side Vic. 1891 1892
## 151 Lot No. 11, block D, plan 826, 30 x 101, south John Jones 1890 151 Lot No. 44, plan M 95, 25 x 116 3-12, north side Simpson-avenue CJ Smith.	1891 1891 75 44 1 88 2 00 79 32 Logan-avenue Ernest Brooks 1893 29 56 74 2 00 39 30 1891 1892 75 44 1 88 2 00 79 32 153 Lot No. 14, plan 834, 1890 1891 25 x 100, south side Vic-
1880 1890 1890 1890 1890 1890 1890 1890	1891 1891 75 44 1 88 2 00 79 32 tor-avenue Ernest Brooks 1893 29 56 74 2 00 32 30 Logan-avenue Ernest Brooks 1890 1891 27 10-12 x 100,S side Vic-
1885 16 Lot No. 6, 50 x 150, 1891 1892 1892 1892 1892 1892 1892 1892	1891 tor-avenue, east of a Fownscone, 1893 32 77, 82 2 00 35 59
plan 820, 30 X 50, 30	

Description of to be Sold rears of

214 Lot W, plan x 130, north row-avenue

218 Lot S, plan x 130, nor withrow-ave 230, north row-avenue.

227 Lot V, plan x 130, north row-avenue.

227 Lot No. 4, 688, 50 x 11 Withrow-avenue.

225 Lot P, plan x 130, nor row-avenue.

215 Lot Q, plan 130, nor row-avenue.

219 Lot Y, plan 130, nor row-avenue.

219 Lot Y, plan 130, nor row-avenue.

219 Lot X, plan 130, nor row-avenue.

219 Lot No. 25 Withrow-avenue.

219 Lot No. 25 x 130, nor row-avenue.

88 Lot No. (x 160, no son-street

88 Lot No.
x 160, no
son stree

88 Lot No.
x 160, no
son-stree

88 Lot No.
x 160, no
son-stree

*88 Lot No. x 160, r son-stre

88 Lot No x 160, son-stre

88 Lot No x 160, son-str

750 Lot N x 160, frey-ax

89 Lot I x 160 frey-ax

89 Lot I x 160 frey-ax

174 Lot x 10 frey-ax

175 Lot x 10 frey-ax

176 Lot x 10 frey-ax

177 Lot x 10 frey-ax

17

15 Lot 11, street 25 We 250 Blin 20 Lot 250 Lo

	The second secon	AY MORNING SEPTEMBER 14 1894	5
WARD I-Continued.	WARD No. 3.	WARD 4Continued.	WARD 4Continued.
Description of Property	Description of Property Sales of the be sold for At-	oll Description of Property of the party of	Description of Property to be Sold for Are to an an area of Taxes.
Description of Property to be Sold for Art to be So	read of Taxes.	A Lears of Large and A Lear of Large and A Lear of Large and A Lear of Large and Large	Name Amount Amou
214 Lot W, Dian M 32, 54 1890 1891 1892 1 18	Division No. 2.	Division No. 3. 64 Lot No. 80, plan 608, 1890 1891 1892	79 North parts lots Nose 1890 1891 1891 1892 1892 1892 1892 1892 1892
1889	north of Cariton-st Isaac Silver 1892 83 19 2 06 2 00 87 18	50 x 150, east side Albany-avenue.	nelly avenue Sid J Davis 1893 155 97 3 90 2 00 151 81
218 Lot S, plan M 32, 54 W L Cheesworth 1891 x 130, north side H G Charlesworth 1892 Withrow-avenue Chas W Parker., 1893 133 50 3 34 2 00 138 8	33 Lot 17 1-12 x 68, house No. 2, north side Rev. G Nixon. 1890 Bishop-street Tor Furnace Co 1891 36 57 91 2 00 39 48	side Brunswick-avenue, 1890 S E cor Lowther-ave J.W. Cowan 1893 188 46 4 71 2 00 195 17 48 Lot No. 183, plan 608, 4 71 188 wast adde Unknown 1889	50 x 140, west side Rath- nelly avenue see see Jas K Kerr 1892 1893 299 04 7 48 2 00 508 52
219 Lot X, plan M 32, 54 1891 x 130, north side With- row-avenue W L Cheesworth 1893 102 51 2 56 2 00 107 0	15 Vacant lot No. 15, 47 4-12 x 124, south side Cawthra-square Unknown	Brunawick-avenue	50 x 140, west side Rath- nelly avenue Jas K Kerr 1892 74 Lot No. 143, plan M 18, 1890
127 Lot V, plan M 32, 54 W L Cheesworth 1891 x 130, north side With W R Cavell 1892 row-avenue George Pepper, 1893 149 02 3 72 2 00 154 7	ham-street, east of Ave- Jas W Holmes. 1892 nue-road John Y Crown 1893 81 95 2 05 2 00 86 00 44 40 Lot No. 8, plan 10 E 1890 1890	84 Lot No. 136, plan M 6, Geo W Booth 1891 50 x 157 6-12, east side Thomas Bryer 1892 Bedford-road Thos M Bryer 1895 464 72 11 62 , 2 00 478 34 54 Vacant strip, 255 x 7, 1890 west side Bedford-road Unknown 1891	50 x 140, west side Rath- nelly avariate and Jas K Kerr. 1892 1893 135 12 2 38 1 2 00 1 140 50 74 Lot No. 144, plan M 18, 1890 1891
127 Lot No. 4, block E, plan 688, 50 x 115, north side Withrow-avenue, east of H P Harrison Logan-avenue, Thos Hislop 1892 100 96 2 52 2 00 105 4	Davenport-road Jos French 1893 118 21 (2 50 2 10 2 10 2 10 2 10 2 10 2 10 2 10	north of Bernard-ave El Henderson., 1892 65 Lot No. 7, plan 762, 40 1897 400 65 10 01 2 00 412 66	50 x 140, west side Rath- nelly avenue
125 Lot P, plan M 32, 54 1890 1891 x 130, north side With- T Heintzman 1892 row-avenue Sarah Lattemer 1893 111 23 2 78 2 00 116 0	West Macpherson-arenue, H T Crawford 1890 east of Avenue-road ; J McLaren 1891 90 05 2 25 2 00 94 30 36 Vacant lot No. 29, plan 10 E, 50 x 104, north Leonard Pears 1891 side Pears-avenue Henry Dent 1893 50 63 1 26 2 00 53 86	x 130, south side Bruns- Dr R J Wilson. wick-place, formerly Ar- Byron J Hill lington-ave, now Lowther C R Rundle 1890 avenue 1890 1893 96 37 . 2 41 . 2 90 . 100 78	Bernard-ave per see John Taylor 1893 231 78 1 8 80 (N 00 1 239 53
125 Lot Q, plan M 32, 54 x 130, north side With- T Heintzman. 1892 row-avenue Sarah Lattemer 1893 109 19 2 73 2 00 113 9	32 Vacant lot, part No. 25, plan 195, 2 2-12 John Wickson 1889	86 Lot F, plan M 47, 25 x Est of Wiggins 1890 140, north side Cotting- & Averlal	50 x 130, east side Spa- J A Buchanan 1892 dina road- me per see W. G Slocombe 1895 243 52 5 03 7 2 00 1 251 72
219 Lot Y, plan M 32, 54 1899 1891 1892 1892 1892 1892 1892 1892	35 Vacant lot No. 25, plan 669, 50 x 178 7-12, Unknown 1891	86 Lot E, plan M 47, 25 x Est of Wiggins 1890 1891 140, north side Cotting- & Averlal	50 Lot No. 77, plan M 2, 1891 1891 1893 242 21 5 05 1 2 00 250 25
220 Lot Z, plan M 32, 54 1890 x 130, north side 1 1891	north side Woodlawn- Wm Clubine 1892 avenue Angus Morrison 1892 175 40 4 33 2 00 179 72 35 Vacant lot No. 53, plan 669, 50 x 176, south side 1890 55 00 179 72	88 Lot M, plan M 47, 25 x F M Appleton 1890 140, north side Cotting- C E E Tyler 1892 ham-street	51 Lot No. 80, plan M 2, 50 x 130, east side Spa- Kerr & Jenkins 1892, dina road, — — John Taylor— 1893 213 50 5 24 2 00 — 220 84 65 Lot No. 2, plan 396, 75
279 Lot No. 8, plan 722, 50 x 126 3-12, north side Wate Clark 1889	Woodlawn-avenue Angus Morrison 1892 55.70 1 39 2 00 59 06 55 Vacant lot No. 54, plan 669, 50 x 176, south side Woodlawn-avenue Angus Morrison 1892 55 69 1 39 2 00 59 06	88 Lot L, plan M 47, 25 x F M Appleton 1890 140, north side Cotting- C E E Tyler 1892 ham-street W. D Hudson 1892 101 02 2 55 2 00 105 57	x 160, west side Spa- dina road m 1895 190 63 272 2 00 1 197 40
Withrow-avenue Josephine Clark 1893 68 76 1 72 2 00 T 72 4 159 Lot No. 22, plan 578, 54 1890 x 130, north side With- 1891 row-avenue, east of L Coleman 1892 193 ct 4 22 2 00 2 200 0	738 Vacant lot No. 55, plan 669. 50 x 176, south Angus Morrison 1890 side Woodlawn-aveShadrack Fawkes 1893 129 76 13 24 2 00 135 00	87 Lot 24 9 1-2-12 x 130, house No. 187, south side Cottingham-street, Jas I Dickey, 1890 91 25 2 28 2 00 95 53	53 Lot No. 201, plan M 6, 1892 50 x 125, west side St. 1893 George street D M Rennie 1893 432 88 10 82 1 R 00 1 445 70
159 Lot No. 21, plan 578, 54 1891	39 Let No. 59, plan 669, 50 x 176, south side Wood- J C Morrison 1890 lawn-avenue Shadrack Fawken 1893 179 78 4 49 2 00 186 27 41 Let No. 74, plan 669, 50 x 175, N side Walker- 1890	1889 1890 1891 x 126, north side Du- pont-street	66 Lot No. 133, plan 698, 50 x 127, east side Walmer- W C Tanner 1892 road on my los year and J W. Boyle 1893 176 E7 8 41 1 900 182 98
row-avenue , 3 F Coleman. 1895 193 09 2 7 190 1895	avenue Angus Morrison; 1891 132 59 3 31 , 2 04 137 90 41 Lot No. 75, plan 660, 67 3-12 x 175, north side 1890	1889 1890 1890 1891 1892 1892 1892	66 Lot No. 132, plan 698, 50 x 127, east side Walmer W C Tanner 1892 1893 176 57 WARD NO. 5.
88 Lot No. 66, plan 756, 66 x 160, north side Wil- son-street E A Macdonald 1893 119 92 8 00 2 00 124 9	Welker-avenue Angus Morrison 1891 179 62 4 50 2 00 186 19 1891 1891 1891 1891 1891 1891 18	pont-street Mary Harris 1893 102 50 2 50 2 50 107 05	Division. No. 1
88 Lot No. 65, plan 756, 50 x 160, north side Wil- son street	Walker-avenue M McConnell 1893 208 33 8 21 2 00 . 215 50	58 Lot No. 54, plan 698, 50 x 1881 125 5-12, north side Du- pont-street Mary Harris 1892 1893 102 50 2 56 2 00 107 06	285 Lot No. 84, plan 765, 36 x 100, east side Atlantice avenue, formerly Exhi- bition-avenue Geo H Stinson 1893 29 64 74 72 00 74 72 00
88 Lot No. 63, plan 756, 56 1891 x 160, north side Wil- son-street E A Macdonald 1893 90 70 2 26 2 00 94 5	Yonge-street, N W Jas G Cook 1892 cor Walker-ave J G Cooper-set 1893 207 05 ; 5 17 2 00 214 22	58 Lot No. 55, plan 698, 50 x 1891 1891 1892 195 7-12, north side Dupont-street Mary Harris, 1892 102 50 2 56 2 00 107 06	285 Lot No. 83, plan 765, 36 x 100, east side Atlantica avenue, formerly Exhi- bition-avenue Geo H Stinson 1893 29 54 75 20 20 20 20 20 20 20 20 20 20 20 20 20
88 Lot No. 62, plan 756, 60 1891 x 160, north side Wil- son-street E A Macdonald 1893 110 27 2 75 2 00 - 115 0	92 South part lot No. 2, plan 663, 7 10-12 x 100, west side Yonge-street, Jas G Cook 1890 north of Walker-ave y J G Cooper 1892 66 44 1 64 2 00 70 10	46 West part lot No. 231, 1891 1891 1892 1892 1892 1892 1892 1892	286 Lot No. 93, plan 765, 34 x 100, east side Atlantic avenue, formerly Exthibition-avenue Miss C Hall 1890 R 24 11 23 1 2 00 11 11 15
88 Lot No. 69, plan 756, 60 1891 x 160, north side Wil-	Division No. 1. 22 Lot 15 x 95, house No. 1889 32, north side Broadway- 1890 place, formerly Kerr's 1891 1891	85 West part lot No. 43, plan 371, 42 9-12 x 138 R L Barwick 1891 north side Elgin ave-Unknow 1892 nucli man R J Windham 1892 237 94 5 95 2 00 245 89	290 Lot No. I and part 2, 1891 1892 1893 212 35 1 50 7 2 00 219 85 1893 212 35 1800 212 35 1800 212 35 1800 212 35 1800 212 35 1800 212 35
eon-street EA Maddonaid 1893 to 41 196 190 190 190 190 190 190 190 190 190 190	Ishe unos Fhinips 1002 101 of -1 2 00 1 2 00	85 Lot No. 42, plan 371, R L Barwick 1890 47 7-12 x 138, north side Unknown	290 Lot No. 5, plan 892, 45 x 127, west side Craw- Ass Post
88 Lot No. 68, plan 756, 60 x 160, north side Wil- son-street E A Macdonald 1893 65 41 1 63 2 00 7 49 0	22 Lot 15 x 95, house No. 1889 34, north side Broadway- 1890 place, formerly Kerr's 1881 lane Thos Phillips 1892 107 12 2 62 2 00 211 86 22 Lot 35 x 99, with house 1889	1889	290 Lot No. 5, Plan 892, 45 x 127, west side Craw- Ass Post
88 Lot No. 67, plan 756, 60 1891 x 160, north side Wil- son-street	No. 22 thereon, and 1880 house in rear, north 1881 side Broadway-place, formerly Kerr's-lane James Kyle 1882 246 27 2 12 2 00 255 1	Honor 1892 Elgin-avenue El J. Winch	290 Lot No. 4, Plan 892, 45 x 127, west side Craw- Asa Post 1892 ford-street as 194 1892 1893 209 27 5 23 1 2 00 216 50
756 Lot No. 56, plan 756, 60 1890 x 160, south side Wolfers-avenue 2 E A Macdonald 1893 196 96 4 99 2 00 203 8	23 Lot 30 x 80, house No. 1890 36, north side Broadway- 1891 place, formerly Kerr's- 1892 lane James Oag 1893 229 53 [5 73 2 2 00 2 27 00	58 Lot No. 40, plan 371, NR Willoughby 1891 50 5-12 x 238, north side R L Barwick 1892 Elgin-avenue R J Winch 1893 286 23 7 15 2 00 295 39	290 Lot No. 3, Dlan 892, 45 x 127, word side Craw Asa Post 1892 ford-street as a large and A Post 1893 209 27 5 23 7 2 00 216 50
750 Lot No. 57, plan 756, 50 1891 1891 1891 1892	23 Lot 12 4-12 x 99, house No. 1889 46, north side Broadway- 1891 place, formerly Kerr's 1892	1890	290 Lot No. 2, plan 892, 45 1890 1891 1892 127, west side Craw Ass Post 1892 1893 209 28 5 25 1 2 00 216 53
frey-avenue, E A Macdonald 1893 216 61 5 41 2 00 224 0	1889 23 Lot 12 4-12 x 99, house 1889 1890 No. 48, N side Broadway- 1891	68 Lot No. 17, plan M 6, 50 x 180, east side Hur-Samuel Crane. 1892 on-street John Harvey 1892 248 14 6 20 2 00 256 34 49 Lot No. 82, plan 698, 50 x 128, east side Kendal- James Curry 1889	291 North Part lot No. 7, Part
frey-avenue E A Maodonald 1895 104 H 4 10 2 00 170 5	place. formerly Kerr's Thos Phillips 1892 104 45 2 61 2 00 109 00	ave, n.e. cor. Bernard-ave Wm Harkness 1891 45 77 1 14 2 00 45 91 49 Lot No. 81, plan 698, 50 x 128, east side Kendall- James Curry 1889	291 South half lot No. 1. plan 892, 20 x 127, west Ass Post. 1893 side Crawford-street. A A Post. 1893 R7 48 2 43 2 00 107 91
750 Lot No. 59, plan 756, 50 1891 x 160, south side Wol- frey-avenue see 21 22 A Macdonald 1893 164 11 4 10 2 00 170 1	32 Lot 11 5-12 x 99, house 1895 No. 50, N side Broadway- 1891 place, formerly Kerr's 1892 lane Thos Phillips 1893 99 34 2 48 2 00 103 89	avenue Wm Harkness 1891 37 93 95 2 00 40 88 1889 1890 1890	116 Lot 17 9-12 x 95, house No. 24, west side Givens E W Barton. 1887 1888 1890 57 76 x 44 2 00 51 20
1889 1890 x 160, south side Wol- frey-avenue = 1 Geo Tennant 1892 1893 143 95 2 60 2 00 149 5	1887 1888 1889 1890	x 128, east side Kendall- avenuea Mary Harris 1893 93 70 2 34 2 00 98 04	116 Lot 17 9-12 x 98, house No. 22, west side Givens 1889 1889 1889 1889 1889 1889 1889 188
88 Lot No. 61, plan 756, 1899	No. 52, N side Broadway-1891 place, formerly Kerr's lase 1893 97 83 2 45 2 00 102 28	49 Lot No. 65, plan 698, 50 1891 1892 1893 270 2 34 2 00 98 04	287 Lot No. 103, plan 765, 36 x 100, west side Pacificary in A Gilly (a last 1890 2 42 1 25 2 90 1 1 70 285 Lot No. 100, plan 765, 36 2 1890 2 42 1 25 2 90 1 1 70
48 5-12 x 160, south side 1892 Wolfrey-avenue Geo Tennant 1893 127 55 - 3 19 2 00 132 7	74 No. 54, N side Broadway- place, formerly Kerr's lane Thos Phillips 1892 1892 1892 1893 96 38 2 40 2 00 100 78	49 Lot No. 64, plan 698, 50 x 128, east side Kendall- avenue Mary Harris 1892 1890 1890 1890 1890 1890 1890 1890 1890	36 x 100; west side Pa- Miss C Hall
173 Lot No. 37, plan 379, 30 x 126; west side War- Estate of M 1892 dell-street	38 33 Lot 14 x 40, house No. 1891 1 east side Isabella- 1 lace William Park 1892 146 99 3 67 2 00 152 66	57 West part lots Nos. 94, 95, 96, plan 608, 50 x 150, south side Lowther, ave- nue, southeast corner Wm Burden 1892 Albany avenue Amel, Watkins 1895 296 65 7 41 2 00 306 06	286 Lot No. 54, plan 765, 32 x 80, east side Pacificaryonue Miss O Hall 1890 7 78 1 19 2 00 11 2 22
174 Lot No. 88, plan 791, 30 x 100, west side West- Chas A Tubby. 1890 avenue	20 2 Lot No. 16, section A, Military Reserve, 81 x 260, S side Wellington- place	78 Lot No. 49, plan M 18 50 x 140, north side Mo- Master-avenue, now parts of lots 14, 13, 12,	286 Lot No. 53, nian 765, 32 x 80 east side Pacific- x 80 east side Pacific- avenue
274 Lot No. 87, plan 791, 30 x 100, west side West- Chas A Tubby 1890 x 100, west side West- Chas A Tubby 1890 Avenue	Division No. 2. 30 Lot 152 3-12 x 120, house No. 483, south side Bloor-street, S W corner	11, plan M 69 Jas K Kerr 1880 13 26 33 2 00 15 59 61 Lot No. 78, plan M 18 Jas K Kerr 1890 50 x 140, north side John N Grant 1880	285 Lot No. 99, plan 765, 36 x 100, west side Pa- Miss C Hall
Division No. 2. 15 Lot 35 x 101, house No. 1890 1891 11, south side Amelia- 1892	Bloor-street, S W corner Brunswick-svenue	West Macpherson-ave- J P Clarke	Wellington avenue, east of Stafford-street Thomas Bryce 1895 121 99 2 05 2 00 127 24 Division No. 2.
26 West part lot No. 41, Scot. Ontario & 1890 330 x 57, north side Manitoba L Co. 1891 Binscarth-road F W Matthews 1893 41 33 1 05 2 00 44 3	67 28 2-12 x 144, east side 1892 1892 142 52 3 56 2 00 148 00 1892 142 52 3 56 2 00 148 00 1893 1894 1895 1895 1895 1895 1895 1895 1895 1895	Macpherson-avenue J P Clarke 1893 120 00 3 00 2 00 125 00 61 Lot No. 76. plan M 18, 50 x 140, north side W. John N Grant 1892 1892 Macpherson-avenue J P Clarke 1892 120 00 3 00 2 00 125 00	21 South part lot No. 306, Est. Sher.Jarvis 1891 plan 574, 90 x 135, west J R Marshall 1892 side Bathurst-street W. G Chisholm, 1893 531 51 13 29 2 00 536 80
29 Lot No. 1, plan 629, 50 x 220, west side Centre- road	144 east side Brunswick- avenue W D McPherson 1893 460 39 11 51 2 00 473 90	1889 1890 62 Lot No. 111, plan M 18, 50 x 108, north side W. Jas K Kerr 1892	22 Lot No. 62, plan 574, 1899 53.3-12 x 125, west side
## Lot No. 2, plan 629, 50 ## 220, west side Centre- foad	38 27 Lot No. 38, plan M 21, F C Brydges 1891 or 486, 63 x 144, west W McBean, les 1892 side Brunswick-ave J Douglas, les 1893 38 27 South part lot No. 39, plan M 21, or 486, F C Brydges 1891 plan M 21, or 486, F C Brydges 1891 13 x 144, west side W McBean, les 1892 13 x 144, west side W McBean, les 1892 14 J Douglas les 1893 63 70 1 59 2 00 67 25	Macpherson-avenue	Bathurst street Henry Godson 1893 203 53 5 5 5 2 00 2 22 Lot No. 63. plan 574 1894 1892 25 3-12 x 125, west side
29 Lot No. 3, plan 629, 50 1890 x 220, west side Centree road road x 20 28 5 10 2 00 211 2	78 plan M 21, or 486, F C Brydges 1891 13 x 144, west side W McBean, les 1892 Brunswick-avenue J Douglas, les 1893 63 70 1 59 2 00 67 29 24 Lot No. 21, plan 467, 40 x 123, west side Huron-	Aaron King & 1892 82 40 2 06 2 00 86 46	Bathurst street Henry Godson 1889
#9 Lot No. 4, plan 629, 50 # 220, west side Centre- road L M Livingston 1893 204 29 5 10 2 00 211 2	street, south of Harbord	76 Lot No. 79, plan M 18, 240 x 33, south side W. James Barry 1892 Macpherson-avenue G. P McKay 1893 257 50 5 44 2 00 265 94	22 Lot No. 64, plan 574, 53 3-12 x 125, west side W H Merritt. 1892 Bathurst street Geo A Greene 1893 223 61 8 59 2 00 231 20
### Part lot No. 45, plan 104, 130 x 110, S side Cres-	29 Lot No. 17, plan 120, 25 Est S Heward 1891 x 107 4-12, south side W G Shaw 1892 Lennox-street	76 Lot No. 80, plan M 18, 1591 50 x 74, south side W. James Barry 1892 1892 112 20 2 80 2 00 117 00 46 Lot No. 84, plan M 18, 1895 1891	23 Lot No. 65, plan 574 1891 1892 1892 Bathurst-street Geo A Greene 8893 385 40 9 55 20 207 D3
BO Lot No. 4 plan 626, or M 16, 50 x 150, wost side Unknown	x 107 4-12, south side W G Shaw 1892 Lennox-street J T Culverwell 1893 57 32 1 44 2 00 60 76	50 x 130, south side W. Macpherson-avenue Chas E Tyler 1893 110 27 . 2 76 2 00 115 03	Bathurst-street, com- mencing about 159 9-12 feet north of Harbord- street, thence north 17
16, 50 x 150, west side Gordon-avenue J Flynn 1892 1893 150 53 3 76 2 00 156 1	29 Lot No. 15, plan 120, 25 Est S Heward 1891 x 107 4-12, south side W G Shaw 1892 Lennox-street J T Gulverwell 1893 50 69 1 27 2 00 53 96	76 Lot No. 81, plan M 18, 50 x 90, south side W. James Barry 1892 Macpherson-avenue G P McKay 1893 122 61 3 07 2 00 127 68 52 North part lot No. 181, plan M 2, 10 x 127 10-12,	feet
50 x 455, north side How- J L Thompson. 1892 ard-street .h J E Thompson 1893 435 13 10 88 2 00 448 (TOUROX-BUIDOU->- *** *** *** *** ****	west side Madison-ave- SM Fiynn 1889 nue.t	Crawford-street., Jas Hodgson., 1895 240 96 7 7 7 7 7 7 7 7 7 7 7 7 7 7 7 7 7 7
21 North part lot No. 43, T and A Bryce. 1880 plan 528, 160 x 142, S Thomas Laine 1890 side of East Roubor-T and J J Long 1891	X 107 4-12, south Gide W G Shaw 1892 1892 1892 136 86 3 49 2 00 142 20	10 x 145, east side Fop- 1 as h Refr. 1897 1ar Plains road, n. e. John N Grant, 1893 cor. Macpherson ave Mary H Birney 1893 58 51 1 46 2 00 61 97	x 100, south side Bloor- street. and see an W. H Merritt. 1893 176 25 X 40 2 00 182 55 1889 1880
ough-street H H Williams 1893 465 37 . 11 64 2 00 479 (18 westerly 35 feet of the east part of let No. 15, 1890 plan 43, 35 x 160, north W L Smart 1892	01 44 Vacant strip, 132 x 3, east side Major-street, n.e. cor. Harbord-street R H Bowes 1884 to 1893 361 09 9 02 2 00 372 1	6 Lot No. 102, plan M 10, and 1892 40 x 130, east side Pop- John N Grant 1892 1879 1889 1889	46 Lots Nos. 9 and 8, plan 605. 52 x 100, south side John Hodson 1892 Bloor-street. 3 and 1893 270 10 6 75 2 00 878 85
Section Sect	28 Lot 100 x 50, with house F G Clements. 1880 thereon, in rear of No. F W Clements 1881 153. east side Robert- F W Clements 1882 200 153. east side Robert- F W Clements 1882	56 Lot No. 103, plan M 18, Jas K Kerr 185- 40 x 120, east side Pop- John N Grant 1892 lar Plains road m is: pa Mary H Birney 1839 : 46 45 : 1 16 2 00 1 49 61	62 Lots Nos, 4 and 5, plan 605, 52 x 130, south side A R Boswell- Bloor-street-se see see lasse W. J. Baines 1889 13 97 1 55 2 00 1 16 22
Total Parts in in a Mary manager was			

THE TORONTO	WORLD FRIDAY MORNING SEPTEMBER	4 1894 4#	E- Continued
WARD 5Continued. WARD 5Cont	inued. WARD 5Co	ntinued, WARD No.	5Continued. WARD
Ch Dang San Servet to Erest San Description of Property to be Sold for Argent San	Description of Property to be Sold for Arrivariant rears of Taxes.	Description of Property to be Sold for Arrivars of Taxes.	d d d d d d d d d d d d d d d d d d d
of the Committee to Division No.	Division No.	o. 3.	sion No. 3.
Division No. 2.	188 189 6 Lot No. 6, plan 616, 25 189 x 137, west side Christie- street	7 Lot No. 47, islan 616, 26 9-12 x 130, L Yorke S side Pendrith-st Est L Yor	Horne-ave., S W cor L Delaware-ave
25 x 110, south side T Marvin, jr 1893 124 42 3 11 1 2 00 129 53 ens-street E W.S. Shipher Street E W.S. Shipher E W.S. Shipher Street E W.S. Shipher E W.S. Shipher E W.S. Shipher	128 17 22 43 2 00 19 65 6 Lot No. 7, plan 615, 25 x 137, west side Christie- Lionel Yorkes 189 atreet Hugh M Graham 189	7 Lot No. 46, plan 616, 26 9-12 x 130, L Yorke S side Pendrith-st Est L Yor	1891 1891 1892 1893 19 10 [48 2 00
1889 N. side Hepbourne-st., N. Harry Sherris. 1890: E cor Delaware-ave	188 189 199 10 Lot No. 5, block D, 11111111111111111111111111111111111	7 Lot No. 45, Plan 616, 26 9-12 x 130, L Yorke S side Pendrith-st Est L Yor	1891 1892 1893 19 10 48 2 00 ril 21 58 60 Lot No. 11, plan 801, 40 x 121, south side Van Horne-ave Eliz
side Bloor-street, a. c. Linknown	80 95 2 02 2 00 84 97 188 189 189 189 189 189 189 189 189 189	7 Lot No. 44, plan 616, 26 9-12 x 130, L Yorke S side Pandrith-st Est L Yor	
1891 1892 1893 1894 1895 1895 1896 Plan 329, 45 x 132, south FL Lee	79 12 1 98 2 00 83 10 64 Lot No. 12, plan 616, 26 186 180 180 180 180 180 180 180 180 180 180	7 Lot No. 43, plan 12 47 54 1 19 2 00 50 73 7 Lot No. 43, plan 130, L Yorke S side Pendrith-st Est L You	The state of the s
West side Crawford-15.	763 72 9 09 1 2 00 774 81 plan 778, 20 x 120, west Ben Lloyd 185 side Christie-street A G Lightbourne 186 plan 778, 20 x 120, west Ben Lloyd 186 plan 778, 20 x 120, west Ben Lloyd 187 plan 778, 20 x 120, west Ben Lloyd 188 plan 778, 20 x 120, west Ben Lloyd 188 plan 778, 20 x 120, west Ben Lloyd 188 plan 778, 20 x 120, west Ben Lloyd 188 plan 778, 20 x 120, west Ben Lloyd 188 plan 778, 20 x 120, west Ben Lloyd 188 plan 778, 20 x 120, west Ben Lloyd 188 plan 778, 20 x 120, west Ben Lloyd 188 plan 778, 20 x 120, west Ben Lloyd 188 plan 778, 20 x 120, west Ben Lloyd 188 plan 778, 20 x 120, west Ben Lloyd 188 plan 778, 20 x 120, west Ben Lloyd	22 42 30 1 05 2 00 45 35 7 Lot No. 42, plan 616, 26 9-12 x 130, L Yorke S side Pendrith-st Est L Yo	
\$40 Lot No. 23 and south 30 1890 1891 1892 1893 1892 1893 1892 1893 1892 1893 1892 1893 1892 1893 1892 1893 1892 1893 1892 1893 1893 1892 1893 1893 1893 1893 1893 1893 1893 1893	253 65 8 59 2 00 364 24 66 Lot No. 6, block C, 18 18 18 18 18 18 18 18 18 18 18 18 18	7 Lot No. 41, plan 616, 26 9-12 x 130, L Yorke 8 side Pandrith-at Est L Yo	
1891 1892 1892 1893 1894 1892 1893 1894 1895 1895 1895 1895 1895 1895 1895 1895	27 99 70 2 00 30 30 30 31 18 18 18 18 18 18 18 18 18 18 18 18 18	90 1 1 2 2 00 58 26 7 Lot No. 40, plan 616, 26 9-12 x 130, L Yorke 8 side Pendrith-st Est L Yo	1889 1890 1891 1892 1892 18 60 46 20 Lot No. 85, pan 744, 25 x 140, south side Ver- mont-ave., 8 E corner mont-ave., 8 E corner manning-avenue
side Churchill-avo., east D D Christie 1892 86 98 2 17 2 00 91 15 of Dovercourt-road	62 73 1 56 2 00 1 66 29 85 Lot No. 2, block D ₂ plan 778, 19 x 120, west side Christie-street M Connell 18 85 Lot No. 1, block D ₂ plan 778, 19 x 120, west	9Q 19 2Q 1 23 2 0Q - 11 43 7 Lot No. 39, plan 616, 26 9-12 x 130, L Yorke. 8 side Pendrith-st Est L Yo	
14, north side Church Robt Dickson. 1892 140 33 3 51 2 00 145 84 128 Part lot 219, plan 574, 23 x 129, east side Manning-avenue	61 15 1 52 2 00 64 67 side Christie-street M Connell 18 86 Lot No. 41, plan 560, 25 18 x 130, east side Clinton-street Joseph Pim 18	90 90 92 93 18 20 45 2 00 20 65 7 Lot No. 38, plan 616, 26 9-12 x 130, L Yorke. S side Pendrith-st Est L Yo	1889 1890 1891 1892 1893 18 ou i.l. 46 2 00 - 21 06 Lot No. 146, plan 765, 36 x 100, west side Atlan- tic-avanue, formerly Ex-
21 x 110, east side George Sinclain 1889	65 85 1 64 2 00 69 49 86 Lot No 35, plan 560, 25 x 130, east side Clinton-street	902 903 904 905 907 907 907 907 907 907 907 907	1889 1890 1891 1892 1893 10 34 [26 2 00 12 66 x 100, west side Atlantic-avenue, formerly Ex-
104 Part lot No. 38, block 1890 1890 1994 South part lot No. 19, 1890 1892 1892 1892 1892 1892 1892 1892 1892	42 00 1 05 2 00 45 05 4 Lot No. 70, plan 560, 25 12 130, west side Clinton-street we see as a pre as Joseph Pim 1 12 1 Lot No. 51 plan 595 25	92 22 25 55 2 00 xc 24 81 7 Lot block A, plan 616, 508 x 79, south side Penderthese, in rear of lots L Yorke, 37 to 56 Est L Yorke	1889 1890 1891 1891 1891 1891 1891 1891
0ssington-avenue Cath Walsh 1891 1891 1002, Eat H Webb 1892	21 Lot No. 51, plan 696, 25 x 181, N side Dupont-street	992 81 89 1 2 04 2 00 1 85 93 8Lot No. 18, plan 616, 26 9-12 x 130, north side L York: Pendrith-st Est L Yor	1889 1890 1891 1891 1892 1892 1892 1892 1892 1892
1889 1890 1890 1891 107 Lot No. 76, plan D 302, 1891 1892 30 x 133, east side Os-	25 13 1 88 2 00 1 20 2 east side Dovercourt-road J G Gunn	810 8 10 1 71 8 8 10 10 19, plan 616, 26 9-12 x 180, north side L York Pendrith-st Est L York	Ke 1997 . 90 98 11 52 . 2 00 41 23 50
1889 1890 1890 1890 1890 1890 1890 1890	56 and 61, plan 506, bounded north by house Henry Godson 1 No. 825 M Godson 1 18 Lot 16 x 32, house No. 819. east side Dover-court-road, lot 5, plan Henry Godson 1 M 158 A W Godson 1	89C 21 55 53 2 00 24 08 Lot No. 20, plan 616, 26 9-12 x 130, north side L York Pendrith-st Est L York	1889 506 Lot No. 27, plan 729, 50 x 127, south side Cle- 1890 1891 1891 1892 20 98 52 1 2 00 5 23 50 700 Lot No. 86, Block D,
1889 x 132, east side Ossing- ton-avenue pq ge Lon & Can L Co	123 59 3 09 2 90 128 68 18 Lot 15 x 132, house No. 827. east side Dover-	890 20 21 51 2 00 22 72 8 Lot No. 21, plan 616, 26 9-12 x 130, north side L York Pendrith-st Est L Yo	1892 20 98 52 2 QQ 23 5Q 700 Lot No. 86, Block D, plan 684, 50 x 175, east side Dufferin-street
239 Lot No. 14, plan 1002, Est H Webb 1892 1889 21 x 110, east side Clin- Richard West. 1892 76 02 1 90 2 00 1 79 92 39 North part lot No. 19, 1891 1002, Est H Webb 1890 1890 1890 1890 1890 1890 1890 1890	120 92 3 02 2 00 125 94 509 Vacant lot 79 x 132, west side Delaware-avenue, part lot No. Henry Godson,	889 891 892 893 895 217 35 5 43 2 00 224 78 8 Lot No. 22, plan 616, 26 9-12 x 130, north side L York Pendrith-st Est L Yo	1889 0890 1891 1891 1892 1893 1894 1895 1895 1896 1896 1896 1896 1896 1896 1896 1896
240 Lot No. 15, plan 1002, Est H Webb 1882 71 58 1 78 2 00 1 75 36 40 Lot No. 8, block C, plan 430, 50 x 128 6-12, east side Shaw-street Mrs M A Booth 1893 1880 1	40 85 1 02 2 00 43 87 69 28 1 73 2 00 73 01 509 Lot 16 x 132, house No. 332 west side Dela- Henry Godson. ware-avenue	583 5890 5891 5892 5893 57 52 2 43 2 90 = 50 95 8 Lot No. 23, plan 616, 26 9-12 x 130, north side L York Pendrith-st Est L York	1889 1890 1891 1891 1891 1891 1891 1891
21 x 110, east side Clin- Richard West. 1893 39 49 98 2 00 42 47 40 Lot No. 3, block C, plan 430, 50 x 128 6-12 east side Shaw-street Robt Miller 1889	6 20 1 15 2 00 8 35 509 Lot 16 x 132, house No. 334. west side Dela- Henry Godson.	1891 1891 1892 1893 57 52 1 43 2 00 50 95 8 Lot No. 24, plan 616, 26 9-12 x 130, north side L Yorl Pendrith-sum Est L Yorl	1889 1890 1890 1891 1892 1892 1892 1892 1892 1892 1893 1894 1895 1895 1895 1895 1895 1895 1895 1895
241 Lot No. 28 x 121, west side Katie McConnell 282 x 121, west side Katie McConnell 282 x 121, west side Katie McConnell 283 x 121, west side Katie McConnell		1880 1890 1891 1892 1893 66 74 1 67 2 00 60 41 8 Lot No. 25, plan 616, 26 9-12 x 130, north side L Yorl Pandrith-st Est L Yo	1889
1889 1890	0	1889 1890 1891 23 95 60 2 00 26 55 1891 23 95 60 2 00 26 55 8 Lot No. 26, plan 616, 26 9-12 x 130, north side L Yor Pendrith-st Est L Y	1889 1890 1891 E. M. 1891 1891 1891 1891 1891 1891 1891 189
21 x 110, east side Clin- Richard West. 1892 1893 40 76 1 02 2 00 43 78 120 Lot No. 2, block C, plan Samuel Hall 1890 1890 1890 1890 1890 1890 1890 1890	8 Lot No. 19, plan 388, 28 x 167, south side Edward Scott Essex-st., formerly St. Richard Bowles Thomas-avenue 22 Richard Bowles	1890 1891 1892 1893 1895 1899	1889 1890 1891
1891 1892 1893 1894 1895 1895 1895 1895 1896 18	8 East 1-2 lot No. 20, plan 58, 14 x 167, S Edward Scotta. side Essex-st., formerly Richard Bowles St. Thomas-ave Richard Bowles	1890 1891 1892 1893 1890 1890 1890 1890 1890 1890 1890 1890	1889 1890 1891 1891 1892 1892 1892 1892 1892 1892
256 Lot No. 1, plan 1002, Est H Webb 1892 21 x 110, east side Clin- Richard West. 1892 1893 59 31 1 48 2 00 52 79 122 North part lot No. 5, Lightbourne 1890 1890 1891 W. side Shaw-st 4 HR Tilley 1882	222 296 11 7 40 2 00 7 305 51 51 10-12 x 120, N side Hallam-st., N W. corner Peeston-avenue see as A Dixon	1890 1890 1890 1890	1889 1890 1891 1801
132 Lot 110 x 154, west side Clinton-street, south of Dr W w Aikins Clinton-place of M Cl	120 1 1 1 1 1 1 1 1 1 1 1 1 1 1 1 1 1 1	1890 8 Lot No. 30, plan 616, u891	1889 74 Lot No. 14, plan 696, 1 x 132 8-12, north significant from 1890 75 1891 76 1892 76 1892 77 1892 78 189
1889 1891 1882 1883 1884 1884 1885 1886 1887 1888 1889 1889 1889 1889 1889 1889	1 am-street A Dixon	1880 1890 1890 1890 1890 1890 1890 1890	Orke 1893 19 04 - 1 47 2 200 21 51 74 Lot No. 15, plan 696, 2 132 8-12, north si 1890 1890 1891 1892
126 North part lot No. 12, 1890 1891	90 90 91	1889 1890 1892 3 07 07 2 00 1 5 14 8 Lot No. 32, plan 616,	1893 19 04 1 47 2 00 1x 21 51 74 Lot No. 16, plan 695, x 152 8-12, north 81 Fermanagh avenue
## South from south side of 1892 1893 42 84 1 07 2 00 45 91 141 Lot No. 5, block C, 18 15 141 Lot No. 58, block O, 18 189 1892 22 23 2 00 11 45 E side Shaw-street Mrs E Pirie 1889 22 23 2 00 11 45 E side Shaw-street Mrs E Pirie 1889 188	90 191 171 86 67 Lot No. 14, block Ben Lloyd	1890 1892 1893 31 69 60 200 34 58 8 Lot No. 33, plan 616, 26 9-12 x 130, north side L Vo.	1889 1890 1890 1890 1890 1890 1890 1890
BO Lot No. 37, block Og plan 329, 48 x 137, west c Kennedy 1889 9 22 23 2 00 11 45 Plan 571, 50 x 128 6-12, E side Shaw-street Mrs E Pirie 1889	990 191 192 165 73 4 14 2 00 171 87 67 Lot No. 15, block Ben Lloyd D, plan 778, 20 x A G Lightbourne 112, north side Mel- R Cameron ville-avenue N Cameron N Cameron	1891 1893 31 69 200 . 34 38 8 Lot No. 34, plan 616, 26 9-12 v 130, porth side J. V.	1893 18 84 T A7 2 00 21 31 1889 1890 1890 1890 1890 1890 1890 1890
50 South part lot No. 36, 4 x 137, plan 329, west 4 side Concord-ave	12 North part lot No. 3, plan 814, 30 4-12 x 120, east side Ossington avenue	1889 : 5 38 13 . 2 00 . 7 51 Pondrith-st Est L	Yorke 1893 18 84 arr 47 2 00 2 21 31 89 Lot No. 57, plan 727, x 132, north side 6 den-avenue 1891
plan 329, 30 x 200, and Mary A Fryer, 124 East 1-2 lot No. 10, 10, 10, 10, 10, 10, 10, 10, 10, 10,	83 Lot No. 7, plan 814, 54 5-12 x 120, east side Ossington-ave N E cor John L Kerr Warren-avenue Henry Johnson 890 891 7 7 81 2 00 158 44 x 120, east side Ossing- John L Kerr 882 x 120, east side Ossing- John L Kerr 882 x 120, east side Ossing- John L Kerr Henry Johnson 814, 64 x 120, east side Ossing- John L Kerr 168 x 120 x 12	1892 1890 - 165 29 2 00 - 13 95 8 Lot No 36, plan 616, 26 9-12 x 130, porth side L. V.	1889, 1890 89 Lot No. 58, plan 727, x 132, north side (den-avenue
plan ost side Dover- JS Feed	889 214 Lot No. 38, plan 807, 20 x 100, north side F&F Phillips City-ave., N E corner M C Phillips	1890 1891 1892 1892 1892 1892 1892 1892 1893 1894 1892 1894 1894 1894 1894 1895 1895 1896 1897 1897 1897 1898 1898 1898 1898 1898	gsworth 1890 8 14 - 20 2 00 10 24 928, 69 5-12 x 70, no side Garden-avenue, I cor. Sunnyside-ave
102 Lot No. 7, 5100 and 12 and	885 241 94 25 Lot No. 37, and west F & F Phillips. 889 6 9-12 feet to No. 36, M C Phillips.	1889 1890 18891 1882 60 96 1 52 2 00 7 64 48 88 Lot 15 x 120, north 10	90 Lot No. 36, block
223 4 102, plan D. 1889 1890 11 59 29 200 135 North part lot No. 148, 48-12 x 102, plan 748 John Kerr	890 : 3 79 QQ 2 00 - 5 88 7 East part lot No. 52, plan 616, 16 6-12 x 130, L Yorke	1880 1890 1890 1891 1892 1892 1892 18 2 2 00 15 14 89 Lot 16 x 125. east side	1893 13 99 1 35 7 2 00 1 16 34
1889 1890 1891	NO. 5. 7 West part lot No. 52, plan 616, 10 3-12 x 130, L Yorke,	1889 1890 4 21 10 2 00 6 51 813 W E	1891 1892 1893 54 17 1 35 2 00 87 52 172 Lot No. 10, plan 713, north side of den avenue
1889 1881 1892 198, 25 x 125, west side Wm Cuthbert. 1882 77 45 1 84 2 00 77 29	1889	1889 1890 1891 1890 1891 1890 1891 1889 1889	Rowney 1892 1892 1893 25 91 90 2 00 7 38 81 807 Lot No. 11, plan 581 2 1890 1 1892 77 85 1 24 2 00 38 99 Vard-avenue
110 South part 15t Av 133, plan D 302, 40 x 133, west side Givens-street, west side Givens-street, and Lon & Can L Cd 1891 55 67, 1 39 2 00 59 06 Christie-street Joseph Pim	1893 134 91 3 37 , 200 140 28 7West part lot No. 59, plan 616, 13 9-12 x 130, L Yorke	0892 10 54 1 26 2 00 12 80 77 Lot No. 13, block H, plan 622, 44 x 132, 8	1893 37 85 , 94 2 00
#11 Lot No. 65, plan D 1891 1891 1891 1891 1891 1891 1891 18	1892 1893 130 66 1 3 27 . 2 00 1 135 93 616, 26 9-12 x 130, L Yorke Est L Yorke S side Pendrith-st Est L Yorke.	1892 19 98 1 50 2 00 22 40 side Shanly-st. S E cor Dovercourt-road M	1891
Givens-street	1889 1890 1891 1892 1893 452 86 11 38 T 200	LOVA STREET AS A SA STREET AS ASS ASS ASS ASS ASS ASS ASS ASS ASS	augherty 1893 , 51 42 , 1 23 , 20 , 4 772, 15 x 232, east Indian-road with the

TIGHT BINDING

	The state of the s	IN CHANCE	WARD 6Cont	CURAVE	WARD 6Co	THE RESIDENCE OF THE PARTY OF T	WARD 6Cor	tinued.
the three	WARD NO. 5-C	ontinued.	WAND O-COM	The second second second	ollo.	Commis-	Oilo Baselption of Property	Taxes in Commis-
Total	Description of Property to be Sold for Arrears of Taxes.	Trotal Treat	in Arrows Arrears Consider Con	Description of Property is to be soil for Ar-	Description of Property to be Sold for Ar- rears of Taxes.	Arres for arrest for Total	Description of Property to be Sold for Ar- rears of Taxes.	mount of Arrester for harges for tiath
1 1 1	1 1	Amoun Charge	Division No.	ol v	Division N	0. la	Division No.	2.
00 7 21 50 1	8 Lot No. 15, plan 861, 52 1889 2 117, south side Van Horne-ave., S W cor L Security Co. 1893	48 1	ot No. 5, plan 772, 1891 1 2-12 x 205, east side ndian-road	80 17 2 00 2 00 84 17	787 Water lots on Liake 189 189 189 189 189 189 189 189 189 189	2 325 46 8 13 2 00 335 59	80 Lot No. 38, plan 324, 30 1890 x 166, north side Col- A Ardagh 1891 lege-street A Leonard 1892 80 Lot No. 37, plan 324, 30 1890	153 30 3 84 2 00 159 14
1 , 1	Delaware-ave	605 2	1-2 acres, with house 1889 hereon, west side In- dan-road Wm Jones 1893	294 02 7 35 2 00 303 37	789 Water lots on Lake Shore, 436 x 660, being John Maughan 188 189 189 189 189 189 189 189		80 Lot No. 37, plan 324, 30 x 166, north side Col- A Ardagh 1891 lege-street	153 30 3 84 2 00 159 14
"x - M(pr	Preston M Perrier 3890 10 Lot No. 11, plan 861, 40 1891 1892	42 18 1 05 2 00 45 23	ot No. 134, lan 765, 36 H.A McKinnon 1890 1100, east side Jeffer & F F Andrews 1892 on-avenue Thos Hughes 1893	66 12 1 65 2 00 69 77	790 Water lot on Lake 188 Shore, No. 54, 60 x Barwick 189	00	lege-street	12 76 . 31 2 00 . 18 07
())) () () () () () () () () () () () ()	Herne-ave Eliz A Harris	177 41 4 43 2 00 183 84	ot No. 134, plan 765, 36 H A McKinnon 1881 (100, east side Jeffer- & F F Andrews 1892 (on-avenue Thos Hughes 1893	66 11 1 65 2 00 69 76	814 Lot No. 18 and part 17, plan, 468, 59 x 132, north J Fisken	146 60 3 66 2 00 152 26	506 Lot No. 13, plan 708, 50 x 100, north side College-street	12 76 . 31 2 00 15 07
00 3 21 58	Horné-avenue Eliz A Harris 1889 2890 1691	The second secon	Vacant strip, 988 feet, south side King-street John Beaty 1892	2542 96 63 57 2 00 2608 53	Division N 23 Lot No. 1, 60 x 186, N side Atkins-avenus, n.e. cor. Brock-ave Annie Britton 38	10. 2.	73 Lot No. 95, plan 729, 50 x 127, north side Cle- W H P Clem't ment-avenue ; Unknown	80 74 , 2 24 , 2 00 , 93 98
00 - 91 58	mont-avenue J W Phillips 1893	629	Lot No. 7, plan 510, 30 Toronto Land 1890 x 132, north side Lucas- & Loan Co 1892 treet	41 88 1 04 2 00 44 92	82 Lot 14 10-12 x 78 6-12, north side Atkins-ave., Alf Johnson now house No. 16 Richard Hayes 181	90 91 12 20 30 2 00 14 50	x 127, north side Cle- W H P Clem't 1890 ment-avenue ; Unknown 1893 551 Lot No. 23, plan 587, 20 x 120, south side Co-	30 24 1 75 2 00 7 32 99
00 21 00	2C Lot No. 83, plan 744, 25 x 140, south side Ver- F Phillips 1892 mont-avenue J W Phillips 1889 1889	79 76 1 99 2 00 83 75	x 121, north side Lucas- street R Nurmberger 1891 1895 Lot No. 46, plan 840, 25	30 58 76 2 00 35 34	82 Lot 14 10-12 x 78 6-12, Alf Johnson north side Atkins-ave., Richard Hayes now house No. 18 Unknown	90 24 39 61 2 00 27 00	bourg-avenue Jos Bailey 1889 552 Lot No. 30, plan 587, 20 x 120, north side Co- S G Smith 1889 bourg-avenue Jas Carnegie 1883	18 86 47 2 00 21 53
2 00 - 21 04	20 Lot No. 84, plan 744, 25 x 140, south side Ver F Phillips 1892 mont-avenue J W Phillips 1882	79 75 . 1 99 . 2 00 83 74 629	street R Nurmberger 1895 Lot No. 45, plan 840, 25 x 121, north side Lucas- street R Nurmberger 1893	30 58 76 2 00 33 35	1, south side At- Mrs M Atk son 18 kins-avenue Richard Hayes 18 18 486 Lot 14 6-12 x 121, house Mes M Atk son 18		2 Lot 23 2-12 x 130, house No. 62, now No. 160, west side Dovercourt- road James Swift 1892	169 38 A 23 2 00 175 61
200 + 200	20 Lot No. 85, pan 744, 25 x 140, south side Ver- mont-ave., S E corner F Phillips 1892 Manning-avenue, J W Phillips 1893	199 93. 5 00 2 00 206 93	Lot No. 44, plan 840, 25 x 121, north side Lucas- street	76 2 00 1 33 35	kins-avenue	82 22 48 56 2 00 25 04 190 11 1 1 1 1 1 1 1 1 1 1 1 1 1 1 1 1 1	12 Lot No. 3, plan 427, 1890 62 2-12 x 120, east side 1892 Dufferin-street T. Hennessey 1893	131 58 3 29 72 00 136 67
No. of	10 Lot No. 24, block B, 1890 plan 778, 20 x 110, S side Yarmouth-rd, for- merly Harold-ave Chas Cully 1893	28 30 70 2 00 31 00	East part Lot No. 32 plan 590, 18 x 127 5-12, south side Lennox-street a.e. cor. Sunnyside ave Mrs W Gaynor 1890 Vacant lot, 61 3-12 x	54 26 1 35 , 2 00 57 61	486 Lot 16 x 121, house No. 7, south side At- Mrs M Atk'son kins-avenue Richard Hayes 18	90 18 89 47 2 00 21 52	12 Vacant strip, 7 11-12 x 611, east side Dufferin- street, north of Lawlor- avenue, excepting the 1891	
17.1.1	WARD, N	U. O.	190, north side Lorne-Central Bank. 1889 crescent	50 71 1 26 2 00 7 53 97	70 Lot No. 3, plan 664, 33 6-12 x 111, west side Cormack Alhambra-street Flanagan	990 191 193 193 194 195 196 197 198 199 199 199 199 199 199 199 199 199	66 feet taken for exten- sion of Gladstone-ave F P Lee., 1892 13 Lot No. 55, plan D 121, Farm L & S Co 1891	71 26 . 1 78, . 2 00 . 75 04
2 00 21 00	596 Lot No. 146, plan 765, 36 x 100, west side Atlan- tic-avanue, formerly Ex- hibition-avenue Robert Moore. 1893	25 74 64 2 00 28 38 698	Part Lot No. 21, W Fawcett 1890 plan 443, 33 x 100 — Leach 1891 north side Lorne- W Spaulding. 1892 crescent	94 63 - 2 00 98 99	71 Lot No. 2, plan 664, 33 6-12 x 110, west side Alhambra-street A O Wheeler.	991 993 27 18 93 2 00 40 11	50 x 176, east side Duf- B Cumberland 1892 ferin-street	60 90 1 51 2 00 64 41
2 00 1 12 60	1886 x 100, west side Atlan- tic-avenue, formerly Ex- hibition-avenue	53 74 1 34 2 00 57 08 699	Mowat avenue	65 30 1 63 2 00 68 93	71 Lot No. 1, plan 664, 35 2-12 x 109, west side Alhambra-street A O Wheeler. 31	891 892 893 77 12 1 93 2 00 81 05	50 x 176, east side Duf-B Cumberland 1892 ferin-street	63 19 1 58 2 00 66 77
2 00 107 74	1891 Lot No. 141, plan 765, 36 x 100, west side Atlan- tic-avenue, formerly Ex- J Shuter 1891 hibition-avenue Amelia Francis 1893	63 74 1 34 2 00 51 00 1	0 Lot No. 75, Block C, plan 684 50 x 125, west	97 44 2 44 2 00 101 88	92 Lot No. 18, plan 473, 50 11 x 126, north side Boustead-avenue O K Horning.	891 892 74 56 1 86 2 00 78 42	13 Lot No. 50, plan D 121, 1890 50 x 176, east side Duf- 1892	68 19 1 58 2 00 56 77
2 00 1 23 64	598 Lot No. 138, plan 765, 36 x 100, west side Atlantic-avenue, formerly Exhibition-avenue	2 65 90 1 60 2 00 67 50 70	side Mowat-avenue Harry Brown 1890 C Lot No. 74, Block C, plan 684 50 x 125, west side Mowat-avenue Harry Brown 1890	15 20 38 2 00 17 58	92 Lot No. 19, plan 473, 50 x 126, north side Boustead-avenue O K Horning.	891 892 893 74 56 1 86 2 00 78 42	ferin-street	74 80 1 82 2 00 78 62
2 00 15 23 54	799 Parts lots No. 19 and 20, plan 429, 64 x 104 189 east side Brockton-road, north of Noble-street W Abcrcrombie 189	2 2 235 96 5 89 2 00 243 85	1889 1890 8 Vagant lot, 35 x 143, N 1891 1805 Pearson-ave west 1892	3 170 08 4 25 2 00 176 3	440 Lot No. 3, plan M 44, 40 x 120, south side Bloor-street, s. w. cor. Dr J McCon'l 1 Churchill-ave Unknown 1	891 892 893 147 94 3 70 2 00 15 153 64	ferin-street Robert Grant 1893 14 Vacant lot, 132 x 165, 1891 west side Dufferin-street, w Collard 1893 south of Dundas-street W Collard 1893	593 45 74 84 7 00 7 510 99
11/644114	506 Lot No. 87, plan 729, 50 x 127, south side Cle- ment-avenue John Howson 189	1 2 2 3 74 28 1 85 2 00 78 13 63	of Sorauren-ave, Unknown 1899: 1 East part Lot No. 11, plan 590, 18 x 146 3-12, north side Pearson-ave- nue, formerly Wolsley- 1891	Section 2 to the section of the section 221 to	441 Lot No. 2, plan M 44, 62 x 120, south side Bloor-street, house No. Dr J McCon't. 1457	890 891 892 893 211 53 5 29 2 00 218 82	south of Dundas-street W Collard 1893 14 Vacant lot, 132 x 165,	535 68 13 39 2 90 551 07
2 00 = 23 60	700 Lot No. 86, Block D, plan 684, 50 x 175, east side Dufferin-street Harry Brown. 189 Lot No. 73, plan 684, 189	0 82 24 2 06 2 00 86 30 77	nue, formerly Wolstey- avenue Mrs W Gaynor, 1804 5 Part Block A, plan 453, 16 x 120, north side Queen-street EG Kinzinger, 1893	135 74 3 39 2 00 141 1 61 46 1 63 2 00 64 9	442 Lot 70 x 209 (rear) south side Bloor-street, east of Indian-road, house W Guthrie	890 891 892 37 13 4 92 2 00 40 05	109 Vacant lot 123 6-12 x 1890 340. east side Dufferinstreet, north of Dundas-street	1063 66 26 59 = 2 00 1092 25
2 90 1 23 50	599 Lot No. 73, plan 684, 50 10-12 x 175, east P H Drayton. 188 side Dufferin-street Uuknown		2 Lot No. 4, plan 397, 36 9-12 x 107, north side Queen-street, n.e. corner Geo H Brady. Callender-street R H Bowes 1893	181 65 4 54 2 00 188 1	449 Vacant strip, 1 x 444, south side Bloor-street, Unknown coutheast cor. Syming- Toronto Land ton-ave	1889 1890 1891 1892 13 14 32 2 00 15 46	455 Lot 30 x 102, east side Dufferin-street, south Bloor-street, being r't 1881 parts lots Nos. 1 and 2,	יייייייייייייייייייייייייייייייייייייי
2 00 1 23 50	180 Lot No. 87, Block D, plan 684, 50 x 175, east level Brown. 189 aide Dufferin-street Harry Brown. 189 and 189 aide No. 85, Block D, Wm Byan, Lot 188 and 189	3 82 23 2 06 2 00 86 29	1 Lot No. 8, plan 840, 26 1890 180, east wide Rouces valles-avenue Mary Hickey	82 590 a 2 06 2 00 86 6	451 Lot part No. 3 B, plan 1806; 32 x 130, south side Bloor-street, west of J B Laing & Brock-avenue J W McHarry	1890 1891 1892 102 45 2 56 2 00 107 01	plan D 121 Robt Brown 189 691 North half lot No. 4, 33 Emily Stowe x 67, west side Delaney. Est late W. H. crescent, formerly Maude C Kerr 189 street Unknown 189	24 27 60 2 00 25 87
2 00 23 50	POl Loc No. 25, Block D. Wm Ryan, L. 188 plan 684, 50 x 175, east Bolster, John 186 side Dufferin-street Scully, T Flynn, 186 F. P. Lee, W B Moffatt,	01 20 20 3 185 43 4 63 2 00 192 06	11 Lot No. 9, plan 840, 26 1891 x 120, east side Honces 1892 valles-avenue 1893	5 82 59 2 06 2 00 86 6	451 Lot part No. 4 A, plan 300, 50 x 130, south side Bloor-street, west of J B Laing Brock-avenue	1891 1892 1893 155 99 3 90 2 00 161 89	591 South half lot No. 5, 38 Emily Stowe	
2 00 X 23 60	76 Lot No. 20, plan 443, 56 8-12, x 160, nor. side H Lamport 18: Dominion-street, for- Capt H Cooper merly Rose-avenue Unknown 18:	92 127 79 3 19 2 00 132 98	1 Lot No. 10, plan 840, 25 1890 1890 1890 1890 1890 1890 1890 1890	92 5 82 59 2 06 2 00 86 6	300, 60 x 130, south side Bloor-street, s. q. cor. J. B. Laing, Margueretta-street J. W. McHarry. 455 Part Lot No. 1, plan	1891 / 1892 / 1893 552 86 15 07 2 00 567 93	638 Lot 14 6-12 x 85, west side Delaney-crescent, formerly Maude street, now house No. 41 H Laforce 189	0 1 12 85 1 39 2 00 15 17
2 00 - 23 50	184 Lot No. 13, plan 454, 52 W. C Hewish 18: x 150, east side Dowling A. G Hewish 18: avenue W.m Tolton 18: 18: 18:	92 05 248 02 6 20 2 00 256 22	42 Lot No. 6, plan 840, 28 1-12 x 120, east side Roncesvalles avenue, n. e. cor. Lucas-street J Hoodless	2 3 '136 89 ' 3 42 ' 2 00 ' 142 :	D 121, 52 x 100, south dide Bloor-street, S E cor. Dufferh-street Robert Brown 455 Part Lot No. 2, plan	1891 1892 1893 301 25 7 53 2 00 310 78	638 Lot 14 6-12 x 132, west 's side Delaney-crescent, formerly Maude street, now house No. 43 H Laforce 183	0 12 85 2 32 2 00 15 17
	plan 427, 40 8-12 x 165, Orr & M'Burn'y east side Dunn-avenue. Alfred J Hunt 18	92 93 176 21 4 40 2 00 182 61	42 Lot No. 7, plan 840, 26 x 120, east side Ronces- valles-avenue	9 3 82 31 2 05 2 00 86 3	D 121, 50 x 100, south side Bloor-street, east of Dufferin-street Robert Brown,	1891 1892 1893 250 11 6 25 2 00 258 36 1890	638 Lot 14 6-12 x 132, west side Delaney-crescent, formerly Maude street, now house No. 45 H Laforce 189	0 12 87 . 32 . 2 00 15 19
2 00 3 23 60	74 Lot No. 20, plan 696, 50 x 132 8-12, south side Fermanagh avenue Dunc McGibbon 18 74 Lot No. 19, plan 696, 50	90 91 92 93 97 2 47 2 00 103 34	46 Lot No. 8, Block E, plan 189 28, 50 x 120, west side Sunnyside-ave Dan Erkwood. 189	2 3 100 45 2 51 2 00 104 1	x 100, south side Bloor- street west of Dover- G H Hackborn qourt-road	1891 1892 1893 143 36 3 08 2 00 148 44	473 Lot No. 18, 50 x 150, south side of Dewson-street, west of Dover-Unknown	72 92 1 82 2 00 1 76 76
2 00 21 51	74 Lot No. 19, plan 696, 50 x 132 8-12, south side Fermanagh avenue Dunc McGibbon 18 74 Lot No. 18, plan 696, 50 16	93 98 87 2 47 2 00 103 34 90 248	46 Lot No. 7, Block E, plan 288, 50 x 120, west side Sunnyside-ave Dan Erkwood 189	92 3 100 45 2 51 2 00 104	x 100, south side Bloor- street, west of Dever- G H Hackborn court-road C H Lund	1891 1892 1893 143 37 7 3 08 2 00 . 148 48	59 East part lot No. 9, plan 367a 1 x 132, south side B Westwood Dundas-street, W Pinkerton	10 2 6 58 16 2 00 7 2 2 2
2 00 1 21 51	Fermanagh avenue Dune McGibbon	98 86 2 47 2 00 103 33 1 990 991	96 Lot No. 3, Block D, plan 189 189 189 189 189 189 189 189 189 189	91 56 2 24 2 00 95	east of Symington-ave- nue	1889 1890 1893 214 42 5 36 2 00 221 76	61 Lot No. 7, plan 663, A C Macdonell 24 9-12 x 110, south side A D Macdonell 180 Dundás-street J D Macdonell 180 Macdonell 1	12 145 70 7 3 65 7 2 00 151 35
200 1521 51	x 132 8-12, south side Fermanagh avenue Dunc McGibbon 14 74 Lot No. 14, plan 696, 50 x 132 8-12, north side	990	532 Lot No. 8, Block D, plan 928, 50 x 120, west side Chas H Jaggar Sunnyside-avenue Jas McKenzie 532 Lot No. 11, Block D,	92 93 78 86 1 97 2 00 82	83 Clarens-avenue	1889 1893 45 73 1 14 2 00 1 48 8	Dundas-street	102 145 70 3 65 2 00 151 38
2 00 7 21 51	Fermanagh avenue Duno modisoba	390	552 Lot No. 11, Block D, plan 928, 50 x 120, west side Sunnyside ave Robt Rodgers 189 532 Lot No. 12, Block D, plan 928, 50 x 120, west side Sunnyside ave Robt Rodgers 189	90 41 80 1 04 2 00 44 90 53 41 80 1 04 2 00 44	place	1890 5 18 07 2 00 5 2 1890 5 19 07 2 00 5 2	5 61 Lot No. 5, plan 663, A C Macdonell 181 24 9-12 x 110, wouth side A D Macdonell 181 Dundas-street J D Macdonell 181 A S Macdonell 181 6 61 Lot No. 6, plan 663 A C Macdonell 88	10 145 70 3 65 2 00 151 3A
200 1 21 50	x 132 8-12, north side Fermansgh avenue Dunc McGibbon		side Sunnyside ave Robt Rodgers 188 652 Lot No. 13, block D, plan 928, 50 x 120, west side Sunnyside-ave Robt Rodgers 188	90 54 70 1 36 2 00 58	133 Vacant lot, 25 x 102, south side Brampton J Armstrong place John J Cook		61 Lot No. 5, plan 663 A C Macdonell 18 24 9-12 x 110, south side A D Macdonell 18 Dundas-street J D Macdonell 18 61 Lot No. 3, plan 663, A C Macdonell 18 24 9-12 x 110, south side A D Macdonell 18 Dundas-street J D Macdonell 18 Dundas-street J D Macdonell 18	91 22 25 145 70 3 65 2 00 151 35 90 91
12 3	F91 Lot No. 10, plan 613, 50	892 893 73 39 1 83 2 00 77 22	789 Lot No. 104, plan 431, 70 Unknown	92 407 80 10 19 2 00 419	547 Lot 26 x 123, house No. 70, now No. 76, west side Beaconsfield-ave A C Clements 608 Lot 26 x 123, house No. 72, now No. 78, west side	1889 : 48 42 / 1 21 2 00 51 6	61 Lot No. 2, plan 663, A C Macdonell 18	33 145 70 3 65 2 00 151 38 90 11 1 1 1 1 1 1 1 1 1 1 1 1 1 1 1 1 1
21 52	Roullie-street Wm Dixon \$19 East part Lot No. 9, 1 plan 509, 24 x 132, nor. 1 side Fern-avenue, for- merly Cherry-st P H Clinkinboomer	890 891 882 863 70 08 1 75 2 00 73 83	789 South part Lot No. 103, Unknown	92 58 25 1 45 2 00 61	616 South part Lot No. 6, plan 677, 15 x 100, east A W Abbott	[1] · · · · · · · · · · · · · · · · · · ·	6 Dundas-street J D Macdonell 18 A S Macdonell 18 61 Lot No. 1, plan 663, A C Macdonell 18	90 91
2 00 21 51		890 891 892 893 54 92 1 37 2 00 58 29	x 140, west side Tyndall W S Lee	95 73 58 1 83 2 00 77 89 90 91 275 47 5 91 9 00 944	617 Vacant lot, 50 x 133 6-12 west side Brock-avenue, Unknown north of College-street W. Lawlor	1890	Dundas-street J D Macdonell 10 A S Macdonell 18 18	93 233 08 5 82 2 00 240 90
2 00 21 31	89 Lot No. 57, plan 727, 40 x 132, north side Gar- John McHenry den-avenue	889 890 891 892 893 39 60 1 00 2 00 42 60	768 Lot No. 6. plan 782, 50	89 190 200 47 b 91 2 00 244	617 Vacant lot, 50 x 133 6-12 west side Brock-avenue, Unknown north of College-street. W Lawlor 617 Vacant lot, 50 x 133 6-12 west side Brock-avenue, Unknown	1880, 40 00 , 1 20 2 00 02 0	thereon, south side Dun- das-street	92 93 32 75 82 2 00 35 57 91 91
2 00 -6 21 33	89 Lot No. 58, plan 727, 40	889 890 891 892 70 1 00 2 00 42 00	x 168, south side Victor- ia-crescent W. E Cornell 18	93 17 10 42 2 00 19	west side Brock-avenue, Unknown north of College-street W Lawlor 617 Vacant lot 33 x 133 6-12, west side Brock-avenue, north of College-street W Lawlor	1890	of St. Clarens-ave F B Morrows 18 63 Vacant lot 50 x 220, nor. 18 aide Dundas-street, east 18	93 314 44 7 86 2 00 324 30 89 91 4 4 4 4 4 4 4 4 4 4 4 4 4 4 4 4 4 4
2 00 1 18 56	90 Lot No. 2, Block D, plan 928, 69 5-12 x 75, north	890 890 1 00 2 00 42 00 890 892 48 86 1 22 2 00 52 08	768 Lot No. 7, plan 782, 50 x 178, south side Victor- ia-crescent Wi E Cornell 16	392 93 . 18 06 . 45 2 00 20	north of College-street W. Lawior 51 548 Part lot No. 5, plan 464, 9 x 15, east side Brock- avenue, now house No. 143	200 200 1 00 200 10	of St. Clarens-ave F B Morrow 18 64 Part Lot No. 58, plan 18 287, 35 x 147 10-12, north 16 64 Dundas-street, east 16	89 191 1 1 1 1 1 1 1 1 1 1 1 1 1 1 1 1 1
2 00 10 14	oo Lot No. 1, Block D, plan 928, 69 5-12, x 124, nor.	1890 1890 1892 1892 1893 1895 1895 1896 1897 1898 1898 1898 1899 1899 1899 1899	768 Lot No. 8, plan 782, 50 18 18 178, south side Victoria-crescent W E Cornell	891 892 18 07 45 2 00 7 20	143	1890 1891 1892 1893 25 23 (63 2 00 . 27	of Morrow-avenue F B Morrow 18 64 Part Lot No. 58, plan 287, 25 x 147 10-12, north side Dundas-street, east	189 191 192 193 194 195 197 197 197 197 197 197 197 197 197 197
2 00	11- Candon ONO MOODIO SIN IN	1890 1891 1892 65 83 1 64 2 00 69 47	768 Lot No. 9, plan 782, 50 x 183, south side Victor- ia-crescent W) E Cornell 18	891 891 892 18 07 45 2 00 20	Chesley-avenue com carras 22 Lot No. 38, plan 690, 20 x 110 6-12, south side Chesley-avenue John Cairns	189C 1891 1892 1893 25 22 1 63 2 00 27	of Morrow-avenue F B Morrow 15 517 Lot No. 54, plan 798, 40 x 120, south side Dundas street, southwest corner Geo Downard 14 High: Park avenue Est G Downard	390 'V' 'V' 'V' 'V' 'V' 'V' 'V' 'V' 'V' 'V
2 00 1 16 34		1891	768 Lot No. 1, plan 782, 50 x 150, south side Victor- la-crescent W E Cornell 18	890 891 892 10 97 27 2 00 1 13	75 Lot No. 22, plan 324, 30 x 150, south side Col- lege-street, east of Duf- ferin-street	1890 1891 1892 1893 206-90 5 17 2 00 214	High Park avenue Est & Downsrd 16 517 Lot No. 55, plan 798, 40	890 1 1 1 7 V 7 1 1 1 1 1 1 1 1 1 1 1 1 1 1
2 00 57 52	x 132, north side Gar- W Fores	1892 123 87 3 08 2 00 128 95	768 Lot No. 2, plan 782, 50 118 x 148, south side Victor-	889 880 891 892 893 11 30 28 2 00 13	75 Lot No. 21, plan 324, 30 x 150, south side College-street, east of Duf-Unknown	1890 1891 1892 1893 207 16 5 18 2 00 214	545 Lot 62 x 128, south side Dundas-street, south- west corner Dufferin- street	889 67 02 1 62 2 00 70 64
2 00 7 38 81	607 Lot No. 11, plan 591, 50 x 132, north side Har- Unknown E N Williams		768 Lot No 3, plan 782, 50	889 890 891	80 Lot No. 42, plan 324, 30 x 166, north side Col- lege-street, n. w. cor. A Ardagh	1891 1892 339 05 8 47 2 00 349	566 East part Lot No. 46, plan 790, 16 8-12 x 110, John White 1 nor side Dundas street, H Harvey 1 west of Ritchie-ave 4 F J Travers 1	892 883 893 37 90 95 2.00 40 84
2 00 7 48	807 Lot No. 21, plan 591,	1890 1891 1893 162 40 4 08 2 00 268 48	Ta-crescenta WA E Cornell 14	892 11 30 28 2 00 12 889 889 889 889	80 Lot No. 41, plan 324, 30 x 166, north side Col- A Ardagh	1890 1891 1892 153 29 2 83 2 2 0Q 159	12 567 West part Lot No. 57, John White plan 790, 11 8-12 x 110, H Harvey and 1	990
2 00 131 7 48	\$12 Lot No. 19, plan 591, 50 x 120, south side Har- yard-avenue	1891 1892 1893 213 94 - 5 34 2 00 221 28	x 158 south side Victor- ia-crescent W E Cornell 1	909	106 x 166, north side Col- A Ardagh A Leonard A Leonard	1890	12	890 891 1892 893 6 50 111 26 7 2 99 1 2 78
A 99 -1 - 64 7	48 Part Lot No. 4, plan	1897 1892 1893 24 02 10121111 20 2 00 1 25 62	X 100, South side victors	1892 11 77 1, 29 ; 2 90 E; 1	1 06 lege-street at 12 an attendance	1992 199 X3		

E. T. S.	THE TORONTO		Y MORNING SEPTEMBER WARD 6Cor	· ·	WARD NO. 60	Continued.
MAKD 9Continued. Toars of Trass in Arrears, Otherges for Commission of Charges for Commission of Trass in Arrears, Adver-Liking, Adver-Liki	Description of Property to be Sold for Arreas of Taxes.	Charges for Commission. Charges for Adver- Total	Description of Property to be Sold for Arrears of Taxes.	Amount of Trans in Arresta. Charges for Commis- sion. Charges for Advar- tising.	Description of Property to be Sold for Arrears of Taxes. Name of Person of Otherwise. Division No. 10 of 1	Amount of Taxes is Arresra. Charges for Commission. Charges for Advertising.
137 Lot 19 x 132, house No.	Division No. 2. 6 Vacant lot 20 x 133 6-12, east side Mar-	Ker.	Division N 1889 1890 66 Lot No. 23, pian 790, 20		590 Lot No. 21, plan 604, 50 x 130, north side Arm- strong-ave W Hunt 1889	
1890	gueretta-st., now house 1891 No. 57 James Glynn 1892 87 9 Vacant lot 25 x 153 6-12, 1891 east side Margueretta- J H Horswell 1892	1 2 19 2 00 92 10	x 100, east side Ritchie- John White 1892 avenue Mrs F J Ferguson 1893 1889	30 69 76 2 00 33 45	578 Lot No. 10, plan 604, 50 x 130; north side Arm- strong-ave TW Harwood 1893 1890 1490 1490 1490 1490 1490 1490 1490 14	40 64 1 01 2 00 43 65
1890	st., S of Bloor-st Anthony Steeles 1893 - 126 1 Vacant lot 25 x 133 6-12, east side Margueretta- J H Horswell 1892 st., S. of Bloor-st Anthony Steeles 1893 126 1	2 15 2 9 00 7 131 96	66 Lot No. 24, plan 790, 20 x 100, east side Ritchie- John White 1892 x venue	30 68 76 2 00 33 44	1890 1890 1891 1892 1893 1893 1894 1895	27 82 69 2 00 30 51
1890	8 Vacant lot, 50 x 133, John B Laing 1890 east side Margueretta- John McHarry. 1892 st., S of Bioor-st John McHarry. 1893 256 to	0 0 41 2 00 265 01	66 South 1-2 lot No. 25, plan 790, 10 x 100, east John White4 1891 side Ritchie-ave John Minto 1893	15 32 7 38 2 00 17 70	side Albert-ave E Henderson, 1893 1890 340 Lot No. 38, block T, W D Wilson, 1891 plan M 88, 36 x 120, E Marg E Dow.A 1892 side Albert-ave E Henderson, 1893	27 82 1 69 2 00 2 30 51
	28 Vacant lot, 50 x 133, John B Laing A 1890 east side Margueretta- John McHarry. 1892 st., S of Bloor-st John McHarry. 256 6	6 41 2 00 7 265 01	92 Lot No. 13, plan 473, 69 x 126, south side Rad- ford-street JA Morrison. 1892 1892 1893 1894 1895 1896 1897 1896 1897 1897 1898 1898 1899	52 42 1 31 2 00 55 73	1890 340 Lot No. 39, block T, W D Wilson 1881 plan M 88, 36 x 120, E Marg E Dow 1892 side Albert-ave E Henderson 1893	
N of Dundas-street Henry Godson 1892 143 23 - 3 58 2 00 148 81 97 Lot No. 36, plan D 121, 1890	8 Vacant lot 50 x 133 6-12 John B Laing. 1891 east side Margueretta- John McHarry. 1892 at., S of Bloor-st John McHarry. 1893 256 5	9 6 40 2 00 264 99	plan 473, south side Radford-street O K Horning 1892 93 Lot No. 14, 50 x 126, plan 473, south side 1892	72 55 1 81 2 70 76 36	340 Lot No. 40, block T, W D Wilson 1890 plan M 88, 36 x 120, E Marg E Dow 4882 side Albert-ave E Henderson 1893	27 82 69 2 00 50 51
97 Lot No. 37, plan D 121,	8 Vacant lot 50 x 133 6-12 John B Laing. 2891 east side Margueretta- John McHarry. 1892 st., S of lacor-st John McHarry. 1893 256 5 2 Vacant lot 50 x 133 6-12 John B Laing. 1891	6 40 2 00 264 99 6	Radford-street	92 81 2 32 2 00 97 13	1890 340 Lot No. 41, block T, W D Wilson 1891 plan M 88, 36 x 120, E Marg E Dow 1893 side Albert-ave E Henderson 1893	27 62 4 1 65 12 66 1
97 J.ot No. 41, plan D 121, 1890 50 x 176, west 1891	east side Margueretta- John McHarry. 1892 st., S of Bloor-st John McHarry. 1893 256 8 8 Vacant lot 50 x 133 6-12 John B Laing. 1891	6 40 2 00 264 99	244. west side St. Clarens-ave., north of College-street Alice McGregor 1891	559 16 13 98 2 00 575 14	340 Lot No. 42, block T, W D Wilson 1891 plan M 88, 36 x 120, E Marg E Dow.c 1892 side Albert-ave E Henderson 1890	27 82 [
97 Lot No. 42, plan D'121, 1890 180 North Gladatone.	east side Margueretta- John McHarry. 1892 st., S of Bloor-st John McHarry. 1893 256 8 8 Vacant lot 50 x 133 6-12 John B Laing. 1891 east side Margueretta- John McHarry. 1892	9 . 6 40 2 00 264 99	34 Lot 25 x 160, house No. 292, west side St. Clarens-ave., north of College-street Alice McGregor 1891 34 Lot 25 x 160, house No.	47 17 1 18 2 00 50 35	740 Lot No. 43, block T, W D Wilson 1891 plan M 88, 36 x 120, E Marg E Dow 1892 side Albert-ave E Henderson 1892 740 South 1-2 lot No. 44, 1890 block T, plan M 88, 18 W D Wilson 1891 x 120, east side Albert- Marg E Dow 1892	51.83 11.08 5.00 1.00 04
98 Lot No. 31, plan D 1893 147 70 3 69 2 00 163 39	8 Vacant lot 50 x 133 6-12 John McHarry. 1893 256 g east side Margueretta- John McHarry. 1892	59 6 40 2 00 . 264 99	224, west side St. Clarens-ave., north of 1890 College-street Alice McGregor 1891 34 North part lot No. 20, 1890	47 17 1 18 2 00 50 35	x 120, east side Albert Marg E Dow 1892 avenue	
98 Lot No. 32, plan D, 1890	8 Vacant lot 50 x 133 6-12 John B Laing. 1890 / 1891 east side Margueretta- John McHarry. 1892 256 g st., S of Bloor-st John McHarry. 1893 256 g	59 6 40 2 00 264 99	plan 588, 20 x 160, west side St. Clarens-ave., south of Bloor-st W Blashford, 1892 34 South part lot No. 19, plan 588, 20 x 160, west	58 44 1 46 2 00 61,90	Albert-ave E Henderson 1893 1890 1890 1890 1891 1891 1892 1893 1893 1894 1894 1895 1895	28 14 1 70 2 00 30 84
Gladstone-place Wm Wanty 1892 343 90 8 60 2 00 354 50	8 Vacant lot 50 x 135 6-12 John B Laing. 1890 east side Margneretta- John McHarry. 1892 st., S of Bloor-st John McHarry. 1895 256 1	59 6 40 2 00 264 99	side St. Clarens-ave., south of Bloor-st W Blashford 1890 555 Vacant lot, part No. 22, 20 x 160, west side St. Clarens-ave., north of	7 60 19 2 00 9 79	341 Lot No. 47, block T, W D Willem 1891 plan M 88, 36 x 120, E Marg E Dows 1893 side Albert-ave E Henderson 1893	70.00
500 Lot 20 x 120, east side Gladstone-avenue, now house No. 81 Eliz A Elkins 1889 22 20 56 2 00 24 76 510 Lot 19 x 120, house No. 50, west side Gladstone-Unknown 2590	28 Vacant lot, 70 x 133, John B Laing 1890 east side Margueretta- John McHarry. 1892 st., S of Bloor-st John McHarry. 1893 359	22 8 98 2 00 370 20	Dundas-street Wm Aliward 1009 520 Lot 33 x 66, south 1-2 10t No. 5, house No. 11,	CALL 21 Sell	741 Lot No. 48, block T, W D Wilson 1890 plan M 88, 36 x 120, E Marg E Dow.6 1892 side Albert-ave E Henderson 1893	28 19 71 , 2 00 - 30 90
ave, S W. cor Peel-ave Win Crott 1892 118 60 2 96 2 00 123 bo 2 157 Lot No. 74, plan 590, 50 x 116, north side Geof- J J McCallum 1890 1893 30 24 75 2 00 32 99	28 Vacant lot, 30 x 153, east side Margueretta- John McHarry. 1892 st., S of Bloor-st John McHarry. 1893	95 3 85 2 00 159 80	avenue	38 12 95 2 00 41 07	341 Lot No. 49, block T, W D Wilson 1890 plan M 88, 36 x 120, E Marg E Dow 1891 side Albert-ave E Henderson 1892	28 19 - 71 2 00 7 30 90
10 Lot No. 149, plan 405, 50 x 147, east side Have- F L Lee	28 Vacant lot, 50 x 133, John B Laing 1881 east side Margueretta- John McHarry. 1892 st., S of Bioor-st John McHarry. 1893 256 (28 Vacant lot, 50 x 133, John B Laing 1890	59 6 40 2 00 264 99	1890 1890	The first of	341 Lot No. 50, block T, W D Wilson, 1891 plan M 88, 36 x 120, E Marg E Dow, 1892 side Albert-ave E Henderson 1893	26 16
147, east side Have- lock-street Chris J Hohl 1890 30 96 77 2 00 33 73	east side Margueretta-John McHarry. 1892 st., S of Bloor-st John McHarry. 1893 256 (20 Vacant lot. 50 x 133, John B Laing 1891 east side Margueretta-John McHarry. 1892	59 6 40 2 00 264 69	Helens-avenue Jas Henderson., 1893 525 Lot No. 78, plan 588, 41 x 120, east side St. Helens-avenue John Holden 1890	13 78 34 2 00 16 12	341 Lot No. 51, block T, W D Wilson, 189; plan M 88, 36 x 120, E Marg E Dow. 189; side Albert-ave E Henderson 189;	
646 Lot No. 23, plan D 262,	east side Margueretta- John McHarry. 1892 st., S of Bloor-st John McHarry. 1893 256 1 28 Vacant lot. 37 x 133, John B Laing 1890 east side Margueretta- John McHarry. 1892	A A STATE OF THE PARTY OF THE P	524 North 1-2 lot No. 69, plan 588, 25 x 120, E C J Ballard 1892 side St. Helens-ave Unknown 1892 554 Vacant land, 215 x 124,	24 66 62 2 00 27 28	342 Lot No. 52, block T, plan M 88, 36 x 120, E W D Wilson 189; side Albert-ave T'G R Williamson 189; 342 Lot No. 53. block T, 189	20 00
	30 Lot No. 27, plan 572, 25 1890 x 133 6-12, west side 1692	87 4 75 2 00 196 62	east side St. Helen's- Mary A McGregor 1893 avenue H S Mara	Service of the English of the Service of the Servic	342 Lot No. 53, block T, plan M 88, 36 x 120, E W D WilsonA 189; side Albert-ave T G R Williamson 189; 342 Lot No. 54, block T, plan M 88, 36 x 120, E W D WilsonA 189;	and the second of the second o
1889	Margueretta-street G D Hunter 1895 131 132 Vacant lot, 36 x 1890 133 6-12, west side Margueretta-st, S of A G Lightbourne 1892 1890 1891 1893 189	50 3 29 2 00 136 89	39 North 1-2 lot No. 70, plan 588, 25 x 120, east side St. Helens-ave S Nesbitt		side Albert-ave 2 3 2 7 7 188	28 87 73 2 00 31 60
700 - 110 W I Myoward 1891	33 Vacant lot 36 x 1890 133 6-12, west side 1890 Margueretta-st, S of A G Lightbourne Bloor-street I H Radford 1892 1892	76 4 72 2 00 195 18	40 Lot No. 5, plan 706, 25 1890 x 100, west side St. Helens-avenue Chas Norman.	and the second second	342 Lot No. 55, block T, W D Wilson 189 plan M 88, 20 x 120, E J L Dow 189 side Albert-ave E Henderson 189 189 189 189 189 189 189 189	
acuth side Herman- John White 1892 avenue A M Taylor 1893 15 69 39 2 00 18 08	52 Part lot No. 24, plan 152, 17 6-12 x 133 6-12, H S Baldwin W side Margueretta-st John Pearcy now house No. 302 Wm S Pearcy. 1889 1892 55	93 1 40 2 00 5 59 33	40 Lot No. 6, plan 706, 25 x 100, west side St. Helens-avenue Chas Norman		Side Albert-ave W S & A C Thompson 289 283 284 27, block N, 185 plan M 88, 36 x 120, E side Albert-ave W S & A C Thompson 180	00 12 12 23 28 90 EA 72 2 00 + 31 62
2. north side Hickson- street, formerly Arthur- street	18 Vacant lot, 30 x 133 6-12, east side Mar- gueretta-st., north of College-street L Brennan 1890 39 18 Vacant lot 30 x	65 99 2 00 42 64	40 Lot No. 7, plan 706, 25 1891 x 100, west side St. Helens-avenue Chas Norman 1893	43 33 1 08 2 00 7 46 41	aide Albert-ave w. S& A C Thompson 189 185 245 Lot No. 28, block N, 186 plan M 88, 36 x 120, E aide Albert-ave W. S& A C Thompson	0 1 2 2 90 7 72 2 00 31 62
Indian-road, north of High Park-avenue, being part of assessment of 13 acres E Hickson 1889 63 55 1 58 2 00 67 13 61	133 6-12, east side Margueretta-st., north of College-street L Brennan 1890 39	65 99 2 00 42 64	40 Lot No. 8, plan 706, 25 1891 x 100, west side St. Helens-avenue Chas Norman 1893	43 33 1 08 2 00 . 46 41	343 Lot No. 29, block N, 181 plan M 88, 36 x 120, E side Albert-ave W S & A C Thompson 188	0 1 1 2 2 3 28 90 72 2 00 1 31 64
558 11 1-5 acres, with a J Patterson, O 1889 shantv and 2-story of houses 1890 R C thereon, west side E Hickson O 1891 Indian-foad, part of as- of lands 1892 sessment of 13 acres Richard West 1892 1251 29 31 29 2 00 1284 58	plan 572, 16 6-12 x 133 6-12, west side Mar- guersta-st., now house No. 98, R A Murphy 1890 24 21 Vacant lot, 55 x	58 . 62 . 2 00 . 27 20	x 100, west side St. Helens-avenue Chas Norman 1892 40 Lot No. 10, plan 706, 25	 *** (1)	343 Lot No. 30, block N, 189 plan M 88, 36 x 120, E side Albert-ave W S & A C Thompson	22 28 90 1 72 2 00 + 31 63
35 Vacant lot, 159 2-12 x 1890 140, east side North I,ansdowne-avenue Alice McGregor 1893 652 29 16 30 2 00 670 59 36 Vacant lot 69 x 140,	133 6-12, west side Mar- Jas McMillan. 1891 gueretta-st., south of W T Stuart MD 1892 Bloor-street John Drummer. 1893 266	19 6 65 2 00 274 84	x 100, west side St. 1893 Helens-avenue Chas Norman 1893 40 Lot No. 11, plan 706, 25 x 100, west side St. 1891		343 Lot No. 31, block N, plan M 88, 36 x 120, E side Albert-ave W S & A C Thompson 186	22 28 90 - 72 2 00 1 31 62
east side North Lans- downs-avenue, N of College-street Arch McGregor 1893 287 33 7 18 2 00 296 51 36 Vacant ldc, 294 x 140, North Lans- 1890	45 Vacant lot, 25 x 1889 183 6-12, west side Margueretta-st., south of Bloor-street Alex Maclean 1892 155	78 3 89 2 00 161 67	Helens-avenue Chas Norman 1890 40 Lot No. 12, plan 706, 25 x 100, west side St. 1891	43 34 1 08 2 00 46 42	343 Lot No. 32, block N, plan M 88, 36 x 120, E side Albert-ave W S & A C Thompson 186 187 188 188 188 188	28 89 72 2 00 1 31 51
downe-avenue, N of College-street Arch McGregor 1893 1224 30 30 60 2 00 1256 90 36 Vacant 10t, 50 x 140,	90 Lot No. 29, plan 575, 25 x 133 6-12, W side Mar- gueretta-street Robert Worth. 46 Vacant lot, block A, plan 873, 195 x 62, 8 1890 1891	77.	Helens-avenue Chas Norman 55 East part lot No. 29, plan 367, 12 8-12 x 120, north side Saurin-street, now house No. 52 Unknown	23 71 59 2 00 26 30	plan M 88, 36 x 120, E side Albert-ave W S & A C Thompson	28 89 72 2 00 - 31 61 00
Gollege-street Arch McGregor 1893 208 21 5 20 2 00 215 41 27 Lot 66 9-12 x 140, east 1890 side North Lansdowne- John Teevin 1891 side North Canadowne- John Teevin 1892	side Marmaduke-st; J F McCrae 528 Lot 36 10-12 x 76,	36 2 33 2 00 97 69 89 1 17 2 00 50 06	57 Let No. 21, plan 438, 1891 41 3-12 x 99, north side Stonehouse-crescent W Stonehouse	2 43 82 1 10 2 00 46 92	343 Lot No. 34, block N, plan M 88, 36 x 120, E side Albert-ave W S & A C Thompson 181 343 Lot No. 35, block N, plan M 88, 36 x 120, E 181 181	28 89 , 72 2 00 , 31 61 30 31 32 33 , 28 89 [72 2 00] 31 61
house No. 505 John Teevin	533 Vacant lot, 25 x 115, south side Middleton-avenue S B Orson S B Orson 1890		546 Lot No. 22, plan 438, 1896 41 3-12 x 96, north side Stonehouse-cres Annie Johnston 1892 561 Lot No. 25, plan 438,		side Albert-ave W S & A C Thompson 18 243 Lot No. 36, block N, 18 18 18 18 18 18	90 V2
28 Let No. 59, plan 588, 50 x 124, west side North Lausdowne-ave., N of Henry Bracken. 1892 Lausdowne-ave., N of Henry Bracken. 1892 Lausdowne-ave., N of Henry Bracken. 1893 Let No. 59, plan 588, 50 1890 1891 269 72 6 74 2 00 278 46	534 Vacant lot, 32 x 115, south side Middleton-avenue S B Orson 1893 185 535 Lot 17 x 115, house No.	39 4 63 2 00 192 02	41 9-12 x 97, south side Stonehouse-cres Unknown 1886 561 Lot No. 26, plan 438, 41 9-12 x 97, south side Stonehouse-cres Eliz Bryce 1886	9 9 25 20 200 11 45	side Albert-ave W S & A C Thompson 289 Lot No. 44, plan 659, 50 x 126, south side Birtle- avenue G J St Ledger.	00 16 46 2 41 2 00 1 18 82
38 Lot No. 58, plan 588, 50 1890 x 124, west side North 1892	19, south side Middle-SBOrson 1891 67 ton-avenue	42 1 18 2 00 70 60 43 1 18 2 00 70 61	57 Vacant lot, 50 x 125, 189; south side Shirley- street M Curran	3 173 13 7 4 33 2 00 . 179 46	289 Lot No. 45, plan 659, 50 x 126, south side Birtle- avenue G J St Ledger. 290 Lot No. 28, plan 659, 50 x 126, north side Birtle- G J St Ledger. 181 182 183 184 185 185 186 186 186 186 186 186 186 186 186 186	20
west side North Lans-Henry Bracken. 1893 64 83 1 62 2 00 68 45 downe-avenue John Mallon 1893 64 83 1 62 2 00	ton-avenue Hugh Galbraith 64C Vacant lot, 45 x 65, east side Northern- place Alfred Preston 1892, 24	95 62 2 00 27 57	57 Vacant lot, 50 x 125, south side Shirley-street		290 Lot No. 27, plan 659, 50 x 126, north side Birtle- G J St Ledger. avenue Charlotte Crask 18:	900
downe-ave., N of Mary A McGregor 1891 College-street Arch McGregor 1893 202 15 5 05 2 00 209 20	565 Vacant lot, 25 x 65, west side Northern-place W T Stone	00 . 27. 2 00 . 13 27	88 East part lot No. 24, 189; plan 542, 18 x 204, south side Sylvan-avenue J G Moody 189; 88 West part lot No. 23, 189	2 3 529 50 13 23 2 00 544 73 0	18	99
plan 588, 25 x 140, E 1692 side north Lansdowne- avenue Jennette Lamond 1893 128 47 3 21 2 00 133 68 160 North part lot No. 45 , 1890	east side Perth-st., S of Bloor-street F & S Baldwin. 1889 1890	76 . 94 2 00 . 40 70	plan 542, 16 x 204, south side Sylvan-avenue J G Moody 189. 462 Lot No. 14, plan 661, 33 x 128, south side Graham & MoLean 1899	3 527 98 13 17 2 00 543 15	18 18 346 Lot No. 6, plan 786, Poht Brown 18	39 90 91 92 33 42 43 1 06 2 00 4 45 49
9 4-12 x 126, plan 588, 51 65 1 29 2 00 54 94 downe-avenue Matthew Evans. 1893 51 65 1 29 2 00 54 94 downe-avenue Matthew Evans. 1893 51 65 1 29 2 00 54 94	446 Vacant strip 1 x 336 9-12. Unknown 1892 west side Perth-st., S Tor L & I Co 1893 of Bloor-street Unknown 1890 447 Lot No. 43, plan M 44, 50 x 105 7-12, west side 1890	36 45 2 00 20 81	Thoroid-avenue fohn Irwin 189. 560 Lot 16 x 120, house No. 16, north side Trafal W Greenwood. 188 gar-avenue James Baird 189.	2 15 38 38 2 00 17 76	Brown's-avenue santos 123, 481 181 181 181 181 181 181 181 181 181	39 90 91 92
Lanadowne-ave Harrow 2 140, east side North Lans-downe-ave W. T Stone 1890 38 12 95 2 00 41 07	Perth-st., south of Bloor-street Richard Rive 1893 41 447 Lot No. 42, plan M 44, 50 x 107 10-12, W side 1891 2892 2892 2892 2892 2892 2892 2892		547 Lot 16 x 66, house No	0 24 19 60 2 00 26 79	Brown's-avenue James 123, 251, 252, 253, 254, 254, 254, 254, 254, 254, 254, 254	99 90 91
601 Lot 25 x 125, house No. 64, west side Lisgar- John A Worrell 1889 1890 96 25 2 40 2 00 100 65	Perth-ave., south of Bloor-street Mat Wilby 1893 41 9 South part lot No. 38, plan 405, 32 x 200, E John Clark 1890 1890 1892 64	and the second	537 Vacant lot, 50 x 129, 188 south side Wyndham- 189 street M Curran 189 188 Lot No. 57, plan 590, 50 x 116, north side Walter- 188	9 22 2 2 2 2 2 2 2 2 2 2 2 2 2 2 2 2 2	Brown's-avenue	33 42 44 1 06 2 00 55 50 39 37 37 39 39 39 39 39 39 39 39 39 39 39 39 39
plan 324. 27 x 106, A Griennists at 1892 aouth side Lindsay- Sami Hall 1893 67 25 1 18 2 00 70 43 avenue Samuel Hall 1883 1881	64 Lot No. 11, plan 790, 20 1880 1890 x 110, east side Ritchie- John White 1891 avenue Letitia Jameson 1892 24	94 . 63 2 00 . 27 57	street W J Ray 188 214 West part lot No. 29, plan 604, 28 x 130, south W J Tennant 189	1	N E cor Jenet-ave Robt Brown 18	89 90
x 166, S side Lindsay A G Clements 1893 81 28 2 05 2 00 85 31 1889 1880 1881	65 North 1-2 lot No. 21, plan 790, 10 x 110, east John White 1891 side Ritchie ave Mrs F J Ferguson 1893 12	71 31 2 00 15 02	215 Lot No. 28, plan 604, 72 x 130, south side Arm- W J Tennant 188 strong-ave Wm Lee 189	11.	347 Lot No. 9, plan 786, 58 4-12 x 107, east side Robt Brown 18 Brown's-avenue James Hayes 18	91
x 166, 8 sloe Linusay- A G Clements 1893 75 22 1 88 2 00 79 10 1889 1890 1891	1889 1890 1890 1801 1801 1801 1802		251 Lot No. 22, plan 604, 50 x 130, north side Arm-		347 Lot No. 10, plan 786, 18 50 x 107, east side Robt Brown 18	89 90, 91 92 93 42 03 1 05 2 00 , 45 04
plan 324, 20 x 166, south plan 324, 20 x 166, south side Lindsay-avenue ::: A G Clemente 1883 469 66 11 74 2 0 0 483 40	avenue 21 14 Mrs F J Ferguson 1893 30	76 2 00 5 33 45	Mitoud-seid mmmi off mei Nondweldeduffel 198			

WARD-6Continued	WARD NO. 6-0	Contract Recognition to the last	WARD NO. 6-	C. Dr.	WARD-NO. 6-	Continued.
Total for Charges for Commission of Postonia Arreas. Total for Adverse for Commission of The Arreas. Total for Adverse for Commission for Charges for Commission for Charges	Description of Property to be Sold for Ar- Years of Taxes and the second of the second	Amount of Taxes to Arrests. Cherges for Commission. Cherges for Advertising.	Description of Property to be Sold for Arrival rears of Taxes.	Amount of Taxes in Arrears. Charges for Commission. Charges for Advertising.	Description of Property to be Sold for Ar- rears of Taxes. Description of Property to be Sold for Ar- rears of Taxes.	Amount of Taxes to Amounts for Charges for Commis-
Division No. 3. 1889 1890 1890 1891 50 x 107, east side Robt Browns 1892	Division No. 282, plan M 13, 1890 50 x 125, west side E Henderson 5891 Uampheil-ave (Unknown	THE THE PARTY OF T	Division No. 366 Lot No. 12, Block K, 1890 Plan M 58, 36 x 120, west side Emerson-avenue must be side of the side	27 48 68 2 00 30 16	241 Lov No. 4, block T, plan M 88, 32 x 100, S W D Wilson. 185 aide Lappin-ave John Johnson. 185	
Brown's-avenue James Hayes 1893 42 03 1 04 2 00 1 1 04	1893 345 Lot No. 284, plan M 13, 50 x 125, west side Camp- E Henderson 1891 bell-avenue	28 29 1 70 2 00 3 102	1885 1897 264. west side Franklina A H Myers	63 58 1 59 2 2 00 67 17	241 Lot No. 3, block T, plan M 88, 32 x 100, S W D Wilson 18: 18: 18: 18: 18: 18: 18: 18: 18: 18:	自
347 Lot No. 12, plan 786, 1881 1881 1892 Brown's-avenue James Hayes 1892 42 03 1 05 2 00 1 45 08	3 45 Lot No. 285, plan M 13, 50 x 125, west side Camp- E Henderson 1890 bell-avenue Unknown	28 31 70 2 00 - 31 01	1880 306 Lot 38 x 75, house No. W A Grant		210 Lot No. 21, block N, 18, plan M 88, 32 x 100, N 18, ide Lappin-ave W S& A C Thompson 18	92 I Marcard In 1
50 x 105, west side Robt Brown 1892 Brown's-avenue Clara Hayes 1892 Brown's-avenue Clara Hayes 1893 3 35 94 84 2 00 36 76 1889 1891 1892 Brown's-avenue Clara Hayes 1893 3 33 94 84 2 00 36 76	345 Lot No. 286, plan M 15, 50 x 124, west side Camp- E Henderson 1890 bell-avenue	28 31 1 70 2 00 1 31 00	avenue		216 Lot No. 22, block N, 188 plan M 88, 32 x 100, N 188 side Lappin-ave M S& A C Thompson 18	90 F 24 20 F 60 2 00 F 26 80
Brown's-avenue Clara Hayes 1892 3 33 94 1 84 2 00 36 76	1892	34 68 1 87 2 90 7 37 55	Edith-street W. Clark	7 49 18 2 00 1 9 67	210 Lot No. 23, block N, 11 18 18 18 plan M 88, 32 x 100, N 1 18 18 18 pide Lappin-ave _{ret} W S& A C Thompson 18	90 1 24 25 1 EQ 1 2 00 1 26 85
Brown's-avenue Clara Hayes 1893 33 84 1 84 2 00 36 70	430 Lot No. 36, Block U, plan 622, 45 x 132, west R McClellan 1890 side Dovercourt-road R McLennan 1895 1893 Block G, 45 x 132, west		673 Lot No. 11. plan M 13. 44	2 1 7 49 1 18 2 00 1 9 67	210 Lot No. 24, block N, 18 18 18 plan M 88, 32 x 100, N side Lappin-ave w W S& A C Thompson 18	90 92 24 25 60 2 00 1 26 85
Brown's-avenue Clara Hayes 1893 33 94 1 84 2 00 30 70	573 South half lot No. 41, 1889 Block G, plan 622, 22 x 132 west side Doverco't-	: 4 07 1 1Q 2 0Q ; 5 17	y 195 month aide Truss	9 00 9 00	210 Lot No. 25, block N, 18 plan M 88, 45 x 100, N side Lappin-ave 22 W, S& A C Thompson 18	
Brown's-avenue Clara Hayes 1893 33 94 84 2 00 50 7	573 Lot No. 35, Block K, plan 622, 45 x 132, west side Dovercourt-road J W Collins	1 98 1 04 , 2 00 4 02	Hugo-avenue S H Janes	2 7 34 2 43 2 00 101 77	20J Lot No. 22, block P, 11 18 18 plan M 88, 32 x 100, N 18 side Lappin-ave on p1 R W Caldwell. 18	98 21 94 1 54 2 00 1 24 49
Brown's-avenue Clara Hayes 1893 73 94 1 84 2 00 1 36 7	574 Lot 22 6-12 x 132, house No. 972, now No. 954, west side Dovercourt d Angus Gillies 593 Lot No. 16. Block L.	25 25 1 26 2 00 + 28 51	578 Lot No. 10, Block R plan 622, 45 x 138, east side Hamburg ave John Booth 188	9 1 6 38 1 1 15 2 00 12 8 53	209 Lot No. 23, block P. 11111 18 plan M 88, 32 x 100, N N side Lappin-ava R W Caldwell 18	92 95 21 94 11 54 12 00 1 24 49
Brown's-avenue Clara Hayes 1893 33 94 84 2 00 36 7 348 Lot No. 13, plan 786, Clara Hayes 1889 50 x 107, west side Robt Brown 1892 Brown's-avenue	8 593 Lot No. 16, Block L, plan 622, 45 x 135, north side Doverourt Park W. Black 1893 1893 1894 Lot No. 17, Block M, plan 622, 45 x 135, north R Kennedy	2 39 65 1 99 2 00 42 64	avenue J S Booth	9 (141 (03 2 00 11 3 44	209 Lot No. 24, block P, 11 T 18 18 plan M 88, 45 x 100, N side Lappin-ava pressure R W Caldwell-st 18	95 93 21 94 1 54 2 00 1 24 29
71 9-12 x 104 8-12, west Robt Brown 1892 alde Brown's ave Clara Hayes 1893 48 71 1 21 2 00 51 9	594 Lot No. 18, Block M, plan 622, 45 x 135, north R Kannedy	16 63 42 2 00 19 05	138, east side Hamburg- ave., now part of house No. 281	2 13 64 7 34 2 00 413 15 98	209 Lot No. 25. block P	98 B9 80 E8
274 Vacant strip, 1 x 66, Unknown	280 Lot No. 13, Block M, plan 622, 48 x 135, north side Dovercourt Park, N W. cor Salem-ave W. Caddick 1891	74 90 1 87 2 2 00 7 78 77	579 North part lot No. 45, block O, plan 622, 10 x 138, west side Ham- John Dunlop 189; burg-avenue Joseph Hudson,	2 19 55 WH 48 2 00 1 22 03		90 93 77 45 T 93 2 00 1 81 83
662 Lot 16 8-12 x 113 8-12, house No. 644, west side Brook-avenue J Dow 1890 11 20 1 20 1 2 00 14 0	280 Lot No. 14, Block M, 1890 plan 622, 45 x 135, north 1891 side Dovercourt Park W Caddick 1891	11 11 11	579 Lot No. 44, block 188 O plan 622, 45 x 138. west side Ham John Dunlop 189: burg-avenue 42 Joseph Hudson,	9 2 3 89 96 2 24 2 00 + 94 20	210 Lot No. 20. block N. 11111111111111111111111111111111111	
543 Part Lot No. 46, plan 923, 18 x 114, east side Brock-avenue J Henderson 1890 7 2 62 7 2 00 7 4 6 7	281 Lot No. 15, Block M, Unknown 1890 45 x 135, plan 622, north HR Taylor 1891 side Dovercourt Park Unknown 1891	A Participation of the Contract of the Contrac	579 Lot No. 43, block Q, plan 622, 45 x 138. west side Ham- John Dunlopt 188. burg-avenue Joseph Hudson.	9 2 3 89 96 " 2' 24 2 00 94 20	18	90 20 45 51 2 00 2 22 90
570 East haif Lot No. 3, Block D, plan 622, 20 x 122, north side Bloor- street W. H Avis 1889 11 12 12 28 - 2 00 - 13 4	279 Part Lot No. 12, Block M, plan 622, 48 x 93, south side Doversourt Park, southwest cor. Sai- W F Lawrence. 1890 em-avenue	in a market	397 North part lot No. 37, block O, plan 622, 22 x 138, house No. 184, west Unknown	~ · · · · · ·	208 Lot No. 11, block W. 18 plan M 88, 36 x 127, N side Leppin-ave	92 20 45 51 2 00 2 22 99
609 West part Lot No. 6, plan 923, 23 x 110, nor. side Bloor-street, west et Pauline-avanue, now J O Heward	605 Part Lot No. 37, south	60 35 1 50 , 2 00 1 63 85	plan 622, 45 x 138, now 189 unfinished house thereon, T Silver 189 E side Hamburg-ave A Parsons 189	1 50 96 1 27 2 00 , 54 23	N side Lappin-ave per per E Howell.	92 1 27 80 1 68 1 2 00 1 20 98
houses Nos. 1166 & part J L & Margaret 1168 E Dow 1889 1890 16 35 1 40 2 00 18 7 648 East part Lot No. 5, plan 923, 18 x 110, nor	279 Part Lot No. 11, Block M plan 622, 45 x 93, south side Dovercourt W F Lawrence Park A B Outf	P1	block N, plan 622, Wm Dunlop4 189 22 6-12 x 138, east side A Cassidy 189 Hamburg-ave Wm J Kirby 189	2 47 65 1 20 2 00 1 50 85	209 Lov No. 8, Blook W. 18 18 plan M 88, 36 x 127, N side Lappin-ave 17 Somers.	93 27 30 12 53 2 00 29 98
side Bloor-street, now J O Heward house No. 1170 and part J L & Margaret house No. 1168 E Dow 1889 house No. 1168 E Dow 1889 plan 923, 22 x 110, J O Heward 1889 aorth side Bloor J L & Margaret 1890	280 Lot No. 15, Block L, plan 622. 45 x 135, J J Spence	9.00 30.80	655 North 1-2 lot No. 12, block N, plan 622, Wm Dunlop	1 1 2 1 2 2 00 72 89	680 Lot No. 13, block X, plan M 88, 36 x 127, S side Lappin-ave, R C Davidson, 680 Lot No. 12, block X, plan M 88, 36 x 127,	98 12 96 23 2 00 15 29
648 Part Lot No. 5, plan	8 287 Vacant land, 1 3-100 1883 acres, 148 x 380, west Mrs Eagle.a. 1890 side Dundas-st., porth Dr J McConnell 1891 of Kenneth-avenue Peter Ryan	distribution of the state of th	656 Lot No. 35, block C, Mary Kay 188	0 21 30	S side Lappin-ave as as R.C Davidson, 681 Lot No. 31, block W, plan M 88, 36 x 127, N side Lappin-ave, now.	90 1 2 96 1 23 1 2 00 1 15 28
\$92, 114 x 330, north M McIntyre side Bloor-street, west J L & Margaret N. Railway track E Dow	9 294 Lot No. 1, plan 946, 50 Jos Davidson 1881 1 100, west side Dundas S S Mutton&Go 1890 street, northwest corner I H Radford 1891	84 27 12 10 2 00 1 88 47	138, yest side Ham- W S Ziller 189 burg-ave	3 106 03 4 2 65 2 00 110 68	houses No. 4 and 6 D Newman	992 89 80 1 09 2 00 1 22 8d
plan 946, 50 x 145, north I H Radford 1891 side Bloor-street John N Grant. 1892 1893 92 97 2 33 2 00 97 3	Bloor-street i John N Grants. 1893 1893 0 294 Lot No. 2, plan 946, Jos Davidson 1886 47 6-12 x 105, west side S S Mutton&Co 1890	180 71 4 50 2 0u 186 80	138, west side Ham- W S Ziller 189 burg-ave		381 Lot 28 x 107 3-19,	90 91 91 92 93
438 Part Lot No. 20, plan 417, now lot No. 11, plan 940, 50 x 146, h'se Jos Davidson. No. 1578, north side Bi'r I H Radford street John N Grant, 1889 439 Part Lot No. 20, plan	Dundas-street, north of I H Radford, 1892 Bloor-street John N Grant 1892 1892 Lot 39 x 100, house No. 1892	150 08 3 75 2 00 155 83	burg-ave , Wm Galbraith, 189	3 110 06 9 75 2 00 114 81	Margueretta-st and an Oliver Derben	89 90 191 191
439 Part Lot No. 20, plan 417, now lot No. 12, plan 946, 45 x 145, h'se Jos Davidson. No. 1584, N side Bloor I H Radford 1889 street John N Grant, 1891 1892 60 82 1 52 2 00 + 64 2	side Dundas-street, nor. of Bloor-street Geo Dunning 1890 1891 676 Lot No. 9, plan 776, 50 x 188 8-12, east side Dun-	52 61 1 21 2 00 7 55 92	654 South part lot No. 12, block R, plan 622, 36 x 5 c138, east side Hamburg- avenue. house No.	0 15 87 88 2 00 17 78	west side Margueretta- J Dow	98 85 09 2 00 5 5 94
439 Part Lot No. 20, plan Jos Davidson. 417, now lot No. 13, Sam Mutton 1889 1880 18	676 Lot No. 8, plan 776, 50 x 172 5-12, east side Dundas-street Dr W Lehmann, 1890	16 17 40 2 00 1 18 57	279 Charles Gill		Margueretta-st J Down J Bow	89 192 193 193 193 193 194 195 195 195 195 195 195 195 195 195 195
439 Part Lot No. 20, plan Jos Davidson 417, now lot No. 14, Sam Mutton plan 946, 50 x 145, h'se I H Radford No. 1590, n. side Bloor-st John N Grant. 1889 1889 1889 257 2 00 99 4	581 Lot F, plan 605, 30 x 120, west side Dufferin- street Jas Armstrong 1889 581 Lot F, plan 604, 30 x	2 45 06 2 00 3 51	Salem-ave		374 North 1-2 lot No. 35, plan M 36, 20 x 113 8-12, E side Mar- J Dow	90 11 W 1 7 4 7 7 9 9 9 9 9 9 9 9 9 9 9 9 9 9 9 9
432 Part Lot No. 8, 14 x 125 north side Bloor-street, H Winnett house No. 1306 J L & M E Dow 1890 1892 30 68 77. 2 00 33 4	120, west side Duffering street	2 45) 06 2 00 () 4 51	261 Lot No. 5, block S, 11111188 189 plan 622, 45 x 132, north 189 side Hallam-st P A Small	0 2 2 18 76 98 1 92 2 00 80 90	76 Part lots No. 31 and 30, plan M 36, 22 x 113 8-12, east side Mar- Alex Porter(90
north side Bloor-street, unfinished house thereon H Winnett 1890 unfinished house thereon H Winnett 1891 unfinished house thereon H Winnett 1891 unfinished house thereon H Winnett 1891 unfinished bloor-street, 1892 unfinished Bloor-street, 1893 unfinished bloor-street, 1894 unfinished bloor-street, 1895 unfinished	plan 622, 45 x 138, east 189; side Dufferin-street D Mitchell 189; 189;	124 42 8 11 2 00 129 53	132 south side Hallam- Unknown 108		No. 401 Alex Porter	90 91 17 17 19 200 2 50 93
unfinished house thereon H Winnett 1891 west of McKenzie-ave JL & M E Dow 1892 41 38 1 03 2 00 44 4 432 Part Lot No. 8, 14 x 125 worth also Pleasetreet	388 Lot No. 16, Block C, 189 189 189 189 South half Lot No. 23, 189	126 58 7 3 15 - 2 00 131 73	593 Part lot No. 1, block P, plan 622, 48 x 89, north side Hallam-street, n.w. cor Hamburg-ave, Alfred Smith.	9 2 42 68 1 06 2 00 45 74	Margueretta-st — Marg E Dow	90 82 07 1 80 2 00 1 84 86
west of McKenzle ave., H Winnett 1890 unfinis'd house thereon J L & M E Dow. 1891 1892 41 38 1 03 2 00 44 4 432 Vacant lot part No. 8, 56 x 125, north side 1890	Block C, plan 622, A H Mallock 1891 22 6-12 x 138, east side Joseph Mallock Dufferin-street Unknown 1893 658 Lot 18 3-12 x 138, house	1		30 22 38. 131 80 8 80 2 00 187 10	Margueretta-st en me Marg E Downer 18 377 Lot 18 × 113 8-12, house No. 435 east side Mars J Downer 18	90 91 91 92 92 93 93 94 94 94
Bloor street, west of Mo- H Winnett R891 R892 120 17 3 00 2 00 125 1 127 Representation of the street of the	No. 1311, east side Duf- ferin-street J T Culverwell 1890 658 Lot 18 3-12 x 138, house No. 1312, east side Duf-	18 64 1 46 2 00 1 21 10	592 East part lot No. 5, plan 622; block R, house No. 186, now No. 236, 18 x 132, north side Hal- lam-st George Wren; 188	9 143 03 2.00 846	gueretta-sk me me see me marg E Dow 18 379 Lot 25 x 110 2-12, house No. 380, west side Mar- J Dow	90 1 1 1 1 1 2 00 1 2 2 50
1568 nor. side Bloor-st John N Grant. 1892 98 50 2 46 2 00 102 9 177 Lot No. 37, Block N, plan 622, 45 x 138, west side Bartlett-avenue serious SE Hardy 1889 10 00 95 2 00 10 2	ferin-street JT Culverwell 1890 659 Lot 19 x 120, house No. 1024, west side Dufferin- street Wm O'Donnell 1890	18 65 46 2 00 2111	plan 622, 62 x 132, north side Hallam-st J J Lappin, 188	9 4 92 12 2 00 7 04	380 South part lot No. 51, plan M 36, 32 x 108, W J Dow.	90 4 4 4 4 4 4 4 4 4 4 4 4 4 4 4 4 4 4 4
1889 10 00 , 25 2 00 , 12 2 1890 1891 Park, east side Bartiett- avenue Land Secur Co: 1893 2465 25 61 63 , 2 00 2528 8	660 Lot 26 x 120, house No. 1026, west side Dufferin- street	21 03 52 2 00 23 55	355 Lot No. 4, plan 786, 38 8-12 x 90, south side Robt Brown ₄₋₁ 189 Jenet-avenue Allan McLean, 189	1 2 3 20 18 50 2 00 22 68	### ##################################	SO WOM MY MAN
1890 100 No. 35. Block R, plan 1890 1891 1891 1892 1892 1892 1892 1892 1892	390 Lot No. 11, Block O, plan 622, 45 x 138, east Dr Jas Spence 1893 side Dufferin-street Dr Jno Spence 1893		681 Lot No. 26. block W. 189	1 2 3 86 68 92 2 00 89 60	house No. 426, west side W A Boront 18 Margueretta-st ,	90 45 32 113 200 48 40
1889 1890 1890 622, 45 x 138, west side Bartletteave	6 392 Vacant land, half-acre, west side Dufferin-street, Francis Hand. 1891 south of Wallace-ave Ed Hand, jr 1891	22 60 1 56 2 00 25 16	36 x 127, plan M 88, N 189 189 189 189 189 189 189 189 189 189	2 89 80 1 00 2 00 42 80	665 Loti No. 56, plan M 36,	92 24 74 11 62 2 00 6 27 80
1893 77 89 1 94 2 00 81 8 1812 Lot No. 7, Block E, plan 622, 45 x 138, east side Bartlett-avenue D McGregor 1892 Bartlett-avenue D McGregor 1892	3 303 Lot No. 9, plan M 1, 1897 1899 1892 win-avenue	85 13 2 45 2 00 102 58	side Lappin-ave., now houses No. 36 and 38 Davis Newman., 189	0 8 10 1 15 2 00 8 25	Margueretta-st J Dow	90 10 60 26 2 00 7 12 86
1893 59 17 1 72 2 00 72 8 113 Lot No. 8, Block E, plan 622 45 x 138, east side D McGregor Bartlett-avenue	50 x 150, east side Ed- J P Clark 1885 win-avenue Christie Lime Co 1893 675 Lot 16 8-12 x 100, house No. 127, east side Ed-	33 27 83 2 00 36 10	244 Lot No. 21, block O, Dr P J Strathy, 189	0 1	571 South part lot No. 34, plan M 36, 20 x 113 8-12, 12 113 8-12, 144 Marqueretta-Unknown	89 1 1 6 37 18
651 Lot No. 42, plan 622, Block N, 45 x 138, west side Bartlett-avenue Emma Taylor 1890 14 92 37 2 00 17 2	win-avenue	7 77, 19 2 pq 9 96	plan M 88, 32 x 100, N H T Machell 189 side Lappin-ave Chas E Linn 189 189 244 Lot No. 22. block O. Dr P J Strathy 189	8 24 80 1 60 2 00 26 90	572 North part lot No. 57, Unknown	
### ### ##############################	houses No. 68, 70 72, JR Clark	92 97 2 39 2 00 97 29	244 Lot No. 22, block O, Dr P J Strathy 189 plan M 88, 32 x 100, N H T Machella 189 side Lappin-ave Chas E Linn 189 245 Lab No. 25, block O, Dr P J Strathy 189	24 80 7 60 2 00 26 90	otta-st rea rea rea rea rea rea R. W. Whidden.	99 7 66 74 1 41 2 00 3 80 11
1844 Lot No. 276, plan M, 13, 1890 (1) (1) (1) (1) (1) (1) (1) (1) (1) (1)	Edwin-avenue, now house J P Clark 1889 No 41 H G Rushbrook 1892 Z64 Lot No. Z1, Block Y, 36 x 105 6-12, east side Emerson-avenue, plan M W A Gunn 1892	A. A.	245 Lot No. 25, block O, Dr P J Strathy. plan M 88, 45 x 100, N H T Machell 189 side Lappin-ave R H White 189 245 Lot No. 23, block O, Dr P J Strathy 189 plan M 88, 32 x 100, N H T Machell 189 side Lappin-ave Sam Corrigan 189	2 77 20 1 93 2 00 81 13 0 17 20 48 2 00 19 63	otta-st as as as as as Marg Porter 18 368 Lot 15 x 113, house No. 18 369, east side Marguer. 18	93 44 45 111 200 47 88
bell-avenue Unknown	88 Jane Harvay 1893 364 Lot No. 32, Block Y, 36 x 105 6-12, east side Emerson-avenue, plan M W A Gunn 1892	1, 1, 1	plan M 88, 32 x 100, N H T Machell 189 side Lappin-ave Sam Corrigan 189	2 17 20 1 48 2 00 19 68	679 Lot No. 33, plan 862, 50 Kerr & Jenkins 18 x 132, N side Milli- 8 Cox & H Ferry 18 cent-st reg per	93 44 48 7 11 2 00 47 59 90 92 1 7 93 20 39 23
bell-avenue Unknown	1 88 Jane Harvey 1893	38 57 96 2 00 41 53	238 Lot No. 28, block X, plan M 88, 36 x 127, S L Security Co. 189 side Lappin-ave D J Moore 189	2 2 3 36 68 92 2 00 89 60	68C Vacant strip, 1 x 66, N side Millicent-st E Henderson, 18	90 40 01 2 00 12 2 41
245 Lot No. 280, plan M 13, 1891	88, 78 x 112, west side 1891 Emerson avenue, s. w. W. A. Gunn 1892		240 Lot No. 7, block T, plan M 88, 45 x 100, S W D Wilson	0 1 2 2 33 77 90 1 93 2 00 81 13	666 Lot 20 x 100, N part No. 18, plan 920, house No. 103, east side Mc- H Masher	90 91 62 64 1 56 2 00 66 20
50 x 125, west side Camp- E Henderson 1892 40 11 1 00 2 00 43 11 bell-avenue Unknown 1893 40 11 1 00 2 00 43 11 1 00 2 00 43 11 1 1 1 00 2 00 43 11 1 1 1 00 2 00 43 11 1 1 1 00 2 00 43 11 1 1 1 1 1 1 1 1 1 1 1 1 1 1 1 1 1	Corner Wallace-ave W. H Caldwell. 1893 266 Lot No. 13, Block K, plan M 58, 36 x 120, west side Emerson-ave-	1 87 48 th 1 68 1 9 00 1 30 16	240 Lot No. 6, block T, plan M 88, 32 x 100, 8 W D Wilson 189; aide Lappinesve m as as Minnie Craig., 1896	24 26 11 61 2 00 27 87	553 Lot No. 46, block McQuagg & Menbery S, plan M 88, 56 x 120, Marg E Dow E alde McKenzie-ave E Henderson	93 66 50 1 66 2 00 5 60 19
L. bell-avenue as as as as Makagwannan 1893 40 18 1 00 2 00 3 43 15	And III III at MI to me me we be being on me . colle			1 1 1 1 1 1 1 1 1 1 1 1 1 1 1 1 1 1 1	The same of the same	The same of the sa

THE TORONT		14 1894	ARD 6-Continued.
WARD NO. 6Continued. WARD NO. 6Co	ontinued. WARD 6C	Continued.	Amount of self
Townstribles of Property	Description of Property on to be Sold for Ap- rears of Taxes.	Arrears, Listing, Trate, Total, Trate, Los	D D D D D D D D D D D D D D D D D D D
Description of Property to be Sold for Arr to be Sold for Arr rears of Taxes.	Tour Thursday Yang	No 9	Division No. 3.
Division No. 8.	370 Lot No. 32, block P, 1 1	890 W 1 1 1 212 Lot No. 35, block T,	W D Wilson 1890 1 1 1 1 1 1 1 1 1 1 1 1 1 1 1 1 1 1 1
1890 37, now No. 119, E Salmot No. 1891 side Perth-st — Macdonald 1891 1892 S. plan M 88, 36 x 120, Marg E Dow 1892 1892 26 Lot No. 47, plan M 28, 36 x 120, Marg E Dow 1892 1892 1893 1893	86 06 90 2 00 88 96 Plan M 88, 36 x 120, R W Caldwells. 18 54 24 1 85 2 00 57 59 70 Lot No. 33, block P, plan M 88, 36 x 120, R W Caldwells. 18	890 1 V V V 2 212 Lot No 18, plan 516, 3 50 x 130, north side Wallace-ave	r E Washington 1892
359 Lot No. 50, block McQuagg & Menbery 1892	E side St. Clarens ave R W Caldwell 18 E side St. Clarens ave R W Caldwell 18 270 Lot No. 34, block P, plan M 88. 36 x 120, 1	1890 V / V V 265 Lot No. 43, plan 516, 50 x 130, south side Wal-	1890 P V
Byron Jones 1898 859 Lot No. 52, block McQuagg & Menbery S, plan M 88, 20 x 120, Marg E Dow 1898 859 Lot No. 52, block McQuagg & Menbery S, plan M 88, 20 x 120, Marg E Dow 1898 859 Lot No. 218, plan M 13, Joel Kerby 1898 850 Lot No. 218, plan M 13, Joel Kerby 1898 850 Lot No. 218, plan M 13, Joel Kerby 1898 850 Lot No. 218, plan M 13, Joel Kerby 1898	E side St. Clarens-ave R W, Caldwell, 11 E side St. Clarens-ave R W, Caldwell, 11 370 Lot No. 35, block P, 1 plan M 88, 36 x 120, 11	1890	1890 1891 1892
1890 1890 1891 1891 1891 1891 1891 1891	E side St. Clarens-ave R. W. Caldwells- 1	1890 1 7 7 1 213 Lot No. 323, plan M 13, 37 8-12 x 137, N side Wallace-avenue	
260 Lot No. 48, block S, plan M 88, 36 x 120, plan M 88, 36 x 120, E side McKenzies McQuagg & Menbery 1893 52 96 1 82 2 00 56 28 street, now No. 293 I Suckling 1890 avenue at a result of the street in	E Ade St. Clarens-ave R W Caldwells 1 18 34 45 2 00 20 79 370 Lot No. 17, block S, plan M 88, 36 x 120, plan M 88, 36 x 100, avg & Manhery	1890 41 65 1 04 2 00 44 69 213 Lot No. 324, plan M 13, 1890 44 x 137, north side Wallace-avenue	A McRoberts 1892 16 00 40 2 00 13
\$60 Lot No. 30, block O, Dr P J Strathy 1891 st., now house No. 295 John Nicholson.	10 62 20 2 00 12 82 ens-avenue Han Coonrane]	1893 28 85 72 2 00 31 57 21: Lot No. 325, plan M 13 1890 44 x 137, north side Wallace-avenue 1891 28 35 72 2 00 31 57 21: Lot No. 325, plan M 13	Real Estate Co., 1892 16 00 40 2 00 18 40
1950 1950	side St. Clarens-ave Richard Hatch	1892 19 45 48 2 00 21 93 21 Shot No. 320, plan hide Wallace-avenue	Real Estate Co., 1890 18 18 45 2 00 20 63 A McRoberts 1892 18 18 45 2 00 20 63
1890 Inside McKenzie-ave a Jen Hamiton 1890 Inside Paton J Hickson 1893	111 73 2 79 2 00 116 52 676 Lot No. 34, plan 916, 50 x 115, west side Sinclair-avenue J S Hoogan	TO WIT:	Treasurer of the City of Torosto. and directed to levy upon the Lands described in the Six Several i, the Arrears of Taxes due thereon, and all costs and charges chalf, and so proceed in the Sale of said Lands for said Arrears of
562 Lot No. 33, block O, plan M 88, 36 x 120, E Dr P J Strathy 1890 12 70 1890 2 00 15 00	91 31 2 28 2 00 95 59 676 Lot No. 35, plan 916, 50 x 115, west side Sinclair-avenue J S Hoogan	1890 7 43 18 2 00 9 61 As witness my hand and September, A. D. 1894.	the seal of the Corporation of the City of Toronto, this other WARRING KENNEDY, MAJOR.
1890 1890 1891 1892 1892 1891 1892 1893 1893 1894 1895 1896 1897 1898 1898 1898 1898 1898 1898 1898 1898 1898 1898 1898 1898 1898 1898 1898	132 92 3 32 2 00 138 24 271 Lot No. 23, plan 916, R. Kidney	1890 1891 1892 1893 1893 66 02 1 70 2 00 71 72	ALIDDAYS CO
362 Lot No. 35, block Dr J R Strathy 1890 1891 0, plan M 88, 36 x H T Machelli 1892 1892 1892 1893 1894 1895 1895 1895 1895 1895 1895 1895 1895	67 58 1 68 2 00 71 21 Sinclair-avenue Amanua Rowners	1889 1890 1891 1892 DIRECT	ATTENTION TO THEIR
204 Vacant land, 3 1-7 acres, 1891 1890 18 36 46 2 00 + 20 82 204 Vacant land, 3 1-7 acres, 1891 1890 18 36 46 2 00 + 20 82 204 Vacant land, 3 1-7 acres, 1891 1893 204 Vacant land, 3 1-7 acres, 1893 205 205 205 205 205 205 205 205 205 205	I I I I I I I I I I I I I I I I I I I	1890 A A A A A A A A A A A A A A A A A A A	mportations! High Grade We are now offering the Latest French and German Designs for
1890 1891 1891 1892 1892 1892 1893 97 05 2 42 2 00 101 47 1891 1892 1893 1893 1893 1893 1893 1893 1893 1893	36 07 90 2 00 38 97 Sinclair-avenue Amanda Rowners	1892 29 94 74 2 00 83 68 Black Dress Fabr Slik Passementeric 1891 All the Latest Desig and Fine Laces.	the fall in Dress Goods. Very Latest Novelties in Design and Weave. Many are exclusive and very handsome, including
1890 (1890 (1891 (1892 (50 x 115, east side Sinclair-avenue Amanda Rowntree	1890 29 94 74 2 00 32 68 In Kid Gloves we many Noveities in ent Makers' Goods	all the differ- lish Sultings, German Tweeds, Silk and Wool Seed Effects.
1890 1881 1892 168 2 00 70 97 1892 168 2 00 70 97 1892 1893 67 29 1 68 2 00 70 97 1892 1893 67 29 1 68 2 00 70 97	Sinclair-avenue Amanda Rownton	1860 I W 1 CO 1	AULIDDAY 0. CO
1890 1891 1892 Los No. 11, block N. 1892 1893 67 29 1 68 2 00 70 97 1896 Royce-ave R L Hawkey 1898 189 189 189 189 189 189 189 189 18	0 15 18 37 8 00 11 55 00 15 18 00 15 18 W H T Andrews 4	1890 1891 1892 17 TO 27 KING-	STREET BAST REET. TORONTO. NO
1891 1891 1891 1892 167 28 1 68 2 00 70 96 1893 1893 1893 1893 1893 1893 1893 1893	24 35 60 9 00 26 95 649 Lot No. 17, block T, plan 622, 45 x 138, E	1890 1893 23 15 87 2 00 25 73	
1890 1891 1892 1893 67 28 1 68 2 00 70 96 207 Lot No. 2, block P, plan M 88, 32 x 100, S side Royce-ave R W Caldwell 1893	92 24 35 60 2 00 26 95 650 South part lot No. 35, block E, plan 622, 40 x 138, west side Salemannum	1890 1892 1893 42 94 1 07 2 00 4 46 01 DEF	by Plug
1891 1891 1891 1891 1891 1891 1891 1891	92 36 03 90 2 00 38 93 985 South part lots No. 12 and 11, block M, plan W S Lawrence 622, 42 x 93, west side A B Cuff Salem-ave David Murray.	1890 1891 1893 29 22 1891 78 2 00 31 95	
1893 57 28 70 20 100	92 68 50 1 70 2 00 72 00 687 Lot 22 6-12 x 138, house No. 266, west side	1890 8 00 20 2 00 10 20 SIVIUI	KING TOBACCO
1890 1891 1892 1892 1892 1892 1893 1892 1893 1892 1893 1893 1893 1893 1893 1893 1893 1893	91 92 93 96 90 86 90 87 90 87 90 88 90 87 90 87 90 90 90 90 90 90 90 90 90 90 90 90 90	1890 12 98 32 2 00 15 30	The state of the s
1890 1891 1892 1892 1892 1893 67 27 1 68 2 90 70 95	390 (IF V V V V V V V V V V V V V V V V V V V	1889 16 57 16 9 00 18 73	
1890 1891 1892 1892 1893 1894 1895 1896 1897 1898 1897 1898 1898 1898 1898 1898	No. 55, now No. 50, side Shanly-st	1889	
1890 1891 1891 1891 1991 1991 1991 1991	882 34 16 55 2 00 57 01 W cor Bartlett-ave Sinclair & Weish W cor Bartlett-ave Sinclair & Weish W cor Bartlett-ave Sinclair & Weish Republic to the state of the s	1898 44 41 1 11 2 00 47 03	
1890 1891 1891 1891 1892 1892 1892 1892 1892	892 24 29 61 2 00 26 90 street, now houses No. 175, 177, 179 M J Gowan 890	SOM 11(1) 1 4 1 10 100 100 100 100 100 100 100 10	7 10 2 10 10 10 10 10 10 10 10 10 10 10 10 10
1890 1891 1891 1891 1891 1891 1891 1891	24 29 61 2 00 26 90 side van Horne-10 595 Lot No. 29, block Y,	Teles (1987)	DELI ORGANS
552 Lot No. 16, block T, 1890 1891 1892 1892 1892 1892 1892 1892 1892	890 plan 622, 66 x 133 6-12, N side Van Horne-st Eliz Sturrock. 891 892 plan 622, 66 x 133 6-12, N side Van Horne-st Eliz Sturrock. 892 893 19 39 43 2 00 21 87 896 Lot No. 28, block Y, plan 622, 45 x 134 8-12, N side Van Horne-st Eliz Sturrock.	1999 7 94 19 9 00 10 18 DITINOC	- RFTT - MIGHIN
1890 26, 27, block 1, max W A Gunni 1 26, 27, block 1, pair W A Gunni 1 27, block 1, pair W A Gunni 1 28, 27, block 1, pair W A Gunni 1 28, 27, block 1, pair W A Gunni 1 28, 27, block 1, pair W A Gunni 1 28, 27, block 1, pair W A Gunni 1 28, 27, block 1, pair W A Gunni 1 28, 27, block 1, pair W A Gunni 1 28, 27, block 1, pair W A Gunni 1 28, 27, block 1, pair W A Gunni 1 28, 27, block 1, pair W A Gunni 1 28, 27, block 1, pair W A Gunni 1 28, 27, block 1, pair W A Gunni 1 28, 27, block 1, pair W A Gunni 1 28, 27, block 1, pair W A Gunni 1 28, 27, block 1, pair W A Gunni 1 28, 27, block 1, pair W A Gunni 1 28, 27, block 1, pair W A Gunni 1 28, 27, block 1, pair W A Gunni 1 28, 28, 27, block 1, pair W A Gunni 1 28, 28, 27, block 1, pair W A Gunni 1 28, 28, 27, block 1, pair W A Gunni 1 28, 28, 27, block 1, pair W A Gunni 1 28, 28, 27, block 1, pair W A Gunni 1 28, 28, 27, block 1, pair W A Gunni 1 28, 28, 28, 28, 28, 28, 28, 28, 28, 28,	1891 1892 75 78 1 89 2 00 79 67 596 Lot No. 24, block Y, plan 622, 45 x 137 6-12, N side Van Horne-st Unknown	1889 8 00 90 2 00 10 90 THE WORL	o's LEADING INSTRUMENTS.
1890. 1890. 1890. 1890. 1890. 1891. 1890. 1891. 1890. 1891. 1890. 1891. 1890. 1891.	1891 1892 1893 28 87 72 2 00 - 31 59 596 Lot No. 23, block Y, plan 622, 48 x 138 6-12, N side Van Horne-st Unknown	1839 8 55	MUSICIANS RECOMMEND THEM
West side St. Clarens- Marg E Down 1890 west side St. Clarens- Marg E Down E Henderson E Henderson E Henderson	1892 28 17 70 2 00 30 87 2 95, west side West- W H Young: morland-ave	See properties	ne Softener Our Piano Pedal Organ purposes is is just what organists re-
west side St. Clarens- Marg E Dow 1890 avenue E Henderson E Henderson	6891 1892 1893 28 17 70 2 00 30 87 plan 622, 45 x 138, W sturrod side Westmorland-av Mrs W Sturrod 1890 V 574 Lot No. 30, block T,	ok 1889 9 08 29 2 00 11 25 a great acqu	quire for Pedal practice at home.
pjan M 88, 36 x 120, Dr H T Machell pjan M 88, 36 x 120, Dr H T Machell west side St. Clarens- Marg E Dow 1890	1890 1891 1892 1893 1893 1895 28 17 70 2 00 30 87 1896 1897 1898 1898 28 17 70 2 00 30 87 1898	THE BELL	ORGAN AND PIANO CO., LTI
west side St. Clar- McQuagg & Menbery ens-avenue	1891 1891 1893 22 53 56 2 00 25 09 morland-ave Arthur P Rys		Warerooms: 70 King-st. west.
351 Lot No. 25, block T, WD Wilson, 1890 west side St. Clar- McQuagg & Menbery ens-avenue	1890 1891 1891 1891 1891 1891 1891 1891	1890 1891 1892	ON BREWING CO., Ltd
plan M 88, 36 x 120, W Marg E Dow 1893 61 52 1 53 2 00 65 05 370 Lot No. 8, block S, plan M 88 2 0 x 120 west side St. Clar-McQuagg & Menbery ens-avenue	1891 1892 16 09 41 2 00 18 50 42, west side Westmor- land-ave 42 Report Brow	1893 110 48 2 76 2 00 115 24 ROBE	RT DAVIES, Manager,
240 Vacant land, 472 6-12 x 360 4-12, west side McKenzie-ave., N W. cor S H Janes 1890 1890 1890 1890 1891 1890 1891 1891 1892	1893 28 84 72 2 00 31 50	1890 1891	TREET EAST, TORONT
371 Lot No. 17, block C, Br C Strang, 1 x 1890 1890 1891 1891 1892 1892 1892	28 85 72 2 00 31 57 plan 622, 45 x 152, 648 t log westmorland-ave [Unknown	1890	your Ale and Porter ask for the Domini Brewery Brands of
Jenet-ave	1893 28 85 17 72 2 00 81 57 side Westmorland-ave John Hewson	8890	AMBER ALE AND XXX PORTE
\$82 Lot No. 321, plan M 13, \$137, south side Mil. TRE Invt Co. 1890 12 58 81 2 00 14 89 Plan M 88, 36 x 120, plan M 88, 36 x 120,	1898 28 85 72 2 00 51 57	Which were	awarded Gold Medals at the Nor
## 1892 12 59 81 2 00 14 90 370 Lot No. 15, block S, plan M 88, 36 x 120, west side St. Clar- McQuagg & Menbery ens-avenue	1893 28 85 72 2 00 81 57 cor McKenzie-ave E Henderson	1892 105 40 2 63 2 00 110 03	ew Orleans, La., '88 and '89. N LABATT'
\$22 Lot No. 319, plan M 13, 50 x 137, S side Mil. TR E Invt Co. 1890 1892 14 29 85 2 00 16 64 plan M 88, 36 x 120, west side St. Clar- McQuagg & Membery ensavenue	1890 1891 1892 1892 1893 28 85 11 72 2 00 31 57 213 Lot No. 29, block T, W D Wilson plan M 88, 32 x 100, N Marg E Down side Wallace-ave E Henderson and the state of	Wind 1898 28 65 71 2 00 81 86	ONDON BREWERY.
40 8-12 x 137, N side Mil- TRE Invt Co. 1890 1892 11 62 29 2 00 18 91 370 Lot No. 13, block S, plan M 88, 36 x 120, west side St. Clar- McQuagg & Menbery west side St. Clar- McQuagg & McDuagg	1890 1891 1892 1893 28 85 72 2 00 31 57 212 Lot No. 32, block T, W D Wilson plan M 88, 32 x 100, N Marg E Dot side Wallace-ave E Henderson	1891 1892 1898 27 60 69 2 00 80 29 Pure On sale at	Ale and Stou all Leading Grocers, Wine Merchants, Hotels, Restaurants, etc., etc.
1892 12 370 Lot No. 12, block S, plan M 88, 36 x 120,	1890 1891 1892 1892 1893 28 85 72 2 00 81 57 81 57 212 Lot No. 33, block T, W D Wilson plan M 88, 32 x 100, N Merg E Do side Wallace-ave E Henderso	1 201	GOOD & CO., SOLE AGEN
50 x 125, E side Perth- 50 x 125, E side Perth- 1893 66 47, 1 66 2 00 7 70 13 ens-avenue Chas E Lynn	1890		O YONGE-ST., TORONTO.
1891 1892 Lot No. 32, plan M 13, WA Warren 1892 66 42 1 66 2 00 70 18 west aide St. Clar-McQuagg & Menberg 1892 66 42 1 66 2 00 70 18	1505		

Our Farm Gun

> is a complete breech \$3.50. Other Gun respondingly low pri Send for catalogu Dealers address sale Department"

81 Yonge-st., To

ORGANS

Our Piano Pedal Organ is just what organists require for Pedal practice at home. LL ORGAN AND PIANO CO., LTD. to Warerooms: 70 King-st. west.

ring your Ale and Porter ask for the Dominion Brewery Brands of ALE ALE,

AMBER ALE

AND XXX PORTER

were awarded Gold Medals at the North,

ntral and South American Exposition,

New Orleans, La., '88 and '89.

LONDON BREWERY. at all Leading Grocers, Wine Merchants, Hotels, Restaurants, etc., etc.

S GOOD & CO., SOLE AGENTS 220 YONGE-ST., TORONTO.

Our Farm Gun

is a complete breech-loader at \$3.50. Other Guns at correspondingly low prices. Send for catalogue.

Dealers address "Wholesale Department" for trade

81 Yonge-st., Toronto. THE CRICKET "RS AT PLAY.

res by Big Batsmen in the Maritime—International Match.

The cricketers almost completed an innings on the lawn yesterday in the match. Canada's International v. Maritime Provinces, nothwithstanding the rain. Beginning at 3 o'clock, Henry decided to bat. All were out for 68, MacIntosh and the Bluenose captain batting well for their runs. The Dominion eleven had just 67 to their credit when time was up and eight wickets down. Terry, Lex Martin and Wadsworth did best with the willow. McGiverin took six wickets for 33 runs, Wadsworth two for seven and Laing two for 22. Play will be resumed this morning. The score:

ed this morning. The score:

MARITIME PROVINCE.

ENNEDY,

Designs for oods. Very Design and

RGANS

THEM

Organ

practice

west.

PORTER

e North,

tout

AGENTS

Hotels,

nists re- 🖁

INTERNATIONAL TEAM.

New Records on the Wheel. Springfield, Mass., Sept. 13.—The closing day of the Springfield bicycle tour-TO. 246

ent was exceptionally brilliant. This several attempts were made. W. F.

Athletic and General Notes.

The yacht Vision with a jolly party on board arrived in port last night. The owners of the Vision expect to arrange a match with the Gooderham yacht Vivia, to be sailed before the close of the season. At Doncaster yesterday the race for the Portland Stake Plate of 500 sovereigns, added to a handrap sweepstakes of 10 sovereigns each, for 3-year-olds and upwards was won by the Duke of Westminster's Grey Leg (3 years), Capt. Machell's Erin (4 years) was second and Mr. Manton's Mecca (3 years) third.

T. H. O'Neill's O.J.C. \$100 share was sold yesterday at Dickson & Townsend's auction rooms for \$400 to J. D. Hay, son-in-law of W. Hendrie.

National League games yesterday: Boston 11, Cleveland 4; New York 7; St. Louis 3; Brooklyn 8, Chicago 3; Washington 11, Pittsburg 6; Phiadelphia 5, Louisville 2. Winners at Gravesend yesterday: Clif-ford, Urania, Harry Reed, Dutch Skater, Dobbins (Sir Walter 2, Saragossa 3),

East Toronto play Brampton an all-day match on Baseball Grounds to-day with the following team: Snyder, Asson, Larkin, Vandyke, Dr. Gordon, Joe Thompson, G. B. Smith, W. Crichton, A. Holmes, P. Foldsmith, LeRoy, Attewell.

Munroe Salishuw's great was the Until with the control of the contro

Guid Wife-Come home, Jock, ye'll be doing nae guid here.

Jock Onything in reason, Jenny, ma
ruman, but hame I wull nae gang.

A PRINCE OF BOODLERS. MIN YUNG JUN. THE PRIME MINISTER

HE man who has had more to do with the oppres-sion of the Co-rean people, and who was to a large extent the cause of the re-bellion, is going about Seoul, to-day with hundreds of followers.
He rides in a chair, seated on a leopard skin, and he has a house containing scores of rooms.

He is said to be
a millionaire. A
few years ago he
was worth practically nothing.
He has made his
immense fortune



THE PRIME MINISTER OF COREA. itants, which lies within a hundred Murphy set out to break the two-mile record flying-start, which was 4,15 2-5, and lowered it to 4.06 2-5, and later Nat Butler lowered it to 4.04 4-5. J. S. Johnson lowered the five-mile paced record from 10.51 3-5 to 10.45 4-5. F. J. Titus broke the world's record for the hour, covering 26 miles and 1420 yards. The \$50 gold medal offered by The New York Times for the fastest mile made by a class A rider in competition was awarded to W. F. Sims, who made 2.10 2-5. The prize of \$50 for the fastest upon a leopard skin, and he is feet rest upon a leopard skin, and he is by no means a bad-looking Corean. He has evidently great organizing rowers, and he has brought office brokerage down to a system.

warded to W. F. Sims, who made
2.16 2-5. The prize of \$50 for the fastest unpaced mile made by a class A
rider was won by F. B. Stowe, in
2.16 2-5, which is 2-5 of a second behind the class A record.

Turf Gossip.

Domino should beat Henry of Navarre in
the match race to-day at Gravesend. Each
will carry 122 pounds.

P. Meany, the well-known steeplechase
rider, has purchased Woodford, the crack
immper, from H. McCarron of New York for
\$1500.

Dr. Smith's Athol finished four times in
front at the Newport races. Once the
judges failed to see him, and again he ran
outside a jump and was disqualified. Mars
won one race, besides being disqualified for
fouling. Polydora ran once and won ths
race. Eblis finished second to Firsworks, the
former carrying 168 and the latter 135.
Mayourneen, 140, ran third in this race.

C. Littlefield, jr.'s., Connoissour, with Taral
up, and Sevilla, with F. Littlefield up, ran in
the sixth race at Gravesend Tuesday. The
latter was heavily backed by the stable, yet
Connoisseur won, while Sevilla was among
the also rans. Charlie Boyle's Achiever feli
in the first race, which Flush won. He
was not hurt.

Athletic and General Notes.



COREA.

G. B. Smith, W. Crichton, A. Holmes, P. Goldsmith, LeRoy, Attewell.

Munroe Salisbury's great mare Alix tied Nancy Hanks' trotting record, 2.04 to Terre Haute on Wednesday.

Rumor has it that the Sioux City A.C. Rumor has been allowed to have terms of the rum of the last years. The debt to China has eaten up a great part of the revenue, and Min Yung Jun has supplied the deficit by cutting down the terms for which the magistrates are appointed. At the same cutting down the terms for which the magistrates are appointed. At the same time he has not decreased the price of their offices, and they have had to squeeze all the money they could possibly get out of the people in order to come out even at the end of nine months instead of three years. The result is instead of three years. The result is that in some parts of Corea starvation practically stares the people in the face,

and this was the cause of the rebellion The rebellion was not against the king, but against his officials, and had the king not foolishly sent his troops against the rebels he might have escaped his present troubles and the war between China and Laren defeared.

To see and enjoy the Exhibition properly—go early, wear loose shoes; but above all, get up your strength and nerves to be able to hold your own in the crush, by taking "Manley's" Celery Nerve Compound, with Beef, Iron and Wine."—It never fails. All druggists will the crush of the control of and Japan deferred.

been selling certificates to men about Seoul stating that they had received from one thousand to twenty thousand cash apiece for these. Each of the foreign legations has a number of these keso soldiers, which are detailed to it from the service of the king, and my soldiers were of this character. An outrageous instance of squeezing occurred not long ago in connection with the Russian legation, and it was carried on reous instance of connection with the telegraph ago in connection with the assian legation, and it was carried on long time before the Russian minister and it out. These kesos went out into were in

a long time before the Russian minister found it out. These kesos went out into the country and found men who were in debt to people in Seoul. They told them that the Russian minister had bought the claims against them, and that they must be paid with high interest. They put them in chains and brought them right to the legation and kept them in the outhouses, which are reserved for the kesos, and which surround every large Corean establishment. Here they whipped them from time to time with paddles. They would strip them half naked, suspend them by their elbows, and torture them by touching their bare legs with red-hot pokers. Now and then they would let them out in the yard, and if the minister came in sight, would warn them that they had better be quiet, for he was a dangerous man, and was already inclined to cut their heads off for their non-payment of the money. Think of such a thing actually going on for weeks without the minister knowing it, and I am told that a somewhat similar state of affairs prevailed for a short time in connection with the quarters of one of the missionaries.

The greatest squeezers in Corea are

the missionaries.

The greatest squeezers in Corea are the Chinese, and the Chinese Minister, Yuan, is supposed to make a great deal of money in this way. The Chinese counsel at Chemulpo made something like \$5,000 out of a squeeze, which he manipulated in some way, on the shipments of rice from Corea just before the present trouble, and the whole of the social and governmental structure of Corea and of China seems to me to be honeycombed with corruption and bribery.

In horievry.

There is nowhere in the world that the almighty dollar is worth more to a man than it is in Corea. He can often save his skin by plating the palm of his enemy with silver, and persons sentenced to flogging can ransom their punishment with money. They have, in fact, a fixed rate for this in Corea. Ten blows of the bamboo will be omitted on the payment of about \$5: twenty blows for \$10, and so on upward. There are few men who would not give all they have rather than have their thighs reduced to a jelly, and the bamboo is a great persuader. At the same time officials are sometimes punished for their cruelty, and those who cause the death of persons by torture, receive 100



TORTURED WITH RED-HOT POKERS. and that within the last 250 years knee-crushing and branding have been abolished, and there is no cutting off of noses and feet of men, as was done in the middle ages. Still, the punishments are bad enough.

Still, the punishments are bad enough. They are far worse than anything known outside of China, and the wives and family of rebels and criminals, even to the third and fourth generation, are included in the sentences of their husbands and fathers. Here is a curious method, which I am told, prevails in Seoul of executing the fathers of rebels. It is almost necessary to understand the method, which I am told, prevails in Seoul of executing the fathers of rebels. It is almost necessary to understand the structure of a Corean house to appreciate it. The rooms are heated by fires it in a most necessary to understand the structure of a Corean house to appreciate it. The rooms are heated by fires is which run through flues, covering every part of the floors of the rooms. These floors are of brick or mortar, and they are covered with a thick, white paper, well oiled. With a good fire, they turn the rooms into ovens, and a small room soon becomes a furnace if a big fire is built under it. Among the lowest classes in Corea are the butchers, and it is in a butcher's house outside the west gate of Seoul that the fathers of rebels are sometimes poisoned. The poison is mixed with rice water, which has been left over night in order that its taste may be bitter. The officer of the law takes the man to this house. He wears wooden clogs, and thus keeps his feet from the red hot floor, upon which he puts the man, and where he forces him to drink the poisoned water. In the back of this room there is a great jar of Corean pottery, which has a clothes closet at one end; at the force, they water, the poison he breaks this jar and the water flows out upon the floor. If the man does not die of the floor. If the man does not die of the floor. If the man does not die of the floor. If the man does not die of the floor. If the man does not die of the floor. If the man does not die of the floor. If the man does not die of the floor. If the man does not die of the floor. If the man does not die of the floor. If the man does not die of the floor. If the man does not die of the floor. If the man does not die of the floor. If the man does not die of the floor is the water, and the water flows out upon the floor. If the man does not die of the floor. If the man does not die of the floor is the fl gar and the water flows out upon the floor. If the man does not die of the poison the steam and heat soon finishes him, and the body is parboiled before it is taken out. It is carried through one of the dishonorable gates and cast out of the city. It must be left there for a cer tain time, and then if the relatives do not take it away, the birds grow fat place, with windows opening out upon ver its cooked meat.

Stopping Up the Speaking Tube.



Visitor—Can you tell me where Er. Greencorn's cottage is?
Country Youth—I can for a nickel.
Visitor—Here it is; now where it it?
Country Youth—It's burnt down—

You Can't Keep Cool

while you're rubbing away over a W. A. GEDDES tub of steaming clothes. If you want to keep comfortable and save your health (think of inhaling that HAMBURG AM. PACKET CO. fetid steam) and strength, stop the rubbing-and the steaming Pearline does it. Pearline; cold water; no boiling; little work; that is The Palatial Steamers India. China the programme for hotweather washing.

This taking away of the rubbing is more than a matter of saving work. It's a saving of needless and ruinous wear and tear to all your summer clothing. Direction for this easy, safe and economical washing, on

every package of Pearline. Peddlers and some unscrupulous grocers will tell you.

"this is as good as" or "the same as Pearline." IT'S

FALSE—Pearline is never peddled, if your grocer sends

JAMES PYLE, New York.

CHASE'S CHAPTER

SIX MEMBERS.

Detail Work Yet it is Difficult From

the Conventionally Plain Building.

A house design, to be acceptable for the country home of a family of about five or six members, should have the exterior modest and unique in appearance, with a symmetrical arrangement of the house, so as to give large, sunny rooms, with plenty of cosy piazza room. The design shown in the illustrations embodies these features. The residence (Fig. 1) is well adapted to a site necessarily near the road, but overlooking a pleasant prospect from the sides and

1. Dr. Chase's Kidney-Liver Pills are ombination of valuable medicines in concentrated form as prepared by the eminent Physician and Author, Dr. A. W. Chase, with a view to not only be an unfailing remedy for Kidney and Liver troubles, but also tone the Stomach and purify the Blood, at a cost that is within the reach of all. The superior merit of these pills is established beyond question by the praise of thousands who use them—one Bill a dose, one hox 25 cents. Pill a dose, one box 25 cents.

2. When there is a Pain or Ache in the Back the Kidneys are speaking of trouble that will ever increase unless relieved. We have the re-

E CENTS &

WOMAN'S NEED Women suffer unspeakable tortures from muscular weakness, caused by impaired nerves and poor blood. Uric Kidney acid poison, unsuspected, weakens the nerves and poisons the blood. By and by, if the Kidneys do not properly purify the blood, then comes prolapsus, retroversion, etc. Blood 75 per cent. pure is not a nourisher—it is a death breeder. Delicate women need not be told how much then would give to get and STAY well. If they would give to get and STAY well. If their blood is free from the poisonous ferments of the Kidneys and Liver, they will n know what "weakness" is. The blood i

EDUCED FARE DURING THE EXHIBITION

Fare to Hamilton will be 75c, round dorning boat from Hamilton and even rom Toronto will call at Exhibition veather permitting.

General Inland and Ocean Steamship Ticket Agent.

NETHERLANDS LINE

BEAVER LINE,

organs, one 25 cent box of Kidney-Liver Pills will prove to any sufferer they are a boon to women, can be used with perfect confidence by these of Alice of the confidence of by those of delicate constitution.
One Kidney-Liver Pill taken weekly will effectually neutralize the formation of Uric Acid in the blood and prevent any tendency to Bright's Disease or Diabetes.
For purifying the Blood and renovating the system. especially in the Spring, one 25 cent box is equal to \$10 worth of any Sarsaparilla or Bitters known. Sold by all dealers, or by mail on receipt of price, EDMANSON, BATES & CO., 45 Lombard Street, Toronto. by those of delicate const

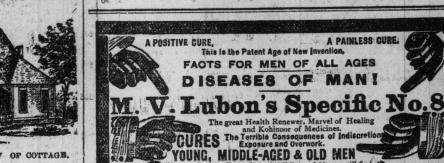
A MODEL RURAL COTTAGE | 66 SUITABLE FOR A FAMILY OF FIVE OF

A High-Class Five Cent Cigar

Superior to the Majority of 10c Cigars.

TRY IT AND BE CONVINCED.

DAVIS & SONS



ment conveniences as are desired.
Winding steps outside lead down to a
basement entrance beneath the porch

apartments may be found by comparing the scale of feet accompanying the first floor plan given in the illustration Fig. 3.

FIG. 1.-FRONT VIEW OF COTTAGE. rear (Fig. 2). The hiproofed wings, at either side, seem to guard the domestic life, affording a restful quiet not often obtained in an exposed location, and the high central roof rising above the porch adds dignity to the whole. The construction of this tentral contractions are settled.



FIG. 2. REAR VIEW. whose curved front affords an extensive

view up and down the street; and on

t from the two front rooms. The transverse hall is lighted by a large window at the farther end; at the Stopping Up the Speaking Tube.

Will—Why do you always carry those corks with you when you go to call on your flancee?

Jack—Well, you see, she lives in a flat, and I use them for stopping up the speaking tubes when I'm biding her good-night in the vestibule.—New York Herald.

Beats the Nickel in the Stot Machine.

Beats the Nickel in the Stot Machine.

And I was the speaking Tube.

New York Herald.

I arge window at the farther end; at the right of the entrance is a large square parlor, with windows on every side. A mante with a pleasant chimney corner seat for reading is at the rear, along-side the wide folding doors of the sewing room and the passage is a bed-room with fireplace, closet of this room, which communicates with the outside chimney running up in the angle of the house. A door leads into the front hall, and through an entry access is had from the back porch; while an inside passage, fitted up with china and pantry closets, is lighted from the entry, and separates the dining room from the kitchen and cellar stairs. The kitchen has the conveniences of a range, which communicates with the firther end; at the right of the entrance is a large square parlor, with windows on every side. A mante with a pleasant chimney corner as between the sewing-room and the passage is a bed-room with fireplace, closet the hall is the broad staircase, rising between the partition walls and having a baluster at either sid; at the head of the stairs a windowed door opens upon a balcony over the rear porch. Three large chambers surround this hall, with the first of closet room in each, and chimney commended to the stairs a windowed door opens upon a balcony over the rear porch. Three large chambers surround this hall the first of the sevent to say it is a specific to the stairs a windowed door opens upon a balcony over the rear porch. Three large chambers surround this hall the first of the sevent parlor.

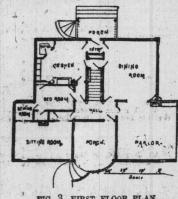


FIG. 3. FIRST FLOOR PLAN. with hot water boiler upon a broad

PASSENGER TRAFFIC. NIAGARA RIVER LINE

in a fool's paradise.

DARANTEED. A PLEASANT CURE

CHANGE OF TIME. On and after Monday, Sept. 17th trips leaving Toronto at 9 a m. and 3.30 p.m. will be cancelled. STRS. CHICORA and CIBOLA Will leave Geddes wharf at 7 a.m. 11 a.m., 2 p.m. and 4.45 p.m., for Niagara, Queenston and Lewiston arriving back about 10.30 a.m. 1 p.m., 4.30 p.m. and 8.10 p.m. JOHN FOY, Manage

Visitors to the Fair Taking advantage of the chesp excursions to NIAGARA FALLS & BUFFALO Advertised by the magnificent steamers Chippewa, Cibola and Chicora of the Niagara Navigation Company, will please remember that the Niagara Falls Electric Railway Makes direct connection with these steamers at QUEENSTON, and that the view of QUEENSTON HEIGHTS, the NIAGARA RIVER and the FALLS from the electric cars is the best of all. The only route giving a continuous view of the tiver.

Tickets good to stop over at al Round trip tickets from Toronto, good for tw days, for sale at all the principal offices. NIAGARA FALLS ONLY \$1.25. BUFFALO, 2.00. N.B.—Be sure and ask for tickets Electric Railway.

TRAVEL Tickets issued to all parts of the Choice of Routes R. M. MELVILLE

> TO LET.

General Tourist Agency Next General Postoffice, Toronto Tel, 2010.

DEAFNESS Sample Rooms on Scott and Wellington-sts. Relieved by science. The greatest invention of the age. Wilson's common sense ear drums; also Rent to suit. Apply to

Flaton Scott-street. JOHN FISKEN & Co., 23 Scott-street PASSENGER TRAFFIC.

VISITORS

BARLOWCUMBERLAND ANCHOR LINE, BUFFALO -- DULUTH AMERICAN LINE -For Soi

Shortest and most convenient route to London. No transfer by tender. No tidal delays. Close connection at Southampton for Havre and Paris by special fast twin-screw channel steamers. Steerage at low rates.

New York, Sept. 19, 11 am | Berlin... Oct. 3, 11 a.m. Paris, Sept. 26, 11 a.m. | New York, Oct. 10, 11 a.m. | Sept. 26, 11 a.m. | New York, Oct. 10, 11 a.m. Canadian representative fo-W. Wingate & Johnston, ship-ping agents, London, Liver-pool, Glasgow and Southampr ton.
Offices at Geddes' Wharf and 69 Yonge-street. RED STAR LINE-For Antwerp. Yamilton Steamboat Co'y

Str Garden City DOUBLE TRIPS TWEEN TORONTO AND ST. CATHABINES

Leaving St. Catharines at 8 a.m., arriving in Toronto 11 a.m.; leaving St. Catharines 3.15 p.m., arriving in Toronto 6.30 p.m.; leaving Toronto 11.80 a.m., arriving in St. Catharines 3 p.m.; leaving Toronto 7 p.m., arriving in St. Catharines 3 p.m.; leaving Toronto 7 p.m., arriving in St. Catharines 3 p.m.; leaving Toronto 7 p.m., arriving in St. Catharines 3 p.m.; leaving Toronto 7 p.m., arriving in St. Catharines 3 p.m.; leaving Toronto 7 p.m., arriving in St. Catharines 3 p.m.; leaving Toronto 7 p.m., arriving in St. Catharines 3 p.m.; leaving Toronto 7 p.m., arriving in St. Catharines 3 p.m.; leaving Toronto 7 p.m., arriving in St. Catharines 3 p.m.; leaving Toronto 11.80 o'clock boat, return same day, 500. A delightrul sail through the lock and proposed arriving in St. Catharines 3 p.m.; leaving Toronto 7 p.m., arriving in St. Catharines 3 p.m.; leaving Toronto 7 p.m., arriving in St. Catharines 3 p.m.; leaving Toronto 7 p.m., arriving in St. Catharines 3 p.m.; leaving Toronto 7 p.m., arriving in St. Catharines 3 p.m.; leaving Toronto 7 p.m., arriving in St. Catharines 3 p.m.; leaving Toronto 7 p.m.; leaving Toronto 8 p.m., arriving in St. Catharines 3 p.m.; leaving Toronto 8 p.m., arriving in St. Catharines 3 p.m.; leaving Toronto 8 p.m., arriving in St. Catharines 3 p.m.; leaving Toronto 8 p.m., arriving in St. Catharines 3 p.m.; leaving Toronto 8 p.m., arriving in St. Catharines 3 p.m.; leaving Toronto 8 p.m., arriving in St. Catharines 3 p.m.; leaving Toronto 8 p.m., arriving in St. Catharines 3 p.m.; leaving Toronto 8 p.m.; leavin COMMENCING AUG-30 ALEX. COWAN, Manager.

TORONTO EXHIBITION SPECIAL DAILY

Cheap Excursions, The Favorite Steamer EMPRESS OF INDIA reaps the benefits, and Niagara Falls, N.Y. 플렇 \$ 1.25 St. Catharines Steamer leaves City Wharf, foot of Yongestreet, daily at 7.40 a.m. and 3.20 p.m.
Visitors will have 7 hours at Niagara Falls,
nearly 5 hours in Buffalo or 9 hours in St.
Catharines and return early same evening.
Tickets at all leading hotels, all G.T.R. and
principal ticket offices and at head office on
wharf.

ANCHOR LINE United States Mail Steamships

Rates for Saloon Passage

By S. S. CITY OF ROME, \$50 and upward,
OTHER STEAMERS, Cabin, \$45 and upwards according to accommodation and location of room. Excursion tickets at reduced rates. Second Cabin, \$30. Steerage at low rates. Drafts at lowest current rates. For book of tours and other information apply to Henderson Bros., 7
Bowling Green, N.Y., or George McMurrich, 34
Yonge-st., Toronto, Ont., S. J. Sharp, northeast cor. King & Yonge-sts., Toronto, Ont., Robinson & Heath, 69)4 Yenge-street, Toronto, Ont., R. M.
Msiville, 36 Adelaide-street east, Toronto, Ont.,
Thos. W. Todd, 1278 Queen-street, Toronto, Ont.

Do Not Miss

FREE ILLUSTRATED LECTURE The great bargains in Water-

OUR OWN COUNTRY, Every eve ng at 7.30

'ANADIAN /

PACIFIC MY.



TRAIN NOTICE.

Train leaving Union Station at 1.30 p.m. for Barrie, &c., will DAY. SEPT. 15th, 1894.

INTERCOLONIAL RAILWAY OF CANADA.

The direct route between the west and all coints on the Lower St. Lawrence and Baie des chaleur. Province of Queboc, also for New Brunswick. Nova Scotia. Prince Edward and app Breton Islands, Newfoundland and St.

Comfortable and steam of through express trains, they cars are run on all through express trains. The popular summer sea bathing and fishing escorts of Canada are along the Intercolonial, or are reached by that route. Canadian - European Mail and Passenger Route.

ssengers for Great Britain or the Conti-leaving Montreal Sunday morning will outward mail steamer at Rimouski the same vening.

The attention of ahippers is directed to the superior facilities offered by this route for the transport of flour and general merchandse intended for the Eastern Provinces, Newfoundland and the West Indies, also for shipments of grain and produce intended for the European grain and produce intended for the European N. WEATHERSTON,

It was who built up the business at 84, 86, 88 and 90 Yonge-street, and

It was who became bankrupt

EATON

Had a magnificent stock all bought this spring-Botsford

Started the sale vesterdaythe store was a living mass of moving humanity all day long until the doors closed at 6 p.m. at night, and

Name is known for cheap selling in the West End, but since he commenced to sell the

This Morning

The store will be crowded. proofs and Umbrellas keep the people wondering.

10-Day

All the Bargain Days in Christendom cannot compete with the cyclone of bargains offered at the

Store at 84, 86, 88 and 90 Yonge-street, Eight horses running as hard as legs can carry them delivering the parcels to the people, and

Clothing

be discontinued after SATUR- Hundreds of men are buying Ready-Made Suits and Overcoats on the second floor at \$5 which were sold by Eaton at

> Eaton's Stock, New Home, 84, 86, 88 and 90

Yonge-street.

TIGHT BINDING

TO THE TRADE:

We Show Our Famous Line Of

Canadian Trade. Come and See Them.

The committee drafted the following notice for the press:

"This convention will be attended by some of the most distinguished citizens of Canada and the Western States. The delegates will report and present their tredentials at the Council Chamber of the City Hall on Monday next at 3 p.m. Any of the citizens who desire to meet and show courtesies to those distinguished visitors are invited to be present and aid the Reception Committee in their duties. As this will be the only opportunity when the delegates can be shown round without interfering with their meetings, it is hoped that public-spirited citizens will act on the hint and be present to show some little attention to these visitors."

ing Institute, now in session in the an invitation to send delegates to convention. Governor Nelson of Minnesota has appointed E. V. Smalley, J. H. Davidson and Albert Scheffer of St. Paul, H. Eustis, Mayor of Minneapolis, and S. A. Thompson as delegates to represent this State at the convention. Mr. Smalley is a member of the International Reciprocity and Deep-Waterways Convention, held in St. Paul in June, 1893, to continue the work of influencing public opinion in the SNAPS

Tendered such action unnecessary. Mr. Smalley says they "heartily fall in line with the Toronto convention."

The St. Paul Commercial Club will send a representative. Secretary McGinnis, in his letter, says: "We note with much interest that the movement is still being agitated in Canada. Both Canada and the United States have much to gain when the objects are attained for which your convention is called."

The Cleveland Chamber of Commerce has appointed H. D. Goulder, L. E. Holland C. E. Hollan

dem and C. E. Wheeler as representatives.

The Minneapolis Board of Trade will be represented by President Crocker and Director Hudson. The County of Waterloo will send its warden, George A. Clare.

Mayor Robertson will represent St. Catharines

Catharines.
Hon. John Ferguson, Thomas C. Reefer, C.E., Dr. Ryerson, M.L.A., and G. F. Marter, M.L.A., have also forwarded accepter, M.L.A., have also forwarded acceptances.

Mr. John Brown, vice-chairman of the Citizens' Committee, has received from Washington a copy of the Treasury report on the Internal Commerce of the United States for the year 1891. The report contains the following remarkable comparisons: "Multiplying the total ton mileage of the lakes by 1.3 miles, we find that the entire lake traffic of 1890 was carried at a cost to the shipper of \$22,294,008. Had this freight been carried by land at the average cost of carrying freight by rail (9.22 mills per ton), the service would have cost the public \$157,000,000. Upon this basis, therefore, the saving to the public by water transportation on the lakes in a single year was \$135,000,000, or four times the entire river and harbor expenditure of the United States on the great lakes from the foundation of the Government to date."

"No, I'm not going to hold up my hands?" exclaimed the obstinate citizen whom a West Side footpad surprised at a late hour in a lonely part of the city one night last week. "I recognize the fact that you've got the drop on me and I'll have to cough up, but I'm going to hand over the dough myself."

"Be quick about it, then," said the footpad, sternly.

"I'll be as quick as I can," rejoined the other, "but this is business."

Producing his pocketbook he opened it and began to inspect the contents.

"What are you doing?" demanded the fellow at the other end of the revolver.

volver.

"I'm counting the cost of this transaction. Just keep your shirt on a minute, will you? Ten, 15, 20, 25, 40, 43. I don't care much for the money," he continued, feeling in his vest pocket and adding a stray coin or two to the sum in the purse, "as I do for maintaining my system of finance intact. Fortyeight, 49—"

"What the Sem Hill is your system of the purse, "as I do for maintaining my system of finance intact."

"I'm counting the cost of this transaction. Just the main build you should need

GAS.

ELECTRIC or COMBINATION

FIXTURES,

eight. 49—"
"What the Sam Hill is your system of BRACKETS,

"What the Sam Hill is your system of finance?"

"I keep a strict account of all the money I spend," replied the obstinate citizen, feeling in his trousers pockets and extracting another coin, "and I always know to a cent how much I ought to have on hand. Fifty-four. That's all I've got about me. Fifty-four cents, and you can take it and go to thun—hold on! Wait till I enter it in this passbook. Fifty-four cents for—for charity. For charity 54 cents. You need the money, I take it? Or, rather you take it?"

"Don't get gay, my friend," said the footpad, grabbing the pocketbook.

"I won't. And don't you get drunk with joy and make a spectacle of your self. The 54 cents won't justify it. In the meantime, if you think I've got any other property of a portable nature about me you are at liberty to search me. No? Well, then I'll move on. I've got to enter this in the expense book when I get home, and explain it to my wife besides, and altogether I'm 54 cents in cash and half an hour of valuable time worse off for having met you—darn your picture! Good-night."

Embezzlement by a County Treasurer.

DAIRY BUTTER 20c and 22c.

Magnolia, Ark., Sept. 13.—T. T.Smith, who has been treasurer of this county for 14 years, was last Monday elected for his eighth term and has now been adjudged by grand jury guilty of embezzlement to the amount of \$2000 and has been removed

John Magdonald & Co. And, Doing So, Cost the Bank Ten Thousand Dollars.

at noon, leaving the key in the back door sticking in the lock on the inside. The robbers used nippers on the key.

Opening of Da fie rinreet.

An important meeting of owners of property in the north part of Ward number Six, interested in the opening of Dufferin-street through to the Queen-street Subway, was held yesterday. An association was formed for the purpose of procuring the street to be opened with as little delay as possible. Plans doing away with all the objectins which have been rejsed on account of danger to traffic were before the meeting and were discussed, and it was made evident that without cost the adjacent proprietors would give hind sufficient to make a large public plaze at the northern opening of Dufferin-street into the subway, which would be a great public convenience to the locality. Space would be afforded for shelters, as in the streets of London, for pedestrians at each side of the proposed rondway, while there would be a carriageway also between the shelters and the sidewaik at the turning corners. At these corpers frontage would be griven on the space at the opening of the proposed rondway also between the shelters and the sidewaik at the turning corners. At these corpers frontage would be griven on the space at the opening of the proposed rondway would be griven on the space at the opening of the proposed rondway are as follows:

On wall-street, While Coal Shares we select.

Thursday Evening, Sept. 12.

Thursday Evening, Sept. 12.

Thursday Evening, Sept. 12.

Imperial Bank stock is very strong.

The feature in Montreal to-day was the share shore in Gas.

Consols unchanged, closing at 1025-16 for money and account.

Canadian Pacific lower, slosing in London to the Joral Price-Current estimates this year's yield of corn in the United States at 1,400,000,000 bushels.

The Bank of England discount rate is unchanged at 2 per cent. A year ago to-day were as follows:

The Bank of England discount rate is unchanged at 2 per cent. A year ago to-day were as follows:

The fluctuations in the New York Stock Exchanged at 2 per cent. A year ago to-day were as follows:

The fluctuations in the New York Stock

Meeting Next Week.

The special committee appointed to make arrangements for the Deep Waterways Convention next week met yesterday afternoon at the City Hall, Ald Thompson presiding.

The program at the convention will be as follows: On Monday from 3 to 5 p.m. the delegates will be received. In Chamber, commencing at 8. On Tuesday and Wednesday sessions will be held at 3 and 8 p.m. and on Thursday the delegates the evening the first meeting of the convention will take place in the Council will be entertained by the City Council.


The committee drafted the following notice for the press:

The program at the convention will be netertained by the City Council.


The committee drafted the following notice for the press:

The program at the convention will be netertained by the City Council.

The committee drafted the following notice for the press:



James Colby



The price of silver bullion in London is lower at 29 9-16d per ounce.

Totals\$5,332,729 \$596,068
Last week 3,946,267 551,749
Cor. week, 1893 ... 5,970,621 862,168
Cor. week, 1892 ... 6,050,177 1,075,382 STOCKS AND BONDS. MUNICIPAL DEBENTURES for sale at prices to yield from 4 to 5 per cent., suitable for Trustees or for deposit with DOMINION Government insurance Department, SCUTCH money to intest in large blocks at 5 per cent.

to 4 1-2 per cent. At Montreal the rates are 4 to 4 1-2, at New York 1 and at London 1-4 per cent. The Bank of England discount rate is unchanged at 2, and the open market rates 9-16 to 5-8 per cent.

Richelieu, 25 at 82 7-8; Street Railway, wew, 25 at 152; Gas, 500 at 169 1-2, 25 at 170 8-4, 200 at 170 1-2, 15 at 171, 125 at 171 1-2, 350 at 172, 152 at 172 1-2, 100 at 172 3-4, 300 at 1721-2, 675 at 172, 75 at 172 1-2; Telephone, 30 at 150 1-2.

STOCKS.	open- ing.	High-	Low-	Clos
Am. Sugar Ref. Co	10516	10656	105	105
American Tobacco	10416	1047/8	104	104
Cotton Oil	3436	8498	84	841
Atchison	794	73/6	734 7536 7838	79
Chi., Burlington & Q	7634	7614	2282	753
Chicago Gas Trust	5284	5234	52141	787 529
Canada Southern	40	40	8976	40
C.C.C. & I Del. & Hudson	18616	13616	13646	1364
Del. Lac. & W	178	517 de	172	178
Erie	Sales St.	動物報		15%
Lake Shore				1:61
Louisville & Nashville.	1 5616	5636	557/8	561
Manhattan	11934	11934	11934	1199
Missouri Pacific	8014	8014	2934	297
U.S. Cordage Co	10	16	1444	15
N. Y. Central & Hud	10116	10116	10116	101
Northern Pacific Pref.	2176	2176	215%	21
Northwestern	10598	105%	10416	104
General Electric Co	4014	4014	3816	891
Rock Island & Pac	6516	6514	6494	644
Omaha	87	8716	3678	87
Ontario & Western	1736	1736	171/8	17
Phila. & Reading	22%	2-15/8 67	66	66
St. Paul	01	0,	00	UU
Union Pacific	9136	9114	0114	917
Distillers	1516	1516	911/6	13
Jersey Central	114	11476	114	114
National Lead	43	43	43	43
Pacific Mail	1			15
Wabash Pref	1616	1616	15%	15

CASH REGISTERS

DESCRIPTIONS, FOR SALE AT J. A. BANFIELD'S

Lackawana advanced 2 points on what seemed to be a few shorts. For mouths peat the stock has been steadily absorbed by a house supposed to work for Vahees one who sells the stock short has to go there to borrow it.

Henry A. King & Co.'s special wire from Ladenburg, Thalman & Co., New York: The weakness of certain members of the Industrial group, though pushed for all it's worth by the bear traders, had little effect on railroad stocks. Efforts to mark the Grangers down continued this morning, but the amount of real selling was small and the declines a quite strong on covering, caused by official denials of the report that there was no internal difference of opinion

ROBERT COCHRAN, PRIVATE WIRES

	Open's i	tigh'st	T.A.E	
Dec. Dec.	57½ 632% 57½ 57 57 55½ 30½ 36½ 14 25 14 50 9 00 8 47 7 80	30% 30% 14 50 9 00 8 47 7 80	53% 56% 619% 565% 56 54% 30% 360 14 82 8 92 8 35 7 77 7 82	56) 551 86) 86)

mand for feed seems general all over the country and receipts lessening, only 162 cars for to-morrow. The weakness in corn has been rather a drag on wheat. The buying for outside has been good, but in a small way. Murray of The Price Current estimates a crop of not less than 1,400,000,000 bushels corn, and a probable one of 1,500,000,000. With such results we think corn will sell lower. In the meantime the feature of the market is liquidation of some big lines of long corn.

must accompany each tender. This cheque will be forfeited if the party decline the contracted for, and will be returned in case of non-acceptance of tender. The Department does not bind itself to accept the lowest or any tender.

By order,

E. F. E. ROY,

Secretary.

Department of Public Works,

Ottawa, 6th Sept., 1894.

corn.

Schwartz, Dupee & Co., Chicago, wired Dixon: The wheat market to-day was easier, influenced by The Cincinnati Price Current's estimate of the total yield, more liberal receipts in the Northwest, with a prospect of still further increase and the weakness in corn. The market opened at the "put" price, and trading against "puts" was the principal feature of the day, although one line of long stuff. of the day, although one line of long stuff bought yesterday by a commission house was unloaded to-day. Continental cables steady. There was nothing new in the steady. There was nothing new in the situation as we wired yesterday, what The Cincinnati Price Current's estimate was likely to be on wheat. Estimates by The Price Current and The Prairie Farmer and by Thoman, making the probable yield of corn from 1400 to 1650 million bushels, brought a good deal of long and considerable short corn to market, causing a decline of a cent a bushel from yesterday's close. Provisions opensed estmates of corn crop, checked the advance and caused a small reaction. The public kept up its buying and the market held remarkably firm, considering the influence of weak surroundings. We see no change in the legitimate situation, but a further break in corn would probably, delay, an advance in hog product.

British Markets.

Liverpool, Sept. 18.—Wheat, spring, 48

Sealed tenders addressed to the undersigned will be received until noon of the 18th September, 1894, for the supply of materials, including timber, lumber, cast and wrought iron hardware, coal oil, coal, etc., in such quantities as may be required from time to time during the liscal year 1894-'95. Each tender must be endorsed "Tender for Supplies."

Forms can be obtained at the office of the Superintending Engineer, Montreal, and from canal superintendents.

The Department does not bind itself to accept the lowest or any tender.

By, order,

E. MARCEAU,

Acting Suptg. Engineer.

Suptg. Engineer's office, 1709 Notre Dame-street, Montreal, ang. 17th, 1894.

INTERCOLONIAL RAILWAY TENDER.



Patronize the PARISIAN STEAM LAUNDRY

in Ontario, First-class work guaranteed, Work done on six hours' notice to all parts of the city. Your patronage solicited. Main Office, 67 Ad Branch Office, 93 Yonge-street: 'Phone 1496.

Sealed tenders, addressed to the undergued, and endorsed "Tender for Postfice, Victoria, B. C.," will be received at its office until Friday, 19th October, 94, for the several works required in e erection of a Postoffice at Victoria, C.

tenders will not be considered unless made on the form supplied and signed with the actual signatures of tenderers. An accepted bank cheque, payable to the order of the Minister of Public Works. equal to 5 per cent. of amount of tender must accompany each tender. This chequ will be forfeited if the party decline th

MATCHES WE MAKE THE BEST

WHY? We have the experience. These reasons and our pro-

ducts put us to the fore. E. B. EDDY'S MATCHES,

NATIONAL OBJECT LESSON NORTHWEST TERRITORIAL EXHIBITION

REGINA, N.W.T. DURING THE AUGUST, 1895,

BEST QUALITY OF COAL Reduced to \$5

FOR IMMEDIATE DELIVERY.



TORONTO

20 King-st west 409 Yonge-st 793 Yonge-st 306 Queen-st east

578 Queen-st west 1352 Queen-st west

419 Spadina-ave Yard Esplanade east

Yard Esplanade east Foot of Church-stree Yard Bathurst-st Opposite Front-Street

ELIAS ROGERS & CO. Drop in Coal

First Quality of

GRATE | PER TON

\$4 PER TON. FOR IMMEDIATE DELIVERY.

6 King-st. East 792 Yonge-st. 200 Wellesley-st. 267 College-st.

OFFICES:

737 Queen-st. W. DOCKS: Esplanade-st.

QUALITY COAL & WOOD STOVE \$5.00 PEA \$4.00 EGG \$5.00 NUT \$5.00 Best Long Hardwood.... \$5.50 Best Long No. 2 Wood.. \$4.00
" Cut and Split...... \$6.00 " Cut and Split...... \$4.50

Head Office and Yard: Cor. Bathurst and Farley-avenue. Branch Office and Yard: 429 Queen-street West. WM. McGILL & CO.

CELEBRATED COAL TO \$5.00 PER FOR IMMEDIATE DELIVERY. P. BURNS & CO.

38 KING-ST. EAST.

NOTICE.

Notice is hereby given that the Southwick Oil Company, limited, has by a special resolution passed by the shareholders of the said company resolved to pay off sixty-five (85) shares of its capital stock by a payment to the holders of such shares of an amount equal to the par value of such shares.

The said company will act upon the said resolution upon the first day of September, 1994.

All creditors of the said company are hereby required to file their claims against the said company forthwith, whether or not such claims are now due. MACDONELL & SCOTT.