ci-dessous.

L'Institut a microfilmé le meilleur exemplaire qu'il

lui a été possible de se procurer. Les détails de cet

bibliographique, qui peuvent modifier une image

reproduite, ou qui peuvent exiger une modification

dans la méthode normale de filmage sont indiqués

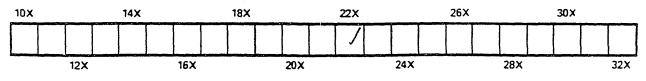
exemplaire qui sont peut-être uniques du point de vue

The Institute has attempted to obtain the best original copy available for filming. Features of this copy which may be bibliographically unique, which may alter any of the images in the reproduction, or which may significantly change the usual method of filming, are checked below.

\Box	Coloured covers/	4 1	coloured pages/
\square	Couverture de couleur	L P	ages de couleur
	Covers damaged/	P	ages damaged/
\checkmark	Couverture endommagée		ages endommagées
		-	
	Covers restored and/or laminated/	1 1	ages restored and/or laminated/ ages restaurées et/ou pelliculées
L]	Couverture restaurée et/ou pelliculée	L P	ages restaurees et/ou peniculees
	Cover title missing/	P	ages discoloured, stained or foxed/
	Le titre de couverture manque	V P	ages décolorées, tachetées ou piquées
	Coloured maps/	1.71	ages detached/
LJ	Cartes géographiques en couleur	L <u> </u>	ages détachées
<u> </u>	Coloured ink (i.e. other than blue or black)/	s	howthrough/
	Encre de couleur (i.e. autre que bleue ou noire)	1. 71	ransparence
	Coloured plates and/or illustrations/		Quality of print varies/
	Planches et/ou illustrations en couleur		Qualité inégale de l'impression
	Describe the entry manufall	<u> </u>	
	Bound with other material/		Continuous pagination/
L]	Relié avec d'autres documents	L P	agination continue
 _	Tight binding may cause shadows or distortion		ncludes index(es)/
\Box	along interior margin/		Comprend un (des) index
	La reliure serrée peut causer de l'ombre ou de la		
	distorsion le long de la marge intérieure	ד	Title on header taken from:/
		L	e titre de l'en-tête provient:
\square	Blank leaves added during restoration may appear		
	within the text. Whenever possible, these have		Title page of issue/
	been omitted from filming/		Page de titre de la livraison
	Il se peut que certaines pages blanches ajoutées		
	lors d'une restauration apparaissent dans le texte,	1 1	Caption of issue/
	mais, lorsque cela était possible, ces pages n'ont	L] 1	litre de départ de la livraison
	pas été filmées.	· •	Reach and /
		1 1	Aasthead/
			Sénérique (périodiques) de la livraison
<u> </u>	Additional comments:/ Pages 17-22, 65-66 ar	e missi	ng.

This item is filmed at the reduction ratio checked below/ Ce document est filmé au taux de réduction indiqué ci-dessous.

Commentaires supplémentaires:



Pages 17-22, 65-66 are missing.

82, W T. N. HIBBEN & CO., VICTORIA, B. C. nwo Vol. 1. No. 4. Z BEGG'S BBEN MONTHLY ନ୍ତ ဂဂ GENERAL GUIDE Photographs BRITISH COLUMBIA . ທ 1893. JUL Y (L) с О Moarin Tieton. Victoria જ Hardware, Iron. Steel and Pipe, Supplies for and tractors, Builders, Miners. Saw-Mills and Cannerius. 0 . d [a w. Wharf + Bastion Streets, Victoria, B.C. N. HIBBEN & CO., Keep MAPS of Victoria, Etc.

THE NEW Vancouver Coal Mining & Land Ce'y. LIMITED (FORMERLY THE VANCOUVER COAL COMPANY.) Are the Largest Coal Producers on the Pacific Coast. Southfield Coal. Nanaimo Coal. (Used Principally for Gas and Domestic Purposes.) (Stocal Fuel.) New Wellington Coal! (HOUSE AND STEAM COAL.) These Coals are Mined by this Company Only, and by Union Lahor. THE "NANAIMO" COAL gives a large percentage of Ga- bigh Illuminating power, unequalied by any other Bituminous Gas Coals in the world, and a superior quality of Coke. THE "SOUTEFIELD' COAL is now used by all the leading Steamship Lines on the Pacific. THE "NEW WELLINGTON" COAL, which was recently introduced, has already become a favourite fuel for domestic purposes. It is a clean, hard coal, makes a bright and cheerful fire, and its lasting qualities make it the most sconomical coal in the market. the several Mines of the Company are connected with their Wharves at Manalino and Departure Eay, where this of largest toppage are loaded at all states of the tide. Special dispatch given to Mail and Ocean Steamers. SAMUEL M. ROBINS Superintendent.

BEGG'S MONTHLY

General Guide to British Columbia

- A N D-

ALEXANDER BEGG, PROPRIETOR AND EDITOR.

PUBLISHING OFFICES :

VICTORIA: 0 Douglas Street. VANCOUVER: 720 Hamilton Street.

SUBSCRIPTION PRICES:

Per Annum	$\mathbf{s}\mathbf{l}$	50.
Six Months	1	00.
Single Copies		25.

Advertising Rates on application.

JULY 1893.

INTRODUCTORY.

The publisher having secured the right to publish Begg & Lynch.s Hand Book, of which he was the sole compiler, will hereafter publish the work as Begg's Monthly and General Guide to British Columbia. It is proposed to make the book a combined Monthly Magazine and General Guide. devoted to the interests of the Province. The "Monthly," with the aid of some of the best writers in British Columbia, will be made as interesting and instructive as possible. It is hoped that the support given to the publication will allow of its appearing in an illustrated form at an early date. The Guide will be kept fully written up to date, and corrected each month.

UNITED BRITISH COLUMBIA.

:0:----

The efforts of agitators are sometimes beneficial and sometimes the reverse. The cry for separation of Mailand from Island was to say the least of it injudicious, and its promoters would have doue well if they had studied the probable consequences before engaging in the movement. In the first place it is very doubtful if they ever had the least hope of being able to carry it to a successful termination, and in the second no real cause has yet been shown to justify the agitation.

Because the Government failed to bring in a redistribution bill as promised last session only shows a lack of care in the preparation of the legislative programme. Whether the postponement of the measure was due to a desire to gerrymander the constituencies as opponents of the Government claim or to the absence of proper information in relation to the census does not from the standpoint of this article cut any figure. Whatever the cause it was simply a delay not a refusal to bring about redistribution.

But seriously, what harm has come of the delay ? and how far has it affected the general welfare of the Province ? Without going into particulars it would be interesting to know just what injury has been done or will be done to the Mainland by the erection of New Government Buildings at Victoria. It is exceedingly doubtful whether the originators of the separation agitation could make out the slightest pretext of a case in its favor when answering the prequestions.

At this time when the credit of British Columbia stands high in the mone'n market, it is to be regretted that any disturbing influence should have beeg needlessly created. Our rising cities at the present time are frequently requirin'f to effect loans for improvements. Our mines and other industries need capita for development, and it was suicidal on the part of citizens to throw doubt upon the stability of our institutions and thus injure our credit which undoubtedly the cry of separation was calculated to do. The only excuse for desiring separation of Mainland from Island would be some irreparable injury done by one to the other. Has any such injury taken place? None whatever. When it does it will be time enough to talk of separation.

It is gratifying however to note that the cry of separation is now little heard in the Province, and attention would not be called to it at this time, except as a warning against any such needless agitation in the future. Outsiders should know that inside the Province of British Columbia there is certainly keen rivalry between parts thereof, but no actual disunion.

MR. WARD'S REPORT.

The report of Mr. Robert Ward from the standing Committee of Finance of the B. C. Board of Trade, may be regarded as speaking hopefully of the busines's conditions in this province. British Columbia has shared to a certain extent in the general depression, but the very fact as Mr. Ward points out, of few failures or difficulties of an important character having occured in our midst speaks well for the stability of our business meo. Trade it is true has been dull and mer chants have felt the pressng effects of this, the banks have been obliged as a measure of precaution to deal with credits more conservatively than usual, but when the whole situation is narrowed down it will be found that the affairs of merchants and traders in the province are as a rule satisfactory. Mr. Ward sounds a note of warning on two very important points, the waste of money in wildcat real estate investments and the tendency of municipalities to borrow money for the purpose of aiding unproductive works. Although there has not been the same amount of wildcat speculation in land and town lots in British Columbia as with our neighbors south of the boundary line, yet this province being on the eve of great deyelopment there is a danger of all sorts of schemes being attempted by speculators to entrap the unwary. Mr. Ward's warning is therefore opportune.

With regard to the granting of municipal aid for the purpose of encouraging legitimate enterprises it is in some cases a wise thing to do, but certainly a municipality cannot be to careful in probing the stability and productive nature of the work before granting such aid. It may also be said that only in very special cases should municipalities come to the assistance of undertakings because

ii

whatever the nature of the aid granted may be it is a drain on the credit of the municipality which above all things should be preserved.

The closing paragraphs in Mr. Ward's report as follows speak volumes :

For sound investments and legitimate undertakings, money is in ample supply at Victoria, and while credit is perhaps dealt with more conservatively than heretofore, it should prove to traders and others the advantages to be gained by regular and systematic collections and settlements which many have been prone to overlook in the past.

Our Provincial Government securities still rank high in the world's financial centre, and our Municipal debentures have continued to receive attention at good prices throughout the year.

AUSTRALIAN TRADE.

The establishment of the British Columbia—Australian Line of Steamers is one more stride taken in the development of an immense maritime trade with this prevince. The first effort of the Canadian Pacific Railway Company to form a regular connection with China and Japan by means of chartered steamers was soon followed by the placing of the splendid Empress Line on the route. Then the Northern Pacific Railway found it necessary if they wished to compete with their Canadian trans continental rival, to place steamers of their own to run to the Orient. So at the present time we have two lines of splendid steamships running to China and Japan. The Great Northern, the active competitor of both the Canadian and Northern Pacific Companies, is now on the coast and will be obliged in self-defence to also have a line of steamships, if it wishes to obtain its share of transcot tinental traffic and so it is safe to say that in a tew months we will see three lines of steamers running regularly between British Columbia and the Orient. From the speeches made by Messrs. Ward and Huddart, the representatives of the Australian Line, while they were in this province, it is very easy to gather that the possibilities of an immense trade between Canada and the Australian are great. It is not too much to expect therefore that the establishment of the Colonies present line will ere long be followed by others. The very fact of several trans-continental railways running to the British Columbia coast bidding for the ocean trade will make it mpossible for one line of Australian steamers to satisfy the traffic demand. The present line however has one good advantgage at the start, in the subsidies and mail contracts it has secured, and which, being the pioneer line, it has every right to enjoy.

The success of the first two steamers, the Miowera and the Warimoo was even greater than expected, and as the service becomes more advertised and better known the amount of traffic offering is likely to assume large proportions.

The calling of the steamers at the Sandwich Islands is certain to develope a very extensive fruit trade, which will transfer to British Columbia a large proportion of the busitess done in that and other lines. San Francisco.

The importance of these lines of steamers to this province is, that not only will British Columbia become the supply mart of Eastern Canada and the States for many foreign commodities but our own products such as coal. lumber, fish, &c., will find new markets. This means not only a rapid development of our shiping trade but also of our provincial industries.

ADVERTISE THE COUNTRY.

There are a few individuals in British Columbia who appear to think that it is a useless and unnecessary expenditure of money to advertice the Province abroad. Their idea is that the country is well enough as it is and they frown down any

Pacific N. W. I lictor Dont. PROVINCIAL L'ERARY

VICTORIA, B. C.

attempt to make it better. Fortunately men of this stamp are not numerous in the Province yet few in number as they are they succeed sometimes in checking enterprise and delaying development by discountenancing any effort to make the resources of the country better known. They have even been heard to assert that British Columbia has been over-advertised.

Yet the fact is that comparatively little is known of this Province and its resources by people abroad especially in Great Britain. No systematic effort seems to have been made to advertise the country. With the exception of the Government pamphlet recently issued from the Colonist office and which is a most creditable production in every respect there is nothing of recent date to send away to inquirers.

Our exhibit at the World's Fair is highly spoken of and will no doubt have a good effect but the display at the Imperial Institute in London England is from all accounts not up to the mark. Now it is in London where we should should make a good display of our products and the Provincial Government see to it that this is done at once. It is capital we want in British Columbia to assist in its development and a fine display in London would certainly have a good effect on capitalists looking for investments.

It is to be hoped that next session a good round sum will be placed in the estimates for the purpose of issuing a large amount of literature descriptive of the Province its resources and its many attractions to tourists and others.

In the pamphlets issued let the truth about the country be told certainly but let it be told in an attractive way, and then let these pamphlets be widely circulated abroad especially in Great Britain

We have arrived at a time in the history of British Columbia when money spent in legitimately advertising the resources of the country will be money well spent.

THE CITY OF VANCOUVER.

When approaching the city from the water the traveller is at once impressed with the idea that before him lies the nucleus of a great commercial manufacturing and shipping centre. The numerous mills and factories already established with the forest of chimneys emitting great clouds of smoke and steam—the wharves built to accommodate steamships and sailing vessels from all parts of the world—the long line of railway buildings and freight cars lining the water-front and the many imposing blocks of stone and brick buildings standing well out in the background are all taken in at a glance by the stranger as the steamer apaproches the city and his mind is immediately impressed with the rising importance of the place lying stretched out before him.

The well protected land-locked harbor—the beautiful site of the city itself rising gradually in a gentle slope from the water's edge and its close proximity to the ocean all tend to show that the founders of Vancouver when choosing the location had in view the magnitude of the proportions which assuredly the city is destined to attain in the near future.

Vancouver is situated about 15 miles north of the mouth of the Fraser River, and the principal part of the city occupies a peninsula, bounded north by the waters of Burrard Lulet, south by False Creek, and west by English Bav of which the other two are arms. The city is extending rapidly to the east and to the south across False Creek, on both sides of which most of the mills and factories are at present situated.

On the 6th of April, 1886, Vancouver was incorporated as a city, and at that time the population was about 600. Six months previous to that time the place had only some wooden cabins occupied by lumbermen and fishermen, and was known by the name of Gastown. As the small town grew in size and importance the name was changed to Granville, and when incorporated in 1886 it was called Vancouver.

A few months after incorporation the city was almost wiped out of existence by fire, but since then it has grown with wonderful rapidity, and at the present time it is estimated that the number of people in the city, including the floating population, ranges "rom 18,000 to 20,000.

The city is now on the eve of becoming the terminus of three great transcontinental railways, the C. P. R., (already in), the Northern Pacific, (building in), and the Great Northern with arrangements completed to come in at an early day. In conjuncion with this railway development there are the lines of steamships to China, Japan, Australia, and other parts of the world, which not only give an impetus to the trade of the city but also to the establishment of manufactories and consequently to the rapid increase of the population.

Not only is there a considerable area of rich country in the immediate vicinity of Vancouver, but by means of railway and steamer lines the city is closely connected with the rich farming districts along the Fraser River, and the trade of the city is extending to all points on the Mainland of British Columbia, the Northern Coast and parts of the Island of Vancouver.

The Wholesale and Shipping trade of Vancouver therefore covers a very large area of country, and its volume is likely to materially increase with the rapid development of all parts of British Columbia now in progress. Take for instance the great Kootenay mining districts which have been procuring part of their supplies from the United States. American enterprise was not slow to realize the importance of that valuable part of British Columbia and bid eagerly for its trade, but only the other day the C. P. R. decided to build a line from Revelstoke to the mining regions which will practically give British Columbians control of that trade, of which undoubtedly Vancouver will secure a large share.

The terminal advantages posessed by Vancouver for transcontinental railways are due not only to its exceptionally good situation but also to the fact that it is the terminus of the Canadian Pacific Railway, which owing to its peculiar position as a Canadian road is so powerful a competitor of American lines that it is of the utmost importance to the latter to effect that competition by an invasion of C. P. R. territory. To do this with effect they must make a strong effort at or near the Canadian terminus of the Canadian road. It must not be forgotten however and should not be overlooked by the people of Vancouver that the Canadian Pacific Railway Company has done much to make the city what it is to-day and to msure for it the grand terminal position which it now occupies and will do for all time to come.

Already a very considerable steamship and overland traffic is being carried on between British Columbia, Oregon and California, of which Vancouver enjoys a large share, but the day is not far distant when the city will have regular direct steamer connection of its own with the South.

The extension of this ocean traffic in connection with the railway systems means also the extension of dock facilities in Vancouver, and the very fact that one trans-continental road, the C. P. R., has already secured a large slice of the water front, will be the means of developing the wharfage facilities of the city in other directions outside the limit at present held by the C. P. R. This will mean a long line of wharves and docks and a consequent extension of the city in their direction. The formation of the harbor of Vancouver and the long line of water front possessed by it makes it impossible for any one corporation to enjoy a monopoly of the dock facilities.

In addition to the lines of ocean steamships already mentioned there are

several other companies running steamers to points in British Columbia and along the Pacific Coast as far north as Alaska.

Principal among these are the Canadian Pacific Navigation Co., and the Union S. S. Co. The former run their palatial steel-built steamers, the Islander and Premier, between Victoria and Vancouver in connection with the C. P. R., in addition to which they have a large fleet of other boats running to all points on the mainland, coast, and Island of Vancouver. The Union S. S. Co's. fleet consists of the following steamers, nearly all of which are built of iron and steel:--Cutch, Grandholm. Capilano, Coquitlam, Comox, Skidegate, Leonora, and Senator, the first named of which runs daily between Vancouver and Nanaimo, while the others do service to several points on the mainland and Island.

It will thus be seen that Vancouver at the present time does a very respectable steamshipping trade, and in connection with this subject it may be mentioned that in the very important matter of fuel the city stands in an exceptionally good position. Not only have indications of the existence of coal in the immediate vicinity of Vancouver been discovered but within a few hours run by water there are the great coal mines of Nanaimo, Wellington and Union, being worked so that fuel may be said to be at the very door of the city. How different is it with San Francisco and Portland, where coal has to be drawn from long distances, chiefly from the mines of British Columbia. It is evident therefore that the city is peculiarly well situated for carrying on a very large shipping trade, especially with steam vessels.

The almost inexhaustible supply of timber tributary to Vancouver will always make lumber an important article of export from the city, and the establishment of immense mills, the combined capacity of which is about 800,000 feet per day, is only the commencement of what ere long will be an industry of stupendous magnitude in this city of the pines. Already lumber in large quantities is being shipped from Vancouver to the following countries: South America, China, Japan, England, France and Australia, also Easte n Canada, and in time the trade will extend to other foreign markets.

Another industry which is being successfully conducted in Vancouver is that of Iron manufacture which is also likely to grow to large proportions, owing to the number of railways and steamer lines centering at the city.

A very important industry in operation is the British Columbia Sugar Refinery with an output capacity of 200 barrels per day and of which Mr. B. T. Rogers is manager. The presence of this refinery in the city shows the important position of Vancouver as a supply mart for the north Pacific coast. It is the only sugar refinery north of San Francisco and the large cargoes of raw material which are here received are then refined and shipped to all parts of British Columbia and other parts of Canada as well as to points in the United States. Undoubtedly the sugar trade will be one of the most important industries of the city as the development of the country progresses.

As already shown, the Vancouver merchants are stretching out for the trade of the Fraser River districts and of this the supplies to the salmon canneries form an important part. Not only are goods shipped to nearly all the fish-curing establishments on the Fraser, but also to those on the Skeena and Naas Rivers, and several of the canneries are owned or controlled by Vaucouver firms. Mr. J. Leckie, of Vancouver, carries on an extensive trade exclusively in fisherman's supplies with the canneries in all parts of British Columbia.

The B. C. Horticultural Society and Fruit Growers Association has its headquarters in Vancouver, and a very important institution it is, because fruit-growing is regarded as the most hopeful and most profitable aspect of agriculture in British Columbia. The establishment of a large fruit cannery in the city, the B. C. Fruit Canning Co. is therefore likely to be the forerunner of a very important and lucrative industry. Then there is the sealing which is beginning to receive attention from Vancouver firms. Several schooners are owned and fitted out by business men in the city and the fleet is likely to be largely increased during the next few years as the undertaking is a profitable one.

Having now taken a glance at a few of the commercial and industrial aspects let us turn our attention to others.

The streets of Vancouver are regularly laid out and broad with excellent sidewalks living both sides. In the business portion of the city the work of laying down bituminous rock pavement is now going on and when completed few cities on the Pacific coast will compare with Vancouver in the excellence of her street paving and no better evidence of the enterprise of her inhabitants can be show:. In the suburbs and residential districts the citizena are planting trees and otherwise beautifying the streets in front of their residences.

1

But it is in the magnificent buildings erected in the city that the people of Vancouver feel a just pride. Scattered throughout the city are splendid blocks of buildings built of stone and pressed brick with highly ornamented fronts which would be a credit to any metropolis on the continent. Banks and other financial institutions, capitalists and merchants having vied with each other who could erect the finest structure. The total value of the buildings erected in Vancouver during 1891 amounted to over \$3,500,000 and last year although the amount was not so large it came very near it. One feature however, in connection with the building operations is worthy of mention as showing the stability of the city's growth. Of a total of 429 buildings erected in 1891, 311 were of stone and brick, and only 118 of frame.

The streets are lit by gas and electric light and there is an excellent system of water works owned by the city and which furnish pure good water. 'The sewerage system is an excellent one and each year it is being extended and made more complete while for the disposal of refuse a crematory is in operation and found to answer the purpose most satisfactorily. The health of the city is, therefore, well protected.

The terrible ordeal of fire which the city passed through in 1886 has kept the citizens ever since alive to the importance of having an efficient fire department. Fire limits are defined and rigidly enforced and with the system of alarms and the excellent fire brigades on hand there is little danger of Vancouver ever being over-taken again by a disastrous conflagration.

At the time of writing, the City Authorities are negotiating for the purchase of the city tramways, and if the negotiations are successfully completed it is safe to say that the Electric street railway system of Vancouver will be greatly improved and extended. As it is, the service is excellent, but the advisibility of the city retaining full control over the traffic on the streets is locked upon with favor by many of the thoughtful citizens.

Of Hotels, there are no less than 56 houses open for the accommodation of visitors, the principal one being the Hotel Vancouver, owned and controlled by the Canadian Pacific Railway. This palatial hotel lit throughout by electric light, furnished by works connected with and belonging to the house, contains 145 rooms for the use of guests, with spacious drawing rooms, reading rooms, dining rooms and offices, and in every respect is a hotel worthy of any city on the continent. It is at present managed by Mr. G. A. Cheney, late of the Lakewood House, in the vicinity of New York, so well known throughout the United States as a health and pleasure resort.

Next to the Hotel Vancouver is the Manor House, the proprietor of which is Capt. Edwards, and this hotel is one of most comfortable and complete on the coast, especially for families and tourists. From the several balconies of the Manor m^2 , be seen the towering peaks of a snow capped ridge of mountains

lying on the opposite side of the harbor. Two of the peaks as seen from Vancouver bear a marked resemblance to lions *couchant* and are consequently named the "Lions' Gate."

Adjoining the Hotel Vancouver is the largest, most elegantly furnished and comfortable Opera House on the Pacific Slope, north of San Francisco and west of Denver. It is capable of seating about 1,400 people, and is on the circuit for all the best attractions visiting the coast.

In churches there are a number of fine edifices but it is to be regretted that they are chiefly built of wood. In this respect the people of Vancouver will have to show a little more of their usual enterprise and while in the enjoyment of prosperity contribute somewhat more liberally to the erection of substantial places of worship. From a worldly point of view it should be remembered that handsome solid church buildings in a city is generally regarded as a sign of prosperity.

The establishment of the Australian line of steamers means much to '.e city, as well as to the Province generally, and if the company controlling the traffic will keep their rates at a reasonable figure, or even the same as rules in San Francisco, Brttish Columbia will be the supply mart for many kinds of fruit and other articles, to not only Canada, but also to several of the Western States, including Washington and Oregon.

That Vancouver is destined to become within the next few years a great metropolis few will doubt, and it will be the pleasing duty of the Monthly to record from time to time the progress of the city.

THE SEALING INDUSTRY.

The season of 1893 bids fair to be a very successful one for the sealers. The arrival the other day in Victoria of the schooner Beatrice with 7000 skins from various vessels augurs well and the reports brought in by her show that with very few exceptions all the sealing schooners have done splendidly. This is most satisfactory, and as it is now a certainty that the whole catch will be large the effect on trade this fall will be good. It is too early at this time to give any idea of the season's catch, but the following reports received from a few of the schooners to date will give an idea of what it is likely to be:

Penelope	1500	seals	.
Mary Êllen		46	
Beatrice	1307	"	
Dora Seward	1400	64	
Anioka	1340	"	
May Belle	1659	"	
Allie Alger	1000	"	&c., &c

When it is remembered that there are some 70 British Columbia vessels engaged in the industry, and that the season is still not half over, the value of the season's catch if the other schooners come anyway near the few figures above quoted may be seen.

The success of the Sealing industry this year is but one of several other auguries that good times are coming—and coming soon.

VICTORIA.

Victoria, the seat of Government of British Columbia, is one of the most beautiful cities on the Pacific Coast. Strangers visiting it are charmed with the beauty of the place, and its delightful surroundings. The many enjoyable drives the parks, and the long line of seashore with its splended beach fronting the city, the wealth of foliage seen in every direction, the grandeur of the scenery to be witnessed from the higher points, and the picturesque harbor, are all delightful to the eye and ever to be remembered.

The beauty of California and of its many pleasure resorts is much spoken of, but the tourist visiting the Pacific Coast who fails to take in Victoria, loses one of the greatest treats of the trip.

Victoria is situated on the south-eastern extremity of Vancouver Island, and is estimated to contain about 24,000 of a population. Its position as a commercial centre for foreign trade cannot be over-estimated, and in this respect it is a keen rival of Vancouver the metropolis of the mainland. The possibilities of its future are great, but in order to give the reader an adequate idea of its advantages and resources, it will be necessary to go more fully into details than space at command will permit in this number. It is therefore proposed to give in the next issue of the Monthly a more extended description of the city. In the meantime it may be stated that the trade of Victoria is far-reaching to every part of the province, and probably no place on the continent of America, of the same size, can show more wealth or signs of prosperity than are enjoyed by it to-day. the present time.

ALONG THE LINE OF THE E. & N. R. R.

A trip along the line of the Esquimalt & Nanaimo R. R. is most enjoyable, especially if one has the time to stop over at some of the delightful places between Victoria and Wellington. Tourists and Sportsmen visiting Victoria should cer-tainly avail themselves of the opportunity. The scenery is grand and the fishing and hunting cannot be surpassed in the Province. The first station to be noted after passing Esquimalt is Goldstream, with its excellent summer hotel, and then you pass on to Shawnigan where there is a picturesque lake, on the shores of which the visitor will find a most comfortable hostelry provided with pleasure boats, &c., for the convenience of guests. Then you pass on to McPher-sons, Koksilah, Duncan's and Chemainus, all of which are most enjoyable resorts, where a few days may be spent with pleasure, and where the best accommodation is provided. The delightful rambles and drives around these places, the streams and the lakes teeming with fish, and the pure air from the Mountains all tend to make the visit healthful and truly enjoyable. The visitor before returning to Victoria should go on to Nanaimo, where he will find one of the most interesting cities in British Columbia. Nanaimo is beautifully situated on a slope leading down to the shores of one of the finest harbors on the Coast. Here the great coal mines of the New Vancouver Coal Co may be visited, which will well repay the time spent in doing so, or a sail enjoyed among the numerous islands at the en-trance to the harbor. From Nanaimo a few miles bring the tourist to Wellington, where the famous mines of the Dunsmuir's may be seen. Altogether the trip is one of instruction and pleasure, and mention is made of it at this time because it is desirable that strangers visiting Victoria should know of the treat they may enjoy if they will only embrace the opportunity. Trains leave on the E. & N. R. R. every morning at 8 a.m., returning at 8 p.m., and on Fridays, Saturdays and Sundays there are two daily trains each way.

GOLD IN BRITISH COLUMBIA.

A gentleman who lately returned from England states that it is useless to attempt placing silver mines there at present, not because of a scarcity of money but because of the behef prevailing that silver has no stable value. Yet prospecting and development are going on with unabated vigor in the rich mining districts of Kootenay in this Province. Silver may have no stable value at the present time, owing to the monetary agitation going on, but this cannot continue long and the question will have to be settled in some way so as to give the precions metal its true value. Whatever that value may be it is certain that the richness of the discoveries in the Kootenay will always make silver mining a most profitable industry in that district.

But the agitation over the silver question will benefit British Columbia in another direction by stimulating gold mining. The real wealth of this Province in its gold mines is as yet only a matter of surmise, although sufficient is known to warrant the belief that with proper appliances the yield of the precious yellow metal will be very great. Already we hear of capital being directed towards opening up and working the gold mines of Cariboo and other districts, and we may expect that the output will be very considerably increased during the next few years. Experts declare that the hidden treasures of gold in the Mountains and streams of British Columbia are immensely rich, and that the mining hitherto carried on in a rude way and which yeilded over fifty million dollars was only the washings from the rich deposits farther back in the Mountains. Gold mining is certainly coming to the front in this country and some remarkable finds may be expected.

THE INLAND FISHERIES.

It is understood that the Provincial Government is making an effort to have the mland fisherics legally vested in and controlled by the Province. In this the local government is doing good service and it is to be hoped will meet with success. It is apparent that the authorities at Ottawa are continually making a mess of it in their management of this important industry and that the mistakes being made are hampering our fishermen very considerably. The offal question is one that should certainly be under the control of the Provincial Government because it could be better regulated in the interest of all parties without injury or injustice to any. Local regulations could then be put in force to suit the circumstances of the case based upon the health laws of the Province whereas the Ottawa authorities are not in a position to do this intelligently being so far removed from the scene of operations.

The fisheries department of the Dominion Government seem inclined to make injust discrimination in favor of certain rivers to the injury of others, and the fishermen on the Fraser River are not treated in the same way as those in the North. It seems only fair that the local authorites should at least control the offal question, because it affects not only the health of the Province but its proper regulation has a great bearing upon one of our most important industries. Mr. Wilnot's headstrong views are never likely to be regarded with favor in this Province, and the scouer his arbitrary measures are curtailed or prevented altogether the better it will be for the Province.

This should be a good year with our Salmon canneries but it is too early yet to predict the result of the seasons work. It is to be regretted that there should be any trouble between the fishermen and the canneries in regard to prices, and it is to be hoped that the matter will be settled in a satisfactory manner to both, especially as the latest report is that the fish are running strong in the Fraser.

THE CANADIAN PACIFIC NAVIGATION CO., LD.

The Canadian Pacific Navigation Company of which Captain John Irving is manager has been for years an important factor in aiding the development of British Columbia. The history of the Company and its operations in maintaining communication with all parts of the British Columbian coast is an interesting one and so intimately connected with the progress of the Province that an article on the subject is now being prepared and will appear in an early issue of the "Monthly." The fleet of steamers is at present composed of the following: Islander, Premier, Yosemite, Princess Louise, Danube, R. P. Rithet, Wm. Irving, Maude and Transfer. The two first named are constructed of steel, the Islander being built in Glasgow and the Premier at the Union Iron Works San Francisco while the others are staunch wooden steamers. The Islander is a splendid steamer handsomely fitted up with all the modern conveniences for passengers and is a general favorite with the travelling public. During the past few summers she made a number of trips to Alaska and on that route became the most popular steamer running. Each trip she had a full passenger list and on nearly every occasion the people travelling on her voluntarily published hearty testimonials of the good treatment they received while on board. It is to be regretted therefore that the action of the American Govenment has prevented the Islander from making her usual excursions to Alaska during the present season. The steamer will however make one trip there this summer leaving Victoria on the 26th of this month and a large party of tourists will undoubtedly avail themselves of the opportunity. In connection with this it is to be hoped that steps will be taken to permit the Islander to make her regular summer excursions to Alaska, and that international limitations will be stretched a point to permit of this.

The Islander frequently runs between Victoria and Vancouver in connection with the Canadian Pacific Railway but recently the Premier which is also a magnificent passenger steamer has taken the route and is becoming almost as great a favorite as the Islander.

By reference to the time cards in the General Guide it will be seen that the C. P. N. Co's Steamers run regularly to New Westminster and way ports to Barclay sound and all northern points and that a service is also maintained on the Fraser River. In this way the Company are very materially assisting in the development and progress of British Columbia.

The officers of the C. P. N. Co's boats are noted for their courtesy and attention to passengers and to people paying a visit to the province for the purpose of recreation or health as well as to business men and general travellers this is of no small imortance.

THE B. C. AGRICULTURAL ASSOCIATION.

Before the next number of the Monthly is published, the Exhibition of the British Columbia Agricultural Association for 1893 will have been held in Victoria. This year the exhibition takes place a month earlier than usual, which in some respects is an advantage. The exhibits of cereals and roots may not be up to the mark owing to the earliness of the show, but in every other respect the display will probably be above the average. The business men and citizens generally of Victoria, are taking more than their usual interest in the exhibition, and an almost universal desire exists to make it a grand success. As the weather in August is generally fine, there is reason to expect a large attendance of visitors from all parts of the Province and consequently there is every confidence on the part of the Management that the Exhibition of 1893 will be financially successful.

Victoria can boast of having the finest Exhibition building and grounds on the Pacific Coast north of Portland, and each year the fair week in the city is looked forward to as one of the chief events of the Season.

This year especially, the display is to be made more attractive than ever, and nothing is to be left undone to make it the best exhibition ever held by the British Columbia Agricultural Association.

BRITISH COLUMBIA SLATE.

A shipment of 80 tons of slate was made the other day from the Jervis Inlet quarries of the Westminster Slate Company. Fifty tons went forward by the steamer Walla Walla to San Jose, for the United States Government. Most of the balance of the cargo was shipped per C. P. R. to Portage la Prairie, Man., to complete an order of the Canadian Pacific Railway Company for slate roofing for the new station buildings.

Samples of the slate were asked for and submitted to the Department of Public Works at Washington from the quarries of Pennsylvania, Vermont, Maine and British Columbia, tested and examined by experts and reported upon, as a result of which the British Columbia article was chosen by the department and as a sequence of this the Westminster Slate Company received an order for material for roofing a government building in California, as mentioned above.

The Company sent by the steamer Warimoo samples of their slate to Hono lulu, and Sydney, N. S. W. They feel that it is only a question of a short time till the superior quality of their roofing slate, as evidenced by the Washington test, opens to the Jervis Inlet article the markets of the American continent.

THE HOTELS OF VICTORIA.

It is well that strangers should know something of the hotels in a city he is about to visit. There are altogether 42 houses for the accommodation of guests in Victoria and of these the principal are the Driard, the Dallas, the Hotel Victoria and the Occidental, and to those who prefer a hotel kept on temperance principles, the Brunswick.

The Driard is one of the finest and well appointed hotels on the coast and is an old and general favorite with the travelling public. The Driard has always held front rank among the hotels of British Columbia and many a traveller who has visited Victoria will remember with pleasure the good dinners he enjoyed at this famous hostelry. In this and other respects the hotel is just as much of a favorite as it was in days gone by. The Driard needs no commendation, its name and the excellence of the accommodation it affords being too well known.

The Dallas is one of the most charming hotels a traveller could wish to stay at. Situated on the shore and close to the entrance to the harbor of Victoria, the view from its windows is superb, and the air wafted from the sea, across the point where the hotel is situated, is most invigorating. The Dallas although not located in the business centre of the city is in close connection with it by means of an excellent and regular trancar service, and it is especially well situated for passengers going to China, Japan or California, as the steamers of the different lines leave within a few minutes walk of the hotel. The appointments of the Dallas are of the best, the cuisine everything that can be desired, and although a city hotel it has the air and surroundings of a delightful health and pleasure resort.

The Hotel Victoria is essentially a city hotel of the first-class order, well furnished rooms with every convenience that a traveller can desire. centrally located and altogether a most desirable house to stay at. Although not an oid hotel like the Driard is has already established itself as a popular favorite with the travelling public.

ing public. The Occidental and Brunswick are most comfortable houses and well kept in every respect, the latter being a strictly temperance house. It is newly and elegantly furnished with all the modern conveniences of a first-class hotel.

There are a number of other good hotels in the city, but these mentioned can be recommended to readers of the Monthly.

PROVINCIAL NOTES.

Two handsome school building are about to be erected in Victoria and the greatest care is being taken by the School Trustees in choosing the architectural designs.

A fine bathing shed containing forty dressing rooms in all twenty for ladies and twenty for men—has been erected at English Bay, and will prove a great boon to the citizens of Vancouver. Close to the bathing shed there is one splendid stretch of beach 100 yards long.

:0:---

The following will give some idea of the value of the ore being taken out at present in the Slocan district.

Twenty tons of ore were shipped from the Idaho mine, Slocan, to the Tacoma smelter. The ore assayed \$168 a ton-119 silver and \$49 lead. It cost \$45 per ton to get it from the mine to Kaslo, \$28 per ton from Kaslo City to Tacoma and to have it smelted. The duty on the lead in the ore was \$21 per ton; the cost of mining, sacking and sacks \$10 more, making \$104 for expenses, leaving a net profit of 864 per ton. With smelters located in closer proximity to the mines and with better means of transportation it will be seen that mining in that locality may be made very profitable even though the price of silver should depreciate below its present value.

-:0:---

The catch of the seals in 1892, by British Columbia vessels, reached 46,362 skins, which will be largely increased during the present season.

-:0:--

Strawberries and raspberries have been plentiful during the past month and some idea may be formed of the perfection which the fruit attains in British Columbia from the following :--A lot of strawberries from the garden of Mr. Mawdsley, Point Comfort, Mayne Island, was brought to Victoria, some of the berries measuring four inches in circumference the fruit being rich and juicy with a delicious flavor.

-:0:--

Since the great fire which destroyed the city in 1886 Vancouvers' population has increased as follows :

In	1886	the population	was	600
In	1887	- "		2,000
In	1888	**		6,000
In	1889	**		10,000
In	1890	••		15,000

and it is now estimated to be from 18,000 to 20,000.

-:0:---

The Mayor and Council of Victoria accompanied by a party of friends and those interested in the City's water supply, siti-d Goldstream the other day : d from all accounts had a very pleasant time. If the result of the trip should turn out to be an improvement in the quality and quantity of the Victoria water supply the citizens will have no reason to begrudge the Mayor and Alderman this holiday.

-:0:-

The 20th of July is the 100th anniversary of the completion of Alexander McKenzie's expedition across the northern part of the continent of North America, and it is proposed to commemorate the event in Victoria in such a manner as will show that at least some of the present inhabitants of British Columbia do not wish to forget the memory and heroic deeds of the early discoverers and pioneers of the province. The following was received too late to appear in its proper place in the General Guide.

CIVIC OFFICERS OF KAMLOOPS.

Mayor-Dr. S. Clarke. Aldermen --Robert Lee, Geo. Munroe, James Vair, R. E. Smith, M. P. Gordon. Secretary-Treasurer-M. J. McIver. Constable--A. F. Kelley. Night Watchman-R. Blair.

EDITOR'S NOTE BOOK.

Some one has been pulling the wool over the eyes of Henry Labouchere, the editor and proprietor of Truth, in regard to British Columbia affairs, but I would not case to stand in the shoes of the individual who made the misrepresentations.

"Labby," as he is familiarly known, is a dangerous man to trifle with, and when he discovers that he has been befooled he will be apt to make it very hot for the party who deceived him.

Truth, as a rule, is pretty sure of its ground before it makes an assertion or commences an attack, but in the case of British Columbia. when it took it for granted that the separation of the Mainland from the Island was a vital issue with the people of the province, it allowed some one to mislead it wofully.

The statements published by Truth in connection with the subject contained a whole bushel of lies, as was clearly shown by our local newspapers, but after all there is really so very little known about British Columbia in Eogland that there is some excuse for the untruthfulness of Truth's remarks on that occasion.

The person who imparted the false information to Labouchere is the one to blame. Who is he? I have no doubt Truth will inform us one of these days.

I happened to be standing on the wharf the other day when the Queen arrived from Alaska and I observed that very few of the tourists engaged the hacks to drive into the city. Most of the visitors piled into the tramcar and enjoyed a five cent ride, while a number walked.

I wondered at the time whether this was due to a spirit of economy on the part of the tourists, or to attempted overcharging on the part of the backmen. I found out afterwards that the latter were not to blame, and then I wondered how much tourists of that description would benefit the city.

As a fact the Alaska excursions, the way they are now managed, do very little good to Victoria. The excursionists are allowed only a very limited time to visit the eity and have no opportunity to form any correct impression in regard to it. Some of the party I mentioned took the trancar at the outer wharf rode to the end of the track and back to the boat without alighting. This was all they saw of Victoria, as the steamer remained only a few hours in port.

Victoria has reason to complain of the action of the American authorities in stopping the Islander's Alaska excursions, especially as it was probably caused by the representations of interested parties. Hon. T. M. Daly, Minister of the Interior, is paying an official visit to this province. If Mr. Daly will take as his text, the words "Is British Columbia treated by the Dominion Government as it should be or as it deserves?" he may be able, by keeping his eyes wide open while here, to preach a sermon to his colleagues at Ottawa on his return which will open their eyes to the shortcomings of Dominion administration of British Columbian affairs, and be productive of much good to the province.

I have seen it stated that Hon. Mr. Daly is considered by some as inclined to be "too fresh." Not a very elegantly way of putting it certainly, but the Honorable gentleman, I may safely say, cannot be "too fresh" so far as righting the wrongs of British Columbia is concerned.

The very popular agent of the Canadian Pacific Railway in Victoria, Mr. Allan Cameron, has been promoted to the agency in Portlaud. A number of his numerous friends bade him farewell at the steamer on his departure for his new post, and presented him with a testimonial of the high esteem in which he is held by Victoriaus generally. If Mr. Cameron makes as many friends in Portland as he has in Victoria, the C. P. R. will have no reason to regret placing him there.

The conduct of the hotel runners of Victoria on the arrival of steamers is simply disgraceful and is apt to give visitors on landing a very poor impression of the city. In Vancouver they are kept in check and travellers are not molested in the same way as in Victoria. If the pelice will not interfere to put a ster to the nuisance complained of, it is the duty of the Mayor and council to look into the matter.

I have often wondered why the Postal Authorities do not allow dealers a small commission for selling postage stamps. It would be a great convenience to the public if stamps could be bought at the stores as well as at the post office. When the post office closes it is difficult to obtain stamps and only as a favor can they be procured. In the United States the postage on letters in only 2 cents yet the government I believe allows a small commission to sellers of them. Here in Canada the postage is 3 cents yet the government is too niggardly to offer any incentive to dealers to keep stamps for sale.

Lacrosse is the national game of Canada and I am sorry to see that it is fast merging into a mere exhibition of rough play, instead of a game of skill. The incidents attending the recent game between New Westminster and Victoria is only an incance of what is going on throughout the Dominion wherever lacrosse is played. If lacrosse clubs do not soon take the matter in hand vigorously to prevent such displays, they will find that a large portion of respectable people will not attend their matches. The handwriting is on the wall for lacrosse unless the players take heed of this warning. I might also add that clubs should see that sufficient force is on the field during a match to prevent unruly spectators from interfering with the game. A hoodlum should not be allowed inside the grounds. Hoodlums are a nuisance at any time, but more especially during a lacrosse match.

BUSINESS NOTES.

It is always well for parties seeking investments to know whom to address with safety for information. The firms of Innes & Richards and J. M. Buxton & Co., of Vancouver, rank among the highest in British Columbia.

ない。

D. Wilson. of 137 Cordova Street, Vancouver, is a practical harness maker, and keeps a verp large stock of harness and saddlery. He speaks in the highest terms of Myers & Co's. Horse Ointment, for which he is the sole agent in B. C. What Mr. Wilson recommends you may depend upon.

Then there is B. F. Heney, also on Cordova Street, Vancouver, who is the Special Agent for the Cork-faced Horse Collar, which however is so well known as hardly to need a recommendation.

Vancouver is particularly well supplied with handsome vehicles for hire, and this is owing to the enterprise and push of the Vancouver Gurney & Cab Comp'y. Tourists and others visiting the metropolis of the mainland should not fail to see Stanley Park, and the best way to do this is to ring up the Gurney & Cab Co. and engage one of their handsome rigs for the purpose.

Tourists and others, when in Victoria, if they desire to transact banking business with any part of Canada, the United States or Great Britain, will find every attention paid to their requirements by the popular banking house of Green, Worlock & Co., cor. of Trounce Avenue and Government Street.

The buscuits made in M. R. Smith & Co's. factory at Victoria, took a high award at the Colonial and Indian Exhibition in London, England. This speaks volumes for their goods.

Stemler & Earle, of Victoria, is another factory which stands high with the trade in ground coffee and spices.

Wilson Bros., of Victoria, have been appointed agents for the sale of Sandwich Islands Fruit, such as bananas, &c., shipped by Campbell, Marshall & Co., of Honolulu.

The vicinity of Victoria abounds in delightful drives, and the best way to enjoy them is to engage one of the handsome carriages of the Victoria Transfer Co. Tell the clerk of the hotel to ring up the stables and your orders will be attended to promptly. Polite and intelligent drivers accompany the carriages.

In a fashionable novel the author says, "Lady Emma trembled, grew pale, and immediately fainted." The printer, putting p instead of f, rendered it, "grew pale and immediately painted.

OLD LADY-" Is this a genuine alligator bag?" Dealer-" Yes, ma'am. I shot that alligator myself." Old Lady-"It looks rather shop worn." Dealer-"That's where he hit the ground when he tumbled off the tree, ma'am."

CUSTOMER-"Didn't you tell me this horse was afraid of nothing ?" Dealer-"That's just what I said." Customer-" Why, he shies at his own shadow." Dealer-" Well, a shadow is about as near nothing as anything I know of."

MR. BROWN—"There is one virtue about these biscuits, my dear." Mrs. Brown (blushing with pleasure)—"What is it dearest?" Mr. Brown (brutally)—If they were worth their weight in gold we should be millionaires."

HOUSEKEEPER—"Why don't you go to work, you lazy vagabond?" Tramp— "Lazy, mum? Do you call a man who tramps from here to Land's End an' back, year in and year out, lazy? I think, mum, gents like me displays considerable energy."

HAND-BOOK GUIDE

BRITISH COLUMBIA.

__TO___


JULY, 1893.

CORRECTED AND PUBLISHED MONTHLY.

CONTAINS RAILWAY, STEAMER AND STAGE TIME TABLES, DISTANCES, FARES AND OTHER GENERAL INFORMATION AB UT THE PROVINCE EASY OF REFERENCE ON ALMOST EVERY SUBJECT CONNECTED WITH BBITISH COLUMBIA WHICH TOURISTS, GENERAL TRAVELLERS OR PROSPECTIVE SETTLERS MAY WISH TO BE INFORMED UPON.

SEE BUSINESS DIRECTORY AT END OF BOOK.

Cauadian Pacific Railway HOTEL VANCOUVER



Manager, G. H. CHENEY

The Hotel Dallas,

DALLAS ROAD, VICTORIA.



TVI.

OF VICTORIA.

Commanding a splendid view of the Straits of San Juan de Fuca and entrance to harbor. The Hotel is conducted on the American plan.

RATES, PER DAY, FROM \$3 to \$5.

Proprietor.

All Oriental Steamers of the C. P. R. and N. P. R. leave the Outer Wharf, only 5 minutes walk from Dallas Hotel

JENSEN.

TABLE OF CONTENTS

	PAGE		PAGE
A B C Descriptive Guide	. 7	Hunting	. 36
Agricultural Associations	. 57	Horticultural Society	. 57
Associations	. 66	Hack and Livery Rates.	
Acreage of Districts		Height of Western Mountains	. 82
Australian Line of Steamers	23	Industries	. 59
		Indians	
British Columbia		Imports.	· · · · ·
Boards of Trade			
Board of Underwriters		Kamloops	. 76
Banks and Bankers			
Bank Holidays		Lakes, how to reach them	
B. C. Senators.		Land Regulations	
B. C. Representatives		Light Houses	
Boat Rates		Legal Gnide	. 66
Bell Time on Shipboard	. 86		
British Empire :		Messenger Service	
Population and Area	. 87	Mines	
China Steamers, C.P.R. and N.P.R.	22	Military Guide Mountains	
	-	Money Orders - Foreign	
Coal Statistics Coal Mines and Mining Companies.		money orders -roleign	. 00
C imate		Newspapers and Periodicals	. 68
Churches		Nanaimo, City of	
Clubs		Navigation Guide	. 78
Cities		New Westminster, City of	. 75
Census of Canada			
		Pacific Coast Steamship Co	
Difference in Time	32	Post Offices and Post Masters	
Dairying Districts		Postal Guide	
Dominion (lovernment Offices	71	Population	
		Provincial Government and Depart	
Express Offices		ments	
Exports		l'laces of Interest Political Divisions	
Education	64	FOILIGAT DIVISIONS	
Esquimalt Graving Dock Charges.	-88	Rivers, for fishing	. 44
Fish	61	Railway and Steamer Ticket Offices	
Fishing, (lake)		Turnway and Boomier Tioner Onices	• • •
Fishing, (river).		Sleeping Car Tariff	. 22
Farming and Farm Districts	55	Stock Raising.	
Fruit.		Stock Raising Districts	
Fruit growing Districts	57	Salmon Pack	
Foreign Consuls	66	Salmon Shipments	. 64
Fog Horns	84	Salmon Canneries	. 62
		Salmon Canning Companies	. 62
Game, where to find it		Salmon Fleet	
Gold and S.lver Mining Statistics		Savings Banks	
Gold Commissioners		Street Car Service	
Government Agents		Stage Distances	
Governors of Canada	57	Seal Hunting.	
Ustala Tauding		Stipendiary Magistrates	
Hotels, Leading		Sheriffs	
meanin and measure mesories	UT.	Societies	• 00
		l	

	AGE	P.	AGE
Pariff of Fares	21	Golden to Windermere	20
		New Westminster Ferry	20
Fime Tables—		Westminster & Vancouver Tram-	
C. P. R.	17	way Co	21
C. P. N. Co	17	Steveston and Vancouver Stage Co.	. 20
City of Kingston	17	Vancouver to Northern logging	-00
N. P. KR	18	Camps	$\frac{20}{20}$
Great Northern Rr.	18	Vacouver to Moodyville Vancouver to Alert Bay & Newitti	20
Fairhaven & Southern RR Vancouver to San Francisco	18	•	40
Esquimalt & Nanaimo RR	18	Tickets & Baggage (Information)	23
Shuswap & Okanagan RR	$10 \\ 19$		
Columbia & Kootenay R. & N. Co.	19	Telegraph Onces & Kates	30
Victoria to New Westminster	19	Telegraph Offices (in cities)	32
Victoria to Nanaimo & Comox	19	Telephone Service.	$\frac{34}{58}$
Victoria to Alberni	19	Timber of British Columbia Timber Licenses	-00 -58
Victoria to Northern Ports	19	Table of Distances	81
Fraser River Steamers	19	Trade and Shipping.	64
Westminster to Steveston	19	Transfer Companies	78
Vancouver to Nanaimo Nanaimo, Vancouver&Westminster	19 19	Tables of General Information	79
Howe Sound & Squamish River	20	T7 (*)	
Vancouver to Comox	$\tilde{20}$	Vancouver (city of)	75
Revelstoke to Little Dalles.	$\overline{20}$	Victoria (city of) Westminster (city of)	$\frac{74}{75}$
Vancouver to Chilliwack	20	Westminister (enty or)	(1)
Okanagan Lake Steamers	20		

W. H. PERRY,

DEALER IN

WHOLESALE HARDWARE RETAIL

Builders' Hardware. Stoves. Tinware and Graniteware. Sheet Metal Works. Cornice Work. Sky-Ligt.ts. Roofing.

42 Johnson Street,

VICTORIA, - - B. C.

P. O. BOX 665.

4

TELEPHONE 228.

The Province

British Columbia.

BRITISH COLUMBIA, which entered the Canadian Confederation in 1871, is the most westerly of the Canadian Provinces. It has a coast line on the Pacific Ocean of about 600 miles, that is, in a straight line. If its almost innumerable indentations and bays were measured, the coast line would extend to several thousands of miles.

۲

The area of the Province, according to the census measurement, is 341,305 square miles. Its position on the Amercan continert is one of great commercial importance, and its resources are in keeping with its position. If it were to be described from the characteristics of its climate, its mineral wealth, and its natural commercial relations, it might be said to be the Great Britain and California combined of the Dominion of Canada.

The Province is divided into two parts, the Islands, of which Vancouver is the principal, and the Mainland. Vancouver is about 300 miles long, with an average breadth of about 60 miles, containing an | forest trees is due, according to Dr. Dawarea of about 20,000 square miles.

British Columbia has numerous harbours and rivers, some of which are of importance, and all are remarkable for their bountiful, in fact, wonderful supplies of fish. The scenery which it possesses is magnificently beautiful.

The climate on the coast is more equable and much milder in winter than in any other part of Canada; but as the mountain are ascended, greater cold prevails, with more snow, and the characteristics of greater dryness of atmosphere which mark the climate of the interior of the continent are found.

There is very little frost or snow. An abstract of one year gives 201 fine days, 96 overcast, 50 rainy, and 17 on which snow fell. Gooseberry buds opened the iniddle of February; early plants came in leaf the 2nd of March, and native hemp 3 inches high; catkins in full bloom on March 7th; buttercups in flower March 29th; strawberries in bloom gold. The main auriferous belt of Brit-April 13th; apple trees in bloom May ish Columbia runs from south-east to

6th : beans in blossom May 12th ; strawberries ripe May 25th, raspberries ripe July 9th.

The climate of Victoria and its suitability for invalids is described by a traveller in the following words :--" Victoria has a climate unequalled anywhere. which is specially recommended to health seeking invalids. The atmosphere is charged with ozone peculiar to Victoria only. It orignates in the snow cooled breezes in the Olympian range (about 60 miles south-west of the city), mixes with the salt air of the Pacific, giving it pecu-liar health restoring and life prolonging qualities, which are fast making Victoria the sanitarium of the Pacific Coast."

Every part of British Columbia is amply and well provided with excellent wood for construction and for other purposes. The coast region has the pre-eminence at present, owing to the greater facility of export. The gigantic size of son, to the mildness and humidity of the climate.

The fisheries of British Columbia are as yet almost untouched industrially, except the salmon fishery, which has rapidly become an important industry. Its chief seat at present is on the Lower Fraser, in the rich agricultural districts of New Westminster, through which the railway passes. Salmon fishing is carri-ed on, also, on the rivers Skeena and Nass, and at various places on the coasts. Nearly all the salmon are canned and exported to England; a few are salted and smoked.

Gold is known to be almost universally distributed in the Province of British Columbia. There is scarcely a stream of any size in any part of the Province that one cannot wash a few "colours," as they say, out of, at the very least, and in 105 localities, which I catalogued in 1877, actual mining had been carried on for

north-west, just inside the Rocky Mountains, and includes the mining localities which have been called Kootenay, Big Bend, Cariboo, Onnineca and Cassiar from south to north.

Coal mining is one of the most important industries in British Columbia. The deposits are very widely spread, both on the main land and in the islands. The coal of Nanaimo and vicinity, on Vancouver Island, being so far the best that has been found on the western coast of America. All authorities agree as to the extent and value of the coal beds of British Columbia.

There is every indication that the silver mines of British Columbia will within the next few years prove to be the most valuable ever discovered on the American continent; the specimens of ore so far assayed having given high yields of silver. There are also deposits of copper, iron, galena, ciannabar, platinum and other ores in large quantities awaiting development.

Of British Columbia as a farming, grazing and fruit growing country, the Marquis of Lorne says — Wherever there is open land the wheat crops rival the best grown elsewhere, while there is nowhere any dearth of ample provision of fuel and lumber for the winter. As you get your colonization roads pushed, you will have a larger available acreage, for there are quiet straths and valleys hidden away among the rich forests, which would provide comfortable farms. As in the Northwest last year, so this year, I have taken down the evidence of settlers, and this bas heen wonderfully favorable. To say

the truth, I was rather hunting for grumblers and found only one. There is no reason why British Columbia should not be for this portion of our territory what California is to the States, in the supply afforded of fruits. The perfection attained by small fruits is unrivalled, and it is only with the Peninsula of Ontario that you would have to compete for the supplies of grapes, peaches, pears apples, cherries, plums, apricots and currants. The most richly endowed with gifts of

material advantage of all provinces, British Columbia excels them all in beauty. In the magnificence of her rugged mountains, the charm of her land-locked waters, the lonely grandeur of her forests and the quiet beauty of her prairies, she possesses a wonderful variety -- a combination of scenic beauty. Whether a traveller approaches from the east after crossing the apparently illimitable prairies, or from the west at the conclusion of an ocean voyage, he is filled with a sense of relief, mingled with curiosity and pleased expectancy. The feature that may be found almost beautiful must depend on the temperament of each spectator, but it happens that nature has so arranged the forms and attributes of this country that whether coming from the east or west the traveller finds a striking con-trast to that which he is leaving behind him, and as contrast is a primary con-dition of excellence in that which is to delight the eye, his asthetic sense is sure of gratification.

THE ARCADE THE ARCADE DAVID SPENCER DAVID SPENCER IMPORTER OF SILKS, DRY GOODS, CARPETS, AND HOUSE FURNISHINGS. Largest Dry Goods Store on the Pacific Coast. Government Street Entrance, No. 61. Broad Street Entrance, Opposite Driard. VICTORIA, B. C.

A B C DESCRIPTIVE GUIDE

Consult Railway and Steamer Time-tables.

- Abbotsford Is on the crossing of the Mission extension of the C. P. R and the New Westminster and Yale wagon road. Daily train from Vancouver.
- A b c r d oc n Cassiar District, Skeena Division. In the midst of a most important wealth producing country. Steamer from Victoria twice a month.
- A gassiz-On the Fraser River. The C. P. R. has o station, also an express and telegraph office. The Dominion Government experimental farm is here. A train east and west each day.
- A in sworth-Situated on Kootenay Lake. Steamer communication with Nelson and Bonner's ferry, Idaho. There is also telephone communication with Nelson.
- A i b e r n i—At the mouth of the Somass River, near Barclay Sound—is a rising place. It is the supply mart of the beautiful and fertile Alberni Valley, and already several industries have been established here, chief of which is a large paper mill. A rich mining and agricultural country is tributary to Alberni. Steamer from Victoria twice a month, also stage from Nanaimo once a week.
- A lb ert Cany on-A station on the C.P.R. from which a splendid view of the neighboring Canyon can be obtained. Train east and west each day, also daily steamer from Revelstoke.
- A l b c r t H c a d—About 7 miles by water from Victoria and 12 miles by land, where the Dominion Quarantine Hoepital is situated. A pleasant drive from Victoria.
- A I'd erg rove-About 22 miles east of New Westminster near the boundary line. It is in the midst of a farming country and has a mail service twice a week and telegraphic communication. Stage from New Westminster.
- Alert Bay-Is situated on Cormorant Island. There is a salmon cannery here and steam saw mill. Steamer from Victoria twice a month.
- A lox and r i a-About 18 miles from Cariboo in the midst of a farming and stock-raising country. Stage from Ashcroft 185 miles.
- Alkali Lake-On the road to Barkerville about 90 miles from Clinton and on the left bank of the Fraser Biver. Stage from Ashcroft; change at Clinton.
- Annie vill e-On the left bank of the Fraser where there is a brickyard and pottery, the clay being of a very fine quality. Steamer and train daily from New Westminster.
- A sh croft-Is a most important station on the C. P. R. as all the stages of the B. C. Express Co. for the upper country leave here. It is situated on the south bank of the Thomp-

son River near its junction with the Bonaparte. It is the great trading post for the districts in the nortern interior of the Province. A train east and west each day.

- Anderson Creek-Reached by stage from Kamloops.
- Baltour-Daily steamer from Nelson. twice a week from Bonner's Ferry, Idaho.
- Barnston Island-Near Port Kells on the Fraser River. Steamer and train daily from New Westminster.
- Bark or ville-At the termination of the Cariboo Road on Williams Creek, about 285 miles from Asheroft. Gold mining is the principal industry, and it is confidently expected that great wealth will be taken out of the district with the introduction of proper appliances for hydraulic mining. The Government assay office is located here. Stage from Ashcroft, 280 miles.
- Beecher Bay-Is 21 miles from Victoria by land, and 15 miles by water, and is at the southern end of Metchosen, a rural settlement on Vancouver Island. Livery from Victoria.
- Beaver Mouth-A station on the C.P.R., 446 miles from Vancouver. in the midst of a lumbering country. The headquarters of the Columbia River Lumber Co. A train east and west each day.
- B e a v e r C r e e k-Nearly 12 miles from Alberni. Contains excellent farming lands and timber, there being a saw mill in operation. A steamer twice a month from Victoria, and a stage once a week from Nanaimo.
- Beaver Point-Is on Salt Spring Island, about 25 miles from Victoria, and the principal industry is fruit growing and farming. Steamer from Victoria and Nanaimo twice a week.
- Bella Bella-A picturesque village on the North West Coast district. Steamer from Victoria twice a month.
- Bella Coola—A small village in the North West Coast district. Steamer twice a month from Victoria.
- Big Bar Creek-On the left bank of the Fraser River. Chief industry, stock raising. Connected by wagon road with Clunton. Stage from Asheroft.
- Bonaparte-Near Cache Creek. Stage from Ashcroft.
- Blue Springs-Stage from Vernon once a week.
- Bridge Creek-Is about S3 miles north of Ashcroft. A beautiful country for dairying and stock raising. A large area of good government land is open near here for settlement. Stage from Ashcroft.
- Brownsville-Opposite New Westminster. Ferry every hour.

- Barclay Sound-Steamer twice a month Corfield-In the Cowichan valley.
- Basque Ranch--Livery from Ashcroft.

- Black Creek-Livery from Comox.
- Bloomfield-Steamer from Golden to Windermere and stage from latter place.
- Boundary Bay-Steamer to Ladner's Land ing from Victoria or New Westminster and stage from Ladner's Landing.
- Burgoyne Bay-On the west side of Salt Spring Island. Steamer once a week from Victoria to Nanaimo.
- Burrard Inlet-CP.R. trains daily, elec-tric cars. Pleasant drive from Vancouver.
- Burton Prairie-C. P. R. to Sicamous, Shuswap & Okanagon R. R. to Vernon, steamer to Mission and stage from latter.
- Cache Creek-An agricultural district about g miles from Ashcroft, from which there is a daily stage.
- C e d a r-About ten miles from Nanaimo. con-nected with it by a wagon road. Stage once a week from Nanaimo.
- C he main us A station on the E. & N. R. R., in the midst of a farming and lumbering country. It is an exceedingly picturesque spot. There are large saw mills at this point. Daily train from Victoria.
- Chilcote-A stock raising district connected by trail with Ashcroft. Stage from Ashcroft changing at Soda Creek.
- changing at Soda Creek.
 C h i l li wh a c k—Bordered on the north by the Fraser River, and on the south-west by Sumas Lake and River, and not far from Harrison Hot Springs. It is a splendid agricultural country, and one of the most productive districts in the Province There are here two saw mills, a grist mill, fruit cannery and brick factory. It is a most desirable spot for the tourist and sportsman, as well as settlers. Steamers daily from New Westminster. Westminster.
- Claygadt-Horseback from Alberni.
- Clayton-An agricultural district near the head of the Scrpentine River. Daily train from New Westminster-9 miles.
- Clinton-On the Cariboo 10ad, about 32 miles In to he of the call of the ca
- Cloverdale-Daily train from New Westminster.
- Clover Valley-Twelve miles from New Westminster, between Hall's prairie and Sur-rey Centre. A fruit growing district, Daily train from New Westminster.
- Cobble Hill—A station on the E. & N. R. R., three miles from Shawnigan lake. There is a large quarry of granite stone here. Daily train from Victoria.
- train from Victoria. C ol w o o d-Near Esquimalt harbor. A good farming section. Livery from Victoria. C on o x-On the east coast of Vancouver Island, about 140 miles north of Victoria. The indus-tries are coal mining, lumbering and agricul-ture, and the district around is one of the best settled on the Island. Steamer weekly from Victoria, Vancouver and Nanaimo. C on stance ($cov \in -On$ the E. & N. R. K. Ine where there is good clay and the B. C. Pot-tery & Terra Cotta Works are located. Daily train from Victoria.

r rieid-In the Cowichan valley. A charm-ing spot with good agricultural land sur-rounding it. Small fruits are raised her-extensively. It is about two miles from McPhersons or Koksilah on the E. & N. R.R. Daily train from Victoria.

- (' out 1 e e-In the Yale district, between Kam-loops and Spence's Bridge. Coal and iron are found here and the mines are being developed. In addition to this there is a good agricultural country. Coutlee is a distribut-ing point for the neighboring mining dis-tricts. C. P. R. to Spence's Bridge thence by stage to Coutlee.
- C ow is c han-Near the E. & N. R. B., a fertile district with good roads and abundance of game. Daily train from Victoria to McPher-sons thence by stage to Cowichan.
 - o wichan Lake-About 21 miles from Dun-can's station on the E. & N. R. R. Adelight-ful spot to visit. Stage from Duncan's
- raigetlachie-Astation on the C. P. R. 353 miles from Vancouver. Train east and west each day.
- Cranbrook-About 12 miles from Fort Steele in the Kootenay country. C. P. R. to Golden thence by steamer to Windermere connecting there with stage to Cranbrook.
- Cadboro Bay-A suburb of Victoria. Livery.
- Campbell River-Steamer from Vancouver once a week.
- C a n o e P a ss-Steamer from Victoria or West-minster to Ladner's Landing thence by Livery.
- a pe fi udge On Valdez Island at its sonthern extremity. Near here is the Yucatus Indian reservation with about 200 Indians living ou it. Steamer once a week from Vancouver.
- Cedar Hill-A suburb of Victoria. A very pleasant drive.
- Centreville-On the Fraser River. Steam-ers daily from New Westminster.
- heam-Steamer from New Westminster twice a week.
- Cherry Creek-A station on the C. P. R. Train east and west each day.
- Clan William-A station on the C.P.R. Train east and west each day.
- isco-A station on the C.P.R. Train east and west each day.
- Columbia Lakes-C.P.R. to Golden, thence by steamer to Windermer, and from the lat ter, stage to the lakes.
- ordova Bay-A suburb of Victoria. pleasant drive. A
- Craigflow or-Near Esquimalt. Livery from there. Electric tramcar to Esquimalt, or Liv-ery from Victoria.
- Donman Island-Near Comox with good farming laud on it. Steamers weekly from Victoria, Vancouver and Nanaimo.
- Departure Bay-Three miles north of Nau-aimo, the shipping port of the Wellington coal mines. It has a good harbor and com-modious wharves. Stage from Nanaimo.
- Dog Creek-About 42 miles north relation. with a wagon road connecting the two places Stage from Ashcroft. 132 miles. Donal d-An important station on the C.P.R.. with railway workshops, stores, etc. It is the supply centre of the East Kootenay min-ing district. Train east and west each day.

- D un can s-About half way between Victoria and Nanaimo on the E. & N. R. R. There are several industries here; saw mill, punp factory, sash and door factory, etc., and the place is growing rapidly. It is in the midst of a fortile district, and is a popular resort for visitors, owing to the beauty of the scen-ery surrounding it. Daily train irom Victoria. He alt & B wing to the Cast the Cast and the scen-ery surrounding it. Daily train irom Victoria. He alt & B wing to the Cast the Cast and the scen-ery surrounding it. Daily train irom Victoria.
- Duck & Pringle-On the South Thompson river about 300 miles from Vancouver, near the line of the C. P. R. Stage from Duck Station.
- Duncan's Bay-Livery from Comox.
- Douglas Lake-C.P.R. to Kamboops, stage from there to Quilshena and thence by steam-er to Douglas Lake.
- Drynock-Astation on the C.P.R., train east and west each day.
- Ducks-Astation on the C.P.R., train east and west each day.
- East Sooke-Stage from Sooke.
- East Wellington-On the E. & N. R. R. about six miles from Nanaimo and close to the Wellington coal mines. Daily train from Victoria. Livery from Wellington.
- E'l g i n-On the Nicomekl river, on the road to Blaine and distant from New Westminster about 13 miles. Stage and steamer from New Westminster.
- E m p i r e Valley-On west side Fraser, having mail communication with Dog Creek once a week. There are two mills here, agrist and a saw mill. It is ninety miles from Ashcroft, and is surrounded by a splendid stock rusing country. Stage from Ashcroft to Dog Creek thence livery 18 miles.
- Enderby-In the district of Yale, on the Shuswap River about 25 miles from Sicannoss, surrounded by the finest of wheat producing land. Here is a large flouring mill capable of grinding 100 barrels per day. Pork packing and brick making is also carried on. It is a station on the Shuswap and Okanagan Rail-way. C. P. R. to Sicamous, Shuswap and Okanagan R. R. to Enderby.
- Errington-About 24 miles northwest of Nanaimo. Weekly steamer from Nanaimo. Stage from Comox.
- Esquimalt-About 4 miles from Victoria where the graving dock and the Imperial naval station are located. The graving dock is 457 feet long, 57 feet wide with a depth of 27 feet. Esquimalt harbor is a picturesque 2) feet. Esquimate harbor is a picturesque spot and soveral English men-of-war are usually lying at anchor in it. Esquimate is connected with Victoria by the Electric tram car line and the E. & N. R. R. and the drive by road is an exceedingly pleasant one. Transcar hourly and train from Victoria daily.
- Eighty-Three Mile House -Stage from Ashcroft, 68 miles.

Elk Lake--Livery from Victoria.

- English Bay-Livery from Vancouver.
- Fairmount-In the Kootenay country, in east Kootenay, in the midst of a wealthy mining district C.P.R. to Golden, thence steamer : to Windermere, and stage from there to Fairmount.
- Field-A station on the C.P. R., 500 miles from Vancouver. There is a large saw mill here. Train east and west each day. Fort Sim pson-On the north west coast. Steamer from Victoria twice a month.

- F indlay Creek-C. P. R. to Golden, thence steamer to Windermere, and from therestage to Findlay Creek.
- Fort George-Stage from Ashcroft, change at Quesnelle.
- Fowl Bay-A suburb of Victoria, a pleasant drive.
- G a b r i o l a 1 s l a n d—In the Gulf of Georgia, and is an island about 9 miles long and 3 miles wide, ferlile and very productive. It is situated near Nanaimo. Steamer once a week from Victoria and Nanaimo. It
- lena—On the Columbia River, 45 miles from Golden, and 40 wiles from Windermere. Steamer to Windermere, stage from latter. Galena
- Genoa-In the district of Cowichan. Is about 35 miles from Victoria, has a fine harbor, and possesses large lumbering interests. Weekly steamer from Victoria.
- Georgetown-On the north west coast. steamer twice a month.
- Glacier House-Astation on the C. P. R., surrounded by some of the finest mountain scenery on the line. Train east and west each day.
- G old en-On the c. P. R. line, about 438 miles from Vancouver. Mining is the principal in-dustry, with lumbor manufacture. The steamers of the Upper Columbia start from here. There is an excellent assay office and laboratory in this town. Train east and west each der each day.
- Goldstream—On the E. & N. R. R., about 11 miles from Victoria. It is quite a summer resort. Daily train from Victoria.
- Gordon Head-Apoint in the Haro & Rosairo Straits, where there is a small farming community. The drive from Victoria to Gordon Head is a delightful one.
- Grands Prairie-In the Kootenay district about 30 miles from Kamloops with which it is connected by waggon road. Stock raising and agriculture the principal industries. C. P. R. to Duck's thence stage.
- Granite Creek-Nine miles from the mouth of Tulameon river in the Yale district in the midst of a mining country. c. P. R. to Spence's Bridge thence stage to Granite Creek.
- Grantham-In the Comox district connected with Comox by wagon road 7 miles. Livery from Comox.
- Griffin Lake-Astation on the C. P. R. 365 miles cast of Vancouver. Train cast and west each day.
- G u i c h o n-About 13 miles from New Westminster and one mile from Ladner's Landing. It is surrounded by a splendid agricultural country. Daily steamers to Ladner's Landing.
- Galbraith Ferry-C. P. R. to Golden thence steamer to Windermere and stage from latter place.
- Galiano Island-Steamers weekly from Victoria and New Westminster.

بالتواصيح مستمح

- Halls Prairie Eighteen miles from New Westminster in the midst of a fine farming district. Stage from New Westminster 19% miles.
- Hanceville-In the district of Cariboo-Cattle raising and general farming are largely carried on in the neighborbood. Stage from Ashroft, change at Soda creek; distance 220 miles.
- Harrison Hot Springs-On Harrison Lake about 5 miles from Agassiz station. The springs are noted for their medical pro perties and curative qualities. The spot is one of the loveliest in British Columbia. A one or the loveness in british columbia. A small steamer plies upon the lake and there are also a number of small boats for the use of pleasure seekers, hunters and hishermen. The scenery in the neighborhood is grand and a large number of tourists visit the springs each summer. Train cast and west each day. Stage from Agassiz station to springs.
- Hartley Bay-On the north west coast. There is a large saw mill here. Steamer twice a month from Victoria.
- Prairie-An agricultural district Hatzie 6 miles from Matsqui. C. P. R. to latter place thence stage. Dally steamers from Westminster.
- H o p e-In the district of Yale, and the head of navigation on the Fraser River. Farming and mining are the chief industries. c. P. R. train east and west each day. Fortnightly steamer from New Westminster.
- -On Pender Island where there i^s Hope Bay-
- an extensive blue freestone quarry. Steamer weekly from Victoria.
 H or n by 1 s1 a n d–East of Denman Island.
 It is a fertile and beautiful island. Steamer fortnightly from Victoria and Nanaimo.
- Hundred and Fifty Mile House-On the Cariboo road where there is also a sawmill. Stage from Ashcroft 235 miles.
- Hundred Mile House-Another stop-ping place on the Cariboo road. Stage from Ashcroft.
- H u n t i n g d o n—At the junction of the C. P. R. Seattle Lake Shore and Eastern and Belling-ham Bay railways on the International boun-dars, C. P. R. from Vancouver to Mission Junction thence train to Huntingdon.
- ll a m m o n d-Station on с. р. п. 21 miles from Vancouver. Train east and west each day; also daily steamers from New Westminster
- H a n ey-Station on C. P. R. 20 miles from Van-couver. Train east and west each day.
- Happy Valley-Livery from Victoria.
- Harrison-A station on C. P. R. 62 miles from Vancouver. Train east and west each
- day. Hastings-Four miles from Vancouver on the C. P. R. trains daily.
- Hat Creek-Stage from Ashcroft.
- Hector-Astation on the c. p. R. 517 miles from Vancouver. Train east and west each day.
- H i g h l a n d-Livery from Victoria.
- Horse Fly-Stage from Ashcroft, change at 150 mile House.
- Howe Sound—Steamer from Vancouver twice a week.

- G anges Harbor-On the east side of Salt Illecillewaet-A station on the C. P. R., Spring Island, Steamer weekly from Vic-toria and Nanaimo. Halls Prairie Eighteen miles from New and west each day.
 - Inverness-On the west coast. Steamers twice a month from Victoria.
 - James Island-Stage from Victoria to Prairie Tavern, thence by boat.
 - Johnson's Landing-Astation on the c P.R., called Nicomen, 53 miles from Van-couver. The soil is fertile around here. Trains east and west each day.
 - Kamloops Is the largest town in British Columbia on the C.P.R. east of Vancouver. It is situated at the junction of the North and South Thompson Rivers, and is in the midst of a large ranching country. There are also minerals in the neighborhood, but the mines are as yet and eveloped. The town are also immerals in the neighborhood, but the mines are as yet and eveloped. The town is growing rapidly in size and importance, and several industries have been started. The climate is dry and healthy. Train east and west each day.
 - K a slo () i t y-At the mouth of the Kootenay river. It is the centre of the great Kootenay mining district and has every prospect of becoming an important place. The great Kaslo and Slocan silver mines are from 15 to 20 miles from here. to 20 miles from here. Steamer from Nelson.
 - Keefors—A station on the c. P. R. 140 miles from Vancouver. Train east and west every day.
 - Keithley ('reek In the Cariboo country about 18 miles from the Quesnelle Forks. Hydraulic mining is carried on in the vicinity. Stage from Ashcroft, change at 150 Mile House.
 - Kensington Prairie-A farming sec-tion in the New Westminster district (P.O. Address, Nikomekel.)
 - Kettle River--C. P. B. to Sicamous. S. & o. R. R. to Okanagan, and thence stage and livery.
 - Kings Island--On the north-west coast. Steamer twice a month from Victoria.
 - Katamah-At the head of Douglas Channel on the north-west coast. Steamer twice a month from Victoria,
 - t l u p e-At the head of Gardiner's Channel, on the north-west coast. The scenery about Κi here is grand in the extreme, mountains and waterfalls. Prices cannery is located here. Steamers twice a month from Victoria.
 - Koksilah-Astation on the E. & S. B. R., in the Cowichan Valley. It is a lovely spot and offers inducements to the farmer sportsman and tourist.
 - Kuper Island-Steamer weekly from Victoria.
 - Lac La Hache-In the district of Lill-loct on the wagon road between Barkerville and Lillooet. Farming, dairying and stock raising are the principal industries. Stage from Ashcroft 100 miles.
 - L a d n er s L a n d i n g-About 13 miles from New Westminster on the Fraser River. The steamers from Victoria, Vancouver and New Westminster and Nanaino all call here. The district in the neighborhood is one of the most important agricultural sections of the Province. The soil, of which there is 40,000 acres in the settlement, is exceedingly

rich, and large crops of roots and cereals are produced. There are no less than eight salmon cameries in the vicinity of Ladner's so that it is an important ship-ping point. Daily steamers from Victoria. New Westminster and Vancouver.

- Langley-On the Fraser River near the boundary line. It is in the midst of a rich and beautiful agricultural district the sett-lers being of a superior class. The soil is well adapted to fruit culture and the growth of hops. Steamers daily from New Westminster.
- Lansdowne-In the Spallumcheen valley, Kootenay district. c. p. R. to Sicamous thences S. & O. R. R. to Enderby and from there stage.
- Lill o et-On the Fraser River about 60 miles from Ashrroft. Near here is Senton Lake. The scenery arround is superb. There is a fine bridge crossing the Fraser at this point. The surrounding country which is very fertile, is devoted chiefly to grazing and agriculture. Stage from Ashcroft, change of Clinton at Clinton.
- Little Qualicum-About 24 miles north-west of Nanaimo, where farming and fish-ing are the chief industries. Weekly steam-er from Nanaimo and stage from Comox.
- Loch Enoch-Nearest station, Harrison, on C.P.R. Train east and west each day.
- Lowe Inlet-A small fishery on the north west coast, where there is a cannery capa-ble of turning out 1500 cases of salmon per annum. Steamer twice a month from Victoria.
- Lower Nicola--In the district of Yale, 72 miles from Kamloops. c. p. R. to Kam-loops or Spence's Bridge. Stage from either place.
- Luiu Island-On the south arm of the Fraser. A farming district carrying on a good trade with Victoria, Vancouver and New Westminster. Steamer tri-weekly from Victoria. Daily steamer from New West-minster. Daily stage from Vancouver.

Lund-Weekly steamer from Victoria.

Lytton-At the junction of the Fraser and Thompson Rivers, a station on the C.P.R. Thining and farming carried on in the vicin-ity. Its position makes it a busy place. Train east and west each day.

Lake-Stage from Victoria.

- Langford Plains-Livery from Victoria.
- Langley Prairie-Stage from New Westminster.
- Leanchoil-A station on the C. P. R., 495 miles from Vancouver. Train east and west each day.
- Maple Bay-Is a pretty place on the east coast of Vancouver Island, with a commo-dious harbor. Steamer weekly from Victoria.
- Maple Bidge-Alarge district on the Fras-er, devoted chiefly to dairying. If dyked, it would be splendid agricultural land. The c.P.n. runs through the district. Station at Hammond. Train east and west each day. M as set t-A small place on the north west coast. Steamers twice a month from Vic-
- toria.
- M at 5 q u i-Distant 44 miles from Vancouver, and 35 miles from New Westminster. The St. Mary's Mission is located here, and the

C.P.R. crossing the Fraser at this pla makes it a central point. Station cal Mission. Train east and west each day. this place Station called

- Mayne Island --Situated at almost equal distances from Victoria, New Westminster and Namaimo. Indications of coal exist. Steamer from Victoria twice a week.
- Mamette Lake-c. P. R. to Kamboops thence stage to Coutlee.
- M c Phorson's Station—In the district of Cowichan and a station on the E. & N. R K. Like most of the places along this line of railway it is a beautiful spot. surrounded by farms. Daily train from Victoria.
- Metchosin-A beautiful district about 15 miles from Victoria, where picnics, hunting and fishing can be enjoyed during the sum-mer months. Fruit, hay, grain and root crops are raised here in large quantities and the whole district contains many places of interest and beauty which are dealt with elsewhere. Stage from Victoria.
- Menzies Bay-Steamer weekly from Vancouver.
- Metlakahtla—A beautiful village on the north-west coast. Steamers twice a month from Victoria.
- Millsicam-E. & N. R. R. to Goldstream daily.
- Mission-See Matsqui.
- M i s s i o n-See Okanagan.
- Moberly-A station on the C. P. R. 468 miles from Vancouver. Train east and west each day.
- Moody ville-About three miles from Van-couver with which it has communication by 4 trips daily ferry. There is a large saw mill here and there is an excellent harbor.
- Mount Lehman-On the Fraser river about 30 miles above New Westminster. Splendid farming country. Daily steamer from New Westminster.
- Mount Pleasant-Asuburb of Vancouver.
- Mount Tolmie-A suburb of Victoria where a splendid view of surrounding country may be obtained. A pleasant drive.
- Mud Bay-At the junction of Semiamho. Kirkland and McLellan roads with good bottom lands in the vicinity. Stage from New Wesminster.

Nakusp-Steamer from Robson.

- Nanaimo-For description see cities of Bri-tish Columbia. Daily train on E. & N. R. R. from Victoria.
- Nanoose Bay-Eight miles north of Na-naimo and five miles from Wellington mines. Stage and Livery from Nansimo.
- Napier Lake-c. P. R. to Kamloops thence stage
- stage of son-On the Columbia and Kootenay R. R. and within 23 miles of Kootenay Lake. It is the distributing point for West Kootenay. Steamers ply regularly from here to Bonner's Ferry, Idaho, Ainsworth, Balfour, Nelson owing to its proximity to the great Koote-nay mining district and its central position is destined to become a very important place and railway centre. c. P. R. to Revel-stoke thence by Columbia and Kootenay R. R. and Navigation Co. rail and steamer. Nelson-
- w Denver-Steamers from Makusp and Nelson, also from Bonner's Ferry, Idaho. New

1

- New Westminster-For description see Pemberton cities of British Columbia. Daily train on c.p.R. Electric trancer from Vancouver hourly and steamers daily from Victoria.
- N i c o l a L a k e-In the district of Yale, about 60 miles from Kamloops. It has a flour, saw, shingle and planing ralll. O. P. R. to Spence's Bridge and Kamloops, thence by stage.
- N i c o m e n—A station on the C.P.R. and a steamboat landing on the Fraser, 53 miles from Vancouver. Train east and west each day, and daily steamer from New Westminster.
- North Arm Asettlement in the New Westminster district, including part of Luin Island, Industries, farming, market gardening, and there are also two canneries in operation. Steamer daily from New Westminster.
- Northfield-On the E. & N. R. R. A coal mining town, the Northfield mine being in the neighbourhood. The coal from this mine is said to be the best in the province. Daily stage from Nanaimo.
- North Saanich-About 18 miles from Victoria. A fine farming district. Stage from Victoria.
- North Bend-A station on the c. P. R. 129 miles from Vancouver. Train east and west each day.
- Notch Hill-A station on the c. p. R. 300 miles from Vancouver. Train east and west each day.
- Oak Bay-A suburb of Victoria, reached by tramcar.
- Okanagan R. R. c. p. R. to Sicamous connecting there with S. & O. R. R. Daily, train to Okanagan.
- Okanagan Mission-C. P. R. to Sicamous. S. & O. R. R. to Enderby thence stage.
- Osoyoos-On the lake of the same name which is the most southerly lake in British Columbia. It is a beautiful spot and the chief industry is stock raising. Livery from Okanagan Mission.
- Otter Point--Stage from Victoria once a week.
- Ottertail-A station on the c. P. R., 501 miles from Vancouver. Train east and west each day.
- Oyster Bay-On the E. & N. R. R. Daily train from Victoria.
- Oyster River-Livery from Comox.
- Oway Kono-A small place at the head of Rivers Inlet, where there is a large cannery. Steamers twice a month from Victorna.
- Palliser--A station on the C.P.R., 487 miles from Vancouver. Train east and west each day.
- Parksville-24 miles north west of Nanaimo, the chief industry being farming. Stage from Nanaimo, weekly steamer from Victoria.
- Parson's Bridge-Livery from Victoria
- Pavillion Mountain-23 miles from Clinton. A fine grazing and farming district. Stage from Ashcroft, change at Clinton.
- Peace River-Stage from Ashcroft, change at Quessenelle.

- Pemberton Meadows-On the right bank of the Fraser, and is the only part of the Lillooet district where irrigation is unnecessary. The land is very fertile. Connected by trail with Lillooet.
- P on d or I s lan d-About 35 miles from Victoria, on the route to the Fraser River. There is excellent building stone on this island, and much good agricultural land. It also seems destined to become a favorite pleasure resort, owing to the good bathing, boating and fishing to be had. Steamers from Victoria and New Westminster twice a week.
- Penny's-A station on the C.P.R., 219 miles from Vancouver. Train east and west each day.
- Pennieston-C. P. R. to Savonas, thence livery.
- Lake, distant from Vernon, 85 mile with which place it is connected by steamer. C.P.R. to Sicamous thence S. & O. R. R. to Vernon, and from there steamer.
- Perry Creek-c.P.R. to Golden, thence steamer to Windermere, and from there stage.
- Pilot Bay-Steamers daily from Nelson also steamers from Bonner's ferry, Idaho.
- Pitt River In the municipality of Maple Ridge, where there are large meadows, only good however for dairying, as the land is subject to annual overflows from the Fraser River. O. P. R. to Hammond, the nearest station.
- Plumper Pass-36 miles from Victoria Fruit growing, general farming and fishing are the industries of the place. Steamer from Victoria, New Westminster and Vancouver, almost daily.
- P o p c u m--Daily steamer from New Westms'r.
- Port Essington--On north-west coast. Steamers twice a month from Victoria.
- because states twice a month from victoria. P or t H an ey-E a station on the 0. P. u., about 25 miles from Vancouver, and a stamboat landing for Fraser River steamers. There fare several large bruck yards here. Fruit growing and farming are also carried on largely and salmon freezing for shipment in winter to the east is an important industry of the place. Trains east and west. See Haney-Also steamers daily from New Westminster.
- Port Hammond-24 miles from Vancouver, in the municipality of Maple Ridge, where a town site has been laid out. Train east and west each day. Also daily steamers from New Westminster. See Hammond. Port Kells-On the Fraser river about 10 miles from New Westminster, where there
- Port Kolls-On the Fraser river about 10 miles from New Westminstor, where there is an immense deposit of iron ore not yet developed. Steamer from New Westminster and daily train on the New Westminster & Southern R. R.
- Port Mood y-On the c. P. R. about 12 miles from Vancouver. It was at one time the terminus of the c. P. R. and in consequence property advanced greatly in value and the town was growing rapidly when the railway company changed their headquarters to Vancouver. This gave Port Moody a set back but it is still a thriving place and a large lumber business is carried on. It is also becoming a favorite health resort owing to the good bathing there. Daily C.P.R. trains.

- Port Simpson-An important place on the north-west coast. There is a shinglo mill there a sash and door factory and the Victoria, 22 miles. the north-west coast. There is a shingle mill there a sash and door factory and the Hudson's Bay Co, have a large store and wharf. It has one of the finest harbors in British Columbia. Steamers twice a month form Victoria from Victoria.
- Provost Island-Steamer twice a week from Victoria.
- Q u a m ic h a n-About a mile and a half from Duncan's on the E. & N. R. R. It is essen-tially a farming district. A branch of St. Ana's convent is established here. Daily train from Victoria to Duncan's
 Q u a th les k i Cov e-Between Cape Mudge and Gowlland Harbor on Valdes Island. A stopping place for steamers. Steamer once a week from Victoria.

Quadra-Steamer once a week from Victoria.

- Quesnelle-In the Cariboo district at the 106 n 0 11 0-1n the Carlooo district at the junction of the Quesnello and Fraser Rivers 230 miles from Ashcroft. It is a supply mart of farm produce for the miners around Barkerville. There is also a flour mill in the neighborhood. Stage from Ashcroft.
- Quesnelle Forks--In the district of Cari-boo. There has been gold mining since 1859. and with hydraulic works the industry will be largely increased and made more valu-able. There is a wagon road trom 150-Mile House to this point. Stage from Ashcroft change at 150-Mile House.
- Q u i l c h e n a--In the district of Yale connec-ted with Kamloops by stage. It is an agri-cultural district.
- Geen Charlotte Island---On the north-west coast due west from Port Simp-son. Coal has been discovered and there is a good deal of rich land but there is as yet little settlement of whites. Steamer twice a month from Victoria. Queen
- Read Island-East of Valdez Island, containing a number of good farms. once a week from Victoria. Steamer
- Revelstoke-On the C. P. R. 387 miles from Vancouver and the centre of supplies for the West Kootenay district. The Colum-bia is navigable to this point to about 200 miles southward to the international bound-ary. It is a thriving place. Trains east wast south during place. and west each day.
- Bichmond Island-Steamer and Stage from Vancouver.
- Riske-Stage from Ashcroft, change at Soda Creek.
- Rivers Inl and Victoria. Inlet-Steamer from Vancouver
- B i v or s i d e-On Matsqui Prairie, near the Mission extension of the C. P. R. and the New Westminster and Yale wagon road. C. P. R. to Mission, and steamer to New Westminster.
- Robson--The river terminus of the Colum-bia & Kootenay R. R. C.P.B. to Revelstoke, thence Columbia & Kootenay R. B.
- thence Columbia & Kootenay R. R.
 R ock Creek-Is in Yale district. 210 miles from Spokane and an old mining camp. o. P.R. to Sicamous, thence by S. & O. R. R. to Enderly, stage from thence to Mission. and thence livery to Rock Creek.
 R ock for d-In Yale district on the road leading to Kamloops. Stock raising, farm-ing and mining are carried on largely. Stage from Kamloops 35 miles, or from Spence's Bridge 75 miles.

- Roger's Pass-A station in the moun-tains on the C. P. R. Train east and west daily.
- ss Peak Siding-Astation on the c.p.n. Train east and west daily. Ross
- Ross Bay-A suburb of Victoria. A pleasant drive.
- Royal Oak-At the junction of the East and West Saanich roads. A stoyping place for hunters and pleasure seekers. A pleas-ant drive from Victoria.
- Ruby Creek-A station on the c. p. R. 81 miles from Vancouver. Train east and west each day. Russels-A
- ssels-A station on the E. & N. R. R. daily train to and from Victoria.
- Salmon Arm—A station on the c, P, R. 316 miles from Vancouver; a farming district. Train east and west each day. Salmon River—c, P. R. to Kamloops
- Salmon River-C. P. B. to Kamloops thence stage to Quilchena and from there to Salmon River on horeeback.
- Sait Spring Island-In the electoral district of Islands. The island separates Stuart channel from Triacomolie and Swan-son channels. There are salt springs on the island and farming is carried on Is cely. The scenery on parts of the island is grand and the lands are generally fertile. Steamer once a week from Victoria,
- Samuel Island-Near Plumper Steamer from Victoria twice a week. Pass.
- Sandwick-In Comox distaict, about 65 miles from Nanaimo. A fine farming dis-trict. Livery from Comox. Weekly steam-ers from Vancouver and Nanaimo.
- Sapperton-23 miles from Vancouver on the Westminster branch of the C. P. R. Trains daily.
- S a r d i s-About 50 miles from New Westmin-ster. A splendid farming country. Com-munication by steamer from New Westminster to Centreville.
- Sangster's ngster's Plain--12 miles from Vic-toria, a beautiful plain. Livery.
- Saturna Island-Near Plumper Pass. Steamer twice a week from Victoria,
- Savon a s--Situated on Kamloops Lake at mouth of Thompson river. It is also a station on the c. P. R. There is fine scen-ery in the neighbourhood and hunting and fishing are good. Train east and west each day day.
- Sander's s Harbor-On the north-west Steamer twice a month from Viccoast. toria.
- 8 ay war d-Steamer twice a month from Victoria.
- Sea Island--Stage from Vancouver,
- Sea Island--Stage from Vancouver,
 Seventy Mile House-On the Cariboo road. Stage from Ashcroft.
 Shawnigan Lake-A station on the E. & N.R. The lake is very beautiful and a favorite summer resort. There is a comfortable hotel for tourists and visitors, and boats are provided for guests. A saw mill is in operation near the station. Daily train from Victoria.
 Sh us wa p-A station on the C.P.E., 234 miles from Vancouver. Train esst and west each day.
- day.

- Shoal Harbor-In North Sannich, where there is a large flour mill and fine wharf. Livery from Victoria,
- Shopland-About 4 miles from Duncans, on the E. & N. n. R. Daily train to Duncans from Victoria.
- Shortreed-About 13 miles from Langley, in district of New Westminster. Fruit growing and farming being largely carried on. Steamers daily to Langley from New Westminter. Stage from Langley.
- S i c a m o u s-In the district of Yale at the north end of Mara Lake, and is a station on the C.P.R. Lumbering is the chief industry. It is destined to become a most important point. owing to it being a railway junction of the C. P. R. The Shiswap and O'Kanagan R. R. connects here with the C.P.R. Trains east and west each day.
- Sidney--Weekly steamers from Victoria.
- Six Mile Creek-A station on the C.P.R. 411 miles from Vancouver. Train east and west each day.
- Silverdale-Daily stmrs. from New Westminster.
- Skeena River-A great cannery locality on the north-west coast, there being no less than sovon large concerns located here. having a capacity of from 12.000 to 15,000 cases per annum. Steamers twice a month from Victoria.
- Skidegate--On Queen Charlotte Island. north-west const. where there are large oil refineries. Steamers twice a month from Victoria.
- Soda Creek-A village in Cariboo on the Fraser river. It is the shipping point for part of the Cariboo district. There is steamboat communication with Quesnelle. The scenery around here is grand. Stage from Asheroft 165 miles.
- Somenos-A sub-division of the Cowichan district, on the E. & N. R. R., and is purely a farming section. Daily trains from Victoria to McPhersons.
- Sooke--23 miles from Victoria. Is a thriving agricultural settlement possessed of a fine harbor. It is a very fortile district and all kinds cereals, fruit and vegetable: thrive well. There is also good hunting and fishing. Stage from Victoria
- South Saanich—In the electoral district of Victoria. The whole Saanich district is very picturesque, the numerous small lakes in it teeming with fish and the woods with rame. It is also a fine agricultural country. Tourists and visitors in Victoria enjoy a trip to Saanich and the many beautiful drives in the district.
- South Westminster-Connected with New Westminster by a ferry running hourly.
- S p all u m e e n-This valley situated in the district of Yale and is termed the garden of British Columbia owing to its fertility, genial climate and thriving settlements. It is also a paradise for sportsmen and is without doubt the richest agricultural section in the interior of the province. c. P. R. to Sicamous thence by Shuswap and Okanagan R. R. to Vernon.
- Spotsum-Astation on the c. P. R. 190 miles from Vancouver. Train east and west each day.

- Spences Bridge-On the Thompson River on the c. r. R. 173 miles from Vancouver. Train east and west each_day.
- Sproats Landing-Now known as Robson. See Robson.
- S p r i z z u m—A station on the C.P.R. 114 miles from Vancouver. Train east and west each day.
- S q u am ish Valley...At the head of Howe Sound, about 35 miles from Vancouver and is well adapted to hopgrowing, which is likely to become an important industry there. Hard coal has also been found in that locality. It is a good agricultural district. Steamer from Vancouver once a week.
- St. Elmo-c. P. R. daily trains to Ruby Creek Station.
- St. Mary's Mission-See Matsqui.
- Stamp Harbor-The extreme eastern end of Alberni Canal. Steamers from Victoria twice a month.
- Stanley-Is a mining town in the Cariboo district, distant from Ashcroft 280 miles. Stage from Ashcroft.
- St. Eugene Mission-Stage.
- Steveston-On the north bend of the south arm of the Fraser Biver, at its entrance to Gulf of Georgia. It has a fine harbor, and indeed the gateway to the great Fraser River Valley. It has also a great farming country behind it. There are two large canneries at this point. Steamers trom Victoria twice a week, and daily from New Westminster.
- Stephen-A station on the c. p. n. 519 miles from Vrncouver. Train east and west each day.
- Stump Lake---C.P.R. to Kamloops, thence by stage.
- Stuarts Lak e--Stage from Ashcroft change at Quesnelle.
- S u m a s In the district of New Westminster, surrounded by a fine agricultural and dairying country. The settlers are generally prosperous. Daily steamers from New Westminster.
- Surrey Centre-At the junction of the coast meridian and the McLennan roads. Watered by the Serpentine. Daily train from South Westminster.
- Tappen Siding-A station on the c.r.r. 309 miles from Vancouver. Trains cast and west each day.
- Terra Rosa-Stage from : Vancouver every day except Sunday.
- Texada Island--An island to the north of the Gulf of Georgia. Mining is the chief industry. Steamer from Vancouver once a week.
- Frail Creek-The distributing point for Trail Creek and Sheep Creek about 23 miles from Robson. c. P. R. to Revelstoke thence by Columbla & Kootenay R. R. to Rosson
- Tumbo Island--Near the International boundry line in the Gulf of Georgia. The Tumbo Island Coal Company is operating here. Steamer from Victoria twice a week.
- Turgoose--Livery from Victoria.
- Tatla Lake-Stage from Ashcroft change at Soda Creek.
- Tranquille-A station on the C. P. R. 212 miles from Vancouver. Trains east and west each day,

- Twin Butte--A station on the c. p. R. 391 miles from Vancouver. Train east and west each day.
- U nion-A coal mining section in Comox, the coal being mined is of good quality and finds ready market. The Union Colliery Co. ship large quantities. Livery from Comox.
- Upper Sumas---In the New Westminster district, noted for dairying, stock raising and fruit growing.
- Valdese [161 and --Separated from Van-couver Island by Discovery passage. At its most south-westerly point are the Seymour Narrows, which at spring time is a danger-ous spot for small craft, and grand sight to view from the shore. The elinate is good, and the country is suitable for stock rais-ing and small farming. Steamer from Vic-toria once a week. toria once a week
- Van convor---For description see cities of British Columbia. Daily o. p. n. trains to and from the east. Steamers to and from Victoria and all ports on Vanconver Island and Mamland,
- n Winkle---A village in the Cariboo district, about 280 miles from Ashcroft. Stage from Ashcroft. Van
- Vernon---Is the centre point of the largest and richest agricultural district in the mvernon---is the centre point of the largest and richost agricultural district in the meterior of British Columbia. It is the distributing point for the Osoyoos division of the Yale district. It is owing to its position, destined to become a great railway centre. It is the principal station now on the Shuswap & Okanagan Railway. There are thriving settlements all round Vernon, and tributary to it. c. p. R. to Sicamous, thence by S. & O. R. R. to Vernon.
 V esu vius Bay-Steamer once a week from Victoria.
 Victoria-For description see cities of British Columbia. Connected by daily steamers with Northern Pacific R. R. at Tacoma and New Westminster also all ports on Vancouver Island and mainland, and E. & N. R. R. to Nanaimo, Wellington and intermediate points.
- points.

Wasa-C. P. R. to Golden thence by steamer to Windormere and from there stage.


- Wades Landing-Daily steamers from New Westminster.
- Websters Corners-C. P. R. daily to Haney. Drive to Websters Corners 4½ miles
- Wollington-The terminus of the E. & N. R.R. and about 6 miles from Nanaino. It is a coal mining town, the great Wellington mines of R. Dunsmuir and Sons being here. Daily train from Victoria.
- Westham Island-At the mouth of the south arm of the Fraser river. Chief in-dustry, farming. Steamers from Victoria twice a week and daily steamer from New Westminster.
- Alls Landing---Daily steamers from New Westminster. Wells
- Westminster For description see cities of British Columbia. Daily c. P. R. trains. Hourly tramcar to Vancouver. Steamers to and from Victoria and Vancouver daily, and steamers to ports on mainland and Van-couver Island.
- Westminster Junction--A beautiful and thriving village on the C. P. R., and a junction station for Vancouver and New Westminster. Daily C.P.R. trains east and west.
- Westholme.--A flag station on the E.&N.R.R. near Chemainus, Some fine farms in this neighborhood.
- Wharnock—A flag station on the c. r. R. 33 miles from Vancouver. A farming district.
- trict.
 W in der mer e-A fine farming district in East Kootenay. c. p. R. to Golden thence by steamer to Windermere.
 Y al e-One of the principal stations on the c. p. R. 102 miles from Vancouver. The scenery around it is very beautiful and it is a favourite stopping place for tourists. Train east and west each day.
- Young-Stage twice a week from Victoria

F. C. INNES. Notary Public.

8. O. RICHARDS, Barrister & Solicitor of Ontario.

Innes & Richards.

REAL ESTATE. FINANCIAL AND INSURANCE AGENTS, Vancouver, B. C.



LIMITED MABILITY.

DEALERS IN

Iron, Steel, Hardware, Wagons, Carts, Carriages, Agricultural Implements and Machinery.

Agents for MASSEY-HARRIS CO. WATSON MANF'G CO. BRANTFORD CARRIAGE CO. AMERICAN BAIN WAGON CO. CANADIAN BAIN WAGON CO. &c., &c., &c.

Victoria,

Vancouver.

Kamloops.

PAGE MISSING

AUSTRALIAN LINE OF STEAMERS

FROM SYDNEY TO VICTORIA.-Calling at Honolulu, arrive on or about 8th, and leave on the 14th of each month.

Information Regarding Tickets and Baggage.

Rates at which tickets may be sold are fixed by the management of transportation companies,

ALLA.

and cannot be changed by the ticket agent. Unlimited first class ticket entitles the holder to ride in first class coaches. They are good for an indefinite period, and allow stop-overs at any point subject to the regulations of the line or lines over which they read.

Limited first class licket entitles the holder to every privilege accorded to an unlimited ticket, but must be used within a specified time from its date of sale. It is usually limited to two or three days longer than the actual time required to reach destination. Stop-overs may be had with-in such limit in such limit.

Second class ticket entitles the holder to ride in a second class coach. It does not allow stopovers at any point.

Children 5 years of age. and under 12, are charged half fare; those under five, free.

Contract Tickets--If you attempt to travel on a ticket bought for another person and usually marked "Not Transferable," it is the duty of the conductor to take it up and collect full fare, of which the passenger cannot expect a refund nor the return of the lifted ticket.

Unused lickets are generally redeemed by the company as an act of courtesy. Unused tickets, or parts of tickets, should be forwarded to the General Passanger Agent of the issuing line, with an explanation of why they were not used. The return portion of a round-trip ticket is gen-erally redeemable at a difference between the amount paid for it and the regular trip rates between the points for which sold.

Stop-Overs-If you wish to stop offatany point and your ticket allows it, you must ask the conductor for a stop-over check, without which you will be obliged to pay fare on resuming your

Will be obliged to pay the on resuming your journey. Lost Tickets—If you lose your ticket you are out of pocket the value thereof. Give notice of your loss to the conductor, pay your fare to him taking a receipt for the amount 1 aid. Then write the General Passenger Agent on the road, euclose receipt, and explain the circumstances. The relivery company will adjust the matter. The railway company will adjust the matter.

BAGGAGE.

Baggage to the Amount of 150 Pouuds is allowed on each full ticket; 75 pounds on half tickets.

A single piece of bacgage weighing over 250 pounds will not be checked, but must be shipped

by express or as freight. Baggagemen are not allowed to check baggage

Bingagemen are not allowed to check, baggage until they have examined your ticket. Baggagemen are not allowed to check to a point short of the destination of your ticket, un-less such ticket allows st p-over privileges. Baggagemen cannot knowingly check anything but personal apparel and traveling effects; all

other articles must be weighed and charged for

Other Articles must be worknow and surgers As a matter of precaution. have your name and address plainly marked on your trunk; and make a note of your check number, for in case of losing your check you will be called upon to prove your property. These rules are based on judicial decisions and

are therefore beyond dispute.



T.W.FLETCHER. Music Store. American and Canadian Pianos and Organs from the Leading Makers. Also Sewing Machines.

37 Fort Street,

VICTORIA, B.C.

LEWIS HALL, D. D. S., DENTIST.

Special attention given to frail and diseased teeth. Gas and Ether administered for the painless extraction of teeth.

Jewell Block, cor. Yates and Douglas Sts.

Leading Hotels in British Columbia

Agassiz-The Bella Vista. Ainsworth-The Vancouver. The Ainsworth. Ashcroft Hotel. Ashcroft Station Ashcroft House. Asmstrong-Armstrong. Baver-Homestead Hotel. Barrard Inlet-Brighton House. Blue Springs-Rame Hore. Beaver Oriet - Kerman's Hotel. Chilliwack-Harrison Hotel. Coutlee-Coutlee's Hotel. Clover Valley-Star Hotel. Cobble Hill-Station Hotel. Colwordale-The Starr. Clinton-Clinton Hotel. Colword Hill-Station Hotel. Colword - Traveller's Exchange. Claston-The Royal Canadian. Cournay-Cournay House. Buenes Pay Hotel. Duncan's Station-Quamichan Hotel. Aderlea Hotel Dog Creek-Dog Creek Hotel Duncan's Station-Quamichan Hotel French Creek-Hirst's Hotel Fort Simgson-Fort Singson Hotel Fort Langley-Commercial. Fairriow-Fairiew. Goldstream-Goldstream House Goldsneam-Forts Hotel Hotel Fort Langley-Commercial. Fairriew-Fairiew. Goldstream-Goldstream House Goldsneam-Fortel, Hotel, Mouse Esquinalt-Howard's Hotel Hotel Fort Langley-Commercial. Fairriew-Fairiew. Goldstream-Goldstream House Golden-Kootenay House. Golden-Astornay House. Golden-Astornay House. Goldstream-Goldstream House Golden-Kootenay House. Golden-American Hotel Hope-Fort Hotel, Mount Newton Hotel. Huntingdon-American Hotel Hope-Fort House, June Hotel Hope-Fort House Hotel, Mount Newton Hotel. Huntingdon-American Hotel Hope-Fort House Hotel, Mount Newton Hotel Harison Hot Springs-St. Alice Hotel Hope-Fort Hope Leat. Merchants Kamloops-Dominion. Grand Pacific. Cosmopolita.

Ladner's Landing-Delta, Hicks Lilloost-Pioneer Lulu Island-London's Langley Prairie--Murray's. Maple Bay--Maple Bay. Mission City-The Albion Moodyville-Moodyville Hotel North Bend-Webb Nicola Lake-Driard New Westminster-The Colonial Queen's, Hotel Douglas, Depot Hotel, Central Hotel. Nanaimo-Windsor House, Wilson Nakusp-Hotel Nakusp, Leland, Madden House Northfield-Wall's, Roger's Now Denver-Slocan North Sanich--North Sanich. Okanagan Mission--Lake View. Penticton-Penticton Penticton-Penticton Port Hammond -Dale's Pilot May-Blanchard, Clark Port Hanay-The Cosmopolitan Parksville-Parksville, The Errington Port Gnichon--The Port Gnichon. Qnamichan--The Quanichan, Alderlea. Niverside-Niverside Nobson-Nobson Revelstoke-Victoria Hogers Pass-Queens Rockford-Nockford House Sidney-Sidney Hotel Savonas's Ferry-Lake View Steveston-Commercial Sandwich-Courtenzy House, Riverside Hotel Salmon Arm-Balmoral Sicamous-Lake View Surrey Centre-Boothroyd's Salt Spring Island-Stevens House Sola Creek--Clomial House. Spences Bridge--Clemens, Morton House. Trail Creek-Trail House Twigoose-Truly Rural Union--Union Hotel. Vernou -Kalemalka, Coldstream, Victoria, Ve Port Hammond -Dale's Union---Union Hotel. Vernon --Kalemalka, Coldstream, Victoria, Ver-non, O'Ranagan. Van Winkle-Cottonwood, Stanley Vancouver-Vancouver. Manor, Leland Victoria- Driard, Dallas, Victoria, Wilson, Poodle Dog, Occidental, Metropole, Bruns-wick, Oriental Wellington-Wellington, Wren Westholme--Glemainus Hotel Windermere-Stoddert's Wasa-Hansen's Wasa-Hansen's

D. S. Curtis & Co.

DRUGS AND SPECTACLES new westminster. b. c.



British Columbia Post Offices and Postmasters.

Abbottsford, Frank Monroe. Aberdeen, W. H. Dempster. Agassiz, L. A. Agassiz. Ainsworth, Robt. Green. Alberni, Agnes Erickson. Aldergrove, J. P. Alport. Alert Bay, S. A. Spencer. Alexandria, Alex. D. McInnis. Alkali Lake, John Bowe. Armstrong, Danl. Rabbitt. Ashcroft, M. J. Cornwall. Ashcroft Station, Wm. B. V. Bailey. Balfour, Chas. W. Busk. Darkengille, Lee State Barkerville, Jas. Stone. Beaver, W. Neilson. Beaver Creek, Chas. F. Bishop. Beaver Point, Alex. McLennan. Big Bar Creek, Philip Grinder. Blue Springs, Alex. McDonell. Brownsville, James Punch. Burgoyne Bay, Saml. Maxwell. Burrard Inlet, Geo. Black. Cache Creek, Jas. Campbell. Cedar, John Hill. Cheam, C. S. Ryder. Chemainus, E. J. Palmer. Chilcoten, Gerald Dester. Chilliwack, Saml. Mellard. Clayoquot, John L. Penny. Clayton, C. C. Cameron. Clayton, A. S. Robertson. Clinton, A. Le Bourdais. Cloverdale, Geo. Campbell. Clover Valley, D. McKenzie. Cobble Hill, John T. Porter. Colwood, Arthur H. Peatt. Comox, J. B. Holmes. Coquitiam, R. B. Kelly. Corfield, Geo. T. Corfield. Cortez Island, M. Manson. Coutlee, Gilbert Blair. Cowichan, G. B. Ordano. Cowichan Lake, A. C. Fraser. Denman Island, R. T. Swan. Departure Bay, Jas. Harper. Des Roches, Ernest Des Roches. Dewdney, John Barker. Dog Creek, Jno. S. Place. Douzld, R. W. Patmore. Douglas Lake, J. B. Greaves. Duck & Pringle's, Wm. Seely. Duncan's Station, W. P. Jaynes. East Sooke, Jas. Keill. East Wellington, W. S. Chandler. Eburne, W. H. Eburne. Elgin, C. F. Roland. Empire Valley, A. J. Boyle.

Enderby, Oliver Harvey. Errington, J. A. McCarter. Esquimalt, Wm. S. Goodwin. Fairmount Springs, Saml. Brewer. Fairview, T. Elliott. Field, H. G. Parson. Fort Simpson, C. W. D. Clifford. Fort Steele, Chas. Clark. French Creek, Wm. H. Lee. Gabriola Island, Jas. Gray. Galena, Geo. McMillan. Garnham, Wm. Garnham. Genoa, W. B. Baker. Glenwood, Wm. Beavis. Golden, Chas. A. Warren. Goldstream, Jas. Phair. Grande Prairie, R. M. Clemitson. Granite Creek, W. T. Thompson. Grantham, Margaret Grieve. Hagan, Jas. Hagan. Hall's Prairie, D. W. Brown. Hanceville, O. T. Hance. Harrison Hot Springs, Jno. R. Brown. Harrison River, C. W. Menton. Halzic, F. T. Lazenby. Hatzic Prairie, vacaut. Heal, Fredk. Heal. Hope, Jas. Wardle. Hornby Island, Geo. Ford. Howe Sound, G. W. Gibson, Sr. Huntingdon, T. F. Truswell. Illicillewaet, A. C. McArthur. Kanloops, E. H. Jones. Kaslo, S. B. Green. Koithlow Groot, G. A. Voith Keithley Creek, G. A. Veith. Kelowna, Thos. Spence. Keremeos, Thos. Daly. Kettle River, Ernest Spraggett. Koksilah, Chris. Crosier. Koksilah, Chris. Crosier. Kootenay, David Griffith. Kuper Island, G. T. Donekels. Lac La Hache, Wm. Abel. Ladner's Landing, Thos. McNeely. Langley, Jas. M. Drummond. Langley Prairie, Wm. Murray. Lillooet, C. A. Phair. Loch Erroch, Tom Wilson. Lower Nicola, R. M. Woodward. Lulu Island, W. H. London. Lund, C. A. Thulin. Moodyville, A. N. C. Kinr. Mount Lehman, D. W. Sutherland. Mount Pleasant, T. R. Morrow. Mount Tolmie, Thos. Nicoll.

Mud Bay, Thos. Welsh McPherson's Station, Annie Nightingale. Nass Harbor, A. J. McLellan. Nakusp, U. S. Thomas. Nanaimo, A. H. Horne. Nanoose Bay, Wm. Roberts. Nelson, J. A. Gilker. New Denver, Wm. Hunter. New Westminster, Jno. C. Brown. Nicola Lake, A. Carrington. Nicomel, R. Ludlow. Nicomin, Wm. Brown. North Bend, Jno. Webb. North Bend, Jho. Webb. North Saanieh, T. J. Forfar. North Saanieh, T. J. Forfar. Notch Hill, C. Castle. Okanagon, Corn. O'Keefe. Okanagon Mission, B. Lequime. 150 Mile House, R. Borland. Osoyoos, Theo. Kruger. Otter, D. W. Poppel. Otter Point, Ed. Gordon. Parksville. And Hirst Parksville, And. Hirst. Pavilion, Wm. Lee. Particon, Wm. Lee. Penticton, Thos. Ellis. Pender Island, Wash. Grimmer. Pilot Bay, J. D. Marsden. Plumper Pass, W. T. Collinson. Port Guichon, Thos. Sherman. Port Hanney, D. Docksteader. Port Haney, D. Docksteader. Port Kells, John Latta. Port Moody, Jos. Tays. Princeton, J. F. Allison. Quamichan, C. F. Jaynes. Quesnelle, Arch. McNaughton. Quesnelle Forks, Wm. Stephenson. Guilchena, R. Charters. Revelstoke, F. B. Wells. Revelstoke, E. A. Morrisy. Rivers Inlet, H. J. Kirkland. Robson, L. Levesque. Rock Creek, M. McCuaig. Rockford, Robt. Scott. Roger's Pass, Wm. Cator. Salmon Arm, Emily McGuire.

Salt Spring Island, Joel Broadwell. Sandwick, Eric Duncan. Sapperton, Thos. Johnson. Sardis, A. S. Vedder. Savona's Ferry, J. H. McNab. Shopland, J. S. Shopland. Shortreed, R. Shortreed, Jr. Shuswap, vacant. Sicamous, W. F. Wood. Sidney, L. Dickinson. Silverdale, Robt. Law. Skeena, R. Cunningham. Sluggett, John Sluggett. Soda Creek, Robt. McLeese. Somenos, Mary J. Kier. Sooke, John Muir. South Vancouver, Wm. Daueils. Spallumcheen, Geo. J. Wallace. Spe_ces Bridge, John Murray. Squamish, Wm. Mashiter. Steveston, W. H. Steves. St. Elmo, C. F. Pound. St. Eugene Mission, Nicholas Coccola. Sumas, D. McGillivray. Surrey Centre, John Churchland. Tappen Siding, W. T. Smith. Terra Nova, Jas. Mellis. Trail Creek, E. S. Topping. Turgoose, Fredk. Turgoose. Union, J. L. Roe. Upper Sumas, Wm. Fadden. Vancouver, Jonathan Miller. Van Winkle, La 1ra M. Dodd. Vernon, Robt. McDougall. Victoria, Noah Shakespeare. Victoria West, Alex. Watson, Jr. Waneta, John Reith. Webster's Corners, J. M. Webster. Wellington, Theo. Bryant. Westham Island, T. S. Adsett. Westholme, Ed. Barkley. White Valley, A. M. Seed. Whonnock, G. A. Smith. Windermere, Jas. Stoddart. Yale, D. J. Creighton. Young, Henry Young.

A. FADER & Co.,

WHOLESALE AND RETAIL DEALER IN

Fresh, Salt & Smoked Fish

116 CORDOVA STREET,

VANCOUVER, B. C.

POSTAL GUIDE.

EVSIAL			- 1 20	.	-	
	Ī	ī	18:	ites		ates
Last of Principal Articles	Ca	nada	1	to	6	all ther
transmitted by Mail, with Rates of Postage.	R	ates.	Un	ited	$\overset{\circ}{c}$	ther oun-
Huces of Fusidige.	L		ទដ	ites	Ŀť	ries.
	1.5	UZ.	<u>1</u>	oz.*	E)	02.*
Bank Pass Books	ve.	. 4	ìē.	2	ľe.	. 2
Bank and Broker's Quo- tations	1	2	1	2	1	2
Blank Forms	ī	-2	1	••	1	2
Books	i	4	i	$\overline{2}$	1	2
Book or Newspaper MSS	1	2	1	2	1	2
by type-writer Bota nical & Entomolog-	1	-	.		,	-
ical Specimens	1	2	1	1	Р.	Post
Bulbs Cards (Xmas & Visiting Circulars (printed)	1	4	1	1,	h ⁶	lo
Circulars (printed)	1	4	1	22	li	22
Circulars by cyclostyle			-	-		
or multiplying process	1	2	1	2	1	2
City Letters (drop)	20	1 4	l	•••••		
Commercial Papers }	3	1 2	1	2	1	2
Customs Manifests	1	2		•••••	,; ·	12
Cuttings	1	* *	1	1	Р. 1	Post 2
Deeds Drawings	11	4221	i	22	1	$\frac{2}{2}$
Drop Letters	2	1	۱		Ë.	
Engravings	1	2	1	2	1	2
Examination Papers	1	2			۱	••••
(School and College). Exhibition entry Tickets	ļi	21.22		•••		
Eyeglasses	11	- 1 1	1	1	P.	Post lo
Fatty Substances		L L	1	1		lo
Grafts Handbills	li l	4	1	2	1	2
Insurance Policies	1	1 4 4 2 4	ļi –	2	i	2
Legal Papers}	Ü 3	4	1	2 *	1	2*
	3	1	3	1	5	12 5
Letters. Letters, Registered, 5 cts in addition to postage	Ĺ	-	Ľ		[
	¦;-	••••;••	;··	••••••	i.	p
Liquids Lithographs	1	$\frac{1}{2}$	l	12	P.	Post 2
maps (with or without	-	-	r	-	-	-
m ountings)	11	2	1	2	1	2
Manuscript (of Books or Newspapers & Music	1	2	1	2	1	2
Merchandise (open to in-	Į,	_	[_	ſ	-
spection)	1	1	1	1	1::	1)-
Microscopic Slides	1	2	1	1	iΡ.	Post
Militia and Municipal Returns	1	2		••••		
Music	ļi	2	1	2	į	2
Music Instruction o. k	1	4	1	2 4	1	2,
Newspapers (transient). Oils	li	4	1	4 1	1 rts	9. v'ry
	Ľ	-	[n	one		
Pa ^r cels	6	4	sea	aled owed		do
Pamphlets	1	4	1	2	1	2
Patterns	1	4	1	2	ĩ	Žt
Pass-Books	6	4	1	2*	1	2*
Periodicals Photographs	1	$\frac{4}{2}$	1	42	1	22
Policies of Insurance	i	22	1	2	1	2*
Policies of Insurance Post Cards in bulk Post Cards in bulk Prices Current (printed) Printed Forms (station-	į,	each	1 e	ach	2	each
Prices Current (minut	1		1 1	$\frac{2}{2}$		$\frac{2}{2}$
Printed Forms (station-	[*			-	l^	÷
Cry	14	2	li	2	1	<u>_</u> 2
Roots	1	4		1 2 †	P.	Post 2 *
Samples.	1	4	1	$\frac{2}{1}$ †	P.	Post
Stationery.	jî.	$\frac{1}{2}$	i	2	li '	2
Voters' Lists, printed or	1.	2	I	_	1	
written	۱ ۱	÷	••••	••••	•••	•••••

Postal Guide- Continued.

- A minimum prepayment of 5c is required. covering rate of 10 ozs.
- covering rate of 10 ozs. A minimum prepayment of 2c is required, covering rate of 4 ozs. Except for British Bechuanaland, Orange Free State, and other more remote places in the interior of Africa, the rate for which is 10cts. DEL 1/2 OZ.
- See rate for merchandise to U. S. when open to inspection.

NEWSPAPERS AND PERIODICALS .- Transient Newspapers for any place in Canada or United States, 1 cent per 4 oz; but a paper not more than 1 oz. will go for ½c. Local newspapers and periodicals not weighing more than 1 oz., for delivery in the city ½c each.


Books, ETO. AND MISCELLANEORS MATTER.--The postage on Books, Pamphlets, Circulars (wholly in print), occasional publications, etc. addressed to Canada is le per 4 oz.; to the United States. Newfoundland, Great Britain, and all European countries, Ic per 2 ozs. The postage on Printer's Proof sheets, Mans, Pr'nts, Drawings, Engrav-ings. Lithographs, Photographs, Sheet Music, (whether printed or written, including music books, whether stitched or bound), etc. add-ressed to Canada, the United States. Newfound-land, Great Britain or any European country is to per 2 oz. No package must exceed 2 feet in length by 1 foot in width or depth. The limit of weight for Canada and United States is 5 Bs for other postal union countries 4 fbs. Seeds, Cuttings, Bulbs, Roots and Scions or Grafts can only be sent to the United States as 5th class matter; when posted for delivery in Canada, the postage is 1 cent per 4 oz., and the limit of postage 5bs. BOOKS, ETC., AND MISCELLANEOUS MATTER. -- The

Canada, the postage is I cent per 4 oz., and the limit of postage 5bs. Commercial Papers and Legal Documents may be sent to Great Britain, Newfoundland, United States, and all Foreign countries, except Orange Free State. British Bechuanaland, and other more remote places in the interior of Africa serred by the way of Cape Colony or Natal, at 5 cents for the first 10 ounces and 1 cent for every additional 2 oz. These papers when posted for delivery in Canada, must be prepaid at Letter or Parcel Post rates—but Deeds and Insurance Policies may be sent if prepaid 1 cent per 2 oz. Policies may be sent if prepaid 1 cent per 2 oz. PATTRINS AND SAMPLES.-Bona fide Patterns and Samples of Merchandise, not exceeding 24 ounces in weight, may be sent to any place in Canada, at 1 cent per 4 oz. Must be put up so as to admit of inspection. Goodssent in execution of an order, however small the quantity may be or articles sent by one private individual to an-other. not being actually Trade Patterns or Samples, are not admissable. The limit of weight to United Kingdom is 5 oz.; dimensions, 12 in. nn length. S in. in width and 4 in. in depth; pos-tage, 2c for the first 4 oz. and 1c for every addi-tional 2 oz. The limit of weight to all countries in Europe

The limit of weight to all countries in Europe Newfoundland and United States is 3 oz.; di-mensions, 8 in. in length, 4 in. in width, and 2 in in depth; postage, 2 cents for the first 4 oz. and 1 cent for overy additional 2 oz.

FOURTH CLASS MATTER-CLOSED PARCELS. Parcels for Canada must be prepaid 6 cents for 4 oz., and must not exceed 5 lbs. in weight, nor 2 feet in length, by one foot in width or depth; No correspondence must be enclosed.

FIFTH CLASS MATTER .- Comprises such articles of general merchandise as are not entitled to any lower rate of postage. Postage, 1 cent per ounce or fraction of an ounce. Limit of weight 5 lbs.; of size, 2 feet in length, by one foot in it.



MASON TRA Makes Candy.

24 Victoria Crescent, Nanaimo, B. C.

The Second House, Cor. Powell and Dunlevie Streets.

MRS. A. WYLDS, - - PROPRIETRESS.

Well-furnished Rooms, with Board by the day, week or mouth. Baths-hol and cold water, with every convenience. Take Powell street Tram. Rates from \$5 per week upwards.

CENTRAL HOTEL, W. COLLIER, PROP.

Centrally Located. Newly Furnished Choicest Wines, Liquors and Cigars. CORNER COLUMBIA AND ALEXANDER STREETS, P. O. Box 101. NEW WESTMINSTER.

o-THE-o Manor

House,

29

C. EDWARDS, PROP. Cor. Howe & Dunsmuir Sts.

VANCOUVER. B. C.

IS A MODEL HOTEL.

It is heated with hot air through-out, supplied with all modern conveniences.

The rooms are large and so ar-rauged as to be used in suit or singly.

Good Sample Rooms either in the house or down town, will be fur-nished Commercial Travellers.

Best Conducted Hotel on the Pa-citic Coast. Polite Porters with covered carriages and baggage wagons meet all trains and boats.

Tel. No. 2 BRITISH COLUMBIA MARKET. P.O. Box 55 BritishIColumbia Cattle Co., LIMITED.

Wholesale & Retail Butchers & Packers. Cor. Government & Yates St., Victorir, B. C. Branches: Vancouver, New Westminster.

Raper, Raper & Co., Pioneer Book and News House.

ESTABLISHED 1875.

BOOKS, STATIONERY & FANCY GOODS. Victoria, Crescent, Nanaimo, B. C.

P. GABLE.

Havana Cigars,

NANATMO.

NANAIMO Manufacturer_of Fine CIGAR.

TRY THE

width or depth. Matter claimed to be 5th Class must be open to inspection and there must be no correspondence enclosed.

الم المحاصلة

PARCEL POST with the United Kingdom Japan Newfoundland Barbadoes and certain other coun-Newroundiand Barbadoes and certain other conn-tries.-Closed parcels may be sent to places in Newfoundland, Jamaica, the United Kingdom. Japan, Barbadoes and all other countries and colonies with which the United Kingdom main-tains a Parcel Post. No correspondence must be enclosed. A Customs declaration of the con-tents and value of each parcel must be filled up to the Rest (Uffice or one of the hypothes by the at the Post Office, or one of the branches by the sender.

Parcels for Newfoundland must be prepaid 15 cents per lb. or fraction of a b. and must not ex-ceed 7 lbs. in weight, nor 2 feet in length by 1 ft.

ceed 7 ibs. in weight, nor 2 feet in length by 1 ft. in width or depth. Parcels for Jumaica and Barbadoes must be prepaid 20c. per 16 or fraction of a 10., and must not exceed 7 libs in weight nor 2 feet in length by 1 foot in width or depth Parcels for Japan must be prepaid 25c. per lb. or fraction of a 1b. and must not exceed 5 lbs. in weight, nor 2 ft. in length by 1 ft in width or depth.

depth.

in weight, nor 2 ft. in length by 1 ft in width or depth. Insufficiently prepaid letters posted in or ad-dressed to Canada are charged with double the amount of postage due thereon. When posted wholly unpaid, they will be sent to the Dead Letter Office. In-afficiently prepaid letters to and from the United States are charged with the deficient postage on delivery. Letters for the United States must be prepaid at least one full rate, 3c. Wholly unpaid letters for or from the United Kingdom or other countries are charged double postage on delivery, and insufficiently prepaid letters double the deficiency. Letters addressed to merc initials, to ficticious names, will not be delivered unless a street ad-dress, the number of a box or some other definite direction is added. Letters bearing mutilated stamps or stamps so soiled and defaced as to make it impossible for the sorting clerks to decide wheth they have been used before or not will be sent to the Dead Letter? CARDS.-Nothing whatever may be at-

POSTAL CARDS.—Nothing whatever may be at-tached to a postel card. nor may it be cut or al-tered in any way. A previously used post card, bearing a one cent stamp will not be accepted as a post card.

USEFUL HINTS ABOUT MAILING LETTERS.

Register all valueable letters, and use, except on these for hot countries, scaling wax for letters containing money. Transmit money by money orders. Make complaints and enquiries in writing. Preserve and request/correspondents to preserve envelopes of mis-sent or delayed letters. Send to Postmaster envelopes of letters about which you seek information or make complaint. Business men should be careful to authorize

Business men should be careful to authorize but a limited number of persons to receive their letters and only those in whom they have full confidence.

Report promptly to the Postmaster or at the Enquiry Office undelivered letters or other mail matter.

Letters and papers should be addressed to the street and number at which they are to be de-

Notice of change or residence should be prom-ptly given to the Postmaster in writing, and re-newed at the end of three months or it will then lapse.

In addressing letters, add the name of the coun-ty in which the Postoffice addressed is situated; if to a city, add street and number. Letters to the United States should be addres-sed to the State as well as the Postoffice[•] A letter addressed to a particular street will be taken out by the letter carrier and not delivered at the wicket unless returned by the letter carrier A letter or packet once posted becomes the proper, y of the person to whom it is addressed, and must be forwarded to its destination. On o application, however urgent can it he delive no application, however urgent, can it be deliv ered bock to the sender.

Telegraph Offices in B. C. and Rates.

Between offices in the same section, 25c and 2c from offices in section 9 to those in section 10, and vice versa, 40c and 3c. OFFICE. SEC

- 10
- Agassiz Sec. 10 Ashcroft. Alberni, by mail No: aimo. 9 Albert Canyon Alder Grove, by mail New Westminster Barkerville, 75 5 Day, 50 3 Night, more than sec. 10 q
- Beavermouth. Bear Creek. Bridge Creek, 25 2 Day, 25 1 Night, more than sec. 10. Chemainus. Sec. 10. Brownville.
- 10

- Chemainus, Sec. 10, Brownville Cache Creek, by mail Ashcroft Cedar, by mail Nanaimo Chilcoten, by mail Soda Creek Clover Valley, by mail New Westminster Coutlees, by mail Spence's Bridge Cowichau, by mail Koks Cranbrook, by mail Golden Chilliwhack; Cleawilliam

- iò
- - Clanwilliam Clinton, 25 2 Day, 25 1 Night, more than sec-tion 10.
- 10 Cobble Hill

 - Coble Hill Departure Bay, 10 0 Nansimo Dog Creek, by mail Clinton Donald Ducks Duncans
- ·;
- 10
- East Wellington, by mail Nanaimo Elgin, by mail New Westminster Enderby.
- 9

Esquimalt, 25.0 special delivery, or by mail Victoria.

Field 9

- 'n
- 9
- Field Fort, Simpson, by mail Nanaimo Gabriola Island, by mail Valdez Glacier Hotel Golden City Granite Creek, by mail Spence's Bridge Griffin Lake Carbons by mail Calder
- 9
- Grohman, by mail Golden Hammond
- iò
 - Harrison Hot Springs, 100 Agassiz
- ä Hector
- 10
- Hope Station Hot Springs Mining Camp, by mail Revelstoke Illecillewaet `9
- Kamloops
- 10 Keefers
 - Keremeos, by mail Sicamous
- iò Koksilah
- Lochay, by mail Golden Lacher's Landing, 25 2 New Westminster Lac La Hache, by mail Bridge Creek •••
- Langley
- Langley Prairie. by mail New Westminster Lillooet, by mail Clinton Lower Nicola, by mail Spence's Bridge

W. H. STEPHENSON, THE WATCH SPECIALIST

Dealer in high grade Watches, Clocks, Silverware and Jewelry of every description. Repairing and Engraving Neatly Executed. Satisfaction guaranteed.

W. T. SLAVIN, Books, Stationery and Fancy Goods.

P. O. BOX 6.

.....

KAMLOOPS.

Kamloops Carriage & Wagon Works, G. P. RAVEN, Prop.

VICTORIA STREET. - . KAMLOOPS.

All kinds of repairing done, Stock Imported and of XXX quality. All work done by contract or piece and warranted. Blacksmithing in every branch done at lowest prices. TERMS CASH. 10 per cent. discount. Note address opposite Post Office.

Point Comfort Hotel,

MAYNE ISLAND,

Will be open for reception of Guests 1st of June 1893. Easy distance by water from Vancouver and Victoria.

The most delightful health and pleasure resort in British Columbia.

A.W. TAYLOR & CO.,

Financial Insurance and General Agents.

No. 2 Trounce Avenue,

VICTORIA B. C.

Lulu Island, by mail New Westminster	RATES VIA MACKAY-BENNETT CABLE.
10 Lytton Maple Bay, by mail Koksilah	B. C. to Great B'tn, France and
10 Matsqui. (PO Riverside	Gerany
. Metchosin, by mail Victoria	Australia (via Eastern) 1 53 to 2 68 "
0 Mission	(via Northern) 3 27 to 3 53 " "
Moodyville, 25 2 Vancouver Mount Lehman, by mail New Westminstor	
. Mount Lehman, by mail New Westminster 9 Nanaimo	Belgium
Nanaimo Nelson Mining Camp, by mail Rovelstoko	Denmark 47 4 Gibraltar 55 4 Holland 44 4
New Westminster [M]	Holland 44 "
Nicola Lake, by mail Spence's Bridge	India (via rastern)
North Arra, by mail New Westminster	Italy
North Bend	Japan (Hakouau, Hiogo, Nagasa-
North Saanich, by mail Victoria	Japan (Hakodadi, Hiogo, Nagasa- ki, Oseka,) 'Tokio (Yeddo) and (Yokohama) via Northern 2 33 ''
Okanagan Okanagan Mission, by mail Sicamous	Java (via Fastern) 184 "
150-Mile House, by mail Bridge Creek	Norway 47 "
Oosyoos, by mail Sicamous	Portugal
Palliser	Russia in Europe
Pavilion, by mail Clinton	Spain (via Eastern) 52 " Sweden 51 "
Plumpers Pass, by mail New Westminister or	Turkey in Europe (via France) 49 "
Victoria. Port Moody	Turkey in Europe (via Eastern) 55 " "
Bort Honoy by most Hammond	
Princeton, by mail Sicamous	DIFFERENCE IN TIME
Quamichan, by mail Duncan's	Between the Principal Cities of the World and
Quesnelle, 50 8 Day, 30 2 Night, more than	Victoria.
section 1 '.	H. M. Slower
Quilchena, by mail Sicamous 9 Revelstoke	Amsterdam
Riverside (See Matsoui)	Athens
Riverside (See Matsqui) Rock Creek, by mail Sicamous	
Roger's Pass	Berno
Ross Peak	Bremen
Salmon Arm	Drussels
Salt Spring Island, by mail Victoria Savones	Bombay 12 51 "
Sea Island, by mail New Westminster	Christiania
Shuswap	Copenhagen
Sicamous	Covenhagen
Skeena, by mail Nanaimo	(Cairo 10.05 4
Soda Creek, 503 Day, 302 Night, more than	Chicago 2 00 "
section 10. Somenos, by mail Duncan's	Hamburg
Sooke by mail Victoria	Hongkong
Sooke by mail Victoria Spallumcheen, by mail Sicamous	Lisbon
Spence's Bridge	London
Sproat's Landing by mail Revelstoke	Madrid 7 46 "
Stanley tariff same as and check Barkerville	1 NIO5COW
Sumas, by mail Chilliwack Surroy Centre, by mail New Westminster	Munchen 8 48 "
Toad Mountain Mining Camp, by mail Rev-	Montreal
elstoke	Montreal
Trail Creek Camp, by mail Revelstoke	New Orleans
Twin Butte	Paris 8 09 "
Upper Samas, by mail Chilliwack	1 Panama
Valdez Vancouver (M)	Rome
Vernon	Rio de Janeiro
Victoria (M)	Stockholm
Wellington	St. Petersburg 0 00 Stockholm 9 12 Stuttgart 8 37 Shanghai 16 06
Westminster Junction	Shanghai
Yale	Singapore 14 56 "
TE-M Monay iransfor officer	Singapore
TEM Money transfer offices.	Sidney 18 04 "
	Toronto
	Sidney 18 04 Toronto 3 00 Vienna. 9 05 Winnipog. 2 00
THE FROM WICHOULL TO DOTHING OTT	Yokobama
ATES FROM VICTORIA TO POINTS OUT-	TOWONG
SIDE THE PROVINCE.	, TELEGRAPH OFFICES.
aritoba\$1 60 and 7	VICTORIA Canadian Pacific William Christie.
itaria and Quebec 1 00 " 7	Agent.
va Scotia and New Brunswick 1 00 " 7	VANCOUVERC. P. RF. W. Dewling, Agent. NEW WESTMINSTERC. P. RH. A. Wilson,
ashington	NEW WESTMINSTERC. P. RH. A. WIRON,



MESSEAGER SERVICE.

- VICTORIA--B. C. District Telegraph and Delivery Co., Five Sisters Block. Fort street, Fred White. Manager.
- VANCOUVER--Vancouver District, Telegraph and Delivery Co. (L'td.), 305 Abbotî street,

EXPRESS OFFICES.

VICTORIA.

- DOMINION EXPRESS-Agent, F. Oliver, Office, 381/2 Yates street. Office hours, 9 a.m. to 6 p.m. Closes 6 p.m. Arrives 7 p.m.
- NORTH PACIFIC EXPRESS-Office, corner Government street and Treunce avenue. Agent, E. E. Blackwood. Office hours, 8 a.m. to 6 p.m. Closes 4 p.m. Arrives 4:30 p.m.
- WELLS FARGO EXPRESS-Corner Gov-ernment st. and Trounce ave. Office hours, 9 a.m. to 6 p.m. Agent, F. H. Worlock.

VANCOUVER.

DOMINION EXPRESS CO.--C.P.R. Station.

GREAT NORTHERN-Corner Carrol and Hastings street.

NEW WESTMINSTER.

DOMINION EXPRESS CO .-- J. B. Johnson, Agent.

GREAT NORTHERN EXPRESS CO.-Wright Bros., Agents.

NANAIMO.

- DOMINION EXPRESS Co.-Wm. Dennison, Agent, Commercial street.
- BRITISH COLUMBIA EXPRESS--Ashcroft, B. C. Headquarters.

TELEPHONE SERVICE.

- VICTORIA--Victoria & Esquimalt Tele-phone Co. (L'td.), E. Crow Baker, Sec., Office over Bank of B. C. VANCOUVER-New Westminster & Bur-
- rard Inlet Telephone Co. (L'td.), H. W. Kent, Manager. Office, Le Fevre Block, Hastings street.
- NEW WESTMINSTER-New Westminster & Burrard Inlet Telephone Co. (L'td.), G. C. Hodge, Manager. Office 707 Columbia street.
- NANAIMO-Nanaimo Telephone Co., G.
- E. T. Pittendrigh, Manager. STEVESTON--New Westminster & Burrard Inlet Telephone Co., J. C. Forlong, Local Manager. Office, Second avenue.

Health and Pleasure Resorts.

- Banff-On the C.P.R. main line. Celebrated for its hot springs, Spleadid mountain scen-ery and superior houl accommodation. A favorite stopping place for tourists on their way to the Pacific coast.
- Burrard Inlet .- This resort near Vancouver is popular in winter and summer, ow ing to its superior hotel accomodation and attractions for visitors.
- Duncan's-Is recommended by the leading medical faculty in Victoria as a fine health resort, and during the summer many families from Victoria reside here.
- Goldstream—A pleasant pleasure resort with good hunting and fishing, and a comfortable hotel.
- Harrison Hot Springs-About five miles from Agassiz station with regular stage meet-ing each train. These springs are celebrated for their curative powers, especially for hear-matism, sciatics, otc. There is an excellent hotel (The St. Alice), good boating and fish-ing on the lake. Splendid sceners and hupt-This resort is becoming more popular ing. each season.

Hope-A most desirable spot for all wishing to

spend a quiet and restful holiday, or those fond of hunting.

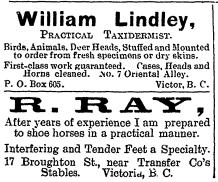
- Oak Bay-On the outskirts of Victoria, is a most charming spot, where the Mount Baker Hotel, a splendid house, is now open for guests II is a lovely spot where tourists and others may visit with much pleasure to themselves.
- Pilot Bay—This whole district with its pure air and water, lying some 2000 feet above sea level, is most healthful and invigorating. No more striking or enjoyable trips can be taken through the whole length of this sec-tion of country.
- Shawnigan Lake-On the E. & N. R. R. A delightful spot for camping, fishing and hunting, with excellent hotel accommodation and pleasure boats on the lake.
- Westham Island-There is good accommodation at the beach-a pleasant place to visit in the summer.

There are many resorts for the sportsman as may be seen by referring to "Hunting" and "Lake and River Fishing." Other health and pleasure resorts will be added from time to time.

3



Marine Engines, Etc.





HUNTING.

British Columbia.

EXTRACTS FROM GAME PROTECTION ACT 1892.

NONE of the following animals or birds shall NONE of the following animals of birds shall be hunted, trapped, trken, killed, shotat, wound-ed or injured, at all or at any time, viz.: -Cow wa₁iti (commonly known as elk), cow moose. English blackl ird, chaffinch, hen pheasant, lin-net, skylark, thrush, robin, Virgin a quail and partridge, or any bird known here by any of these names event or covered rabin as is promited names, except as regards robin, as is provided below.

No person shall in any one year kill more than two bull wapiti or elk, and two bull moose. No person shall at any time buy or sell, or offer or expose for sale. any pheasant or doe of any age, or any deer under the age of twelve months.

CLOSE SEASON FOR CERTAIN ANIMALS

Carib u, deer. wapiti (commonly known as elk), moose, hare mountain goat, mountain sheep, or reindeer, from the first day of January to the fourteen h ay of September, inclusive:

to the fourteening ay of September, inclusive; Grouses, meadow lark, particidee, prairie fowi, quail, or any b rd known in this Province by any of these numes, from the first day of February to the first day of September, inclusive; provided that the birds known in this Province as "robins" may be destroyed in an architect or graph at any may be destroyed in an orchard or garden at any time between the first day of June a.d the first day of September :

Cock pheasants. from the first day of February to the thirtieth day of September, inclusive; wild duck of all kinds, from the first day of March to the thirty-first day of August, inclusive. None of these animals or birds shall be hunted, taken, killed, or shot at during ANY NIGHT

throughout the year

No person shall buy or sell, or have in his or her possession, any of the said animals or birds, or any part of portion of such animals or birds, during the period in which they are so protected: Provided, always, that if 1 wfully killed and ob-tained they may be exposed for sa o for three alty inflicted under this Act.

Where and When to Find Game in 1 days, and no longer, immediately after the com-

days, and no longer, immediately after the com-mencement of such periods of protection; but in a.l cases the proof of the time of killing or taking shall he upon the party in possession. It shall not be lawthl at any time of the year to shoot at any gull in the Victoria Harbor, Esqui-malt Harbor, New Westminster Harbor, Nan-aimo Harbor, or Vancouver Harbor, or in any arm. lagoon, ford, river or creek extending from or flowing into either of the said harbors, or with-in halfs a wile of saw wharf in half a mile of any wharf. It shall be unlawful to kill deer at any time for

their hides alone, in any portion of this Province. Nothing in this Act shall be construed into pre-venting any resident farmer from killing at any time Deer that he finds depasturing within his cultivated fields.

On the Mainland it shall be unlawful for any

On the Mainland it shall be unlawful for any person to shoot, trap, capture, or by any means destroy. Cock Pheasants or Quail. It shall' be lawful for any constable or peace officer to search any person in any highwar, street, or public place whom he shall suspect of having in his possession any naimals, birds, eggs or fishes unlawfully obtained, and also to stop and search any cart or other conveyance in or upon which he shall suspect that any such ani-mals, birds, eggs, or fishes are being carried by any such person, and to search the premises of any such person, and to search the premises of any person engaged in selling, buying, or trading, or any steamor, sailing vessel, or boat, or any ho el or restaurant, and should such constable or peace officer discover any such animals, birds, eggs, or fishes as aforesaid, he shall theroupon use possession of the same, and otherwise pro-ceed as authorized by law.

Any person found committing any offence under this Act may be apprehended without a warrant by any constable or peace officer, and be forth-with taken before a Justice of the Peace, to be dealt with according to law.

Any person giving information leading to the conviction of any person under this Act shall be entitled to receive one-half of any pecuniary pen-

Game Found in British Columbia.

LARGE GAME.	SMALL GAME.
Peer Mountain Goat Mountain Sheep Cariboo Bear Land Otter Porcu, ine Wolves Powthers Eik Nink Coon Wild Cats Cougar Heaver Moose Martin	Grouse Duck of all kinde Snipe Prairie Chicken Geese Partridge Rabbits Swan Hare Phessant Pigeons Quail Crane

Where to Find Game.

In the neighborhood of the following places : Agassiz-Deer, grouse, duck, snipe, etc. Guides can be procured here.

Ainsworth-Der, mountain goat, [cariboo, bear and small game.

As h croft-Deer, grouse, prairie chicken, etc.

Alkali Lak e-Grouse, ducks and other small game but very few deer.

- Alberni-Deer, elk.
- Alert Bay-Beaver, land otter and deer generally ab udant.
- Armstrong-Deer, grouse, prairie chicken, bear, ducks.
- B e a v e r-Ducks, geese, partridge, etc.

Big Bar Creek-Numbers of mountain sheep, deer, rabbits, wild geese, ducks, etc.

- Burrard Inlet-Bear, deer, ducks, grouse, geese, etc.
- Balfour-Cariboo, mountain goat, black bear, ducks, geese, swan, etc.

Blue Springs-Deer, hare, bear, porcupine, wolves, mountain goat, grouse in abundance.

Beaver Point-Deer, grouse, pheasant' ducks, geese, ctc. Beaver Creek-Deor p'entiful, bear, pan-

thers, wolves and elk. Chemannus-Deer plentiful, grouse, etc.

Claygad t-Deer, ducks, geese, mink, coon, etc. Chilliwhack-Deer, bear, snipe, ducks, grouse, etc.

THE LEADING GROCERS,

ERSKINE, WALL & CO.,

FINEST ASSORTMENT OF

FANCY & STAPLE GROCERIES,

Wines and Liquors.

58 GOVERNMENT STREET, · VICTORIA, B. C.

SEHL & CO.

THE LEADING

FURNITURE MANUFACTURERS !

AND DEALERS IN

CARPETS, LINOLEUMS, AND GENERAL HOUSE FURNISHINGS.

Bar Fixtures a Specialty.

66-68 GOVERNMENT STREET,

VICTORIA, B. C.

Coutlee-Derrabur ant, grouse, prairie chick- en, blue grouse, duck and geese. Parties or-	
anize and start from here for sheep and goat hunting.	H o p eHeadquarters for the femous Smilkaman & Asholia hunting grounds. Bear, deer, big horn mountain goats, etc.
Clover Valley-Bear, deer, grouse, rab- bits, etc.	H e a l-Deer and all kinds of birds of B. C.
CloverdaleGrouse, ducks, pigeons, bear,	Hanceville-Deer, bear, cariboo, sheep.
deer, otc.	Hogan-Deer, pheasant, blue and willow grouse, quail, duck, geese, pigeon.
Clinton-Black bear, mountain sheep, deer, blue grouse, prairie chicken, geese, ducks, rabbits, etc.	Harrison Hot SpringsMountain goat, sheep, wolves, bear, for, beaver, deer.
Cobble HillDeer, bear, panthers, grouse etc.	Illicille waet-Cariboo, bear, mountain gcat.
C e d a r-Deer, bear, panther, grouse, etc.	Kettle River-Cariboo, deer, sheep, bear, grouse and prairie chicken.
C l a y t o n-Bear, deer, wild cats, coons, grouse, ducks, etc.	K a m l o o p s-Deer, bear and birds generally.
CorfieldDuck, grouse and deer.	Keithley Creek-Deer, cariboo, ducks and geese.
Colwood-Deer, grouse, duck, pheasant.	Kuper Island-Grouse, partridge, and a
Claxton-Bear, deer, goat, grouse, ducks, geese.	few deer,
C o u r t n a yDucks, grouse, wild geese, deer, etc.	Kaslo-Bear, cariboo, deer, and nearly all kinds of small game.
Denman's IslandDeer and grouse.	Ladner's LandingDeer, bear, grouse, ducks, geese and snipe.
D o n a l d-Partridge, bear, goat, mink.	Lower Nicola-Prairie chicken, willow
Departure Bay-Duck, grouse, partridge, deer.	grouse, deer, etc. Loch Erroch-Grouse, partridge, bear.
Duncan's Station-Deer and grouse abundant.	deer. Lillooet-Deer, bear, mouniain goat and
Dog Creek-Ducks, prairie chicken, grouse, rabbits, deer, bear, etc.	sheep, grouse and ducks in the fall. Lulu Island—Ducks, geese, snipe, grouse,
Duck & Pringle-Deer, prairie chicken, grouse, duck, etc.	etc. Lac La Hache-Deer, bear, geese, ducks, grouse and prairie chicken.
Elgin-Bear and deen plentiful, wild cats and congar frequently. Beaver, mink, ducks, ex- ccedingly plentiful. A favorite duck shoo - ing place.	Lund-Deer, bear, grouse, ducks and geese. Langley Prairie-Grouse, duck, deer. bear, panther.
E m p i r e V a l l e y-Deer, mountain goat, bear, grouse, ducks, prairie chicken, etc.	Maple Bay-Panther, coons, mink, wild cat, wolves, deer, bears, pheasants, grouse, duck.
E a st Sook e-Deer, grouse, pheasants, quail, ducks and geese.	Mission City-Good duck, grouse and deer hunting in autumn and winter.
French Creek-Deer, elk, bear, geese, duck, grouse, snipe, widgeon, teal, etc.	Millalicam—Deer, bear, panther and pheas- ants and sometimes bear.
Fort SteeleBear, cariboo, deer, mountain	Mount PleasantDucks and geese.
goat and sheep, etc.	North Bend-Deer, bear, mountain goat and sheep.
Fairmount Springs-Deer, bear, moun- tain goat and sheep, etc.	Nicola Lake-Deer, bear, grouse and prai- rie chicken plentiful.
Fort Simpson-Bear, mountain goat and deer very plentiful, ducks, geese, etc.	McPherson's Station-Panther, deer, bers, willow and blue grouse.
FairviewMountain sheep, deer, grouse.	Nakusp-Silver fips, bear, cariboo, deer, beav-
Fort Langley-Deer, grouse, duck, geese, Snipe.	er, martin, mink, otter, duck, geese, grouse, e
Gabriola Island-Deer, grouse, part- ridge, geese, ducks.	Northfield-Deer, bear, partridge, grouse, etc.
Granite Creek-Deer, Groase.	New Denver-Deer, cariboo, mountain goat
Goldstream-Bear. deer, grouze, pheasants, quail, etc.	and sheep, bear, geese, duck, swan, grouse, etc. Notch Hill-Bear and gronse.
G r a n d e P r a i r i e-Deer, bear, prairie chick- en, grouse and rabbits, but not numerous.	North Saanich-Grouse, pheasant, deer, quail.
G o l d e n-Bear, mountain goat and sheep, cari- boo, grouse, ducks geese, etc.	Okanagan MissionDeer, bear, all kinds of wild fowl.
G e n o a-Grouse, pheasants, ducks, deer, etc.	0'kanagan-Deer, bear, mountain goat and
Galena-Bear, deer, mountain goat and sheep.	sheep, geese, ducks, grouse and partridge. Penticton-Deer, mountain goat and sheep.
Hornby Island-Deer and blue grouse. Hatzec-Bear, deer, coon, wild cat, panther,	Plumpers Pass-Deer and grouse.
grouse and duck, abundant.	Port Hammond-Deer, bear, grouse, duck.

Pilot Bay-Cariboo, bear, deer.

Howe Sound-Bear, deer, grouse, etc.

38

SPENCER & PERKINS,

----CASH ONLY,-----

DIRECT IMPORTERS OF

My Drapers. One Price.

Telephone 94.

Silks, Dry Goods, Mantles, Millinery and Carpets.

NANAIMO, B C.

UNION STEAMSHIP CO., B. C., LIMITED.

HEAD OFFICE AND WHARF, VANCOUVER, B. C.

VANCOUVER AND NANAIMO-SS. CUTCH leaves C. P. R. wharf daily at 1 p.m., returning from Nanaimo at 7 a.m. Cargo at Company's wharf until noon.

VANCOUVER AND COMOX-SS. COMOX leaves Company's wharf every Monday at 8 a.m. for Comox direct, returning on Tuesday.

VANCOUVER AND NORTHERN LOGGING CAMPS AND SETTLEMENTS-SS. COMOX leaves Company's wharf every Wednesday at 11 a.m. for Gibson's Landing, Sechelt, Welcome Pass, Lund, Cortez and Read Island, returning the same route; and to Port Neville and way ports every alternate week.

there are steamers and Scows always available for Excursion, Towing and Freighting Business. Ample storing accommodation on Company's wharf. Particulars on application to office.

> WM. WEBSTER, Manager. P. O. Box 217.

Pender Island-Deer grouse, quail, duck, etc.

- Port Haney-Deer, bear, mountain goat and sheep, geese, duck, grouse.
- Parksville-Elk, deer, bear, panther, beaver, grouse, partridge.
- Port Kells--Grouse, deer, bear, duck, beaver, etc.
- Port Guichon--Duck, geese, grouse.
- Quamichan--Deer, grouse, ducks.
- Quesnelle Forks--Cariboo and bear.
- Riverside-Grouse, duck, geese, Large game, deer, bear, etc., in abundance.
- Robson-Deer, bear, cariboo, partridge, duck, grouse, geese,
- Revelstoke-Cariboo, black, brown and cinamon bears, mountain goat.
- Rivers Inlet-Mountain goat and bear.
- Roger's Pass-Mountain goat, bear, etc.
- Rockford-Deer, grouse, prairie chicken, partridge, a few bears and wolves.
- Shopland-Deer, grouse, ducks, etc.
- Silverdale-Deer, black bear, grouse.
- Sidney--Pheasant, grouse, duck, geese and
- deer.
- St. Eugene Mission-Deer, bear and beaver. Savona's
- Ferry--Deer, prairie chicken, drck, etc. Steveston-Ducks and geese.
- Squamish-Duck, grouse, bear, deer and mountain gost, wolves and panthers. Sandwick-Grouse, duck, geese, deer, elk
- panther, bear and wolves. Salmon Arm-Deer, bear, grouse.
- duck geese, prairie chicken, swan, snipe, rabbits.
- Sumas-Geese, ducks, swan, crane. The two former being very plentiful.
- Sooke-Grouse, quail, blue grouse, duck, geese, wolves, bear, panther, coon.
- Sicamous-Deer, bear, cariboo, grouse, duck, geese, swan.

St. E1 m o-Leer, bear, mountain goat, grouse, ducks, etc.

- Surrey Centre-Grouse, deer and bear. Shortreed-Deer, duck, grouse, bear, wild
- cats and panthers. Salt Spring Island-Deer, grouse, quail, pheasant, land otter, mink, coon.
- Spences Bridge-Bear, deer. grouse.
- Soda Greek-Large bands of deer on opposite side of river, small game plentiful.
- Tappen Siding-Grouse and deer plentiful.
- Trial Creek-Grouse, pheasant and deer.
- Terra Rosa-Ducks, geese and snipe. Mr. Buxton and Lieut. Hewett of H. M. S. War-spite, on 21st Oct., '92, shot 104 snipe and a few ducks at this place.
- Turgoose-Pheasant, grouse, quall, pigeon. geese, duck, deer, bear, panther, etc.
- Upper Sumas-Geese, ducks, crane, deer, bear and grouse.
- Union-Elk,#deer, bear, panther, wolves, willow and blue grouse.
- Yeruon-Cariboo, deer, mountain goat (big horn), prairie chicken, grouse, duck, geese.

ĨII

Van Winkle-Grouse, bear, deer, cariboo. Wellington-Deer, bear, wolves, grouse. stham Islan d-All kinds of ducks, mallards, pintails, wigeon, canvasback, teal, Westham and geese. Deer and bear not plentiful, Webster's Corners-Deer, bear. Westholme-A few deer and grouse. Young-Deer, grouse, quail and pheasant.

The above will give some idea of the kind of game in British Columbia, and where it is to be found. Other districts and further information regarding hunting in the Province will be given in subsequent issues of the Hand Book .--- ED.

LAKE FISHING.

Alphabetical list of lakes in British Columbia, where good fishing can be enjoyed :

Foords

Green Glide

Glen

Horn

Hatzec

Kelly's

gan

ไม่มีของร่

Langford

Mammet

Michael's

McKenzie

Mathe-on

Nikhomekl

Minnie

Moser

Nilson

Nicola

Nimkish

Long

Mud

Harrison

Kootenay

Kennedy

Kauloops

Hemers

Allens Anderson Arrow Big Reaver Beantiful Boundary B'g Bar Brown Rotannie Chilico Cariboo Cushion Central Coor.itlam Chemainus Chilco China Christina Cameron Columbia Coveland Comox Diver Dick's Elk Fish Florence Fish Hook

O'kauagan Osoovos Otter Pitt Prespect Puntledge Quamichan Quesn lle Jack of Clubs Robert Starks Spreat Somenos Summit Little Shawne-Sumas Squakim or (Loch Erroch) Seatcu Salmon River L Slocan Stump Stave Shuswhau Swan Spanish Tyeo Tarla Union

How to Reach the Lakes.

Alphabetical list of places nearest to them.

- A g a s s i z-Harrison lake, good fishing.
- Ainsworth-Kootenai lake, best of fishing.
- A 1 b c r n i-Sprost lake, good fishing,
- Alert Bay-Nimkish lake, good fishing
- Armstrong-Good fishing in Otter and Okanagan lakes, 2½ miles distant.
- Beaver-Fish lake, fine fishing
- Big Bar Creek-Big Barlake, teeming with trout as heavy as 2% pounds
- B a 1 f o u r-Kootenay lake, 70 miles long by 3 miles wide, west arm 20 miles long by ½ wide, good trout fishing and land-locked salmon up to 18 pounds, fly and troll.
- Beaver Peint-Cushion, Brown and Roberts lakes, best of fishing,

Greely Creek Shingle Mill Co.

-----Mill 7 miles east of Revelstoke, on C. P. R. Line.

ADDRESS SHUSWAP MILLING CO., KANLOOPS.

OR JOHN VALENTINE, Manager, REVELSTOKE STATION.

GRAND PACIFIC HOTEL

The Tourist Hotel of Kamloops.

----:0:-----

FINEST SAMPLE ROOM FRFF TO COMMERCIAL MEN. IN THE BUSINESS CENTRE OF THE CITY.

KAMLOOPS

W. J. UNWIN, Prop.

First-class in every respect.

Ashcroft Hotel, BLIGH & LYNE, Proprietors. ASHCROFT.

Cosmopolitan Hotel, KAMLOOPS, B. C. J. RATCHFORD, PROP.

First-class in every respect. Large and Spacious Dining Rooms. Free Sample Rooms for the accommodation of Commercial Travellers.

Free 'Bus to and from all Trains.

DOMINION HOTEL

Headquarter for the Nicola Stage.

FRED. H. NELSON, Prop.

Strictly first-class in every particular. Well furnished rooms. Pleasure Boats for the accommodation of the Guests.

LARGE SAMPLE ROOMS IN CONNECTION

Specially fitted for the accommodation of Commercial Travellers.

Victoria Street,

KAMLOOPS,

Beaver Creek-Central lake, full of trout Nicola Lake--Nicola lake, good fishing Nakusp--Upper Arrow and Slocan lakes, good and salmon in season Brownsville-Pitt, Coquitlam and Anderfishing son lakes, abundance of fish Northfield-Long lake, good fishing Chemainus lake, fine fishing New Denver-Slocan lake, 30 miles long, Coutle c-Nicola, Mammet and Minnie lakes. 2½ miles wide, good fishing Clinton-Kelly's lake, renowned for its trout Notch Hill .-- Shuswap lake, good spoon Chilcoten-Up the Chilcoten river is Chilco fishing, plenty of trout. or Tatla lake, where there is good fishing Okanagan Mission---Okanagan lake. Cobble Hill-Little Shawnigan lake, good silver salmon and silver trout. trout fishing Otter Point-Glide lake, trout fishing Cedar-Mic ael's, Stark's, Fish Hook and He-mer's lake, all have excellent trout. The last 'kanagan-O'kanagan and Long lakes, good fishing two named are especially attractive to visi-Penticion-O'kanagan lake, good trout fishtors. Boats and good board obtainable ing Claygad t-Kennedy lake, great quantities of Hammond-Pitt and Lilloot lakes, Port salmon good fishing ('laxton-Small lakes with mountain trout. Pilot Bay-Kootenay lake, 90 miles long, 3% miles wide. Fishing with the troll yields ad-C ol w ood--Langford, Florence and Glen lakes, carp in Glen lake, no fishing in other two. mirable sport in the season, and the fly sometimes takes. The numerous brooks in the neighborhood are full of small barred trout. ourtnay--Union lake, splendid fishing 'reek -- Moser Lake, finest quality of Dog trout, large and plentiful. and heavy baskets can be made Quamichan-Somenos, plenty of fish. Duncan's Station-Somenos lake, good Quesnelle Forks-Quesnelle and Spanish fishing lakes, are famous for fishing. Duck & Pringle-Summit lake, 3 miles Quesnell Falls--Quesnell lake, 90 miles long, 1 mile wide, trout long, good fishing Elgin-Nichomekllake, good fishing Revelstoke-The Arrow lakes, 25 miles Empire Valley-China lake, very fine fishsouth, only fair fishing ing Rockford-Stump and Nicola lakes, good fish-East Sooke-Dick's, McKenzie's and Matheing in the latter son's lakes, good fishing Silverdale-Stavelake, trout French Creek-Cameron and Horne lakes, full of trout Savona's Ferry-Kamloops lake, good fishing Fort Steele-The Columbia lakes, good fishshing Sand wich-Comox lake, good fishing Fairview-Osooyos lake, good fishing. Salmon Arm-Shuswap lake, good fishing Creek-Otter and Fish lakes, S u m a s-Shuswap lake, salmon and sturgeon Granite good fishing, large trout. S i c a m o u s-Sumas and Mara lakes old en-Lower and Upper Columbia lakes, Salt Spring Island-Cushion's, Brown's, good trout fishing Robert's, Foord's, Nilson's and Copeland's lakes, all good fishing G e n o a-Somenos lake, good fishing H a t z e c-Hatzec and Sumas lakes, good salmon Creek-Big lake, Beaver, Tyee aud Soda Mud lakes. and trout fishing Huntingdon-Sumas and Boundary lakes, Spences Bridge-Botannic and Fish lakes, full of fish easy distance, good fishing. Tappen Siding-Shuswap, only fairly good fishing H e a l-Prespect and Elk lakes, good fishing Hanceville--Chilico, good fishing. pper Sumas-Sumas lake, good fishing, Kettle River-Christina lake, all kinds of U trout, sturgeon and salmon. fish nion .-- Puntledge and Allen lakes, both K a m l o o p s--Kamloops lake, good fishing abound with trout. Keithly Creek-Cariboo lake, good fishing ernon-O'kanagan, Long and Swan lakes, Lower Nicola-Mammetlake, best of fishgood fishing ing Winkle-Jack of Clubs and Beaver Pass Van Loch Erroch-Squakim lake (now Loch Erlakes, gord fishing in both roch), good fishing ellington-Diver, Long, Big and Green lakes, very good fishing in last two named Lillooet-Seston and Anderson lakes, good fishing ebster Corners-Lillooet late, excel-Langley Prairie--Anderson's lake, very lent fishing good fishing. Westholm c-Chemainus lake, good fishing Maple Bay--Somenos and Quamichan, fish plentiful. Additional lakes and further information about lake fishing in British Columbia will be given in Mission City-Hatzee lake, good fishing subsequent issues of the Hand Book .-- ED. Moodyville-Lske besutiful, trout fishing North Bend-Salmon River lakes, very large trout





Corner Government and Johnson, Sts., VICTORIA, B. C.

Finest Sample Rooms Free to Commercial Men. The only First-Class Hotel in the City of Victoria.

On American & European Plan. Artistically Furnished. Exclusively First-Class

FALCONER'S	The Victoria Oyster Parlors,
VINEGAR & PICKLE WORKS.	Cor. Yates and Broad Sts., Victoria, B.C. are under new management, and will be open night and day with large pri- vate dining parlors for ladies and families. Ladies entrance, Broad Street.
Vinegars, Pickles, Sauces and Apple Ciders.	Orster PARLORS.—Olympian and East- ern Oyters on the half shell.
Blue Bell Ketchup, Etc., Etc.	RESTAURANT AND LUNCH COUNTER.—All the delicacies of the season served at
Yates Street, VICTORIA, B. C.	

C. D. RAND, President. H. A. BERRY, Manager. F. G. BELL, Secy-Treas. Vancouver Gurney Cab and Delivery Co., Ld. PASSENGERS, BAGGAGE AND FREIGHT Transferred to and from all Trains, Steamers, etc., or Delivered to any Part of the City. Special Attention given to the handling of Machinery, Safes, and all freight requiring extra care. Moderate Rates and Uniform Charges. Office : No. 234 Abbott St., - VANCOUVER, B. C. Telephones : Office 68, Stables 192.

RIVER FISHING.

Alphabetical list of rivers and creeks in British Columbia, where fishing may be obtained.

RIVERS.

Isolum	Quesnelle
Jordan	Swift
Kettie	Squamish
K cking Horse	Siave
	Slocan
r ootenav	Swamp
Little Qualicum	Sa'mon
Lillooet	Skeena
	St. Marys
Mour	Soke
Miama	Suma 4
Nimpkish	Serpentine
Nic anekl	Stamos
	Shuswap
	Siwash
	Trent
	Tulameen
Okstalli	Thompson
	Willow
	Peter
Granite	Pedder
	Perry
	Quar:z
	Quamichan
Kaslo	Ruby
Lit le Sumas	Se mour
Lave	Sand H1.1
Lightning	Skuzzie
Monning Star	Somenos
Milk	Suda
Mul-tream	Waterfall
Mackin	Woodbary
Mission	Wof
Murrays	Wilson
Niconen Slough	
111 Mile	
	Jordan Kettio Kettio Keking Horse Kwsilah rootenay Little Qualicum Litlooet Lardo Mour Miama Nimpkish Nic anekl Nicoha Nanamo Nanamo Nanamo Nanamo Nanamo Naas O'ka agau O'ka agau O'ka agau O'ka agau O'ka agau O'ka agau CREES. Georgetown Grantte Ha zic Johnson Kanata Kaslo Lit lo Sumos Laye Laye Laye Monling Star Mult tream Mackin Murays

How to Reach the Rivers.

Alphabetical list of places nearest the above rive s and creeks:

Agassiz-Ruby creek, very fine trout

- A in sworth-Coffee and Woodbury c finest trout fishing in Kootenay district creek.
- Alberni-The Sumas, good fishing
- A shcroft-The Thompson river, very good trout fishing with fly, the same in the Bonaparte.
- Alert Bay--Nimpkish river 21/2 miles distant, very good fishing
- Armstrong-Salmon river, good fishing.
- Beaver-Columbia river and Quartz creek, very good fishing
- Big Bar Crock-The Fraser river salmon in season
- Balfour-Mountain streams with brook trout, and the lower Kootenay river about 30 miles distant with fine trout
- Blue Springs-Shuswap river, plenty of fish
- Beaver Creek-Stamps river, good salmon and trout_fishing, Beaver and Deer creeks also afford good trout fishing
- Brownsville-The Fraser, Coquitlam, Ser- streams, all have good fishing pentive, Nicomekel and Pitt rivers, all con- Genoa-Cowichan river, good fishing

tain abundance of fish

- Claygadt--Bear river 18 miles away, plenty of salmon and trout
- Chemainus-Chemainus river and Bonsell creek, good fishing
- Coutiee--Nicola and Coldwater rivers meet here, the latter of which affords good trout fishing
- Clover Val trout fishing Valley-Nicomeklriver, very good
- Cloverdale--Nicomekland Serpentine, excellent boating and fishing
- Chilcoton-The Chilcoten river is full of trout during the fall of the year, and following it up 80 miles every tri_utary is full of fish
- Cobble Hill--The Koksilah about 8 miles distant, has good fishing
- Clayton-Serpentine river, good trout from 1 to 4 pounds
- ed a r-Nanaimo river runs through district, trout and salmon fishing
- Claxton-Skeena and Okstall, good trout fishing.
- C o l w o o d--Millstream, very good fishing.
- Corfield--Cowichan and Koksilah rivers. good trout and spoon bait salmon fishing in the bay.
- Courtnay-Good ffthing in Courtenay and Isolum rivers.
-) uncan 5--The Cowichan river, some of the finest salmon and trout fishing in British Columbia
- g Creek-The Fraser and Dog creek, the fishing here is exceedingly good Dog
- Duck & Pringle-The Thompson river, salmon and trout
- Elgin-The \icomekl and Serpentine, finest of front fishing, salmon, etc. Campbell and Johnson ere ks also afford good fishing
- Valley-The Empire hpire Valley-The Fraser, Chum creek also has good fishing salmon.
- East Sooke-Sooke river, with plenty of trout and salmon fishing
- French Creek-Englishman's river, Little Qualicum French creek, and Morning Star creek, all afford good trout fishing
- Fort Stoele-The Knotenay, St. Marys and Elk rivers, all good fi-hing
- Fairmount Springs--Columbia river, affords good trout and other fishing
- Fort Simpson—The Skeena and Naas rivers, Georgetown and Nilk streams, the latter affording splendid trout fishing
- Fairview--Okanagan river, fishing good.
- Fort Langley-Fraser river, good trout fishing.
- Granite anite Creek---Granite creek, brook trout in abundance and good fishinfi in Tulameen river.
- Goldstream-The Goldstream, good tront fishing
- Grande Prairie-The Salmon river flows through the prairie, but there is no fishing of any note
- G old on-Kicking Horse, Columbia and Koot-enay rivers, Wolf creek and several smaller streams, all have good fishing

Green, Worlock & Co.,

Successors to Garesche, Green & Co.

(Established 1873.)

BANKERS, VICTORIA. B. C.

Deposits received on liberal rates of Interest.

Drafts, Orders, Telegraph Transfers and Letters of Credit issued on the principal cities in the United States, Canada, Europe, Mexico & Chiva.

Collections made at every point.

PRINCIPAL CORRESPONDENTS.

UNITED STATES.-Wells, Fargo & Co., New York and San Francisco; Continental National Bank, Chicago, Ill.; Ladd & Tilton, Portland, Or.

CANADA.-Merchants Bank and Canadian Bank of Commerce and Branches.

AGENTS FOR

WELL, FARGO & COMPANY.

District of Kootenay.

Duncan City, situated on upper Kootenay Lake, the distributing point for the mines on Luncan and Lardeau Rivers.

- Argenta, situated at the north end of Kootenay Lake, and the shipping point for Duncan City.
- **Trout Lake City**, situated at the north end of Trout Lake, about 15 miles from Lardeau,—this town is situated in the heart of the rich gold and silver claims lately discovered in the Lardeau country.
- Lardeau, situated on Upper Arrow Lake, and the outlet for the Fish Creek and Lardeau River mines.
- Saanichton, situated on the Victoria and Sydney Railway, in the centre of the rich agricultural district of Saanich. The Railway Co. have contracted to erect their South Saanich Station on this property. Hotel, store and other buildings have already been erected. Lots and acreage.
- Money to loan on improved farm and city property to any amount. Coal Timber and Farming Lands. Mining Claims.

HENRY CROFT,

Assoc. M. Inst. C. E., M. I. M. E. Real Estate, Mining and Financial Broker, Insurance Agent, Branch Office at Nelson. VICTORIA, B. C.

G a l e n aColumbia river, good fishing	P a r k s v i l l eEnglishman's river and French creek, splendid for trout, and salmon
H a t z i c-The Fraser, Sturgeon and Salmon rivers. The Hatzic and other small streams	Port KellsFraser and Serpentine, good
well stocked with trout, chub and salmon H u n t i n g d o nThe Sumas river, full of fish	fishing Onesnell Forks—North and south forks
H opeThe Fraser and Coguhalla rivers, some of the best trout and river fishing in the	Quesnell Forks-North and sonth forks of Quesnell river, good fishing during July, August and September
Province H a n c 6 v i l l eChilicoten, trout fishing.	Quesnelle Forks-Quesnelle river south and north forks, good fishing.
Harrison Hot SpringsSiwash river, Lilloet and Miama rivers, good trout fishing.	Quamichan construction of the second
K a s l oKaslo creek, good fishing.	Riverside—Fraser river, and good trout fishing in streams on Matsqui prairie
K a m l o o p sJunction of the North and South Thompson rivers, good fishing	R ob son-Columbia river, salmon and trout. Kootenay river, trout in abundance
Keithley CreekNorth Fork and Swamp rivers, good fishing	RevelstokeColumbia, Kootenay and Lar- do rivers, good fishing
Kettle RiverKettleriver. fine mountain tront and salmon	Rogers Fass-Bear creek, very good for fish
Langley Prairie-Nicomekl. salmon fish- ing. Murray's creek, very good trout.	R o c k f o r dNicola Lake river, very good fish- ir.g
Ladner's Landing -The Fraser, plenty of salmon and sturgeon Lower Nicola-Nicola river affords good	S ilverdale-Stave river two miles away, and Fraser river one-half mile, good salmon and sturgeon fishing
fishing Loch EnochThe Harrison river 3 miles off, good fishing, and at Nicomen slough,	SavonasThompson river, excellent fishing StevestonThe Fraser, salmon
first rate trout fishing Lillooet-Cayuse and Lake creeks, good	S q u a m i s hSquamish river, good tront fish- ing from middle of October to first of April. Chearromisht river, good fishing most of the
trout fishing	Chearromisht river, good fishing most of the year, trout very large, frequently weighing 10 lbs. each. Salmon take spoon bait during
Lulu IslandThe Fraser, only salmon, on trout	10 lbs. each. Salmon take spoon bait during November
Lac La Hache-111 mile creek, good fishing	Sandwick—Isolum and Courtenay rivers trout and salmon
MissionFraser and Hatzic slough, good fishing in the autmn	Salmon Arm—Salmon river, good fishing Sumas—Sumas river and Pedder creek, good
MillelicamMillstream, trout fishing	trout fishing
Moodyville-Fishing to be had in Freds, Seymour and Capilano creeks	S o o k eSooke and DeManual rivers, good fish- ing
Maple Bay-Cowichan river, good fishing.	S i c a m o u sEagle river, fishing good
Notch Hill-Adams river, good fly fishing.	St. Elmo-The Fraser and half mile distant a beautiful stream with trout in abundance
North BendFraser river, salmon fishing with dip nets. Anderson and Skuzzie creeks, trout fishing	Surrey Centre-Nicomekl and Serpentine rivers, good trout fishing
Nicola LakeNicola river close at hand with good fishing	Shortreed-Fish Trap creek and salmon river, good fishing
McPhersons-Koksilah river, trout and spring salmon	St. Eugene Mission-St. Marys river and Perry creek, good fishing, generally
Nakusp-Fine trout caught here daily Northfield-Mill stream half way to Nan-	salmon trout Soda Creek-Good fishing in Fraser river,
aimo, trout. Chase river has also good sport New Denver-Slocan river, Carpenter and	Soda, Mackin and Buckskin creeks.
Wilson creeks all afford good fishing Ottor Point-Muir and Jordan rivers both	Spences Bridge-Thompson, Clanck or Waterfall creeks, mountain trout.
afford good fishing O k a n a g a n MissionMisslon creck, splen-	Trail Creek-Columbia, very fine trout fish- ing
did mountain trout fishing.	Torra Rosa-North Arm Fraser river, plenty of salmon fishing
Penticton-Okanagan, good trout fishing Port Hammond-Fraser, Lillooet and Pitt rivers, fine trout fishing in the Lillooet	T u r g o o s e-Sand Hill creek, trout fishing U n i o nPuntledge and Trent rivers and Coal creek, good trout fishing.
Pilot Bay-The outlet of Kootenay lake is just opposite Pilot Bay; it is the Kootenay river, and supplies salmon and trout fishing in prefettion trout average 1 to 10 kbs.	Upper Sumas-Big Sumas river and Little Sumas creek, abounding with fine trout and salmon.
in perfection, trout average 1 to 1½ lbs., and salmon run up to 18 lbs. Trout take both fly and minnow and are very gamey.	Vernon-Shuswap river and several creeks with fish
F ort HaneyFraser and Lillooet rivers and Kanaka creek, good fishing in the latter two.	Van Winkle-Swift and Willow rivers, Lightning and Peter creeks, fish in all

46

0

C

Wellington-Englishman's river, 20 miles away on road to Alberni, where there is fine fishing	WeetholmeChemainus, fishing rather un-
Westham Island-Fraser river and Canoe Pass, plenty of salmon Webster's Corners-Karaka creek, trout fishing	Additional rivers and creeks where good fishing may be enjoyed, will be given in future issues of the hand-book

MINES IN BRITISH COLUMBIA.

particulars of mines are received. See mining notes.

- Agassiz .-- Ledges have been discovered, and there is every appearance of large mineral deposits at Harrison Lake.
- Ainsworth. A mining country. The following are in the neighborhood: Syline, No. 1 United, Neostro, Highlander, Krao, Blue Bell, Sam, and others.
- Ashcroft.-A coal mine in the Hat Creek valley, a little placer mining on Thompson and Bonaparte.
- Alkali Lake .-- Only Chinamen on the Fraser.
- Alert Bay.-The coal measures extensively seen. Drilling for coal in operation at Port McNeill, 5 miles distant.
- Armstrong-Mines on Harris creek free milling gold quartz. Okanagan mines refractory. Fairview well known and a rich lead of free milling gold has been struck at Salmon river.
- Beaver.-The Quartz Creek Mining Co.
- Big Bar Creek.-Hydraulic and placer mining.
- Burrard Inlet. Several mines have been discovered and a few worked.
- Balfour.-The Ainsworth mines, silver and lead, 8 miles distant, with many promising claims. Galena and iron in process of development.
- Blue Springs .-- Placer mining at Cherry and Kettle creeks, and quartz in the vicinity.
- Beaver Point. - Indications ofgold and silver, and there is coal in the neighborhood.
- Chilliwhack.--Coal and limestone near here, but not worked at present.
- Coutlee.-Coal here, but only mined for local use.
- Claygadt.-Iron and copper prospecting at Bear River.

- The following list will be added to as [Cobble Hill-Quartz silver mine 12 miles distant, granite quarry 4 miles distant.
 - C e d a r.- The Southfield coal mine. successfully worked by New Vancouver Coal Co.
 - Dog Creek.-Chinese work at placer mining along the Fraser, and make fair wages.
 - Denman Island-There is coal on the island but not worked.
 - Empire Valley.-Churn Creek is a mineral section. Chinese at placer mining on the Fraser make from \$1 to \$2 per day, no white miners.
 - East Sooke.-Iron in the neighborhood.
 - Fort Steele .-- A mining country with large deposits of mineral only waiting for capital to develope.
 - Fairmount Springs.-Windermere copper mines. Thunder Hill, copper, gold and silver. Good prospects around here.
 - Fort Simpson.-Nearest mining, the Omneica gold mine up the Skeena river.
 - Goldstream.-Some good quartz ledges in this vicinity, but undeveloped.
 - Grande Prairie.-One ledge being worked at each erd of prairie by tunnel.
 - Golden .-- The Thunder Hill mine. Carbonate Mountain district contains several mines.
 - G a l e n a.-Spillamachene mountain is within three miles, and is a mountain of mineral of low grade galena, also Jubilee mountain within five miles, has about 20 claims (all doing assessment work), copper and lead.
 - G:anite Creek-Platinum mines on Tulameen river, situated in centre of rich placer ground.
 - Gabriola Island—Is is said a vast field of coal underlies this island.

- North field.—The New Vancouver Coal Co's, the East Wellington and Harrison Hot Springs-Good prospects of silver and gold ores at head of Harrison lake. Wellington mines are near here. Hatezic.--Explorations and assays New Denver.-The mines in the now going on in the Stave Valley, 8 vicinity are rich silver bearing galena, miles from here, and north of Mission they are as follows :- The Vancouver group, Alph group, Reid group on 4 mile creek, the Idaho, Queen Bess, City 3 miles. H o p e.- The "Eureka" silver mine and Slocan Star, Freddy Lee and Canadian the "Hope" copper and silver mine, groups on Carpenter creek, several also the Granite Creek and Skagit other good mines in vicinity of lake. placer mines, 65 miles from town. Penticton. - The Okanagan mine Illecillewaet.--A number of exand another not named. cellant silver claims located here. Lanark is the only developed mine as Pilot Bay.—The old and celebrated Blue Bell mine is near here, and convet. tains an enormous body of low grade Kamloops.—The Glen Iron Mining galena, yielding a very high percentage Co. are shipping magnetite (iron ore) to of lead. On this mine about \$200,000 Tacoma and Portland, the mine being have been expended, and an immense in full swing. Two coal mines opening quantity of ore is already in the dump. This will now be handled by the smeltup. Copper, cinnebar and gold placer mining in the immediate neighborhood. er in course of erection at Pilot Bay, very rich strikes are being made back of this point at the head waters of Crawford creek. The Helen, Douglas, Keithley Creek.-Hydraulic and placer mining. Kettle River .-- The Spokane and Mary Gray, Marian, Marietta, Virginia Northern Mining Co. are here, Lincoln, and Carrie Shields, are all located in a London and Eagle mines, and the Volvery rich vein of antimonial silver.
 - Port Haney .-- Indications of gold, silver, iron and coal near here.
 - Parksville.-Indications of coal about here
 - Plumper Pass.-A coal mine being opened at Tumbo Island 12 miles distant.
 - Quesnell Forks.-The Victoria Hydraulic Mining Co., the South Fork Hydraulic Mining Co. and others, are operating near here.
 - Quesnelle Forks-Hydraulic mining just begining in this section. The Victorsa Company and South Fork Company, and several minor concerns. Rivers Inlet.—Indications of iron
 - Riverside.--Mining prospects good here.
 - Revelstoke .--- At present the Illecillewaet mines are the nearest, 22 miles east. The Big Bend 50 miles north is attracting attention, several fine gold quartz claims having recently been located. 'The "Lardo" which is reached by 35 miles of water, and 10 miles overland is the camp of the fu-ture, over 75 mineral locations having been recorded within the last few months, assays running as high as \$1,200 per ton.

- canic Mining Co., besides a number of other mines.
- Lower Nicola.--Coal mining within 6 miles of here.
- Lillooet.—The quartz mines of importance near here are the Bonanza, Mayflower, Sugar Loaf and Mountain Sheep. The placer mines are Lillooet Hydraulic Mining Co., the Great North American, and on Bridge River the Mina Mining Co., the Victor Hydraulic Co., and the Scum Scum Mining Co.
- Lund.—A rich iron mine within 20 miles of here.
- Maple Bay-Coal plentiful but not yet worked.
- Mission City. — Several nickel mines assay about \$20 per ton on sur face. The owners are Lane, Elliott & Wright.
- North Bend.—Three large hydraulic placer mines about to start up here.
- Nicola Lake.-Coalhere but not yet developed.
- Nakusp.-Galena ore, Freddy Lee mine, Slocan Star, Lucky Jim, Orphan Boy, Democrat and several other mines located near here.

- Rockford.—The Nicola Milling and Mining Co's mines. The quartz of these mines are composed of copper, galena, gold, silver, lead, etc.
- Silverdale.-Indications of coal and iron.
- S a v o n a s.—"The Rosebush," a cinnabar mine, and the Tenderfoot copper.
- Sandwick.-The Union Coal Mines.
- S o o k e.-Copper, iron and coal indications here, but undeveloped.
- S i c a m o u s .- Mining prospects good here.
- Salt Spring Island.-- Gold mine at south end of island being worked. There are also copper and coal, but undeveloped.
- St. Eugene Mission.—A lately discovered mine near here was sold by Joseph Bourgeois for \$40,000.
- Soda Creek-Chinamen work bars in the river.
- S pences Bridge-Silver and copper prospecting. Gypsum mines near. Gold mining on the river bars.
- Trial Creek.—Copper, gold. silver, lead and free milling gold. The chief mines are Le Roi and Centre Star. Fairview—The Silver Crown, Rattler, Stemwinder, Brown Bear, Morning Star, miner are near hers.
- Upper Sum as-Good coal prospects in surrounding mountains.
- V an W inkle.-The following mining companies are in operation :-South Wales Co., Timon Creek Co., Slough Creek Co., Davis Creek Co., Rushion Creek Co., Moonraker Co., Snowden Co., Chisholm Creek Co., Bashford Creek Co., Dunbar Flat Hydraulic Co., Chisholm Creek Hydraulic Co., Burns Mountain Quartz Co., Van Winkle Creek Co. There are on Nelson Creek five hydraulic companies, on Slough Creek two, on Burns Creek three, on Coulter Creek one. The "Big Bonanza Mining Co." is situated on Lower Lightning Creek. Most of these claims are paying well. There are numerous prospectors out around here.

M. P. GORDON,

Websters Corners-Strong indications of coal along Kanaka Creek.

Wellington.-The celebrated Duns muir coal mines are here.

Other mines and fresh discoveries will be given under this head from time to time.

Coal Output,				
TONS.	TONS.			
1860 14.247	1878 170,846			
1861 13,774	1879 241,301			
1862 18.118	1880 267,595			
186321.345	1881 228,357			
1864	1882 282.139			
1865	1883 213.299			
186625.115	1884 394,070			
1867 31.239	1885 365,596			
1868 44.005	1886 326,636			
186935.802	1887 413.360			
1870 29,843	1888			
$1871-73 \ldots 148.459$	1889 579,830			
1874 81,547	1890 578,140			
1875 110,145	1891			
1876139.192	1892 826,335			
1877 154,052				

Coal Output for 1892.

NUMBER OF TONS.

Nanaimo Colliery	433.386
Wellington Colliery	290.370
East Wellington Colliery	33.650
Union Colliery	68,928

826,334

Coal Exported.

NUMBER OF TONS.	
Nanaimo	.307,623
Wellington	.238.400
East Wellington	. 28,000
Union	. 66,556

640,579

Coal Miners Employed.

Nanaimo1367
Wellington
East Wellington 152
Union
2854
Miners earnings per day during 1892,
Miners earnings per day during 1892, ranged from \$3.00 to \$5.00.

Every Description of FURNITURE

Funeral Director and Embalmer.

KAMLOOPS.

P. O. Box 167.

Telephone 21.

A. E. PLANTA & CO., Real Estate and Insurance Agts.

Farm Property on Vancouver Island a Specialty.

New York Life Assurance Society. Commercial Union Assurance Company. Accident Assurance Company of North America. Canadian Mutual Loan & Investment Company. Loans Negotiated, Interest Collected.

Office: 46 Commercial Street, Nanaimo, B.C.

WILSON BROS.,

WHOLESALE

Grocers and Importers.

Headquarters for alif ornia and Tropical Fruits.

Our Stock will be found well assorted at all times, as it is our aim to meet competition in all lines.

8-10 Yates Street,

VICTORIA, B. C.

NORTHERN PACIFIC R.R.



ROM Terminal or Interior Points, the Northern Pacific Railroad is the line to take to all Points East and South. Т is the Dining Car Route. It runs Two Through Vestibuled Trains every day in the year to St. Paul and Chicago, (no change o-Composed of Dining Cars, unsur cars). passed. Pullman Drawing Room Sleepers of Latest Equipment. Tourist Sleeping Cars, best that can be constructed and in which accommodations are both free and furnished to holders of first and second-class tickets.

ELEGANT DAY COACHES.

A Continuous Line connecting with all lines, affording direct and uninterrupted service. Pullman Sleeper Reservation can be secured in advance through any agent of the road. Through Tickets to and from all points in America, England and Europe can be furnised at any ticket office of this company.

Full information concerning rates, time of trains, routes and other details furnished on application to any agent, or

> A. D. CHARLTON, Asst. Gen'l Pass. Agt., 121 First St., Cor. Washington, Portland, Oregon.

E. E. BLACKWOOD, Agent,

79 Government Street,

VICTORIA, B. C.

COAL MINES AND COAL MINING COMPANIES. The New Vancouver Coal Mining and Land Co. (L'td.)

The mines and works of the New Vancouver Coal Mining and Land Company, Limited, are the main resources of Nanaimo, the whole population being directly or indirectly dependent upon the coal industry. Forty years ago coal was discovered at Nanaimo, and from then on mining operations have been continually carried on, though it is only recently that the production has assumed its present gigantic dimensions. In 1884, when Mr. S. M. Robins took over the management of the company, the output rose to over one hundred thousand tons and now the annual foreign export reaches half a million tons annually. The company has at present five mines in operation: No. 1 Esplanade, No. 2 Southfield, No 5 South-field, Northfield shaft, and Protection Island shaft; another mine, No. 3, Southfield, is all but worked out.

No. 1 shaft (Esplanade) is the largest mine in operation in British Columbia. The depth of the shaft is 650 feet, size 18 feet in diameter.

No. 2, Southfield is worked by slope, 800 yards in length. No. 5, Southfield, has a depth of 508 feet, the shaft being of rectangular shape 8x18

The depth of the Northfield shaft is 440 feet, size 8x18 feet.

The Protection Island shaft is a new undertaking and one that promises to prove the most successful of any in operation. It is the outlet for coal mined from two seams, the upper one 5 feet thick, and the lower one, 4 feet. The depth

this shaft is 740 feet, rectangular in shape; size, 12x19 feet. This company employs 1,500 men. The rates of wages being: For miners, \$3 to \$5 per day; to other hands, from \$2.50 to \$3.50. The present daily output is San Francisco takes most of the coal exported, other ship-1,900 to 2,000 tons. ments being made to the Hawaiian Isles, Portland, Ore., and to Alaska.

From the Protection Island mines shipments from the upper and lower seam is now being made from the new wharves. As a domestic coal the lower seam is superior to any coal hitherto mined at Vancouver Island.

The head office of the company is in London, England, J. Galsworthy, Esq., President. The company's land property covers some 30,000 acres and is being rapidly improved and settled up. Their city property is of course very valuable and is sold on monthly payments.

THE EAST WELLINGTON COLLIERY.

The East Wellington Colliery, of which Mr. W. S. Chandler is superintendent, is situated about three miles to the Northwest of Nanaimo. There are the shafts No. 1 and No. 2, but the latter is the only one in operation. The coal produced is of a hard bituminous nature. The colliery is connected with Departure Bay by a narrow guage railway. Mr. Richard C. Chandler, of San Francisco, the principal owner of the mines and a large dealer, controls the output, which generally averages 150 tons per day.

The "longwall" system of working is followed in this colliery. No. 1 shaft is 270 feet deep; No. 2, 200 feet deep. About 150 men are employed.

THE WELLINGTON MINES.

Owned by R. Dunsmuir & Sons, employ between 800 and 900 hands, and con-sist of pits 1, 4, 5 and 6. The output of these mines in 1892 was 290,370 tons of coal, of which 238,400 tons were exported principally to San Francisco. In con-nection with the mines there are five miles of railway with sidings and branches, six locomotives and 250 coal cars. There are also thirteen statinary engines, nine steam pumps, and the company own four wharves with bunkers for loading vessels. The mines are connected by rail with Departure Bay, where the shipping is done. The coal from the Wellington mines is famous all over the Pacific coast, and therefore finds a ready market wherever shipped.

ALEXANDRA MINE.

This mine belongs to Messrs. Dunsmuir & Sons, and is about one mile south of the Southfield mine, of the Nanaimo Colliery, and only a few yards from the

Esquimalt and Nanaimo Railway. There has not been any work done here dur-ing the past year, but the company renewed operations at the beginning of the year, and it is hoped there will be a good account of this mine at the close of 1893.

TUMBO ISLAND COAL MINING COMPANY.

This Company having made considerable exploring and boring on this Island are continuing to energetically prospect their seam.

UNION COLLIERY.

The Union Coal Mines are situated near Comox, about 60 miles from Nana-imo, the principal owners being the Dunsmuirs. There are four shafts and tun-nels in operation. No. 1 and No. 2 tunnels being adit levels, no machinery is required. The mode of working is on the longwall system. These levels are now in the 1700 forth No. 1 1000 forth in: No. 1, 700 feet; No. 2, 1200 feet. In connection with the colliery there are 13 miles of railway. Coal from these

mines is shipped to San Francisco.

A steam sawmill with a daily capacity of 20,000 feet is run in connection with F. D. Little is general manager of the mines. the colliery,



Saddlery & Harness Manufacturer, HORSE CLOTHING, TURF GOODS, ETC.

TRUNKS AND VALISES.

Repairing Neatly and Promptly Done. Commercial Travellers' Sample Cases a Specialty. Special attention given to mail orders. Note address. Sold Agents in British Columbia for Myers & Co's Horse Ointment. D. WILSON, 137 Cordova Street,

P. O. Box 384.

P. O. BOX 316.

VANCOUVER, B. O. **TELEPHONE 74.**

BAKER & LEESON.

GENERAL COMMISSION MERCHANTS.

AND WHOLESALE DEALERS IN

Grain, Butter, Cheese, Eggs, Poultry & Green Fruits CONSIGNMENTS SOLICITED.

121 and 123 Water Street. VANCOUVER, B. C. Agents for Bateman & Co.'s Celebrated Biscuits and Confectionery.

M. BUXTON J. dc – CO..

o-NOTARIES PUBLIC,----o

MINING, FINANCIAL AND REAL ESTATE AGENTS GRANVILLE ST., VANCOUVER, B. C.



Lithographing and Engraving, Book & Job Printing, Salmon and Fruit Label Printing

In every style of the art are executed on THE COLONIST Presses at fair prices. The best of material, he most capable workmen and careful attention to work has earned for the product of THE COLON-

IST Presses a provincial reputation.

THE COLONIST PRINTING & PUBLISHING COMPANY, LD.

VICTORIA, B. C.

Weekly Times.

The Weekly edition of the TIMES is a 16-page paper; containing all the news of the week, general, provincial and city. It is the only independent political paper in British Columbia, and has a very large circulation within the Province.

Su¹ cription, S2 per annum in advance ; postage in addition to foreign countries. Address,

THE TIMES P. & P. CO, Victoria, B. C.

LANGLEY & CO.,

Wholesale and Retail Druggists,

21 & 23 YATES STREET,

Victoria, B.C.

CHAS. McDONOUGH, WHOLESALE AND RETAIL MERCHANT, FRONT STREET, NEW WESTMINSTER.

CHOICE GROCERIES & PROVISIONS.

Dry Goods and General Furnishings, Flour, Feed, Grain and Vegetables.

Fresh Eggs and Butter a Specialty.

Gold Yield from '58 to '92 i	
1858 (6 months)	.\$ 520,353
1859	1,615,072
1860	. 2,228,543
1861	
1862-3	. 4,246,266
1864	3,735,850
1865	3,491,205
1866	
1867	
1869	
1869	1,774,978
1870	
1871	
1872	
1873	
1874	
1875	
1876	
1877	
1878	
1879	
1880	
1881	
1882	
1884	
1885	
1886	
1887	00.0 800
1888	
1889	
1890	
1891	
1892	
Total	. 853,512.652

Vield of Gold from Districts, 1892. CARIBOO,-23,500 Quesnellemouth..... 52,400Keithly Creek..... 10,000 | Cedar. Additional 28,950 CASSIAR..... 29,700 EAST KOOTENAY 39,763 LILLOOET..... Minor Districts..... 97,112

Total.... \$399,525 Number of Gold Miping Companies Working in B. C. in 1892. Cariboo......159 Kootenay...... 34 | Heal.

farming.

Although the general surface of British Columbia is rugged and mountainous, there are thousands of acres of valley land, as fertile and productive as any the sun shines upon in its daily round. This land is of three classes-the alluvial bottoms lying along the water courses; the more level portions of the uplands of the islands and coast, and the mountain districts of the interior, now covered with timber, but possessing excellent soil and yielding largely when cleared and cultivated; the treeless benches and tablelands of the interior, which are highly productive when watered by irrigation. These embrace a total of not less than ten thounand square miles of arable soil, so diverse in character, climatic condi-tions and location, as to be suitable for the production of every fruit, cereal, vegetable, tree, plant and flower known to the temperate zone.

General Farming Districts.

General farming, the raising of grain, roots and vegetables, dairying and stockkeeping is carried on in the following districts: Agassiz. Alberni. Ashcroft. Big Bar Creek. Burrard Inlet. Blue Springs. Beaver Point. Beaver Creek. Brownsville. Chemainus. Chilliwhack. Coutlee. Cloverdale. Clayton. Duncans Dog Creek. Elgin. Empire Valley. East Sooke. French Creek. Grande Prairie. Golden. Genoa. Huntingdon. Ladner's Landing. Vernon. 477 Moodyville.

Nicola Lake. Nakusp. Northfield. Okanagan. Port Haney. Parksville. Plumper Pass Port Kells. Robson. Rockford. Seymour Creek Val. & Čapilano Val. near Shopland. Silverdale. Steveston. Squamish. Sandwick. Salmon Arm. Sidney. Sumas. Sooke. Sicamous. Surrey Centre. Shortreed. Salt Spring Island. St. Eugene Mission. Tappen Siding. Terra Rosa. Turgoose.

Lulu Island. Mission City.	Westham Island. Webster's Corners. Westholme. Young. be heard from, and he to time.	Asho Alka Big Buri Bluc Bro
Yield of Far	m Products.	Chil
Wheat 30 to		Cou
Oats 50 "	75 do do	Clov
Potatoes 150 "	200 do do	Clin
Turnips 20 "	30 tons do	Chil
Hay 2 "		Ceda
Hops1200 "		Dog
	rn from \$250 to \$300	Duc
per acro.	III IIOII 0200 10 0000	East
per acro.		Fran

Stock Raising.

There is one branch of farming peculiar to the grass ranges of the interior, where excellent facilities are afforded for its prosecution. The rolling hill-sides of the easter.. slope of Coast range, and the many similar table lands found throughout this elevated region, are clothed with a natural grass of the most nutritious This, the famous "bunch qualities. grass" of the stock-raiser, provides a better feed than any pasture known. Unfortunately, in those districts which have been longest occupied, this invaluable grass has been in many places destroyed -eaten out by overstocking. Where this has taken place it has been generally superseded by the sage bush, which although a tolerably good food, does not compare with the grass. Bunch grass is not found much to the north of latitude 53°, where it yields to red top, blue joint and other vatural grasses. There are, however, excellent facilities for stock-There are, raising even so far north, for these grasses make good fodder, and grow to a height which makes it profitable to cut them for winter feed.

Stock-raising is pre-eminently the farming of the rich man. It cannot be engaged in successfully without considerable capital, and though the profits are large the risks are usually greater than those undertaken by the small farmer. Yet in none of its forms can farming be regarded as a risky occupation in this province. There are, of course, the vicissitudes of the seasons to expect, as elsewhere, but it is questionable whether any other country could be pointed out having greater immunity from the terrors of the farmer—drought, storm, and destructive pests.

Stock Raisi	ng Districts.
Ashcroft.	Lower Nicola.
Alkali Lake.	Lac La Hache.
Big Bar Creek.	Lund.
Burrard Inlet.	Mission.
Blue Springs.	Nicola Lake.
Brownsville.	McPhersons.
Chilliwhack.	Otter Point.
Coutlee.	Okanagan.
Clover Valley.	Penticton.
Clinton.	Pender Island.
Chilcoten.	Parksville.
Cedar.	Plumper Pass.
Dog Creek.	Rockford.
Duck & Pringle.	Savonas
East Sooke.	Sal.10n Arm.
French Creek.	Shopland.
Fairmount Springs.	
Graude Prairie.	St. Elmo.
Golden.	Survey Centre.
Genoa.	Sal Spring Island.
Galena.	St. Zugene Mission.
Hornby Island.	Tappen Siding.
Hatezic.	Turgoose.
Huntingdon.	Vernon.
Kamloops.	Westholme.
Kettle River.	Young.

Dairying Districts.

Dairying is a special feature of the fol-

lowing districts :	
Blue Springs.	Port Hammond.
Beaver Creek.	Port Haney.
Chilliwack.	Riverside.
Cloverdale.	Robson.
Clayton.	Shopland.
Hatezic.	Steveston.
Ladner's Landing.	Sandwick.
Lulu Island.	Salmon Arın.
Lac La Hache.	Sumas.
North Bend.	St. Elmo.
McPhersons.	Surrey Centre.
Okanagan	•

Fruit Growing.

Not only is the richness of the soil of British Columbia an important factor in its admirable adaptability for fruit culture, but its greatest advantage lies in the humidity of the atmosphere and the mildness of the climate, modified and tempered as it is by the Japan currents, so that even on the seemingly poorest and lightest soil fruits grow and yield the most magnificent returns.

Here, where the land is directly affected by the sea breezes, where the atmosphere is humid and the climate genial, grapes can be raised in great abundance, such early and hardy varieties as the Warden, Moore, Concord, Brighton, Del-

aware and Niagara being especially re- | B. C. HORTICULTURAL SOCIETY & commended. Peaches, prunes, apricots, filberts and, in fact, any fruit grown in the temperate zones attain here their very highest perfection, and some of the finest specimens exhibited at eastern fairs have been the production of this section of Canada.

Fruit of	British Col	umbia.
Apples.	Grapes.	Peaches.
Apricots.	Nectarines.	Pears.
Cherries.	Plumbs.	Prunes.
Gooseberries	Red Currants	Black Caps
Strawberries	White "	Cherries
Blue Berries	Black "	Quince
Raspberries	Crab Apples	Prunes
Hops yield f	rom 1200° to 1	2000 lbs. per
acre, and are o	of the finest qu	ality.

Fruit Growing Bistricts.

This industry is largely on the increase, the soil and climate being specially adapted in many parts of the Province to fruit growing. Fruit growing is now carried on successfully in the following districts:

Alberni.	Mount Pleasant.
Agassiz.	North Bend.
Asheroft Station.	Nicola Lake.
Big Bar Creek.	Northfield.
Blue Springs.	Otter Point.
Beaver Creek.	Okanagan.
Chilliwhack.	Penny's station, CPR.
Clayton.	Port Haney.
Cedar.	Port Moody.
Cache Creek.	Penticton.
Cariboo.	Port Hammond.
Cowichan.	Port Kells.
Delta.	Riverside.
Duck & Pringle.	Robson.
Elgin.	Somenos.
Empire Valley.	St. Mary's Mission.
East Sooke.	Saanich.
Golden.	Spallmacheen.
Genoa.	Shopland.
Hornby Island.	Steveston.
Hatizic.	Salmon Arm.
Howe Sound.	Sumas.
Huntingdon.	Sicamous.
Hope.	St. Elmo.
Heal.	Surrey Centre.
Johnson's Landing	
Kamloops	Salt Spring Island.
Ladner's Landing.	Tranquille.
Lower Nicola.	Turgoose.
Loch Enoch.	Victoria.
Lillooet.	Vernon.
Lund.	Westholme.
Matsqui.	Young.
Mission City.Yale.	

2

FRUIT GROWERS ASSOCIATION.

V an couver.-President, W. J. Har-ris. 1st Vice-President, T. Cunning-ham. 2nd Vice-President, N. Butchart. Secretary-Treasurer, A. H. B. Macgowan.

AGRICULTURAL ASSOCIATIONS.

- B. C. Agricultural Association, Victoria.-President, W. H. Ellis. Treasurer, G. A. McTavish. Secretary, W. H. Bambridge.
- Vancouver Association. --President, W. T. Salsbury. Vice-Presi-dent, H. F. Ceperley. Secretary, A. H. B. Magown.
- Chilliwhack Association. -President, G. W. Gillanders. Treasurer, S. Willard. Secretary, G. W. Chadsev.

Land Regulations.

Any person, being the head of a family, a widow or single man over 18 years of age, being a British subject, or alien pur-posing to become a British subject, can pre-empt 160 acres at \$1.00 per acre; but no Crown grant can issue until the preemptor or his family shall have bona-fide occupied the pre-emption not less than two years; and further, in the case of an alien, until he has become a British subject. Two months leave of absence under the Land Act, and an additional four months for sufficient cause, when applied for to the Chief Commissioner, can be had in each year till Crown grant is obtained. A certificate of improvement, showing that the claim has been improv ed to the extent of \$2.50 per acre, is necessary before Crown grant can be issued.

Timber and hay lands can be leased from the government, the former for not more than twenty-one and the latter for not more than five years. Timber lands pay a yearly rental of ten cents per acre, and a royalty of 50 cents per 1,000 feet on all logs cut. Leases of land for other purposes may also be granted by the Lieutenant-Governor-in-Council.

British Columbia Timber.

PRINCIPAL TREES.

Alder.	Hemlock.
Arbutus.	Maple.
Birch.	Oak.
Cedar.	Pine, White.
Crab Apple.	Spruce.
Cypress, Yellow.	White Thorn.
Fir, Red.	Yew.

QUALITIES OF A FEW VARIETIES.

- Douglas Spruce.-Good for lumbor, planks, framing, bridging, ties, masts and spars.
- Western Hemlock.--Of great height, makes good lumber, bark for tanging.
- Englemann Spruce. Tall, straight, good wood and durable.
- Menzies Spruce.—A very large tree, wood white, and used for general purposes.
- Balsam Spruce.-Building, etc.
- White and Red Pine. Also used for building and general purposes.
- Black Pine .- Only for rough work.
- Western Cedar. —Valuable for shingles. Is very durable.
- Yellow Cedar.—Fine grained, used in boat building, etc.
- Western Larch (Tamarac). A large tree—strong durable wood.

TIMBER LICENSES.

Unlicensed persons, except for farm or mining purposes, etc., are not permitted to cut trees on Crown lands. A timber license may be granted for 1000 acres for four years on payment of \$10 annually, and 15 cents for each tree (except hemlock) felled, payable half-yearly. No person can hold more than one license at the same time, and it is not transferable. Mill-owners cannot saw logs taken from Crown lands(in which are included lands heased at less than 10 cents an acre) until the timber dues of 20 cents per thousand feet, board measure, are paid.

Any person desirous of obtaining a special timber license, shall comply with the following provicions :--

(a.) He shall first stake out the land sought to be included in such special license in the manner prescribed by the law relating to the purchase of land from the Crown:

(b.) He shall, after making the application for the special license, publish for a period of thirty days in the British Columbia Gazette, and in any newspaper circulating in the district in which the lands lie, notice of his application for such license, and shall in such notice give the best description of the land applied for, specifying metes and bounds and such further particulars, if any, as may be required by the Chief Commissioner.

A special timber license is not granted for a larger area than 1,000 acres of land, or for a longer period than one year. The license is not transferable, and may be surrendered at any time. No person is entitled to more than one special license at the same time. The licensee is required to pay to the Chief Commissioner, for the use of Her Mrjesty, the sum of \$50.00 for said license; payment to be made upon the granting of the license.

Leases of surveyed unpre-empted Crown timber lands may be obtained for a period not to exceed 21 years, to sny person, persons, or corporation duly authorized in that behalf, for the purpose of cutting spars, timber, or lumber, and actually engaged in those pursuits, who have tendered the highest cash bonus, subject to the payment of an annual rental of 10 cents per acre, and of a royalty of 50 cents per thousand feet on the scaled measurement of the logs cut on the leas-ed premises. The lease shall contain provisions binding the lessee to erect in such part of the Province, as may be approved by the Chief Commissioner of Lands and Works, a lumber mill appurtenant to the limit, and capable of cutting not less than one thousand feet of lumber in inch boards per day of twelve hours for each and every four hundred acres of land included in such lease; and any such lease is subject to any general stipulations which the Lieutenant-Governor-in-Council may see fit to impose. Any tender which may be made by any person who is not the owner of the properly equipped saw mill in some part of the Province appurtenant to the limit desired, will not be considered unless accompanied by a certified cheque equal to 10 cents per acre for each and every acre contained in the limit tendered for, as a guarantee for the erection of a suitable mill within two years.

The Climate.

The climate of the Pacific Province is spoken of by all who visit this coast as one of its great attractions, it can have a with surplise the provident to depress fail to please since there are several clim, weather here does not tend to depress ates to chose from. The person who the spirits as it does in England. The one of its great attaactions; it can hard! at the sight of ice, can find ample space for enterprise or temptation to idleness in a land that might have suggested "The Lotos Eaters." On reaching Vaucouver Island or the coast line of the mainland, like them, he need "no longer roam," for there he will find a climate such as he desires.

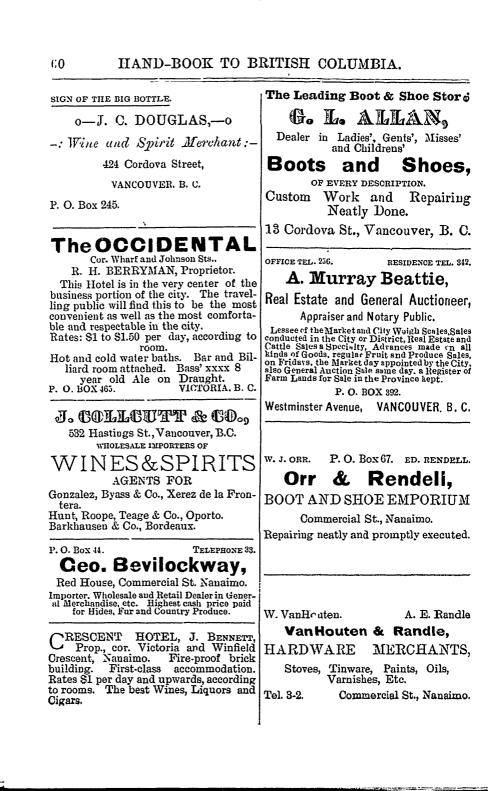
"What strikes an Englishman most about the climate is its serenity, the ab-1

sence of the biting east winds, and the less need than in England of an umbrella during the spring, summer, and the prolonged autumn. He notices, also, invigorating quality of the climate remains throughout the year.

"The cool nights in Vancouver Island, and in all parts of the Province, freshens the heat-worn, denizens of California and the Atlantic States. Such visitors linger before leaving the Province, and long to return."

INDUSTRIES OF BRITISH CCLUMBIA.

•	
A g a s s i zSaw and shingle mill.	French Creek.—Making dog fish
A l b e r n i.—Paper mill and saw mill.	oil.
Ashcroft. – Flour mill, carriage works.	Fairmount SpringsSaw mill.
Alert BaySaw mill.	Fort Simpson.—Saw mills.
BeaverTwo saw mills.	Goldstream.—Saw mill.
Big Bar CreekTwo flour mills,	GoldenTwo saw mill and smelter.
one saw mill.	GenoaSaw mill.
Burrard Inlet.—Saw mill, sash and door factory and shingle mill.	HornbyIsland.—Saw and shingle mill.
Balfour.—Three saw mills and one smelter.	HuntingdonSaw and planing mill.
Blue SpringsSaw mill.	KamloopsCarriage works, saw
Beaver PointTwo saw mills.	mill, tannery and soda water works.
Beaver CroekSawmill.	Kettle River.—Flour mill.
Chemainus.—Saw mill.	Ladner's Landing.—Oil factory
Chilliwhack Three saw mills,	and saw mill.
carriage works, flour mill, brick yard,	Lower Nicola.—Flcur and saw
fruit cannery and cheese factory.	mill.
Coutlee.—Two flour mills, two small saw mills.	L i l l o o e tFlour and saw mill.
	Mission CitySash and door
Clover ValleyLogging.	factory.
Chilcoten.—Saw mill and two flour	Mount PleasantLager beer
mills.	brewery, nail and bolt factory and tan-
Cobble Hill.—Lime kilus.	nery, soda water factory.
D u n c a n s.—Carriage works, saw mill and pump factory.	New Westminster 6 boat builders, 1 book bindery, 1 box factory,
Dog CreekSaw and flour mill.	2 iron works, 1 brick yard, 5 carriage works, 1 cigar factory, 3 cornice works,
Esquimalt.—Dry dock and ship re- pairing.	3 foundries and machine shops, 2 fur- niture factories, 1 galvanized sheet iron
Empire ValleySaw and flour mill.	works, 1 marble works, 3 lumber mills, 3 shingle mills, 1 woolen mill, 2 planing
EnderlyFlour mill.	mills, 2 sash and door factories, 1 soda
	water factory, 1 taonery.



- N a n a i m o.--2 boat builders, 1 boot and shoe factory, 1 brick yard, 1 candy riage factories, 1 cigar factory, 1 clothing manufactory, 1 cornice factory, 3 foundries and machine shops, 1 fruit factory, 2 carriage works, 1 cigar factory, 3 coal mines, 2 foundries and macannery, 2 furniture factories, 2 iron chine shops, 1 iron works, 1 marble works, 1 marble works, 11 lumber mills. works, 1 Lumber mill, 1 shingle mill, 1 4 shingle mills, 1 sail loft, 6 sash and door factories, 3 soap factories, 1 soda pottery, 1 sash and door factory, 1 soap factory, 2 soda water factories, 1 tau-nery, 2 brewries. water factory, 1 sugar refinery. Wellington.---Coalmines, saw mill. Nicola Lake .-- Roller flour mills, Young.--Sawmill. shingle, planing and saw mills. Northfield .--- Powder and dynamite factory. The Fish of British Columbia. New Denver.—Two saw mills. FOOD FISH. Pilot Bay. -- Extensive smelter works, 1 brick yard. 1 Halibut, $2 \text{ Red Bass (2 kinds), } \operatorname{commonly called}$ Port Haney.--Large brick yards. 3 Black Bass, Rivers Inlet .-- Saw mill. Rock Cod 4 Cod, Riverside.-Sash, door and blind 5 Cod (2 kinds), 6 Cod-kelp Trout, factory. Revelstoke .-- Lumber mills, smelt-7 Black Cod, er, and 1 brewery. 8 Whiting Rockford.--Saw mill. 9 Tom Cod, 10 Hake. Silverdale.--Saw and planing mill. 11 Flounders (3 kinds). S a n d w 1 c k.--Saw and planing mill. 12 Herring, Sidney.-Saw mill. 13 Oolachan S u m a s.--Saw mill. 14 Smelts (2 kinds), 15 Anchovy, Sook e.--Saw mill. 16 Capelin, Shortreed.-Saw mill. 17 Shad, St. Eugene Mission .-- Saw 18 Skate (2 kinds), and flour mill. 19 Salmon (5 kinds), Tappen Siding.-Sawmill. 20 Trout (2 kinds), Vernon.-Brewery, brick yard, saw 21 Sturgeon, 22 Prawns, mill, jam and fruit canning factory. 23 Crabs (2 species), Victoria .-- Coffee and spice mills, 24 Lobsters (small burrowing kind of no 15 boat builders, boot and shoe factory, econonic value), 2 box factories, brass foundry, 5 brew-25 Clam (3 kinds), eries, 5 brick yards, brush factory, 5 26 Cockle, candy factories, 11 carriage factories, 8 cigar factories, 2 clothing manufactor-27 Whelk (3 kinds), 28 Oysters (3 kinds), ies, 1 cooperage, 2 cornice factories, 2 29 Mussels. engine and boiler works, 4 foundries and machine shops, 2 furniture factor-ies, 1 jam factory, 4 marble works, 9 lumber mills, 2 flour mills, 1 shingle OIL-PRODUCING FISH. Dog-fish, Tope Shark, mill, 1 planing mill, 1 pottery, 1 powder 3 Rabbit-fish, factory, 6 printing offices, 2 sail lofts, 5 4 Basking Shark, 5 Whale (2 kinds), sash and door factories, 2 soap factories, 3 soda water factories, 1 tannery, 1 vinegar factory, 2 book binderies, 1 fruit cannery, 1 match factory. 6 porpoise. 7 Seal (2 kinds), 8 Sea Lion, Vancouver.--5 boat builders, 2 boil-9 Sea Otter,
- v a n c o u v e r.-- boat builders, 2 boiler works, 2 book binderies, 3 breweries, 2 brick yards, 2 candy factories, 4 car-
- 10 Lutra Canadensis, or Land Otter.

SALMON PACK. NAAS RIVER. CASES. Federation Brand Salmon Canning Co., LimitedR. Draney. Victoria Packing Co....Findlay, D. & B. Waunuck Packing Co..R. P. Rithet & Co. 1877. 67,387 1878. 113,601 1879.....61,093 1880......61,849 Rivers Inlet Canning Co. . Findlay, D. & B. Alert Bay Canning Co.....T. Earle Price's Preserving and Canning Co., Gardner's Inlet. 1884.....141,242 SALMON PACK, 1892. Pack by Canneries. FRASER RIVER. Cases. Ewen & Co..... 7.800 Bon Accord Fishery Co..... 7,960 Anglo-British Columbia Pkg Co. . 31,917 British Columbia Canning Co.... 1,758 Victoria Canning Co..... 14,313 Richmond Canning Co..... 3,483 British Columbia Canneries and SKEENA RIVER. Cauning Companies. British Columbia Canning Co.... 11,680 FRASER RIVER. Agents. B.C. Packing Co. . Bell-Irving & Patterson Bon Accord Fishing Co...R. Ward & Co. Skeena Packing Co..... 11,073 Anglo-British Columbia Can'g Co. 22,500 Bon Accord Fishing Co. No. 2 Ewen & Co..... Royal Canadian Packing Co..... 11.325 Laidlaw & Co.....R. P. Rithet & Co. ALERT BAY. Delta Canning Co.... Alert Bay Canning Co..... 3,598 ** Harlock Packing Co.. English Canning Co..... NAAS RIVER. Canadian Pacific Pkg Co...R. Ward & Co. A. J. McLellan..... 11,000 British Columbia Canning Co.... Victoria Canning Co..... 7,022 Hunt & Costello......Dalby & Claxton Wilson & Co.....Turner, Beeton & Co. 7,412 RIVERS INDET. Short & Co. British Columbia Canning Co... 10,248 Lulu Island Canning Co. Wannuck Packing Co. 4.8/8 Terra Nova Canning Co. Beaver Canning Co...J. H. Todd & Son LOWE INLET. Lowe Inlet Packing Co..... 8,161 Phœnix Pkg Co. . Bell-Irving & Patterson GARDNER'S INLET. C. G. Hobson & Co. é • Price's Packing Co..... 6,156 Duncan Batchelor & Co. " " Wellington Pkg Co....R. P. Rithet & Co. " " British Am. Pkg Co....Bell-Irving & P. Dawson & Buttermeir. .. Brunswick Can. Pack by Districts. SKEENA RIVER. 1892 1891 1890 British Am. Pkg Co....Bell-Irving & P. R. Cunningham.....R. P. Rithet & Co. North Pacific Pkg Co...Dalby & Claxton Fraser River... 80,215 178,954 241,889 Skeena River. . 89,780 Naas River.... 25,434 78,135 90,995 10 323 23,906 34,924 32,961Rivers Inlet.... 15,126 8,031 6.087 3,719 3,876 9 627

Alert Bay.....

3,598

Total 228.470 314.893

650

7.280

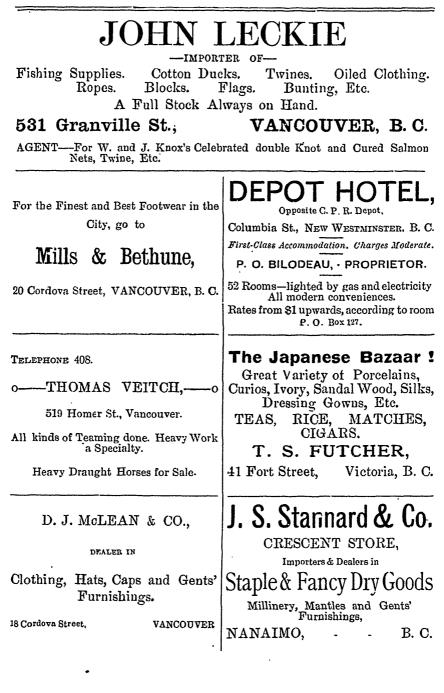
409.464

Standard Pkg Co....R. P. Rithet & Co. Balmoral Can'g Co..Turner. Beeton & Co. Balmoral Can'g Co. . Turner, Beeton & Co. Lowe Inlet.... 8,161 Royal Canadian......Dalby & Claxton Gardner's Inlet 6,156 Richmond Pkg Co....J. H. Todd & Son Bute Inlet.....

B.C. Fishing Co...... Findlay, Durham & Brodie Inverness Can'g Co.. Turner, Beeton & Co.

62

YEAR.



Salmon Shipments in Detail.	CLASSIFICATION.
$\begin{array}{c ccccccccccccccccccccccccccccccccccc$	Graded Schools
Total228,470 314,893 409,44 Salmon Fleet, Scason 1892.	\$160,627 80
Sailed Martha Fisher Oct. 18	as above\$160,627 80 Less refund from city districts\$4,441 85 126,185 95
Seal Hunting. Sealing Fleet of 189149 vessels- townage 3,342 tons, 16 canoes, 384 boat	COMPARATIVE STATEMENT. 1872. 1882. 1892. Number of schools 14 48 149 Pupils enrolled412 2,653 10,773 Teachers employed 16 62 228

Ś tonnage 3,842 tons, 16 canoes, 384 boats, 696 whites, 356 Indians. Average per pupil—1872, \$11,575.12; \$49,268.63; 1892, \$160,627.80. Average per pupil—1872,\$57.20;

CATCH.

Lower Ccast 4,127	Skins
Upper Coast17,443	••
Behring Sea	
Indian canoes 1,549	*
Catch off Kurile Islands 399	"

52,365

Sealing Fleet of 1892:--Victoria---64 vessels, tonnage 4,465 tons, 244 canoes, 275 boats, 957 whites, 488 Indians.

Sealing Fleet of 1892:--Vancouver--6 vessels, tonnage 274 tons, crews 111 men.

Education in British Columbia.

STATISTICS FOR 1892.

Total number of pupils enrolled..10,773 Total number of teachers employed Number of schools in operation ... 149

TRADE AND SHIPPING.

\$36,26; 1892, 25,79.

1882,

The report of the British Columbia Board of Trade for 1892 says:-"The short pack of salmon, followed by excepclosing of sealing in Behring Sea in the middle of the hunting season of 1891; the collapse of the South American lumber markets, and the slackness of the California coal trade, have all combined to injuriously affect the trade of the year under review. However, notwithstanding such adverse conditions it is satisfactory to find that the Customs returns for the Province exceed those of the previous year, which were the most favorable on record."

Reference to the export and import returns will show the steady and satisfactory growth of trade in the Province.

64

PAGE MISSING

PAGE MISSING

CloverdaleI.O.O.F., A.O.U.W.,	
I.O.G.T.	Vernon.—I.O.O.F., A.O.U.W., I.O.G.T.
C e d a r.—Agricultural Society.	Wellington.—I.O.O.F., I.O.G.T., A. O.F.
Duncans.—I.O.O.F.	YoungOrangemen, Agricultural So-
EsquimaltBlue Ribbon Club.	ciety.
H a t i z i cMesonic, I.O.G.T., I.O.O.F.	Secretaries of Societies will please notify
H e a l.—Canadian Order of Odd-Fellows.	us of any omissions in above.
K a m l o o p s.—Masonic, Odd-Fellows, Forresters.	
Ladner's LandingOdd-Fel-	The Indians of British Columbia.
lows, United Workmen, Orangemen.	
Mission CityMasonic, I.O.G.T., Forresters.	POPULATION BY AGENCIES. Cowichan Agency
Mount PleasantOdd-Fellows,	West Coast do 2864
Foresters, K. of P., United Workmen.	Kwawkwelth do 1732
N a n a i m oMasonic, Templars of Temperance, I.O.G.T., K. of P., A.O.F.,	Dower Fraser do
I.O.O.F., U.A.O.D., Sons of England,	Kamloops do 2401
Miners' Protective Association, United	Okanagon do 878
Workmen, Knights of Labor, C.O.O.F.,	Kootenay do 696 N. W. Coast do 4001
American Legion of Honor.	Babine and Upper Skeena River
New Westminster.—I.O.O.F., C.O.O.F., I.O.R., Royal Templars, For-	Agency
esters, K. of P., C.O.F., Masonic.	Total 23406
Nakus p.—Masonic.	COMPARATIVE STATEMENT OF INDIAN
N or th field.—I.O.G.T., K. of P., M. & M.L., K. of L., C.O.O.F. M.U., A.O. of Druids.	INDUSTRIES. Value of
Port Haney.—Masonic, Odd-Fel-	Indians. Industries.
lows, Temperance Society.	British Columbia23,406 \$684,995 Manitoba & N.W.T24,210 240,233
	Ontario 1,708 176,783
r ar k s v 111 e Band of Hope.	
Parksville.—Band of Hope. Port Kells.—I.O.G.T.	Quebec 6,638 166,507
-	Quebec 6,638 166,507 New Brunswick 1,531 23,210
Port KellsI.O.G.T.	Quebec 6,638 166,507
Port Kells.—I.O.G.T. Revelstoke.—Masonic, I.O.G.T. Steveston.— Odd-Fellows, Good Templars. Sandwick.—K. of P., United Work-	Quebec 6,638 166,507 New Brunswick 1,531 23,210 Nova Scotia 2,076 31,717 P. E. Island 314 6,400 AVERAGE OF ABOVE PER INDIAN. 314
Port Kells.—I.O.G.T. Revelstoke.—Masonic, I.O.G.T. Steveston.— Odd-Fellows, Good Templars. Sandwick.—K. of P., United Work- men, Good Templars.	Quebec 6,638 166,507 New Brunswick 1,531 23,210 Nova Scotia 2,076 31,717 P. E. Island 314 6,400 AVERAGE OF ABOVE PER INDIAN. British Columbia \$ 29 27
Port KellsI.O.G.T. RevelstokeMasonic, I.O.G.T. Steveston Odd-Fellows, Good Templars. SandwickK. of P., United Work- men, Good Templars. Sum asI.O.G.T. Surrey Centre Odd-Fellows,	Quebec 6,638 166,507 New Brunswick 1,531 23,210 Nova Scotia 2,076 31,717 P. E. Island 314 6,400 AVERAGE OF ABOVE PER INDIAN. British Columbia \$ 29 27 Manitoba and N. W. Territories 9 90 Ontario
Port Kells.—I.O.G.T. Revelstoke.—Masonic, I.O.G.T. Steveston.— Odd-Fellows, Good Templars. Sandwick.—K. of P., United Work- men, Good Templars.	Quebec 6,638 166,507 New Brunswick 1,531 23,210 Nova Scotia 2,076 31,717 P. E. Island 314 6,400 AVERAGE OF ABOVE PER INDIAN. British Columbia \$ 29 27 Manitoba and N. W. Territories. 9 90 Ontario 109 50 Quebec 25 08 90 90
 Port KellsI.O.G.T. RevelstokeMasonic, I.O.G.T. Steveston Odd-Fellows, Good Templars. SandwickK. of P., United Workmen, Good Templars. SumasI.O.G.T. Surrey Centre Odd-Fellows, Orangemen, Good Templars. ShortreedI.O.G.T., C.O.O.F. 	Quebec 6,638 166,507 New Brunswick 1,531 23,210 Nova Scotia 2,076 31,717 P. E. Island 314 6,400 AVERAGE OF ABOVE PER INDIAN. British Columbia \$ 29 27 Manitoba and N. W. Territories 9 90 \$ 00 Quebec 25 08 New Brunswick 15 16
 Port KellsI.O.G.T. RevelstokeMasonic, I.O.G.T. Steveston Odd-Fellows, Good Templars. SandwickK. of P., United Workmen, Good Templars. SumasI.O.G.T. Surrey Centre Odd-Fellows, Orangemen, Good Templars. 	Quebec 6,638 166,507 New Brunswick 1,531 23,210 Nova Scotia 2,076 31,717 P. E. Island 314 6,400 AVERAGE OF ABOVE PER INDIAN. British Columbia \$ 29 27 Manitoba and N. W. Territories. 9 90 Ontario 109 50 New Brunswick 15 16 Nova Scotia 15 28 P. E. Island 20 38
 Port KellsI.O.G.T. RevelstokeMasonic, I.O.G.T. Steveston Odd-Fellows, Good Templars. SandwickK. of P., United Workmen, Good Templars. Sum asI.O.G.T. Surrey Centre Odd-Fellows, Orangemen, Good Templars. ShortreedI.O.G.T., C.O.O.F. Terra RosaGood Templars, W. C.T.U. TurgooseNorth and South Saan- 	Quebec6,638166,507New Brunswick1,53123,210Nova Scotia2,07631,717P. E. Island3146,400AVERAGE OF ABOVE PER INDIAN.British Columbia\$ 29 27Manitoba and N. W. Territories9 90Ontario109 50Quebec25 08New Brunswick15 16Nova Scotia109 50It will thus be seen that the value ofthe industries appertaining to the In-
 Port KellsI.O.G.T. RevelstokeMasonic, I.O.G.T. Steveston Odd-Fellows, Good Templars. SandwickK. of P., United Workmen, Good Templars. Sum asI.O.G.T. Surrey Centre Odd-Fellows, Orangemen, Good Templars. ShortreedI.O.G.T., C.O.O.F. Terra RosaGood Templars, W. C.T.U. TurgooseNorth and South Saannich Agricultural Society, L.O.L. VancouverOrangemen, K. of P., 	Quebec6,638166,507New Brunswick1,53123,210Nova Scotia2,07631,717P. E. Island3146,400AVERAGE OF ABOVE PER INDIAN.British Columbia\$ 29 27Manitoba and N. W. Territories9 90Ontario109 50Quebec25 08New Brunswick15 16Nova Scotia15 28P. E. Island20 38It will thus be seen that the value ofthe industries appertaining to the In-dians of British Columbia exceeds thatof all the other provinces and territories
 Port KellsI.O.G.T. RevelstokeMasonic, I.O.G.T. StevestonOdd-Fellows, Good Templars. SandwickK. of P., United Workmen, Good Templars. SumasI.O.G.T. Surrey CentreOdd-Fellows, Orangemen, Good Templars. ShortreedI.O.G.T., C.O.O.F. Terra RosaGood Templars, W. C.T.U. TurgooseNorth and South Saannich Agricultural Society, L.O.L. VancouverOrangemen, K. of P., I.O.O.F. Masonic. VictoriaB. C. Pioneer Society, St. 	Quebec6,638166,507New Brunswick1,53123,210Nova Scotia2,07631,717P. E. Island3146,400AVERAGE OF ABOVE PER INDIAN.British Columbia\$ 29 27Manitoba and N. W. Territories9 90Ontario109 50Quebec25 08New Brunswick15 16Nova Scotia15 20 38It will thus be seen that the value ofthe industries appertaining to the In-dians of British Columbia exceeds thatof all the other provinces and territoriesof the Dominion combined, and theaverage per Indian is next to Ontaric
 Port KellsI.O.G.T. RevelstokeMasonic, I.O.G.T. Steveston Odd-Fellows, Good Templars. SandwickK. of P., United Workmen, Good Templars. SumasI.O.G.T. Surrey Centre Odd-Fellows, Orangemen, Good Templars. ShortreedI.O.G.T., C.O.O.F. Terra RosaGood Templars, W. C.T.U. TurgooseNorth and South Saannich Agricultural Society, L.O.L. VancouverOrangemen, K. of P., I.O.O.F., Masonic. VictoriaB.C. Pioneer Society, St. Georges, Sons of Erin, C.O.O.F., C.O. 	Quebec6,638166,507New Brunswick1,53123,210Nova Scotia2,07631,717P. E. Island3146,400AVERAGE OF ABOVE PER INDIAN.British Columbia\$ 29 27Manitoba and N. W. Territories9 90Ontario109 50Quebec25 08New Brunswick15 16Nova Scotia15 26P. E. Island20 38It will thus be seen that the value ofthe industries appertaining to the In-dians of British Columbia exceeds thatof all the other provinces and territories
 Port KellsI.O.G.T. RevelstokeMasonic, I.O.G.T. Steveston Odd-Fellows, Good Templars. SandwickK. of P., United Workmen, Good Templars. SumasI.O.G.T. Surrey Centre Odd-Fellows, Orangemen, Good Templars. ShortreedI.O.G.T., C.O.O.F. Terra RosaGood Templars, W. C.T.U. TurgooseNorth and South Saannich Agricultural Society, L.O.L. VancouverOrangemen, K. of P., I.O.O.F., Masonic. VictoriaB.C. Pioneer Society, St. Georges, Sons of Erin, C.O.O.F., C.O. 	Quebec6,638166,507New Brunswick1,53123,210Nova Scotia2,07631,717P. E. Island3146,400AVERAGE OF ABOVE PER INDIAN.British Columbia\$ 29 27Manitoba and N. W. Territories9 90Ontario109 50Quebec25 08New Brunswick15 16Nova Scotia20 38It will thus be seen that the value of the industries appertaining to the In- dians of British Columbia exceeds that of all the other provinces and territories of the Dominion combined, and the average per Indian is next to Ontario the largest.The Indian schools of British Columbia by the last returns to hand have 685
 Port KellsI.O.G.T. RevelstokeMasonic, I.O.G.T. Steveston Odd-Fellows, Good Templars. SandwickK. of P., United Workmen, Good Templars. SumasI.O.G.T. Surrey Centre Odd-Fellows, Orangemen, Good Templars. ShortreedI.O.G.T., C.O.O.F. Terra RosaGood Templars, W. C.T.U. TurgooseNorth and South Saannich Agricultural Society, L.O.L. VancouverOrangemen, K. of P., I.O.O.F., Masonic. VictoriaB.C. Pioneer Society, St. Georges, Sons of Erin, C.O.O.F., C.O. 	Quebec6,638166,507New Brunswick1,53123,210Nova Scotia2,07631,717P. E. Island3146,400AVERAGE OF ABOVE PER INDIAN.British Columbia\$ 29 27Manitoba and N. W. Territories9 90Ontario109 50Quebec25 08New Brunswick15 16Nova Scotia20 32It will thus be seen that the value ofthe industries appertaining to the In-dians of British Columbia exceeds thatof all the other provinces and territoriesof the Dominion combined, and theaverage per Indian is next to OntaricThe Indian schools of British Columbia

67

:

INDIAN AGENCIES.

A. W. Vowell, Superintendent, Victoria. P. O'Reilly, Indian Reserve Commissioner, Victoria.

H. Moffatt, Superintendent's assistant, Victoria.

W. H. Lomas, Agent, Cowichan.

H. Guillod. Agent, West Coast.

R. P. Pidcock, Agent, Kwawkewlth.

P. McTiernan, Agent, Fraser.

J. W. MacKay, Agent, Kamloops.

M. Phillips, Agent, Kootenay.

C. Todd, Agent, North West Coast.

W. L. Meason, Agent, Williams Lake.

R. E. Loring, Agent, Babine.

INDUSTRIAL INDIAN SCHOOLS.

Metlakahtla-Principal, J. R. Scott.

Kamloops-Principal, M. Hagan.

Kuper Island-Principal, Rev. G. Donckele.

Newspapers and Periodicals Published in British Columbia.

- Victoria.-Colonist (morning), daily and weekly. Times (evening), daily and weekly. Commercial Journal, Commercial Journal, weekly. Monthly Recorder, monthly.
- Vancouver.--News Advertiser (morning), daily and weekly. World (even-ing), daily and weekly. The Institute, monthly. Home Cheer, monthly. B. .C. Commerce and Maritime Review, semi-annually, The Monitor, weekly, The People's Journal, weekly.
- New Westminster. --- British Columbian, daily and weekly. Churchman's Gazette, monthly.
- N a n a i m o .--Free Press, daily & semiweekly. St. Alban's Church Monthly, monthly.
- Kamloops.—Inland Sentinel, weekly.
- Revelstoke.-Kootenay Star, weekly.
- Vernon News, weekly.
- Steveston Enterprise, weekly.

N e l s o n.-Nelson Miner, weekly.

Golden Era, weekly.

MILITARY GUIDE.

Victoria is Headquarters of Military District No. 11, Province of British Columbia.

Deputy-Adjutant General, Lieutenant Colonel J. G. Holmes, R. C. A. District Paymaster and Superintendent of Stores, Capt. A. W. Jcnes; Foreman of Stores, Chas. Ireland.

PERMANENT CORPS.

Battery, Regiment Canadian Artillery-Sta-tioned at Artillery Barracks, Work Point. Commander, Lieut.-Col. J. G. Holmes; Ma-jor, James Peters; Lieutenants, Benson, T. Byt, Captain; G. Ogilveo Byt, Captain; Sur-geon, J. A. Duncan, M. D.; Quartermaster, B. Dalarge Leve Captain; Sur-E. Palmer, Iton. Captain.

LOCAL CORPS.

- B. C. Brigado of Garrison Artillery--Lieut-Col., E.G. Prior, M. P. A. D. C., commanding, Major, John Nicholles, Adjutant; Caot. P. Æ. Irving; Surgeon, E. Hasell; Paymaster, W. Shears, Hon. Captain; Quartermastor, W. H. Dorman, Hon. Cap ain.
- No. 2 Battery-Captain, vacant; Lieutenant, A. G. Sargison, commanding; Second Lieutenant, Ross Munroe

No. 3 Battery-Captain, W. Quinlan; Lieuten-ant, B. Williams; Second Lieutenant, vacant.

No. 4 Battery- Captain, W. B. Smallfield; Lient., C. S. A. Pearso; Second Lieutenant, vacant.

All the above are stationed at Victoria.

AT NEW WESTMINSTER

No. 1 Battery is stationed- Captain, T. O. Townley; Lieutenant, E. H. Port; Second Lieutenant, vacant. And at Nanaimo there is an infanry company lately organized.

CHURCHES.

- CHURCH OF ENGLAND-Alert Bay, Cariboo, Cedar, Chemainus, Chilliwack, Comox, Cowichan, Esquimalt, Kamloops, Metchosin, Nanaimo, New Westminster, Northfield, Saanich, Salt Spring Island, Sooke, Trenant, Van-Salt couver, Victoria, Wellington, Yale.
- METHODIST--Agassiz, Aldergrove, Ains-worth, Bella Bella, Bella Coola, Cheam, Chilliwack, Delta, Donald, Howe Sound, Laugley, Maple Ridge, Maple Bay, Mission City, Naas, Nanaimo, New Westminster, Northfield, Nlcola, Nelson, Port Essington, Port Simpson, Queen Charlotte Island, Revelstoke, Richmond, Salt Spring Island, Saanich, Salmon Arm, Similikameen, Sumas, Surrey, Union, Upper Skeena, Vancou-ver, Victoria, Wellington.
- PRESBYTERIAN-Alberni, Chilliwack, Co-mox, Kamloops, Kaslo, Ladner's Landing, Langley, Nanaimo, Nelson, New Westminster, Nicola Lake, Northfield, Revelstoke, Spallumcheen, Spence's Bridge, Sooke, Surrey, Vancouver, Vernon. Victoria, Warnock, Wellington.
- BAPTIST--Nanaimo, New Westminster, Vancouver, Victoria.
- REFORMED EPISCOPAL-Abergeldie, New Wessminster, Victoria.

ROMAN CATHOLIC-Alberni, Clayoquot, Comox, Cowichan, Hesquiat, Kuper Island, Kamloops, Kyuquot, Kootenay, Nanaimo, New Westmigster, Okana-gan, Matsqui, Stuart's Lake, Vancou-ver, Victoria, Williams Lake.

JEWISH-Victoria.

PROVINCIAL GOVERNMENT 0F BRITISH COLUMBIA.

Lieutenant-Governor: The Honorable Edgar Dewdney.

Private Secretary: E. A. Jacob.

EXECUTIVE COUNCIL.

The Hon. the Attorney-General: Davie, Q.C. Theodore

The Hon. the Minister of Finance and Agricul-ture: J. H. Turner.

The Hon. the Chief Commissioner of Lands and Works: F. G. Vernon.

The Hon. the Provincial Secretary and Minister of Mines: J. Baker.

The Hon. the President of the Executive Council: C. E. Pooley, Q.C.

Clerk of the Executive Council: Theodore Davie, Q. C.

THE LEGISLATIVE ASSEMBLY.

Anderson, G W, Lake District, Victoria. Baker, Hon J Cranbrook, Kootenay, East Koot-

enay. Beaven, Hon R. Victoria, Victoria City. Booth, J. P. Salt Spring Island, The Islands. Brown, J. C. New Westminster, New Westminster

Booth, J. P. Salt Spring Island, The Islands.
Brown, J C, New Westminster, New Westminster, New Westminster, New Westminster, New Westminster, New Westminster, Croft, Henry, Victoria, Cowichan.
Davie, Hon T, Victoria, Cowichan.
Davie, Hon T, Victoria, Cowichan.
Eberts, D McE, Victoria, Victoria, Fletcher, T, Alberni, Alberni,
Fletcher, T, Alberni, Alberni, Foster, TC, New Westminster, Nanaimo.
Grant, John, Victoria, Victoria City.
Hall, R H, Fort Simpson, Cassiar.
Higgins, Hon D W, Victoria, Esquimalt.
Horne, J W, Vancouver, Vancouver.
Hunter, Josep', Victoria, Comox.
Keith, Thomas, Nanaimo, Nanaimo City.
Keithe, J M. Revelstoke, West Kootenay.
Kitchen, T E, Chillwack, Westminster.
Martin, G B, South Thompson River, Yale.
Milne, G L, Victoria, Victoria City.
MeKenzie, UC, Nanaimo, Nanaimo, Nason, I B, Barkerville, Cariboo.
Semlin, C A, Cache Creek, Yale.
Smith, A, Wellington, Lillooet.
Sword. C B, Matsqui, Westminster.
Yurner, Hon J H, Victoria, Victoria City.
Vernou, Hon F G, Victoria, Yale. Watt, Dr., Cariboo, Cariboo.

DEPARTMENTAL OFFICES.

Attorney-General's Office:

Attorney-General, Hon. Theodore Davie, QC. Deputy Attorney-General, Arthur G Smith. Crown Solicitor, Gordon Hunter. Clerk, E J Thain. Stenographer, R E Brett.

Provincial Secretary's Office.

Provincial Secretary and Minister of Mines, Hon James Baker. puty Provincial Secretary, A Campbell

Reddie. Clerk J Fortescue Foulkes. Inspector of Mines, A Dick

Printing Branch:

Queen's Printer, R Wolfenden.

Treasury Department:

Minister of Finance and Agriculture, Hon J H Turner.

Auditor-General, J McB Smith; Assistant Auditor, Jno Anderson, B. A. Deputy Treasurer, A Flett. Clerks. H A S Morley, Chas B Nairne, J. K.

Worsfold.

Lands and Works:

Chief Commissioner, Hon F G Vernon. Deputy Commissioner, W L Gore. Surveyor-General. T Kains. Draughtsman, E M Ckay. Ist Asst Draughtsman, E M Roberts. 2nd Asst Draughtsman, T Bamford. Clerk of Recorde, S Phipps. Book-keeper, T E Woodridge. Clerk and Typewriter. H Cathbeart. Clerks, T C Boulton, G V Cuppage.

Supreme Court:

Registrar, J C Prevost. Deputy, A "cast. Clerk, A R Robertson; Asst Clerk, C Doc erill; Official Stenographer, J Gilbert. C Dock-

County Court: Registrar, H W H Combe; Deputy, A Keast.

Land Registry Office:

Registrar-General, J. C. Leggatt. Ist Clerk, EM Fort; 2nd Clerk, S Y Wooton; Srd Clerk, M G Phipps; 4th Clerk, W B Charles; 5th Clerk, G E Simon; 6th Clerk, F H Lang; Book-keeper, Geo Cruick-shonk. shank.

Assessor and Supervisor of the Rolls

C Booth; Assistant, C W Jenkinson; Clerk, W O Carter.

Museum:

Curator, J Fannin.

Superintendent of Police:

F Hussey. Sergeant, John M Langley. Constables, Jas Mellon, Wm McNeil, J Constables, Hunter.

Provincial Timber Inspector:

Inspector, R J Skinner; 2nd Inspector, D McRae.

Assay Office:

Assvyer, Herbert Carmichael.

British Columbia Senators:


For Caribuo, Hon James Reid, residence, Quesnelle. For Westminster, Hon T R McInnes; Resi-

dence, Victoria. r Victoria, Hon W J McDonald; Resi-dence, Victoria. For

Canadian Pacific Navigation Co.,

STEAMER ISLANDER,

On the Alaska Route from Victoria and Vancouver. Leaving Victoria July 26th, 1893.



Office: Wharf Street,

VICTORIA, B. C.

G. A. CARLETON, General Agent. JOHN IRVING, Manager.

British Columbia Representatives:

Cariboo, F S Barnard; Residence, Victoria. New Westminster, G E Corbould; Residence, New Westminster. Vancouver Island, A. Haslam, Nanaimo. Victoria, T Earle: Residence, Victoria. Victoria, Col E G Prior; Residence, Victoria. Yale, J A Mara; Residence, Kamloops.

DOMINION GOVERNMENT OFFICES IN BRITISH COLUMBIA.

Customs.

Victoria-Collector A. R. Milne. Vancouver-Collector J M Bowell. New Westminster-Collector J S Clute. Nanaimo-Collector B H Smith.

Marine:

Victoria-Harbor Master, Capt W R Clarke. Nanaimo-Harbor Master, E Quennel. Vancouver-Harbor Master, M W Thain. New Westminster-Harbor Master, J W Draper.

Indians:

- Victoria-Superintendent, Arthur Wellesley Vowell; Chief Clerk, Hamilton Moffatt. Inland Revenue:
- Victoria-Inspector, W Gill; Collector, R. Jones.

Vancouver-Collector, J E Miller. Nanaimo-Deputy Collector, W K Leighton. New Westminster-Deputy Collector, Wm

Kamloops-Deputy Collector, E H Jones. Nelson -Deputy Collector, R Blundell. Revelstoke-Deputy Collector, J Kirkup.

Steamboat Inspection: Inspector, J. A. Thomson, Victoria.

Inspector of Hulls: R Collister, Victoria.

- Dominion Lands: Superintendent of Mines, W Pearce, M L B, New Westminster. Agent, John McKenzie, D L S. Crown Timber Agent, T S Higginson. Inspector of Homesteands, J S Macdonell.

Marine and Fisheries: Agent, Capt Jas Gaudin, Victoria.

- **Public Works:**
- Resident Engineer, F C Gamble, Victoria. Quarantine: Quarantine Officer, Dr W McNaughton

Quarantine Officer. Jones, Victoria. Savings Bank:

Victoria-Manager, J H MacLaughlin.

Weights and Measures:

Victoria-Inspector, R Jones. Nanamo-Assistant Inspector, W K Leighton.

GOLD COMMISSIONERS.

For the Province-The Hon F G Vernon, Victoria.

- Cassiar District-James Porter Laketon, Cassiar.
- Lillooet District-Frederick Souce, Clinton. East Kootenay District-A P Cammins, Donald.
- West Kootenay District-N Ficzstubbs, Nelson.

Yale District-M Lumby, Vernon; J C Tun-stall, Kamloops; W Todd, Yale.

GOVERNMENT AGENTS:

Alberui-G A Smith. Cariboo-J Bowron, Barkerville. Clinton-F Soues. Cowichan-H O Willburn, Duncan's. Comox -- S Creech. Cassiar-James Porter, P O Laketon. East Kootenay-A P Cummins, Donald. Fort Simpson-J Flewin. Kamloops-G C Tunstall, Kamloops. Nanaimo-M Bray. Nelson--Capt Fitzstubbs. New Westminster-C Warwick. Nicola-John Clapperton. Quesnelle-Wm Stephenson, Forks Quesnelle. Revelstoke-J Kirkup. Vernon-M Lumby. Yale-W Dodd.

MINING RECORDERS.

- AINSWORTH--Thos. J. Lendrum, Ainsworth Min-ing Division, West Kootenay Electoral District.
- ALBERNI--George A. Smith, Alberni Electoral District,

- District,
 DoxALD -Stephen Redgrave, Donald Mining Division, East Kootenay Electoral District.
 GOAR RIVER MINING DIVISION-J. Chas. Rykert, West Kootenay.
 GOLDEN-H. R. Moodie, Gold Mining Division, East Kootenay Electoral District.
 GRANTE CREEK-Hugh Hunter, Similkameen District, Yale Electoral District.
 ILLECILEWART-A. C. McArthur, West Kootenay Electoral District.
 KASLO-Oliver G. Dennis, Kaslo Mining Division East Kootenay Electoral District.
 LILLOST-Caspar Phair, portion of Lilloost District south of 51st parallel & Rridge Eliver Mand tributaries.
- Disolet example in the parallel & Rridge Eiver and tributaries.
 MYERS CREEK-William G. McMynn, Osoyoos Division, Yalo Electoral Distict.
 NAMAING-Marshal Bray, Portion of the East Coast of Vancouver Island north of Che-mainus and Islands ajacent thereto.
 NELSON-Terrence H. Giffen. Nelson Mining Division, West Kootenay Electoral District.
 NEW Westminster District.
 MEM HOUSS-William F. Allen, Portion of Lilloolet district south of the 51st parallel and Bridge Hiver and tributaries.
 OSOYOS-C, A. R. Lambly, Osoyoos Division Yale Electoral District.
 QUESNELLE FORRS-William Stephenson, Fhrks of Quesnelle Mining Division, Cariboo District.
 Revuestor John Kirkun, Revelstoke Mining

- REVELSTORE-John Kirkup, Revelstoke Mining Division, West Kootenay.
- SLOCAN-Alexander Spront, Slocan Mining Division. West Kootenay Electoral District.
 TRAIL CREEK-E. S. Togping, Trail Creek Mining Division, West Kootenay Electoral District.

District. District. VEF.ON-John A. Monteitw. Okanagan Polling Division. Yale Electoral Sistrict. VICTONIA-W. S. Gore. WINDERMERE-George Goldie, Windermere Min-ing[Division. East Kootenay Electoral District VALE-William Dodd, Lytton. Cache Creek, Hope & Yale Polling Divisions. Yale Electoral District.

& Yale District.

n i



o-THE LEADING-----o

DRY GOODS AND MILLINERY HOUSE.

....LARGEST AND BEST ASSORTED STOCK....

GORDON DRYSDALE,

150 Cordova Street,

VANCOUVER, B. C.

"A HOME IN SICKNESS."

Telephone 260.

P. O. Box 765.

73

MISS WILKINSON'S

Home and Nurses' Institute,

EVELEIGH STREET,

Vancouver, B. C.

SELF-SUPPORTING Institution for the nursing of Surgical, Medical and Midwifery Patients, etc., under the superintendence of Miss Wilkinson (trained for three years and certificated from The London Hospital, England, and with five years' experience at the County Hospital and Eye Infirmary, Gloucester, and the Royal Hospital, Portsmouth), assisted by Miss Woodward, (for three years at the City Hospital, Vancouver).

TERMS MODERATE, TO BE HAD ON APPLICATION.

·*A* .:

The Driard

VICTORIA, B. C.

225 **ROOMS**

Accommodation for 300 Guests

Main dining hall will seat 350 persons, also a large Cafe in the English style, and a number of handsome private dining parlors.

Heated by steam. Lighted by electric light and gas. Bath with hot and cold water in every room. Elevator to every floor. Widestaircases and well ventilated halls.

The only strictly first-class hotel in the city.

THE DRIARD, Cor. View and Broad Sts., VICTORIA, B C.

REDON & HARTNÄGLE, Proprietors.

THE CITIES OF BRITISH COLUMBIA.

VICTORIA.

Situated at the southern extremity of Vancouver Island, is a city of nearly 24,000. It is remarkable for its delightful situation and the beauty of In addition to its its surroundings. inner land-locked harbor, extensive docks have been constructed at its entrance, capable of accommodating a large fleet of ocean steamers and sailing vessels. Victoria enjoys a very large wholesale trade with all parts of the Province, and being a favorite resort for courists who visit the Pacific coast, considerable retail business is transacted with these visitors, making the general trade of the city very large. Victoria is well laid out, and in the business portion of the city there are numerous handsome business blocks and publie buildings. It is the seat of govern-ment in British Columbia, and the new government buildings about to be erected to take the place of the present structures will be very handsome. Victoria is celebrated for its beautiful parks and drives and the splendid scenery surrounding it. It has a perfect water system, gas and electric light, the streets being lighted by the latter—electric tram-cars run on the principal streets. Victoria is connected by daily steamers with Vancouver, New Westminster and the Puget | Rae. Chief of Police--H. W. Sheppard. Sound cities, Seattle and Tacoma. By this means the city is in direct connec-

tion with the Canadian Pacific. Northern Pacific, Union Pacific and Great North-ern railroads. The Pacific coast steamers to San Francisco have their northern headquarters here. It is also the termi-nus of the Esquimalt and Nanaimo Railway, and there is a regular tramway service to Esquimalt. A large fleet of steam-ers run between Victoria and all the mainland and island ports. It is the headquarters of the scaling fleet and of the cannery interest, most of the trade of the latter being held by Victoria merchants. It is therefore an important commercial centre, as well as a favorite tourist resort. For places of interest in and around Victoria, see "Places of Interest in British Columbia."

CIVIC OFFICERS.

Mayor--Robert Beaven. Aldermen-North Ward-Jas. Baker, Munroe Mil-ler, Ed. Bragg. Centre Ward-S. T. Styles, A. L. Belyoa, Wm. McKillican. South Ward--Anton Henderson, G. A. McTavish, H. A. Munn. City Clerk-W. J. Dowler, B. A. Treasurer-Chas. Kent. Auditor-J. L. Raymur. City Surveyor-E. A. Wilmot. Sanitary Engi-neer-E. Mohun. Librarian-J. McGro-gor, L.L.D. Building Inspector-W. W. Northcott. Police Magistrate-F. Mac-Chief of Fire Department-Thos. Deasy.

VANCOUVER.

Vancouver is the Pacific terminus of the Canadian Pacific Railway, and dates although its existence only back a few years, it is already the next city in size and population to Victoria. Its population to-day is esti-mated at between 17,000 and 20,000. There are many handsome and substantially built blocks along the business streets of Vancouver, and its streets are regularly laid out. It has gas, electric light, water works and an excellent tramway service. There are quite a number of industries established in the city amongst which may be mentioned, a sugar refinery, foundries and machine shops, tanneries, canneries, soap works, breweries, saw mills, planing and shingle mills, etc., etc. The C.P.R. workshops are also stationed here, so that the local trade of Vancouver is large. It enjoys an extensive wholesale trade, and is a strong rival to Victoria in this respect. Daily steamers connect Vancouver with Victoria, Nanaimo and New Westminster, and a large fleet ply between it and the smaller ports of British Columbia. The C.P.R. line of steamers to China and Japan has its head quarters here. The Northern Pacific Railway expect soon to gain an entrance into Vancouver, and when this takes place it will be the British Columbia terminus of two great transcontinental lines. In fact it will also have close connection via New Westminster with a third important road, the Great Northern. Owing to its superior position, Vancouver will undoubtedly become one of the most im-portant commercial and shipping ports on the North Pacific coast.

CIVIC OFFICERS.

Mayor--F. Cope. Aldermen--Ward 1--W. F. Salisbury, R. A. Anderson. Ward 2--Hy. Collins, Jas. W. Hackett. Ward 3--H. P. McCraney, Wm. Cargill. Ward 4-J. L. Franklin, Geo. W. Hobson. Ward 5-C. L. Brown, Wm. Towler. City Clerk-T. F. McGuigan. Treasurer -Geo. Baldwin. City Engineer-Thos. H. Tracy. City Solicitor-A. St. George Hamersley. Health Officer-Dr. McGuigan. Auditor-J. Leask. Street Inspec-tor-T. Stevenson. Comptroller-C. Tetley. Police Magistrate-Geo. A. Jordan. city. The New Vancouver Coal Co. have Chief of Police-John McLaren.

NEW WESTMINSTER

Called the Royal City, is situated on the north bank of the Fraser river, fifteen miles from its mouth, and has a population of nearly 9,000. It is the distributing point for all the commerce along the Fraser river and adjoining country and is the fresh water terminus of the Canadian Pacific Railway, and the western terminus of the Great Northern, which reaches it over the New Westminster Southern. It is also connected with Vancouver by elec-tric tramway. Several Provincial pub-lic buildings, the penitontiary, lunatic asylum and central prison are located here. The city is well laid out, and contains a number of handsome buildings, business blocks and numerous beautiful private residences. It is provided with good systems of waterworks, gas, electric light, telephone and tram car service. In addition to the large trade done by New Westminster with the canneries along the Fraser, it has also a fine agricultural country tributary to it, so that commereially it has a very substantial footing.

CIVIC OFFICERS.

Mayor D. S. Curtis. Aldermen -Mayor D. S. Curus. Aldermen-Ward 1-J. Jaggers, Thomas Levi. Ward 2-A. M. Herring, H. Hoy. Ward 3-T. R. Pearson, M. Sinclair. Ward 4-T. G. Gifford, T. Ovens. Ward 5-Geo. McKenzie, W. H. Keary. City Clerk-D. Robson. Treasurer-W. T. Cookshow, City, Engineer-W. W. Noot Cooksley. City Engineer-Wm. Noot. City Solicitors--Corbould, McColl, Wilson & Campbell. Auditor-A. B. MacKenzie. Police Magistrate -T. C. Atkinson.

NANAIMO

Incorporated in 1874, has now a popu-lation of nearly 7,000. It is delightfully situated on rising ground, over-looking one of the finest harbors in British Columbia. Its trade is chiefly with the miners employed by the New Vancouver Coal Co., and with the numerous vessels calling there for coal. It has also large lumbering mills, owned by Mayor Haslam, who is also M. P. for the district, which do an im-mense local and foreign trade, machine shops, foundries and other industries which serve to swell the trade of the mines at Nanaimo, Southfield, Ohase and

field, and have about 150,000 tons of shipping chartered to carry their coal, in addition to the numerous vessels chartered by the buyers. The company employs about 1.500 hands, so that their trade is of great importance to Nanaimo. The city has excellent systems of waterworks, gas, electric light and telephone. The streets are well laid out and kept in good order, and the class of buildings erected, especially some of the business blocks and public buildings, are of a high class order. Nanaimo is the most important station on the E. & N. R. R. north of Victoria, and has connection by steamer with Victoria, Vancouver, New Westminster and nearly all ports on the main land. land. There are a number of excelent hotels in the city, the Windsor being one of the most comfortable in the Province.

CIVIC OFFICERS.

Mayor—A. Haslam. Aldermen—North Ward—R. Craig, R. Nightingale, W. Xeddy. Middle Ward—E. Quennel, J. Ganner, W. Hilbert. South Ward—J. H. Cocking, G. McKennill, J. Frome. City Clerk and Treasurer—Samuel Gough. City Surveyor—Roly. Heyland. Street Superintendant—B. Baker. Police Magistrate—J. P. Planta, J. P. Chief Constable—Thos. O'Connell. Health Officer— E. A. Praeger, M. D.

KAMLOOPS.

Is an outpost of British Columbia, and is the most important and contains the largest population of any town between Calgary and Vancouver. It is now about to be incorporated as a city, and is destined without a doubt to be a large commercial centre. Kamloops in the Indian vocabulary signifies "The meeting of the waters," which is most appropriate, as the town is situated at the confluence of the North and South Thompson Rivers. The site on which Kamloops is built is a beautiful one, and the surrounding country a perfect paradise for the sportsman, and pleasure and health seeker.

From here the stage for Nicola leaves the Dominion Hotel every Monday at 6 a.m., and returns on Friday at 6 p.m., in time for the C.P.R. trains east and west.

The town is lighted by electric light, and possesses a fine system of water works, both under the direction of Mr. James McIntosh. It has also a telephone

1. ____

on the Nanaimo river, as well as at North-1 system under the management of W. T field, and have about 150,000 tons of ship-1 Slaven.

Among the industries may be mentioned the Shuswap Milling Co., C.P.R. machine shops, carriage works and a tannery, with J. D. Ross as manager. The Kamloops coal company, as yet in its infancy, are now working about 20 men, and the coal has been teeded by the C. P. R. and pronounced of the finest quality. There are many beautiful drives

There are many beautiful drives around Kamboops, among which may be mentioned the one to Duck and along the North Thompson, east and west side, also the Nicola, Cherry Creek and Tranquille roads are delightful. Then there is Kamboops Lake about 7 miles distant, where splendid trout fishing and shooting may be enjoyed, and visitors going there have the option of driving along a good road or by row boat on the river.

The town has a fine half mile driving park, race track grounds, and among the public buildings may be mentioned the Post Office, Bank of B. C., Agricultural Hall, Court House, St. Anne's Convent, etc., etc.

Kamloops is the centre of a large agricultural ranching and mining trade, and is destined to retain its position as the inland capital of British Columbia.

It has an excellent police force under Chief E. T. W. Pearce, and an efficient fire department under Captains E. C. Davidson and Jas. Blair.

In the June number, Kamloops will occupy its position in the Hand-Book among the cities of British Columbia, with further particulars regarding this rising place.

STREET CAR SERVICE.

- VICTORIA—National Electric Tram and Light Co., 14 miles of track, Hon. D. W. Higgins, President; Major Dupont, Secretary.
- VICTORIA & ESQUIMALT-The cars of the National Electric Train and Light Co. make hourly trips between Victoria. and Esquimalt.
- VANCOUVER-Vancouver Electric Railway & Lighting Co. (L'td.), Barnard street, Westminster avenue, W. E. Browne, Business Manager.
- NEW WESTMINSTER Westminster and Vancouver Tramway Co. (L'td.), 161% miles of track connecting with Vancouver, T. Oppenheimer, President; L. N, Smith, Sec.-Treas.; G. F. Gibson, Traffic Manager.

RAILWAY AND STEAMER TICKET OFFICES.

VICTORIA.

- C. P. R.--Corner Government and Fort. Agent, Allan Cameron.
- N. P. R.--Corner Government & Trounce avenue. Agent, E. E. Blackwood.
- C. P. N. Co.--Wharf street. Capt. John Irving, Manager. Gen. Pass. Agent, C. S. Baxter.
- E. & N. R. R. --Broughton street. H. K. Prior, Gen. Freight and Pass. Agent.
- UNION PACIFIC 100, Government street. Agent, R. Hall.

VANCOUVER.

- C. P. R. Co.--Geo. McL. Brown.
- C. P. N. Co.--Geo. Sclater.
- UNION SS. Co.--Wm. Webster.
- NORTHERN PACIFIC R. R.-Frank V. Bodwell.
- OCEAN STEAMSHIPS.--C. G. Johnson, 532 Hastings Street.

NEW WESTMINSTER.

C. P. R. Co.--J. B. Johnson.

- NORTHERN PACIFIC R. R.-A. B. Mc-Kenzie.
- GREAT NORTHERN-C. Cline.
- WESTMINSTER-VANCOUVER TRAMWAY CO. G. F. Gibson.
- C. P. N. Co.-T. L. Briggs.
- MAINLAND & NANAIMO S. N. CO.-T. L. Briggs.

Steamers-Delaware, Bon Accord, Telephone & Edgar-Brackman, Ker & Co. Steamer Courser-J. E. Wise.

NANAIMO.

C. P. R. Wm. Dennisov, Agent, UNION SS. Co. Commercial street. E. & N. R.R.—At Station. NORTHERN PACIFIC R. R.—W. A. Wood.

HACK AND LIVERY RATES.

VICTORIA HACK RATES.

Hacks \$1.50 per hour, so long as required. Driving one or two persons any place within the city limits 50 cents. For every passenger over two, 25 cents each. To or from any steamer or train, 50 cents per head, not including special orders. Trunks taken from any wharf, train, or house to any point within the city limits, 25 cents each; baggage carried in the hand of a person being conveyed in a licensed vehicle free.

LIVERY RATES.

Per day \$2.50 to \$5. Sundays and holidays, \$3.50 to \$5.50 per day.

VANCOUVER HACK RATES.

Driving by the hour \$1.25. Calling by the hour \$1.00. Theatre and return, 4 persons or less, \$2.00. One or two persons to ball and return, \$2.00. Three or four persons, \$3.00. From C. P. R. wharf or station, one person, 25 cents. No charge for ordinary hand baggage.

LIVERY RATES.

Per day, \$2.50 to \$5.00. Sundays and holidays, \$3.50 to \$5.50.

NEW WESTMINSTER HACK RATES.

- Conveyance of passengers from station or ferry to hotels, 50 cents. Hack, \$1.50 per hour. After 1st hour, \$1.00 per hour. Hack, \$7 per day. Saddle horse, \$3.50 per day.
 - LIVERY RATES.
- Single horse conveyance, \$1.50 per hour Single horse conveyance, \$5.00 a day ordinary driving.

NANAIMO LIVERY RATES.

Single rigs per day, \$3.50. Single rigs half day, \$2.50. Double rigs per day, \$7.00. Double rigs half day, \$5.00. No regular hack rates.

BOAT RATES.

VICTORIA.

Rates—Per hour, 25 cents. Per day, from \$1 to \$7, according to boat.

VANCOUVER.

Per hour, 25 cents. Per day, from \$1 to \$7, according to boat.

NEW WESTMINSTER.

Per hour, 25 cents. Per day, from \$1 to \$7, according to boat.

NANAIMO.

Per hour, 50 cents for sailing boats. Per hour, 25 cents for row boats.

TRANSFER COMPANIES.

VICTORIA-Victoria Transfer Co., 21 and 23 Broughton street, Frank S. Barnard, President: Alex. Mouat, Secretary; A. Henderson, Superintendent.

VANCOUVER--Vancouver Gurney Cab & Delivery Co., office, 234 Abbott street, C. D. Rand, President; F. G. Bell, Sec. & Treas.; H. A. Berry, Manager.

NANAIMO--IXL Transfer Stables, Thompson & Scoville, Props., Chapel street.

Population.

According to Dominion census of 1891:
Victoria
Vancouver
New Westminster 6,641
Nanaimo 4,595
British Columbia92,767

NAVIGATION GUIDE.

Prominent Points, Direction and Distance from each other, Compiled from Coast Survey.

Cape Flattery to Race Island	E by N 52 m'le
Cape Fluttery to New Dungeness	E 3.4 N
Dinngonogi to Point Wilcon	' IC 1•2 N 116
Boint Wilson to Marrowstone Point.	ESE
Point Wilson to Marrowstone Point Point Wilson to Point Hadson	S E hy S 1-2 Si 2 1-4
Point Wilson to Tone Townsand Bay	SSW
Point Hudson to Port Townsend Bay Point Marrowstone to Hood's Canal	S F h. S 1. 15 10
Foul Weather Bluff to Port Gamble	SFLAF 5
Mid channel abreast Port Gamble to	5 11 14 11 0
Brown's Point	S 1. W 1. 1 W 9 1.4
Brown B Fold to the list	S 3.4 E 3 1-2
Brown's Point to Hazer Point	S S W
Brown's Point to Hazel Point. Hazel Point to Seabeck Marrowstone Point to Double Bluff	S E
Marrowstone Point to Double Blun	S.F 2 1-4
Double Binit to Point no-Point	E S E 4
Point no-Point to Apple Cove Point	S 11 1-2 S
Doulle Bluff to Point no-Point Point no-Point to Apple Cove Point Apple Cove Point to Point Jefferson	S E by S 4
Point Jefferson to West Point West Point to Four-mile Rock	SSE 5
West Point to Four-mile Rock	SE1-2E 2
Four mile Rock to Seattle	E12S 4
Point Jefferson to Point Madison	S W 5
Point Jefferson to Restoration Point.	'S by E 3-4 E. (10
Point Restoration to Colvos Passage	S 1-2 E 4 1-4
Point Vashon to Point Command Point Command to Point Sandford	S 1-4 W 4
Point Command to Point Sandford	S by E 1-2 E. 31-2
Point Sanford to Point Richmond	SSE1-2E 11-2
Point Richmond to Point Defiance	S 1-4 E 3 1-2
Point Sanford to Point Richmond Point Richmond to Point Defiance Restoration Point to Robinson's Point.	SE1-2S 12 1-4
Bash Point to Brown's Point. Brown's Point to Tacoma. Point Defiance to Evan's Point. Evans, Point to Day Island.	S by W 1 1-?
Brown's Point to Tacoma	S 1-2 E 2 1-2
Point Defigned to Evan's Point.	SE 3.4 S 2 1-2
Evane Point to Day Jeland	S 1-4 W 1 2 1-2
Day's Island to Steilacoom	S 1-2 E 4 1-2
Day's Island to Point Fox Island.	S 1-2 W
Fox Island to Point of McNeil's Island	8 S W1-2 W. 3
McNeil's Island to Balch's Passage	S W 1-2 W 1 1-2
Authents Island to batch's I assage	West
Course through Balch's Passage Balch's Passage to Devil's Head and	Hest 1 1-2
clear of Park Point	88 W
Park Found to Moody Found.	W Dy M 0 1.4
Park Point to Moody Point Moody Point through Dana's Passage _clear of Dolligmiro's Point	SWb 5 41-2
Doffiemire's Point to Olympia	10 W 0 0 4 1-2
pomennie's rome to Olympia	5 UY 15 1.2 El 0 1-2

H. A. LILLEY,

Ice Cream Parlors and City Candy Factory.

Manufacturer of all kinds of Plain and Faucy Candies, also Importer and Dealer in Foreign and Domestic Fruit, Nuts, Cigars, etc.

05 Douglas St., bet. Johnson & Pandora.

 $l \mapsto l$

MEDICAL HALL

CLARKE & CO.

WHOLESALE & RETAIL DRUGGISTS Kamloops, B. C.

Tables of General Information.

ł

WEIGHTS AND MEASURES.

MEASURES OF LENGTH.

-	Ins.	Ft.	Yds.	Pls	Chs I	Fur
Foot	12	1				
Yard	36	3	1			
Rod, pole or perch	198	161/2	51/2	1		
Chain	792	66 660	22 220	40	10	i
Furlong Mile	7,920 63,360 (320	80	8
Mile, Geographical	6	,082.6				-

PARTICULAR MEASURES OF LENGTH.

A hand, 4 inches. Link, 7.92 inches. Cubit, 18 inches. A pace military, 2 ft 6 in. Pace geome-trical ⁵ ft. Fathom, 6 ft. Cables length 120 fms. League, 3 miles. Admiralty knot 6,080 feet. De. gree, 69% miles, equal to 60 nautical knots or recommission. geog miles.

SQUARE OR SURFACE MEASURE.

Ins. Ft. Yds. Pls Cs Rs Square foot 144 1 Square yard 1265 9 1 Rod.pole or perch 39 201 27324 3014 1 Square chain $627,264$ 4,356 484 105 10 Rood	
CUBIC OR SOLID MEASURE.	
1728 cubic inches — 1 cubic foot. 27 cubic feet = 1 cubic yard. 40 cubic ft of rough, or 50 of	
hewn timber $= 1$ ton or load. 42 cubic feet of timber $= 1$ shipping ton	'
108 cubic feet = 1 stack wood. 128 cubic feet 4x1x8 = 1 c'rd of wood	
40 cubic feet merchandise = 1 ton shipping	١.

FLUID MEASURE.

69	minims		1 fluid drachm.
_8	drachms	23	1 ounce
20	ounces		l pint.
8	pints	5	1 gallon

APOTHERCARIES' WEIGHTS AND MEASURES.

20 grains == 1 scruple 20 grains.	
$3 \text{ scruples} \dots = 1 \text{ drachm} \dots = 60 \dots$	
8 drachms = 1 ounce = 480^*	
12 ounces = 1 pound lb == 5760* ,,	
* The avoirdupois ounce of 4371/2 grains, and	
the pound of 7.00) grains are the weights named	1
in the London Pharmacopœia, and the drugs are	

purchased by Avordupois weight.

TROY WEIGHT.

3.17 grains (U.S.3.2)		1	carat.	1/2
24 grains	=	1	pennyweight	1-
20 pennyweights	=	1	ounce	2
12 ounces	==	1	pound.	1

AVOIRDUPOIS WEIGHTS.

27]5 grain ⁸ = 1 drachm =27.34375 ; 16 drachws = 1 ounce (oz.) = 437 16 ounces = 1 pound (b) = 7000 g 25 pounds = 1 quarter (q .). 4 quarters = 1 hundredweight (100	5 grain rains.	9.	
Wheatper	Bushel	60	lbs
Indian Corn	.,,	56	
Peas	"	60	
Barley		48	
Molt	••	36	••
Malt	••		**
Qats	••	34	••
Beans	**	60	••
Clover Seed		60	.,
Timothy	,,	48	••
Buckwheat	,,	48	
Flaz Seed.		56	
Taz Secu	••	44	••
Hemp Seed	**		11
Blue Grass	• •	14	
Roots, Potatoes, Turnips, Car-			
rots, Parsnips, Beets and			

Parsnips, Beets and Onions.....

HAY.

A ton-when settled in stack-8x8x8 = 512 feet. When hay is measured 7 ft. and 7½ ft. square to a ton.

COAL.

A CAB LOAD.

The standard C.P.R. cars hold 40,090 bs. The maximum load of grain carried is as follows:--Wheat, 600 bushels; Oats, 1100; Barley, 800; Flax Seed...; Potatoes, 666; Apples, 180 barrels; Sugar, 130 barrels.

ENGLISH CURBENCY.

The pound (sovereign, 20s. gold piece),	~~ ~~
equalsabout	S9 00
equalsabout The ½ pound (½ sovereign, 10s. gold piece).	
equalsabout	250
The 5 shillings crown (rare) silverabout	1 25
The 5 smillings crown (rare) silver about	1 20
The 2 shillings and 6 pence, half-crown,	
silver, equals	62
The 2 shillings, silver, equals	50
	25
	12
The o pence	
1 1 0 0 1	- 08
The 3 " " " … "	- 06
The 1 " copper " "	-
and Bank of England notes for 5, 10, 20	h, 50,
100 500 and 1,000 (and may be more) por	unds
100, 500, and 1,000 (and may be more) por respectively. A guinea is 21 shillings.	
respectively. A Builled is a chimmen	

FRENCH CURBENCY.

A Napol	eon	(20 fr	anc gold piece)	equals	\$1.1	۵A
1/2 Napol	eor	1 (10 fr	anc gold piece)		2 (00 00
5 franc,	sil	vor			1 (00
2		; 		**	3	40 20
¹ / ₂ 1-5	50 20	centim	es, silvor	••		10 04
2 80 1 8,	10 5	••	copper	••		02 01

60 ,,

••

 $\overline{2}$

ENGLISH VALUE OF FOREIGN CURRENCY.

Eng. value about	s.	đ.
America-1 dollar or 100 cents	4	2
Austria-1 florin or 100 cents	1	11
France, Belgium, Switzerland, or Italy -		
1 franc or 100 centimes	0	914
German Empire-100 pfennings or 1 marc	1	0
" 20 marcs or 1 gold piece	20	0
Greece-Drachma or 100 leptas	0	8
Holland-1 florin or 100 cents	1	8
Portugal-1 Milrei or 1,000 reis	4	51/2
Russia-1 silver rouble or 100 kopecks	3	21/2
Sprin-1 dollar on 10 ronto		- 517

Russia—1 silver rouble or 100 kopecks... Spain—1 dollar or 20 reals..... 1

FACTS FOR BUILDERS.

One man can lift with both hands 236 fbs.

One man can support on his shoulders 330 lbs. A single load of sand, earth, rubbish, or a measure or hundred of lime = 1 cubic yard.

A single load of square or hewn timber, deals, etc. = 50 cubic feet.

	l of unhewn timber = 40 cubic ft	
A single load	l of bricks $= 500$ bricks.	
A single load	of tiles = 1000 tiles.	

151/2	cubic	feet of	chalk	weighs	1 ton.	
18	**	**	clay		**	
91	66	46	ounth	**	**	

21	••	••	earth	••	••
19	**	44	gravel	•4	••
21	**	**	sand	• •	**
A 1.			- lou abo		E00

1.600 bricks A bricklaver can lay about 1,500 or 1,600 bricks in a da, or 10 hours, where the joints are left rough; about 1,000 per day when both faces have to be worked fair, and not more than 500 a day when carefully jointed, and faced with picked bricks of a uniform color.

A cubic yard of rubble masonry will, as a ru'a, require 1-5 cubic yard of mortar and 1 1-5 cubic yard of stone.

According to experiments made by Tredgold. the adhesive force of fresh-made glue, cementing together two pieces of dry ash after being left for twenty four hours, was found to be 715 lbs. to the square inch.

Ordinary London bricks are called 9x4/2x2/2 inches, though as a rule they only run 83/2x4/2 x214 inches

It requires 1 cubic yard of clay to make 460 bricks.

1,000 stock bricks stacked = 56 cubic feet.

1, 00 old bricks cleaned and stacked = 70 cn. ft. 306 cubic feet, or 11 yards 9 feet = 1 rod of brickwork.

brickwork. 272 feet superficial = 1 rod of brickwork in walls 1½ brick thick. 498 feet superficial = 1 rod of brickwork in walls 1 brick thick, called in London the stand-ard thickness, to which all brickwork, of what-ever thickness, is reduced.

4,350 stock brick to 1 rod reduced, 4 courses 1 foot high.

A rod of brickwork requires 1½ cubic feet of chalk lime, and 3 single loads or yards of road drift or sand, or 1 cubic yard of stone lime, and 3½ yards of sand, or 36 bushels of cement, and 35

3½ yards of sand, or 35 bushels of cement, and 36 bushels of sharp sand. A rod of brickwork containing 235 cubic feet of bricks, with 71 cubic feet of mortar, will, upon an average, weigh 15 tons. 16 bricks to one foot of reduced brickwork. 7 bricks to one foot of superficial facing. Plain Tiles.—A square of 100 feet superficial will require, if laid to an 8-inch gauge, 600 plain tiles, 1 bundle of laths, 1 %, of 4d. nails, 1 peck of tile pins, and 3 hods of lime and hair mortar. 4,300 stocks, or 4,560 place bricks, are sufficient for a rod of reduced brickwork, which will re-quire about 180 hods of mortar.

quire about 180 hods of mortar.

11 11

A load of mortar = 27 cubic feet, and requires

A load of mortar = 21 cubic reet, and requires 9 bushels of line and 1 yard of sand. A bricklayer's hod will hold 20 bricks; the ordinary load, however, is 16 walling, or 12 facing bricks, or nearly ½ a bushel of mortar.

Amount of Barbed Wire for Fences.

Estimated number of pounds of Barbed Wire required to fence space or distances mentioned, with one, two, or three lines of wire, based upon each pound of wire measuring one rod (161/2 feet):

	110		2 50		
1 Square Acre 1 Side of Sq. Acre	50%	ibs.	1011	lbs	. 152 lbs.
1 Side of Sa. Acre	12%	**	2533	**	38 **
11 Square Half-acre.	36	"	72	••	108 *
1 Square Mile 1	280	**	2560	••	3840 **
1 Side of Sq. Mile	320	**	640	"	960 **
1 Rod in Length	1	**	2	••	3 "
100 Rods in Length	100	**	200	"	300 **
100 Feet in Length	61-16	••	121/8	** :	183-16 *

Names of the Months.

JANUARY.-The Roman Janus presided over the beginning of everything; hence the first month of the year was called after him.

FEBRUARY.—The Roman festival Februs was held on the 15th day of this month, in honor of Lupercus, the god of fertility.

MARCH .- Named from the Roman god of war. Mars.

APRIL.-Lat. Aprilis, probably derived from aperire, to open; because spring generally be-gins, and the buds open in this month.

MAY.-Lat. Maius probably derived from Maia, a feminine divinity worshipped at Rome on the first day of this month.

JUNE.-Juno, a Roman divinity worshipped as the Queen of Heaven.

JULY .- Julius Cæsar was born in this month.

AUGUST.-Named by the Emperor Augustus Cæsar, B.C. 30, after himself, as he regarded it as a fortunate month, being that in which he had gained several victories.

SEPTEMBER (septem, or 7).—September was the seventh month in the old Roman calendar.

OCTOBER (octo, or 8) .- Eighth month of the old Roman year.

NOVEMBER (novem or 9).-November was the ninth month in the old Roman year.

DECEMBER (decem. or 10).—December was the tenth month of the early Roman year. About the 21st of this menth the sun enters the Tropic of Capricorn, and forms the winter solstice.

Days of the Weck.

SUNDAY, (Sazon) Sunnandæg, day of the sun.

MONDAY, (German) Montag, day of the moon TUESDAY, (Anglo-Saxon Tiwesdæg, from Tiw,

The god of war WEDNESDAY, (Anglo-Saxon) Wodnesdæg, from Odin, the god of storms. THURSDAY, (Danish) Thor, the god of thunder, FRIDAY, (Saxon) Frigedæg, the day of Freya, the goddess of marriage.

The paddess of marriage. SATURDAY, day of Saturn, the god of time. The names of the seven days of the week ori-ginated with the Egyptian ustronomers. They gave them the names of the sun, moon and five planets, viz., Mars, Mercury, Jupiter, Vonus and

Saturn. The Chinese and Thibetans have a week of five days, named after iron, wood, water, feathers and earth.

Origin of the Dollar.

x

1

ł

e,

Previous to July 6, 1785, the English point was in use in U.S. On that date the Continental Congress established the dollar, although the exact weight was not fixed until August 8, 1786, when it was made to equal about that of the old Spanish dollar. The dollar did not originate with the Spanish, but was first coined at some churacted a minime towal in Bohemia. chimsthal, a mining town in Bohemia.

Time-The 24-hour System, Etc.

The 24-hour system is in use on the Western and Pacific Divisions of the (an. Pac. R'y. (Port Arthur and west to Pacific Coast). By this sys-tem the a.m. and p.m. are abolished, and the tem the a.m. and p.m. are aboushed, and the hours from noon to midnight will be from 12 to 21 o'clock. Eastern time is adopted east of Port Arthur and St. Thomas. Central time. Port Arthur to Brandon and branches in Manitoba.

Mountain time, Brandon to Donald, Pacific to Vanconver. Thus, when it is 12 noon at Montre-al, eastern time, it is 11 at Winnipeg, (entral time; 10 at Brandon, Regina and Donald, Moun-tain time; 9 at Vancouver, Pacific time

..... ------

Victoria to San Francisco. 7.0 "" Portlud	T	AI	SLE.	0F	DIS	TAN	DES.	Miles.
** Portland	Victoria	to	San 1	ranc	isco			75.0
**** Sentile 10 **** Sentile 10 **** Port Townsend. 35 **** Westminster. 75 **** Port Angeles. 18 **** Nanatmo. 73 **** Eaquimalt. 33 **** National. 51 **** Vancouver 72 **** Vancouver 72 **** Vancouver 74 **** Vancouver 74 **** Yok*±ana 400 **** Yok*±ana 400 **** Yok*±ana 400 **** Mew York 334 **** Methosan 25 **** Methosan 561 **** Fort Wranglo. 769	••	٠٠						
"Seattle	•	••	Taco	na				115
" Port Townsend	• •		Seatt	e			• • • • • • • • •	1(0
•••• Port Angeles			Port	Town	nsend			38
" Nanaimo								
""" Nanatmo			Port	Angel	les			. 18
***** ****** ******* ************************************								
************************************	••							
" Sydney								
			Mont	real.				. 2990
		-	New]	čork.		•••		3374
"Soake	••		Metel	iosin			•••••	. 25
Sooke 20 Snences' Bridge								
" Fort Tongas			Sooke	•••••				
			Spene	es' B	ridge.		. 	:62
" Juneau								
			Fort	Wran	gle			719
"" " [Jhileshoo 962 "" " [Jhileat 938 "" Ghacier Bay 940 "" Sitka 1031 Liverpool to Quebec 2650 " Boston 2491 " New York 384 " Quebec 384 " Quebec 384 " Toronto 344 " Winnipeg 1124 " Donald 2406								
"""Glacier Bay			Killis	nuo.			<i>.</i>	962
"Glacter Bay 440 "Sitka			Chile	at				
Liverpool to Quebec	•	•••						
"Ilalifax			Sitka		• • • • • •	•••••		1031
"Boston	Laverpo	olt	o Que	bec .	• • • • • •	•••••	 .	2660
Boston 2541 "New York 3091 Montreal to New York 384 "Quebec 174 "Toronto 344 "Winnipg 1424 "Donald 244 "Vancouver 2906			11:11	ifax.		. 		2180
Montreal to New York 384 Quebec 384 "Toronto 344 "Winnipeg 124 "Donald 2448 "Vancouver 2906			1005	ton			. 	2\91
			- Nev	v Yor	k	• • • • • • • •		3091
" Toronto			i Ner	Yor	K	• • • • • • •		. 384
" Winnipeg			_ Que	bee.	••••	• • • • • • •		. 174
" Donald			101	onto	• • • • • •	• • • • • • • • •	• • • • • • •	
" Vancouver 2906			11 11	mp	д .	•• •••		1124
vancouver 2906) Dor	aid.	• • • • • •	••• •••	• • • • • • • • • •	2448
			van	couv	er	•••••		2906

STAGE DISTANCES.

Yokohama..... 1334

Miles Aldergrove from New Westminster. 22 Alexandria from Ashcroft..... 185Barkerville from Ashcroft..... 280

Beaver Creek from Nanaimo	16
Bonaparte Valley from Ashcroft	$\tilde{20}$
Bridge Creek from Ashcroft	85
Cache Creek from Ashcroft	6
Clayton from New Westminster	ğ
Clinton from Asheroft	- 20
Clinton from Ashcroft Clover Valley from N. Westminster	1312
Coutlee from Spence's Bridge	40
Cranbrook from Windermere	87
	132
Dog Greek from Asheroft	154
Duck & Pringle from Savona	
83-Mile House from Ashcroft	68
Elgin from New Westminster	12
Empire Valley from Ashcroft	18
Fairmont Springs from Windermere Fort Steele from Windermere	15
Fort Steele from Windermere	75
Hall's Prairie from N. Westminster. Hanceville from Ashcroft	191/3
James Island from Victoria	12
Lac La Hache from Ashcroft	100
Lansdowne from Enderby	6
Lillooet from Clinton	47
Mamette Lake from Kamloops	60
Saanich from Victoria	16
Okanagan Mission from Enderby	61
Okanagan from Enderby	18
150-Mile House from Ashcroft	135
Pavilion from Ashcroft	45
Quesnelle from Ashcroft	230
Quilchera from Kamloops	50
Rockford from Kamloops	35
Rockford from Spence's Bridge	75
Rocky Point from Victoria	22
70-Mile House from Ashcroft	55
Soda Creek from Ashcroft	165
Sooke from Victoria	26
South Saanich from Victoria	13
	265
Surrey Centre from Westminster1	
Vernon from Enderby	26
Wasa from Windermere	64
wasa mone windermere	20

Meuntains of British Columbia.

ESTIMATED HEIGHT.	feet.
Mount Lyon	1000
" Geoffery	
" Douglas	
" Finlayson	
" Sooke	
Camel Hump	
Granito Peak	2000
Salt Spring Island (Mount Baynes)	5000
Mount Shepherd	-2000
alount Snephera	2000
Clayquet Range	1000
Golden Ears	4000
Mount Stallicum	
" Sumas	
" Benson	5366
Beanfort Mountains	5400
Mount Arrowsmith	5970
Hermit Mountain	6000
Mount Stephen	7000
Macdonald Mountain	7000
Mount Suey	SONKI
Cheam Peaks	
CHUMBLE COMBANNESS	******

THOS. DUNLAP.

82

GEO. W. COOKE.

JOS. SHEASGREEN.

DUNLAP, COOKE & CO.,

CLOTHIERS AND IMPORTERS OF

MENS' FURNISHING GOODS, —HATS AND CAPS.—

DUNLAP BROS. & CO., AMHERST, N. S. DUNLAP, M'KIM & DOWNS, WALLACE, N. S. DUNLAP, COOKE & CO., AMHERST, N. S.

VANCOUVER, B. C.

JAMES VAIR, Dealer in Stoves, Ranges, Manufacturer of

Tinware. Plumbing. Hardware, Paint, Oil and Glass. House Furnishing Goods.

Kamloops.

HEIGHT OF WESTERN MOUNTAINS.
Adams. W. T
Baker, W. T10807
Blackmore, Mon10139
Planca, Col14460
Brown, Cal
Constance, W. T 7775
Delano, Mon
Diamond Peak, Ore 5590
Electric, Mon
Emigrant, Mon10624
Estes, Id
Fremont, Wy. T:
Gardner, Cal
Globe Peak, Nev
Grand Teton, 1d 13691
Holy Cross, Col
Hood, Or
Jefferson, Or 90201

	Kaweah, Cal	.14000
	Long's, Col.	1.4971
Γ.	N-1. TA.I.	10000
1	Nebo, Utah	.1200
1	Pike's. Col	.14147
1	Pitt, Or	. 9265
!	Rainier, W T	33444
5		10280
5	Snow's, Wy. T	13910
1	San Bernardino, Cal	.11600
1	San Bernardino, Cal Scott, Or	. 8500
	Shasta, Cal	
Ŀj	Ondold, Caller II	10270
L	Snows, wy. L	19946
:	Snow's, Wy. T Sphinx, Mon	.108.0
۰ı	St. Helens, W. T	. 9750
	Thioleon Or	9250
וו		1 4005
)	1yndan, Cal	14999
	*Whitney, Cal	15088
	Tsndall, Cal. *Wilhiney, Cal. Williams, Cal. *Highest Peak in the United States.	.14500
2	*Highest Peals in the United States	
1	mgneser can in the Omteu Guites	

PLACES OF INTEREST

VANCOUVER...-Stanley Park.

Stanley Park, on the outskirts of the city, and of which the citizens are justly proud, is one of the finest parks on the coast and superior to anything out side of San Francisco in the situation it enjoys. Stanley Park is 960 od 4 acres in extent and has a splendid drive nine miles in length around it. The view from its elevated position is superb and no visitor to Vancouver should fail to see it. A great deal of money is being spent in beautifying the park, and assuredly the money will be found to have been well spent.

VANCOUVE -Continued.

Brocton Point-Recreation Grounds. Cambie Street-Recreation Grounds. Zoological Gardens.

V.M.C.A. Parlors, Free Library and Read-ing Rooms, Hastings Street. Bathing Grounds. Hastings Park, Beautiful resorts.

South Park,

Beautiful resorts.

VICTORIA.

- Beacon Hill Park-Overlooking Straits of San Juan de Fuca, commands a view of of San Juan de Fuca, commands a view of surpassing beauty and grandeur. The park is a popular resort of the people of Victoria and games of all kinds are constantly going on there in the day-time. Nature and art have combined in making it one of the loveliest parks on the Pacific coast.
- Clover Point-A short distance east of Bea-con Hill.
- Fowl Bay-Is a charming spot, and the drive there is delightful.
- Gorge The beauty of the scenery surrounding the Gorge is exquisite, and a drive there will well repay the pleasure-seeker. A most en-joyable way of going there is by row-boat from Victoria harbor. It is the picnic camp-ing ground of the residents of Victoria, and visitors to the city should not fail to see this beautiful erect beautiful spot.
- fioliand Point-Commands a fine view of the Straits and entrance to the harbor.
- **Old Cemetery**—Quadra street. Now never used, but well worth a visit by strangers.
- Ross Bay-Where the new cemetery is, will amply repay visiting, as the drive is a charming one.
- Carey Castle-Residence of the Lieutenant Governor.
- **Dunsmuir Castle**—Erected by the late Hon Robert Dunsmuir, with its beautiful grounds, is the finest residence in Victoria and cost over half a million dollars.
- Provincial Museum-Government Buildings; contains a most interesting collection of minerals, fossils, Indian curios, speci-mens of natural history, &c., &c., which should be seen by all visitors.
- Victoria Gardens-A pleasure resort on the Gorge road.

Bay Are beautiful drives for visitors to take. Cordova Oak Bay Cadboro Bay

Mount Tolmic Park--Probably the finest view of Victoria and surrounding country can be had from the top of Mount Tolmie, and the drive there is a delightful one.

Rock Bay-On the road to Esquimalt.

Esquimalt - No visitor should fail to pay a visit to the British naval station, where the Dominion Government have built an im-mense dry-dock, 400 feet in length, 26 in depth, and 90 wide at the entrance. There are always soveral men-of war lying in Esquimalt harbor, and visitors are not only allowed on board, but every attention paid to them in showing them over the ships. If to them in showing them over the ships.

can be reached in fifteen minutes by tram car, but the drive by hack will also be found most enjoyable.

- Outer Wharf-Where ocean steamers land will repay a visit.
- Indian Reserve-A large number of In-dians are generally camped on this reserve, which is situated on the west side of the harbor.
- ricultural Grounds-Contain a fine exposition building. The electric cars run Agricultural out to the grounds.
- Caledonia Park-Is used daily during the summer months for athletic sports.
- hawnigan Lake-Is a delightful spot on the E. & N. Railway, and is well worth a trip. There is a hotel, pleasure boats and good fishing in the lake.
- buncan's—Is another place worthy of a visit, there being excellent fishing in the neighbor-hood. In fact, a couple or three days can be well spent in visiting one or two of the beautiful places on the E. & N. R.R. line. The scenery along the road at several points is sound is grand.
- Goldstream-Also on the E. & N. R. R. line, where there is a comfortable hotel and good fishing.
- Stanich [North and South]-The drive out the Saanich road is one of the most beautiful in the neighborhood of Victoria.

NEW WESTMINSTER.

- Queen's Park—The rark comprises about 80 acres only a portion of which is improved, the rest being native trees. In this park are Athletic Gr unds, the Exhibition suildings, and the park green house. The situation of the park is excellent, commanding a view of the park is excellent, commanding a view of the Fraser river and Mount Baker.
- Sawmills-The Royal City Mills and Fac-tories and the Brunette Sawmiliz are within the city limits, while the Ross-Maclaren Sawmills are about two miles distant.
- Canneries-There is one cannery in the city. and about 15 on the river between the city the straits. All these are easily reached by steamer from the city duily.

The Provincial Penitentiary and the Provincial Asylum are situated in the city The Public Library Building was erected by the corporation als cost of \$24,000, and is well equipped as a library and reading room. The Y.M.C.A. Building is a fine brick building.

OUTSIDE THE OITY.

- Pitt Lake-This is a beautiful sheet of water about 20 miles distant, easily reached by water. The scenery is exceedingly fine, and it is a place of resort for excursionists.
- Burrard Inlet-Port Moody, at the head of the inlet, is distancebout six miles from the city by wagon road and 12 by railway. From the head of the inlet to English Bay, a dis-tance of 12 miles, there is fine scenery on both sides. The North Arm of Burrard Inlet enters the inlet a shor, distance below Port Moody, and presents some splendid viewe. Vancouver and Moodyville are distant about 20 miles the clarific terms are are are are ded
- 12 miles by electric transvery or wayon road. Boundary Bay--This wate ing place is on the Straits of Georgia, 21 miles from the city by wagon road, and six miles from Ladners, Daily steamer to Ladner's, and wagon road to the bay. Fine sand beach and excellent

connected by railway and steamers with every part of the province, and by rail as well with the United States.

NANAIMO.

- The Mines-No. 1 shaft of the New Vancouver Coal Company's mines, on the esplaunde, a few minutes walk from any part of the city will well repsy a visit. Here are located the company's offices, the power house for the subterranean electric transvay, and the stabl-ing accommodation for the mules and horses. Visitors are allowed to descend the shaft, per-mission being first obtained from the manager. The other mines belonging to this company are also well worth visiting.
- 'The Bastion .- An old Hudson Bay Fort, situated on the waterfront at the end of Fitzwil-liam or Bastion street. It is one of the picturesque relics of the carly days.

The Government Offices and Jail, Containing many curiosities and relics, also Stewart's famous artillery.

Chase River, Nonaimo River, Oyster Bay, These places afford a beau-tiful drive for visitors. Good trout fishing in the rivers and excellent shooting in the neighborhood.

- Mount Henson.-About four miles from the centre of the city, from which one of the most magnificent views on the Island can be enjoyed. A good road has been constructed almost to the summit.
- **Departure Bay.**—A short drive from the city or an easy pull in a rowboat. The scenery here is beautiful. The view across the bay to the far distant Cascade Mountains cannot be equalled.
- Nancose Bay.—A charming settlement to the north of the city, will well repay a visit. Excellent fishing and shooting can be obtained
- **Protection Island.**-Innmediately opposite the city. Can be reached in a few minutes. Here is situated another shaft of the N V Coal Coy. Good shooting can be enjoyed.
- Gabriola Island, or Big Island, is a favorite resort of of sportsmen and artists. The island is easily reached either by sail or row boat, or by the weekly steamer.
- Newcastle Island.-North of Protection Island, is beautifully situated and is the favorite picnickingground for the ctty.
- Boating can be enjoyed in Nanaimo under the most favorable circumstances. In every direction are scattered the beautiful Islands which make Nanaimo's harbor the best protected on the coast, all worthy the visitor's inspection. Sail and rowboats can be easily obtained at low rates.
- just at the northern end of the Chimatown, just at the northern end of the city limits, though not very extensive, is an interesting spot.
- The Public Hospital, Beautifully sit-uated at the top of Franklin street, is a model of cleanliness and all that such an establishment should be. the sfternoon. Visitors are admitted during

<u>(()</u>

bathing grounds in a most clean and healthy part of the country. The cities of Vancouver and New Westminster, The cities of Vancouver and New Westminster,

- Cape Boale--Revolving light; revolves every 30 seconds; east entrance to Barclay Sound. Kept by E. Cox
- Carmanah Point-Group flashing lights, flashing every 10 seconds, with an interval of 30 seconds; north entrance to Juan Fuca Straits; a for horn (steam) sounds a blast of 5 seconds overy minute. W. P. Daykin is the keeper. This is a meterological and telegraph station also.
- Race Rocks-Flash light every 10 seconds. A 12-inch steam whistle gives a blast of 5 seconds every 72 seconds. F. Eastwood, keeper.
- Fisgard-Fixed white light; entrance to Esquimalt. Jos. Dare, keeper.
- Berens Island-Fixed blue light: entrance to Victoria harbor. A fog bell to answer stoamer whistles. A. McKinnon. keeper.
- Discovery Island-Cue fixed white light. Haro Strait. Steam fog horn ; blasts of 8 seconds every minute. R. Brinn, keeper. East Point (Saturna Island)-Revolv-
- ing white light every 30 seconds. Jas. Georgeson, keeper.
- Plumper Pass-Fixed white light. A fog whistle is about to be put in operation. Henry Georgeson, keeper. and Heads-Fixed white light.
- Sand Hamilton Armour, keeper.
- Point Atkinson-Revolving white light. Steam fog horn. Walter Ewin, keeper.
- Brocton Point--White light. A fog bell every 20 seconds. W. D. Jones. keeper.
- Entrance Island-White light. Robert Gray, keeper.
- Yellow Island--White flash light. F. H. Piercey, keeper.


Acreage of Districts in British Columbia.

Kootenay, East and West.	16,500,000
Yale	
Lillooet	
Westminster	
Cariboo	

RESTAURANT Open Day and Night, COMMERCIAL STREET, NANAIMO.

Mrs. M. Schneider, Proprietress

Eastern and Olympian Oysters in Every Style.





THE ONLY TRANS-CONTINENTAL LINE.

Gives a Greater Chance of Routes than any other Railway Leaving the Pacific,

Rates \$10 and \$5 Lower than any other Road.

Luxurious Drawing Room and Sleeping Cars.

Magnificent Dining Cars—Upholstered Tourist Cars--Free Colonist Cars.

No Change of Cars between Vancouver and Montreal.

The line passes through 600 miles of the grandest scenery in the world, embracing the wildest canyons, the highest mountain peaks, and greatest glacier.

Fares \$10 First-Class and \$5 Second-Class LESS than any other Route from San Francisco.

For information as to Rates, lime, Etc., apply to any Agent of the Company, or to

GEO. McL. BROWN, Dist. Pass. Agent, VANCOUVER.

TIME, A.M.	TIME, A.M.	TIME, P.M.	TIME, P.M.	
$\begin{array}{cccccccccccccccccccccccccccccccccccc$	$\begin{array}{cccccccccccccccccccccccccccccccccccc$	$\begin{array}{cccccccccccccccccccccccccccccccccccc$	$\begin{array}{cccccccccccccccccccccccccccccccccccc$	
FRANK S. BARNARD, ALEX. MOUAT, A. HENDERSON,				

DETT DIME ON CITIDO ADD

President.

Secretary.

Superintendent.

VICTORIA TRANSFER CO.

-LIMITED.-----

21 and 23 BROUGHTON STREET, foot of BROAD.

THE ONLY INCORPORTED TRANSFER COMPANY IN THE CITY.



Strangers should not fail to Vis | The Pleasure Resort of Wellington, about two miles out, along a beautiful drive. MERSET HOUSE J. D. DIXON, Proprietor.

Population and Area of British Empire.

POPULATION.

United Kin	gdom	. 38,103,527
British Ind	lia	284,614,147
Dominion of	of Canada	4,833,239
Australasia		4,124,951
Possessions	s in America	1,889,352
"	in Europe	394,053
44	in Asia	4,232,257
"	in Africa	.28,082,643
		• •

AREA.

		square miles.	
United 1	Kingdom	121,115	
British]	India		
Dominio	n of Canada		
Australa	sia		
Possessio	ons in Americ	a, not in-	
cludi	ing Canada	264,627	
Possessic	ns in Europe	121	
**	in Asia		
"	in Africa		
	Total	11 190 513	

1'otal.....11,190,515

Political Divisions of British Columbia.

MAINLAND.

East Kootenay. West Kootenay. Yale. Lillooet. Westminster. NewWestminsterCity Vancouver City. Cariboo. Cassiar.

THE ISLANDS.

Victoria City. Victoria. Esquimalt. Cowichan. The Islands. Nanaimo City. Nanaimo. Alberni. Comox.

Brunswick Hotel

-TEMPERANCE HOUSE--

Jewel Block, Cor. Yates & Douglas Sts. Victoria, B. C.

Newly furnished, Four-story, brick building. Fire-escapes. Electric Bells and Lights. Baths and other modern conveniences.

P. O. Box 541. RATES MODERATE. J. A. GRANT, Prop.

Governors of Canada.

- From Confederation 1867 until November 1868—The Right Hon. Viscount Monck, G.C.M.G.
- From November 1868 until May 1872-The Right Hon. Lord Lisgar, G.C.M.G. From May 1872 until November 1878-
- From May 1872 until November 1878— The Right Hon. the Earl of Dufferin, K.P.K.C.B., G.C.M.G.
- From November 1878 until October 1873
 —The Right Hon. the Marquis of Lorne, K.T., G.C.M.G., P.C. Etc.
 From October 1883 until June 1888—The
- From October 1883 until June 1888-The Most Hon. the Marquis of Lansdown, G.C.M.G., Etc.
- Present Governor-General— The Right Hon. Sir Frederick Arthur Stanley, Baron Stanley of Preston, P.C., G.C.B. now Lord Derby.

ensus of Canada 1891.

Ontario	,114,321
Quebec1	488,535
Nova Scotia	
New Brunswick	321,263
Prince Edward Island	169,078
Manitoba	152,506
British Columbia	98,173
Territories, etc	98,967

Total......4,833,239

BRITISH COLUMBIA.

1871		•	•																						33,586
1881			•	• •										•	•						•				49,459
1891	•	•	• •	•••	•	•	•	•	•	•	•	•	•	•	•	•	•	•	•	•	•	•	•	•	98,173

Brown Jug Cor. Gov. and Fort Sts. Choice Imported Wines, Liquors and Cigars.

from 11 a. m. to 2 p. m. M. POWERS, Prop. VICTORIA, B.C.

COLONIAL HOTEL

J. B. Latremonille, Prop.

Neat clean and airy rooms, by day, week or month. Rates, room and board from \$1 00 upwards.

KAMLOOPS, B. C.

J. S. SMITH Bectric Bells and d other modern ences. RATES MODERATE. IT, Prop.

87

...

ESQUIMALT GRAVING DOCK.

SCALE OF CHARGES.

- 2. Width of Gates..... 65 feet.
- 3. Depth of water, varying from 27 ft. to 29 ft. 6 in. at springs, according to season of year.

The use of the Dock will be subject to the following tariff, viz. :

Gross Tonnage of Vessels.	For the first day of docking.	for each follow- ing day including the undocking day.
TONS.		PER TON.
For all vessels up to 1000	\$400 00	10 cents.
From 1000 to 2000		8 cents.
" 2000 to 3000	600 00	6 cents.
" 3000 to 6000		5 cents.

All fractional parts of 50 tons to be counted and paid for as 50 tons. Cargoes to be charged at the same rates as tonnage, and no charge for ballast. Each day to be counted from 7 a.m. to 7 a.m., and each fractional part of a day will be charged as one day.

No reduction will be allowed for Sundays and holidays.

N. B.—No vessel will be admitted into the Dock until she has been duly entered in accordance with rule and regulation No. 1, on the entry books in the Dock Master's office, nor until after the sum of two hundred dollars (\$200.00) shall have been paid to the Dock Master as an entrance fee.

Money Orders on Foreign Countries, &c., Valued in English Money.

TABLE showing the amounts in Canadian money to be paid for Money Orders drawn on the United Kingdom, Constantinople, Panama, Smyrna, Jamaica, Queensland, Victoria, New South Wales, Tasmania, New Zealand, Barbados, Bermuda and Leeward Islands.

Amount payable in Dollars English Money.	Amount payable in English Money.	Amount payable in English Money. Dollars and cents.	Amount payable in English Money. Dollars and cents.
$\begin{array}{c ccccccccccccccccccccccccccccccccccc$	$ \begin{array}{c ccccccccccccccccccccccccccccccccccc$	$\begin{array}{c ccccccccccccccccccccccccccccccccccc$	$\begin{array}{c ccccccccccccccccccccccccccccccccccc$

BUSINESS DIRECTORY.

For Address and particulars see advertisement indicated by number of page.

VICTORIA

Biscuit Manufacturer PAGE	Hardware: PAGE
M. R. Smith & Co	Nicholles & Renouff
Booksellers Kerr & Begg	Insurance:
Butchers B. C. Cattle Co	Lowenberg, Harris & Co25 Hy. Croft
Coffee and Spice Mills:	Japanese Goods:
Stemler & Earle	Japanese Store
R. J. W. Atwood & Co35	Lunch Rooms:
Dry Goods: David Spencer	Brown Jug
Dentists:	Music Stores:
Lewis Hall23	T. W. Fletcher
Druggists (Wholesale): Langley & Co54	C. A. Lombard & Co33
Financial Agents:	Newspapers:
Henry Croft	The Colonist
А. W. More & Co	Railways: Canadian Pacific Ry85 Northern Pacific RB51
Furniture: Sehl & Co37	Real Estate:
Grocers:	Lowenberg, Harris & Co25
H. Saunders	Hy. Croft45 A. W. More & Co94
Hotels:	Restaurant:
Driard	Jacobs & Ward
Hotel Dallas2	Soda Water: Phillips Bros35
Shawnigan Lake Hotel	Sporting Goods
Grand Hotel, Seattle	J. Barnsley & Co
Hotel Victoria43	Steamers
Point Comfort Hotel	Canadian Pacific Navigation Co. 70
R. Ray	Taxidermist Wm. Lindley35

¥

€

Transfer Company PAGE. Victoria Transfer Co	Vinegar Works: PAGE Falconer's43
Tailors A. Gregg & Son72	Wholesale Importers Wilson Bros
Undertakers C. Hayward35	Hudson's Bay Co

VANCOUVER

Auctioneers PAGE	Insurance PAGE
A. Murray Beattie	Innes & Richards15
Boots & Shoes	Men's Furnishings
Mills & Bethune63	Dunlap, Cooke & Co
G. L. Allan	Nursing Institution
J. A. Pyke72	Miss Wilkinson's Home and
Commission Merchants	Nurse's Institute. A Home in
Baker & Leeson	Sickness
Clothing	Oils, Etc,
D. J. McLean & Co63	Julius Wilkinson92
Crockery	Real Estate
Clark's Toronto Variety Hall 92	Innes & Richards15
Dry Goods	J. M. Buxton & Co53
Gordon Drysdale72	Railways
Financial Agents	Canadian Pacific Railway85
J. M. Buxton & Co	Steamship Companies
Innes & Richards15	Union S. S. Co
Fish Dealers	Sheet Iron Works
A. Fader & Co	H. Hatch72
Furnished Rooma	Ships' Supplics
The Secord House	John Leckie
Harness & Saddlery	Transfer Companies
D. Wilson	Vancouver Gurney Cab and De-
B. F. Heney	livery Co43
Hotels	Teaming Thos. Veitch63
Hotel Vancouver 2	Wine Merchants
The Manor House	J. Colcutt & Co
Secord House	J. C. Douglas

Auctioneers PAGE | Hotels PAGE. Windsor Hotel.....16 Boots & Shoes Whitfields......33 Orr & Rendell......60 Hardware **Butchers** VanHouten & Randle.....60 Insurance **Booksellers and Stationers** A. E. Planta & Co.....50 Raper, Raper & Co......29 C. C. McKenzie.....92 Chemists C. Dempster & Co......33 Lumber Mills Candy Factory A. Haslam.....Cover. Cigar Manufacturer **Coal Companies** New Vancouver Coal Co....Cover. Dry Goods Real Estate A. E. Planta & Co50 J. S. Stannard & Co.....63 **Financial Agents** Tailors **General Merchant** Morgan & Comerford......33 Geo. Bevilockway.....60 Transfer Companies

NEW WESTMINSTER

Druggists	PAGE	Hote	ls	
D. S. Curtis & Co	24		Depot Hotel Hotel Douglas	
Groceries and Provisions			Central Hotel	
Chas. McDonough	54	Iron	Works Reid & Currie, Iron	Works35

NANAIMO

.

j

٠,

:

KAMLOOPS

Baker & Grocer PAGE J. S. Smith	Dominion Hotel
Books & Stationery W. P. Slavin	Grand Pacific Hotel41 Cosmopolitan Hotel41 Colonial,Hotel87 Ashcroft Hotel, Ashcroft41
Carriage Works Kamloops Carriage & Wagon Works	Shingle Mills Greely Creek Shingle Mill Co41
Druggists Clarke & Co	Stoves & Tinware James Vair
Furniture M. P. Gordon	Watch Specialist W. H. Stephenson

CABLE ADDRESS: WILLINSON, VANCOUVER.-A.B.C. CODE.

P.O. BOX 765.

Julius Wilkinson

SIR CHARLES PRICE & CO., LONDON,

SEED CRUSHERS, OIL REFINERS, DISTILLERS.

CONTRACTORS TO H. M. GOVERNMENT FOR LUBRICATING AND BURNING OILS.

OFFICE : 617 HASTINGS STREET,

VANCOUVER, B. C.

Clark's Toronto Variety Hall.	C. C. McKENZIE,				
136 Cordova Street, Vancouver,	LAND AGENT, Conveyancer and Accountant.				
Crockery, China, Glassware and	OFFICE:Front Street, Nanaimo. Town Lots and Farms for Sale. Money to Loan on Mortgage at Low Rates.				
P. O. Box 723.	AGENT FOR THE City of London Fire Insurance Co.				

Will be Issued on August 1st, BEGG'S

Pocket :: Guide

TO VICTORIA

The Information in this little Book will be purely of a local character, pertaining solely to Victoria and vicinity.

ALEXANDER BEGG, Publisher.

Office 70 Douglas Street,

VICTORIA, B. C.

MEMORANDUM.

•

MEMORANDUM.

TURNER, BEETON & CO.,

Wharf Street, Victoria, B. C.

H. C. BEETON & Co.,

33 Finsbury Circus, London, Eng.

MERCHANTS & IMPORTERS.

Agents: -North British and Merchantile Insurance Co. Guardian Assurance Co.

La Fonciere Marine Assurance.

Inverness and Balmoral Salmon Canneries, Skeena River.

Terra Nova. Lulu Island and Pacific Coast Canneries. Fraser, River.

A. W. MORE & CO.

-LATE OF-

The Clydesdale Bark, Limited, St. Andrews and Glasgow. The Chartered Bark of India, Australia & Clinia London The Bank of British Columbia, Victoria and Nansimo, B. C

ACCOUNTANTS

REAL ESTATE, INSURANCE, EXCHANGE AND MURIGAGE EROKERS

70 Douglas Street.

AGENTS FOR

The Scottish Union and National Iusurance Co. (Fire.) The British America Assurance Co. (Fire.)

The Federal Life Assurance Co.

The Dominion Building and Loan Association.

The Matsqui Land Company, Limited.

VICTORIA.

Investments made for non-residents. Money Lent on First Mortgage at 8 per cent.

CORRESPONDENCE SOLICITED.

BANKERS :-- The Bank of British North America, Victoria, B. C.

For Sale

Farms and Farming Lands in all parts of the Province. Res.dences and Residence Lots in Victoria. Some Fine Business Properties in Victoria.

NANAIMO SAW MILL

AND____

SASH AND DOOR FACTORY,

A. HASLAM, PROPRIETOR.

Office: Mill Street, - NANAIMO, B. C.

P. O. Box 35.

Telephone Call 1-9.

A COMPLETE STOCK OF

ROUGH & DRESSED LUMBER,

SHINGLES, LATHS AND PICKETS,

DOORS. WINDOWS. BLINDS, MOULDING, TURNING,

SCROLL SAWING,

AND ALL KINDS OF WOOD FINISHING,

edar White Pine. Redwood.

Steamer Eistelle.

Harbor and Outside Towing done at Reasonable Rates.

