



CIHM/ICMH **Collection de** microfiches.

## Technical and Bibliographic Notes/Notes techniques et bibliographiques

The Institute has attempted to obtain the best original copy available for filming. Features of this copy which may be bibliographically unique, which may alter any of the images in the reproduction, or which may significantly change the usual method of filming, are checked below.

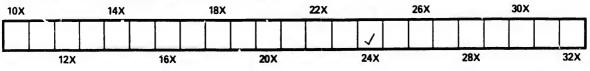
• • •

 $\mathcal{L}$ 

L'Institut a microfilmé le meilleur exemplaire qu'il lui a été possible de se procurer. Les détails de cet exemplaire qui sont peut-être uniques du point de vue bibliographique, qui peuvent modifier une image reproduite, ou qui peuvent exiger une modification dans la méthode normale de filmage sont indiqués ci-dessous.

	Coloured covers/ Couverture de couleur		Coloured pages/ Pages de couleur
	Covers damaged/ Couverture endommagée		Pages damaged/ Pages endommagées
	Covers restored and/or !aminated/ Couverture restaurée et/ou pelliculée		Pages restored and/or laminated/ Pages restaurées et/ou pelliculées
	Cover title missing/ Le titre de couverture manque	$\checkmark$	Pages discoloured, stained or foxed/ Pages décolorées, tachetées ou piquées
	Coloured maps/ Cartes géographiques en couleur		Pages detached/ Pages détachées
	Coloured ink (i.e. other than blue or black)/ Encre de couleur (i.e. autre que ხleue ou noire)		Showthrough/ Transparence
	Coloured plates and/or illustrations/ Planches et/ou illustrations en cculeur		Quality of print varies/ Qualité inégale de l'impression
$\checkmark$	Bound with other material/ Relié avec d'autres documents		Includes supplementary material/ Comprend du matériel supplémentaire
7	Tight binding may cause shadows or distortion along interior margin/ La reliure serrée peut causer de l'ombre ou de la		Only edition available/ Seule éditicn disponible
	distortion le long de la marge intérieure Blank leaves added during restoration may appear within the text. Whenever possible, these have been omitted from filming/ Il sr peut que certaines pages blanches ajoutées lors d'une restauration apparaissent dans le texte, mais, lorsque cela était possible, ces pages n'ont pas été filmées		Pages wholly or partially obscured by errata slips, tissues, etc., have been refilmed to ensure the best possible image/ Les pages totalement ou partiellement obscurcies par un feuillet d'errata, une pelure, etc., ont été filmées à nouveau de façon à obtenir la meilleure image possible.
	Additional comments:/ Commentaires supplémentaires:		

This item is filmed at the reduction ratio checked below/ Ce document est filmé au taux de réduction indiqué ci-dessous.



to

Т

р

ο

fi

C b ti s

S

T S T V

N e b ri ri n

o fi tails du odifier une nage

5

rrata to

pelure, n à The copy filmed here has been reproduced thanks to the generosity of:


National Library of Canada

The images appearing here are the best quality possible considering the condition and legibility of the original copy and in keeping with the filming contract specifications.

Original copies in printed paper covers are filmed beginning with the front cover and ending on the last page with a printed or illustrated impression, or the back cover when appropriate. All other original copies are filmed beginning on the first page with a printed or illustrated impression, and ending on the last page with a printed or illustrated impression.

The last recorded frame on each microfiche shall contain the symbol → (meaning "CON-TINUED"), or the symbol ▼ (meaning "END"), whichever apr\ies.

Maps, plates, charts, etc., may be filmed at different reduction ratios. Those too large to be entirely included in one exposure are filmed beginning in the upper left hand corner, left to right and top to bottom, as many frames as required. The following diagrams illustrate the method:



L'exemplaire filmé fut reproduit grâce à la générosité de:

Bibliothèque nationale du Canada

Les images suivantes ont été reproduites avec le plus grand soin, compte tenu de la condition et de la netteté de l'exemplaire filmé, et en conformité avec les conditions du contrat de filmage.


Les exemplaires originaux don<sup>+</sup> la couverture en papier est imprimée sont filmés en commençant par le premier plat et en terminant soit par la dernière page qui comporte une empreinte d'impression ou d'illustration, soit par le second plat, selon le cas. Tous les autres exemplaires originaux sont filmés en commençant par la première page qui comporte une empreinte d'impression ou d'illustration et en terminant par la dernière page qui comporte une telle empreinte.

Un des symboles suivants apparaîtra sur la dernière image de chaque microfiche, selon le cas: le symbole → signifie "A SUIVRE", le symbole ♥ signifie "FIN".

Les cartes, planches, tableaux, etc., peuvent être filmés à des taux de réduction différents. Lorsque le document est trop grand pour être reproduit en un seul cliché, il est filmé à partir de l'angle supérieur gauche, de gauche à droite, et de haut en bas, en prenant le nombre d'images nécessaire. Les diagrammes suivants illustrent la méthode.



1	2	3
4	5	6



120%

# THE WHITE CITY.

THE

Historical, Biographical and Philanthropical Record

OF

# ILLINOIS,

вү

JOHN MOSES AND PAUL SELBY.

TO WHICH IS ADDED A SKETCH OF THE DISTRICT OF COLUMBIA, THE PRESIDENTS OF THE UNITED STATES, AND ILLINOIS

AT THE

# WORLD'S COLUMBIAN EXPOSITION.


CLASSIFIED AND ILLUSTRATED.

CHICAGO: Chicago World Book Company. 1893. Entered according to Act of Congress in the year 1893, by CHICAGO WORLD BOOK COMPANY, In the office of the Librarian of Congress, at Washington, D. C. M.L. RIGHTS RESERVED.


THE HENRY O. SHEPARD CO., PRINTERS AND BOOK BINDERS, CHICAGO.

F 541 N 42

1 .









FOR MORE THAN FORTY YEARS CONSPICUOUSLY IDENTIFIED WITH THE AGRICULTURAL, ME-CHANICAL AND COMMERCIAL INTERESTS OF THE STATE OF ILLINOIS:


SECRETARY AND VICE-PRESIDENT OF THE STATE BOARD OF AGRICULTURE;

COMMISSIONER FOR ILLINOIS AND THE UNITED STATES TO THE FRENCH UNIVERSAL EXPOSITION OF 1867;

ILLINOIS COMMISSIONER TO THE CENTENNIAL EXPOSITION AT PHILADELPHIA IN 1876;

SECRETARY AND LEADING SPIRIT OF THE CHICAGO INTER-STATE EXPOSITION, AND

DIRECTOR-IN-CHIEF OF THE ILLINOIS EXHIBIT IN THE WORLD'S COLUMBIAN EXPOSITION OF 1893—TESTED IN MANY HON-ORABLE POSITIONS AND FOUND WANTING IN NONE— THIS VOLUME IS RESPECTFULLY DEDICATED BY THE AUTHORS.



# 'Acrostic


T o him who scans this Title Page with care H ow great reward, since he alone can share E ach thought the artist's brain conceived, whose pen C onveyed the picture to the gaze of men. H ere, the "White City;" and 'tis well to see I - n twelve "Trunk Lines" what strong supports there be, C olumns of "Seals" of every State appear: A trached are names, now noted far and near: G rand Arch these Columns crowns, in blocks of stone-O u each a name familiar as your own-W hile Brackets give support. Study them well, O r, on their symbols let your eve now dwell. R ewarded you will be to then pursue L ines practical, artistic—all in view; D ownward your glance should fall to left and right, B eholding Man's and Nature's skill and might. O pen the gateway to the great "World's Fair," O ur own Columbia welcoming you there: K indred, indeed, though other lands, to-day, C laim an allegiance that you gladly pay. O f all the means by which you may attain M ore than a passing view,-true knowledge gain, P ermit the "Gate Ajar" to bring to you A world of vonders, as you glance it through. N ow, our White City ever swings this way; Y ou may its pages read, and will you, pray?

se pen

iere be.

one-

glit,



2



Preface .

#### CHAPTER I.

#### CHAPTER II.

#### CHAPTER III.

#### CHAPTER IV.

#### CHAPTER V.

#### CHAPTER VI.

#### CHAPTER VII.

#### CHAPTER VIII.

 
 The Administrations of Governors Edwards, Reynolds, Duncan, Carlin, Ford and French – Personal and Character Sketches – The Black Hawk, Mormon and Mexican Wars—Internal Improvement Craze—The Lovejoy Murder—Appearanc of New Men iz State Affairs

#### CHAPTER IX.

 The A

Uuder

Three-

List of

Fort S

Dwig .

Grand

Preface

Establi

The Ci

Erectin

The Ne

Attract

George John A Thoma

#### CONTENTS - ILLINO!S.

#### CHAPTER X.

The Admistration of Governor Bissell -Personal Sketch—Gov. John Wood—Campaign of 1860—Lincoln and Yates—The Rebellion—Illinois in the Great Struggle—Peace Meetings in 1863—Camp Douglas Conspiracy—Campaign of 1864—Assassination of Lincoln—The Loyal Women of Illinois—Oglesb-'s Administration . . . 93

#### CHAPTER XI.

Under the Constitution of 1870—From Palmer to Fifer—The Chicago Fire—Sketches of Eminent Men—Palmer, Oglesby, Cullom, Logan, Fifer, etc—National Conventions in Chicago—Political Revolution of 1892—Governor Altgeld . . . . . 107

#### CHAPTER XII.

6

me—Topog

-Henry De

. . . . 17

inois and at

. . . . 27

askia-New

lition—Coneph . . 39

-Governors zed - Early -Early Illi-. . . 46

oval of the Attempt to 59

Ford and ormon and Appearanc ... 69

--Governor nstration-... 83

#### CHAPTER XIII.

List of Executive Officers Under the Territorial and State Governments . . . . . . 142 ILLINOIS INSTITUTIONS.

## 

#### ILLINOIS SOCIETIES.

Grand Army of the Republic-Young Men's Christian Association-Woman's Christian Temperance Union-Christian Endeavor-Epworth League

### PART II.

#### DISTRICT OF COLUMBIA.

Preface	· · · · · · · · · · · · · · · · · · ·
	CHAPTER I.
Establishment of a Federal City	
	CHAPTER II.
The City of Washington	
	CHAPTER III.
Erecting the Capitol	
	CHAPTER IV.
The New Capitol	
	CHAPTER V.
	partments-The Smithsonian Institution-The Washing-
ton Monument—The City	y's Cemc <sup>*</sup> eries-The Soldier's Home-The Corcoran Art
Gallery—washington Sur	purbs—The National Cemetery
	THE PRESIDENTS.

	George Washington .	•	•	•	•	•	•	•		•				•										27
	John Adams																							30
1	Thomas Jefferson																Ì	÷	÷	÷			·	24
	•																	•		•	•	•	•	34

## THE WHITE CITY-CONTENTS.

mes Madison	• •	.39
mes Monroe	• •	44
hu Quincy Adams		45
idrew Jackson		52
artin Van Buren	• •	57
illiam Henry Harrison		60
hu Tyler	• •	63
mes K. Polk		65
chary Taylor		68
illard Fillmore		72
anklin Pierce.		70
mes Buchanan		79
oraham Lincoln		82
ndrew Johnson		87
lysses S. Grant		91
utherford B. Hayes		95
mes A. Garfield		98
nester A. Arthur		101
rover Cleveland		104
cujamin Harrison		107

#### SOCIETIES.

Grand Army of the Republic-Woman's Rel	ief	C	orp	s—	-Se	ons	0	ſ	7et	ter	au	IS-	-I	Dai	ug	ht	er	s oî
Veterans																		110
Young Mei.'s Christian Association																		121
Woman's Christian Temperance Union																		123
Society of Christian Endeavor									•					,				126
Baptist Young People's Union of America .																		

## PART III.

The Columbian Exposition								•									ĩ	
The Board of Directors							•	•	•	•							3	
Board of Reference and Control	۱.			:		•						•			•		5	
The Board of Lady Managers .																	7	

#### PROMINENT WORLD'S FAIR OFFICIALS.

Thomas Wetherell Palmer
Lyman J. Gage
William T. Baker,
Harlow N. Higinbotham
Ferdinand W. Peck
Anthony F. Seeberger
Charles Carroll Bonney
Thomas B. Bryan
John T. Dickinson
Gen. George R. Davis
Daniel Hudson Burnham
Moses P. Handy
John Wellburn Root
John Parker Reynolds
ILLINOIS AT THE WORLD'S FAIR.
Illinois State Building
Woman's Department

4

xiv

Depart Departs Woman Admini Govern Manufa Art Pal Machin Woman Horticu Electric Agricult Fisheric Mines a Transpc

Ø

٢

#### CONTENTS-ILLINOIS.

#### ILLINOIS EXHIBITS.

Department A	5
Department B	2
Department D	6
Department E	6
Department F	8
Department G	o
Department II.	4
Department J	9
Department K	3
Department L	6
Department M	9
Department N	0
Woman's Building	о
Administration Building	6
Government Building	8
Manufactures and Liberal Arts	0
Art Palace	o
Machinery Hall	2
Woman's Building	8
Horticultural Building	o
Electrical Building	4
Agricultural Building	ò
Fisheries Building	4
Mines and Mining Puilding	
Transportation Building	8



# List of Illustrations.

## PART I.

Altgeld, Gov. John P.	19
Armour Institute and Mission	
Asylum for Feeble Minded, Lincoln	77
Board of Trade, Chicago	25
City Hall, Chicago	29
Davis, Chas. E	
Fifer, Joseph W	11
First State House, Kaskaskia	27
Fort Sheridan	47
Fuller, Justice M. W	05
Grant Monument, Chicago	33
Grant, Ulyssus S	97
Harrison, Carter ,	15
Institution for the Blind, Jacksonville	59
Lincoln, Abraham	93
Logan, John A,	01
Masonic Temple, Chicago	39
Moses, John	1
Penitentiary for Insane Criminals, Chester	55
Prairie State, The	5
Present State House, Springfield	5
Relief Map of Illinois	17
Reynolds, John Parker	ix
Second State House, Vandalia	3.
Selby, Paul	vi
Sheridan, Gen. Phil	87
State Normal School, Carbondale	73
State Normal University, Normal	69
State Penitentiary, Joliet	6
Stevenson, Vice President, Adlai E	2
Third State House, Springfield	39
University of Chicago	55
University of Illinois, Champaign	83
W. C. T. U. Temple, Chicago	67
White City, The	x

#### PART U.

Allegorical Painting, National Capitol
Capitol Building, Washington
Congressional Library, National Capitol
Panorama from Dome of the National Capitol
Pennsylvania Avenue from State Department, Washington
State, War and Navy Departments, Washington
Supreme Court Room, National Capitol
Willard, Frances E

xvi

Admini Agricul A. II. / Americ Americ Armou Arthur Art Pa Baker, Bird's e Bonney Bradley Bryan, Buckbe Callaha Candee, Caw's I Chester Chicago Chicago Chicago Columb Comme Congres Davis, ( David, I D. B. F Dickins Dickirs Dought Dunhan D. W. M Dysart, Econom Egglest Electric Fish an Fulkers Funk, I Gage, I Garrard Gilbert, Gould, 1 Grunwa Governi Hamilto Handy, Harvey, Helvetia Higinbo Hoffman Horticul Hostette Illinois \$

## LIST OF ILLUSTRATIONS-ILLINOIS. xvii

#### PART III.

119 153 77125 129 ontispiece . . 11: 27 . . . . 147 105 . . . . 133 97 . 115 59 93 . 101 139 v 55 5 51 17 ix 33 vii 87 73 69 . . 63 . 123 . . 39 . . 155 . . 83 . . 167 . . xi . .

17 . . 13 . . 23 7 . 11 . . ontispiece . . 23 . . 125

Administration Building	. 7	7
Agricultural Building	. 14	.1
A. H. Andrews & Co., 215 Wabash Ave., Chicago	. 10	9
American Radiator Co., 111 Lake St., Chicago	. 9	5
American Reflector Co., 80 Jackson St., Chicago	. 10	5
Armour & Co., Home Ins. Building, Chicago		1
Arthur Dixon Transfer Co., 305 Fifth Ave., Chicago	16	$\epsilon$
Art Palace	. 12	1
Baker, William T		7
Bird's eye view of the White City	. 7	5
Bonney, C. C	. 1	5
Bradley, J. H.	. 3	I
Bryan, Thomas B.		
Buckbee, William, Rockford, Ill.	. 13	2
Callahan, Miss Mary		
Candee, Mrs. Isabella L.	. 3	
Caw's Ink & Pen Co, New York, N. Y.		
Chester, E. E.		-
Chicago Cottage Organ Co., 215 Wabash Ave., Chicago		
Chicago Herald, 158 Washington St., Chicago		
Chicago Medical and Surgical Institute, 30 Van Baren St., Chicago		
Columbia Rubber Works Co., Lake and La Salle Sts., Chicago		
Commercial Cable System, Broad and Wall Sts., New York		
Congress of Nations, William F. Cody		
Davis, Geo. R.		
David, E. B.		
D. B. Fisk & Co., Wabash Ave. and Washington St., Chicago		-
Dickinson, John T.	. 1	•
Dickirson, James K.	. 3	-
Doughtery's New England Mince Meat, 210 Washington Bcul., Chicago	· 5	
Dunham, M. W., Oaklawn Stud, Wayne, Ill.		-
D. W. McNeal Co., 19-241 Wabash Ave., Chicago	. 14	•
Dysart, S	. 1	
Economy Heaters, 82 Lake St., Chicago		
Eggleston, Melette & Brownell, 207 Tacoma Bldg., Chicago		
Electrical Building		
Fish and Fisheries Building		-
Fulkerson, W. H.		
Funk, Lafayette		
Gage, Lyman J.		
Garrard, W. C		
Gilbert, Mrs. Frances $L_{4}$ .		-
		-
Gould, Mrs. Marcia Louise		-
Government Building		
Hamilton, Mme. E., 48 Van Buren St., Chicago		
Handy, Moses P		
Harvey, T. W., Harvey, III.		
Helvetia Milk Condensing Co., Highland, Ill.		
Iliginbotham, H. N		9
Hoffman, Josef, Reichenberg, Germany		·
Horticultural Building		
Hostetter, A. B.		
Illinois State Board	29-3	1

## THE WHITE CITY-LIST OF ILLUSTRATIONS.

Illinois State Building
Illinois Woman's Exhibit
Illinois Woman's Board
Johns, S. W
Judy, J. W
Keeley Cure, Dwight, III
Liebig Company, Antwerp, Eelginm
Lyon & Healy, 156 State St., Chicago
Machinery Hall
Manufactures and Liberal Arts Building
Marshall Field & Co., Washington and State Sts., Chicago
McCormick Reapers, 212 Market St., Chicago
Metropolitan Business College, Monroe St. and Michigan Ave., Chicago 100
Mines and Mining Building
Moline Plow Co., Moline, Ill
Oglesby, Mrs. Richard J
Owen Electric Belt and Appliance Co., 191 State St., Chicago
Pace, F. C
Palmer, Mrs. Potter
Palmer, Thomas W
Patton, Mrs. Francine E
Pearce, J. Irving
Pease Piano Co., 46 Jackson St., Chicago
Peck, Ferdinand W.
Peninsular Stove Co., 79 Wabash Ave., Chicago
Peter Henderson & Co., 35 Cortlandt St., New York
Pullen, B
Pullman Palace Car Co., Pullman, Ill.
Seeberger, A. F
Shepard, Mrs. Frances Welles
Siegel, Cooper & Co., Van Buren and State Sts., Chicago
Solumer Pianos, The Thompson Music Co., 367 Wabash Ave., Chicago
Spaulding, A. G., 108 Madison St., Chicago
Sprague, Warner & Co., 17 Randolph St., Chicago
Stevens, C.A.&Bros., 111 State St., Chicago
Stryker, W. D
Stryker, W. D
Stryker, W. D.       31         Studebaker Bros., 203 Michigan Ave., Chicago       160         Snnlight Soap, Toronto, Ontario       88
Stryker, W. D.       31         Studebaker Bros., 203 Michigan Ave., Chicago       160         Snnlight Soap, Toronto, Ontario       88         The American Boiler Co., Chicago, Illinois       92
Stryker, W. D.       31         Studebaker Bros., 203 Michigan Ave., Chicago       160         Snnlight Soap, Toronto, Ontario       88         The American Boiler Co., Chicago, Illinois       92         The Caligraph, 185 La Salle St., Chicago       127
Stryker, W. D.31Studebaker Bros., 203 Michigan Ave., Chicago160Smulight Soap, Toronto, Ontario88The American Boiler Co., Chicago, Illinois92The Caligraph, 185 La Salle St., Chicago127The Crane Co., 219 S. Jefferson St., Chicago125
Stryker, W. D.31Studebaker Bros., 203 Michigan Ave., Chicago160Smulight Soap, Toronto, Ontario88The American Boiler Co., Chicago, Illinois92The Caligraph, 185 La Salle St., Chicago127The Crane Co., 219 S. Jefferson St., Chicago125The Dayton Autograghic Register Co., Dayton, Ohio86
Stryker, W. D.31Studebaker Bros., 203 Michigan Ave., Chicago160Sunlight Soap, Toronto, Ontario88The American Boiler Co., Chicago, Illinois92The Caligraph, 185 La Salle St., Chicago127The Crane Co., 219 S. Jefferson St., Chicago125The Dayton Autographic Register Co., Dayton, Ohio86The Geo. F. Child Chair Co., 277 Wabash Ave., Chicago104
Stryker, W. D.31Studebaker Bros., 203 Michigan Ave., Chicago160Sunlight Soap, Toronto, Ontario88The American Boiler Co., Chicago, Illinois92The Caligraph, 185 La Salle St., Chicago127The Crane Co., 219 S. Jefferson St., Chicago125The Dayton Autographic Register Co., Dayton, Ohio86The Geo. F. Child Chair Co., 277 Wabash Ave., Chicago104The Gornnully & Jeffery Mfg. Co., 85 Madison St., Chicago163
Stryker, W. D.31Studebaker Bros., 203 Michigan Ave., Chicago160Sunlight Soap, Toronto, Ontario88The American Boiler Co., Chicago, Illinois92The Caligraph, 185 La Salle St., Chicago127The Crane Co., 219 S. Jefferson St., Chicago125The Dayton Autograghic Register Co., Dayton, Ohio86The Geo. F. Child Chair Co., 277 Wabash Ave., Chicago104The Gornnilly & Jeffery Mfg. Co., 85 Madison St., Chicago163The Inter Ocean, Madison and Dearborn Sts., Chicago124
Stryker, W. D.31Studebaker Bros, 203 Michigan Ave., Chicago160Smilight Soap, Toronto, Ontario88The American Boiler Co., Chicago, Illinois92The Caligraph, 185 La Salle St., Chicago127The Caligraph, 185 La Salle St., Chicago125The Dayton Autograghic Register Co., Dayton, Ohio86The Geo. F. Child Chair Co., 277 Wabash Ave., Chicago104The Gornnilly & Jeffery Mfg. Co., 85 Madison St., Chicago163The Ine Ocean, Madison and Dearborn Sts., Chicago124The J. H. Fenton Co., 267 Wabash Ave., Chicago146
Stryker, W. D.31Studebaker Bros., 203 Michigan Ave., Chicago160Smilight Soap, Toronto, Ontario88The American Boiler Co., Chicago, Illinois92The Caligraph, 185 La Salle St., Chicago127The Cane Co., 219 S. Jefferson St., Chicago125The Dayton Autograghic Register Co., Dayton, Ohio86The Gornnilly & Jeffery Mfg. Co., 85 Madison St., Chicago163The Inter Ocean, Madison and Dearborn Sts., Chicago124The J. H. Fenton Co., 267 Wabash Ave., Chicago124The J. H. Fenton Co., 256 S. Clinton St., Chicago91
Stryker, W. D.31Studebaker Bros., 203 Michigan Ave., Chicago160Smilight Soap, Toronto, Ontario88The American Boiler Co., Chicago, Illinois92The Caligraph, 185 La Salle St., Chicago127The Cane Co., 219 S. Jefferson St., Chicago125The Dayton Autograghic Register Co., Dayton, Ohio86The Geo. F. Child Chair Co., 277 Wabash Ave., Chicago104The Inter Ocean, Madison and Dearborn Sts., Chicago124The J. H. Fenton Co., 267 Wabash Ave., Chicago124The J. H. Fenton Co., 267 Wabash Ave., Chicago124The Michigan Stove Co., 256 S. Clinton St., Chicago146The Michigan Stove Co., 256 S. Clinton St., Chicago91The National Cash Register Co., 115 Monroe St., Chicago85
Stryker, W. D.31Studebaker Bros., 203 Michigan Ave., Chicago160Smilight Soap, Toronto, Ontario88The American Boiler Co., Chicago, Illinois92The Caligraph, 185 La Salle St., Chicago127The Cane Co., 219 S. Jefferson St., Chicago125The Dayton Autograghic Register Co., Dayton, Ohio86The Gornnilly & Jeffery Mfg. Co., 85 Madison St., Chicago163The Inter Ocean, Madison and Dearborn Sts., Chicago124The J. H. Fenton Co., 267 Wabash Ave., Chicago124The J. H. Fenton Co., 256 S. Clinton St., Chicago91
Stryker, W. D.       31         Studebaker Bros, 203 Michigan Ave., Chicago       160         Sundight Soap, Toronto, Ontario       88         The American Boiler Co., Chicago, Illinois       92         The Caligraph, 185 La Salle St., Chicago       127         The Crane Co., 219 S. Jefferson St., Chicago       127         The Crane Co., 219 S. Jefferson St., Chicago       125         The Dayton Autograghic Register Co., Dayton, Ohio       86         The Geo. F. Child Chair Co., 277 Wabash Ave., Chicago       163         The Iter Ocean, Madison and Dearborn Sts., Chicago       124         The J. H. Fenton Co., 267 Wabash Ave., Chicago       146         The Michigan Stove Co., 256 S. Cliuton St., Chicago       91         The National Cash Register Co., 115 Monroe St., Chicago       85         The North American Phonograph Co., Masonic Temple, Chicago       138         The Smith-Premier Typewriter Co., 154 Monroe St., Chicago       138
Stryker, W. D.31Studebaker Bros., 203 Michigan Ave., Chicago160Snnlight Soap, Toronto, Ontario88The American Boiler Co., Chicago, Illinois92The Caligraph, 185 La Salle St., Chicago127The Crane Co., 219 S. Jefferson St., Chicago125The Dayton Autographic Register Co., Dayton, Ohio86The Gornnilly & Jeffery Mfg. Co., 85 Madison St., Chicago104The J. H. Fenton Co., 267 Wabash Ave., Chicago124The J. H. Fenton Co., 256 S. Clinton St., Chicago124The J. H. Fenton Co., 256 S. Clinton St., Chicago91The Michigan Stove Co., 256 S. Clinton St., Chicago85The North American Phonograph Co., Masonic Temple, Chicago138

The Me Transpe Van's 2 Virgin, Vittum Washb Wan-Be Wilkin Wiles, Willian Woman Woman Woolf's W. W. Wyman

50


xviii

## 

The Mecker Medicine Co., 260 So. Clark St., Chicago 149	
Transportation Building	
Van's Mexican Hair Restorer, Allen & Co., Inter Ocean Building, Chicago 111	
Virgin, John	
Vittum, D. W	
Washburn, J. M	
Wau-Be-Ke-Chuck, 237 La Salle St., Chicago	
Wilkinson Co., 83 Randolph St., Chicago	
Wiles, Mrs. Robert II	
William's Automatic Car Coupler, Exchange 10, Grand Pacific Hotel, Chicago 165	
Woman's Building	
Woman's Exhibit	
Woolf's Clothing, Halsted and Madison Sts., Chicago	
W. W. Kimball Co., 243 Wabash Ave., Chicago	
Wyman, B. F	



xix





#### DESCRIPTIVE.

LEINOIS, before the coming of the "pale faces," was pecupied by severai flerce and warlike tribes of Indians. The Illinois India: were a owerful confederation of several tribes; they were constantly at war with other Indian tribes and with the whites, until their numbers became cominated that they gave up the struggle and followed their chief, Ducin, to the Indian Territory. The Kickapoos were the relentless des of the whites, with whom they were almost constantly at war. When finally driven from the State they migrated to Mexico to avoid American ruie.

Fur-traders and missionaries from Canada were the first to visit this tand, 10 1973 Father Marquette and the fur-trader, Louis Joliet, reached the Mississippi via the Fox and Wisconsin Rivers, descended it to the of River and paddled up that sluggish stream, everywhere welcomed 1111 with "festivals and peace-pipes" by the Aborigines. In 1079 La Salle and Topti made further explorations, and in 1680 La Salle and Father Hennepin tounded Fort Crêve-Cœur. Kaskaskin and Cahokin were established as olic missions, and soon a flourishing French commerce sprang up tween the Mississippi Valley and the Great Lakes via the fillinois and Chie ago Rivers.

This territory was first settled and governed by the French, first from abce and then from New Orleans, until 1763, when it was ceded to the English. Virginia claimed Illinois as part of her territory by right of ter, and governed it until 1784, when it was ceded, with other territory cha "northwest of the Ohio River," to the United States. Illinois was organized as a Territory in 1809, and became a State in 1818.

TOPOGRAPHY.-Greatest length, north and south, 385 miles: greatest width, 218 miles. Of its 56,650 square miles, 56,000 are land and 650 water. Has 288 streams. Mississippi River forms its western boundary for 700 es. The Ohio and Walmsh Rivers bound the State on the southeast, we line on Lake Michigan, 110 miles. Chicago connected with the Missistippi River by canal to La Salle, and the Illinois River to the Mississippi. Navigable waterways, 4,100 miles. State a vast prairie, well timbered in **mt.by** localities. Elevation from 310 feet at Cairo to 1,110 feet—the highest point in northwest portion of State.

CRICULTURE, HORTICULTURE, &c. -- The soil of Illinois he most uniformly productive in the world, its farm products having hed \$270,000,000 h, one year. Ranks second as a corn producing State, an average crop for 10 years of 227,000,000 bushels. Wheat belt lies ish of Springfield-annual product for 13 years, 30,000,000 bushels. Averout crop over 70,000,000 bushels. The other leading farm products rye, barley, buckwheat, potatoes, hay, grass seed, flaxseed, broom-corn, am, etc. State abounds in fine fruit, and has 300,000 acres of orchards vineyards. The peaches from the Alton country are famous, and the e yield has reached 600,000 bushels. Cherries and plums thrive, and wherries, raspherries and other small fruits are raised in vast quantitla More than 3,000,000 pounds of grapes and 300,000 gallons of wine have produced from the vineyards in a single year. Number of nurseries, seed farms, 21.

VE STOCK. - On account of the immense yield of hay, corn, and , tilinois is especially adapted to stock raising. State ranks first in e of horses, second in swine, and fourth in dairy products. Number of horses in 1890, 1, 123, 973, value, \$83,301,912;

#### SUMMARY. Contraction Provident Liberty 1980

	KASKASKIA 1	
Founded	by Frenchmo	eu.
	i as Territory	
	as State in F	
Populatio	n in 1860	
	** 1870	
**	** 1880	
**	** 1860	
Voting Pe	opulation	
Electoral	Votes	
i' S ilond	resentatives	13-3
State Sem	itors	
<sup>4</sup> Rept	resentatives .	
Area (son	are miles)	
		Mile 55
		113, \$797,000,000
		10 180

Yearly Manufactures...... \*115,000,000

#### LARGEST CITIES.

Chicago	1,438,010
Peoria	41,024
Quincy	31,494
Springfield	24,963
Rockford	23,581
Joliet	23,264

#### LEGAL.

STATUTES OF LIMITATION.

Judgments, 7 years. Open Accounts, 5 years. Notes, 10 years. Redemption Tax Sales, 2 years LIMITATION OF ACTIONS.

Unwritten Contracts, 5 years. Forcelosure Mtg. and Tax Sales, 1 yr. Real Actions in State, 20 years.

HOMESTEAD AND EXEMPTION.

\$1.000 thereon ..... INTEREST.

Legal Rate, 5 per ct. By Contract, 7 per et. Forfeit for Usury, all the Interest. 3 Days Grace

MARRIED WOMEN.

Hold all property acquired by descent, gift or purchase as if unmarried.

ne of horses, second in swine, and rourn in oury products. Summer of norses in 1990, 1, 150,070, value, 700,007,071, ne 5, 5133,250, value, 830,517,479, mile hows, 1,072,473, value, 821,250,330, MINERALS.—The first coal discovered in the United States was near Ottawa, by Father Hennepin. State s second in production of bituminous coal. Coal area, 37,000 square miles, with over 1,000 mines. Product of 12,638,000 tons; value, \$11,755,000. State ranks high in production of limestone, and has 104 quarries. Value of ding stone quarried, \$1,084,556; value of lime produced, \$366,245.

ANUFACTURES .- Illinois leads in manufacture of distilled spirits, ranks fourth in fermented liquors,

the packing of ment, second in production of steel, fourth in pig from. Wool industry important. **DUCATIONAL**.—Students enrolled in common schools, 778,319; permanent school fund over \$12,800,000; pol age, 6-21. Students in private schools, 105,000. Normal University, Normal, over 1,100 students; Southern iois Normal University, Carbondale, 1,400 students; Cook Co. Normal, Chicago; University of Illinois, Urbana, 500 students.

#### MAP INDEX OF ILLINOIS. ------

#### EXPLANATION.

EAPLANTION. Following is an alphabiled just of story county (it), Town, Vil-lage, and Pasimine in the Nate wearling in the Vasass of 166 The population of some small place was not given in the Uni-tion of the State State State of the State S

are Located These size inducting the set of the set of

Map. Gwing to lack of room on Map some small places are emitted, but they will all be found in the list of Towns

Lateratimates give Chicago aver

COR 87184.		POF
A lame		61.88 16.56 14.55 15.30 11.95 35.01 7.65 18.22 15.96
Wad		14,55
Boong		11,10
Bureau	E T	35,01
arroli		18,32
hattmaistp.		42.15
bristian		30,85
Clay	() [B	16,77
Ciluton	····· ·· P 1	17,41
Cant	B in	191.92
Crawford.		15,44
DeKalh.		27,06
Douglas		17,68
Du Page Edgar		27,55
Edwards		6.44
Fayette	N 6	23,34
Ford		17.03
Fulton		43,11
Greepe		23,75
Grandy	E 13	31,02
Hancork	J1	31,90
lenderion		6,87
lenry	E 5	83,35
ackaob		27.B
asper		16,18
lurery	N	14,81
lohueou		15,01
hane		55,01
+ "bdall	D 10	15,10
ake		25,73
a balle		80,19
Awrence.	C 1	26,11
wingston		38,45
de Donough		27.40
teLeas		63,0
IACOB	Кв	SILUE ALL TH
Indison		61,5
ARTING.	······································	24,54
daton		18,08
denanl		13,11
Mouroet		18,54
Montgomery	3 e	30,01
Mamilino	1.9	14,42
hgie.		29.71
'erry		17,52
l'inte		31,00
Pupe	····· T 9	14,01
Puttan		4,73
taudolph		25,04
Rock teland		41,91
same 4. talf	H 10	36,57
Sangamon	·····	61.15
Scott.		16,50
Shelby	····· ₩ ₽	\$1,16
Stephenico	· A 4	\$1,53
Union		11,54
Vermillen	·····	49,90
Warred		11,21
Wayne	Q 10	15,26
White		25,00
Win		67,00
Williament		22,22
Woodford		21,42
		828,35
Ablagdon, Snor Adair, McDonor		POP 1,82 18

Population included in Chicago

THE CHERTY LEDAL MUR 
 Description
 <thDescription</th>
 <thDescription</th>

 Table
 <th

NW NW NW NW NW NW Center, Jul Das's Rank kores. O. Jockson Jules, Couk Mercer Mercer S. De Witz, E. De Witz, E. Bangaam Gruas, H'dolph.

bb, Clark.
bb, Williamenn, Perry
Farren
barren
c, Whileside.
c, Hanrock
d, Barrena
Jo Barrena
Crnter, Jo Day a

A provide a second seco

-----

outburd ...

er, Monia Laboun Her Unik Presk Unik Hig, Unik Hig, Unik The board an, Hrisian Presk Jos & et

Andrew Marken, Sander M

124.8.8.

CHW CCW

# INDEX OF ILLINOIS. MAP

hain Fel rec: tati. Mo total teiny Jack team Ver d'g,i 1'lk Mo

BER OBSIDER OF

Ver Ver

				MAPI
TT. 1 (103, 20	-		POP	TOWN, COUNTY, INDET.
Wide N.W .	DAR'		50	Dismond Lake, Lake
10000 B	and the second s	sta, woodlord NR	X	Oliekermen, Champsign. R.
e, Lasall- %	Taxan .	P-lgar	8	Bieterich, kthatt an 4 Diloo, Tatewell
rell	AL DOGL	not, Credz NK	- X	• Inindurgh, Champaign E
μ. μ	and a	illa Loles R	30	Dinna, Coles,
Cook NR	È.	nk l'or - W	341	Divide, deffersion
KBCH. W	200	wert lost and lim	300	elas, JeSerwa
Me Nerfola), r		antoni (	Ž	Dienn's Apra (see Allen Spra)
a Beband)	an.	Henty Hand NW	443	Doherty, Calintin
Platt	Alertia.	Arriten and Arrive Arri	497	Initon Junction, Cost NE
Mecou,nu (	Corni	, Henry NW	ĕ	Dongld, Cook
Hansson	Enter	A. Look NR	PN N	Donnelleille, Clate
ingelou. C	L'anne	mir, Lock NK	14 95	Donovan, Troquels, Donona Cressing, Coles, R
URAN NP	1000	Matter, Williamann H	40 X	Dorery, Mailson
SAD	1.1	Hul, Saugamon. C.	735	Donglas, Knos
outgomery (* 1	10mm	Wille, Bandelph NW	X	Doupins Part, Cook NE     Dover, Hureau. N
n Coles E	See.	and, IwKaih N	81.8	Downer's Grove, Du P'e NK
re, DeKalb N		Ahelby	202	Docurtile, Randolph
ngalaun C a	100	wgbash HE	- <del>6</del>	· Invessor, Payette
Lavinget II.	1 CCC	Grundy NR	X	Brummond, Will NW
viranee, SR oquula, K Crook SK Bens A, Cosk Nu Iclienty, N Vernalisan k Lean, NW U Will, SK K digar, K Y, Will Sk Y, Will Sk	and the	Auria Williamura . N.K.	110	Unella, MontgomeryU
Beach, Cook NE	C.L.	Rdgat K	X	Diudley, Edgar
Vermilion. E		Ble, Williammin . 8	, ši	Punbar, Blephenson
Will. SE I.	A Design	Hon, Henry NW	ž	Duncan's, Gellatin
ABUS	a distant	prings, Williamson H	19	Duncanville, Crawford
Macoupin. C		tigle.	829	Diundee, Kane
Douglas F	I Jacob	Jasper	×.	Blunksi, ChristianC
J. Cook. NELa		Lemberland R	- 10	Dunisité, (see E. Dubuque)
NUMBER OF STREET		Dervey	š	Dunning, Cook
B. Cook		inda, (nee bluepard ).	250	Duquein, Perry
Rentia C	A	Baint thair	×	Durham, Hancock
Bee Creek)	2	m. (see Healy)	X	Pate & Hollaw Mines, St. Cl'rSW
Pranklin. 9	1	Lake, McHenry	781	Eagle Lake, Will
hirsgo)		Litta Junction, MC.		Early Dawn, Lee.
ee Pin Oak)	18	n Tarendi. Colombia de la colombia d	200	Bashura, Iroquois
De	10	Angs Stat's, Cook NK	150	East Burilogton, Neue N
trognols. R	-	Mill, one Carrier's Na. Nenard	×	Bass Clinton, Whiteside NW
ob. W (cree Mid' Groet) Richland Sh Richland Sh Hills, DuPage N- Hills, DuPage N- Hills, DuPage N- Sw Clark Sw Clark Sw Christian, C NR Christian, Sk Tay S Lame Sk Lame		an, Monitrie C	×	. K. DaSuque, Jo Jiaviess NW
Richland Sk	1	Fark, WillNR	100	A Kast Grots, bu Fage
rd	H	Cook	. X	East Joliei, Will,
Clark SW	3	Juntion, GallatinsR	- 8	<ul> <li>East Lynn, Vermillon,, E</li> <li>East NewLern, Jerney, SW</li> </ul>
unr , Cook . NE	15	Knox	- 58	& Northf'd (see Sherinets le) Easton, Mason, NW
Christian	4	Stephrney	293	East Paw Paw, BeKnib N BEast Provin, Tazewell C
Jay	-	City, HauvorkW	747	<ul> <li>East Flåto, Kaue N</li> <li>East Rockford, Whebigo N</li> </ul>
Jame	N	Stepheneott	331 150	Brat St. LOuis St. Cook
Putnam N	4	astile, Cinton H	321	Eaton, Crawford
NW	6	n McLean 8W	505	Fddyville, Pope
ok		le Junriton, Venn'nK	11,69	• Eden, Proria
equole	19	on, (see McChusky) .	- ×	Edgewater, Cook
KADE	1	dt. F ine Clair HW	200	Edgington, Rock Island NW
bolph	1	Greene	×	Edison Fark, Cook NK
neiby	1	BiephensonNW Sanction, GaleN	455	• Edwards, Proria
oupin	-	SaugamonC	evõ.	son C
Will	in the second	La Salle	232	Pfflerham Effinelant S
WIN NE	1	Henderson	30	Effner, Iroquola
LaSaile	ź	rick, Totewell C	195	<ul> <li>Eggleston, Cook</li> <li>NE</li> </ul>
ngaton C	2	Protection (see Eamond) Protection (NW	101	Ela, Lake
AdamaW	2	ark, LaSalle NK	×	Elburn, Kaus, N
nteomery C	11-7	ark Girb, LaSalle. N	20	El Dara, Pike
Jackson 8		Jackson	X	O Aldera Siding, MeLeau
arren	1	M. Hamilton	195	• El Dorado, Saline
ook	2	L Platt	615J	Atdridge, Edgar
trie	S T	MacoupinC	×	<ul> <li>Eleroy, Stephenson</li></ul>
ddeNW	1	K. Knos	ĭõ	Flida, Winnebago
A, Johnson, S	······································	and in the second secon	185	<ul> <li>Barton J. Lev. And S. Lev. And S.</li></ul>
Madison	1	an, Clark	150	Fikhart, Logan
ion, Henry. NW	1	Perry	- X	Elahorn Grove, Carroll
r. Greene	-	k, Whiteside NW	X	Cikville, Jackson
ee Wool)	1	A Rervan Jo Baview. NW	455	Ellington, Adams
al8	1	Center, Ju Dav's, NW	20 250	Filliststewn, Fillingham
a PlattC	ì	pankakre	50	Fillson, Warren
uint, Al'a'nder S	**	Pike W	X8485×283268655×××384-55×8×2828×828×828×828×8285×282×2828×2×242865×3×242855×3×242855×3×242855×242428×22×25×254555××253555××253555××2535555×2545555	Killaville Fulton
Champalgo E		, Uhampaign	150	Kim Brauch, Wayne
(adison 5	1	E. Ethoghats	15	OElmharst, Du Page
Ciar ew	1	Cross, R'dolph W	×	Rimore, Peoris

UF_	I L.	LINUIS.			
TT. 18586.	POP	7.08.W. 000.011. LADES	P0P	TOWN, COUNTY, INDES	4
aria	<u> </u>	Frankfort Station, Will NE.	7(a) 5.14	Grean's Sielich, Macou 4 Gireaup, Cumberland 8	
	11	Finakila Grove, Les	136	Greenup Hill CumberlandR	
De Maib NR	25	Tranks, BeKalb	×	Girorn Valley, Tazewell . C.	
acuca W	50 50	Prederick, Schujter . W	110	Wirenicke, Kankakre . F	
N K	248	Freedom, La Salie	100	●Greegs Dallare	
u	2.0	Freeport, stephenson NW	0.199	Offretna, Dullage NR	
bipgeton. 0	1.81	French Grove, Peoris	A1	tir mu, Mercer, NW	
80 hW	×	Friend Grove, Wabash. SE Friendaville, Wabash SE	343.3	Bliriggaville, Pike . W	
sit) SR	š	Proglawh, Clinton	50 ×	Grinnell, Massar, SW	
tion, White HK	X	Follershurgh, Hul'age. NK	200	Gauge Internation	
hts, Cork NE Mellaury N	- ž	Print Oracle States -	18	Gronau, Kuikskee F	
M	- Ř	Fultan June , Whiteside NW	- A	Cross Pit. I. Cook NR Gross ple, Harula BE	
NR. NR	55 90	<ul> <li>Funt's Score, McLana BW</li> <li>Farman's, St. Clair. BW</li> </ul>	××	Groune, Kane	
Inibough . WK	-	Fuemun's, M. Clair, M. theorie, saine	619	Grove City, Christian, C	
R		Cinterna, 50 Daviest A.W.	5,030	Grover, Edger	
NB W	ŝ	amaville, Platt	84	Grabb, Jorkma	
KaihN	256	Gallather, Bichlaud	013	Gurnee, Lake	
A1119	100	•talloway, Last-lie	100	Gothrie, Ford	
W db.ad	100	Galuss, Perry	X	Blagarstown, Pajette.	
oli	20	GARDIOWN, Johnson	×.	Hainemille, Labe	
dolphNR	14,010	Gauntown, Johnson, B Dano, Cook NR Uap Grove, Les NR Gather, Ford Real Status	25	Hahnunun, Whiteside . NW	
tenson NW	X	Garden Plain, White's . SW Garden Prairie, Boong N	25	Helf Day, Lake	
Einghant	294	Gurdner & Park, Cook. NR	1,094	Halls, Peoris	
lightin	X	Garfield, La Balle	43	Hambargh, Calhoun, W	
aves k	244	tiariand, Edgar	1d	Hamilton, Hancock W	
togitrie	50 ×	Gravitide, Sain . Clair BW	X	Hamleislurgh, Pops	
Wayne	2,324	Gary, (see Leomire)	×.	Hammond, Platt	
rroll NW	50 16	Gatton, Baugamon	X	Hampshire, Kaue	
rion	600	Viays, Monitrie	999 949	Hampton, Monitrie C.	
rt, CookNR	.×	Gienet, AlanebagoN	8,182	Hundman, Whitelde	
rt, Cook	200	Protection, pain, cluir., we durg, con	×	Handy, Crawford,	
danie W	50 ×	Obsorgetown, Vermilion. R	962 75	Hanover, (see Germantuwh) Isnover, Jo Daviem	
10) C	30	German Pratris, Sang'n, C.	× 831	Hanorer, Saint Listr SW Hanorer Station, Jolla's W	
houghW	71	German Foren, Woodford	1110	Hanson, Shelby	
W Sta	- 34	Clibson City, Ford	1,808	Hardin, Calhonn W	
iteieC	50	Gils, Jasper	50	Harker's Corners, Peorta, G.	
De WittC.	1,547	Billibrida, Brown, W. Gilchrist, Mercer, N.W. Gilcard, Calbonn, W. Gillesole, Maccupin, C.	77	e Hariem, Winnebago, N	
FultonW	2.2.8.7;a×>2.217×48≠×553,a=a;2,××8;×2;a×53,3×2×3,320×8553,512=248,222,223×2;a+1:××45	Lilical, Calibrana. W Gillerajte, Maccopin. C Gillerajte, Maccopin. C Gillerajte, Maccopin. S Gillerajte, Maccopin. S Cillerajt, Cales. S Gillerajt, Ruor ginan S Cillerajt, Const. S Gillerajt, Ruor ginan S Cillerajt, Const. S Gillerajt, Ruor ginan S Gillerajt, Ruor ginan S Gillerajt, Ruor ginan S Gillerajt, Const. S Gillerajte, Const. S Giller	×.	Harmony, Saint Clair	
NE W	X	Gillon, McLean 6W	. ii	Rarpercule, (see Fish Rook) .	
Cook	313 ×	Gilmor, Lake	5.	Harris, Platt	
iteelde NW	25 70	Gilmin, Knox	N	Harrisburgh, Maline, S     Hurrison, Jackton, 8	
ook NE	818	Oladstone, Henderson W	-×	Harrisonville, Monros	
	9.0	Glasford, Peorla	187	Harristown, Macon,	
glas	21	Gieberm, Saugamon C	- 10	Hartford, Ballan, Mclienry,	
RathR	×	Glenroe, Conk	- KA	Hartsville, Pope	
7	292 ×	Giendale, Pope	473	• Harravit Junc., McB'ary N • Harvel, Monigomery C	
lea	35	Gienwood, Cook NR	200	Barvey, Cook	
aou	100 SO	Gudiey, Will	2941	Hnatings, Calboun	
millionE	××	e Tilen i Carboe, Mailson U G Lienree, C. rock	1,174	Hattings, Vermilian E	
Clair	en X	Golden, Adama	466	Havana, Mason NW	
klin	80	Goodenow, Will	200	Hawley, Henry	
Fidgae	X	• Good Hope, McDonough .W	869	Hauthorne, Cook NE	
r, Ogle	827 884	Goodrich, Kanaakee K	90 50	B Hayes, Douglas,	
npion	154	Goose Island, Alexander	30 *	Haynes, Jerney	
LeauSW	10	Goreville, Juhnson	25 50	Hazelhurst, CarrollNW Hazen, AdamsW	
Clatr NW	.095	Gossett, White	19 35	Hastitt, Rock Island	
tion.St'ph'nNW	150	Grade Siding, Lave	×	Hestnaville, Crawlord	
nN hampelgaR	100	Grand Chain, Pulaski	×	<ul> <li>Hegewisch, Cook</li></ul>	
Magrin	2.0	Grand Detour, OglaN	250 825	Henderson, Knos	
Cook NR		Grand View, Edgar	177	Hennepin, Patnam	
r, Cosik NR	8	Granger, Du PagaNE	ŝ	Henning, Vermillon	
gatonO	1,118	Grant, Williamson	ŝ	Herald, White	
liadolph	125	Orant Park, Kankakea E Grantsburgh, Johnson S	840	<ul> <li>All Construction of Number of Numer of Number of Number of Number of Number of Number of Numb</li></ul>	
Junet's,C's NR	8	Grant Norks, Cook NE Granville, Putnam	148	Hermon, Knox	
Lake	651	Grass Lake, Lake	X	Heron, Hamilton	
Madhen	110	Grass Land, Saint Clair, SW	×	Harrin's Ptairie, Williamson's	
uff, JacksonR	80 X	Cravel Pil Siding, DeWittC	~~~~~~~~~~~~~~~~~~~~~~~~~~~~~~~~~~~~~~~	Herrey City, (see Gutten)	
h. Hatrock. W	250 ×	Graymont, Livingston C Gray's Lake, Lake	100	Hettick, Macoupin	
ll	X	Gruprille Junc., Edwards SE	1,999 ×	Hickman, frequels	
unction, Kane N	1711 1,115 182 182 182 182 182 182 182 182 182 182	Greenbush, Warren	ສູ່ມ	Hickory Hill, Marion	
millon	100	Oreen Garden, Will, NR	1.1%	Hicks, Hardin	
111	X	Green Onk, Harran	ŝ	Hippine, Richland SE	

The second state of the se

## MAP INDEX OF ILLINOIS.

	4			A. DOUBTE. INARY.		TOWE. POTERS. 18681.		TOWE. COPATT INT	
					Pot.	Nover, Bourger, Joseph Dermann, Stranden Stranden, Stran	BOP.		18. se
Highlaud Park, Lohn NE	3,163 Junetion City	Yaanwell	X 81	winterwa, Fultan W	19 9.169 3.187 9.65 9.50 9.50 190	OMariun, Willanson 6	150 417 1.514 019	Morrelivilla, Brown	
High Pratrie, 51 Clair CW	Kampenri	altera	ATT LAD	riy, Adains	945	Marines, Salis Clair BW	#1# M	Mornin Caty, White at	was, lavalle . wood, Merrer ernord Park, 1 with the work white work white series white
Righ Switch, Baint & fair BW	Raue, three	cue	Mi .L	hertyrille, lake	850	· Mariry, Filgar	× Sarasse	Moritmutille, throte	annel, Birter
Highrood, (see FL Hisridga)	100 .Kaugtey.	AballoN	0 M 1 1 W	d Houno, Ogin	X	Marlin Je Bernun	10	Mortimer, Bilgar	wints White
Hill, Fflitigham,	125 Skankak	W, Kanbakre R B	X 011	ly, Tusewell	100	Marveilles, Lavalle	1,194	Mus han, shen Mireton Group	Burry, 1 arrest
Hittery, Vermilten	36 OKanona, Fr	fame	250 1103	a, Anguis	851	Marshall, Clark	1,000	Murton Park Cock Nr.	Water tiette
· fiilaberraugh, blootg'r	3,ma) Karber a Ho	ge, Hardin	50 01.	Incesta, logan	8,735	Marshall's Perry, Walt desk	3	Montow, Palon	<ul> <li>Barred</li> <li>Drope</li> <li>Prope</li> <li>Polatic Units</li> <li>Schole Units</li> <l< td=""></l<></ul>
Hill's Licure, McRumough W	PU Auser, () rat	ne W	× Line	ola Part, Cook NE		Marilia, Platt	X	· Messee lile, Prorte	a riten, Doda
# Hilton, Tase well	823 CKaufenan,	M.dimp 0	10 . L	nden wood, Ogle N	160	Martin's Store, Hamilton 8	10	. Mound City, Presst	and a serie of and the series of a series of a series of the series of t
Hidden, Menard	456 Kedron, Gal	Ine	X 014	other, flath	13 M	Martinton, Irequois	176	Monad Station, Brenn B	The Hull, I suffer
Bilinealsonings, Lougias . P	1 1at Bernslutta	tayne	1/8/ [Ja, 159 [Jab	Jasper	ano	• H HVIA, Cook	X	Mount Auburn, Christian i	Biglaund, Croise Biglaund, Croise Biglaund, Frank Biglary Maximum Biglary Maximum Biglary Maximum Biglary Maximum Biglary Josef Biglary, Josef
Hicton, Vermilion, K	× Kernville, V	ayne	30 014	tchfield, Muniquenery, C	3,011	Marysrille, Vernillen	8115	Mt Carbon, (see Marple alases)	anh Long truk
. Hitne, I'telesa	to Arithburg	Adune , N'o'rNW	8 18	terherry, Morgan	10	Wason, Emingham	110	Ofonni Carmel, Walcher,	the Brand Pol
Hitt, La Balle	Y Kellerrille	Adama W	100 141	e Rock, Kendall	190	Manaso Crork, Mansar NW	195	Auuus Arte, Wayne NY	Point, f lark
Houses, (new Grant Park)	× Kenp, Ib	walan E	8 14	ttio York, Warers W	800	Masters, Franklin	X	Mount Greenwid, too h vi	with Labor.
Biloffman, Clinton	120 Kentsplain,	Ford	BUI LAV	rpool, Fallon	130	Mattera, Cost.	190	A Nound Joy, Logan	Reveal, bern
Holder, McLean BW	150 Sendall, En	ndall	X	lewelign Park, Cook. , NR	X	S Mattoon, Coled	1,660	Mount Morris, Ogle V	Shong, Crawfor
Hallts Janetten, Proris 12	110 Nenner's	tlav	X	will, Bangamon	240	Mazwell, Proria	X	• Mount Oilpet, Fords Ag	rener, Shelly
Holly, (see Clare 1	Kennay, D	With C. C.	4V1 0 L	we Haven, Joren Hillion	X	Mayherry, Wayus,	10	<ul> <li>Mis Pleasant, iwe Hound man</li> <li>Muunt Pleasant, Jacksonn</li> </ul>	the Marica.
Holntein, Kanp	50 DKeut, Stor	Couch NW	100 914	schport, Wi	8,549	Maya Biadine, Edgar R	50	Sound Pleasen', Vinkon a	Fallon, Raint I Fallon, Raint I Fall & June 1 Metery, I bamphi
Holus, Perry	X Kentus Jun	ABalle N	6 21	Ma, Iroquota	594	Mayvie Champalgo	10	Maust Pulaski, Legen I	Matrer
Dilemer, Champalga K	917 Kershau Sp	we , Morgan W	X	dgr, Platt. C	100	Mason, Grundy	Exertises+5××***********************************	Mutert Varaum, Jeffu s	inship Labalty
Blimey Hend, Missigoneryt	10 Kuyesport	Cituton	BUD Lengt	u, Edger	28	Meacham, Dullage	- 10	Guweausa, Phellip	Ales, flute au Minster
Biney Creek, Ggle	Bi Kirkapoo, F	eoria	100 Log	anacilie, Jefferson	49	Meadows, McLean	5	Moddy Valley, Jackson	Alust, Metter
Hook, Jefferson	id Ridley, Edg	н	X .	unas, Hendemon W	100	Media, Henderson	410	Muthertowa, Frunklin	fugnoin, Perr
Hoopeden, Venaillen. K	L.011 .Kibourn,	Mason NW	100 BL	minerdville, Blark U minu Mills, Fotos W	D110	Media Station, Henderson W     Medara, Macoupin	de.	Muncie, Vermitten.	Harmony, Baint
Hoosier Frairie, Cley	Bi Alinder, M	siltere	X Lou	g Tree, Bureau	40	.Meharry, McLean	Ex dx	Munsler, LaBalle	Bantiltop
Hondate, Tasewell	471 OKing's, Og	la	NO EL	ng Creek, Harnu	10	Melenes, Cush	Ĕ	Murphreberh, le tans	bir Hruneh, Alen
Hopkins Park, Kankaker K	1m Kingsbury	Whiteslde NW	× Lon	a take, 21 "and	73	Melvin, Furd.	441	Ayrtie, figle	Ministed, Puttok
Hursee, Edgar	tivi Klugston,	IseKalb	295 014	or Point, Livingston Q	BN	Menard, Handulph,	X	Nachusa, Len	mahs, tistinuu
Dilornaby, Macoupio C	10 Ningston's,	Conte	X	ingview, thempalgn	81	Mendeta, Lakalle	EEXXEEX)	Saperville, Dullage VI.	Deargn, Insquole
Horse Prairie, Randulph hW	× • Kinaman,	Grandy N	179 100	mgwonn cook N.R. puden, Payotte N.R.	×15	Menuminee, Jo Daviem NW	67	Nuchtille, Washington a	belda, Knoy ,
Horse Shus Lake, Madison I' Horton Station, I'lksW	id Alete, For	Newald	× 1400	n lake, lake. NE	X	• Meredula, MorganW	EESERSY	Natrona, Manua	Datarlovitie, Dui
Blioward, Champaigh	50 Ninein, C	waressW	× 1.0	ar Bis ptenson	993 100	Meriden, Lanelle	54	Neadmore, Flack	aphiem, Henry.
Bowardaville, Stephenson NW	X Rieliwauker	WinebagoN	150 014	stant, 14 Salle NE	┝┵╬⋻╗╗╬╓╺╶┝╗┲╓╲┲╓╦┍╼╓┨┇╒╛╫╳╱╦╬╲╱╈┇╬╉╲┇╩╓╓╘╤╏╔┟╉╒╫┲┇╓┝┎┲┍┰╱╔╲╱╫┇╘└╔╖╱╁╍╴ ┝┵╬⋻╗╕╬╓╺╶┝╗┲╓╲┲╓╦┍╼╓┨┇╒╛╫╱╱╦╬╲╱┝┇╬╉╲┇╩╓╓╘╤╏╔┟╉╒╫┲┇╓┝┎┲┍┰╱┍╲╱╫┇╘└╔╖╱╁╍╴	Merriano, Wayne	100	Nebo, Piko	A conserved of the second seco
Hubberds, Washington 8	MI OKnights, h	Maron	X Low	den City, Payette	30	Merritt, Scott	498.44×	Nestyville, Morgan W     Nekuma, Heory	Drs. Ja- Lunit.
Highon, McLean,	Th SADEVILLE	Kuoz	128 OL	oblavitie, Clay	457	Metcalf, Edgar	14	Nelson, Lee	Design Prairie, Pe
Hughes, Douglas,	× Koster, K	ankakce	8 6	ioy, FL Clair	×	· Matropolia City, Mause	X	Nroga, Cumberland E	Der hard Mines
Fugo, Donglas	so eHumler, 1	NcLean	10	wder, Sangainon	500	Middle Creek, Haucock W	8,979 30	Nettie Crack, Groudy	Ophard Place, C
Humbodit Park, Cook 5 K	a lars, Dul'as	NE NE	B) LOW	er little, Hamilton	19	Middla Point, White	100	Nevina, Eduar E	Drens, Maron .
Winne, Edgar	133 @ La Clede,	Yayette	10 16	w Point, Woodford . U	¥0	Middiston, (see Long Pestrie)	16 ×	New Athens, Saint & Inir 10W	te, tere 13an)
Humrick, Vermilion	65 ela Cruser,	Hancock	BU DIA	rga, Colea	》 2823년 국가당 · · · · · · · · · · · · · · · · · · ·	a Widfond, Edgar	똜 탒긢훬믠丘×융×멾울×핰킲×맓×닼・뽜엶르듏봌	New Hedford, Barrau	Orsey, Conk.
Huntley, McHeary N	850 Staid, Bur	wau	NO SL	dlow, Champelgn K	195	Miduand City, DeWitt C Midway, Kigar	190	Newbern, Jersey SW	fand, Cork
Blunta City, Jasper	10 Cla Fayrite	wetark	150 Lust	ndon, Whiteside	82	Mier, (see Lansaster)	X	New Boston, Mercer AW New Brighton, M. Clair AW	Ormende, Warr
Hurricane, Dreene	× La Granes	CookNE J	33 Lyu	an Centre, Henry NW	100	Mans' Mation, Macsupin. ()	1943	New Hurnaide, Johnson 6 New Faston, Pike.	Osbern, Hack is
Hurricane, Montgoir IV	10 ela llarpa,	Hancock W 1	109 1.01	eville, McLean	733	Miler, Citaton	-	New Castle, Sallne, s	Osco, Henty
Hutsonville, Crawford	50 Blake Hint	f. lake NE	100	Caffrey, Cook	X	Millard Arenne Court	0.7	New City, Bangamun C.	Cuman, McLean,
Hyde Park, Cook SK	· Ake City,	MouttrieU	110	Chary, Livingston,	×.	Milihrig, Jo Daviess NW		New Denison, Witness #	Lagego, Kendall
Les Track Spur. B'ngm'a, D	S Blake For	wt Laks NE 1	P18	of lush y, Jerney	-	Mill wre, Lake	100	New Dongha, Media-a i'	Oltawa, La Bal
dirwild, Alezander	40 Alakesida,	CoolNA	×	ook, Couk	X	Milledgeville, Carroll	846	Sewell, Vermilles.	r, la Balle
Idlewood, Jefferson	in elate Ville	lakeNK	150 MCC	clowell, Leringston	¥0	Miller's, Madianti,	×	New Grand Chale, Pulashet	Falton.
Blians, Edgar	300 CAke Zurb	ch, Lake NE	10 Mel	lenry, McHenry	878	# Millersburg, ines Haden Bades)	X X X 30 A X 30 A A X 30 A	New Hariford, Plus W	Berile, Hurrau.,
Bilinois L'ity, Bock Island, NW	X @Lamolie.	Bureau	10 10	CHENTY, McHenry N	1,111	Millersville, Christian C	100 V	New Hebren, Gallatin	ngtob, Cunk
• fillopolis, bargamon () • Inthe, Nt. Clair	839 Clanark, C	Valueb	295 McB	teen, Clark	100	Milliagion, Kendall M	801	New Holland, Ligen. C. Are Jordon, Whiteside NW	Gren, Winneba
o Indianoia, Vermillon E	17 Landes Co	wford	10 0 H	cLante, Cowford	N	Mill Shoals, White	801	New Lebanon, DeKalb N	ford, Hebry
Industry, Cook	432 Stanes Del	BangamonO	260 0.10	Lamilton.	М	Mittetadt, Ranst Chetr	114	New Liberty, Pope 8 Newman, Douglas	trk, Johns .
Oingstion, Dul'age NK	50 Lensing, Con	Pinit,	400 + 31 8 M	lismilton.	1,000	Murrille, (met blarbie Bend) A	8	Newmanaville, fass	Ferfiorn, Salut
A lola, Cisy.	50 OLa Prairie	Adams	194 Me?	ort, Manac	3	Miles, Barras,	10	New Milbord, Winnebage N	adar McLenn
Annio, Warren, Henda'n W	10 olarchiand	WorrenW	100 McG	Ver Macounia	50	Milleon, Piko	418	New Palestine, Hand'ph bW	Marino, Fdgur .
Journ Junction, Peoris O	× Dia Balle, I	LaSatle	15 0 H	o Williams, Montgomery()	X	Mineral, Bureas	134	ough. Waddaus	Pelestine, Eran
Birne, Boone	× Latham,	V'nuchagoN	XHAC	edoata, Hamilton	150	Wisconk, Wrestford	***************	New halem, Pike W	<ul> <li>Res. Fallon:</li></ul>
Irondela, Cook N R	a Laur, Jeffer	50BB	150	ackinsw, Tarowell	MB .	• Murs, Champaigh	Red X	Na wten, Jasper	Palmyra, Haron to Alto, Hannito Paloma, Adama
frviow, Mantgomery C	63) Laura, l'e	ortaO	X	telle, Flatt.	X	Minshut Fields, Vermillen, 6	36 - X	Ney, Pellaib.	inter, fare Orland
Firvington, Washington	200 Ola ergne,	Cout	X 01	acon Nacon	6,083	Mission Mines, VermilionE	X	Nilco, Look	Pana Christian
Girwin, Kankakee	125 Lawndate.	Logan	X Mad	acoupin, Maroupin, () Ison, Madison	80	Mitchellaville, Salins	EB+E8×2584251×1458885××××	Alles Cantre, Cook VE Nilwood, Macoupin	Paulors Pangatric
. Island, Lawrence	× Lawn Ridge	Marshall O Mellenry N	NI0 .Mail	adiaon Street, Cook		Nonreppd, SheibyC     Norregil, Effortun	844	Sippersiak, Lake	Bardae, Unite.
Sitasca, DuPageNR	40 eLawren	ceville, L'aceNE	\$63 Mae	yatown, Monroe	100	Mode, ShelbyC	35	Nobie, Bichland	arker, Johnson
Ivanhoe, Lake	200 Lave Stat	NE Ja Davie's N	× 194	nolia, Potnam	-	Misuarto, MaroupinC	100	Nora, Jointiese	Park Manor, Co
ivy Landing, Monroe	12 Bis Lend Mine	Jo Daviess	8 34	nettle, Cook	100	Warotta, Peoria	200	Normal June, McLean NW	Parkside, Cook
Jactsonrille Junc., Mg'n W	X . Icaf Bire	r, OglaN	836	siden, Bureau	810	Moline, Rock Island NW	11,000	Norman, Livingston,	mer, (ard Mills
Jamestown, Clinton	150 Leamington	Gallalin	20 Maž X 9 M	alta, DeKalb	10	Momence, Kankakee	1,635 N	Norsta, Yulton. Will. W	Parnell, DeWitt
GJefferson, Cook	4 Censure, 1	Ht. Clair BW	518 0 M	anchester, Beott, W	408	Monarch, McLean	10	Worth Altan, Madaon C	port. His bland
Jefferson Corner, Whites's NW • Jeffersonville, Wayne 5E	236 Lebanon (	gauon	X Mat	dell, Cook	35	Money Creek, McLess BW	16	Northamplein, Peorla C	Bastans Park, De
Jersey Landing, (bes Eisals)	1, 107 Leiford, F	allo	X	anheim, Cook	50	Munmouth, Warren W	3,8%	North Bettetile, St. t lairs W	Patoka, Marion.
a lewett, t'umberland E	135 Lee Centre,	LeeN	20 .4	anix, Madisca	X	Monroe Centre, OgleN	é	North Cairo, Pulmki	Patterson's, W1
Joetta, Mancork	50   Leverburgh,	Fulton	10 Mar	llius, BurrauN	10	Mont Clare, Cault	100	North Dizon, Lee	atilion, Kendail
Johannisburgh, Washington A	300 Cleithton,	LakoNR	X	ansfield, Pisti	20 833	Monterey, Fulton	90 40	North Bruneton, Cuck NE	Pawers June
Joetts, Hancock		St. Chair	30 BM	antenp, Kankshee	827	Montgomery, Coles	×	a rorth Gien Ellyn, Dul'age	Pay Pay, Les.
Joetta, Hancock. W Johannisburgh, Washington, A Johanburgh, McHenry	119 Lamenion	OOR NE	010 Mag	aple Grove, EdwardsBR	10	Montrost, C.	1.80	Warth Northfield, Cock NC	Bue, Edgal
Joetta, Hancock	119 Lamenion 23,251 Lemont, C 1,000 Lens, Ster	heneug			- 10 <sup>1</sup>	and a second	1.2		In Final Macun
Joetta, Hancock Johannisburgh, Washlauber, A Johanbeurgh, Mellenry Johnesoville, Wayas #Johnesova, Conk	119 23,281 1,000 X Lens, St. Cli 00 Lens, St. Cli 00 Lens, St. Cli 00 Lens, St. Cli 00 00 00 00 00 00 00 00 00 0	henwo	264	aple Park, Kuos		Monthine Clark		North Proris, Peoris,	Pearl, Files
Joetta, Hancock	111 Lamenion 23,251 Lemont, C 1,000 Lens, Ster X Lens, St. Cis 00 Lensborg X Leon, White 10 Leon, White	henoun	264 No.	aple Park, Kuse	N0 50	Moonshine, Clark	X	North Proris, Peoris	Pearl, Pike, Peratonica, Wig Pekia
Joeta, Hancock	111 Clamenton 23,231 Clamont, O 1,000 Clana, Step X Lena, St. Cla 60 Clanaborg X Leon, White 10 Clamore, 1 100 Leo Bark, 3 100 Leo Bark, 3	Salle	× 255 Mai 97 × X	aple Park, Russ. W sle's Mill, Futton. W apleton, Peoria	50 50 501	Moonthine, Clark B Moonthine, Clark B Moore, Crawford B Moreland, Cook NR	*88×	North Fuoria, Peoria	Pearl, Pike, Pecatonica, Wit Pekin, Tatea Pitin Juantion
Joets, Hancock, Wally Johen Disburgth, Wallyry, Markettor, John Diverth, Wilfery, R. Johnstown, Wilfery, R. Johnstown, Coult, Wilfer Johnstown, Coult, Wilfer Johnstown, Wilfer, Diolon is Johnstown, John Johnstown, Sw Jordon, Lee Hordbaum, Sw Jordon, Lee Hordbaum, Sw Jordon, Lee Hordbaum, Sw Jordon, Lee Hordbaum, Sw Jordon, Seret Hordbaum, Sw Johnst, Rock Labend, NW Joy, Mercer M	119 Leansniou 23,281 Leansniou 1,000 Lena, Site, Cis 60 Lena, Stat, Cis 70 Lena, Stat, Cis 70 Lena, Stat, Cis 70 Lena, Stat, Cis 70 Leon, Whit 71 Leon, Whit 71 Leon, Whit 71 Cressile, it 71	ohenson	× 934 97 93 100 97 100 94 100 94 100 100 100 100 100 10000000000000000	apie Park, Kaos. W sle's Mill, Fultos. W apieton, Peoris	50 50 50 16	Moonshine, Clark Moonshine, Clark Mores, Crawford Mares, Crawford Mares, Crawford Moreland, Cook Moreland, Cook Moreland, Cook Moreland, Cook Moreland, Cook Moreland, Cook Moreland, Cook	by + SBXBEEKe	North Fooria, Fooria, S. C. North Pieto, Kune, S. S. North Pieto, Kune, S. S. North Roseland, Cook M. Morth Roseland, Cook M. North Vitca, LaSalie, N. North Vitca, LaSalie, N. Northwest, Cook, S. Northwest, Cook, S. Northwest, Cook, S. S. Northwest, Cook, S. S. S. Northwest, Cook, S.	Pearl, Pike, Pecatonica, Wip Pekin, Tares Pitan Jeneration Biohla, Massac Pengwid, Cham,
Internant Problem         Yes           Water And Data         Yes           Wate		hheseon	× 100 Mar 255 97 × × 100 Mar 255 × × 100 Mar 255 × × 100 Mar	And a second sec	50 50 50 10 11 X	Adding Grown, Bardy, a Kurshow, a	SXEX + SEX	North Gien Elipe, Initiage     Nagh Hockeron, Nr. 195     North NorthReid, Pool     North NorthReid, Pool     North Peorts, Poorts     North Peorts, Poorts     North Springfeld, Bang'no     North Nico, Lassile     Nor	And the second s

٠

# MAP INDEX OF ILLINOIS.

107 10			mar				LLINOIS			
1			TOWR. COCRTT. LEDBE.	POP.	TOWR. COUNTY, INDAL.	POP	TORN. COERTY. INFR.	POP.	TOWR. COURTS, INDRE.	-
33	man famile	85	Perer, Radabis	4100 7480 700 700 700	The second secon	- 10	Alexan and a second a secon	8.0 718	■ Soldiere Home, Adame. W Solbit, Kankakee	N. No.
11	wards in the second sec	TUD	Perry Apringe, Brown	30	Barilin, Coles	878	Baint Augustine, Raog	10月1日 1月1日 1月1日 1月1日 1月1日 1月1日 1月1日 1月1日	ficheman, Do Wild	122222448
L A	innin Meltenry	438 97	Perryle, Jackson	1 × × × × 10 10 10 × × × × 10 10 10 10 10 10 10 10 10 10 10 10 10	Baum, Pupe	18 ×	Wialut Kino, Farette	80	Samaraef, Hallae	474
Ar and	Paper tonth, tonth Ha	97	Persifer, Knus	. X	Havinia, Lake	850	Bant Franchive, Lawr'co NR	435	somulo, Road	548
21	adate Washington 4	110	B Pesotani, ChampalguR	011	Blay, ffehugler W	649 En/0	Baint Jacub, Madiaup . BW	475	Bouth America, Sailon,	40
1.30	a Porest, Cuck	8.0	Petersburg, (see Asteria)	8,163	Rayetile Vermilion	- HI	Baint John, Petry	10.00	in Writela discorte, Kade	ŝ
1.1	a construction of the	61	Potora Cronk, flatilin. AR Potorartile, Morraz. NW	Ň	ftrading, Livinguten. C	100	Balut Lilery, Balut 4 Inir #W	811	Norsell Chicago Hhops, I mile hit	×
	a blue, from	×4558××288217833×88×82858	Chelps, Warryn	AUG X	• Red Hud, Kandelph	×,176 130 × 89 19	Autos Marg's, Hancark	X	Bouth Danesillo, Variabilian E	799
	Anter Pret Macon	C NO	Phillipslown, While BE	150 431 46 100	Hestand, Richland BR	× 89	Baint Morgan, Madison . NW . Notes Provide, icen Van Orluj	X	9 suide Plytaion, Crock	-
1.	maker Martin	10	Philis, Champelgh	85	Heid theit, Birphenson,	10	Baint Boss, Clinfen,	80 80	Houth Highercod, Cn.k hE	
NW .	B Park, Fork . NR Point, Fork	8.171 20	Pices Riufe, Jersey	3	Herd, Hendersen W	100	Chalens, Mariot	1,463	Conit	
32	iette Unicht	Ň	Pierreville, HeKalb	ECSEEXX3	Bred striemp, Bonne. N	8	Bailno Mines, trailatis	114	Agath Frangert, Hop'n HW	×
1	L Harlby C.	anu X	Pleman Station, Plats 0 Pigeon, Jefferman	1.00	Hou reavitie, Johnson, B	- 8	Salt Creek, Its Page	1JU ×	Nouth Hervey, Cook	89 1,008
£ 1	conce, bheller	10	Pike, Vremilion	10	Reinhard, La Balle,	Ň	Salloll, Sagesr	9.0	South Bune, Whiteside: NW	
N 1	Hell, Linngston	017	OPickneyville, Perry	1,299	Well	ж	Hanburn, Johnson	100	Blogth Lynns, Look	(X = D)
	Fallen, Rabet Lair RW Fallen, Baber Rt, Clairf W	X	Pine Rock, Ogle	613 X	Well.	×	· Sandoval, Marion	- 854	. South Disk Park, Crain, NR	
i i	a plagente	XMXX	Pingree Lin.vo, Kano N Pink Praifie, Henry	Elet N	. Hentehler, Band	100	San I Hidge, Grnndy	XX	· Lauth Otherer, La Balle R South Perk, Cook NR	650 10
	Stuby, Laballe	1,04AL 501	Pinkstaff, Law reaco N.R. Pin Dok, Wayge	34 300 300 301 301 4563 100	BRegford, Cook NK	×	Nanda, Tazewell	10 ×	Nouth & Jorist, Proris	1,638
5 14	this & Musselppi June, tenusia	×	Pioper City, Ford	2763	B Reynolds, Palon	Ŕ	Sands Prairie, Tasswell 8	ia	Bouth Ridgeland, Cook NR Mouth Hosekind, Cook NR	X
1.5	tannell	×8735×259	PicAerrille (see Stockiou)	16	Bichards, La Halls	95 93	Wandowly, Alexander B	100	Suiss Apringfield, haugh	XEREX
1.12	haustile, Washington Jagaota, Ferry	X	· Pitteburgh, Balut Clair . HW	1.110	Hichland, Barganon C	161	Sanfocdellie, Whiteside, NW	×	Spankey, Jersey	X
11 11	Ripley, Bond	100	Pittefold Juncture, Piks W	ino	Blichton, Siciloury	418	Sangamon, Bangaman	XX	Npark's Hill, Hardin	110
-	Bendernin Biener Bierer	¥17 97	Plaindeid, Will	100	Hichview, Washington B Rich Woods, Crawford NR	445 ×	Sanger, Bangeman,	× mrt	• Nparta, Handolph	1,819 ×
1		2,6 8,631	Piano, Kendall	1,628	Bicket, Henry	151	Baula Fo, Alexander	60 X	Apencer, Will.	100
1	Darga, Harlus,	1100	Plate Costre, Nane	× 100 803 100 840 1,428 15 95 4341	Bidgebeid, Mettenry	AX 12 12 12 12 12 12 12 12 12 12 12 12 12	Banuminin, Liviugaten	354	Spring Bay, Woodford 0	XXIIIIX
14 11	Berge, Mariug	10	Pleast & Corner, Shelby	XXX	Hidge Prairie, Salut & Lair, BW	X	Maroy, Champaign	78	Apring Creek, inco Del Rey).	×
X	nen, http://enon	4211 1000 9949 M3 850 1000 1000 1000 1000 1125 84 84 1125 84 1125 84 1125 84 1125 1125 1125 1125 1125 1126 1126 1126	Pleasant Riff, Jo Daviess NW Pleasant Hill, Pike	B19	led Alex, Berghammen (1994) Alex, Berghammen (1994) Alexandro (1994) Alexa	1.75	Binybroult, McLenn	850	ORPRINCE FELDING FRE	101 H,163 101 101 101
1.00	Optishe, Juffermin	2\U 100	Pleasant Mound, Bond, B	85 01H	Hiffle, 'lay BRig Son, Frutt	60	Behapville, Ju Havies NW Behapmhurg, Cook	85 50	Spring Garlen, Jeffermin, H	3.02
9	Ar. La balle	802	Pleasant Valley, Ju Davi's NW	- MA	Bille /ville, kaline	120	Behool, White	4	Spring Lake, Meenn	131 131
14 1	pairs of the ALE Constraints of the ALE Const		Flum, Scott. W	1848×58×	all in rule, share- start, and a start, and	8.0	Mehuta Milla, Breens	- BJ	Spring Valley, Adams	
4	Drangerille, Stephenson NW	647 125	Plum Hill, Washington,	75	Rigdey, Brown	8.4	Scone, Vennikan	239	Springville, Unken	× 837 133 133 849 849 849 849 849 849 849 849 849 849
1	Derhard Mines, PeorlaC	100 120	Plymonth, Hancock W	110	Hiving, Chempaign	30 25	Beott Latd, Edger	120	Statings, Madlaon	30
C I	Prens, Maron	40 A0	Pocahontas, Boud	879 12	Blutchey, Will. NE	15	Beotteburgh, McDonough W	ŵ	Stanger, Strphtpaus NW	ž
W	to, the Links	824	Poe, Mouroe	(XXX	River Forrest, Cook	114	Scotterille, tsen Wabash)	-	Nurke, Isee Wayne)	100
8 1	Drach, Cook. NR	ŏ	Polyed, Randolph	1,728	River Inchus, Faint Cirs W	×	Neuvel, Livingston	15	Main Line, Clark	- 8
	Drivane, Morgan	×××150 2012 202 202 202 202 202 202 202 202 202	Pulsgraps, (see ML Carroll)	11	Kireraide Junetien, Cook., NR	្រភ័	& Seaton, Mercer	15	State Line, Vermillon, E Naunton, Marounin, C	ъ <u>8</u>
8 L.	Ormonde, Watersa	10 50	Poueman, Warren	150 10 1,784	. Rouches, Jelerson,	× BST	Becur, Wossfurd	20 879	Stavauger, La Salut	1,819 401 8,930
W	Deborn, Hark Island NW	63 BU	Pontine, LivingstonC	1,784 ×	Bobinson, Crawford 88	×5555	Beester, Usek	111 175	• Sterieville, Randniph BW	601 8,934
K C	talcost, Clay	100	e Poplar City, Mason NW	249 10 859	Robinson's, Bandolph		Selhupr, Saint Cinir, BW	- Â	Onteward, Los	8.0 9.15
NW N	Barge, Kendall	×	Portage Curre, Jo D'vi's NW Portityrun, Rock Island NW	113	Hochester, Hatgamon	1,5%	Seminary, Fayette	1,190	Stickney, Conk	X
	Oltawa, La Nalfo	9,985 X	Port Byron Junction, Rock Island	×	Buck, Pope	80 836	Hepo, Fullan,	×.	Mittiwell, Hanciek	100
, W	Ber, 1a Halle	m	Ports Jackson, Crawford,	××	Hock City, Mepheuson, NW Rock Creek, Hardin	14%	Bieward, Winnelsegn,N	50 80	Stockland, Iroquida	879
18 1 2	Ghiera, Linck Linnat, N. W. Swein, Hieray, M. K. Guenan, N. Carao, M. W. Saro, J. K. Martin, M. W. Saro, J. S. Martin, M. M. Ortawa, L. Natire, L. Ortawa, L. Natire, J. Grand Approach, J. Hailan Mart, La Malin, M. Martin, M. Mart, J. Malan, J. Charlow, M. Schull, M. Barris, M. Martin, M. Barris, M. Martin, J. Ortawa, M. Charlin, J. Ortawa, J. Charlin, J.	×115 ××125 × 22 52 25 53	Portional, Whiteside	XXXXX前指的 加約 約 約	Bochelier, Ople.     Bochelier, Fasganou. U Rock refer, Fasganou. U Rock refer, Wabash	8.0 5.0 5.16 145 150 1.910 23,544 18,654	Mexing, Enemy	3.0	Niock Yards, Cook	×1000 m ×1700 m × 1000 m ×17000 m ×170000 m ×1700000 m ×17000000000000000000000000000000000000
R	Outers, Macon	80 5(N	B Posey, Clinton	73		214	Shahbota Unite, DeKalb, N	150	Stockes White, BR	10
C N	Owaners, Christian	250	Potistown, Peorla C. Powstitus, Hancock	88J 73	Honk Grove, Rephenuin, N.W. • touk Island, B.F., N.W. • Rock Island Jancion, Whiteside	×	Blasron, Henry	50	Bitone, Leo	×
N I	Own, winnebago , refor Printam N. N. refor Printam N. N. Will, Scott , W. Pauling, Scott , W. Pauling, Scott , W. Pauling, Scott , Scott , Scott , Pauling, Scott , Scott , Pauling, Scott , Scott , Pauling, Sco	, X	Prairie Centre, La Salle N     Prairie City, McDonough W	2(A) B) 8	The servers of the se	\$25 897	Sharps L'd'g, (see likekions Gr)	X	Bione Church, Washington	164
1.1	Prille, Bolly, H	X312 + X45 112 + X45 112 + X45 112 12 12 12 12 12 12 12 12 12 12 12 12	Prairie de Pont, Haint Cl'rhW	××0 11 150	Rockwood, Randolph HW	100	Shaw, Lee	40	Stone Quarry, Saint Ci'rsW	No.
1.1	Padar Melenn	×	Prairie Hall, Mason	25	Gloger's Park, Colt NR	× 1,708 50 100 100 100 100 100 100 100	Shawneetown,tialia8P	နေးဆို	Stocker, Baint Linir	270
	Balatine, Cook	45	Prairie Town, Madison,C. Proteie Field, DouglasR	150 ×	Boline, Lake.	- 59 50	Sheffeld, BurranN	993	Stony Island, Cook NR	190
10	Paleatine, Crawford BE	1(10)	@ Preirie View, Lake	× 35 30 100 60 100 50 19	Rollo, DeKalhN     Rollo, PeorlaN	100	Sheldon, Iroquole	110 85	Stradurgh, Bhelby	258
S In	Palenter, Crawford 88 Balenter, Bandolph 8W Palmer, Christian 6 Palmyra, Recoupin 60	4393 500	@ Pre-emplion, Merrer NW	100	Roma, JeRerson. N Romao, Will. NR	26	Sherburnylle, Kankakos R	25 50	Strawn, Livingston	233
ii 1	Palmyra, Recoupin,, C Bo Allo, Betniiton,, P Paloma, Adams,, W	40	Freston, Randolph	100	Book's Creek Lithemian (	\$,800	Sheridan June, Laballe, N	×	Streator Junc., La Salle	
2.1	Binter, Nangamon	××	Price, Lawrence,	10	Bostorough, Randolph C	10	Biermerville, Cook NR	125	Stringtown, (see Fellonia)	X
	Paos, Christian Paula Station, Woodfurd an Instite, Fangamon	8.077	Princeville, Pauris	8,3% 611 25	Hoscos, Winnebago,	600 ×	Abuict, Lake	200	Officinghums, Heuderson, W Officing, Fike	300
C I	Papineau, Iroquota	141 102 4,446	Progress, Union	25 × 44	Rose Bud, Pope	13 50	Shilo Uenter, Champaign,	45	Sturgia, Cook	X
		4,446	B Prospect, Champaign	X	Rosednie, Jerney	40	exhian, Pike	10	Bublette, Lee	60
C II	Parter, Dubinson Parter, Johnson Parter, Burger, Bichland, N Parter, Burger, Cook Parter, Burger, Cook Partella, Cook Partella	19	Prosperity, Franklin	- 100	Rose Hill, Jasper	150	Shirland, Winnebego N	1100	Sugar Creek, Jackson,	ŝ
3	Park Ridge, Coole. NE Park elde, Coole	947 110	Provise, Cook	80	<ul> <li>Hone Hill, Janper,</li></ul>	200	Ahabonier, Fayette	200	Sullivan, Moultvie C Summeriale, Cook	1,465
ĉ	former, (are Mills Prairie)	100 X	Pularki, Hancuck	100	Bosewood, Jefferson	198 .X	Shooting Furk, Cook NE Shop Creek, Montgomery.C	××	Winmmerfield, Saint Clair B	867
W B	Parrish, Franklin	× 50 × 50 × 55	OPuliman, Cook	*	Hosiyn, Cumberland	3	Sibley, Ford	404	Biunimerson, Balat Clair. , R	XX 455
C 1	Deport, Richland	ŝ	Put Creek, FultonW	ŝ	Roslyn, Camberland,	ះដំ	Siding, La Salie	×	Summit, Rock Island	185
	Paretah, Franklin adold, Sangataion Deport, Richland Petian Paret, Ise Will Calarchel, Jawrence, N Panka, Marton, S Blerssa, Groene	XX	Presents (1) we', he'rus pier           Pramehoff, Printellin,	<12821923 + X × 2 × X	<ul> <li>Bosewood, J. Hermon</li></ul>	25	Siegert, Edward,	× 158	<ul> <li>Baller Anser, A. Anne, S.</li> <li>Baller Ander, A. Anne, S.</li> <li>Baller A. S. Anne, S</li></ul>	XXXX95XX
-	Tealize Marton	150 X	Quigley, Rheiby	15	Itoyal, Champalan	15	Silvain, Brown	100	Numents Sid Mon, (and Vienna) Romman, Fulsan	a.o
N 10	atiliou, Kendal)	×17 100	Quincy Junction, Pike	13 13,694 21 21	Roartta, Henderson	100	Silverton, Jasper	× 13	Mumpler, White	1,017
	Pause Junc., Saugamon C		Raccoon, Marion	1		X	Simpsun, Johnson	840 100 100	B Stunter, Lawroure, Nr. Humpter, White, Mr. Sunbeam, Merrer, N. W Sunbeid, Perty, ee Dwight, Managur, ee Dwight, Sunderid, Perty, N. Sunet, N. Sance, N. Sunet, N. Sance, N. Sunet, N. Sance, Warman, M. Sance, Warman, W.	
E a	Paxten, Fer:	1,187	Hadford, Christian C     Radiry, Lee	× 61	Pape, Jefferson	×	Sinciele, Morgan	100	Wanny Hill, Henry	×19.23×23×23.14.51.51.51.51.51.51.51.51.51.51.51.51.51.
N I	Bierth, Adenna	NO X	Radon, Washington	100	Ruaity Lie, Schuyler, W		Skates, Sheihy	100 × 11 290	Sunset, Kabe	
	Pearl, Pike Pearl, Pike Pecatonica, Winnebago, N	828 1.055 6.517	Blaicigh, Baline	PUL	Rush, Jo Daviest	2,8X	Smithborough, Bond8	293	Sittler, Hanopek	135
NUN.	Prim Junetion. Tasebell (	6,817	Blanney, Payette	19	B Russellville, Lawrence	84	Smithfeid, Faltan W	13	Swan Creek, WerrenW Swango, Edgar	103
E I	Presbok a. Winnebago. PAkin Tasewell PAkin Tasewell Pakin Anasae Draged, Lionipaira Panington Politi, NcDan, A Princel, Coxk. Princella, NcDan, M Princella, Provida Politica, Provida	150 300 25 4 50	Hatrigh, Bailne,, W Romeyette, Provins,, U Winney, Fayeta,, S Winney, Fayeta,, S Winney, Fayeta,, S Winney, General S Winney, Sectorson,, S Winney, Sectorson,, S Winney, Cennillow,, S Bankin, Kaint Clair,, S Bankin, La Baile Nanoul, Champagn,, E	NUXXXXXXXXXXXXXXXXXXXXXXXXXXXXXXXXXXXX	<ul> <li>Bitusaeiliville, Lawrence</li></ul>		<ul> <li>Hauthebitt, Warres</li></ul>	. 11	A SPOULA, Mercer	159
	Pranoch Conde		Rankin, Saint fielr SW     Sisskin, Vermillen,	350	Bacramento, White		Salearte, Menen	10, 18, 5, 10, 24, 10, 10, 10, 10, 10, 10, 10, 10, 10, 10	O Sarich D. Ford.	X
	Persone, Will	G 41,024	Biansom, La Paile	1,074	Saidurs, Mason,	34	Balder, Vermilien	: F	Offenmare, DeKain	2,003
- all										

.

-----

MAP	INDEX	OF ILLIN	101S.

www.	COUST?.	25555.	POP.	TOWS.	COPS77.	INDEX.	POP.	-	006 STT.	18045.	POP.	-		THORE.		-	COUSTY.	. 18
ylvan, C		w	×	Tryon'r G	Tore, Melle	N	×	Wabash, W	ayne	NR	30	· Walton	. Kfinghas	BB	25	Wilton (	Center, Will	u
livmert	on 1911		100	• Tucker	Rarkaker Og.d. Tasewell. Hill, Johnse i Sucita, Je		ă,	. Wabneh	White		1	Wam, Ke	wa.Wine	·····	50	• Wia	Washingt	Frant
Jable G	rove, F 1b	w w	400	@ Tucker	. Og.d	W	150	· Waddam	B Grow, R	th's NW	190	Wampiel	Wine, Wine	ebagoN	10	Windom	, Washingt	. uot.
Tullais,	Neesrd		445	Tallamor	o, Tasewell.			e wadswo	THA LARC.	PB	100	· Webbig	a, Narshall	C	1,053			
Ismeio	o, Bond		80	e l'unnei	zini, Johnso		200	Wadswo     Wadswo     Wadswo     Wadswo     Wageners     Wageners	STR. Hours		140	· Wenter	eria, Cool	NE	100	· Wiede	or Park, to	00%
Taman	a Parry		1.000	e inver	Du Page.	M. J. B. W.	1.69	Warmers 1	anding Je	ckm.n fi	- T	a martine	allestille de			WILE II	eld, Uul'age	ρñ.
Tampic	o, Ferry. O, Whitesid , Sangamos opr.	NW.	429				650	Wakefield.	Richland		100	West H	tookive I	nictraw NE NE Nice Ne Nice	- xŵ			
Tonas	. Sapramos	C	×	e Tarpin	Maron. In, Douglas		Y	Wakedeld, Walden,	Coot	NE		Went Div	talos, Conh		~~~~~~~~~~~~~~~~~~~~~~~~~~~~~~~~~~~~~~~	e Wint	baro, Wian	ineha
ansil. P	opt	B	- AS	Tusco	in, Dongian		1.897	🔹 W. Udhel	m Cemeter	w.C.R. NI	X	West Du	nder Kane	N	mî	e Wines	tka Cool	.uema
avior. Or	rie	N	20	Trein Bi	Te. La Balle	N	X				3.8	@ by cat 2	Igin, Kane	N	×			
aylor lit	nie. 11. Franklis	B	20				X	Wales, Ogl	* ·	N	×	West B	nd, Saline,		30			
			23	Udine, K	ane	N	100	b'sies, Ogi Walker, Walker, Walkervili	Macon		40	V'miera	Baratoga, I	nion8	40			
Taylo	rville, Ch	ristian C	2,639	Olah L	lenty	NW	60	· Walter.	WHI	N.B	iñ	· Weeter	n Springs,	Cook NR	48L	Winkere	Ju Daviess	ø.,,,
Tedens	De l'age.		ă	Olary.	Moultrie Pulaski		250	Wall, Jeffe	, OFFEBR.		20					• Wiret	on, Cook .	
reneroi	n, Massig			Undeb 1	oultrie		230	Wall, dene	De Kelb		20	Wast Mal	anoa, nega	dbN	ž	WILL,	Bond	·ry.,,
Pinpie II	see, McDon	mash W	113	A laton	d'hark	····· 🍟	0	Wallace,	A James St.	Deter)	- <del></del>	West 22a	m d. (see it			Wongro	Bong	*****
Tarra (	otta, hicfle	N N	25	Union	Clark		XXX				X	· West h	arannı, N	town NW	0	Walff	erk, William	
erra lia	ate, Hender	W	250	Colon.	Mclienry	N	200	Walbaom, Waldngfor Walnut, Walnut ( Walnut 1	Henderso	0 W	100				Q			
Teuton	olis, Effingi	A	60	Union Ce	nire. Cauche	ria d. E.	50	Waldnefor	d. Will	NK	70	West Jer	nev. filark.		128	Walf	s, Keudali rossing, Wi Mills, Hard	a
			25				125	· Walnut,	Hureau	N	208				800	Wolfe C	TOBSICE, Wil	60
Thacke	TY, Hamilto	m	75	● Unioa	HUL Kapha	¥ ee K	20	· Walnut (	rove, M'I	hon'n. W	20				200	Woirsb	Mille, Hr.rd	dlo.
hactery	ry, Ramiton		X				×	· Walnut ]	102, Mario	u 6	125				X			
			X.	Unier 54	ock Farde, C	OCH.NK		Walnut	unction,	Surreu N	× 55	· Weat A	tucell, Ver	millon E	25	Doow 🌰 🕈	MG2, Jo Der	0vica
Thewy	lie, Iroquo	M	200	Unionvill	e, Massac		.×	Walpole, F	lam liter	rs	22	W PAL NO	infrieid. (=0	e Oak Gila)	.X			
habes, J	Alexander.		100	Unity, A)	Alton, Madi		125	WAIDNE, F	amitton.		147	W PALOE	, McLean.	C	200	• Wood	bury, Camb	therl
Ne GIOT	e, COOE	······	X	upper.	Alton, Maa	BOB, NW	1,909	• Walshvil Waltersbur • Walton,	Print Pone	merye	35	Wantacat	OILL, PLADE	ock.W	800	• wood	tord, woods	Nord
Domai,	Hurrau borong's, C ville, Mont sonville, Fr		190 1	a lisha	ton Sid., Main, Champal Adams	mono P	230	Walton	Lee	N	13	West h	den Dour		×	Wood	ball, Heary	1
Thomas	wille Mont	mimetr (	10	alim.	Adame	W	125	Waltonbor Wandors Wanda, R'ann, I	ough, tial	atin. SE		West Ros	wland Coo	¥ 12 12	3,407	Wund	LAT'D, Je"	1018
Thomas	conville Fr	ankla S	209	Untick, B	hiteside	NW	10	Wnaborg	are Albio	1)	X	West S	alem, Kdw	A	474	Word	awn Part.	7.4
			374				60	P Wanda,	Madieno		30				-	. Wood	a, Madimu.	
Thornk	on. Cook		871	Utica (per	e Beuter)		X	G fann, 1	adison	BW	50	@ West 1	alon, Clar	E	125	Wood	side, Sanger	amon
Thornt	on Junc., (	nok. NK	×				1,700	Wards,	De Witt, .	C	371	· Wgatvi	lie, Vennii	ina	48	Wood	side, Sangar	40 .
hree Mi	on Jusc., Ciel Frairie,	Wasa'n. B	20	Utopie, D	u Page	NR	50	Wards,	saint Clair		X	· Wette	Cross'q.	Vermil'nk	×	• Wee	datock. M	Ac He
			× 39	Valley	u Page. City, Pike . u, De Raib.	W	60	Warter,	nion		¥.	West Y	ark, Craw	Vermil'ak	300	Wood	datock, M villes Adam orth, Iroque	n#
Tice, N	enard	C		Van Bare	ta, De Ralb.	N	84					· Wetauj	, Pulaski.		100	Woodwe	orth, Irequo	ote
icona, I	enard. a Salle Handolph. kory Sutica.	N	×73				X	· Warren,	Jo Davira	NW.	นซิ	Weather	Vicki, (see	Kowanee)	X	Woody,	Greene Vard, Edgi ope	
Tilden,	Haudolph.			e vand	alin, Fayeti ok, Vermili in, Bureau. sinberg Sidi	e	2,144	Warrens Warrens Warrens Warrent Warrent	arec, Dor	MEL. IN L	NOF 1	· Wetnel	Edgar		10	<b>6</b> N 000	Fard, Edg	gar.,
He Pace	ice Birdord	verm'ns	X	V ABOLICO	or, vermin	68B	800	· Warrent	an Varas	·······	20	WORKLAS	d. Alesand	ler		WOOL P	ope	•••••
Tillana	a Gaint Ch		- Ö	Wan St	the bard Side	1 1 4 2	X	· Warroni	on Grove	AFA NR	25	O Wheel	Nandal	ph	1,878	Wood	nog, ogie,	
Tillon	Vermilitor	2	474	· Varna.	Marshall		a na	Warrenvill	e. Dullare	NR	250				200	Worth	en, Madiso. , Cook.	·
Timbu	cioo. Carro	U.NW	- VI	Venedy.	Marshall	ñ	185				X	· Warell	ng. Cook.	NR		Weavyi	ie, Born La	aland.
nos. Pli	s, Saint Ch Vermillion cloo, Carro	NW	148	Penedy	Stotion, W	8.0'1'0.6	X	Wartburg.	liaucock.	W	3,721	Whiledel	d. Burcou.		×	Wria	ki. Colen	
mothy (	Park, Cool	L	15	Yenh Et	lughem	B		Wartburg.	Monroe		65	White	Iall. Green	18 W	1.96	Wright	Grary, Con	nk.
Tinley	Park, Cook		800	• Venice.	. Madison		\$32				××	White I	leath, Plat		100	OW right	Grare, Con laville, Gre	reas
loga, He	neock	W	300				X	Wartrace, Washout	Johnson		X	White H	mes, Unice		×			
Tiskiiw	a, Barean,	N	201	Venice	& Carondel	et Junc.,		· Watero, N	ADC		25	White Ca	k, Montgo	m. mC	25	9. 10 10 10 10 10 10 10 10 10 10 10 10 10	tes, Maron, e, Richland	4
odd a 🗋	olut, Shelbs	· C	75				. X I	Washing	n, Whodh	M	1.301	. WAite	Oak, Saint	Clair: SW	×	W; a000	e, Richland	4
Toted	o, Cumber	1459K	476	e vera, r	ayette	······ 8	100	Wash'gt'	WE, THEFT	Carl VII	1,283	W THE OG	& Point, P	ayetteB	86			
101000.	champaig ershall	n	909	Vern.n	ion Grove, V	1B	273	Not the Ball Br.	n negau,	COOK NE.	1,000	White On	a Springe,	Brown. W	.10	• Xenia	Chay	
Torniin	son, Champ		181	Varmil	ton Edma	enin në	325	· Watara	Knor	W	696	While Fu	COL W DIL	cauce. In W	50	STale.	dialler is	1.623
Tonica.	La Satie	N	472	Vermillio	los, Edgar.	IleN	20	Wataga. O B'nich P	actory, R	nneN	X	White W	cu, Ogie	de li N	×	Vanker	Clay Jasper Hollow, Jo town, Wood	dior
Tonti,	ferion		150 1	• Vermon	nt. Fulton.	W	2,158				1,890	Whitlen's	MIA., (BCC	Konality)	Ŷ			
Topeka	La Satie	NW	141	Vernal, V	ermilion	B	10	Waterini Waterio Watabi Watabi	n, DeKall	N	351	Wieman,	Mia., (see (see Gorn., , Fayette., n, Marshal	an Valley	÷ 2	· Yates	City, Knox	x
Toulo	L. Stark.	C	115	· Varnon	Grundy		200	· Waterto	rn, Rock I	el'n: NW	25	Wilbert	. Fayette.		×	Yates L	City, Knox	lask
Towand	ia, NeLean		402	Verone	Grundy	N	313	• Watapi	in, Iroque	iaE	2,017	• Wilbur	n, Marshal	C	26			
Tower	Hill, Bheitn	· · · · · · · · · · · · · · · · · · ·	545	<ul> <li>Vermuli</li> </ul>	ics. Brown.	W	517	S Watton,	Kungham		326	S Wilder	mar , Salut	Clair.6W	X	• Yello	W Cree s, Su	teph
ncy, Co	ok. Kaukakee	NE	X				. 0	Wanconda,	LASC	NK NK	Sell :	. Wilds:	rod, Cook.	NE		Joch, 8	aint Clair.	
aracy.	Kaukakes.	······	260	Fladuct.	Junction, Ca	DORNE	X	* Wauke	EAR, LAN	NK	4,915	Willerd,	Alaxan.er. de, Cook. Landing,	<u>1.</u>	X	Tork, 4	lerk	
remot	IL, Tasenci	C	1,384	VICtorie,	G. Cast	#	308	Wanpons Waverly Wavland, 8	Morea-	······	1.337	Watar	Landia	NE.	X	Torkio	va, Buresa tville, Ket	4
right's	il, Clinton.		1,384	Vier	a, Johnson.		- A	Wayland S	chavler	w.	10				ŝ	- for	ghlood, Mo	ada
100.0	Coles		ŵ	a Zillia (i	Done Done		100	Wayne,	Dn Pare	NR	175	a William	nahursh M	in the second	30	-Your	guinoa, Mo	Ungs
			ni n	O VIIIA B	rove, Dongli		20.1	Warne Ja	ckeon		×	William	nofield in	NA W	200	Youn	gatown, Wa	arre
rinmo	b. La Salte.	N	80	Viline, Cr.	wiord		25	Waverly Wayland, 2 Wayne, 4 B'ayne, 5 Wayne C Wayner B'auver Febba, 3 Webba, 4	Ity, Wayn	NR	800	William	navilir, Bar	unitrie. C	444	Ynton.	McLeon	
Trivolf	Peuria.		100 1	· Pinelas	nd, Union		- XI	· Waynesv	lile Dewi	u C	368	·Willow	. Jo Davie	NW.	60	#Zacht	ITH. Clinica	
Trousd	h, Le Seite. Peoria. ale, Jo Dav	iens, NW		O Viola, 1	nd, Union	NW	421	B Weaver .	Hill, Uniu	B 6	×	WILlow	Hill, Jano	8NW	450	• Zane	cille, Nonu	LEOR
			ial				3,610	· Febbs, J	cferion		X	● Willow	Springs, (	ookNB	200	azarie	wille, Monty	
			40	• Virgi	nin, Cam	W	2,800	Webu'a Hi	I, Frankli	a		🐽 Wilmet	tte, Conk		1,458			
Troy, M	Ladison	SW	826	O Virgini	In Junction,	CAM W	×	Webu'a Hi Webster, 1	ancock	·····\	125	i 🐽 Wilimiz	ington, Will	N B	1,076	Zif, Wa	The	
	s Joliet)		X				×				117	f 🗰 Willsmi	an. ' > fiath	N	×	Zice, Co		-
	rove. Lt dai	10N	283	VDIO, LA	.e	NE	150	• Weedma	n, sicilean		50	Wilson	Liviaguo	nC	25	Zion St	dilon, lace	s Ma
Troy G			18			C	181					1 W 6405 01	wga, Lichi	ADG6E	- 45	1 @ 2 Ulm	warren	
Troy, M Yor (act Troy G Trumbs	all, White			A Park														
ruro, Kr	all, White	W	10	Vulcon	re. Piatt Monree Piky		X	• Weldon, • Weldon, Welga, Rat • Welfingt	De Witt		400	Wilson's.	Randolph. Switch, Ra		X	žurna,	Warren	ad.,.





TA EATE MARQUET JOLIE LOLIE

ADUG

180

burthur ago s







HERE is a decided tendency to move forward in this world and, in fact, it has become a necessity, if one would keep abreast of the times. Though not always expressed, the thought which lies back of action in these closing Nineteenth Century days is to make the most of opportunities; in other words, to become educated in the various schools which the world affords, and to gain

such knowledge from sources which bring about the best results with the least expenditure of time and labor.

No amount of assurance will enable a publisher of the present day to stem the tide of popular opinion, and force upon the people a work which is lacking in merit, simply by *claiming* he has the best the market affords. *He must prove it.* 

While it is impossible to bring before the reader, in this connection, more than a synopsis of our publication—"The White City"—we desire to briefly cover its most prominent features: As its name implies, it has been brought down to the present period, and has an important connection with the "event" of this century—the Columbian Exposition. Thirty volumes constitute the Series, in which the States and Territories find representation—the larger and older Commonwealths occupying a volume each.

The history of the State—or Territory—occupies first place, and includes its Resources and Industries, Important Societies. Chari Work of premannbia, w its rep the bio forth, admin

tional etecter of futn Churce Men's Union, also be of unto need r furnish State v

each St buildin pictoria of the 2 sion to brough necessa A

voted mentio upon t euce, a affords

#### PREFACE.

Charities and a chapter devoted to its connection with the World's Fair, the authors being well-known writers, and capable of presenting the subject in a most comprehensive and attractive manner. Then follows a brief sketch of the District of Columbia, with which each State and Territory is connected through its representatives in Congress; which is, in turn, succeeded by the biographies of the Presidents of the United States, setting forth, in addition to the life, the most important events of each administration.

The Commonwealths have been invited, through their National and State Commissioners, to contribute such statistics, etcetera, as will be of interest at this particular time, as well as of future value. A similar request has been extended to every Church organization represented in our land; while the Young Men's Christian Association, Women's Christian Temperance Union, Grand Army of the Republic and other Societies have also been solicited to co-operate with us in a work which will be of untold benefit to the States, severally and collectively. We need not particularize where such information has not been furnished us, or has been received too late for publication; such State volume speaks for itself.

Thirty full-page half-tone engravings illustrate the text of each State History, not including the fourteen most important buildings of the Exposition; the District of Columbia is likewise pictorially represented by its chief attractions, while the portraits of the Presidents form a highly valuable and interesting accession to the work. Our State Map will also be appreciated, being brought down to the present, and combining useful data unnecessary to specify in this connection.

A distinctive feature of our publication is the Department devoted to the most prominent EXHIBITS, and we need scarcely mention that it is one of the most valuable, since to the attendant upon the Columbian Exposition, it is an encyclopedia of reference, and to one deprived of the privilege of a personal visit, it affords more practical information than could otherwise be ob-

ward in cessity, Chough ch lies h Cenunities; various o gain results

e preson the *ing* he

n this -"The nt feato the event" dumes s find pying

> place. ieties

#### PREFACE.

tained by months of laborious study; the illustrated pages, produced by our own artists for this publication, alone, lending a charm to what might become monotonous if the old-time methods were here employed. A Classified List covers such exhibits as are not included in this Department.

We trust we shall not be considered guilty of egotism when we claim for "The White City" a most prominent place among the publications of the day. It has received the endorsement of Governors of the States, and the World's Fair Commissioners have spoken words of highest commendation. By the appraisement of the people we are now willing to abide, believing that the substantial character of the work, latest and most valuable information and choice illustrations, cannot but meet the approval of all who give it an unprejudiced perusal.



IMPO



politi organ engen Fran quart years geogr had a Vern of Ne amon Coun distin es, pronding a methods nibits as

m when among ment of ssioners appraiseng that valuable the ap-

# Eistory of Illinois. Chapter I.

## INTRODUCTORY.

IMPORTANCE OF STATE HISTORY —" THE ILLINOIS COUNTRY" — ORIGIN OF THE NAME — TOPOGRAPHY, SOIL, CLIMATE AND NATURAL PRODUCTIONS.

CORRECT understanding of the history of the States is necessary in order to more fully comprehend and illustrate the history of the Nation of which the several States, by their union, form constituent parts. The original States, indeed, as political divisions, are older than the Union and each of them, in their early struggles for existence and autonomy, as well as many of the Territories of a later period, have evolved a history as full of romantic interest as it is of political and moral instruction.

The greater part of the territory which was subsequently organized into the State of Illinois was known and attracted enger attention from the nations of the old world—especially in France, Germany and England—before the close of the third quarter of the seventeenth century. More than one hundred years before the struggle for American Independence began or the geographical division known as the "Territory of the Northwest" had an existence; before the names of Kentucky, Tennessee, Vermont or Ohio had been heard of, and while the early settlers of New England and Virginia were still struggling for a foothold among the Indian tribes on the Atlantic coast, the "Illinois Country" occupied a place on the maps of North America as distinct and definite as New York or Pennsylvania. And from that time forward, until it assumed its position in the Union with the rank of a State, no other section has been the theatre of more momentous and stirring events or has contributed more material, affording interest and instruction to the archæologist, the ethnologist and the historian, than that portion of the American Contiuent now known as the "State of Illinois."

What was known to the early French explorers and their followers and descendants, for the ninety years which intervened between the discoveries of Joliet and LaSalle, down to the surrender of this region to the English, as the "Illinois Country," is described with great clearness and definiteness by Capt. Philip Pittman, an English engineer who made the first survey of the Mississippi River soon after the transfer of the French possessions east of the Mississippi to the British, and who published the result of his observations in London in 1770. In this report, which is evidently a work of the highest authenticity, and is the more valuable because written at a transition period when it was of the first importance to preserve and hand down the facts of early French history to the new occupants of the soil, the boundaries of the "Illinois Country" are defined as follows:

"The Country of the Illinois is bounded by the Mississippi on the west, by the river Illinois on the north, by the Ouabache and Miamis on the east and the Ohio on the south."\*

From this it is evident that the country lying between the Illinois and the Mississippi Rivers to the west and northwest of the former stream, was not regarded as a part of the "Illinois Country," and this agrees generally with the records of the early French explorers, except that they regarded the region which comprehends the site of the present city of Chicago—the importance of which appears to have been appreciated from the first as a connecting link between the Lakes and the upper tributaries of the rivers falling into the Gulf of Mexico—as belonging thereto. a wor by th The r occup (Hain by th the s claim differ

it con so fa Missi cerned by Pi on the Waba the St which peculi State, to the Waba Ohio I the pa "Darl betwee the m Wash the O length State and V river a

<sup>\* &</sup>quot;The present state of the European Settlements on the Mississippi, with a Geographical description of that River by Capt. Philip Pittman, London, printed for J. Nourse, Book-seller to his Majesty, 1770."

#### ILLINOIS - INTRODUCTORY.

11

on with of more aterial, ethnol-. Conti-

d their ervened to the intry," Capt. survey French d who 70. In nticity, period d down he soil. ollows: sissippi abache

en the vest of Illinois e early which he imhe first utaries onging

eograph-Nourse, The "Country" appears to have derived its name from *Inini*, a word of Algonquin origin, signifying "the men," euphemized by the French into *Illini* with the suffix *ois*, signifying "tribe". The root of the term, applied both to the country and the Indians occupying it, has been still further defined as "a perfect man" (Haines on "Indian Names"), and the derivative has been used by the French chroniclers in various forms though always with the same signification—a signification of which the earliest claimants of the appellation, as well as their successors of a different race, have not failed to be duly proud.

It was this region which gave name to the State of which it constituted so large and important a part. Its boundaries, so far as the Wabash and the Ohio Rivers (as well as the Mississippi from the Ohio to the mouth of the Illinois) are concerned, are identical with those given to the "Illinois Country" by Pittman. The State is bounded on the north by Wisconsin; on the east by Lake Michigan, the State of Indiana and the Wabash River; southeast by the Ohio, flowing between it and the State of Kentucky; and west and southwest by the Mississippi, which separates it from the States of Iowa and Missouri. A peculiarity of the Act of Congress defining the boundaries of the State, is the fact that, while the jurisdiction of Illinois extends to the middle of Lake Michigan and also of the channels of the Wabash and the Mississippi, it stops at the north bank of the Ohio River; this seems to have been a sort of concession on the part of the framers of the Act to our proud neighbors of the "Dark and Bloody Ground." Geographically, the State lies between the parallels of 36° 59' and 42° 30' north latitude, and the meridian of 10° 30' and 14° of longitude west from the city of Washington. From its extreme southern limit at the mouth of the Ohio to the Wisconsin boundary on the north, its estimated length is 385 miles, with an extreme breadth, from the Indiana State line to the Mississippi River at a point between Quincy and Warsaw, of 218 miles. Owing to the tortuous course of its river and lake boundaries, which comprise about three-fourths of the whole, its physical outline is extremely irregular. Between the limits described, it has an estimated area of 56,650 square miles, of which 650 square miles is water—the latter being chiefly in Lake Michigan. This area is more than one and one half times that of all New England, Maine being excepted, and is greater than that of any other State east of the Mississippi, except Michigan, Georgia and Florida—Wisconsin lacking only a few hundred square miles of the same.

When these figures are taken into account some idea may be formed of the magnificence of the domain comprised within the limits of the State of Illinois—a domain larger in extent than that of England, more than one-fourth of that of all France and nearly half that of the British Islands, including Scotland and Ireland. The possibilities of such a country, possessing a soil unequaled in fertility, in proportion to its area, by any other State of the Union, and with resources in agriculture, manufactures and commerce unsurpassed in any country on the face of the globe, transcend all human conception.

Lying between the Mississippi and its chief eastern tributary, the Ohio, with the Wabash on the east and intersected from northeast to southwest by the Illinois and its numerous affluents, and with no mountainous region within its limits, Illinois is at once one of the best watered, as well as one of the most level States in the Union. Besides the Sangamon, Kankakee, Fox and Des Plaines Rivers, chief tributaries of the Illinois, and the Kaskaskia draining the region between the Illinois and the Wabash, Rock River, in the northwestern portion of the State, is most important on account of its valuable water-power. All of these streams were regarded as navigable for some sort of craft, during at least a portion of the year, in the early history of the country, and with the magnificent Mississippi along the whole western border, gave to Illinois a larger extent of navigable waters than that of any other single State. Although practical navigation is now limited to the Mississippi, Illinois and Ohiomaking an aggregate of about 1,000 miles-the importance of

the st wholl portal be over ductiv place the be the as genera west. point ( abont is 583 in the spur fi southe over 50 betwee with de species varietio besides cottonnative paw, w berries Most o ther no А ern por

explore

The or

as som

cent up

### ILLINOIS - INTRODUCTORY.

square being id one d, and ssippi, g only

a may within extent of all huding c, posea, by alture, on the

tribusected us af-, Illiof the ankalinois, s and f the ower. ort of pry of whole gable ctical hio ce of the smaller streams, when the people were dependent almost wholly upon some means of water communication for the transportation of heavy commodities as well as for travel, could not be over-estimated, and it is not without its effect upon the productiveness of the soil, now that water transportation has given place to railroads. The whole number of streams shown upon the best maps exceeds 280.

In physical conformation the surface of the State presents the aspect of an inclined plane with a moderate descent in the general direction of the streams toward the south and southwest. Cairo, at the extreme southern end of the State and the point of lowest depression, has an elevation above sea-level of about 300 feet, while the altitude of Lake Michigan at Chicago is 583 feet. The greatest elevation is reached at Scale's Monud in the northwestern part of the State-about 820 feet-while a spur from the Ozark Mountains of Missouri, projected across the southern part of the State, rises in Jackson county to a height of over 500 feet. South of this ridge, the surface of the country between the Ohio and Mississippi Rivers was originally covered with dense forests. These included some of the most valuable species of timber for lumber manufacture, such as the different varieties of oak, walnut, poplar, ash, sugar-maple and cypress, besides elm, linden, hickory, honey-locust, pecan, hack-berry, cotton-wood, sycamore, sassafras, black-gum and beech. The native fruits included the persimmon, wild plum, grape and pawpaw, with various kinds of berries, such as black berries, raspberries, strawberries (in the prairie districts) and some others. Most of these native growths were found along the streams farther north except the cypress, beech, pecan and a few others.

A peculiar feature of the country, in the middle and northern portion of the State which excited the amazement of early explorers, was the vast extent of the prairies or natural meadows. The origin of these has been attributed to various causes, such as some peculiarity of the soil, absence or excess of moisture, recent upheaval of the surface from lakes or some other bodies of

### THE WHITE CITY-HLINOIS.

water, the action of fires, etc. In many sections there seems little to distinguish the soil of the prairies from that of the adjacent woodlands, that may not be accounted for by the character of their vegetation and other causes, for the luxuriant growth of native grasses and other productions has demonstrated that they do not lack in fertility, and the readiness with which trees take root when artificially propagated and protected, has shown that there is nothing in the soil itself unfavorable to their growth. Whatever may have been the original cause of the prairies, however, there is no doubt that annually occurring fires have had much to do in perpetuating their existence and even extending their limits, as the absence of the same agent has tended to favor the encroachments of the forests. While originally regarded as an obstacle to the occupation of the country by a dense population, there is no doubt that their existence has contributed to its rapid development when it was discovered with what ease these apparent wastes could be subdued and how productive they were capable of becoming when once brought under cultivation.

In spite of the uniformity in altitude of the State as a whole, many sections present a variety of surface and a mingling of plain and woodland of the most pleasing character. This is especially the case in some of the prairie districts where the undulating landscape covered with rich herbage and brilliant flowers must have presented to the first explorers a scene of ravishing beauty, which has been enhanced rather than diminished in recent times by the hand of cultivation. Along some of the streams also, especially on the upper Mississippi and Illinois, and at some points on the Ohio, is found scenery of a most picturesque variety.

From this description of the country it will be easy to infer what must have been the varieties of the animal kingdom which here found a home. These included the buffalo, various kinds of deer, the bear, panther, fox, wolf and wild-cat, while swans, geese and ducks covered the lakes and streams. It was a veritable paradise for game, both large and small, and, as well, for their the e multi numb along of gar smalle varieti scason T

readily Illinoi in the passed "Amer miles a below to eigh settlem under o without fertility in the o Ex

Illinois to suddrare sin average the Sta States u ranged mer mea winter t .lorthern from 95°

14

15

ems litdjacent icter of owth of at they es take vn that growth. es, howwe had tending to favor arded as populaed to its se these iey were 11.

a whole, gling of This is here the brilliant scene of n diminsome of Illinois, a most

to infer n which ns kinds e swans, s a verwell, for their native hunters. "One can scarcely travel," wrote one of the earliest priestly explorers, "without finding a prodigious multitude of turkeys, that keep together in flocks often to the number of ten hundred." Beaver, otter and mink were found along the streams. Most of these, especially the larger species of game, have disappeared before the tide of civilization, but the smaller, such as quail, prairie chicken, duck and the different varieties of fish in the streams, protected by law during certain seasons of the year, continue to exist in considerable numbers.


The capabilities of the soil in a region thus situated can be readily understood. In proportion to the extent of its surface, Illinois has a larger area of cultivable land than any other State in the Union, with a soil of superior quality, much of it unsurpassed in natural fertility. This is especially true of the "American Bottom," a region extending a distance of ninety miles along the east bank of the Mississippi, from a few miles below Alton nearly to Chester, and of an average width of five to eight miles. This was the seat of the first permanent white settlement in the Mississippi Valley, and portions of it have been under cultivation from one hundred to one hundred and fifty years without exhaustion. Other smaller areas of scarcely less fertility are found both upon the bottom-lands and in the prairies in the central portions of the States.

Extending through five and one-half degrees of latitude, Illinois has a great variety of climate. Though subject at times to sudden alternations of temperature, these occasions have been rare since the country has been thoroughly settled. Its mean average fer a series of years has been  $48^{\circ}$  in the northern part of the State and  $56^{\circ}$  in the southern, differing little from other States upon the same latitude. The mean winter temperature has ranged from  $25^{\circ}$  in the north to  $34^{\circ}$  in the south, and the summer mean from  $67^{\circ}$  in the north to  $78^{\circ}$  in the south. The extreme winter temperature has seldom fallen below  $20^{\circ}$  below zero in the lorthern portion, while the highest summer temperature ranges from  $95^{\circ}$  to  $102^{\circ}$ . The average difference in temperature between the northern and southern portions of the State is about  $10^{\circ}$ , and the difference in the progress of the seasons for the same sections, from four to six weeks.

Such a wide variety of climate is favorable to the production of nearly all the grains and fruits peculiar to the temperate zone. These belong to the period of development and will be enumerated under the head of "Industries."



0°, and ections, luction e zone. numer-HELFT MAP STATE OF HUNDI RELIEF MAP OF ILLINOIS.



### CHAPTER II.

L

### EARLY EXPLORATIONS.

DISCOVERIES OF JOLIET, MARQUETTE AND LA SALLE—SAD FATE OF THE LATTER—HENRY DE TONTY—THE INDIAN CON-FEDERATION AT "STARVED ROCK."

> HREE powers early became contestants for the occupancy of the North American Continent. The first of these was Spain, claiming on the ground of the discovery by Columbus; England, basing her claim upon the discoveries of the Cabots, and France, maintaining her right to a considerable part of the continent by virtue of the discovery and exploration by Jacques Cartier of the

Gulf and River St. Lawrence, in 1534–5, and the settlement of Quebec by Champlain seventy-four years later. The claim of Spain was general, extending to both North and South America, and while she early established her colonies in Mexico, Cuba and Peru, the country was too vast and her agents too busy seeking for gold to interfere materially with her competitors.

The Dutch, Swedes and Germans established small though flourishing colonies, but they were not colonizers nor were they numerically as strong as their neighbors, and their settlements were ultimately absorbed by the latter. Both the Spaniards and French were zealous in proselyting the aborigines, but while the former did not hesitate to torture their victims in order to extort their gold while claiming to save their souls, the latter were more gentle and beneficent in their policy and by their kindness succeeded in winning and retaining the friendship of the Indians

### THE WHITE CITY—ILLINOIS.

in a remarkable degree. They were traders as well as missionaries, and this fact and the readiness with which they adapted themselves to the habits of those whom they found in possession of the soil, enabled them to make the most extensive explorations in small numbers and at little cost, and even to remain for unlimited periods among their aboriginal friends. On the other hand, the English were artisans and tillers of the soil with a due proportion engaged in commerce or upon the sea, and while they were later in planting their colonies in Virginia and New England, and less aggressive in the work of exploration, they maintained a surer foothold on the soil when they had once established themselves. To this fact is due the permanence and steady growth of the English colonies in the New World and the virtual dominance of the Auglo-Saxon race over more than fivesevenths of the North American Continent-a result which has been illustrated in the history of every people that has made agriculture, manufactures and legitimate commerce the Lasis of their prosperity.

The French explorers were the first Europeans to visit the "Country of the Illinois," and for nearly a century they and their successors and descendants held undisputed possession of the country, as well as the greater part of the Mississippi Valley. It is true that Spain put in a feeble and indefinite claim to this whole region, but she was kept too busy elsewhere to make her claim good, and in 1763 she relinquished it entirely as to the Mississippi Valley and west to the Pacific Ocean, in order to strengthen herself elsewhere.

There is a peculiar coincidence in the fact that, while the English colonists who settled about Massachusetts Bay named that region "New England," the French gave to their possessions from the St. Lawrence to the mouth of the Mississippi, the name of "New France," and the Spaniards called all the region claimed by them, extending from Panama to Puget Sound, "New Spain." The boundaries of each were very indefinite and often conflicting, but were settled by the treaty of 1763.

discov Illinoi Indiau reache Marie penetr they o the ne Ashlar (1665)the Cl mission Pointe. establis (spelle that a reached and Ma Perrot, his tra head of Wiscon tant co dians a have m U reached

reached its bea Joliet, a Superio from th Marque and a f birch-b

18

Ŋ

#### ILLINOIS---EARLY EXPLORATIONS.

missionadapted ssession orations nain for he other ith a due ile they id New on, they ad once e<mark>nce</mark> and and the han fivehich has is made L.sis of

visit the hey and ssion of Valley. to this ake her is to the order to

hile the named sessions re name region Sound, nite and

As early as 1634, Jean Nicolet, coming by way of Canada, discovered Lake Michigan-then called by the French, "Lac des Illinois"-entered Green Bay and visited some of the tribes of Indians in that region. In 1641 zealous missionaries had reached the Falls of St. Mary (called by the French "Sault St. Marie"), and in 1658 two French fur-traders are alleged to have penetrated as far west as "La Pointe" on Lake Superior, where they opened up a trade with the Sioux Indians and wintered in the neighborhood of the Apostle Islands near where the towns of Ashland and Bayfield, Wisconsin, now stand. A few years later (1665), Fathers Allouez and Dablon, French missionaries, visited the Chippewas on the southern shore of Lake Superior, and missions were established at Green Bay, Ste. Marie and La Pointe. About the same time the mission of St. Ignace was established on the north shore of the Straits of Mackinaw (spelled by the French "Michillimacinac"). It is also claimed that a French traveller named Radisson during the year 1658-9 reached the upper Mississippi, antedating the claims of Joliet and Marquette as its discoverers by fourteen years. Nicholas Perrot, an intelligent chronicler who left a manuscript account of his travels, is said to have made extensive explorations about the head of the great lakes and as far south as the Fox River of Wisconsin, between 1670 and 1690, and to have held an important conference with representatives of numerous tribes of Indians at Sault Ste. Marie in June, 1671. Perrot is also said to have made the first discovery of lead mines in the West.

Up to this time, however, no white man appears to have reached the "Illinois Country," though much had been heard of its beauty and its wealth in game. On May 17, 1673, Louis Joliet, an enterprising explorer who had already visited the Lake Superior region in search of copper mines, under a commission from the Governor of Canada, in company with Father Jacques Marquette and five *voyageurs*, with a meagre stock of provisions and a few trinkets for trading with the natives, set out in two birch-bark canoes from St. Ignace on a tour of exploration south-

### THE WHITE CITY-ILLINO'S.

ward. Coasting along the west shore of Lake Michigan and Green Bay and through Lake Winnebago, they reached the country of the Mascoutins on Fox River, ascended that stream to the portage to the Wisconsin, then descended the latter to the Mississippi which they discovered on June 17th. Descending the Mississippi, which they named "Rio de la Conception," they passed the mouth of the Des Moines, where they are supposed to have encountered the first Indians of the Illinois tribes, by whom they were hospitably entertained. Later they discovered a rude painting upon the rocks on the east side of the river, which from the description is supposed to have been the famous "Piasa Bird," which was still to be seen, a short distance above Alton, within the present generation. Passing the mouth of the Missouri River and the present site of the city of St. Louis, and continuing past the Ohio, they finally reached what Marquette called the village of the Akanseas, which has been assumed to be identical with the month of the Arkansas, though it has been questioned whether they proceeded so far south. Convinced that the Mississippi "had its mouth in Florida or the Gulf of Mexico," and fearing capture by the Spaniards, they started on their return. Reaching the mouth of the Illinois, they enterered that stream and ascended past the village of the Peorias and the "Illinois town of the Kaskaskias"-the latter being about where the town of Utica, La Salle County, now stands-at each of which they made a brief stay. Escorted by guides from the Kaskaskias, they crossed the portage to Lake Michigan where Chicago now stands, and returned to Green Bay, which they reached in the latter part of September.

Such is the record of the first visit of white men to the "Country of the Illinois."

Joliet returned to Canada to report the success of his expedition, while Marquette, who had been much enfeebled by disease and his journey, after recruiting for a year at the St. Xavier Mission on Green Bay, set out in the latter part of October, 1674, with two companions to return to the village of the Kaskaskias on the Illinois. Early in December they reached the mouth of

the C alrea comp about winte make of pr and s ity. and e Conce to aba easter Point comp and w the gr his re: were r in whi 1 tant b

taken

and in eral

strean

been e

juncti

way c

and ev

ing M

author

who b

and le discov

### ILLINOIS--EARLY EXPLORATIONS.

igan and ched the stream to er to the nding the on," they pposed to by whom ed a rude nich from asa Bird," vithin the uri River uing past he village 1 with the d whether lississippi nd fearing Reaching ascended v11 of the Utica, La brief stay. e portage turned to eptember. en to the

his expeby disease wier Miser, 1674, askaskias mouth of

the Chicago River, which they found frozen over. Marquette was already prostrated by illness, and being unable to proceed, his companions built a cabin for him, as supposed on the south branch about six miles from the mouth of the river, where he spent the winter. His journal, which was discovered some fifty years ago, makes mention of visits received from the Indians with presents of provisions. He appears also to have been visited by a trader and surgeon who had already established themselves in the vicinity. In April, 1675, he reached the village of the Kaskaskias and established a mission which he named "The Immaculate Conception." His stay, however, was brief. Forced by ill-health to abandon his mission, he attempted to return to Canada by the eastern shore of Lake Michigan. Having reached Sleeping Bear Point, nearly opposite the St. Xavier Mission, the vovageurs were compelled by a storr: to suspend their journey. Here he died and was buried. A year later a band of Ottawa Indians, who had the greatest reverence for the self-denying missionary, exhumed his remains, and taking them to the St. Ignace Mission, they were reinterred beneath the chapel with impressive ceremonies, in which both the French and Indians took part.

The next and most important expedition to Illinois—important because it led to the first permanent settlements—was undertaken by Robert Cavelier, Sieur de La Salle, in 1679. This eager and intelligent, but finally unfortunate, discoverer had spent several years in exploration in the lake region and among the streams south of the lakes and west of the Alleghanies. It has been claimed that, during this tour, he descended the Ohio to its junction with the Mississippi; also that he reached the Illinois by way of the head of Lake Michigan and the Chicago portage, and even descended the Mississippi to the 36th parallel, ante-dating Marquette's first visit to that stream by two years. The chief authority for this claim is Pierre Margry, La Salle's biographer, who bases his statement ostensibly on conversations with La Salle and letters of his friends. The absence of any allusion to these discoveries in La Salle's own papers of a later date addressed to

the King, is regarded as fatal to this claim. However this may have been, there is conclusive evidence that, during this period. he met with Joliet while the latter was returning from one of his trips to the Lake Superior country. With an imagination fired by what he then learned, he made a visit to his native country. receiving a liberal grant from the French Government which enabled him to carry out his plans. With the aid of Henry de Tonty, an Italian who afterward accompanied him in his most important expeditions, and who proved a most valuable and efficient co-laborer, under the auspices of Frontenac, then Governor of Canada, he constructed a small vessel at the foot of Lake Erie, in which, with a company of 34 persons, he set sail on the seventh of August, 1679, for the West. This essel (named the "Griffon") is believed to have been the first sailing-vessel that ever navigated the lakes. His object was to reach the Illinois, and he carried with him material for a boat which he intended to put together on that stream. Arriving in Green Bay early in September, by way of Lake Huron and the straits of Mackinaw, he disembarked his stores and loading the Griffon with furs, started it on its return with instructions, after discharging its eargo at the starting point, to join him at the head of Lake Michigan. With a force of seventeen men and three missionaries in four canoes, he started southward, following the western shore of Lake Miehigan past the mouth of the Chicago River, on November 1st, and reached the mouth of the St. Joseph River, at the southeast corner of the Lake, which had been selected as a rendezvous. Here he was joined by Tonty, three weeks later, with a force of twenty Frenchmen who had come by the eastern shore, but the Griffon never was heard from again, and is supposed to have been lost on the return voyage. While waiting for Tonty, he erected a fort, afterward ealled Fort Miami. The two parties here united, and, leaving four men in charge of the fort, with the remaining thirty-three, he resumed his journey on the third of December. Ascending the St. Joseph to about where South Bend now stands, he made a portage with his canoes and stores across to the

head On th the K five y sent d Janua morni the la ing de fort or village the So this w linois. which, priate. compa Illinoi Falls o additio in cons ture, a nutini This e true, to Rock," stand, Salle. and def compel ing spe State of Dt other v formida

#### ILLINOIS - EARLY EXPLORATIONS.

is may period, e of his on fired country, lich enenry de is most and effiovernor ce Erie, seventh "Grifiat ever , and he put to-Septemnaw, he , started cargo at ichigan. in four of Lake iber 1st, outheast dezvous. force of but the ave been erected a united, remain-Decemnd now ss to the

headwaters of the Kankakee which he descended to the Illinois. On the first of January he arrived at the great Indian town of the Kaskaskias, which Marquette had left for the last time nearly five years before, but he found it deserted, the Indians being absent on a hunting expedition. Proceeding down the Illinois, on January 4, 1680, he passed through Peoria Lake and the next morning reached the Indian village of that name at the foot of the lake, and established friendly relations with its people. Having determined to set up his vessel here, he constructed a rude fort on the eastern bank of the river about four miles south of the village; with the exception of the cabin built for Marquette on the South Branch of the Chicago River in the winter of 1874-5, this was probably the first structure erected by white men in Illinois. This received the name Creve-Caur-"Broken Heart" which, from its subsequent history, proved exceedingly appropriate. Having dispatched Father Louis Hennepin with two companions to the Upper Mississippi, by way of the month of the Illinois, on an expedition which resulted in the discovery of the Falls of St. Anthony, La Salle started on his return to Canada for additional assistance and the stores which he had failed to receive in consequence of the loss of the Griffon. Soon after his departure, a majority of the men left with Tonty at Fort Creve-Caur mutinied, and having plundered the fort, partially destroyed it. This compelled Tonty and five companions who had remained true, to retreat to the Indian village of the Illinois near "Starved Rock," between where the cities of Ottawa and La Salle now stand, where he spent the summer awaiting the return of La Salle. In September, Tonty's Indian allies having been attacked and defeated by the Iroquois, he and his companions were again compelled to flee, reaching Green Bay the next Spring, after having spent the winter among the Pottawatomies in the present State of Wisconsin.

During the next four years (1681–1683) La Salle made two other visits to Illinois, encountering and partially overcoming formidable obstacles at each end of the journey. At the last

#### THE WHITE CITY-ILLINOIS.

visit, in company with the faithful Tonty, whom he had met at Mackinaw in the spring of 1681, after a separation of more than a year, he extended his exploration to the month of the Mississippi, of which he took formal possession on April 9, 1682, in the name of "Louis the Grand, King of France and Navarre." This was the first expedition of white men to pass down the great river and determine the problem of its discharge into the Gulf of Mexico.

Returning to Mackinaw, and again to Illinois, in the fall of 1682, Tonty set about carrying into effect La Salle's scheme of fortifying "The Rock," to which reference has been made under the name of "Starved Rock." The buildings are said to have included store-houses (it was intended as a trading post), dwellings and a block-house erected on the summit of the rock, and to which the name of "Fort St. Louis" was given, while a village of confederated Indian tribes gathered about its base on the south, which bore the name of La Vantum. According to the historian, Parkman, the population of this colony in the days of its greatest prosperity was not less than 20,000.

La Salle's future history was as romantic as his final fate was tragical. Returning to Canada in the fall of 1683, he met on the way a new commandant sent to displace him in Illinois. Continuing his journey to France, he was there entrusted with the execution of a plan to establish a colony at the mouth of the Mississippi—sailing from Rochelle in the mid-summer of 1684, with a fleet of four vessels carrying nearly 300 colonists. After various delays, it entered the Gulf of Mexico, bu failed to find the mouth of the Mississippi. Dissension arose 'between La Salle and the sailing-master of the fleet; one vessel was captured by Spaniards; another stranded on the Gulf coast, while the master of the fleet sailed away with the third, for France, leaving La Salle and his fellow-voyagers on the fourth, to their fate. Landing on the shore of what has since been named Matagorda Bay, in the present State of Texas, he erected a fort. Reduced to great destitution two years after (January, 1687) he started with a portion of his followers for Canada. Reaching the bank of the

## Trin Mare and parti few o

issip mout porti Cave 1687

een out t him ada t viola late a prive who to th aid te tract at lea

doub poeti suun canoo many whom of his minis Brave vance

Trinity River, he was murdered by some of his own men, on March 19, 1687, closing the career of one of the most brilliant and intrepid explorers the world has ever known. His death was partially avenged by the killing of the leaders of the conspiracy a few days after.

During the previous year, Tonty had descended the Mississippi in search of La Salle, and returning, built a fort at the mouth of the Arkausas, leaving six men in charge. Here a portion of the survivors of La Salle's party, including his brother Cavelier, his nephew and one Joutel, arrived in the summer of 1687, and in September following reached Fort St. Louis.

Tonty retained his headquarters at Fort St. Louis for eightcen years, during which he made extensive excursions throughout the West. The proprietorship of the fort was granted to him in 1690, but in 1702 it was ordered by the Governor of Canada to be discontinued on the plea that the charter had been violated. It continued to be used as a trading-post, however, as late as 1718, when it was raided by the Indians and burned. Deprived of his command, Tonty entered the service of Iberville, who founded the first colony in Louisiana in 1700. In reference to this remarkable man, who proved so efficient and faithful an aid to La Salle in all his great undertakings, the following extract from Moses' "History of Illinois" is worthy of quotation, at least for its romantic interest:

"According to the Indian tradition, which, although of doubtful authenticity, is more in harmony with the romantic and poetic life of the old explorer, at the close of a day in the midsummer of 1718, he once more arrived at Fort St. Louis in a canoe paddled by two faithful followers. His hair frosted by many years of exposure, enfeebled in body, forsaken by those whom he had befriended, he returned at last to the familiar scene of his former triumphs where, his last hours consoled by the ministrations of his church, his valiant spirit passed away. Brave, generous and true, no man contributed more to the advancement of trade and the occupation of the "Illinois Country"

met at than a ssippi, e name iis was er and lexico. fall of eme of under under o have dwell-, and to llage of south, storiau, reatest

ate was t on the Couvith the of the f 1684, After find the a Salle ared by master a Salle ding on in the o great with a of the at this early period than the poorly requited Chevalier Henry de Tonty."

Having lost a hand in battle, 'Tonty carried one made of copper, which gave him the name of "the iron-handed."

Other explorers who were the contemporaries or early successors of Marquette, Joliet, La Salle, Tonty, Hennepin and their companions in the Northwest, and many of whom are known to have visited the "Illinois Conntry," and probably all of whom did so, were Daniel Greysolon du Lhut (called by La Salle, du Luth), a consin of Tonty, who was the first to reach the Mississippi directly from Lake Superior, and from whom the city of Duluth has been named; Henry Joutel, a townsman of La Salle, who was one of the survivors of the ill-fated Matagorda Bay colony; Pierre Le Sueur, the discoverer of e Minnesota River, and Baron la Hontan, who made a tour gh Illinois in 1688–9, of which he published an account in 1703.

Chicago River early became a prominent point in the estimation of the French explorers and was a favorite line of travel in reaching the Illinois by way of the Des Plaines, though probably sometimes confounded with other streams about the head of the lake. The Calumet and Grand Calumet, allowing easy portage to the Des Plaines, were also used, and the St. Joseph from which portage was had into the Kankakee, were probably parts of the route first used by La Salle. The admiration excited in the minds of the explorers by their discoveries is indicated in the fact that the name which they sometimes attached to both the Des Plaines and the Illinois, as well as the country about the head of Lake Michigan, was "The Divine."


enry de

nade of

ly sucin and om are ibly all by La o reach om the man of tagorda unesota Illinois

the esf travel h probhead of sy porth from y parts ited in uted in o both out the





### CHAPTER III.

### ABORIGINES AND EARLY MISSIONS.

ABORIGINAL OCCUPANTS OF THE SOIL—EARLY FRENCH MIS-SIONS ON THE UPPER ILLINOIS AND AT CAHOKIA AND KASKASKIA.

> HEN the early French explorers arrived in the "Illinois Country" they found it occupied by a number of tribes of Indians, the most numerous being the "Illinois," which consisted of several families or bands that spread themselves over the country on both sides of the Illinois River, extending even west of the Miss-

issippi; the Piankashaws on the east, extending beyond the present western boundary of Indiana, and the Miamis in the northeast, with whom a weaker tribe called the Weas were allied. The Illinois confederation included the Kackaskias, Peorias, Cahokias, Tamaroas and Mitchigamies—the last being the tribe from which Lake Michigan took its name. There seems to have been a general drift of some of the stronger tribes toward the south and east about this time, as Allouez represents that he found the Miamis and their neighbors, the Mascoutins, about Green Bay when he arrived there in 1670. At the same time, there is evidence that the Pottawatomies were located along the southern shore of Lake Superior and about the Sault St. Marie (now known as "The Soo"), though within the next fifty years they had advanced southward along the western shore of Lake

#### THE WHITE CITY-ILLINOIS.

Michigan until they reached where Chicago now stands. Other tribes from the north were the Kickapoos, Sacs and Foxes, and Winnebagoes, while the Shawnees were a branch of a stronger tribe from the southeast. Charlevoix, who wrote an account of his visit to the "Illinois Country" in 1721, says: "Fifty years ago the Miamis were settled on the southern extremity of Lake Michigan, in a place called Chicago from the name of a small river which runs into the lake, the source of which is not far distant from that of the River Illinois." It does not follow necessarily that this was the Chicago River of to-day, as the name appears to have been applied somewhat indefinitely, by the early explorers, both to a region of country between the head of the lake and the Illinois River, and to more than one stream emptying into the lake in that vicinity. It has been conjectured that the river meant by Charlevoix was the Calumet, as his description would apply as well to that as to the Chicago, and there is other evidence that the Miamis who were found about the mouth of the St. Joseph River during the eighteenth century, occupied a portion of Southern Michigan and Northern Indiana, extending as far east as the Scioto River in Ohio.

All of these tribes (except the Winnebagoes) are assigned to the Algonquin, or Canadian family, who were generally friendly to the French. On the other hand, the Iroquois, who were located south of the lakes and about the headwaters of the Ohio, were the deadly foes of the French and of their aboriginal friends, the Algonquins, as shown by their attacks upon the Illinois Indians about "Starved Rock," as recited in the last chapter. From the first, the Illinois seem to have conceived a strong liking for the French, and being pressed by the Iroquois on the east, the Sacs and Foxes, Pottawatomies and Kickapoos on the north and the Sioux on the west, by the beginning of the eighteenth century we find them much reduced in numbers gathered about the French settlements near the mouth of the Kaskaskia (or Okaw) river, in the western part of the present counties of Randolph, Monroe and St. Clair. In spite of the zealous efforts

# of the miss was attended tion and graby the frequmore warlik eeuth centuand deprave

IL

During a chief nam ceived its na Logan, to h character, an In 1725 he v due to a fore mand in an making incu

Such w northern and years after the Kickapoos ac share of the the mouth of by bands fro the Cherokee of whom wer country.\*

\*A native lead as those of the No Salle's visits to th zealous friend of t cover what the Fr of the Northwest held by the Engli feat. This ended later, he remained spring of 1769, ac in a carousal at Ca kaskia Indian, sai Williamson, to co avenged a few mo La Vantum and " attacked party, al

ier

nd

ger

of

igo

ιke

all

far

low the

the 1 of

am

red

his

and

und

11th

ern

d to

idly

: lohio,

inal

llinhap-

ong the the

ght.

ered skia s of forts 29

of the missionaries, the contact of these tribes with the whites was attended with the usual results—demoralization, degradation and gradual extermination. The latter result was hastened by the frequent attacks to which they were exposed from their more warlike enemies, so that by the latter part of the eighteenth century, they were reduced to a few hundred dissolute and depraved survivors of a once vigorous and warlike race.

During the early part of the French occupation, there arose a chief named Chicagou (from whom the city of Chicago received its name) who appears, like Red Jacket, Tecumseh and Logan, to have been a man of unusual intelligence and vigor of character, and to have exercised great influence with his people. In 1725 he was sent to Paris, where he received the attentions due to a foreign potentate, and on his return was given a command in an expedition against the Chickasaws, who had been making incursions from the South.

Such was the general distribution of the Indians in the northern and central portions of the State, within the first fifty years after the arrival of the French. At a later period the Kickapoos advanced farther south and occupied a considerable share of the central portion of the State, and even extended to the mouth of the Wabash. The southern part was roamed over by bands from beyond the Ohio and the Mississippi, including the Cherokees and Chickasaws, and the Arkansas tribes, some of whom were very powerful and ranged over a vast extent of country.\*

<sup>\*</sup>A native leader who exerted a powerful influence over the Illinois Indians, as well as those of the Northwest generally, nearly a hundred years after Marquette's and La Salle's visits to the country, was Poutiae, the famous chief of the Ottawas. He was a zealous friend of the French, and between 1759 and 1765 made a desperate effort to recover what the French had lost at Quebee in the former year. He organized the Indians of the Northwest into a confederation and succeeded in capturing nearly all the posts held by the English, except Detroit and Fort Pitt, where he was compelled to accept defeat. This ended what was known as "Pontiac's War." Coming to Illinois some years later, he remained about the French settlements in the vicinity of St. Louis. In the spring of 1769, according to a French authority, while participating with other Indians in a carousal at Cahokia (opposite St. Louis), he was treacherously assassinated by a Kaskaskia Indian, said to have been hired with a barrel of whisky by an Englishman uanced Williamson, to commit the deed. This act, according to Indian tradition, was fearfully avenged a few months later in an attack by the Pottawattomies upon the ancient village of La Vantum and "Starved Rock," the latter then receiving its name from the fate of the attacked party, all of whom are said to have perished except a half-breed.

#### THE WHITE CITY-ILLINOIS.

The Pottawatomies, with their relatives, the Ottawas and the Chippewas, together with a remnant of the Shawnees, ultimately became dominant in Northern Illinois, until they were defeated by Gen. Anthony Wayne at Presque Isle, in 1794, when the treaty of Greenville with them and other tribes the following year, curbed their influence. The Illinois Indians were described by their friends, the early missionaries, as "tall of stature, strong, robust, the swiftest runners in the world and good archers, proud yet affable," and yet it was added, they wer-"idle, revengeful, jealous, cunning, dissolute and thievish."

The earliest civilized dwellings in Illinois, after the forts erected for purposes of defense, were undoubtedly the posts of the fur-traders and the missionary stations. Fort Miami, the first military post, established by La Salle in the winter of 1679-80, was at the month of the St. Joseph River within the boundaries of what is now the State of Michigan. Fort Crete-*Caur*, partially erected a few months later on the east side of the Illinois a few miles below where the city of Peoria now stands, was never occupied. Mr. Charles Ballance, the historian of Peoria, locates this fort at the present village of Wesley, in Tazewell County, nearly opposite Lower Peoria. Fort St. Louis, built by Tonty on the summit of "Starved Rock," in the fall and winter of 1682, was the second erected in the "Illinois Country," but the first occupied. It has been claimed that Marquette established a mission among the Kaskaskias, opposite "The Rock" on the occasion of his first visit in September, 1673, and that he renewed it in the spring of 1675 when he visited it for the last time. It is doubtful if this mission was more than a season of preaching to the natives, celebrating mass, administering baptism, etc.; at least the story of an established mission has been denied. That this devoted and zealous propagandist regarded it as a mission, however, is evident from his own journal. He gave to it the name of the "Mission of the Immaculate Conception," and although he was compelled by failing health to abandon it almost immediately, it is claimed had been region, an in 1680. withdrawa 1688 by F to Biloxi o the Peoria ter, at a sti cited by the There

the Miamis mentioned This, for t made of the of Lake Mi the vicinity Even at an Tonty's M about the sa from Canade embarked for the ice, I w After going de la Duran Accord

1700 that a by Father J Cahokia (or the present

\*Shea's "Hi †Historical C †The first Fr head of Mississi and Bienville, na on Dauphin Islay Point," on the M was founded as a

### ILLINOIS - ABORIGINES AND EARLY MISSIONS.

31

and aces, they 794, the were 1 of and were

forts s of , the er of the rearef the ands, u of Tazeouis, fall inois Marposite nber. n he ssion ating f au and s evif the was ly, it is claimed that it was renewed in 1677 by Father Allouez,\* who had been active in founding missions in the Lake Superior region, and that it was maintained until the arrival of La Salle in 1680. The hostility of La Salle to the Jesuits led to Allouez' withdrawal, but he subsequently returned and was succeeded in 1688 by Father Gravier, whose labors extended from Mackinaw to Biloxi on the Gulf of Mexico. He spent some time among the Peorias previous to 1700, and while laboring among the latter, at a still later period, he received a wound, in an attack ineited by the "medicine men," from which he died at Mobile in 1706.

There is evidence that a mission had been established among the Miamis as early as 1698, under the name "Chicago," as it is mentioned by St. Cosme in the report of his visit in 1699–1700. This, for the reasons already given showing the indefinite use made of the name Chicago as applied to streams about the head of Lake Michigan, probably referred to some other locality in the vicinity, and not to the site of the present city of Chicago. Even at an earlier date there appears, from a statement in Tonty's Memoirs, to have been a fort at Chicago—probably about the same locality as the mission. Speaking of his return from Canada to the "Illinois Country" in 1685, he says: "I embarked for the Illinois October 30, 1685, but being stopped by the ice, I was obliged.to leave my canoe and proceed by land. After going 120 leagues, I arrived at Fort Chicagou, where M. de la Durantaye commanded."<sup>+</sup>

According to the best authorities it was during the year 1700 that a mission and permanent settlement was established by Father Jacques Pinet among the Tamaroas at a village called Cahokia (or "Sainte Famille de Cahokia"), a few miles south of the present site of the city of East St. Louis.‡ This was the

<sup>\*</sup>Shea's "History of the Discovery of the Mississippi."

<sup>†</sup>Historical Collections of Louisiana, Vol. 11., p. 67.

The first French settlement on the Gulf of Mexico was established at Biloxi, at the head of Mississippi Sound in the present State of Mississippi, by the brothers Iberville and Bienville, natives of Montreal, in 1698 The next year they established a settlement on Dauphin Island opposite the month of Mobile Bay and in 1700 another at "Poverty Point," on the Mississippi thirty-eight miles below New Orleans. In 1718 New Orleans was founded as an emporium for the lower Mississippi region.

first permanent settlement by Europeans in Illinois, as that at Kaskaskia on the Illinois was broken up the same year.

A few months after the establishment of the mission at Cahokia (which received the name of "St. Sulpice"), but during the same year, the Kaskaskias, having abandoned their village on the upper Illinois, were induced to settle near the mouth of the river which bears their name, and the mission and village—the latter afterward becoming the first capital of the Territory and State of Illinois—came into being.\* Among the earliest missionaries connected with the Cahokia mission were Fathers Bergier and Lamoges, and among those connected with that at Kaskaskia were Fathers Gabriel Marest and Jean Mermet.

\*This identity of names has led to some confusion in determining the date and place of the first permanent settlement in Illipois, the date of Marquette's first arrival at Kaskaskia on the Illinois being given by some anthors at that of the settlement at Kaskaskia on the Mississippi, twenty-seven years later.



at at n at durr vilıouth and f the g the were with SECOND STATE HOUSE, VANDALIA. Jeau id place at Kas-iskaskia

FIRST I of tŀ hokia and the vicinit time the n the centre the mouth of the cou peltries, an to New Or such other being brou seven to tw \*Vincenne of villages in t Illinois.

### CHAPTER IV.

### PERIOD OF FRENCH OCCUPATION.

FIRST PERMANENT SETTLEMENTS—THE GROUP OF FRENCH VILLAGES ABOUT KASKASKIA—NEW FRANCE— ILLINOIS ATTACHED TO LOUISIANA.

S may be readily inferred from the methods of French colonization, the first permanent settlements gathered about the missions at Cahokia and Kaskaskia, or rather were parts of them. At later periods, but during the French occupation of the coun-

try, other villages were established, the most important being St. Philip and Prairie du Rocher; all of these being located in the fertile valley now known as

the "American Bottom" between the older towns of Cahokia and Kaskaskia. There were several Indian villages in the vicinity of the French settlements, and this became for a time the most populous locality in the Mississippi valley and the centre of an active trade carried on with the settlements near the mouth of the Mississippi.\* Large quantities of the products of the country, such as flour, bacon, pork, tallow, lumber, lead, peltries, and even wine were transported in keel-boats or batteaus to New Orleans; rice, manufactured tobacco, cotton goods and such other fabrics as the simple wants of the people required, being brought back in return. These boats went in convoys of seven to twelve in number for mutual protection, three months

 $^{\rm *Vincennes}$  on the Wabash, settled in 1710, was the settlement nearest to the group of villages in the American Bottom.

Illinois,

being required to make a trip, of which two were made annually —one in the spring and the other in the autumn.

A prominent landmark of this interesting locality was Fort Chartres, a strong fortress erected by the French in 1720, and afterward rebuilt on a larger and more substantial scale, in 1754. It was erected in the Mississippi bottom, about eighteen miles northwest of Kaskaskia. Capt. Philip Pittman, the English engineer who visited it in 1766, describes it as "an irregular quadrangle" with the exterior sides 490 feet in length, the walls two feet, two inches thick and eighteen feet high. It enclosed an area of more than five acres, in which were erected barracks, officers' quarters, store-houses, magazines and everything required to make a complete fortress of that time. The importance attributed by the French to the protection of this locality is iudicated by the fact that the cost of this fortress is said to have been \$1,000,000. Pittman says: "It is generally allowed that this is the most commodious and best built fort in North America." In 1756 it stood one mile from the river, but ten years later, when Pittman visited it, the river had encroached to within eighty rods of the walls, and for a generation scarcely a vestige of this structure has remained, all that had not been removed to Kaskaskia and other points for building purposes, having fallen into the river. While it belonged to France, the seat of government of the "Illinois Country" was here, and it became the headquarters of the English commandant-who was the arbitrary Governor of the country-during the period of occupancy by the British, extending from 176- to 1772, when it was partially destroyed by one of the periodical floods of the Mississippi.

The French possessions in North America went under the general name of "New France," but their boundaries were never clearly defined, though an attempt was made to do so through Commissioners who met at Pacis in 1752. They were understood by the French to include the valley of the St. Lawrence, with Labrador and Nova Scotia, to the northern boundaries of the British Colonies; the region of the Great Lakes; and the

Valley of ward to While th Spain or the Nort and uate the enti French s main is r surrende paracivel land, and which th wars.

Iu 1 from Loi control o ico) as fa a few yea West," of under it j Septembe which ha Louisiana received e Company the oppro wake hum land, it di of the Mi Orleans v after the ] Duque Bo perintend One

### ILLINOLS-PERIOD OF FRENCH OCCUPATION.

35

Valley of the Mississippi from the headwaters of the Ohio westward to the Pacific Ocean and south to the Gulf of Mexico. While these claims were contested by England on the east and Spain on the southwest, they comprehended the very heart of the North American continent, a region unsurpassed in fertility and natural resources and now the home of more than half of the entire population of the American Republic. That the French should have reluctantly yielded up so magnificent a domain is natural. And yet they did this by the treaty of 1763, surrendering the region east of the Mississippi (except a comparatively small district near the month of that stream) to England, and the remainder to Spain—an evidence of the straits to which they had been reduced by a long series of devastating wars.

In 1712 Antoine Crozat, under royal letters-patent, obtained from Louis XIV. of France, a monopoly of the commerce, with control of the country, "from the edge of the sea (Gulf of Mexico) as far as the Illinois." This grant having been surrendered a few years later, was renewed in 1717 to the "Company of the West," of which the eelebrated George Law was the head, and under it jurisdiction was exercised over the trade of Illinois. On September 27th of the same year (1717), the "Illinois Country," which had been a dependency of Canada, was incorporated with Louisiana and became a part of that province. Law's company received enlarged powers under the name of the "East Indies Company," and although it went out of existence in 1721 with the opprobrious title of the "South Sea Bubble," leaving in its wake hundreds of ruined private fortunes in France and England, it did much to stimulate the population and development of the Mississippi Valley. During its existence (in 1718) New Orleans was founded and Fort Chartres erected, being named after the Due de Chartres, son of the Regent of France. Pierre Duque Boisbriant was the first commandant of Illinois and superintended the erection of the fort.

One of the privileges granted to Law's company was the

ually

Fort , and 1754. miles iglish gular walls elosed racks, ig rertance is ino have d that Amers laier, within vestige ved to fallen rovernne the bitrary icy by rtially bi. ler the e never nrough undervrence, ries of nd the

### THE WHITE CITY-ILLINOIS.

importation of slaves; and under it, in 1721, Philip F. Renault brought to the country five hundred slaves besides two hundred artisans, mechanics and laborers. Two years later, he received a large grant of land, and founded the village of St. Philip a few miles north of Fort Chartres. Thus Illinois became slave territory before a white settlement of any sort existed in what afterward became the slave State of Missouri. In 1722 a parish church and stone residence for the Jesuits were erected in Kaskaskia, and mills and store-houses were built previous to that time or at a later period both there and at Cahokia. The village of Prairie du Rocher, four miles east of Fort Chartres, was founded in 1733.

During 1721 the country under control of the East Indies Company was divided into nine civil and military districts, each presided over by a commandant and a judge, with a superior council at New Orleans. Of these, Illinois, the largest and, next to New Orleans, the most populous, was the seventh. It embraced over one-half the present State, with the country west of the Mississippi, between the Arkansas and the 43d degree of latitude, to the Rocky Mountains, and included the present States of Missouri, Iowa, Nebraska, Kansas and parts of Arkansas and Colorado. In 1732, the Indies Company surrendered its charter, and Louisiana, including the district of Illinois, was afterwards governed by officers appointed directly by the crown. The roll of commandants of Illinois during the period of French occupation, includes the names of Pierre d'Artaguiette, 1734-36; Alphonse de la Buisoniere, 1736-40; Benoist de St. Claire, 1740-42; Chevalier de Bertel, 1742-48, when St. Claire was reinstated.

While the general government of the "Illinois Country" under the French was a sort of mixed civil and military rule mildly administered, that of the villages was of a paternal or hierarchic character administered by the priests, who settled quarrels, baptized children, married the adults, ministered to the dying, buried the dead and exercised a general supervision over the welf to all, an appeal.

As expeditic mand of country a prior dis already i making a while, in successfu the deadl New Yor River, ex the Frenc tory between of the Oh the English the Ohio dian tribes in the nex and Maun and Indian the final d September tinent. A contingent de Villiers only surviv Canada. parted with Paris, Febr Canada, an south as th

### ILLINOIS--PERIOD OF FRENCH OCCUPATION.

37

the welfare of the little community. Their influence extended to all, and from their judgment there was little disposition to appeal.

As early as September, 1699, an attempt was made by an expedition, fitted out by the English Government under command of Captains Barr and Clements, to take possession of the country about the mouth of the Mississippi on the ground of prior discovery; but they found the French under Bienville already in possession at Biloxi, and they sailed away without making any further effort to carry the scheme into effect. Meanwhile, in the early part of the next century, the English were successful in attaching to their interests the Iroquois, who were the deadly foes of the French, and held possession of Western New York and the region around the headwaters of the Ohio River, extending their incursions against the Indian allies of the French as far west as Illinois. The real struggle for territory between the English and French began with the formation of the Ohio Land Company in 1748-9, and the grant to it by the English Government of half a million acres of land along the Ohio River, with the exclusive right of trading with the Indian tribes in that region. Out of this grew the establishment, in the next two years, of trading posts and forts on the Miami and Manmee in Western Ohio, followed by the protracted French and Indian War, which was prosecuted with varied fortunes until the final defeat of the French at Quebec, on the thirteenth of September, 1759, which broke their power on the American continent. Among those who took part in this struggle, was a contingent from the French garrison of Fort Chartres. Nevon de Villiers, commandant of the fort, was one of these, being the only survivor of seven brothers who participated in the defense of Canada. Still hopeful of saving Louisiana and Illinois, he departed with a few followers for New Orleans, but the treaty of Paris, February 10, 1763, destroyed all hope, for by its terms Canada, and all other territory east of the Mississippi as far south as the northern boundary of Florida, was surrendered to

ault dred eived ip a slave what arish Kasthat llage was

ndies each perior and, 1. It r west ree of rescut rkandered , WES rown. rench 4-36; laire, e was


ntry" 7 rule nal or ettled to the over Great Britain, while the remainder, including the vast territory west of the Mississippi, was given up to Spain.

Thus, the "Illinois Country" fell into the hands of the British, although the actual transfer of Fort Chartres and the country dependent upon it did not take place until October 10, 1765, when its veteran commandant, St. Ange-who had come from Vincennes to assume command on the retirement of Villiers, and who held it faithfully for the conqueror-surrendered it to Capt. Thomas Stirling as the representative of the English Government. It is worthy of note that this was the last place on the North American continent to lower the French flag. St. Ange, with the few civil officers and troops remaining with him, retired to St. Louis, which had been founded in 1764, and where, at the request of the citizens, many of whom, like himself, had come from the Illinois villages, he assumed the position of commandant, although he was then upon Spanish territory. In this he was confirmed by General Uiloa, the Spanish Governor of New Orleans, and remained in authority until his death on December 27, 1774, at the age of 73. His fairness, courage and moderation won for him the respect and confidence not only of his own nationality, but of Spaniards and English also.




# ritory

of the d the er 10, come f Villdered nglish lace on g. St. h him, where, lf, had of com-In this of New cember noderais own



THIRD STATE HOUSE, SPRINGFIELD.



## CHAPTER V.

# THE REVOLUTIONARY PERIOD.

BRITISH OCCUPATION — ENGLISH GOVERNORS — COL. GEORGE ROGERS CLARK'S EXPEDITION — CONQUEST OF ILLINOIS — BRITISH ATTACK ON ST. LOUIS — CAPTURE OF FORT ST. JOSEPH.



HE delay of the British in taking possession of the "Illinois Country," after the defeat of the French at Quebec and the surrender of their possessions in America by the treaty of 1763, was due to its isolated position and the difficulty of reaching it with sufficient force to establish the British authority. The first attempt was made in the spring of 1764, when Maj. Arthur Loftus,

starting from Pensacola, attempted to ascend the Mississippi with a force of four hundred regulars, but being met by a superior Indian force, was compelled to retreat. In August of the same year, Capt. Tho has Morris was dispatched from Western Pennsylvania with small force "to take possession of the Illinois country." This expedition got as far as Fort Mianni on the Maumee, when its progress was arrested, and its commander narrowly escaped with his life. The next attempt was made in 1765, when Maj. George Croghan, a deputy superintendent of Indian affairs, whose name has been made historical by the celebrated speech of the Indian Chief Logan, was detailed from Fort Pitt, to visit Illinois. Being detained, Lieut. Alexander Frazer, who was to accompany Croghan, proceeded alone. Frazer reached Kaskaskia, but met with so rough a reception Illinois. from both the French and Indians, that he thought it advisable to leave in disguise, and escaped by descending the Mississippi to New Orleans. Croghan started on his journey on the fifteenth of May, proceeding down the Ohio, accompanied by a party of friendly Indians, but having been captured near the mouth of the Wabash, he finally returned to Detroit without reaching his destination.

The first British official to reach Fort Chartres was Capt. Thomas Stirling. Descending the Ohio with a force of one hundred men, he reached Fort Chartres October 10, 1765, and received the surrender of the fort from the faithful and courteous St. Ange, as detailed at the close of the last chapter. It is estimated that at least one-third of the French citizens, including the more wealthy, left rather than become British subjects. Those about Fort Chartres left almost in a body. Some joined the French colonies on the lower Mississippi, while others, crossing the river, settled in St. Genevive, then in Spanish territory. Much the larger number followed the venerable St. Ange to St Louis, which had been established as a trading post by Pierre La Clede, during the previous year, and which now received what, in these later days, would be called a great "boom."

Captain Stirling was relieved of his command at Fort Chartres, December 4th, by Maj. Robert Farmer.<sup>\*</sup> Other British Commandants at Fort Chartres were Col. Edward Cole, Col. John Reed, Colonel Wilkins, Capt. Hugh Lord and Francois de Rastel, Chevalier de Rocheblave. The last had been an officer in the French army and having resided at Kaskaskia, transferred his allegiance on occupation of the country by the British. He was the last official representative of the British Government in Illinois. It has been claimed that at some time previous to this date, St. Ange returned to Kaskaskia, but authorities do not seem to agree on this point.

The total population of the French villages in Illinois, at

the time of about 1,60 kia. Capt villages in 1770, at ab sometimes private hou had emigrainally in S protected, a of "a Capta Sergeant, o

The fit the Contine 13, 1775, of ern, Middle with Benjan and Patrick 1776, Col. ( was appoint headquarter tion of Inde events imme attention to men of Virg to the Gover least expected fluence upon American co Clark, a nati age, having o Mississippi V the people an port brought of the same

<sup>\*</sup>At least one authority claims that this name should be Fraser—the same who visited Kaskaskia in 1765.

## ILLINOIS—THE REVOLUTIONARY PERIOD.

41

able pi to enth ty of h of g his

Capt. one and teous is esading jects. oined crossitory. to St. Pierre ceived Char-British , Col. ois de officer ferred . He ent in o this lo not ois, at

to visited

the time of their transfer to England, has been estimated at about 1,600, of which 700 were in Kaskaskia and 450 in Cahokia. Captain Pittman estimated the population of all the French villages in Illinois and on the Wabash, at the time of his visit in 1770, at about 2,000. Of St. Louis—or "Paincourt," as it was sometimes called—Captain Pittman said: "There are about forty private houses and as many families." Most of these, if not all, had emigrated from the French villages. In fact, although nominally in Spanish territory, it was essentially a French town, protected, as Pittman said, by "a French garrison" consisting of "a Captain-Commandant, two Lieutenants, a Fort Major, one Sergeant, one Corporal and twenty men."

The first official notice taken of the "Illinois Country" by the Continental Congress, was the adoption by that body, July 13, 1775, of an act creating three Indian Departments-a Northern, Middle and Southern. Illinois was assigned to the second, with Benjamin Franklin and James Wilson, of Pennsylvania, and Patrick Henry, of Virginia, as Commissioners. In April, 1776, Col. George Morgan, who had been a trader at Kaskaskia, was appointed agent and successor to these Commissioners, with headquarters at Fort Pitt. The promulgation of the Declaration of Independence on the Fourth of July, 1776, and the events immediately preceding and following that event, directed attention to the colonies on the Atlantic coast; yet the frontiersmen of Virginia were watching an opportunity to deliver a blow to the Government of King George in a quarter where it was least expected, and where it was destined to have an immense influence upon the future of the new nation, as well as that of the American continent. During the year 1777, Col. George Rogers Clark, a native of Virginia. then scarcely twenty-five years of age, having conceived a plan of seizing the settlements in the Mississippi Valley, sent trusty spies to learn the sentiments of the people and the condition of affairs at Kaskaskia. The report brought to him gave him encouragement, and in December of the same year he laid before Gov. Patrick Henry, of Virginia,

his plans for the reduction of the posts in Illinois. These were approved, and on January 2, 1778, Clark received authority to recruit seven companies of fifty men each for three months' service, and Governor Henry gave him \$6,000 for expenses. Proceeding to Fort Pitt, he succeeded in recruiting three companies who were directed to reudezvous at Corn Island, opposite the present city of Louisville. It has been claimed that, in order to deceive the British as to his real destination, Clark authorized the announcement that the object of the expedition was to proteet the settlements in Kentucky from the Indians. At Corn Island another company was organized, making four in all, under the command of Captains Bowman, Montgomery, Helm aud Harrod, and having embarked on keel-boats, they passed the Falls of the Ohio, June 24th. Reaching an island at the month of the Tennessee on the 28th, he was met by a party of eight American lunters, who had left Kaskaskia a few days before, and who, joining his command, rendered good service as guides. He disembarked his force at the month of a small creek one mile above Fort Massae, June 29th, and, directing his course across the country, on the evening of the 6th day (July 4, 1778) arrived within three miles of Kaskaskia. The surprise of the unsuspecting citizens of Kaskaskia and its small garrison, was complete. His force having, under cover of darkness, been ferried across the Kaskaskia river, about a mile above the town, one detachment surrounded the town, while the other seized the fort, capturing Rocheblave and his little command without firing a gun. The famous Indian fighter and hunter, Simon Kenton, led the way to the fort. This is supposed to have been what Captain Pittman called the "Jesuits' house," which had been sold by the French Government after the country was ceded to England, the Jesuit order having been suppressed. A wooden fort, erected in 1736, and known afterward by the British as Fort Gage, had stood on the bluff opposite the town, but according to Pittman, this was burnt in 1766, and there is no evidence that it was ever rebuilt.

Clan blave, pri prisoner cated, the troops. having be tion to V the Vicar cennes w although Detroit, iff together attacking Seldo

sults been with so I paign of t largely th aid furnisl Delegates of that con organizing into a com ernor to a to exercise power. T Ohio or In

Revolution a citizen of cember 12, The militia and Cahok had in Illin record-book shows that

### ILLINOIS-THE REVOLUTIONARY PERIOD.

were

ty to

serv-

Pro-

anies

e the

der to

orized

) pro-

Corn

1, un-

n and

d the

month

eight

before,

ruides.

k one

course

1778)

of the

n, was

en fer-

town,

ed the

t firing

Centon,

a what

f been

ded to

wooden

tish as

accord-

vidence

Clark's expedition was thus far a complete success. Rocheblave, proving recalcitrant, was placed in irons and sent as a prisoner of war to Williamsburg, while his slaves were confiscated, the proceeds of their sale being divided among Clark's troops. The inhabitants were easily conciliated, and Cahokia having been captured without bloodshed, Clark turned his attention to Vincennes. Through the influence of Pierre Gibault the Vicar-General in charge at Kaskaskia—the people of Vincennes were induced to swear allegiance to the United States, and although the place was afterward captured by a British force from Detroit, it was on February 24, 1779, recaptured by Col. Clark, together with a body of prisoners, but little smaller than the attacking force, and \$50,000 worth of property.

Seldom in the history of the world have such important results been achieved by such insignificant instrumentalities and with so little sacrifice of life, as in this almost bloodless campaign of the youthful conqueror of Illinois. Having been won largely through Virginia enterprise and valor and by material aid furnished through Governor Henry, the Virginia House of Delegates in October, 1778, proceeded to assert the jurisdiction of that commonwealth over the settlements of the Northwest, by organizing all the country west and north of the Ohio River, into a county to be called "Illinois," and empowering the Governor to appoint a "county-lieutenant or commandant-in-chief" to exercise civil authority during the pleasure of the appointing Thus "Illinois county" was older than the States of power. Ohio or Indiana, while Patrick Henry, the eloquent orator of the Revolution, became ex-officio its first Governor. Col. John Todd, a citizen of Kentucky, was appointed "County-Lieutenant," December 12, 1778, entering upon his duties in May following. The militia was organized, Deputy-Commandants for Kaskaskia and Cahokia appointed, and the first election of civil officers ever had in Illinois, was held under Colonel Todd's direction. His record-book, now in possession of the Chicago Historical Society, shows that he was accustomed to exercise powers scarcely in-

ferior to those of a State Executive. Before the close of his first year, he was appointed Colonel of a Virginia regiment; in 1780 he was elected a member of the Virginia House of Delegates from the county of Kentucky, and in 1781 became a citizen and official of Lexington, Kentucky. He was killed at the battle of Blue Licks, August 18, 1782.

In 1782 one "Thimothe Demunbrunt" subscribed himself as "Lt. comd'g *par interim*, etc."—but the origin of his authority is not clearly understood. He assumed to act as commandant until the arrival of Gov. Arthur St. Clair, first Territorial Governor of the Northwest-Territory, in 1790. After the close of the Revolution, courts ceased to be held and civil affairs fell into great disorder. "In effect, there was neither law nor order in the "Illinois Country" for the seven years from 1783 to 1790.\*

During the progress of the Revolution, there were the usual rumors and alarms in the "Illinois Country" peculiar to frontier life in time of war. The country, however, was singularly exempt from any serious calamity such as a general massacre. One reason for this was the friendly relations which had existed between the French and their Indian neighbors previous to the conquest, and which the new masters, after the capture of Kaskaskia, took pains to perpetuate. Several movements were projected by the British and their Indian allies about Detroit and in Canada, but they were kept so busy elsewhere that they had little time to put their plans into execution. One of these was a proposed movement from Pensacola against the Spanish posts on the lower Mississippi, to punish Spain for having engaged in the war of 1779, but the promptness with which the Spanish Governor of New Orleans proceeded to capture Fort Manchae, Baton Rouge and Natchez from their British possessors, convinced the latter that this was a "game at which two could play." In ignorance of these results, an expedition 750 strong, composed largely of Indians, fitted out at Mackinaw under command

Į.

\*Moses' History of Illinois.

of Capt. I to co-opera tending to Spanish to expedition Clark hav hours earl western sh their depro beat a has the last ex nois" or ca An ex

this connee company o of Cahokia October, 1 ceeded in s La Salle 1 Joseph Riv captured a On their : attacked b wounded or escaped. 1 five whites, Indians, an on a secon the Indian plunder, th tured it and in the nam for a few da the treaty c basis of a c Country" '

## ILLINOIS-THE REVOLUTIONARY PERIOD.

45

is first 1780 s from official E Blue

innself of his s com-Territer the affairs tw nor 783 to

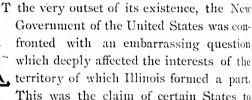
e usual rontier ularly ssacre. existed to the f Kasre proit and ey had se was posts ged in panish nchaz, s, conplay." , comimand of Capt. Patrick Sinelair, started in the early part of May, 1780, to co-operate with the expedition on the lower Mississippi, but intending to deal a destructive blow to the Illinois villages and the Spanish towns of St. Louis and St. Genevive on the way. This expedition reached St. Louis May 26th, but Col. George Rogers Clark having arrived at Cahokia with a small force twenty-four hours earlier, prepared to co-operate with the Spaniards on the western shore of the Mississippi, and the invading force confined their depredations to killing seven or eight villagers, and then beat a hasty retreat in the direction they had come. These were the last expeditions organized to regain the "country of the Illinois" or eapture Spanish posts on the Mississippi.

An expedition of a different sort is worthy of mention in this connection, as it originated in Illinois. This consisted of a company of seventeen men, led by one Thomas Brady, a citizen of Cahokia, who, marching across the country, in the month of October, 1780, after the retreat of Sinclair from St. Louis, succeeded in surprising and capturing Fort St. Joseph about where La Salle had erected Fort Miami, near the mouth of the St. Joseph River, a hundred years before. Brady and his party captured a few British prisoners and a large quantity of goods. On their return, while encamped on the Calumet, they were attacked by a band of Pottawatomies, and all were killed, wounded or taken prisoners except Brady and two others, who escaped. Early in January, 1781, a party consisting of sixtyfive whites, organized from St. Louis and Cahokia, with some 200 Indians, and headed by Don Eugenio Pourre, a Spaniard, started on a second expedition against Fort St. Joseph. By silencing the Indians, whom they met on their way, with promises of plunder, they were able to reach the fort without discovery, captured it and raising the Spanish flag, formally took possession in the name of the King of Spain. After retaining possession for a few days, the party returned to St. Louis, but in negotiating the treaty of peace at Paris, in 1783, this incident was made the basis of a elaim put forth by Spain to ownership of the "Illinois Country" "by right of conquest."

# CHAPTER VI.

## THE TERRITORIAL PERIOD.

ILLINOIS AS PART OF THE NORTHWEST AND INDIANA TERRI-TORIES-ORDINANCE OF 1787-GOVERNORS ST. CLAIR AND HARRISON-INDIAN TREATIES-ILLINOIS TER-RITORY OKGANIZED - EARLY SETTLERS - GOV-ERNOR EDWARD -WAR OF 1812-FORT DEARBORN MASSACRE --- EARLY ILLINOIS TOWNS.



lands lying between their western boundaries and the Mississippi River, then the western boundary of the Republic. These claims were based either upon

the terms of their original charters or upon the cession of lands by the Indians, and it was under a claim of the former charter, as well as by right of conquest, that Virginia assumed to exercise authority over the "Illinois Country" after its capture by the Clark expedition. This construction was opposed by the States which, from their geographical position or other cause, had no claim to lands beyond their own boundaries, and the controversy was waged with considerable bitterness for several years, proving a formidable obstacle to the ratification of the Illinois.

Articles the atter ing the warrants continua ing year. its bound to cede to was furth which ha to the Go 1782, foll setts and somewha the splen Virginia finally or Congress governme three yea of 1787. visions w ernmentand know piness of forever be article, as tary servi ishment o victed."

Altho authorship document, guage was from a slav Articles of Confederation. As early as 1779 the subject received the attention of Congress in the adoption of a resolution requesting the States having such claims to "forbear settling or issuing warrants for unappropriated lands or granting the same during the continuance of the present (Revolutionary) War." In the following year, New York authorized her delegates in Congress to limit its boundaries in such manner as they might think expedient, and to cede to the Government its claim to western lands. The case was further complicated by the claims of certain land companies which had been previously organized. New York filed her cession to the General Government of lands claimed by her in October, 1782, followed by Virginia nearly a year later, and by Massachusetts and Connecticut in 1785 and 1786. Other States followed somewhat tardily, Georgia being the last, in 1802. It was from the splendid domain north and west of the Ohio thus acquired from Virginia and other States, that the Northwest Territory was finally organized. The first step was taken in the passage by Congress, in 1784, of a resolution providing for the temporary government of the Western Territory, and this was followed three years later by the enactment of the celebrated Ordinance of 1787. While this latter document contained numerous provisions which marked a new departure in the science of free government-as, for instance, that declaring that "religion, morality and knowledge being necessary to good government and the happiness of mankind, schools and the means of education shall forever be encouraged"----its crowning feature was the sixth article, as follows: "There shall be neither slavery nor involuntary servitude in the said Territory, otherwise than in the punishment of crime, whereof the party shall have been duly convicted."

Although there has been considerable controversy as to the authorship of the above and other provisions of this immortal document, it is worthy of note that substantially the same language was introduced in the resolutions of 1784, by a delegate from a slave State—Thomas Jefferson, of Virginia—though not

MERRI-

e New as conestion of the ı part. tes to es and indarv **u**pon ession former sumed cs cappposed other s, and br sevof the then adopted. Jefferson was not a member of the Congress of 1787 (being then minister to France) and could have had nothing directly to do with the later Ordinance; yet it is evident that the principle which he had advocated, finally received the approval of eight out of the thirteen States,—all that were represented in that Congress—including the slave States of Virginia, Delaware, North Carolina, South Carolina and Georgia.<sup>4</sup>

Under the Ordinance of 1787, organizing the Northwest Territory, Gen. Arthur St. Clair, who had been a soldier of the Revolution, was appointed the first Governor on February 1, 1788, with Winthrop Sargent, Secretary, and Samuel Holden Parsons, James Mitchell Varnum and John Cleves Symmes, Judges. All these were reappointed by President Washington in 1789. The new Territorial Government was organized at Marietta, a settlement on the Ohio, July 15, 1788, but it was nearly two years later before Governor St. Clair visited Illinois, arriving at Kaskaskia, March 5, 1790. The county of St. Clair (named after him) was organized at this time, embracing all the settlements between the Wabash and the Mississippi. He found the inhabitants generally in a deplorable condition, neglected by the Government, the courts of justice practically abolished and many of the citizens sadly in need of the obligations due them from the Government for supplies furnished to Colonel Clark twelve years before. After a stay of three months, the Governor returned east. In 1795, Judge Turner held the first court in St. Clair County, Cahokia being the county seat. The second county (Randolph) was organized the same year, and Kaskaskia became its county seat. In 1796 Governor St. Clair paid a seeond visit to Illinois, accompanied by Judge Symmes, who held court at the two county-seats. On November 4, 1791, occurred the celebrated defeat of Governor St. Clair, in the western part of the present State of Ohio, by a force of Indians under command of loss of 1 comman who, in feat; this ville, Ar comparate In 1

tion, an o of Repre the Ordin ture orga nati, Feb St. Clair iam Henr of the Te receiving the Gover

By ad was divide eupying the ing its cap Henry Ha from the Indiana T Knox, St. the bound gregate po 5,000. D cluded thirr the cession

<sup>\*</sup>For an exhaustive discussion of the authorship of this famous provision, as well as a discussion of the claims of the States to the lands constituting the Northwest Territory, see Moses' "History of Illinois," Vol. I, pp. 174–192.

mand of Little Turtle, in which the whites sustained a heavy loss of both men and property. St. Clair, having resigned his command of the army, was succeeded by Gen. Authony Wayne, who, in a vigorous campaign, overwhelmed the Indians with defeat; this resulted in the treaty with the Western tribes at Greenville, August 3, 1795, which was the beginning of a period of comparative peace with the Indians all over the Western country.

In 1798, the Territory having gained the requisite population, an election of members of a legislative Council and House of Representatives was held in accordance with the provisions of the Ordinance of 1787. This was the first Territorial Legislature organized in the history of the Republic. It met at Cincinnati, February 4, 1799, Shadrach Bond being the delegate from St. Clair County and John Edgar from Randolph. Gen. William Henry Harrison, who had succeeded Sargent as Secretary of the Territory, June 26, 1798, was elected Delegate to Congress, receiving a majority of one vote over Arthur St. Clair, Jr., son of the Governor.

By act of Congress, May 7, 1800, the Northwest Territory was divided into Ohio and Indiana Territorics; the latter occupying the region west of the present State of Ohio, and having its capital at "Saint Vincent" (Vincennes). May 13, William Henry Harrison, who had been the first Delegate in Congress from the Northwest Territory, was appointed Governor of Indiana Territory, which at first consisted of three counties: Knox, St. Clair and Randolph—the two latter being within the boundaries of the present State of Illinois. Their aggregate population at this time was estimated at less than 5,000. During his administration Governor Harrison concluded thirteen treaties with the Indians, of which six related to the cession of lands in Illinois.\*\*

49

vell as ritory,

of

h-

**i**at

цp-

re-

nia.

est

the

1,

den

nes,

rton

l at

was

iois,

Mair

the

hund

1 by

and

hem

lark

rnor

1 St.

cond

skia

sec-

held

rred

part

colli-

<sup>\*</sup>The first treaty relating to lands in Illinois was that of Greenville, concluded by General Wayne in 1795. By this the Government acquired six miles square at the month of the Chicago River; twelve miles square at the month of the Illinois; six miles square at the old Peoria fort; the post of Fort Massae; and 150,000 acres assigned to General Clark and his soldiers, besides all other lands "in possession of the French people and all other white settlers among them, the Indiau title to which had been thus extinguished."—*Masse' History of Illinois*.

#### THE WHITE CITY--ILLINOIS.

During the year 1803, the treaty with France for the purchase of Louisiana and West Florida was concluded, and on March 26, 1804, an act was passed by Congress attaching all that portion of Louisiana lying north of the thirty-third parallel of latitude and west of the Mississippi to Indiana Territory for governmental purposes. This included the present States of Arkansas, Missouri, Kansas, Nebraska, Iowa, Minnesota, the two Dakotas, part of Colorado, Wyoming, Montana, Idaho, Washington and Oregon. This arrangement continued only until the following March, when Louisiana was placed under a separate Territorial organization.

For four years Indiana Territory was governed under laws framed by the Governor and Judges, but, the population having increased to the required number, an election was held, September 11, 1804, on the proposition to advance the government to the "second grade" by the election of a Territorial Legislature. The smallness of the vote indicated the indifference of the people on the subject. Out of 400 votes cast the proposition received a majority of 138. The two Illinois counties cast a total of 142 votes, of which St. Clair furnished S1, and Randolph 61; the former, giving a majority of 37 against the measure and the latter 19 in its favor, shows a net majority against it of 18; the adoption of the proposition was due therefore, to the affirmative vote in the Indiana district.\* At the election of delegates to a Territorial Legislature, held January 3, 1805, Shadrach Bond, Sr. and William Biggs were elected for St. Clair County and George Fisher for Raudolph. Bond having meanwhile become a member of the Legislative Council, Snadrach Bond, Jr. was chosen his successor. The Legislature convened at Vincennes, February 7, 1805, but only to recommend a list of persons from whom it was the duty of Congress to select a Legislative Coun-In addition to Bond, Pierre Menard was chosen for Rancil. dolph and John Hay for St. Clair.

\*There were in the Territory at this time six counties; one of these (Wayne) was in Michigan, which was set off, in 1805, as a separate Territory.

ouron all flel for Artwo ashthe rate

ving temt to ture. peoı retal of 61; l the the ative to a soud, and come was mes, from 01111-RanPRESENT STATE HOUSE, SPRINGFIELD.

was in



The Illinois counties were represented in two regular and one special session of the Territorial Legislature during the time they were a part of Indiana Territory. By act of Congress, which became a law February 3, 1809, the Territory was divided, the western part being named Illinois.

At this point the history of Illinois as a separate political division begins; though, while its boundaries in all other directions were as now, on the north it extended to the Canada line. From what has already been said, it appears that the earliest white settlements were established by French Canadians, chiefly at Kaskaskia, Cahokia and the other villages in the southern part of the American Bottom. At the time of Clark's invasion, there were not known to have been more than two Americans among these people, except such hunters and trappers as paid them occasional visits. One of the earliest American settlers in Southern Illinois was Capt. Nathan Hull, who came from Massachusetts and settled at an early day on the Ohio, near where Golconda now stands, afterward removing to the vicinity of Kaskaskia, where he died in 1806. In 1781, a company of immigrants, consisting (with one or two exceptions) of members of Clark's Command in 1778, arrived with their families from Maryland and Virginia and established themselves on the American Bottom. The "New Design" settlement, on the boundary line between St. Clair and Monroe counties, and the first distinctively American colony in the "Illinois Country," was established by this party. Some of its members afterward became prominent in the history of the Territory and the State. William Biggs, a member of the first Territorial Legislature, with others, settled in or near Kaskaskia about 1783, and William Arundel, the first American merchant at Cahokia, came there from Peoria during the same year. Gen. John Edgar, for many years a leading citizen and merchant at the capital, arrived at Kaskaskia in 1784, and William Morrison, Kaskaskia's principal merchant, and an uncle of the late Col. J. L. D. Morrison and of Hon. William R. Morrison, came from Philadelphia as early as 1790, followed

### THE WHITE CITY-ILLINOIS.

some years afterward by several brothers. James Lemen came before the beginning of the present century, and was the founder of a large and influential family in the vicinity of Shiloh, St. Clair County, and Rev. David Bagley headed a colony of one hundred and fifty-four from Virginia, who arrived in 1797. Among other prominent arrivals of this period were John Rice Jones, Pierre Menard (First Lieutenant-Governor of the State), Shadrach Boud, Jr. (First Governor), John Hay, John Messenger, William Kinney, Capt. Joseph Ogle; and of a later date, Nathaniel Pope (afterward Secretary of the Territory, Delegate to Congress, Justice of the United States Court and father of the late Maj.-Gen. John Pope), Elias Kent Kane (first Secretary of State and afterward United States Senator), Daniel P. Cook (first Attorney-General and second Representative in Congress), George Forquer (at one time Secretary of State), and Dr. George Fisher—all prominent in Territorial or State history.

The government of the new Territory was organized by the appointment of Ninian Edwards-who had been Chief-Justice of the Supreme Court of Kentucky-Governor; Nathaniel Pope, Secretary, and Alex. Stuart, Obadial Jones and James B. Thomas, Territorial Judges. Stuart having been transferred to Missonri, Stanley Griswold was appointed in his stead. Govcrnor Edwards arrived at Kaskaskia, the capital, in June, 1809. At that time the two counties of St. Clair and Randolph comprised the settled portion of the Territory, with a white populatian estimated at about 9,000. The Governor and Judges immediately proceeded to formulate a code of laws, and the appointments made by Secretary Pope, who had preceded the Governor in his arrival in the Territory, were confirmed. Benjamin J. Boyle was the first Attorney-General, but he resigned in a few months when the place was offered to John J. Crittenden, who was United States Senator from Kentulity at the :ginning of the late war, who declined. Thomas T. Unittenden wis then appointed.

An incident of the year 1811 was the battle of Tupecanoe,

resultin Shawne rangers William Edward Captaim Moore a its centr this yea Illinois.

Dui broke ou gust, 18: now star post of t ward und been bui laud acq It consist port sur alarm ha vicinity, a command instructio evacuate t the prope preparatio of this, h divide the agreed up escort and August h promised k This he ju them, whil

resulting in the defeat of Tecumseh the great Chief of the Shawnees, by General Harrison. Four companies of mounted rangers were raised in Illinois this year under direction of Col. William Russell, of Kentucky, who built Camp Russell near Edwardsville the following year. They were commanded by Captains Samuel Whiteside, William B. Whiteside, James B. Moore and Jacob Short. The memorable earthquake which had its centre about New Madrid, Missouri, occurred in December of this year, and was severely felt in some portions of Southern Illinois.

During the following year the second war with England broke out, but no serious outbreak occurred in Illinois until August, 1812, when the massacre at Fort Dearborn, where Chicago now stands, took place. This had long been a favorite trading post of the Indians, at first under French occupation and afterward under the Americans. Sometime during 1803-4, a fort had been built near the mouth of the Chicago on the south side, on land acquired at the time of the treaty of Greenville in 1795. It consisted of two block-houses with a parade-ground and sallyport surrounded by a stockade. In the spring of 1812 some alarm had been caused by outrages committed by Indians in the vicinity, and in the early part of August Capt. Nathan Heald, commanding the garrison of less than seventy-five men, received instructions from General Hull, in command at Detroit, to evacuate the fort, disposing of the public property as he might see proper. Friendly Indians advised Heald either to make preparations for a vigorous defense, or evacuate at once. Instead of this, he notified the Indians of his intention to retire and divide the stores among them, with the condition subsequently agreed upon in council, that his garrison should be afforded an escort and safe passage to Fort Wayne. On the fourteenth of August he proceeded to distribute the bulk of the goods as promised but the ammunition, guns and liquors were destroyed. This he justified on the ground that a bad use would be made of them, while the Indians construed it as a violation of the agree-

53

une

der.

St.

one

797.

Rice

ite),

sell-

late,

gate

 $\mathbf{r}$  of

Sec-

el P.

Con-

d Dr.

y the

ustice

Pope,

es B.

ed to

Gov-

1809.

comopula-

s ill-

point-

ernor

nin I.

a few , who


:gin-


1 11 'S

v.

ment. The tragedy which followed, is thus described in Moses' "History of Illinois:"

"Black Partridge, a Pottawatomie chief who had been on terms of friendship with the whites, appeared before Captain Heald and informed him plainly that his young men intended to imbrue their hands in the blood of the whites; that he was no longer able to restrain them, and, surrendering a medal he had worn in token of amity, closed by saying: 'I will not wear a token of peace while I am compelled to act as an enemy.' In the meantime the Indians were rioting upon the provisions, and becoming so aggressive in their bearing that it was resolved to march out the next day. The fatal fifteenth arrived. To each soldier was distributed twenty-five rounds of reserved ammunition. The baggage and ambulance wagons were laden, and the garrison slowly wended its way outside the protecting walls of the fortthe Indian escort of 500 following in the rear. What next occurred in this disastrous movement is narrated by Captain Heald in his report, as follows: 'The situation of the country rendered it necessary for us to take the beach, with the lake on our left, and a high sand-bank on our right at about three hundred yards distance. We had proceeded about a mile and a half, when it was discovered [by Captain Wells] that the Indians were prepared to attack us from behind the bank. I immediately marched up with the company to the top of the bank, when the action commenced; after firing one round, we charged, and the Iudians gave way in front and joined those on our flanks. In about fifteen minutes they got possession of all our horses. provisions and baggage of every description, and finding the Miamis [who had come from Fort Wayne with Captain Wells to act as an escort] did not assist us, I drew off the few men I had left and took possession of a small elevation in the open prairie out of shot of the bank, or any other cover. The Indians did not follow me but assembled in a body on the top of the bank, and after some consultation among themselves, made signs for me to approach them. I advanced toward them alone, and was met





by one of the Pottawatomic chiefs called Black Bird, with an in terpreter. After shaking hands, he requested me to surrender, promising to spare the lives of all the prisoners. On a few moments consideration I concluded it would be most prudent to comply with this request, although I did not put entire confidence in his promise. The troops had made a brave defense, but what could so small a force do against such overwhelming numbers? It was evident with over half their number dead upon the field, or wounded, further resistance would be hopeless. Twenty-six regulars and twelve militia, with two women and twelve children, were killed. Among the slain were Captain Wells, Dr. Van Voorhis and Ensign George Ronan. [Captain Wells, when young, had been captured by Indians and had married among them.] He (Wells) was familiar with all the wiles, stratagents, as well as the vindictiveness of the Indian character, and when the conflict began, he said to his niece (Mrs. Heald), by whose side he was standing, 'We have not the slightest chance for life; we must part to meet no more in this world. God bless you.' With these words he dashed forward into the thickest of the fight. He refused to be taken prisoner, knowing what his fate would be, when a young red-skin cut him down with his tomahawk, jumped upon his body, cut out his heart and ate a portion of it with savage delight.

"The prisoners taken were Captain Heald and wife, both wounded, Lieutenant Helm, also wounded, and wife, with twentyfive non-commissioned officers and privates, and eleven women and children. The loss of the Indians was fifteen killed. Mr. Kinzie's family had been entrusted to the care of some friendly Indians and were not with the retiring garrison. The Indians engaged in this outrage were principally Pottawatomies, with a few Chippewas, Ottawas, Winnebagoes and Kickapoos. Fort Dearborn was plundered and burned on the next morning."

Thus ended the most bloody tragedy that ever occurred on the soil of Illinois with Americans as victims. The place where this affair occurred, as described by Captain Heald, was on the lake shore about at the foot of Eighteenth Street in the present city of Chicago.\*

The part played by Illinois in the War of 1812, consisted chiefly in looking after the large Indian population within and near its borders. Two expeditions were undertaken to Peoria Lake in the fall of 1812; the first of these under the direction of Governor Edwards, burned two Kickapoo villages. one of them being that of "Black Partridge" who had befriended the whites at Fort Dearborn. A few weeks later Capt. Thomas E. Craig, at the head of a company of militia, made a descent upon the ancient French village of Peoria, on the pretext that the inhabitants had harbored hostile Indians and fired on his boats. He burned a part of the town and taking the people as prisoners down the river, put them ashore below Alton, in the beginning of winter. Both these affairs were severely censured.

There were expeditions against the Indians on the Illinois and Upper Mississippi in 1813 and 1814. In the latter year, Illinois troops took part with credit in two engagements at Rock Island—the last of these being in co-operation with regulars, under command of Maj. Zachary Taylor, afterward President, against a force of Indians supported by the British. Fort Clark at Peoria was erected in 1813, and Fort Edwards at Warsaw, opposite the mouth of the Des Moines, at the close of the campaign of 1814. A conneil with the Indians, conducted by Governors Edwards of Illinois and Clarke of Missouri, and Auguste Chontean, a merchant of St. Louis, as Government Commissioners, on the Mississippi just below Alton, in July, 1815, concluded a treaty of peace with the principal Northwestern tribes, thus ending the war.

By Act of Congress, adopted May 21, 1812, the Territory of Illinois was raised to the second grade—*i. c.* empowered to elect

tics-M five in a bers of sulting County; Thomas tin: Re Oglesby son; Phi John Gra Novembe Presiden George Shadrach A se kaskia, N Coupeil Fisher w county of Other co were Jacl 1817, and fifteen in Shawneet Besi is said to

a Territ

is said to bank of ha been on the pr until 181 early tov establishe wardsvill 1818.

<sup>\*</sup>After the destruction of the fort the site of the present city of Chicago remained nnoccupied until 1816, when the fort was rebuilt. At that time the bones of the victims of the massaere of 1812 still lay bleaching upon the sands near the lake shore, but they were gathered up a few years later and buried. The new fort continued to be occupied somewhat irregularly until 1837, when it was finally abandoned, there being no longer any reason for maintaining it as a defense against the Indians.

57

a Territorial Legislature. In September, three additional countics—Madison, Gallatin and Johnson—were organized, making five in all, and in October an election for the choice of five members of the Council and seven Representatives was held, resulting as follows: Councilmen—Pierre Menard, of Randolph County; William Biggs, of St. Clair; Samuel Judy, of Madison; Thomas Ferguson, of Johnson, and Benjamin Talbot, of Gallatin: Representatives—George Fisher, of Randolph; Joshna Oglesby and Jacob Short, of St. Clair; William Jones, of Madison; Phillip Trammel and Alexander Wilson, of Gallatin, and John Grammar, of Johnson. The Legislature met at Kaskaskia, November 25th, the Council organizing with Pierre Menard as President and John Thomas, Secretary, and the Honse, with George Fisher as Speaker and William C. Greenup, Clerk. Shadrach Bond was elected the first Delegate to Congress.

A second Legislature was elected in 1814, convening at Kaskaskia, November 14th. Menard was continued President of the Council during the whole Territorial period; while George Fisher was Speaker of each House, except the second. The county of Edwards was organized in 1814 and White, in 1815. Other counties organized under the Territorial Government were Jackson, Monroe, Crawford and Pope in 1816; Bond in 1817, and Franklin, Union and Washington in 1818, making fifteen in all. In 1816 the Bank of Illinois was established at Shawneetown, with branches at Edwardsville and Kaskaskia.

Besides the French villages in the American Bottom, there is said to have been a French and Indian village on the west bank of Peoria Lake, as early 15 1711. This site appears to hat been abandoned about 1775 and a new village established on the present site of Peoria, soon after, which was maintained until 1812, when it was broken up by Captain Craig. Other early towns were Shawneetown, laid ont in 1808; Belleville, established as the county-seat of St. Clair County, in 1814; Edwardsville, founded in 1815; Upper Alton, in 1816, and Alton in 1818. Carmi, Fairfield, Waterloo, Golconda, Lawrenceville,

sent

isted

and

eoria

ction

ie of

t the

omas

scent

that

n his

ole as

n the

sured.

linois

year,

Rock

s, un-

ident,

Clark

w, op-

cam-

ed by

i, and

nment

July,

estern


tory of

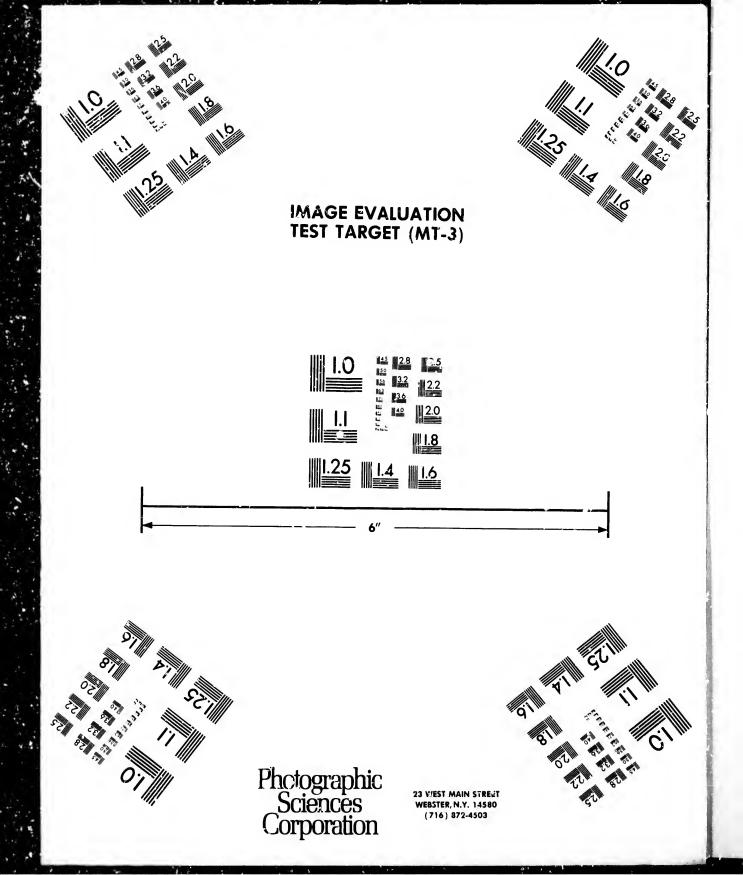
o elect

cmained victims

but they occupied

o longer








Mt. Carmel and Vienna also belong to this period; while Jack sonville, Springfield and Galena were settled a few years later Chicago is mentioned in "Beck's Gazetteer" of 1823, as "a village of Pike County."

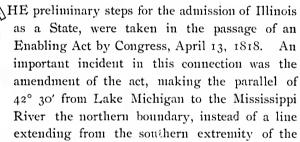




# CHAPTER VII.

# UNDER STATE GOVERNMENT.

HLINOIS ADMITTED INTO THE UNION — ADMINISTRATION OF GOVERNOR BOND — REMOVAL OF THE CAPITAL TO VAN-DALIA — GOVERNOR COLES — EMANCIPATION OF HIS SLAVES—ATTEMPT TO INTRODUCE SLAVERY INTO ILLINOIS—THE PROMINENT LEADERS.



Lake. This was obtained through the influence of Hon. Nathaniel Pope, then Delegate from Illinois, and by it the State secured a strip of country fifty-one miles in width, from the Lake to the Mississippi, embracing what have since become fourteen of the most populous counties of the State, including the city of Chicago. The political, material and moral results which have followed this important act, have been the subject of much interesting discussion and cannot be easily over-estimated.\*

Another measure of great importance, which Mr. Pope secured, was a modification of the provision of the enabling act requiring the appropriation of five per cent. of the proceeds from

<sup>\*</sup>This subject, as well as the validity of this portion of the act, is treated at length in Moses' ''History of Illinois,'' pp. 276-281.

the sale of public lands within the State, to the construction of roads and canals. 'The amendment which he secured authorizes the application of two-fifths of this fund to the making of roads leading to the State, but requires "the residue to be appropriated by the Legislature of the State for the encouragement of learning, of which one-sixth part shall be exclusively bestowed on a college or university." This was the beginning of that system of liberal encouragement of education by the General Government, which has been attended with such beneficent results in the younger States, and has reflected so much honor upon the Nation.

The enabling act required as a precedent condition that a census of the Territory, to be taken that year, should show a population of 40,000. Such a result was shown, but it is now confessed that the number was greatly exaggerated, the true population as afterward given being 34,020. According to the decennial census of 1820, the population of the State at that time was 55,162. If there was any short-coming in this respect in 1818, the State has fully compensated for it by its unexampled growth in later years.

An election of delegates to a convention to frame a State Constitution was held July 6–8, 1818 (consuming three days), thirty-three delegates being chosen from the fifteen counties of the State. The convention met at Kaskaskia, August 3, and organized by the election of Jesse. B. Thomas, President, and William C. Greenup, Secretary, closing its labors August 26th. The Constitution, which was modeled largely upon the Constitutions of Kentucky, Ohio and Indiana, was not submitted to a vote of the people. Objection was made to its acceptance by Congress on the ground that the population of the Territory was insufficient and that the prohibition of slavery was not as explicit as required by the Ordinance of 1787; but these arguments were overcome and the document accepted by a vote of 117 yeas to 34 nays. The only officers whose election was provided for by popular vote, were the Governor, Lieutenant-Governor, Sheriff, State, Printer either by chise wa 21 years

The ing in th Menard, same tin resentati 1818, an formal a A second from Jan Speaker the first Treasure Kane, ha ernor, wa Jesse B. ' serving o terms, ret Joseph Pl P. Foster was a me State in a Mena

a notewor he came t and engag liberal an illustrates there was only supp

Sheriff, Coroner and County Commissioners. The Secretary of State, State Treasurer, Auditor of Public Accounts, Public Printer and Supreme and Circuit Judges were all appointive either by the Governor or General Assembly. The elective franchise was granted to all white male inhabitants, above the age of 21 years, who had resided in the State fax months.

The first State election was held September 17, 1818, resulting in the choice of Shadrach Bond for Governor, and Pierre Menard, Lieutenaut-Governor. The Legislature chosen at the same time, consisted of thirteen Senators and twenty-seven Representatives. It commenced its session at Kaskaskia, October 5, 1818, and adjourned after a session of ten days, awaiting the formal admission of the State, which took place December 3d. A second session of the same Legislature was held, extending from January 4th, to March 31, 1819. Risdon Moore was Speaker of the first House. The other State officers elected at the first session were Elias C. Berry, Auditor; John Thomas, Treasurer, and Daniel P. Cook, Attorney-General. Elias Kent Kane, having been appointed Secretary of State by the Governor, was confirmed by the Senate. Ex-Governor Edwards and Jesse B. Thomas were elected United States Senators, the former serving one year, when he was re-elected. Thomas served two terms, retiring in 1829. The first Supreme Court consisted of Joseph Phillips, Chief Justice, with Thomas C. Browne, William P. Foster and John Reynolds, Associate Justices. Foster, who was a mere adventurer without any legal knowledge, left the State in a few months and was succeeded by William Wilson.

Menard, who served as Lieutenant-Governor four years, was a noteworthy man. A native of Canada and of French descent, he came to Kaskaskia in 1790, at the age of twenty-four years, and engaged in mercantile pursuits. He was hospitable, frank, liberal and enterprising. The following story related of him illustrates a pleasant feature of his character. "At one time there was a scarcity of salt in the country, and Menard held the only supply outside of St. Louis. A number of his neighbors

n of rizes roads iated earnon a stem vernts in 1 the

hat a ow a now true to the that espect npled

State lays), ies of , and 26th. onsti-1 to a re by ritory tot as argnf 117 vided ernor,


### THE WHITE CITY-HLLINOIS.

called upon him for what they wanted; he declined to let them know whether he could supply them or not, but told them to come to his store on a certain day when he would inform them. They came at the time appointed, and were seated : Menard passed around among them and inquired of each, 'You got Some said they had and some that they had not, but money? ' would pay as soon as they killed their hogs. Those who had money he directed to range themselves on one side of the room and those who had none, on the other. Of course, those who had the means expected to get the salt and the others looked very much distressed and crestfallen. Menard then spoke up in his brusque way, and said, 'You men who got de money, can go to St. Louis for your salt. Dese poor men who got no money shall have my salt, by gar.' Such was the man-noble-hearted and large minded, if unpolished and uncouth."

Daniel P. Cook, the first Attorney-General, was a native of Kentucky and a nephew of Nathaniel Pope, who was the last Territorial Delegate in Congress from Illinois and the first Judge of the United States District-Circuit for Illinois, which office he held up to his death in 1850. In 1816, Cook was practicing law at Kaskaskia, while manager and part owner of the Illinois Intelligencer, the first paper published in the Territory. The same year he was appointed Auditor of Public Accounts, and in 1818 a Circuit Judge, followed by the appointment of Attorney-General on the organization of the State Government. He was a candidate for Representative in Congress'at the first State election, but was defeated by John McLean, of Shawneetown. At the next election he was more successful, defeating McLean by a majority of 633 in a total vote of 3,751. He continued to serve Illinois as its sole Representative until 1827, when he was defeated by Joseph Duncan, afterward Governor. He died in Kentucky in October of the same year, aged 33 years. He was a young man of rare ability, an opponent of slavery, and the State is chiefly indebted to him for securing from the Government the first grant for the construction of the Illinois and


them m to them. enard u got ot, but io had room e who looked up in can go money earted

itive of ie last Judge fice he ng law iois Ine same n 1818 y-Genwas a te elee-At 1. an by a o serve vas den Kenwas a nd the Governis and



STATE PENITENTIARY, JOLIET.

.



## ILLINOIS-UNDER STATE GOVERNMENT.

Michigan Canal. His services were recognized by naming Cook County in his honor.

At the second session of the General Assembly, five Commissioners were appointed to select a new site for the State Capital. What is now the city of Vandalia was selected, and in December, 1820, the entire archives of the State were removed to the new capital, being transported in one small wagon, at a cost of \$25.00, under the supervision of the late Sidney Breese, who afterward became United States Senator and Justice of the Supreme Court.

During the session of the Second General Assembly, which met at Vandalia, December 4, 1820, a bill was passed establishing a State Bank at Vandalia, with branches at Shawneetown, Edwardsville and Brownsville. John McLean, who had been the first Representative in Congress, was Speaker of the House at this session. He was twice elected to the United States Senate, though he served only about two years, dying in 1830.

The second State election, which occurred in August, 1822, proved the beginning of a turbulent period through the introduction of some exciting questions into State politics. There were four candidates for gubernatorial honors in the field: Chief-Justice Phillips, of the Supreme Court, supported by the friends of Governor Bond; Associate-Justice Browne, of the same court, supported by the friends of Governor Edwards; Gen. James B. Moore, a noted Indian fighter and the candidate of the "Old Rangers," and Edward Coles. The latter was a native of Virginia, who had served as private secretary of President Monroe, and had been employed as a special messenger to Russia. He had made two visits to Illinois, the first in 1815 and the second in 1818. The Convention to form a State Constitution being in session at the date of the latter visit, he took a deep interest in the discussion of the slavery question and exerted his influence in securing the adoption of the prohibitory article in the organic law. On April 1, 1819, he started from his home in Virginia to remove to Edwardsville, Illinois, taking with him his

The journey from Brownsville, Pennsylvania, was ten slaves. made in two flat-boats to a point below Louisville, where he disembarken, traveling by land to Edwardsville. While descending the Ohio River he surprised his slaves by announcing that they were free. The scene as described by himself was most dramatic. Having declined to avail themselves of the privilege of leaving him, he took them with him to his destination, where he eventually gave each head of a family one hundred and sixty acres of land. Arrived at Edwardsville, he assumed the position of Register of the Land Office, to which he had been appointed by President Monroe, before leaving Virginia.

The act of Coles with reference to his slaves established his reputation as an opponent of slavery, and it was in this attitude that he stood as a candidate for Governor-both Phillips and Browne being friendly to "the institution," which had had a virtual existence in the "Illinois Country" from the time Renault brought 500 slaves to the vicinity of Kaskaskia, one hundred years before; and, although the Constitution declared that "neither slavery nor involuntary servitude shall hereafter be introduced into the State," this had not been effectual in climinating it. In fact, while this language was construed, so long as it remained in the Constitution, as prohibiting legislation authorizing the admission of slaves from outside, it was not regarded as inimical to the institution as it already existed; and, as the population came largely from the slave States, there had been a rapidly growing sentiment in favor of removing the inhibitory clause. Although the pro-slavery party was divided between two candidates for Governor, it had hardly contemplated the possibility of defeat, and it was consequently a surprise when the returns showed that Coles was elected, receiving 2,854 votes to 2,687 for Phillips, 2,443 for Browne and 622 for Moore-Coles' plurality being 167 in a total of 8,606. Coles thus became Governor on less than one-third of the popular vote. Daniel P Cook, who had made the race for Congress at the same election against McLean, as an avowed opponent of slavery, was successful by a majority of 876.

# Twhich iam M. Lippin ther of Henry father e States The otl the Leg Elisha ( Turney years pi of Secre accept th The

reference message in spite be taken submitte Constitu it saw pi

\*Lockw

nois in com Receiver of

Justice of th 1848. Previ

the duty of Canal. As a

Theophilus part of the

enjoyed in t

Jacksonville place. He

a member of then adopted

Kane Count his death, in

ecuting attor first and last

tried and con Mr. Lockwo

talents and s example, wh dueling from

### ILLINOIS-UNDER STATE GOVERNMENT.

The real struggle was now to occur in the Legislature, which met December 2, 1822. The House organized with William M. Alexander as Speaker, while the Senate elected Thomas Lippincott (afterward a prominent Presbyterian minister and father of the late Gen. Charles E. Lippincott), Secretary and Henry Dodge (afterward Governor of Wisconsin Territory and father of the late Augustus C. Dodge, for some time United States Senator from Iowa), Enrolling and Engrossing Clerk. The other State officers appointed by the Governor, or elected by the Legislature, were Samuel D. Lockwood, Secretary of State; Elisha C: Berry, Auditor; Abnet Field, Treasurer; and James Turney, Attorney-General. Lockwood had served nearly two years previously as Attorney-General, but remained in the office of Secretary of State only three months, when he resigned to accept the position of Receiver for the Land Office.\*

The slavery question came up in the Legislature on the reference to a special committee of a portion of the Governor's message, calling attention to the continued existence of slavery in spite of the ordinance of 1787, and recommending that steps be taken for its extinction. Majority and minority reports were submitted, the former claiming the right of the State to amend its Constitution and thereby make such disposition of the slaves as it saw proper. Out of this grew a resolution submitting to the

a, was ne disending t. they matic, eaving eventcres of f Regted by

ied his ttitude os aud 1 a virlenault undred d that r be iniminatng as it authorgarded as the been a ibitory between ted the hen the otes to -Coles' ne Govniel P lection success-

<sup>\*</sup>Lockwood was a native of New York and came from A ıburn in that State to Illinois in company with the late William II. Brown, of Chicago, in 188. After serving as Receiver of Public Moneys at Edwardsville, he was, in 1824, elected by the Legislature a Justice of the Supreme Court, serving until the adoption of the second Constitution, in 1848. Previous to this he was entrusted, by the first Board of Canal Commissioners, with the duty of securing an engineer to make the first survey of the Illinois and Michigan Canal. As a Justice of the Supreme Court, he was appointed, in conjunction with Justice Theophilus W. Smith, to prepare the first revision of the State laws, though the greater part of the work fell upou Lockwood. He was a unan of singular purity of character and enjoyed in the highest degree the respect of all parties. In 1828 the became a citizen of Jacksonville, where he proved an efficient friend and patron of Illinois College at that piace. He was also a member of the Constitutional Convention of 1847, and though not a member of any church, is credited with formulating the provision of the Constitution then adopted recognizing a Spareme Being. He removed from Jacksonville to Batavia. Kane County, in 1853, serving as State Trustee of Illinois Central Railroad lands until his death, in 1874, at the age of 85 years. The following incident of his life while prosfirst and last duel in Illinois. One of the parties fell mortally wounded ; the other was vied and convicted of murder, and suffered the extreme penalty of the case. To bis talents and success as a prosecutor, the people are indebted for this early precedent and example, which did more than is generally known to prevent the barbarous practice of ducling from being introduced into the State, "

electors at the next election a proposition for a convention to revise the Constitution. This passed the Senate by the necessary two-thirds vote, and having come up in the House (February 11, 1823) it failed by a single vote-Nicholas Hansen, a Representative from Pike County, whose seat had been unsuccessfully contested by John Shaw, being one of those voting in the negative. The next day, without further investigation, the majority proceeded to reconsider its action in seating Hansen, and Shaw was scated in his place, though in order to do this some crooked work was necessary to evade the rules. Shaw being seated, the submission resolution was then passed. No more exciting campaign was ever had in Illinois. Of five papers then published in the State, the Edwardsville Spectator edited by Hooper Warren, opposed the measure, being finally reinforced by the Illinois Intelligencer, which had been removed to Vandalia; the Illinois Gazette, at Shawneetown, published articles on both sides of the question, though rather favoring the anti-slavery cause, while the Republican Advocate, at Kaskaskia, the organ of Senator E. K. Kane, and the Refublican at Edwardsville, under direction of Judge Theophilus W. Smith, Emanuel J. West and Judge Samuel McRoberts (afterward United States Senator), favored the Convention. Among other supporters of the Convention proposition were Senator Jesse B. Thomas, John McLean, Richard M. Young, Judges Phillips, Browne and Reynolds of the Supreme Court, and many more; while among the leading champions of the opposition, were Judge Lockwood, George Forquer (afterward Secretary of State), Morris Birkbeck, George Churchill, Thomas Mather and Rev. Thomas Lippincott. Daniel P. Cook, then Representative in Congress, was the leading champion of freedom on the stump, while Governor Coles \_ontributed the salary of his entire term (\$4,000), as well as his influence, to the support of the cause. Governor Edwards (then in the Senate) was the owner of slaves and occupied a non-committal position. The election was held August 2, 1824, resulting in 4,972 votes for a Convention, to 6,640 against it, defeating the proposition by a majorit (11,612 the grea Rebelli At 3,016 m divided Clay an but muc elect a hands o Adams only Re

made the enemies, \$2,000 fc lation of act releas tional by promptly years on Philadelp death occ and defar ernor Col yet been A ri-

to retain

phus Hu

power du

\*The num years later the in 1830 to 747. held to bonda

#### ILLINOIS-UNDER STATE GOVERNMENT.

o re-

sary

y 11,

enta-

coll-

ative.

pro-

was

ooked

I, the

cam-

Ished

War-

llinois

llinois

of the

while

enator

rection

Indge

ivored

ention

Richof the

cham-

orquer Fchill,

Cook,

ion of

he sal-

to the

enate) sition.

tes for

majority of 1,668. Considering the size of the aggregate vote (11,612), the result was a decisive one. By it Illinois escaped the greatest danger it ever encountered previous to the war of the Rebellion.\*

At the same election Cook was re-elected to Congress by 3,016 majority over Shadrach Bond. The vote for President was divided between John Quincy Adams, Andrew Jackson, Henry Clay and William H. Crawford—Adams receiving a plurality, but much below a majority. The Electoral College failing to elect a President, the decision of the question passed into the hands of the Congressional House of Representatives, when Adams was elected, receiving the vote of Illinois through its only Representative, Mr. Cook.

During the remainder of hi term, Governor Coles was made the victim of much vexatious litigation at the hands of his enemies, a verdict being rendered against him in the sum of \$2,000 for bringing his emancipated negroes into the State, in violation of the law of 1819. The Legislature having passed an act releasing him from the penalty, it was declared unconstitutional by a malicious Circuit Judge, though his decision was promptly reversed by the Supreme Court. Having lived a few years on his farm near Edwardsville, in 1832 he removed to Philadelphia, where he spent the remainder of his days, his death occurring there July 7, 1868. In the face of opprobrium and defamation, and sometimes in danger of mob violence, Governor Coles performed a service to the State which has scarcely yet been fully recognized.

A ridiculous incident of the closing year of Coles' administration was the attempt of Lieut.-Gov. Frederick Adolphus Hubbard, after having tasted the sweets of executive power during the Governor's temporary absence from the State, to retain his portion after the Governor's return. The am-

<sup>\*</sup>The number of slaves in Illinois, according to the census of 1810, was 168; ten years later they had increased to 917; then the number began to diminish, being reduced in 1830 to 747, and in 1840 (the last census which shows any portion of the population held to bondage) it was 331.

bitious aspirations of the would-be usurper were suppressed by the Supreme Court.


An interesting incident of the year 1825, was the visit of General Lafayette to Kaskaskia. He was welcomed in an address by Governor Coles, and the event was made the occasion of much festivity by the French citizens of the ancient capital.

The first State House at Vandalia having been destroyed by fire December 9, 1823, a new one was erected during the following year at a cost of \$12,381.50, toward which the people of Vandalia contributed \$5,000.

d by

sit of n adion of . red by ollowole of

540



THE AD DUNCA CHA A1



roe. Hav Crawford, mission, a: first time a the State f His ac bago War, without res fine specin dignified a address, pro

## CHAPTER VIII.

## FROM EDWARDS TO FRENCH.

THE ADMINISTRATIONS OF GOVERNORS EDWARDS, REVNOLDS, DUNCAN, CARLIN, FORD AND FRENCH — PERSONAL AND CHARACTER SKETCHES — THE BLACK-HAWK, MORMON AND MEXICAN WARS — INTERNAL IMPROVEMENT CRAZE — THE LOVEJOY MURDER — APPEARANCE OF NEW MEN IN STATE AFFAIRS.

HE ing wh the one elec this

HE State election of 1826 resulted in again calling Ninian Edwards to the gubernatorial chair, which he had filled during nearly the whole of the existence of Illinois as a Territory. Elected one of the first United States Senators, and reelected for a second term in 1819, he had resigned this office in 1824 to accept the position of Minister to Mexico, by appointment of President Mon-

roe. Having become involved in a controversy with William H. Crawford, Secretary of the Treasury, he resigned the Mexican mission, and after a period of retirement to private life for the first time after he came to Illinois, he appealed to the people of the State for endorsement, with the result stated.

His administration was uneventful except for the "Winnebago War," which caused considerable commotion on the frontier, without resulting in much bloodshed. Governor Edwards was a fine specimen of the "old school gentleman" of that period dignified and polished in his manners, courtly and precise in his address, prond and ambitious, with a tendency to the despotie in IUlinois.

his bearing in consequence of having been reared in a slave State and his long connection with the executive office. His early education had been under the direction of the celebrated William Wirt, between whom and himself a close friendship existed. He was wealthy for the time, being an extensive landowner as well as slave-holder and the proprietor of stores and mills, which were managed by agents, but he lost heavily by bad debts. He was for many years a close friend of Hooper Warren, the pioneer printer, furnishing the material with which the latter published his papers at Springfield and Galena. At the expiration of his term of office near the close of 1830, he retired to his home at Belleville, where, after making an unsuccessful campaign for Congress in 1832, in which he was defeated by Charles Slade, he died of cholera, July 20, 1833.

William Kinney, of Belleville, who was a candidate for Lieutenant-Governor on the ticket opposed to Edwards, was elected over Samuel M. Thompson. In 1830, Kinney became a candidate for Governor but was defeated by John Reynolds, known as the "old Ranger." One of the arguments used against Kinney in this campaign was, that in the Legislature of 1823 he was one of three members who voted against the Illinois and Michigan Canal, on the ground that "it (the canal) would make an opening for the Yankees to come to the country."

During Edwards' administration the first steps were taken towards the erection of a State penitentiary at Alton, funds therefor being secured by the sale of a portion of the Saline lands in Gallatin County. The first Commissioners having charge of its construction were Shadrach Bond, William P. McKee and Dr. Gershom Jayne. The last named was father of Dr. William Jayne, of Springfield, and father-in-law of ex-Senator Lyman Trumbull.

The election of 1830 resulted in the choice of John Reynolds for Governor over William Kinney, by a majority of 3,899, in a total vote of 49,051, while Zadoc Casey, the candidate on the Kinney ticket, was elected Lieutenant-Governor. Reynolds was a t to Illino two year pany of the prac to the " identifica him connatural crudities rudinient naterial nois," an The

the "Blac out durin the final of the Mi rallying point at t details of two campa worth spe whites in mand. B campaigns scenes of Rock Islan through n being allow in a famis Galena, at and the lar center of g surroundin

## ILLINOIS-FROM EDWARDS TO FRENCH.

slave His rated p exlands and y bad urren, latter x pirato his camharles

te for s, was came a known against 823 he is and make

tal:en funds e lands arge of nd Dr. Villiam Lyman

1 Rey-3,899, late on ynolds was a native of Pennsylvania; he was born in 1788, and came to Illinois in 1800. After he had reached his majority he spent two years at a college at Knoxville, Tennessee; served in a company of rangers during the war of 1812, and about 1814 began the practice of law at Cahokia, offering his services gratuitously to the "poor people of Illinois and Missouri Territories." His identification with the early settlers and the "old rangers" gave him considerable personal popularity, which was aided by great natural shrewdness and not injuriously affected by certain crudities of speech and eccentricities of habit, in spite of the rudiments of a classical education. He has furnished valuable material for the future historian in his "Pioncer History of Illinois," and "Life and Times."

The most important event of Reynolds' administration was the "Black-Hawk War." Eight thousand militia were called out during this war to reinforce fifteen hundred regular troops, the final result being the driving of four hundred Indians west of the Mississippi. Rock Island, which had been the favorite rallying point of the Indians for generations, was the central point at the beginning of this war. It is impossible to give the details of this complicated struggle which was protracted through two campaigns (1831 and 1832), though there was no fighting worth speaking of except in the last, and no serious loss to the whites in that, except the surprise and defeat of Stillman's command. Beardstown was the base of operations in each of these campaigns, and that city has probably never witnessed such scenes of bustle and excitement since. The Indian village at Rock Island was destroyed, and the fugitives, after being pursued through northern Illinois and southwestern Wisconsin, without being allowed to surrender, were driven beyond the Mississippi in a famishing condition and with spirits completely broken. Galena, at that time the emporium of the "Lead Mine Region," and the largest town in the State north of Springfield, was the center of great excitement, as the war was waged in the region surrounding it.


Although cool judges have not regarded this campaign as reflecting honor upon either the prowess or the magnanimity of the whites, it has been remarkable for the number of those connected with it whose names afterward became famous in the history of the State and the Nation. Among them were two who afterward became Presidents of the United States-Col. Zachary Taylor of the regular army, and Abraham Lincolu, a Captain in the State militia-besides Jefferson Davis, then a Lieutenant in the regular army and afterward head of the Southern Confederacy; three subsequent Governors-Duncan, Carlin and Ford-besides Governor Reynolds who at that time occupied the gubernatorial chair; James Semple, afterward United States Senator; John T. Stuart, Lincoln's tutor and partner, and later a member of Congress, to say nothing of many others, who in after years occupied prominent positions as members of the Legislature or otherwise. Among the latter were Gen. John J. Hardin; the late Joseph Gillespie, of Edwardsville; Col. John Dement; William Tnomas, of Jacksonville; Lieut.-Col. Jacob Fry; Henry S. Dodge, afterward Governor of the Territory of Wisconsin, and others.

Near the close of his term of office, Reynolds resigned to accept a nomination for Congress, to which he was elected in 1834, and again in 1838 and 1840. Lieutenant-Governor Casey having followed his example for a similar reason, the office of Governor for the remainder of the term devolved on W. L. D. Ewing, who had been President of the Senate and acting Lieutenant-Governor. Ewing probably held a greater variety of offices under the State, than any other man who ever lived in it. Repeatedly elected to each branch of the General Assembly, he more than once filled the chair of Speaker of the House and President of the Senate; served as Acting Lieutenant-Governor and Governor by virtue of the resignation of his superiors; was United States Senator from 1835 to 1837; still later became Clerk of the House where he had presided as Speaker, finally in 1843 being elected Auditor of Public Accounts, and dying in office

as of 2011the who Col. n, a 11 a uthırlin pied tates later 10 in f the 111 J. John Jacob itory ed to ed in Casey ce of L. D.

Lieuty of in it.

ly, he e and ernor ; was Clerk 1843 office STATE NORMAL SCHOOL, CARBONDALE.



three years later. In less than twenty years, he held eight or ten different offices, including the highest in the State, and yet he is probably as little known to the present generation as any man who has ever been prominently identified with State history.

Joseph Duncan, who had served the State as its only Representative in three Congresses, was elected Governor, August 1834, over four competitors-William Kinney, Robert K. Mc-Laughlin, James Evans and W. B. Archer. He was born at Paris, Kentucky, February 22, 1794, his father, Maj. Joseph Duncan, having emigrated from Virginia in 1790. He took part in the War of 1812, being promoted to a lieutenancy, notwithstanding his youth. In 1818 he came to Illinois, whither his brother, Capt. Matthew Duncan, of the regular army, had preceded him four years earlier and had established at Kaskaskia the first newspaper published in the State. In 1823 he was commissioned Major-General of the State militia, and the following year was elected to the State Senate, entering Congress two years later. He began his political career as a Democrat, but later became a Whig, and in 1842 served that party as its candidate for Governor, meeting at that election with his first political defeat. He was liberal, public-spirited and one of the most honored citizeus Illinois ever had. From 1828 his home was at Jacksonville, where, a few years later, he built the first frame house. He was one of the most efficient co-workers with Judge S. D. Lockwood, President J. M. Sturtevant and others in founding Illinois College, making to it a donation of \$10,000, and serving as a trustee of the college until his death, which occurred January 15, 1844.

Governor Duncan's administration was made memorable by the large number of distinguished men who either entered public life at this period or gained additional prominence by their connection with public affairs. Among these were Abraham Lincoln and Stephen A. Douglas; Col. E. D. Baker, who afterward and at different times represented Illinois and Oregon in the

councils of the Nation, and who fell at Ball's Bluff in 1862; O. H. Browning, a prospective United States Senator and future Cabinet officer; the late Lieutenant-Governor, John Dougherty; Gen. James Shields, Col. John J. Hardin, Archibald Williams, Cyrus and Ninian W. Edwards, Dr. John Logan, father of Gen. John A. Logan, Stephen T. Logan, and many more.

During this administration was begun that gigantic scheme of "internal improvements," which proved so disastrous to the financial interests of the State. The estimated cost of these various works undertaken, was over \$11,000,000, and though little of substantial value was realized, yet, in 1852 the debt (principal and interest), thereby incurred (including that of the canal), aggregated nearly \$17,000,000. The collapse of the scheme was, no doubt, hastened by the unexpected suspension of specie payments by the banks all over the country, which followed soon after its adoption.

At the session of the General Assembly of 1836–7, an act was passed removing the State capital to Springfield, and an appropriation of \$50,000 was made to erect a building; to this amount the city of Springfield added a like sum, beside donating a site. In securing the passage of these acts, the famous "Long Nine," consisting of A. G. Herndon and Job Fletcher, in the Senate, and Abraham Lincoln, Ninian W. Edwards, John Dawson, Andrew McCormick, Dan Stone, William F. Elkin and Robert L. Wilson, in the House—all Representatives from Sangamon County—played a leading part.

An event occurred near the close of Governor Duncan's term, which left a stain upon the locality, but for which his administration had no responsibility; to-wit, the murder of Rev. Elijah P. Lovejoy, by a pro-slavery mob at Alton. Lovejoy was a native of Maine, who, coming to St. Louis in 1827, had been employed upon various papers, the last being the *St. Louis Observer*. The outspoken hostility of this paper to slavery aroused a bitter local opposition which led to its removal to Alton, where the first number of the *Alton Observer* was issued, September 8,

1836, th the mate August when a t warehou ordered. lic meeti maintain sicn: " to God ; Alton." stored in night of mained al all but nin attacked t Bishop. warehouse diary Lov two or thr ing effect instantly. Several of were tried of popular were guilt property an the fatal sl and his con ward cut to while the in Texas, v been honor have trium Dunca

## ILLINOIS-FROM EDWARDS TO FRENCH.

S62:

iture

erty;

Wil-

ather

heme

to the

these

rlı lit-

debt

of the

of the

sion of

h fol-

an act

an ap-

this

nating

'Long

in the

Daw-

d Rob

Sanga-

incan's his ad-

f Rev.

ov was

d been

is Ob-

roused where

nber 8,

e.

1836, though not until one press and a considerable portion of the material had been destroyed by a mob. On the night of August 21, 1837, there was a second destruction of the material, when a third press having been procured it was taken from the warehouse and thrown into the Mississippi. A fourth press was ordered, and, pending its arrival, Lovejoy appeared before a public meeting of his opponents and, in an impassioned address, maintained his right to freedom of speech, declaring in conclusion: "If the civil authorities refuse to protect me, I must look to God; and if I die, I have determined to make my grave in Alton." These words proved prophetic. The new press was stored in the warehouse of Godfrey, Gillman & Co., on the night of November 6, 1837. A guard of sixty volunteers remained about the building the next day, but when night came all but nineteen retired to their homes. During the night a mob attacked the building, when a shot from the inside killed Lyman Bishop. An attempt was then made by the rioters to fire the warehouse by sending a man to the roof. To dislodge the incendiary Lovejoy, with two others, emerged from the building when two or three men in concealment fired upon him, the shots taking effect in a vital part of his body, causing his death almost instantly. He was buried the following day without an inquest. Several of the attacking party and the defenders of the building were tried for riot and acquitted-the former probably on account of popular sympathy with the crime, and the latter because they were guiltless of any crime except that of defending private property and attempting to preserve the law. The act of firing the fatal shots has been charged upon two men-a Dr. Jennings and his comrade, Dr. Beall. The former, it is said, was afterward cut to pieces in a bar-room fight in Vicksburg, Mississippi, while the latter, having been captured by Comanche Indians in Texas, was burned alive. On the other hand, Lovejoy has been honored as a martyr and the sentiments for which he died have triumphed.

Duncan was succeeded by Gov. Thomas Carlin, who was

chosen at the election of 1838 over Cyrus Edwards (a younger brother of Gov. Ninian Edwards), the Whig candidate. The successful candidate for Lieutenant-Governor was Stinson H. Anderson, of Jefferson County. Carlin was a native of Kentucky, where he was born July 18, 1789; he came to Illinois in 1812, and served as a soldier through the war of that period. In 1818 he settled upon the site of the present city of Carrollton, the county-seat of Green County. Later he commanded a company in the Black-Hawk war, served as sheriff of his county, and, at the time of his nomination, was Register of the land-office at Quincy. His life had been that of a backwoodsman, and he was not educated in the learning of the schools, but he bore the reputation of a man of sterling integrity and of indomitable courage.

Among the members of the Legislature chosen at this time we find the names of O. H. Browning, Robert Blackwell, George Churchill, William G. Gatewood, Ebenezer Peck (of Cook County), William A. Richardson, Newton Cloud, Jesse K. Dubois, O. B. Ficklin, Vital Jarrot, John Logan, William F. Thornton and Archibald Williams—all men of prominence in the subsequent history of the State. This was the last Legislature that assembled at Vandalia, Springfield becoming the capital, July 4, 1839.\*

An incident of this campaign was the election to Congress, after a bitter struggle, of John T. Stuart over Stephen A. Douglas from the Third District, by a majority of fourteen votes. Stuart was re-elected in 1840, but in 1842 he was succeeded, under a new apportionment, by Col. John J. Hardin, while Douglas, elected from the Quincy District, then entered the National Councils for the first time.

An exciting event during Carlin's administration was the attempt to remove Alexander P. Field from the office of Secretary of State, which he had held since 1828. Under the Con.ti-

<sup>\*</sup>The corner stone of the first State capitol at Springfield was laid with imposing ceentonies, July 4, 1837, Col. E. D. Baker delivering an eloquent address. Its estimated cost was \$130,000, but \$240,000 was expended upon it before its completion.


nger The 1 H. Kenis in In 1, the ny in t the incy. t eduation time eorge Cook . Duhornn the lature ipital,

gress, Dongvotes. 1, unnglas, tional

s the Secreon ti-

ing certimated





1

tution of 1818, this office was filled by nomination by the Governor "with the advice and consent of the Senate." Carlin nominated John A. McClernand to supersede Field, but the Senate refused to confirm the nomination. After adjournment of the Legislature, McClernand attempted to obtain possession of the office by writ of *quo warranto*. The judge of a circuit court decided the case in his favor, but this decision was overruled by the supreme court. A special session having been called, in November, 1840, Stephen A. Douglas, then of Morgan County, was nominated and confirmed Secretary of State, but held the position only a few months, when he resigned to accept a place on the supreme bench, being succeeded as Secretary by Lyman Trumbull.

Certain decisions of some of the lower courts about this time, bearing upon the suffrage of aliens, excited the apprehension of the Democrats, who had heretofore been in political control of the State, and a movement was started in the Legislature to reorganize the Supreme Court, a majority of whom were Whigs. The Democrats were not unanimous in favor of the measure, but after a bitter struggle it was adopted, receiving a bare majority of one in the House. Under this act five additional judges were elected, viz: Thomas Ford, Sidney Breese, Walter B. Scates, Samuel H. Treat and Stephen A. Douglas all Democrats. Mr. Ford, one of the new Judges, and afterward Governor, has characterized this step as "a confessedly violent and somewhat revolutionary measure, which could never have succeeded except in times of great party excitement."

The great Whig mass-meeting at Springfield, in June, 1840, was an incident of the political campaign of that year. No such popular assemblage had ever been seen in the State before. It is estimated that 20,000 people—nearly five per cent. of the entire population of the State—were present, including a large delegation from Chicago who marched overland, under command of the late Maj.-Gen. David Hunter, beating with them many devices so popular in that memorable campaign.

Judge Thomas Ford became the Democratic candidate for Governor in 1842, taking the place on the ticket of Col. A. W. Snyder, who had died after nomination. Ford was elected by more than 8,000 majority over ex-Governor Duncan, the Whig candidate. John Moore, of McLean County (who had been a member of the Legislature for several terms and was afterward State Treasurer), was elected Lieutenant-Governor. Ford was a native of Uniontown, Pennsylvania, where he was born in 1800; had been twice appointed State's attorney and four times elected Judge, and was at the time a member of the Supreme Court. He owed much of his success in life to his half-brother, George Forquer, who had beld the office of Secretary of State, and had been an unsuccessful candidate for Congressional honors.

The failure of the State and the Shawneetown banks, near the close of Carlin's administration, had produced a condition of business depression that was felt all over the State. At the beginning of Ford's administration, the State debt was estimated at \$15,657,950-within about one million of the highest point it ever reached—while the total population was a little over half a million. In addition to these drawbacks, the Mormon question became a source of embarrassment. This people, who, after having been driven from Missouri, settled at Nauvoo, in Hancock County; they increased rapidly in numbers, and by the arrogant course of their leaders and their odious doctrines-especially with reference to "celestial marriage," and their assumptions of authority-aroused the bitter hostility of neighboring communities not of their faith. The popular indignation became greatly intensified by the course of unscrupulous politicians and the granting to the Mormons by the Legislature of certain charters and special privileges. Various charges were made against the obnoxious sect, including rioting, kidnapping, robbery, counterfeiting, etc., and the Governor called out the militia of the neighboring counties to preserve the peace. Joseph Smith-the fourder of the sect-with his brother Hyrum and three others, were induced to surrender to the authorities at Carthage, on the

twenty-ti persons. were three the build banded a the priso disguised those set Smiths w was woun were acqu which Go with conte In the fal the follow John J. F. called on order, whi which res the refuge arriving a body enter and susten mons duri and often of affairs for dishone the name of Thou directions a successfi vailed at th his own pa

The histor

e for

. W.

1 by

Vhig

en a

ward

vas a

Soo;

ected

ourt.

eorge

had

near

lon of

1e be-

ted at

int it

nalf a

estion

r hav-

ncock

ogant

cially

ons of

muni-

reatly

d the

arters

ist the

unter-

neigh-

foun-

were

b11 the

twenty-third of June, 1844, under promise of protection of their persons. Then the charge was changed to treason and they were thrown into jail, a guard of eight men being placed about the building. A considerable portion of the militia had disbanded and returned home, while others were openly hostile to the prisouers. On June 27th a band of one hundred and fifty disguised men attacked the jail, finding little opposition among those set to guard it. In the assault which followed, both of the Smiths were killed, while John Taylor, another of the prisoners, was wounded. The trial of the murderers was a farce and they were acquitted. A state of virtual war continued for a year, in which Governor Ford's authority was openly defied or treated with contempt by those he had called upon to preserve the peace. In the fall of 1845 the Mormons agreed to leave the State, and the following spring the pilgrimage to Salt Lake began. Gen. John J. Hardin, who afterward fell at Buena Vista, was twice called on by Governor Ford to head parties of militia to restore order, while Gen. Mason Brayman conducted the negotiations which resulted in the promise of removal. The great body of the refugees spent the following winter at Council Bluffs, Iowa, arriving at Salt Lake in June following. Another considerable body entered the service of the Goverment to obtain safe conduct and sustenance across the plains. While the conduct of the Mormons during their stay at Nauvoo was no doubt very irritating and often lawless, it is equally true that the disordered condition of affairs was taken advantage of by unscrupulous demagogues for dishonest purposes, and this episode has left a stigma upon the name of more than one over-zealous anti-Mormon hero.

Though Governor Ford's integrity and ability in certain directions have not been questioned, his administration was not a successful one, largely on account of the conditions which prevailed at the time and the embarrassments which he met from his own party. He died at Peoria, November 3, 1850, in poverty. The history of the State which he wrote in the latter years of his life, is regarded as invaluable, and will be more highly appreciated as we recede from the period in which he lived.

A still more tragic chapter opened during the last year of Ford's administration, in the beginning of the war with Mexico. Three regiments of twelve months' volunteers, called for by the General Government from the State of Illinois, were furnished with alacrity and many more men offered their services than could be accepted. The names of their respective commanders-Cols. John J. Hardin, William H. Bissell and Ferris Foreman -have been accorded a high place in the annals of the State ard the Nation. Hardin was of an honorable Kentucky family; he had achieved distinction at the bar and served in the State Legislature and in Congress, and his death on the battle-field of Buena Vista was universally deplored. Bissell afterward served with distinction in Congress and was the first Republican Governor of Illinois, elected in 1856. Edward D. Baker, then a Whig member of Congress, received authority to raise an additional regiment, and laid the foundation of a reputation as broad as the Nation. Two other regiments were raised in the State "for the war" during the next year, led respectively by Col. Edward W. B. Newby and James Collins, beside four independent companies of mounted volunteers. The whole number of volunteers furnished by Illinois in this conflict was 6,123, of whom 86 were killed, 12 died of wounds, and 160 were wounded. Their loss in killed was greater than that of any other State, and the number of wounded only exceeded by those from South Carolina and Pennsylvania. Among other Illinoisans who participated in this struggle, were Thomas L. Harris, William A. Richardson, J. L. D. Morrison, Murray F. Tuley and Charles C. P. Holden, while still others, either in the ranks or in subordinate positions, received the "baptism of fire" which prepared them to win distinction as commanders of corps, divisions, brigades and regiments during the War of the Rebellion, including such names as John A. Logan, Richard J. Oglesby, Benjamin M. Prentiss, James D. Morgan, W. H. L. Wallace (who fell at Pittsburgh

Landing Ross, Isl Isaac C. W. R. M Exc and acts especially Massac ( which be French w 58,700 to and 5,112 date. Th the nomin same elect ing Peter who was t lature whi United Sta

Gover August 2, in Crawfor Eleventh ( Palestine. pression ca and for som The old C influence, c as 1842, the stitution ha the narrow adopted a rit was apprvote of 81,3

## ILLINOIS-FROM EDWARDS TO FRENCH.


Landing), Stephen G. Hicks, Michael K. Lawler, Leonard F. Ross, Isham N. Haynie, T. Lyle Dickey, Dudley Wickersham, Isaac C. Pugh, Thomas H. Flynn, J. P. Post, Nathaniel Niles, W. R. Morrison, and others.

Except for the Mexican War, which was still in progress, and acts of mob violence in certain portions of the State especially by a band of self-styled "regulators" in Pope and Massac Counties—the administration of Augustus C. French, which began with the close of the year 1846, was a quiet one. French was elected at the previous August election by a vote of 58,700 to 36,775 for Thomas M. Kilpatrick, the Whig candidate, and 5,112 for Richard Eels, the Free-Soil (or Abolition) candidate. The Whigs held their first State Convention this year for the nomination of a State ticket, meeting at Peoria. At the same election Abraham Lincoln was elected to Congress, defeating Peter Cartwright, the famous pioneer Methodist preacher, who was the Democratic candidate. At the session of the Legislature which followed, Stephen A. Douglas was elected to the United States Senate as successor to James Semple.


Governor French was a native of New Hampshire, born August 2, 1808; he had practiced his profession as a lawyer in Crawford County, had been a member of the Tenth and Eleventh General Assemblies and Receiver of the land office at Palestine. The State had now begun to recover from the depression caused by the reverses of 1837 and subsequent years, and for some time its growth in population had been satisfactory. The old Constitution, however, had been felt to be a hampering influence, especially in dealing with the State debt, and, as early as 1842, the question of a State Convention to frame a new Constitution had been submitted to popular vote, but was defeated by the narrow margin of 1,039 votes. The Legislature of 1844–5 adopted a resolution for resubmission, and at the election of 1846 it was approved by the people by a majority of 35,326 in a total vote of 81,352. The State then contained 99 counties with an


y ap-

ar of exico. y the ished than erseman e ard y; he Legis-Buena th disnor of meml regihe Naor the rd W. panies s furwere oss in umber h and ted in rdson, olden, tions, 11 disregilames ntiss, ourgh aggregate population of 662,150. The assessed valuation of property one year later was \$92,206,493, while the State debt was \$16,661,795—or more than 18 per cent. of the entire assessed value of the property of the State.



ion of e debt re as-

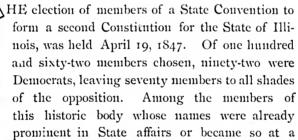




## CHAPTER IX.

## ADMINISTRATIONS OF FRENCH AND MATTESON.

STATE CONSTITUTIONAL CONVENTION OF 1847 — FEATURES OF THE NEW CONSTITUTION — GOVERNOR FRENCH'S SECOND TERM — ILLINOIS CENTRAL RAILROAD — MATTESON'S ADMINISTRATION — ORGANIZATION OF THE RE-PUBLICAN PARTY—LINCOLN-DOUGLAS DEBATE.



still later date, were Archibald Williams, of Adams County; Michael G. Dale, of Bond; Daniel H. Whitney, of Boone; James W. Singleton, of Brown; Henry E. Dummer, of Cass; Uri Manly, of Clark; Benjamin Bond, of Clinton; Thomas A. Marshall, of Coles; Francis C. Sherman, Reuben E. Heacock and David L. Gregg, of Cook; Hezekiah M. Wead, of Fulton; Linus E. Worcester and D. M. Woodson, of Greene; George W. Armstrong, of LaSalle; Thomas C. Sharpe, of Hancock; Jesse O. Norton, of Will; Alex. M. Jenkins, of Jackson; Zadok Casey and Walter B. Scates, of Jefferson; Thompson Campbell, of Jo Daviess; James Knox, of Knox; John Dement, of Lee; David Davis, of McLean; John M. Palmer, of Macoupin; Stephen A. Hurlbut, of Boone; Cyrus Edwards, Edward M. West and Illinois.

George T. Brown, of Madison; Anthony Thornton, of Shelby; Newton Cloud, Samuel D. Lockwood and William Thomas, of Morgan; John D. Whiteside, of Monroe; Daniel J. Pinckney, of Ogle; Lincoln B. Knowlton and Onslow Peters, of Peoria; William R. Archer and William A. Grimshaw, of Pike; Richard B. Servant, of Randolph; Alfred Kitchell, of Richland; James H. Matheny, N. W. Edwards and Stephen T. Logan, of Sangamon; N. M. Knapp, of Scott; William W. Roman and William C. Kinney, of St. Clair; Abner C. Harding, of Warren; S. Snowden Hayes, of White; Selden M. Church, of Winnebago, and Willis Allen, of Franklin. Of these, eight-Campbell, Hurlbut, Norton, Knox, Harding, Singleton, Thornton and Allen-were afterward members of Congress; Wead, Woodson and Davis, Circuit Judges (the last being still later a Justice of the Supreme Court and United States Senator), while John M. Palmer became Governor and David L. Gregg became Secretary of State, and Mirister to the Sandwich Islands. Others were afterward prominent members of the General Assembly, or otherwise exerted an influence in shaping the destinies of the State.\*

The Convention assembled at Springfield, June 7, 1847; it was organized by the election of Newton Cloud, Permanent President, and concluded its labors after a session of nearly three months, adjourning August 31st. The Constitution was submitted to a vote of the people, March 6, 1848, and was ratified by 59,887 votes in its favor to 15,859 against. A special article prohibiting free persons of color from settling in the State was adopted by 49,060 votes for, to 20,883 against it; and another, providing for a two-mill tax, by 41,017 for, to 30,586 against. The Constitution went into effect April 1, 1848.

The provision imposing a special two-mill tax, to be applied to the payment of the State indebtedness, was the means of restoring the State credit, while that prohibiting the immigration of free persons of color, though in accordance with the spirit of

the time pudiated demand lowing t. radical p afterward abuses. nial sess the per a of State e as an ab preme Co Auditor, caeh. Ai the right many um as "inhal the electio vote; prol of \$50,000 credit of t tion; fixin the first M the first N old Constit fixed at fo made two y immediate Assembly v in the Hou the populat As 'the

form then 1

reference to

Governor, o

<sup>\*</sup>A reunion of the survivors of this body was held at Springfield, January 3, 1884, which was attended by twenty-two of the thirty-one members, then understood to be living.

### ILLINOIS - FRENCH AND MATTESON.

by; s, of ney, oria: hard unes ngaliam 1; S. bago, obell, d Aln and f the . Paliry of afterrwise


47; it Presithree subied by irticle ie was r, pro-The


> of reration irit of 3, 1584. d to be

the times, brought upon the State much opprobrium and was repudiated with emphasis during the War of the Rebellion. The demand for retienchment, caused by the financial depression following the wild legislation of 1837, led to the adoption of many radical provisions in the new Constitution, some of which were afterward found to be serious errors opening the way for grave abuses. Among these were the practical limitations of the biennial sessions of the General Assembly to forty-two days, while the ber diem of members was fixed at two dollars. The salaries of State officers were also fixed at what would now be recognized as an absurdly low figure, that of Governor being \$1,500; Supreme Court Judges, \$1,200 each; Circuit Judges, \$1,000; State Auditor, \$1,000; Secretary of State, and State Treasurer, \$500 each. Among less objectionable provisions were those restricting the right of suffrage to white male citizens, which excluded many unnaturalized foreigners who had exercised the privilege as "inhabitants" under the Constitution of 1818; providing for the election of all State, judicial and county officers by popular vote; prohibiting the State from incurring indebtedness in excess of \$50,000 without a special vote of the people, or granting the credit of the State in aid of any individual association or corporation; fixing the date of the State election on the Tuesday after the first Monday in November in every fourth year, instead of the first Monday in August, as had been the rule under the old Constitution. The tenure of office of all State officers was fixed at four years except that of State Treasurer, which was made two years, and the Governor only was made ineligible to immediate re-election. The number of members of the General Assembly was fixed at twenty-five in the Senate and seventy-five in the House, subject to a certain specified ratio of increase when the population should exceed 1,000,000.

As 'the Constitution of 1818 had been modeled upon the form then most popula.' in the Southern States—especially with reference to the large number of officers made appointive by the Governor, or elective by the Legislature—so the new Constitution was, in some of its features, more in sympathy with those of other Northern States, and indicated the growing influence of New England sentiment. This was especially the case with reference to the section providing for a system of township organization in the several counties of the State at the pleasure of a majority of the voters of each county.

Besides the election for the ratification of the State Constitution, three other State elections were held in 1848, viz: (1) for the election of State officers in August; (2) an election of Judges in September, and (3) the Presidential election in No-At the first of these, Governor French, whose first vember. term had been cut short two years by the adoption of 'he new Constitution, was re-elected for a second term, practically without opposition, the vote against him being divided between Pierre Menard and Dr. C. V. Dyer. French thus became his own successor, being the first Illinois Governor to be re-elected, and, though two years of his first term had been cut off by the adoption of the Constitution, he served in the gubernatorial office six years. The other State officers elected, were William McMurtry, of Knox, Lieutenant-Governor; Horace S. Cooley, of Adams, Secretary of State; Thomas H. Campbell, of Randolph, Auditor, and Milton Carpenter, of Hamilton, State Treasurer-all Democrats, and all but McMurtry being their own successors. At the Presidential election in November, the electoral vote was given to Lewis Cass, the Democratic candidate, who received 56. 300 votes, to 53,047 for Taylor, the Whig candidate, and 15,774 for Martin Van Buren, the candidate of the Free Democracy or Free-Soil party. Thus, for the first time in the history of the State after 1824, the Democratic candidate for President failed to receive an absolute majority of the popular vote, being in a minority of 12,521, while having a plurality over the Whig candidate of 3,253. The only noteworthy results in the election of Congressmen this year, was the election of Col. E. D. Baber (Whig), from the Galena District, and Maj. Themas L. Harris (Democrat), from the Springfield District. Both Baker and





## ILLINOIS - FRENCH AND MATTESON.

Harris had been soldiers in the Mexican War, which probably accounted for their election in Districts usually opposed to them politically. The other five Congressmen elected from the State at the same time—including John Wentworth, then chosen for a fourth term from the Chicago District—were Democrats. The Judges elected to the Supreme Bench were Lyman Trumbull, from the Southern Division; Samuel H. Treat, from the Central, and John Dean Caton, from the Northern—all Democrats.

A leading event of this session was the election of a United Sta. Senator in place of Sidney Breese. Gen. James Shields, who had been severely wounded on the battle-field of Cerro Gordo; Sidney Breese, who had been United States Senator for six years, and John A. McClernand, then a member of Congress, were arrayed against each other before the Democratic caucus. After a bitter contest, Shields was declared the choice of his party and was finally elected. He did not immediately obtain his seat, however. On presentation of his credentials, after a heated controversy in Congress and out of it, in which he injudiciously assailed his predecessor in very intemperate language, he was declared ineligible on the ground that, being of foreign birth, the nine years of citizenship required by the Constitution after natural sector had not elapsed previous to his election. In October followi : the Legislature was called together in special session, and, Shields' disability having now been removed by the erpiration of the Constitutional period, he was re-elected, though not without a renewal of the bitter contest of the regular session.

Another noteworthy event of this special session was the adoption of a joint resolution favoring the principles of the "Wilmot Proviso." Although this was repealed at the next regular session on the ground that the points at issue had been settled in the Compromise Measures of 1850, it indicated the drift of sentiment in Illinois toward opposition to the spread of the institution of  $\varepsilon^{1}$ avery, and this was still more strongly emphasized by the election of Abraham Lincoln in 1860.

Two important measures which passed the General Assembly at the session of 1851, were the Free-Banking Law," and the act incorporating the Illinois Central Railroad Company. The credit of first suggesting this great thoroughfare has been awarded to William Smith Waite, a citizen of Bond County, Illinois, as early as 1835.<sup>+</sup> The first step toward legislation in Congress on this subject was taken in the introduction by Senator Breese of a bill in March, 1843,1 but it was not until 1850 that the measure took the form of a direct grant of lands to the State, finally passing the Senate in May and the House in September following. The act ceded to the State of Illinois, for the purpose of aiding in the construction of a line of railroad, from the junction of the Ohio and Mississippi, with branches to Chicago and Dubuque, Iowa, respectively, alternate sections of land on each side of said railroad, aggregating 2,595,000 acres, the length of the road and branches exceeding seven hundred miles. An Act incorporating the Illinois Central Railroad Company passed the State Legislature in February, 1851. The company was thereupon promptly organized with a number of New York capitalists at its head, including Robert Schuvler, George Griswold and Gouverneur Morris, and the grant was placed in the hands of trustees to be used for the purpose designated. under the pledge of the Company to build the road by July 4 1854, and to pay seven per cent. of its gross earnings into the State Treasury perpetually. A large proportion of the line was constructed through sections of country either sparsely settled or wholly unpopulated, but which have since become among the

<sup>†</sup>W. K. Ackerman, a former President of the Illinois Central Railroad Company, <sup>in</sup> his "Historical Sketch" in reference to that enterprise, claims this honor for Lieut.-Gov. Alexander M. Jenkins, in the Senate in 1332. Jenkins was elected Lieutenant-Governor the same year, serving until the close of 1334.

<sup>t</sup>A special charter for such a road had passed the Illinois Legislature in 1834. – Ackerman.

richest a already r of the S scheme of On 1 was appor later beca non. In vention f Joel November Edwin B Free-Soil. Kærner, State; TI urer. Tl James L. Francis A bers of th from Jack States Di now coun Commissi sentative Governor, gress, was The Matteson' \$7,259,822 new and was reduc

\*For a d Vol. II, pp. 5 †Webb w *Courier and* 

Lincoln.

<sup>\*</sup>Though imperfect in some of its details, the provisions of this law for the protection of circulation proved effective up to the time of the Rebellion. By 1860 one humdred and ten banks had been established under it with an aggregate circulation of \$220,964. In November, 1862, only twenty-two remained solvent, while ninety-three had suspended or gone out of business. The banks in liquidation paid on their circulation all the way from part to as little as forty-nine cents on the dollar, the average being about sixty, involving a loss of nearly \$4,000,000.—*Moses' Hislory of Illinois*.

richest and most populous portions of the State. The fund already received by the State from the road exceeds the amount of the State debt incurred under the internal improvement scheme of 1837.\*

On his retirement from the governorship, Governor French was appointed one of the State Bank Commissioners, and still later became a professor of law in McKendree College, at Lebanon. In 1862 he served as a member of the Constitutional Convention from St. Clair, and died at Lebanon, September 4, 1864.

Joel A. Matteson (Democrat) was elected Governor at the November election, in 1852, receiving 80,645 votes to 64,405 for Edwin B. Webb, Whig, and 8,809 for Dexter A. Knowlton, Free-Soil. The other State officers elected, were Gustavus Kærner, Lieutenant-Governor; Alexander Starne, Secretary of State; Thomas H. Campbell, Auditor; and John Moore, Treasurer. The Whig candidates for these offices, respectively were James L. D. Morrison, Buckner S. Morris, Charles A. Betts and Francis Arenz. John A. Logan appeared among the new members of the House chosen at this election as a Representative from Jackson County; while Henry W. Blodgett, since United States District Judge for the Northern District of Illinois, and now counsel of the American Arbitrators of the Behring Sea Commission, was the only Free-Soil member, being the Representative from Lake County. John Reynolds, who had been Governor, a Justice of the Supreme Court and Member of Congress, was a member of the House and was elected Speaker.

The State debt reached its maximum at the beginning of Matteson's administration, amounting to \$16,724,177, of which \$7,259,822 was canal debt. The State had now entered upon a new and prosperous period, and in the next four years the debt was reduced by the sum of \$4,564,840, leaving the amount out-

eral Asw,\* and mpany, as been County, ation in y Senatil 1850 ands to ouse in nois, for railroad, inches to tions of o acres, hundred ad Com-. The mber of chuyler, is placed ignated. July 4 into the line was , settled iong the the protec-

one hun-

ion of \$12. y-three had circulation

eing about

ompany, in Lient.-Gov. nt-Governor

34.-Acker

<sup>\*</sup>For a detailed history of this great enterprise see ''Moses' History of Illinois,'' Vol. II, pp. 572–580.

tWebb was a brother of James Watson Webb, for many years editor of the New York Courier and Enquirer, and afterward Minister to Brazil by appointment of President Lincoln.

standing, January 1, 1857, \$12,834,144. The three State institutions at Jacksonville—the Asylums for the Deaf and Dumb, the Blind, and Insane—had been in successful operation several years, but now internal dissensions and assatisfaction with their management seriously interfered with their prosperity and finally led to revolutions which, for a time, impaired their usefulness.

During Matteson's administration a period of political excitement began, caused by the introduction in the United States Senate, in January, 1854, by Senator Douglas, of Illinois, of the bill for the repeal of the Missouri Compromise-otherwise known as the Kansas-Nebraska bill. Although this belongs rather to National history, the prominent part played in it by an Illinois statesman who had won applause three or four years before by the service he had performed in securing the passage of the Illinois Central Railroad grant, and the effect which his course had in revolutionizing the politics of the State, justifies reference to it here. After a debate, almost unprecedented in bitterness, it became a law, May 30, 1854. The agitation in Ill nois was intense. At Chicago, Douglas was practically denied a hearing. Going to Springfield, where the State Fair was in progress during the first week of October, 1854, he made a speech in the State Capitol in his defense. This was replied to by Abraham Lincoln, then a private citizen, to whom Douglas made a rejoinder. Speeches were also made in criticism of Douglas' position by Judges Breese and Trumbull (both of whom had been prominent Democrats) and other Democratic leaders were understood to be ready to assail the champion of the Kansas-Nebraska bill, though they afterward thought better of it and became supporters of the measure. The first State Convention of opponents of the Nebraska Bill was held at the same time, but the attendance was small and the attempt to effect a permanent organization was not successful. At the session of the Nineteenth General Assembly, which met in January following, Lyman Trumbull was chosen the first Republican

United S whose te tenth bai Matteson every pr of an elec ity of th saw that their vot should so

Ont vention which pr tion to th ization. adoption authors o institutio held at ] Committe conventio accepted a was held ticket was participat Browning Isaac N. Abraham of the del Philadelp nominatio Francis A by John V Secretary

Miller, fo

## ILLINOIS - FRENCH AND MATTESON.

ısti-

mb,

eral

heir

and

11SC-

ex-

ates:

i, of

wise

ongs

y an

s be-

re of

liis

tifies

d in

n in

v de-

was

ide a

ed to

iglas

ın of

h of

eratic

or of

better

State

t the

pt to

e ses-

nuary olican United States Senator from Illinois, in place of General Shields, whose term was about to expire. Trumbull was elected on the tenth ballot, receiving fifty-one votes to forty-seven for Governor Matteson, though Lincoln had led on the Republican side at every previous ballot, and on the first had come within six votes of an election. Although he was then the choice of a large majority of the opposition to the Democratic candidate, when Lincoln saw that the original supporters of Trumbull would not cast their votes for himself, he generously insisted that his friends should support his rival, thus determining the result.


On the twenty-second of February, 1856, occurred the convention of Anti-Nebraska (Republican) editors at Decatur, which prove'l the first effective step in consolidating the opposition to the Kansas-Nebraska Bill into a compact political organization. The main business of this convention consisted in the adoption of a series of resolutions defining the position of their authors on National questions-especially with reference to the institution of slavery-and appointing a State Convention to be held at Bloomington, May 29th, following. A State Central Committee to represent the new party was also appointed at this convention. With two or three exceptions the Committeemen accepted and joined in the call for the State Convention, which was held at the time designated, when the first Republican State ticket was put in the field. Among the distinguished men who participated in this Convention were Abraham Lincoln, O. H. Browning, Richard Yates, Owen Lovejoy, John M. Palier, Isaac N. Arnold and John Wentworth. Palmer presided, while Abraham Lincoln, who was one of the chief speakers, was one of the delegates appointed to the National Convention, held at Philadelphia on the seventeenth of June. The candidates put in nomination for State offices were: William H. Bissell, for Governor; Francis A. Hoffman, for Lieutenant-Governor (afterward replaced by John Wood on account of ineligibility); Ozias M. Hatch, for Secretary of State; Jesse K. Dubois, for Auditor; James H. Miller, for State Treasurer, and William H. Powell for Superin-

## THE WHITE CITY-ILLINOIS.

tendent of Public Instruction. The Democratic ticket was composed of William A. Richardson, for Governor; R. J. Hamilton, Lieutenant-Governor; W. H. Snyder, Secretary of State; S. K. Casey, Auditor; John Moore, Treasurer, and J. H. St. Matthew, Superintendent of Public Instruction. The American organization also nominated a ticket headed by Buckner S. Morris for Governor. Although the Democrats carried the State for Buchanan, their candidate for President, by a plurality of 9,159, the entire Republican State ticket was elected by pluralities ranging from 3,031 to 20,213—the latter being the majority for Miller, candidate for State Treasurer, whose name was on both the Republican and American tickets.



omton, K. iew, iiza-for Bu-1 59, ities <sup>-</sup> for both ALCON . ABRAHAM LINCOLN. 5 6



## CHAPTER X.

## ILLINOIS UNDER REPUBLICAN RULE.

THE ADMINISTRATION OF GOVERNOR BISSELL—PERSONAL SKETCH —GOV. JOHN WOOD — CAMPAIGN OF 1860 — LINCOLN AND YATES — THE REBELLION — ILLINOIS IN THE GREAT STRUGGLE—PEACE MEETINGS IN 1863—CAMP DOUG-LAS CONSPIRACY — CAMPAIGN OF 1864 — AS-SASSINATION OF LINCOLN — THE LOYAL WOMEN OF ILLINOIS — OGLESBY'S ADMINISTRATION.

> ITH the inauguration of Governor Bissell, the Republican party cntered upon the control of the State Government, which was maintained without interruption until the close of the administration of Governor Fifer, in January, 1893—a period of thirty-six years. On account of physical disability Bissell's inanguration took place in the executive mansion,

January 12, 1857. He was immediately made the object of virulent personal attack in the Honse, being charged with perju. y in taking the oath of office in face of the fact that, while a member of Congress, he had accepted a challenge to fight a duel with Jefferson Davis. To this, the reply was made that the offense charged took place outside of the State and beyond the legal jurisdiction of the Constitution of Illinois.

While the State continued to prosper under Bissell's administration, the most important events of this period related rather illinois. <sup>93</sup> to general than to State policy. One of these was the delivery by Abraham Lincoln, in the Hall of Representatives, on the evening of June 17, 1858, of the celebrated speech in which he announced the doctrine that "a honse divided against itself cannot stand." This was followed during the next few months by the series of memorable debates between those two great champions of their respective parties—Lincoln and Douglas—which attracted the attention of the whole land. The result was the re-election of Douglas to the United States Senate for a third term, but it also made Abraham Lincoln President of the United States.

About the middle of Bissell's term (February, 1859), came the discovery of what has since been known as the eelebrated "Canal Scrip Fraud." This consisted in the fraudulent funding in State bonds of a large amount of State scrip, which had been issued for temporary purposes during the construction of the Illinois and Michigan Canal, but which had been subsequently redeemed. A legislative investigation proved the amount illegally funded to have been \$223,182, and that the bulk of the bonds issued therefor—so far as they could be traced—had been delivered to ex-Gov. Joel A. Matteson. For this amount, with accrued interest, he gave to the State an indemnity bond, secured by real estate mortgages, from which the State eventually realized \$238,000 out of \$255,000, then due. Further investigation proved additional frauds of like character, aggregating \$165,346, which the State never recovered. An attempt was made to prosecute Matteson criminally in the Sangamon County Circuit Court, but the grand jury failed, by a close vote, to find an indictment against him. He died in Chicago, January 31, 1873.

At the time of his election to the Governorship, Bissell was already a conspicuous figure in National and State politics. A native of New York, on coming to Illinois he began the practice of his profession as a physician in Monroe County, but afterward adopted the profession of law and entered the Legislature. As Colonel of the Second Regiment of Illinois Volunteers during the Mer tle of 1 terms i cepting Democra Washbu colleagu his nom his spin enter act 1860, ha term. 1 Springfic Lieu

pired term He came city of Q where he spirited gressive p eral for th Rebellion sent to th regiment vice at Me The

citement t became, in the succes State in w Republica nominatio Francis A Secretary ior Treasu

### ILLINOIS-UNDER REPUBLICAN RULE.

ery the he eans by annhich the hird ited

came rated iding been f the ently t illeof the been with cured nlized roved which secute rt, but tment

ll was s. A actice rward . As uring the Mexican War, he showed himself a brave soldier at the battle of Buena Vista and elsewhere, and afterward served three terms in Congress, during which he proved his courage by accepting a challenge to a duel from Jefferson Davis. Although a Democrat, he had also taken a leading part in conjunction with Washburne, Wentworth, Norton, Knox and Yates, his Illinois colleagues, in opposition to the Nebraska Bill. At the time of his nomination he was an invalid, having received an injury to his spine from which he never recovered, and was not able to enter actively into the campaign. He died in office, March 18, 1860, having barely entered upon the fourth year of his official term. His remains lie buried in Oak Ridge Centery, at Springfield, where a monument has been erected to his memory.

Lieut.-Gov. John Wood, who succeeded to Bissell's unexpired term, was a native of New York, born December 20, 1798. He came to Illinois in 1819, and was one of the founders of the city of Quincy, where he built the first log-cabin in 1822, and where he died June 11, 1880. He was a large-hearted, publicspirited man—an excellent specimen of the enterprising, progressive pioneer. He served the State as Quartermaster-General for the first two years after the opening of the War of the Rebellion, and assisted in equipping all the earlier regiments sent to the field. Although advanced in years, he then raised a regiment of one-hundred-day men with which he saw some service at Memphis.

The political campaign of 1860 was one of unparalleled excitement throughout the nation, but especially in Illinois, which became, in a certain sense, the chief battle-ground, furnishing the successful candidate for the Presidency, as well as being the State in which the convention which nominated him met. The Republican State Convention, held at Decatur, May 9, put in nomination Richard Yates, of Morgan County, for Governor; Francis A. Hoffman for Lieutenant-Governor, O. M. Hatch for Secretary of State, Jesse K. Dubois, for Auditor, William Butler, for Treasurer, and Newton Bateman for Superintendent of Public

#### THE WHITE CITY-ILLINOIS.


Instruction. If this campaign was memorable for its excitement, it was also memorable for the large number of National and State tickets in the field. The National Republican Convention assembled at Chicago, May 16, and, on the third ballot, Abraham Lincoln was nominated for President amid a whirlwind of enthusiasm unsurpassed in the history of National Conventions, of which so many have been held in the "convention city" of the Northwest. The campaign was what might have been expected from such a beginning. Lincoln, though receiving considerably less than one-half the popular vote, had a plucality over his highest competitor of nearly half a million votes, and a majority in the electoral colleges of 57. In the State he received 172,161 votes to 160,215 for Douglas, his leading competitor. The vote for Governor stood: Yates (Republican) 172,196; Allen (Douglas-Democrat) 159,253; Hope (Breekinridge Democrat) 2,049; Stuart (American) 1,626.


Among the prominent men of different parties who appeared for the first time in the General Assembly chosen at this time, were William B. Ogden, Richard J. Oglesby, A. W. Mack, Washington Bushnell, William Jayne, and Henry E. Dummer, of the Senate, and William R. Archer, J. Russell Jones, Robert H. McClellan, J. Young Scammon, William H. Brown, Lawrence Weldon, R. B. Latham, N. M. Broadwell, A. G. Burr, and John Scholfield, in the Honse. Shelby M. Cullom, who had entered the Legislature at the previous session, was re-elected to this and was chosen Speaker of the House over the late J. W. Singleton. Lyman Trumbull was re-elected to the United States Seuate by the votes of the Republicans over Samuel S. Marshall, the Democratic candidate.

Almost simultaneously with the accession of the new State Government, and before the inauguration of the President at Washington, began that series of startling events which ultimately culminated in the attempted secession of eleven States of the Union—the first acts in the great drama of war which occupied the attention of the world for the next four years. On

itenal onlot, .irlonal cenght t reid a lion the eadpubreck-

ared lack, mer, obert ence John tered this ngle-Senshall, State nt at ulti-States which Ou





January 14, 1861, the new State administration was inaugurated; on February 2, Commissioners to the futile Peace Convention held at Washington, were appointed from Illinois, consisting of Stephen T. Logan, John M. Palmer, ex-Gov. John Wood, B. C. Cook and T. J. Turner; and on February 11th, Abraham Lincoln took leave of his friends and neighbors at Springfield on his departure for Washington, in that simple, touching speech which has taken a place beside his inaugural addresses and his Gettysburg speech, as an American classic. The events which followed; the firing on Fort Sumter on the 12th of April and its surrender; the call for 75,000 troops and the excitement which prevailed all over the country, are matters of National history. Illinoisans responded with promptness and enthusiasm to the call for six regiments of State militia for three months' service, and one week later (April 21) Gen. R. K. Swift, of Chicago, at the head of seven companies, numbering 595 men, was en route for Cairo to execute the order of the Secretary of War for the occupation of that place. The offer of military organizations proceeded rapidly, and by the 18th of April, fifty companies had been tendered, while the public-spirited and patriotic bankers of the principal cities were offering to supply the State with money to arm and equip the hastily organized troops. Following in order the six regiments which Illinois had sent to the Mexican War, those called out for the three months' service in 1861 were numbered consecutively from seven to twelve, and were commanded by the following officers, respectively: Cols. John Cook, Richard J. Oglesby, Eleazer A. Paine, James D. Morgan, W. H. L. Wallace and John McArthur, with Gen. Benjamin M. Prentiss as brigade commander. The rank and file numbered 4,680 men, of whom 2,000, at the end of their term of service, re-enlisted for three years.

Among the many who visited the State Capitol in the early months of the war to offer their services to the Government in suppressing the Rebellion, one of the most modest and unassuming was a gentleman from Galena who brought a letter of intro-

#### THE WHITE CITY-ILLINOIS.

98

duction to Governor Yates from Congressman E. B. Washburne, Though he had been a captain in the regular army and had seen service in the war with Mexico, he set up no pretension on that account, but after days of patient waiting, was given temporary employment as a clerk in the office of the Adjutant-General, Col. T. S. Mather. Finally, an emergency having arisen requiring the services of an officer of military experience as commandant at Camp Vates (a camp of rendezvous and instruction near Springfield), he was assigned to the place, rather as an experiment and from necessity than from conviction of any peculiar fitness for the position. Having acquitted himself creditably here, he was assigned, a few weeks later, to the command of a regiment (the Twenty-first Illinois Volunteers) which, from previous bad management, had manifested a mutinous tendency. And thus Ulysses S. Grant, the most successful leader of the war, the organizer of final victory over the Rebellion, the Lientenant-General of the armies of the Union and twice elected President of the United States, started upon that career which won for him the plaudits of the Nation and the title of the grandest soldier of his time.

The responses of Illinois, under the leadership of its patriotic "War Governor," Richard Yates, to the repeated calls for volunteers through the four years of war, were cheerful and prompt. Illinois troops took part in nearly every important battle in the Mississippi Valley and in many of those in the East, besides accompanying Sherman in his triumphal "March to the Sea." Illinois blood stained the field at Belmont, at Wilson's Creek, Lexington, Forts Donelson and Henry; at Shiloh, Corinth, Nashville, Stone River and Chicamanga; at Jackson, the Siege of Vicksburg, Allatoona Pass, Kenesaw Mountain, Resaca, Peach Tree Creek and Atlanta, in the South and West; and at Chancellorsville, Antietam, Gettysburg, Petersburg and in the battles of "the Wilderness" in the East. Of all the States of the Union, Illinois alone, up to February 1, 1864, presented the proud record of having answered every call upon her for troops

without State un meet qu to popul District and Kai portion of mental c General consecut seventh) besides n troops, 34,834 (1 4,020 die other cau Lineolu, full Majo John A. 1 Palmer, F A. Smith Brevet N over 120 regimenta appear the D. Willian 27th-all 21st; Col. Hall, of th Holden P John B. W Thomas V the 46th, a

\*According State account, rne. seen

that

rary

eral,

ı re-

com-

ex-

ecul-

ably:

of a

from

ency. f the

Lieu-

lected

which

rrand-

of its

calls

1 and

it bat-

East.

to the

lson's

, Cor-

n, the

esaca.

und at

in the

ites of

ed the

troops

without a draft. The whole number of enlistments from the State under the various calls from 1861 to 1865, were 255,057 to meet quotas aggregating 244,496\*. The ratio of troops furnished to population was 15,1 per cent., which was only exceeded by the District of Columbia (which had a large influx from the States), and Kansas and Nevada, each of which had a much larger proportion of adult male population. The whole number of regimental organizations, according to the returns in the Adjutant-General's office, was 151 regiments of infantry (numbered consecutively from the Sixth to the One Hundred and Fiftyseventh), 17 regiments of cavalry and two regiments of artillery, besides nine independent batteries. The total losses of Illinois troops, officially reported by the War Department, were 34,834 (13.65 per cent.), of which 5,874 were killed in battle, 4,020 died of wounds, 22,786 died of disease, and 2,154 from other causes. Besides the great Commander-in-Chief, Abraham Lincoln, and Lieut.-Gen. U. S. Grant, Illinois furnished eleven full Major-Generals of volunteers, viz.: Generals John Pope, John A. McClernand, S. A. Hurlbut, B. M. Prentiss, John M. Palmer, R. J. Oglesby, John A. Logan, John M. Schofield, Giles A. Smith, Wesley Merritt and Benjamin H. Grierson; twenty Brevet Major-Generals; twenty-four Brigadier-Generals, and over 120 Brevet Brigadier-Generals. Among the long list of regimental officers who fell upon the field or died from wounds appear the names of Col. J. R. Scott, of the 19th; Col. Thomas D. Williams, of the 25th; and Col. F. A. Harrington, of the 27th-all killed at Stone River; Col. J. W. S. Alexander, of the 21st; Col. Daniel Gilmer, of the 38th; Lieut.-Col. Duucan J. Hall, of the 89th; Col. Timothy O'Meara, of the 90th; and Col. Holden Putnam, at Chicamauga and Missionary Ridge; Col. John B. Wyman, of the 13th, at Chickasaw Bayon; Lieut.-Col. Thomas W. Ross, of the 32nd, at Shiloh; Col. John A. Davis, of the 46th, at Hatchie; Col. William A. Dickerman, of the 103d,

\*According to the account of the United States War Department. According to the State account, the quota was 231,488 and the number credited 226,592.

at Resaca; Col. Oscar Harmon at Kenesaw; Col. John A. Bross at Petersburg, besides Col. Mihalotzy, Col. Silas Miller, Lieut. Col. Melanethon Smith, Maj. Zenas Applington, Col. John J. Mudd, Col. Matthew H. Starr, Maj. Wm. H. Medill, Col. Warren Stewart and many more on other battle-fields. It would be a grateful task to here record the names of a host of others, who, after acquitting themselves bravely on the field, survived to enjoy the plaudits of a grateful people, but this would be beyond the design and scope of the present work.

One of the most brilliant exploits of the War was the raid from Memphis to Baton Rouge, Louisiana, in May, 1863, led by Col. B. H. Grierson, of the 6th Illinois Cavalry, in co-operation with the 7th under command of Col. Edward Prince.

An incident of a different character was the calling of a convention to revise the State Constitution, and which met at Springfield, January 7, 1862. A majority of this body was composed of those opposed to the war policy of the Government, and a disposition to interfere with the affairs of the State administration and the General Government was soon manifested, which was resented by the executive and many of the soldiers in the field. The convention adjourned March 24, and its work was submitted to vote of the people, June 17, 1862, when it was rejected by a majority of more than 16,000, not counting the soldiers in the field who were permitted as a matter of policy to vote upon it, but who were practically unanimous in opposition to it.

A few days before this election (June 3, 1862), United States Senator Stephen A. Douglas died, at the Tremont House in Chicago, depriving the Democratic party of the State of its most sagacious and patriotic adviser.

Another political incident of this period grew out of the session of the General Assembly of 1863. This body having been elected on the tide of the political revulsion which followed the issuance of President Lincoln's preliminary Proclamation of Emancipation, was Democratic in both branches. One of its

oss it.-J. arbe ho, enond


raid by tion

of a et at was nent, minsted, rs in work t was the cy to sition

States Chimost

of the aving lowed ion of of its





first acts was the election of William A. Richardson United States Senator, in place of O. H. Browning, who had been appointed by Governor Yates to the vacancy caused by the death of Douglas. This Legislature early showed a tendency to follow in the footsteps of the Constitutional Convention of 1862, by attempting to eripple the State and General Governments in the prosecution of the war. Resolutions on the subject of the war, which the friends of the Union regarded as of a most mischievous character, were introduced and passed in the House, but owing to the death of a member on the majority side, failed to pass the These denounced the suspension of the writ of habeas Senate. corpus; condemned "the attempted enforcement of compensated emancipation" and "the transportation of negroes into the State;" accused the General Government of "Usurpation," of "subverting the Constitution" and attempting to establish a "consolidated military despotism;" charged that the war had been "diverted from its first avowed object to that of subjugation and the abolition of slavery;" declared the belief of the authors that its "further prosecution . . . . . cannot result in the restoration of the Union . . . . unless the President's Emancipation Proclamation be vithdrawn;" appealed to Congress to secure an armistice with the rebel States, and closed by appointing six Commissioners (who were named) to confer with Congress with a view to the holding of a National Convention to adjust the differences between the States. These measures occupied the attention of the Legislature to the exclusion of subjects of State interest, so that little legislation was accomplished-not even the ordinary appropriation bills being passed.

At this juncture, the two Houses having disagreed as to the date of adjournment, Governor Vates exercised the constitutional prerogative of proroguing them, which he did in a message on June 10th, declaring them adjourned to the last day of their constitutional term. The Republicans accepted the result and withdrew, but the Democratic majority in the House and a minority in the Senate continued in session for some days with-

#### THE WHITE CITY-ILLINOIS.

out being able to transact any business except the filing of an empty protest, when they adjourned to the first Monday of January, 1864. The excitement produced by this affair, in the Legislature and throughout the State, was intense, but the action of Governor Yates was sustained by the Supreme Court and the adjourned session was never held. The failure of the Legislature to make provision for the expenses of the State Government and the relief of the soldiers in the field, made it necessary for Governor Yates to accept that aid from the public-spirited bankers and capitalists of the State which was never wauting when needed during this critical period.

Largely attended "peace conventions" were held during this year, at Springfield on the seventeenth of June and at Peoria in September, at which resolutions opposing the "further offensive prosecution of the war" were adopted. An immense Union massmeeting was also held at Springfield on the third of September, which was addressed by leading War-Democrats. An important incident of this meeting was the reading of the letter from President Lincoln to Hon. James C. Conkling, in which he defended his war policy and especially his Emancipation Proclamation in a characteristically logical manner.

The year 1864 was full of exciting political and military events. Among the former was the nomination of Gen. George B. McClellan as the Democratic candidate for President, by a convention held at Chicago, August 29th, on a platform declaring the war a "failure" as an "experiment" for restoring the Union, and demanding a "cessation of hostilities" with a view to a convention for the restoration of peace. Mr. Lincoln had been renominated by the Republicans at Philadelphia, in June previous, with Andrew Johnson for Vice-President. The leaders of the respective State tickets were Gen. Richard J. Oglesby, on the part of the Republicans, for Governor, with William Bross, for Lieutenant-Governor, and James C. Robinson as the Democratic candidate for Governor.

For months rumors had been rife concerning a conspiracy

of rebels fr to release Chicago, an ting over 2 put into eff the activity and seizing military co were tried, calling itse which a n unmbers.

At the colu of 30,7 proportionat electoral vot The Re

the Legisla election of William A. to the seat f position held Kentucky in he had been eral Assemb Congress (1 serving thro State. A st of great per there was no he might no upon him in deeply than public serva strated by t

an

an-

the

ac-

and

egis-

ern-

sary

rited

iting

this.

Sep

prose-

nass-

Sep-

Au

letter

ch lie

rocla-

litary

corge

by a

aring

nion,

a con-

en re-

vious,

he re-

e part

Lieu-

c can-

piracy

103

of rebels from the South and their sympathizers in the North, to release the rebel prisoners confined in Camp Douglas, near Chicago, and at Rock Island, Springfield and Alton—aggregating over 25,000 men. It was charged that the scheme was to be put into effect simultaneously with the November election, but the activity of the military authorities in arresting the leaders and seizing their arms, defeated it. The investigations of a military court before whom a number of the arrested parties were tried, proved the existence of an extensive organization, calling itself "American Knights" or "Sons of Liberty," of which a number of well-known politicians in Illinois were members.

At the November election Illinois gave a majority for Lincolu of 30,756, and for Oglesby, for Governor, of 33,675, with a proportionate majority for the rest of the ticket. Lincoln's electoral vote was 212 to 21 for McClellan.

The Republicans had a decided majority in both branches of the Legislature of 1865, and one of its earliest acts was the election of Governor Vates, United States Senator, in place of William A. Richardson, who had been elected two years before to the seat formerly held by Douglas. This was the last public position held by the popular Illinois "War Governor." Born in Kentucky in 1815 and educated at Illinois College, Jacksonville, he had been three times elected to the lower House of the General Assembly (1842, 1844 and 1848); had served two sessions in Congress (1851 to 1855), and had been elected Governor in 1860, serving through the most critical four years in the history of the State. A splendid specimen of manhood physically, possessed of great personal magnetism, ambitious, eloquent and patriotic, there was no position to which, in the estimation of his friends, he might not fairly aspire. In spite of weaknesses which grew upon him in his later years, but which no man deplored more deeply than himself, during his official term no more popular public servant ever occupied the executive chair-a fact demonstrated by the promptness with which, on retiring from it, he


#### THE WHITE CITY-HLLINOIS.

was elected to the United States Senate. His personal and political integrity was never questioned by his most bitter political opponents, while those who had known him longest and most intimately, trusted him most implicitly. The service which he performed in giving direction to the patriotic sentiment of the State and in marshaling its heroic soldiers for the defense of the Union, can never be overestimated. Retiring from his seat in the Senate in 1871, the next two years were spent as a private citizen at his home at Jacksonville, or in the discharge of some temporary duty for the Government. It was in this latter capacity, as a commissioner for the examination of a railroad, that he visited Arkansas in the fall of 1873. On his return from this mission he died suddenly at Barnum's Hotel in the city of St. Lonis, November 27th.

Governor Oglesby and the other State officers were inangarated January 17th. Entering upon its duties with a Legislature in full sympathy with it, the new administration was confronted by no such difficulties as those with which its predecessor had to contend. Its head, who had been identified with the war from its beginning, was one of the first Illinoisans promoted to the rank of Major-General, was personally popular and enjoyed the confidence and respect of the people of the State. Gov. Allen C. Fuller, who had retired from a position on the circuit bench to accept that of Adjutant-General, which he held during the last three years of the war, was Speaker of the House. This Legislature was the first to ratify the XIIIth Amendment of the National Constitution abolishing slavery, which it did in both Houses, on the evening of February 1, 1865-the same day the resolution had been finally acted on by Congress and received the sanction of the President. The odious "black laws," which had disgraced the State for twelve years, were wiped from the statute-book at this session. The Legislature adjourned after a session of 46 days, leaving a record as creditable in the disposal of business as that of its predecessor had been discreditable.

The war was now rapidly approaching a successful termina-

and olitand vice nent . e nse ı his as a ge of latter road, eturn e city angu-:gislas concessor ie war oted to ijoved v. Aleireuit luring This of the JUSTICE MElville W. FULLER n both ay the eceived which om the after = isposalile. ermina-



### ILLINOIS-UNDER REPUBLICAN RULE.

tion. Lee had surrendered to Grant at Appoinattox, April 9, 1865, and the people were celebrating this event with joyful festivities through all the loyal States, but nowhere with more enthusiasm than in Illinois, the home of the two great leaders-Lincoln and Grant. In the midst of these jubilations came the assassination of President Lincoln by John Wilkes Booth, on the evening of April 14, 1865, in Ford's Theatre, Washington. The appalling news was borne on the wings of the telegraph to every corner of the land, and instantly a nation in rejoicing was changed to a nation in mourning. A pall of gloom hung over every part of the land. Public buildings, business houses and dwellings in every city, village and hamlet throughout the loyal States were draped with the insignia of a universal sorrow. Millions of strong men and tender, patriotic women who had given their husbands, sons and brothers for the defense of the Union, wept as if overtaken by a great personal loss. If the Nation mourned, much more did Illinois, at the taking off of its chief citizen, the grandest character of the age, who had served both State and Nation with such patriotic fidelity, and perished in the very zenith of his fame and in the hour of his country's triumph.

Then came the sorrowful march of the funeral cortege from Washington to Springfield—the most impressive spectacle witnessed since the Day of the Crucifixion. In all this, Illinois bore a conspienous part, as on the fourth day of May, 1865, amid the most solemn ceremonies and in the presence of sorrowing thousauds, she received to her bosom, near his old home at the State Capital, the remains of the Great Liberator.

The part which Illinois played in the great struggle has already been dwelt upon as fully as the scope of this work will permit. It only remains to be said that the patriotic service of the men of the State was grandly supplemented by the equally patriotic service of its women in "Soldiers Aid Societies," "Sisters of the Good Samaritan," "Needle Pickets" and m sanitary organizations for the purpose of contributing to the comfort and health of the soldiers in camp and in hospital, and in giving them

#### THE WHITE CITY-ILLINOIS.

generous receptions on their return to their homes. The work done by these organizations, and by individual nurses in the field, illustrates one of the brightest pages in the history of the war.

The administration of Governor Oglesby was as peaceful as it was prosperous. The chief political events of 1866 were the election of Newton Bateman, State Superintendent of Public Instruction, and Gen. Geo. W. Smith, Treasurer, while Geu. John A. Logan, as Representative from the State-at-large, reentered Congress, from which he had retired in 1861 to enter the Union army. His majority was unprecedented, reaching 55,987. The Legislature of 1867 re-elected Judge Trumbull to the United States Senate for a third term, his chief competitor in the Republican cancus being Gen. John M. Palmer. The XIVth Amendment to the National Constitution, conferring citizenship upon persons of color, was ratified by this Legislature.

The Republican State Convention of 1868, held at Peoria, May 6th, nominated the following ticket: For Governor, John M. Palmer; Lieutenant-Governor, John Dougherty; Secretary of State, Edward Rummell; Auditor, Charles E. Lippincott; State Treasurer, Erastus N. Bates; Attorney-General, Washington Bushnell. John R. Eden, afterward a member of Congress for three terms, headed the Democratic ticket as candidate for Governor, with William H. Van Epps for Lieutenant-Governor.

The Republican National Convention was held at Chicago, May 21st, nominating U. S. Grant for President, and Schnyler Colfax for Vice-President. They were opposed by Horatio Seymour, for President, and F. P. Blair for Vice-President. The result in November was the election of Grant and Colfax, who received 214 electoral votes from 26 States, to 80 electoral votes for Seymour and Blair from eight States—three States not voting. Grant's majority in Illinois was 51,150. Of course the Republican State ticket was elected. The Legislature elected at the same time consisted of eighteen Republicans to nine Democrats in the Senate and fifty-eight Republicans to twenty-seven Democrats in the House.

# REP

UNDER T —THE MER TI



railroads, stringent the Gover althongh the key-n subject.

The c Chicago an certain lan Park," was enacted ov lature of r claimed un minois.

# CHAPTER XI.

# REPUBLICAN ADMINISTRATIONS, CONTINUED.

UNDER THE CONSTITUTION OF 1870 — FROM PALMER TO FIFER —THE CHICAGO FIRE—SKETCHES OF EMINENT MEN—PAL-MER, OGLESBY, CULLOM, LOGAN, FIFER, ETC. — NA-TIONAL CONVENTIONS IN CHICAGO — POLITICAL REV-OLUTION OF 1892 — GOVERNOR ALTGELD.



OVERNOR PALMER'S administration began auspiciously, at a time when the passions aroused by the war were subsiding and the State was recovering its normal prosperity. Leading events of the next four years were the adoption of a new State Constitution and the Chicago fire. The first steps in legislation looking to the control of

railroads, were taken at the session of 1869, and although a stringent law on the subject passe both Houses, it was vetoed by the Governor. A milder measure was afterward enacted, and although superseded by the Constitution of 1870, it furnished the key-note for much of the legislation since had on the subject.

The celebrated "Lake Front Bill," conveying to the city of Chicago and the Illinois Central Railroad the title of the State to certain lands included in what was known as the "Lake Front Park," was passed, and although vetoed by the Governor, was reenacted over his veto. This act was finally repealed by the Legislature of 1873, and after many years of litigation, the rights claimed under it by the Illinois Central Railroad Company have

ork eld, var. eful vere blic Gen. rethe 987. nited pubnendupon

eoria, John ry of State Igton is for Gov-

cago,

u v ler

Sev-

lie re-

10 re-

votes

; 110t

se the

ted at

)emo-

seven

been recently declared void by the Supreme Court of the United States.

The Fifteenth Amendment of the National Constitution, prohibiting the denial of the right of suffrage to "citizens of the United States . . . . on account of race, color or previous condition of servitude," was ratified by a strictly party vote in each House, on March 5th.

The first step toward the erection of a new State Capitol at Springfield had been taken in an appropriation of \$450,000 at the session of 1867, the total cost being limited to \$3,000,000. A second appropriation of \$650,000 was made at the session of 1869. The Constitution of 1870 limited the cost to \$3,500,000, but an act passed by the Legislature of 1883, making a final appropriation of \$531,712 for completing and furnishing the building, was ratified by the people in 1884. The original cost of the building and its furniture exceeded \$4,000,000.

The State Convention for framing a new Constitution met at Springfield, December 13, 1869. It consisted of eighty-five members-forty-four Republicans and forty-one Democrats. A number classed as Republicans, however, were elected as "Independents" and co-operated with the Democrats in the organization. Among the prominent members were William J. Allen. W. B. Anderson, George W. Wall, Silas L. Bryan, W. H. Suyder, W. H. Underwood, John Scholfield, Milton Hay, O. H. Browning, O. C. Skinner, A. M. Craig, L. W. Ross, R. M. Benjamin, Clifton H. Moore, H. P. H. Bromwell, L. D. Whiting, John Dement, Jesse S. Hildrup, Lawrence S. Church, Thomas I. Turner, William Carey and H. H. Cody. The delegates from Cook County were Joseph Medill, John C. Haines, S. Snowden Haves, W. C. Coolbaugh, Charles Hitchcock, Elliott Anthony and Daniel Cameron.\* Charles Hitchcock was elected President. The convention terminated its labors May 13, 1870; the Constitution was ratified by vote of the people July 2d, and went into

effect princip sentati vote tl: was th enume der gen wareho Railroa Michiga palities private indebted the prot tution a successo urer. T bers-fif tives-01 each Dis At t gressman urer and struction. The ous sessio history of Chicago I consequer the regula and an ad This Leg managem State peni mer in a s

<sup>\*</sup>As to occupations, there were fifty-three lawyers, fourteen farmers, thirteen  $\tt merchants,$  bankers and traders; four physicians and one editor.

109

effect August 8, 1870. A special provision establishing the principle of "minority representation" in the election of Representatives in the General Assembly, was adopted by a smaller vote than the main instrument. A leading feature of the latter was the general restriction upon special legislation and the enumeration of a large variety of subjects to be provided for under general laws. It laid the basis of our present railroad and warehouse laws; declared the inviolability of the Illinois Central Railroad tax; prohibited the sale or lease of the Illinois and Michigan Canal without a vote of the people; prohibited municipalities from becoming subscribers to the stock of any railroad or private corporation; limited the rate of taxation and amount of indebtedness to be incurred; required the enactment of laws for the protection of miners, etc. The restriction in the old Constitution against the re-election of a Governor as his own immediate successor, was removed, but placed upon the office of State Treasurer. The Legislature consists of two hundred and four members-fifty-one Senators and one hundred fifty-three Representatives-one Senator and three Representatives being chosen from each District.

At the election of 1870, General Logon was re-elected Congressman-at-large by 24,672 majority; Gen. E. N. Bates, Treasurer and Newton Bateman, State Superintendent of Public Instruction.

The Twenty-seventh General Assembly (1871), in its various sessions, spent more time in legislation than any other in the history of the State—a fact to be accounted for, in part, by the Chicago Fire and the extensive revision of the laws required in consequence of the adoption of the new Constitution. Besides the regular session, there were two special, or called, sessions and an adjourned session, covering in all a period of 292 days. This Legislature adopted the system of "State control" in the management of the labor and discipline of the convicts of the State penitentiary, which was strongly urged by Governor Palmer in a special message. General Logan having been elected

ited

the

coneach ol at t the A 1869.

nt an opriag, was Iding n met cy-five s. A Inde-

aniza-

Allen.

. Sny.

O. H.

R. M.

hiting.

homas

s from

owden

ithony

sident

Consti-

int into

teen mer-

United States Senator at this session, Gen. John L. Beveridge was elected to the vacant position of Congressman-at-large at a special election held October 4th.


The calamitous fire at Chicago, October 8-9, 1871, though belonging rather to local than to general State history, excited the profound sympathy, not only of the people of the State and the Nation, but of the civilized world. The area burned over, ineluding streets, covered 2,124 acres, with 13,500 buildings out of 18,000, leaving 92,000 persons homeless. The loss of life is estimated at two hundred and fifty, and of property at \$187,927,000.\* Governor Palmer called the Legislature together in special session to act upon the emergency, October 13th, but as the State was precluded from affording direct aid, the plan was adopted of re-imbursing the city for the amount it had expended in the enlargement of the Illinois and Michigan Canal, amounting to \$2,955,340. The unfortunate shooting of a citizen by a cadet in a regiment of United States troops organized for guard duty, led to some controversy between Governor Palmer, on one side, and the Mayor of Chicago and the military authorities, including President Grant, on the other; but the general verdict was, that, while nice distinctions between civil and military authority may not have been observed, the service rendered by the military, in a great emergency, was of the highest value and was prompted by the best of intentions.

The political campaign of 1872 in Illinois resulted in much confusion and a partial reorganization of parties. Dissatisfied with the administration of President Grant, a number of the State officers (including Governor Palmer) and other prominent Republicans of the State, joined in what was called the "Liberal Republican" movement, and supported Horace Greeley for the Presidency. Ex-Governor Oglesby again became the standardbearer of the Republicans for Governor, with Gen. John L. Beveridge for Lieutenant-Governor. At the November election, the Grant and Wilson electors received 241,944 to 184,938 for

\*Moses' Ilistory of Illinois.

IIO

lge it a ւցև ited and , iuit of esti-00.\* ses-State ed of e eng to t in a , led , and iding that. may ry, in npted nneh isfied of the Ex-Boy. JOSEPH W. Hiter. ninent iberal or the ndard-. Bev-11, the 8 for



Greeley, and 3,138 for O'Conor. The plurality for Oglesby, for Governor, was 40,690.

Governor Oglesby's second administration was of brief duration. Within a week after his inauguration he was nominated by a legislative caucus of his party for United States Senator to succeed Judge Trumbull, and was elected, receiving an aggregate of 117 votes in the two Houses against 78 for Trumbull, who was supported by the party whose candidates he had defeated at three previous elections. Lieutenant-Governor Beveridge thus became Governor, filling out the unexpired term of his chief. He was a native of Washington County, New York, where he was born in 1824; he emigrated to Illinois in 1842, settling in De Kalb County; received an academic education at Granville Academy, in Putnam County, and at Rock River Seminary, at Mt. Morris; taught school and studied law in Tennessee; recruited a company for the Eighth Regiment Illinois Cavalry early in the war, afterward being promoted to the position of Major; later organized the Seventeenth Cavalry and was commissioned its Colonel, retiring with the rank of brevet Brigadier-General; afterward served as sheriff of Cook County; was elected to the State Senate; thence promoted to the position of Congressman-at-large, which he resigned to assume the duties of Lieutenant-Governor. While never resorting to the questionable tricks of the mere politician, few men have had a more successful political career. His administration was high-minded. clean and honorable. After his retirement from the Governorship, he was appointed Assistant United States Treasurer at Chicago, serving four years.

The election of 1874 resulted in the first serious reverse the Republican party had experienced in Illinois since 1862. Although Thomas S. Ridgway, the Republican candidate for State Treasurer, was elected by a plurality of nearly 35,000, by a combination of the opposition, S. M. Etter (Fusion) was at the same time elected State Superintendent, while the Fusionists secured a majority in each House of the General Assembly. After a

#### THE WHITE CITY - ILLINOIS.

protracted contest, E. M. Haines, who had been a Democrat, a Republican, and had been elected to this Legislature as an "Independent," was elected Speaker of the House over Shelby M. Cullom, and A. A. Glenn (Democrat) was chosen President of the Senate, thus becoming *c.r.officio* Lieutenant-Governor. The session which followed—especially in the House—was one of the most turbulent and disorderly in the history of the State, coming to a termination April 15th, after having enacted very few laws of any importance.

Shelby M. Cullom was the candidate of the Republican party for Governor in 1876, with the late Rutherford B. Hayes heading the National ticket. The excitement which attended the campaign, the closeness of the vote between the two Presidential candidates-Hayes and Tilden-and the determination of the result through the medium of an Electoral Commission, are fresh in the memory of the present generation. In Illinois the Republican plurality for President was 19,631, but owing to the combination of the Democratic and Greenback vote on Lewis Steward for Governor, the majority for Cullom was reduced to 6,798. The other State officers elected were: Andrew Shuman, Lieutenant-Governor; George H. Harlow, Secretary of State; Thomas B. Needles, Auditor; Edward Rutz, Treasurer, and J. K. Edsall, Attorney-General. Each of these had pluralities exceeding 20,000, except Needles, who, having a single competitor, had a smaller majority than Cullom. The New State House was occupied for the first time by the State officers and the Legislature chosen at this time. Although the Republicans had a majority in the House, the Independents held the "balance of power" in joint session of the General Assembly. After a stubborn and protracted struggle in the effort to choose a United States Senator to succeed Senator John A. Logan, David Davis, of Bloomington, was elected on the fortieth ballot.

Davis was born in Cecil County, Maryland, March 9, 1815; graduated at Kenyon College, Ohio, in 1832; studied law in Massachusetts and removed to McLean County, Illinois, in 1385;

was a 1 the Cor of the c He had whom h of the L Democra preme b Commis many, n that trib ident pro the Rep Blaine an His deat! The

spread de tres of tl newly or valuable s the premi eminently Four State Tre 1878-Re Republica Treasurer averaging of ninetee years, sect bly. At t John A. I. cessor to

ing. Col.

of the Hor

#### ILLINOIS — REPUBLICAN ADMINISTRATIONS.

I13

was a member of the Fourteenth General Assembly (1843) and the Constitutional Convention of 1847; held the office of Judge of the circuit court from 1843 to 1861, being elected three times. He had been a Whig and a warm personal friend of Lincoln, by whom he was appointed Associate Justice of the Supreme Court of the United States in 1862. His election to the Senate by the Democrats and Independents led to his retirement from the Supreme bench, thus preventing his appointment on the Electoral Commission of 1877—a circumstance which, in the opinion of many, may have had an important bearing upon the decision of that tribunal. In the latter part of his term he served as President *pro tempore* of the Senate, and more frequently acted with the Republicans than with their opponents. He supported Blaine and Logan for President and Vice-President, in 1884. His death occurred at his home at Bloomington, June 26, 1886.

The extensive railroad strike, in July, 1877, caused widespread demoralization of business, especially in the railroad centres of the State and throughout the country generally. The newly organized National Guard was called out and rendered valuable service in restoring order. Governor Cullom's action in the premises was prompt and has generally been commended as eminently wise and discreet.

Four sets of candidates were in the field for the offices of State Treasurer and Superintendent of Public Instruction in 1878—Republican, Democratic, Greenback and Prohibition. The Republicans were successful, Gen. John C. Smith being elected Treasurer, and James P. Slade, Superintendent, by pluralities averaging about 35,000. The same party also elected eleven out of nineteen members of Congress and, for the first time in six years, secured a majority in each branch of the General Assembly. At the session of this Legislature, in January following, John A. Logan was elected to the United States Senate as successor to R. J. Oglesby, whose term expired in March following. Col. William A. James, of Lake County, served as Speaker of the House at this session.

, a lu-M. t of The the the ung laws

lican

ayes nded Presation ssion, linois ng to Lewis ed to iman, State; and nlities mpet-State s and licans "bal-Afbuse a David 1815; aw in 1385;

## THE WHITE CITY-HLLINOIS.

The political campaign of 1880 is memorable for the determined struggle made by General Logan and others to secure the nomination of General Grant for President for a third term. The Republican State Convention, beginning at Springfield, May 19th, lasted three days, ending in instructions in favor of General Grant by a vote of 399 to 285. These were mullified, however, by the action of the National Convention two weeks later. Governor Cullom was renominated for Governor, John M. Hamilton, for Lientenant-Governor; Henry D. Dement, for Seeretary of State; Charles P. Swigert, for Anditor; Edward Rutz, for Treasurer, and James McCartney, for Attorney-General. Ex-Senator Trumbull headed the Democratic ticket as its candidate for Governor, with General L. B. Parsons for Lieutenant-Governor.

The Republican National Convention met in Chicago, June 2d. After thirty-six ballots, in which 306 delegates stood unwaveringly by General Grant, James A. Garfield, of Ohio, was nominated with Chester A. Arthur, of New York, for Vice-President. Gen. Winfield Scott Hancock was the Democratic candidate and Gen. James B. Weaver, the Greenback nominee. In Illinois, 622,156 votes were cast, Garfield receiving a plurality of 40,716. The entire Republican State ticket was elected by nearly the same pluralities, and the Republicans again had decisive majorities in both branches of the Legislature.

No startling events occurred during Governor Cullom's second term. The State continued to increase in wealth, population and prosperity, and the heavy debt, by which it had been burdened thirty years before, was practically "wiped out."

Gen. Horace H. Thomas, of Chicago, was Speaker of the House at the session of 1881. At the election of 1882, Gen. John C. Smith, who had been elected State Treasurer in 1878, was re-elected for a second term, over Alfred Orendorff, while Charles T. Strattan, the Republican candidate for State Superintendent of Public Instruction, was defeated by Henry Raab. The Republicans again had a majority in each House of the


11.1

terthe rm. eld, r of ied, r of ied, r M. Seentz, Exdate Gov-


June Unnwas Presandi-In ty of 1 by deci-

s secation bur-

f the Gen. 1878, while periu-Raab. f the



CARTER H. HARRISON.



ILLINOIS — REPUBLICAN ADMINISTRATIONS.

General Assembly, amounting to twelve on joint ballot. Loren C. Collins was elected Speaker of the House.

In the election of United States Senator, which occurred at this session, Governor Cullom was chosen as the successor to David Davis, Gen. John M. Palmer receiving the Democratic vote. Lieut.-Gov. John M. Hamilton thus became Governor, nearly in the middle of his term.

Like his three immediate predecessors in the executive chair, Cullom is a native of Kentucky, born at Monticello, Wayne County, in that State, November 22, 1829. His father, Richard N. Cullom, came to Illinois in 1831, settling in Tazewell County, and served several terms in the Legislature. The son spent his boyhood on the farm, after which he received two years of training in Rock River Seminary at Mt. Morris, meanwhile devoting some time to teaching; in 1853 he entered the law office of Stuart and Edwards at Springfield as a student; was admitted to the bar in 1855, and soon after elected City Attorney; was elected to the House of Representatives from Sangaruon County in 1856, and again in 1860, when he was chosen speaker of the House; was appointed by President Lincoln, in the second se

setts, and Charles A. Dana, of New York, to look the certain claims at Cairo, growing out of the war. In 1864 he received his first nomination for Congress and was elected; being reelected in 1866 and again 1868. In 1872 he was again elected Representative, serving in the famous Twenty-ninth General Assembly, which was the last official position held by him until his election as Governor in 1876, followed by his reelection in 1880. In 1889 he was re-elected his own succesor in the United States Senate, over John M. Palmer, and is now serving his second term. He is recognized as an astute and sagacious politician, and has seldom been defeated when a candidate for office.

John M. Hamilton belongs to the younger generation of Illinois politicians, having been born in Union County, Obio,

### THE WHITE CITY-ILLINIOS.

May 28, 1847. His father came to Marshall County, Illinois, in 1854, and at the age of seventeen young Hamilton enlisted in the 141st Illinois Volunteers. He was graduated at the Ohio Wesleyan University in 1868, and engaged in teaching at Henry, Illinois, but was soon appointed a professor of languages in the Illinois Wesleyan University at Bloomington. He was admitted to the bar in 1870; elected to the State Senate from MeLean County in 1876, and in 1880 was nominated and elected Lieutenant-Governor, becoming Governor two years later.

The "Harper High License Law," etacted by the Thirtythird General Assembly (1883), has become one of the permanent features of the Illinois statutes for the control of the liquor traffic, and has been more or less closely copied in other States".

In 1884, Gen. R. J. Oglesby again became the choice of the Republican party for Governor, receiving at Peoria the conspicnous compliment of a nomination for a third term, by acclamation. Carter H. Harrison was the candidate of the Democrats.

The Republican National Convention was again held in Chicago, meeting June 3, 1884; Gen. John A. Logan was the choice of the Illinois Republicans for President, and was put in nomination in the Convention by Senator Cullom. The choice of the Convention, however, fell upon James G. Blaine on the fourth ballot, his leading competitor being President Arthur. Logan was then nominated for Vice-President by acclamation.

At the election in November the Republican party met its first reverse on the National battlefield since 1856, Grover Cleveland and Thomas A. Hendricks, the Democratic candidates, being elected President and Vice-President by the narrow margin of less than 1,200 votes in the State of New York. The result was in doubt for several days, and the excitement throughout the country was scarcely less than it had been in the close election of 1876. The Greenback and Prohibition parties both had tickets in Illinois, polling a total of uearly 23,000 votes. The plu-

\*Por an extended history of temperance legislation in the State, see "Moses' History of Illinois," pp. 882-892.

rality in officers Lieuten Charles and Geo ing from An seat Ru W. Len The fran perpetra perjury tempted United S election, Democra contest o in the su Senators rendered Represei a Republ ing the v as his pr by Repu House an two mont Log who was February

"The re Representati

Schuyler Cor of Represent "still hunt "

prise. It fur ally, especial

.

in

he

es-

ry,

the

ted

2an

e11-

ty-

ma-

nor

es<sup>ta</sup>.

the

pic-

ma-

ats.

1 in

the

put

The

e 011

hur.

t its

leve-

be-

rgin

sult

tion

tick-

plu-

listory

11.

rality in the State for Blaine was 25,118. The Republican State officers elected were R. J. Oglesby, Governor; John C. Smith, Lieutenant-Governor; Henry D. Dement, Sceretary of State; Charles P. Swigert, Auditor; Frederick Becker, State Treasurer; and Ceorge Hunt, Attorney-General—receiving pluralities ranging from 14,000 to 25,000.

An incident of this election was the fraudulent attempt to seat Rudolph Brand (Democrat) as Senator in place of Henry W. Leman, in the Sixth Senatorial District of Cook County. The fraud was exposed and Joseph C. Mackin, one of its alleged perpetrators, was sentenced to the penitentiary for four years for perjury growing out of the investigation. A motive for this attempted fraud was found in the close vote in the Legislature for United States Senator—Senator Logan being a candidate for reelection, while the Legislature stood 102 Republicans to 100 Democrats and two Greenbackers on joint ballot. A tedious contest on the election of Speaker of the House finally resulted in the success of E. M. Haines. Pending the struggle over the Senatorship, two seats in the House and one in the Senate were rendered vacant by death-the deceased Senator and one of the Representatives being Democrats, and the other Representative a Republican. The special election for Senator resulted in filling the vacancy with a new member of the same political faith as his predecessor; but both vacancies in the House were filled by Republicans. This gave the Republicans a majority in each House and the re-election of Logan followed, though not until two months had been consumed in the contest\*.


Logan was one of the few men prominent in State politics who was a native of Illinois, having been born at Murphysboro, February 9, 1826. At the age of twenty-one he enlisted in the


<sup>&</sup>quot;The result was brought about by the election of Capt. William H. Weaver, Representative from the Thirty-fourth District (composed of Mason, Menard, Cass and Schuyler Counties) over the Democratic candidate, to fill the vacancy caused by the death of Representative J. Henry Shaw, Democrat. This was accomplished by what is called a "still hunt" on the part of the Republicans, in which the Democrats were taken by surprise. It furnished the sensation not only of the session, but of special elections generally, especially as every county in the District was strongly Democrate.

### THE WHITE CITY-ILLINOIS.

Mexican war as a member of the Fifth regiment, Illinois Volun teers, becoming second lientenant of his company. Returning home he began the study of law with his uncle, ex-Lient.-Gov. Alex. M. Jenkius; was elected County Clerk; served in the Legislature two terms (the 18th and 20th), and was then elected to the Thirty-sixth and Thirty-seventh Congresses from the Southern District of the State. Previous to the war he was a zealous Democrat, but having entered into the struggle for the preservation of the Union he was ever after as earnest a Republican. He entered the field as Colonel of the Thirty-first Illinois, was severely wounded at Fort Donelson, and rapidly promoted, retiring at the close of the war with the rank of Major-General. He was three times elected Congressman from the State-at-large, and before the close of his last term was elected to the United States Senate as successor to Richard Yates; was again elected to the Senate in 1879 as successor to Oglesby, and was re-elected his own successor in 1885, also being the Republican candidate for Vice-President in 1884. He died in office, December 26, 1886. He was as brilliant and aggressive a political leader as he had been a soldier in the field.

Gov. R. J. Oglesby was a native of Kentucky, being born in Oldham County, July 25, 1824. He came to Illinois in 1836 and in his boyhood pursued the carpenter's trade, but afterward studied law and was admitted to the bar in Moultrie County. He was a soldier in the Mexican War, serving as First Lieutenant in Company C, of Col. E. D. Baker's regiment; was a candidate for Presidential Elector on the Whig ticket in 1852, and an unsuccessful candidate for Congress, from the Decatur District, in 1858. In 1860 he was elected to the State Senate, and was one of the first to enlist in the Union army in 1861, being commissioned Colonel of the Eighth Regiment, Illinois Volunteers, for both the three months' and the three years' service. At the battle of Coainth he was shot through the left lung and was supposed to be fatally wounded: became a Major-General in November, 1862, but resigned in 1864 on account of physical disability. His





### ILLINOIS — REPUBLICAN ADMINISTRATIONS.

election to the Governorship in the latter year, and to the United States Senate in 1873, just as he was entering upon his second term as Governor, have already been referred to. He is the only man in the history of the State who has been elected Governor for a third term—a fact which illustrates his great personal popularity. He is now spending the evening of his days engaged in agricultural pursuits near Elkhart, Logan County, in the enjoyment of well-carned comfort and the respect of his fellow-citizens of all parties.

The only disturbing event during Governor Oglesby's third term, were strikes among the quarrymen at Joliet and Lemont, in May, 1885; by the railroad switchmen at East St. Louis, in April, 1886, and among the employes at the Union Stock-Yards, in November of the same year. In each case troops were called out and order finally restored, but not until several persons had been killed in the two former, and both strikers and employers had lost heavily in the interruption of business.

At the election of 1886, John R. Tanner and Dr. Richard Edwards (Republicans) were respectively elected State Treasurer and State Superintendent of Public Instruction, by 34,816 plurality for the former and 29,928 for the latter.

In the Thirty-fiftl General Assumbly, which met January, 1887, the Republicans had a majority in each House, and Charles B. Farwell was elected to the United States Senate in place of Gen. John A. Logan, deceased. Farwell had served two terms as County Clerk of Cook County, one term as member of the State Board of Equalization, and three terms in Congress, but was most widely known as a successful merchant of the firm of John V. Farwell & Co. For a number of years he served his party very efficiently as Chairman of the Republican State Central Committee.

The political campaign of 1888 was a spiried one, though less bitter than the one of four years previous. Ex-Senator Joseph W. Fifer, of McLean County, and Ex-Gov. John M. Palmer were pitted against each other as opposing candidates

### THE WHITE CITY-ILLINOIS.

for Governor. Prohibition and Labor tickets were also in the field. The Republican National Convention was again held in Chicago, June 20-25, resulting in the nomination of Benjamin Harrison for President, on the eighth ballot. The delegates from Illinois, with two or three exceptions, voted steadily for Judge Walter O. Gresham. Grover Cleveland headed the Democratic ticket as a candidate for re-election. At the November election, 747,683 votes were cast in Illinois, giving the Republican electors a plurality of 22,104. Fifer's plurality over Palmer was 12,547, and that of the remainder of the Republican State ticket, still larger. Those elected were L. B. Ray, Lieutenant-Governor; Isaac N. Pearson, Secretary of State; Gen. Charles W. Pavey, Auditor; Charles Becker, Treasurer, and George Hunt, Attorney-General. The Republicans secured twenty-six majority on joint ballot in the Legislature-the largest since 1881. Among the acts of the Legislature of 1889 were the re-election of Senator Cullom to the United States Senate, practically without a contest; the revision of the compulsory education law, and the enactment of the Chicago drainage law. At a special session held in 1890, the preliminary legislation bearing upon the holding of the World's Columbian Exposition of 1893 in the city of Chicago, was had.

The campaign of 1890 resulted in a defeat for the Republicans on both the State and legislative tickets. Edward S. Wilson was elected Treasurer by a plurality of 9,847 and Prof. Henry Raab, who had been Superintendent of Public Instruction between 1883 and 1887, was elected for a second term by 34,042. Though lacking two of an absolute majority on joint ballot in the Legislature, the Democrats were able, with the aid of two members belonging to the Farmer's Alliance, after a prolonged and exciting contest, to elect Ex-Gov. John M. Palmer, United States Senator as successor to C. B. Farwell.

Senator Palmer has been conspicuous in Illinois history for nearly fifty years. Born in Kentucky in 1817, he came to Illinois in 1831, spent some time in Shurtleff College at Upper Alton;

then be the bar Judge tional ( State S about t Nebrasl organiz its first In 1858 Springfi elector i Conferen Fourteer brave so fields, an On accor of preced before A last year Kentuck was nom Illinois. Republic the Demo Governor party for Senate is the Gover Gove can admir terests of debt and of German came to 1

120

₹,

e

11

n

111

ŗe

ic

11,

°C•

as

et,

or:

ey,

or-

011

mg

11a-

t a

the

sion

old-

· of

bub-

Vil-

rof.

tion

).12.

the

em-

and

ates

for

Illi-

ton;

then became a teacher, and, after studying law, was admitted to the bar in 1839. The first office he held was that of Probate Judge of Macoupin County; he next served in the Constitutional Convention of 1847; was elected, as a Democrat, to the State Senate in 1852 to fill a vacancy, and re-elected in 1854about the latter period taking a position against the Kansas-Nebraska Act. This brought him in relation with the newly organizing Republican party, and he was chosen to preside over its first State Convention, held at Bloomington, in May, 1856. In 1858 he was defeated as a candidate for Congress in the Springfield District, by John A. McClernand; was a Republican elector in 1868; served as a member of the Washington Peace Conference of 1861; was soon after commissioned Colonel of the Fourteenth Regiment Illinois Volunteers, proving himself a brave soldier at Stone's River, Chicamauga and other battlefields, and being rapidly promoted to the rank of Major-General. On account of a difference with General Sherman on a question of precedence in rank he asked to be relieved of his command before Atlanta, in 1864; was appointed by the President, in the last year of the war, to the command of the military district of Kentucky, but finally resigned September 1, 1866. In 1868 he was nominated and elected by the Republicans, Governor of Illinois. Near the close of his term he joined in the "Liberal Republican" movement of 1872, finally identifying himself with the Democratic party. Besides making an unsuccessful race for Governor in 1888, he has repeatedly received the support of his party for United States Senator, though his present place in the Senate is the first official position he has held since retiring from the Governorship.


Governor Fifer's, the last in a long succession of Republican administrations, closed with the industrial and financial interests of the State in a prosperons condition, the State out of debt and with an ample surplus in its treasury. Fifer was born of German parentage at Stanton, Virginia, October 28, 1840, and came to McLean County, Illinois, in 1857. Here he pursued

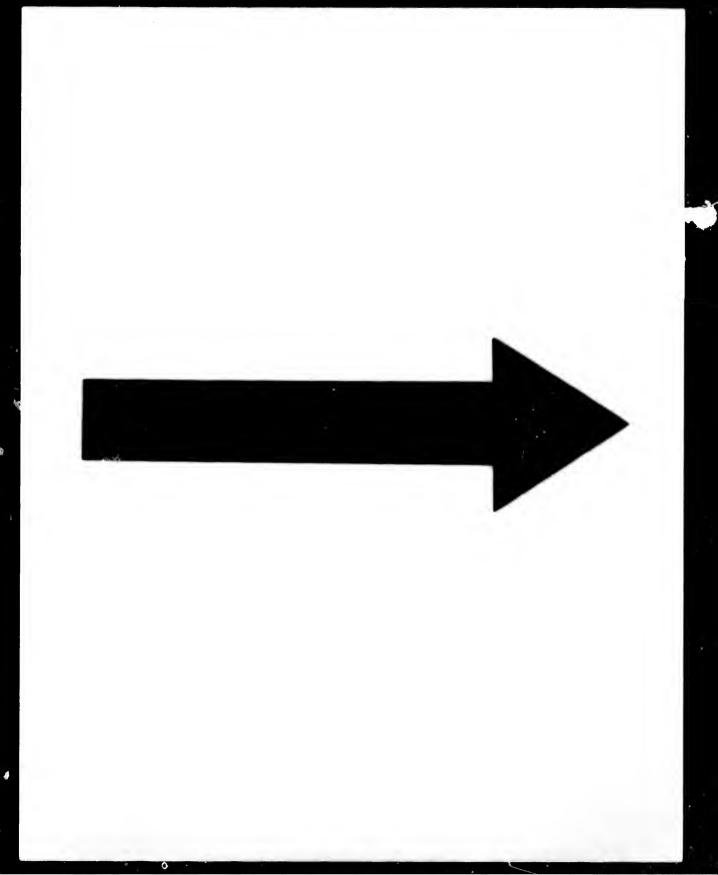
#### CHE WHITE CITY-HITNOIS.


the occupation of his father, which was that of a farmer and bricklayer. At the breaking out of the war, having not vet reached his majority, he enlisted as a private in Company C of the Thirty-third Illinois Volunteers, known as the Normal or "School Teachers' Regiment." In the assault at Jackson, Mississippi, in 1863, a minie-ball passed entirely through his body. inflicting a wound at first considered mortal. After a long convalescence he returned to his regiment, rendering faithful service to the end of the period of his enlistment; he still suffers, however, from the effect of his wound. After his discharge from the army he entered the Wesleyan University at Bloomington. graduating in the class of 1868, and a year later was admitted to the bar. Having served successively in the offices of corporation counsel of the city of Bloomington and of State's Attorney for Me-Lean County, he was elected to the State Senate, serving in the Thirty-second and Thirty-third General Assemblies. Here he established a reputation as a speaker and legislator, as he had already done as a prosecutor in the office of State's Attorney, laying the foundation of that popularity which secured for him active friends throughout the State and resulted in his election as Governor in 1888. He was nominated for re-election, with most of the other State officers in 1892, but in the general revulsion which swept over the country, was defeated. Governor Fifer was the first private soldier of the late war to be elevated to the executive chair, but will probably not be the last. Since retiring from office he has resumed the practice of his profession at Bloomington.

The only new names on the Republican State ticket of 1892 were those of Henry L. Hertz for Treasurer, and George W. Prince, of Galesburg, for Attorney-General—the latter in place of George Hunt, who had acquitted himself with distinguished ability through two terms.


The Democratic National Convention of 1892 was held at Chicago, June 21–24, and that of the Republicans at Minneapolis; the former placing in nomination Grover Cleveland for













the Presidency for a third time, with Adlai E. Stevenson, of Illinois, for Vice-President; the latter renominating President Harrison, with Whitelaw Reed, of New York, for the second place. The Democratic State ticket bore the names of John P. Altgeld, of Cook County, for Governor; J. B. Gill, of Jackson, for Lieutenant-Governor; William H. Hinrichsen, of Morgan, for Secretary of State; David Gore, of Macoupin, for Auditor; Rufus N. Ramsay, of Clinton, for Treasurer, and Maurice T. Moloney of La Salle, for Attorney-General; it was elected by pluralities ranging from 19,537 to 23,509. The plurality for the Cleveland electors was 26,943, and that for Altgeld for Governor was 22,-808. The Prohibitionist and Populist parties cast a combined vote in the State of over 47,000. Of the twenty-two Representatives in Congress from the State, eleven are Republicans and eleven Democrats, including among the latter, two Congressmen from the State-at-large. The Thirty-eighth General Assembly stands twenty-nine Democrats to twenty-two Republicans in the Senate, and seventy-eight Democrats to seventy-five Republicans in the House.


Governor Altgeld, though new in State polities, is not without positive opinions, and has enjoyed considerable local notoriety. He is the first foreign-born citizen who has ever been elected Governor of Illinois. Born in Prussia about 1848, he came to America in boyhood, his father settling in the vicinity of Mansfield, Ohio, where he received such education as the common schools afforded. Early in 1864 he enlisted as a substitute in an Ohio regiment and saw some service in the operations against Richmond. After the war he spent some time in a select school at Lexington, Ohio, still later dividing his time between teaching, study and farm work. About 1869 he went to Missouri, finally reaching Savannah in that State, where he engaged in reading law and was admitted to the bar the next year. In 1874 he was elected to his first office--that of prosecuting attorney of Andrew County, Missouri-but resigned in the middle of his term, removing to Chicago in the fall of 1875. In 1884 he

was a candidate for Congress on the Democratic ticket in the Third District, but was defeated by the Hon. George E. Adams. In 1885 he was regarded as a possible candidate for United States Senator, but in the following year was elected a Judge of the Superior Court. Besides attending to his duties as a Judge, he has been a somewhat prolific writer, especially on economic and punitive or reformatory policies. He also engaged in real estate transactions in which he was very fortunate, accumulating a large fortune in the course of ten or twelve years. This induced him to resign his position on the bench and to look higher, aspiring to the United States Senatorship in 1891, and finally to the Governorship two years later.



he ns. tes the he and cate g a .ced her, y to





# CHAPTER XII.

# THE BUILDING OF A STATE.

THREE-QUARTERS OF A CENTURY UNDER THE STATE GOVERN-MENT—COMMON SCHOOLS AND STATE INSTITUTIONS— EARLY NEWSPAPERS—INDUSTRIES—AGRICULTURE —ILLINOIS COAL PRODUCTION—ILLINOIS AND MICHIGAN CANAL—RAILROADS— MANUFACTURES, ETC.

> EFORE the close of the year 1893, Illinois will have completed the third quarter century of its existence as a State. With a history running back two hundred years, to the time when Joliet and La Salle, with their little bands of Canadian *voyageurs*, first entered its wilds, and Marquette, Allouez and Gravier founded their missions

among the Indian tribes on the Upper Illinois, the area of its greatest development is comprised within

these seventy-five years of State history. The preceding hundred and twenty-five years constituted a period of exploration and investigation with imperfect and inadequate agencies, in which the transition from savagery to civilization was sometimes so slow and gradual that it was often doubtful whether there was real progress, and when the elements of both were so intermingled that it was hard to find the dividing line where heathen barbarism ended and Christian enlightment began. And yet, as in all new countries, there has been no period so full of stirring incidents and of romantic, even tragic interest, as that in

Illinois.

which the "Country of the Illinois" was being won from its aboriginal proprietors and prepared to become the home of the four millions of people who occupy its soil to-day.

It will be the object of this chapter to note some of the changes which have been wrought upon the country in the period named, and to point out some of the agencies by which these results have been achieved. In the first place, Illinois cwes its wonderful development, for the first fifty years after its organization as a Territory, to the remarkable foresight and sagacity of the authors of the Ordinance of 1787. This protected it from the blight of human slavery, which then spread over half the Republic and threatened every new Territory. It also laid the foundation of that liberal system of free school education which had but just begun to obtain a foothold in the most progressive States, but which has since become the heritage and pride of the Northwest. The act of the authors of the Ordinance of 1787 in declaring in favor of the encouragement of "schools and the means of education," on the ground that "religion, morality and knowledge" are "necessary to good government," was supplemented by Judge Nathaniel Pope, then Delegate from the Territory of Illinois, in securing the introduction, for the first time in the enabling act of 1818, of a provision setting apart the sixteenth section of each township and threefifths of the five per cent. fund accruing to the State from the sale of public lands within its borders, to the cause of education. It is a eurious fact that, during the first year after the settlement of the question that Illinois was still to maintain its stand as a free State, by the refusal of the people, in 1824, to call a State Convention for the purpose of making a pro-slavery Constitution, the first law (that of 1825) looking to a system of free schools was enacted by the Legislature. Although little was accomplished under this act, owing to the poverty of the people and the inability to dispose of the school lands to advantage, it indicated the drift of public sentiment which has since brought about positive results.

leadin dema first 1 chang at Ka Dune State. claim Terri its pr lished lawye was cl Specta by Ho at the The 1 which R. K. press State, 1824 a posed i nois Re the Sp. Shawn its infl papers. Sangar Warren 1828; Galena

Galena

connect

### ILLINOIS - BUILDING A STATE.

its

the

the

pe-

iich

1015

its

and

pro-

read

It

edu-

nost

and

)rdi-

t of

" re-

er11-

Dele-

tion,

ision

hree-

i the

tion.

ment

as a

State

ition,

hools

com-

e aud

it in-

pught

Intimately connected with the free-school system—in fact, leading and directing the public sentiment which successfully demanded its establishment—was the newspaper press. The first newspaper published in the State was the Illinois Heraldchanged in 1817 to the Illinois Intelligencer; it was established at Kaskaskia by Capt. Matthew Duncan, a brother of Joseph Dunean, afterwards a member of Congress and Governor of the The date of the establishment of the Herald has been State. claimed as early as 1809, the year of the organization of the Territorial Government, though there is no positive evidence of its publication before 1814. The Illinois Emigrant was published, at Shawneetown, in 1818, its editor, Henry Eddy, being a lawyer of recognized ability and State reputation. Its name was changed in 1824 to the Illinois Gazette. The Edwardsville Spectator, the third paper published in the State, was started by Hooper Warren in 1819. The Star of the West, established at the same place in 1822, became the Illinois Republican in 1823. The Republican Advocate took the place of the Intelligencer, which had been removed from Kaskaskia to Vandalia in 1823, R. K. Fleming, the head of a family long connected with the press at Belleville and elsewhere in the southern part of the State, being the publisher. These five papers were published in 1824 and took a more or less active part in the discussion of the proposed new Constitution for the establishment of slavery-the Illinois Republican and the Republican Advocate favoring the measure; the Spectator and finally the Intelligencer opposing it, and the Shawneetown Gazette publishing articles on both sides, though its influence was rather opposed to the proposition. Other early papers, though of a somewhat later date than these, were the Sangamo Spectator, established at Springfield in 1826 by Hooper Warren; the Miners' Journal, at Galena, by James Jones, in 1828; the Illinois Corrector, at Edwardsville, also in 1828; the Galena Advertiser, published by Newhall, Philleo & Co., at Galena in 1829-the "Co." being Hooper Warren, who had been connected with papers at Edwardsville and Springfield; the Al-

ton Spectator, started by Edward Breath in 1830; the Sangamo Journal (now State Journal) founded in 1831 by Simeon Francis, who continued to conduct it until 1855, and the oldest paper of continuous publication in the State; the Alton Telegraph, established a year later; and the Chicago Democrat, the first paper ever published in Chicago, founded by John Calhoun in 1833, continued by John Wentworth for twenty-five years and merged into the Chicago Tribune in 1861. The first daily paper published in Chicago or the State, was the Chicago American, established in 1839.


Such were the beginnings of the newspaper press of Illinois and its growth during the first quarter century of the existence of the Territorial and State Governments. How it has expanded and grown since that time is indicated by the fact that the whole number of periodical publications in the State of all sorts, in 1892, was 1,572, published in 536 cities, towns and villages. Of these 136 were issued daily ; 1,150 weekly ; 36 semimonthly ; 209 monthly, and 14 quarterly.

Undoubtedly the first schools established in the "Country of the Illinois" were those founded by the early priests and missionaries for the purpose of giving instruction to the children of the pioneers, and such of the natives as would accept it, in the rudiments of a secular education and in the tenets of the church. For a hundred years—up to and after the capture of Kaskaskia and the neighboring settlements by Col. George Rogers Clark, in 1778-French was the only language used in the country besides the dialects of the various tribes of Indians. Capt. Philip Pittman, who visited Kaskaskia between 1766 and 1770, in his report on the "European Settlements on the Mississippi," makes mention of the "Jesuits' house" at Kaskaskia, which has been called by others "the Jesuit College," supposed to have been used as a fort at the time of the capture by Clark. This was no doubt used as a school for both whites and Indians, as well as a home by the priests, and a place of instruction for the acolytes and candidates for the priesthood. The first English school was mo cis, of abper 533, ged onbtab-Hili-


filhexiss exthat f all vilenni-

ry of misn of n the ıreh. iskia lark, v behilip n his akes been been as no as a lytes was

Q.



.



taught at New Design, in Monroe County, by John Seely, where the first English settlement had been established a year previons. It is impossible to follow in these pages the establishment of individual schools or the development in detail of the school system under the State Government. This has been a process of "the survival of the fittest," though the greatest development undoubtedly occurred under the long and successful administration of the office of State Superintendent of Public Instruction by Dr. Newton Bateman—now the honored President of Knox College at Galesburg—extending from 1859 to 1875, with the exception of an interval of two years. During this period the school laws were codified and rendered harmonious, and the efforts made to establish a system of free-schools perfected.

The following statistics are taken from the report of the State Superintendent of Public Instruction for 1890:

No. of Schools		
No. of School Houses .		12,252
No. of Teachers		23, 16.
Receipts From all Sources .		\$12,402,195
Expenditures		\$12,137,281

The average salaries for the same period were \$54.63 per month for male teachers and \$44.41 for female teachers.

The permanent school fund derived from all sources, according to the same report, was \$5,780,692, while the value of school lands still unsold, amounted to \$5,204,861, making a total of \$10,985,553.

Of higher institutions of learning—Colleges and Seminaries—having an average attendance of 100 pupils each, for the year 1888, there were forty-two. Of these, six were devoted to instruction in theology, the others being wholly or in part literary and scientific. The oldest is Illinois College, at Jacksonville, founded in 1829 by a band of young men from Yale College, though not incorporated for several years, on account of the prejudice in the Legislature against "Yankees" and the incorporation of institutions to teach theology—that being one of the departments according to the original plan. The late Dr.

#### THE WHITE CITY-ILLINOIS.

Julian M. Sturtevant, for many years its President, was most active in the establishment of this institution, while the venerable Dr. Edward Beecher was its first President. McKendree College, at Lebanon, came next, being incorporated by the same Legislature that incorporated Illinois College, though it had been established as an experimental school some years before. The Female Academy at Jacksonville and the Monticello Female Seminary at Godfrey were established the same year (1835) as was also Shurtleff College at Upper Alton—at first a young men's College\_under the patronage of the Bapcist church, though now a mixed school.

Within the past two years a great impulse has been given to higher education by the establishment of the University of Chicago, with an endowment and building fund now estimated at seven millions of dollars, contributed by a number of liberal capitalists headed by John D. Rockefeller; the Armour Institute of Chicago, and the enlargement of the plans of other institutions, including the Northwestern University at Evanston, and Lake Forest University at Lake Forest.

As a part of its educational system, the State has established and maintains three institutions of a high grade, viz: the Illinois State Normal University (founded in 1857), at Normal; the University of Illinois (1867), at Champaign, and the Southern Normal University (1869), at Carbondale. The first two of these were practically the outcome of an agitation maintained with great activity for several years for the establishment in the State of an "Industrial University," having for its object imparting instruction in those branches "related to agriculture and the mechanic arts," though other scientific and classical studies were not to be excluded. This scheme was advocated with great earnestness by an association of prominent citizens of the State, at the head of which was the venerable Prof. Jonathan B. Turner. of Jacksonville, and a series of State conventions for its promotion was held, beginning with 1851. They finally saw the fruition of their hopes in the passage by Congress, in 1862, of an

act ma of fou nois U was co T

of Illi most tution extens an act til 1S. founde tution Home. dren, f ville, Northe Infirm kakee, lum for of thes 000,000 buildin T1

institut Public Hospita Dumb; fcr the 526 in Home. Th Peniten Joliet b tiary, a

act making a grant of lands to each of the States for the purpose of founding institutions of the character desired, and the Illinois University at Champaign was the result, so far as Illinois was concerned.

The system of benevolent institutions, built ap by the State of Illinois almost entirely within the past forty years, is of the most extensive and liberal character. These include the Institution for the Education of the Deaf and Dumb (now the most extensive of the kind in the world) at Jacksonville, founded by an act of the Legislature in 1839, but not opened for pupils until 1846; the Central Hospital for the Insane, Jacksonville, founded in 1847, but not opened until four years later; the Institution for the Blind, Jacksonville, 1849; the Soldiers' Orphans' Home. Normal, 1865; the Institution for Feeble-Minded Children, first established as an "experimental school" at Jacksonville, 1865, permanently established at Lincolu in 1875; the Northern Hospital for the Insane, Elgin, 1869; Eye and Ear Infirmary, Chicago, 1871; Eastern Hospital for the Insane, Kankakee, 1877; Soldiers' and Sailors' Home, Quincy, 1885; Asylum for Insane Criminals, Chester, 1889. The aggregate value of these institutions was estimated several years ago at over \$5,-000,000, but it has been largely increased by additions to the buildings belonging to several of them since.

The aggregate number of inmates in the several benevolent institutions of the State, according to the report of the Board of Public Charities in 1890, was 10,271, of which 5,772 were in Hospitals for the Insane; 507 in the Institution for the Deaf and Dumb; 187 in the School for the Blind; 489 in the Institution for the Feeble-minded; 503 in the Soldiers' Orphans' Home; 526 in the Reform School, and 1,347 in the Soldiers' and Sailors' Home.

The penal and reformatory institutions include the Northern Penitentiary, originally located at Alton in 1831, but removed to Joliet by act of the Legislature in 1851; the Southern Penitentiary, at Chester, established in 1887, and the Reform School at

nost vendree ame had fore. male ;) as oung ureh,

en to Chied at beral Instier inuston,

ished e Illi-; the thern vo of ained n the npartid the s were great State, irner. rouiloe fruiof an Pontiac, established in 1867. The combined cost of these institutions has been about \$2,000,000.

Possessing a soil unsurpassed in natural fertility; rituated between the Lakes and the greatest river of the continent, which connects it with the Gulf of Mexico, and stretching through five and a half degrees of the most desirable portion of the temperate zone, Illinois is primarily an agricultural State. In the variety and abundance of its products it is unsurpassed. In proportion to its area, it contains fewer acres of land unfit for cultivation than any other State in the Union. The State Board of Agriculture and the State Horticultural Society, aided by the connty societies, have been untiring in their efforts to promote the interests of cultivators of the soil and have accomplished much in that direction.

The agricultural and horticultural products include corn, wheat and the other varieties of grain; apples, peaches and small fruits—especially strawberries in the southern part; and every variety of garden vegetables common to the temperate zone. These products are easily marketed by means of the railroad lines which traverse every section of the State, and find a ready sale in Chicago, St. Louis and the smaller cities.

Owing to its geological formation it produces comparatively few minerals, but those found are most useful and are easily accessible: they include lead in the northwest and in the south; salt in the southeast; kaolin (clay suitable for the manufacture of porcelain), in the south; several varieties of building stone in different portions, with small deposits of iron in some of the southern counties. But the mineral which exists in the greatest abundance, and for which there is the largest demand, is the bituminous coal which underlies, in practically exhaustless abundance, more than half the area of the State. The development of its coal-mines has furnished a new and profitable industry for the employment of both labor and capital, besides transforming a region, originally purely agricultural, into one of the most desirable fields for manufacturing enterprises. The re-


ısti-

l behich five uperthe Iu t for Board y the smote ished

eorn, small every zone. ilroad ready

tively easily south; acture one iu of the ceatest is the astless evelopole incesides one of The re-





port of the Bureau of Labor Statistics for 1891<sup>\*\*</sup> shows that 918 mines were in operation during that year, in 57 counties of the State, employing a total of 32,951 persons, of whom 26,059 were miners. The total amount of coal mined was 15,660,698 tons, representing in value at the mines, \$14,237,974. The total product for ten years—from 1882 to 1891, inclusive,—was 130,-062,270 tons The estimated area of the coal fields of the State is 37,000 square miles.

The feasibility of uniting the waters of Lake Michigan with those of the Mississippi attracted the attention of the earliest explorers, and was made the subject of a report by Albert Gallatin, Secretary of the Treasury, as early as 1808, and by John C. Calhoun, Secretary of War, in 1819. The scheme began to be agitated in the State soon after its admission into the Union, being discussed in the messages of Governors Bond and Coles. The first legislation by Congress on the subject, was the passage of an act, March 30, 1822, "authorizing the State of Illinois to open a canal through the public lands to conneet the Illinois River with Lake Michigan"; this was followed, in 1827, by a grant of land amounting to about 300,000 acres, for the purpose of prosecuting the work. After the passage of various acts on the subject by the State Legislature-commencing in 1825-at the session of 1835 a loan of \$500,000 was authorized and the work began July 4, 1836. It languished, however, for years and it was not until April 10, 1848, that the first boat passed through the eanal from Lockport to Chicago; another passing through its whole length from La Salle to Chicago, a distance of 100 miles, on the twenty-third of the same month. The total amount expended in construction-including \$2,955,340 refunded to Chicago after the great fire-was \$9,-513.031, while the amount returned to the State up to 1879, was \$8,819,731, of which \$5,886,039 was from the sale of canal lands and the remainder from net earnings.

For years Illinois has stood in the front rank of States in

\*No later reports are accessible at the date of preparing this chapter.

### THE WHITE CITY-ILLINOIS.

the number and extent of its railroad lines. Its location in the heart of the continent and on the great highway of commerce between the Atlantic and Pacific; its uniformity of surface and the productiveness of its soil, with its rapidly increasing population and its growth of commercial and manufacturing cities, have rendered it a profitable and favorite field for this class of enterprise. Chimerical as afterward appeared the gigantic internal improvement scheme of 1836-7, its projectors dimly foresaw what has since been more than realized. They were simply mistaken as to the time and manner of the undertaking. They proposed to invest \$10,000,000 in the construction of half a dozen main lines of railroad which should reach every quarter of the State, and, in order to appease every section, commenced the work at as many different points as possible. The result was, that while they expended a vast sum of money, a section of only 58 miles of road-then known as the "Northern Cross"-was completed, extending from the Illinois River, at Meredosia, to Springfield. The first rail upon this was laid May 9, 1838; the first locomotive was placed upon it six months after; it was completed to Jacksonville, January 1, 1840, and to Springfield in May, 1842. Five years later it was sold to a Springfield banker for \$21,100, and being reconstructed, afterward became a part of what is now known as the great "Wabash System."\*

The Galena & Chicago Union Railroad, chartered at the same time as the Northern Cross, was commenced at Chicago almost immediately, but work was suspended in 1838. Nine years later it was resumed and in January, 1850, it was completed to Elgin, a distance of 42 miles; communication with Galena was obtained in 1854 by way of the Illinois Central from Freeport.<sup>‡</sup> This line was afterward extended to Fulton, Illinois, and b T length Count

part of T Spring and Sa and con to Joli amoun into the ment he now ra in the 1 miles a Th

1851 to to Chica lands by commen next fiv It has so of it, an Iowa, is The amo cent. tax April 30

of Lake Mi termination the first way taken from 60 miles to northerly co traveled, 200 trip in eight Shoul

a trip could from the New Advertiser,

 $<sup>^{*}</sup>$ A tran-way was built in St. Clair County by Ex-Gov. John Reynolds and his associates, in 1836-7, for the transportation of coal from the bluffs to St. Louis, but this was no part of the "internal improvement scheme" began by the State, being a private enterprise.

<sup>&</sup>lt;sup>†</sup>An interesting incident bearing upon this period in history, is the mention, in a Galena paper in 1829, under the head of "Galena Enterprise," of the passage of the first freighting expedition between Galena and Chicago. This was desribed as "Mr. Soulard's Mule team," which had recently returned "from Chicago near the sonthern-most bend

and became a part of the Chicago and Northwestern system.

The third road constructed was a section, thirteen miles in length, between Turner Junction and Aurora, in Du Page County, at first known as the, "Aurora branch railroad," now a part of the Chicago, Burlington & Quincy.

The section of the Chicago & Alton Railroad, from Alton to Springfield, was first chartered under the name of the "Alton and Sangamon," in 1847. Its construction was begun in 1852 and completed to Springfield in 1853; to Bloomington in 1854; to Joliet in 1856, and to Chicago in 1857, the original cost amounting to \$9,500.000. The various sections of this road came into the hands of the present company in 1862. Its management has been at once conservative and enterprising, and it now ranks as one of the most successful railroad enterprises in the land. It controls 848.98 miles of road, of which 586.36 miles are in Illinois.

The Illinois Central Railroad Company was organized in 1851 to construct a railroad from Cairo northward, with branches to Chicago and Dubuque, Iowa, and was based on the grant of lands by Congress to the State for that purpose. Work was commenced almost immediately and was prosecuted during the next five years, about 700 miles being constructed up to 1856. It has since acquired several branch roads in the State and out of it, and, with lines extending from New Orleans to Central Iowa, is one of the gigantic railroad corporations of the country. The amount paid by it into the State treasury in the seven per cent. tax upon its gross earnings, from October 31, 1855, to April 30, 1892, aggregated \$13,175,352.

the e bel the ition have nterernal esaw mply They alf a ter of d the t was, ouly -was sia, to 3; the s comld in anker part of it the iicago Nine s comwith

1 from

linois,

his assois was no private

on, in a

the first Soulard's

ost bend

Should a road be surveyed and marked on the best ground and the shortest distance, a trip could be performed in much less time. And if salt could be obtained at Chicago from the New York salt-works, it would be a profilable and advantageous trade."—Galena ditertiser, Sept. 14, 1829.

Other early railroad enterprises were the Terre Haute & Alton Railroad—now the St. Louis, Alton & Terre Haute—begun in 1852 and completed in 1854; the Chicago, Rock Island & Pacific, begun under the name of the Chicago & Rock Island, in 1852, and completed two years after; the Ohio & Mississippi, from East St. Louis to Cincinnati, completed in 1857, with an auxiliary line since constructed from Beardstown to Shawneetown, intersecting the main line at Flora; the St. Louis, Chicago & St. Paul; the Toledo, Peoria & Warsaw, etc. These roads have of late years been generally prosperous and have accomplished a vast work in the development of the country through which they pass.

The various lines of railroad in operation in Illinois number over sixty, many of them having numerous branches which have been absorbed since their original construction. Their total mileage in Illinois, according to the report of the Railroad and Warehouse Commission, for 1890, was 10,163 miles. During the past two years about 170 miles have been constructed, making the total mileage at the close of 1892, about 10,333. The growth of this class of enterprise in the State is indicated by the mileage at different decades, as follows:

Year.	Miles.	Year.	Miles.	
1850	III	1880	7,857	
1860	2,790	1890	10,163	
1870	4,823	189 <b>2</b>	10,333	

The following is a list of the principal railroad corporations operating in the State, with the number of miles under control of each in 1892:

NAME OF ROAD.	Total Mileage.	Mileage in State.
Atchison, Topeka & Santa Fe,	7, 106.14	285.8
Chicago & Alton,		586.36
Chicago, Burlington & Quincy,	2,139.41	1,236.80
Chicago & Eastern Illinois,	272.3	221.64
Chicago & Northwestern,	4,300.21	586.28
Chicago, Rock Island & Pacific,	3,131.6	236.5
Cleveland, Cincinnati, Chicago & St. Louis	2,324.8	697
Elgin, Joliet & Eastern,	165	144
Illinois Central,	2,989.09	1,395.55

#### ILLINOIS - BUILDING A STATE.

NAME OF ROAD.	Total Mileage.	Mileage in State.
Indianapolis, Decatur & Western,	152.5	74.8
Jacksonville Southeastern,	298.4	295.4
Lake Erie & Western	585.84	121.02
Louisville, Evansville & St. Louis,	. 350.3	140.8
Louisville & Nashville	. 2,906.1	179.67
Mobile & Ohio,	687.6	160.6
Ohio & Mississippi,	625.75	371.49
Peoria, Decatur & Evansville,	. 243	201
Rock Island & Peoria,	185	185
St. Louis, Chicago & St. Paul,	85	85
St. Louis, Alton & Terre Haute,	. 242	2.12
Terre Haute & Peoria,	. 144	1.4.1
Terre Haute & Indianapolis,	;60,6	158.3
Toledo, Peoria & Western,	230	230
Toledo, St. Louis & Kansas City,	.;51	172
Wabash,	1,834.4	726
Wisconsin Central,	. 851.15	59.62

Every county in the State but three is intersected by at least one line of railroad; the exceptions are Calhoun, Hardin and Pope.

Besides these, the Baltimore & Ohio; Chicago & Grand Trunk; Chicago, Milwaukee & St. Paul; Lake Shore & Michigan Southern; Michigan Central; Pittsburgh, Ft. Wayne & Chicago, though having a small extent of mileage in the State, do a large business in Illinois.

While the rapid growth of the State has influenced the building of railroads, still the influence of the railroad system upon the prosperity of the Commonwealth has been reciprocal, as is shown in the opening up of every section of it to cultivation, in its rapid increase in population, the growth of towns and cities, and the vast development of manufacturing enterprises. Beginning with a population of 34,620 on its admission to the Union, in 1818, in 1820 it had increased to 55,162; in 1830, to 157,445; in 1840, to 476,183; in 1850, to 851,470; in 1860, to 1,711,951; in 1870, to 2,539,891; in 1880, to 3,077,871; and in 1890, to 3,818,536-more than the entire population of the thirteen original States, and making it the third State in population in the Union, exceeded only by New York and Pennsylvania. The census of 1890 returned twenty-one cities in the State each with a population exceeding 10,000, against twelve of the same

x beınd nd, ppi, an W11, ) X lave ed a they

111111luich r toroad iring mak-The v the

tions butrol

ç


SQ


6.1 2.8

class in 1880. The ratio of increase in these in the preceding decade had been from twenty to more than one hundred per The city having the largest relative growth—not exceptcent. ing Chicago, which had extended its area by annexing several suburbs—was Joliet, followed by Elgin, Rockford and Aurora, in the order named. In each case the rapid growth was due largely to the development of manufacturing enterprises. Besides the cities named, the following have grown rapidly in importance as manufacturing centres: Springfield, Peoria, Bloomington, Moline, Oniney, Last St. Louis and Galesburg. Chicago and its suburbs, with Joliet, East St. Louis and Springfield, lead in iron and steel manufacture; Rockford, Springfield and Decatur in furniture and other forms of wood-work; Elgin, Rockford and Springfield, in watches; Chicago, Moline, Peoria, Rockford, Decatur and Springfield, in agricultural implements; while large quantities of various qualities of paper are manufactured at Rockford, Moline, Springfield and Riverton, Chicago and Kan-Immense stock-yards and packing-houses at Chicago kakee. and East St. Louis furnish a market for the live stock of the Mississippi valley and supply cured and canned meats for home and foreign consumption; the elevators of Chicago and East St. Louis store the grain of the Northwest, and the mills of Alton, Rockford, Quincy, Rock Island, Moline and other cities grind it into flour for the markets of the world.

The aggregate valuation of taxable property in the State in 1892, was \$831,310,306. As this was on an ackowledged basis of about 25 per cent. of the eash value, the real value of the whole property of the State will not fall short of \$,3,300,000,000. The proportion of the assessment falling upon railroads was \$77,108,390, and upon other corporations, \$6,549,202.

This chapter would be wanting in completeness did it fail to mention some of those who, as the original founders of the commonwealth, or, at a later period, its builders, protectors and defenders, have assisted to make Illinois what it is to-day. And first in order of time, if not in honor, should stand the name of





the cloquent orator of the Revolution, Patrick Henry, who, as Governor of Virginia, authorized the expedition which captured "the Illinois Country" from the British in 1778, and the intrepid and daring young Virginian, Col. George Rogers Clark, who carried the plan into execution. Henry thus became Illinois' first Governor.

Then, again, all honor is due to the men who gave form and vitality to the Ordinance of 1787---to Thomas Jefferson who formulated the prohibition of slavery in the Territory of the Northwest, which was finally passed in an amended and improved form; to Manasseh Cutler, the distinguished New England champion of popular education, who aided in its adoption; to Nathan Dane, the enlightened and sagacious statesman of Massachusetts, who composed and drafted the act, and to Richard Henry Lee of Virginia, and John Kean of South Carolina, whose votes assisted to enact it into law. The fact is none the less worthy of mention because Southern men, identified with the institution of slavery, contributed in the largest measure to the result. Neither can the services of Edwards, Territorial Governor, United States Senator and State executive, be forgotten; nor those of the frank and generous Pierre Menard, first Lieutenant-Governor; nor of Nathaniel Pope, Delegate in Congress, who won the soil on which Chicago stands for Illinois, and secured a perpetual inheritance for the common schools of the State; nor of Daniel P. Cook, the youthful and gifted Congressman, who won the first victory in Congress for the Illinois and Michigan Canal; nor of Governor Coles, the patriotic executive, who defeated the conspiracy to establish slavery in Illinois; nor his co-laborers-the pure, scholarly and judicial-minded Lockwood, Hooper Warren, the pioneer journalist, and Thomas Lippincott; nor of John McLean and Elias Kent Kane, in the United States Senate; nor of John Reynolds, Justice of the Supreme Court, Governor, Congressman, "Old Ranger" and historian; nor of the liberal and high-minded Duncan, Congressman and Governor; none of these can be deprived of the place which

has been assigned them in the history of the State. To a later period belonged Governor Ford, historian, and defender of the credit of the State; Trumbull and Douglas, each Secretary of State, Justice of the Supreme Court, Congressman and United States Senator; J. D. Caton, for twenty-two years on the Supreme bench; Sidney Breese, Justice of the Supreme Court. United States Senator and Speaker of the House of Representatives; Hardin, Baker and Bissell, Congressmen and soldiers of the Mexican War-the first falling at Buena Vista, the second, at Ball's Bluff in the War of the Rebellion, and the last becoming the first Republican Governor of Illinois Among the men who founded colonies and attracted new settlers, were Birkbeck and Flower of the English settlement in Edwards County, the Bonds of Monroe, the Lemens of St. Clair, the Judys of Madison, the Kinzies of old Fort Dearborn, and, of a later period, John Wood of Quincy, Dixon and Dement on Rock River, Gurdon S. Hubbard, the Clybourns, Beaubiens, Philo S. Carpenter, and others at Chicago.

Among educators, who founded and built up institutions, as well as wrote history, were the indefatigable John M. Peck, Edward Beecher, Julian M. Sturtevant, Jonathan B. Turner; Prof. Loomis and the Leverett Brothers of Shurtleff College; B. G. Roots, William H. Wells, Dr. Richard Edwards, Dr. Newton Bateman and a host of nameless teachers in log school-houses who gave direction to the minds of the future leaders of the State. Not less important were the labors of an army of pioneer ministers of various denominations who dispensed religious instruction to the scattered population.

On material lines, a vast work was accomplished by the engineers and capitalists who built up mercantile enterprises, projected and constructed railroads, founded cities and erected manufactories—as the Morrisons, Lamb and Mather, at Old Kaskaskia; Gooding, Buckland, Jenne and Morgan, Ogden, Turuer. Farnam and others.

Coming down to the period of the late War, the number who

#### ILLINOIS - BUILDING A STATE.

won a prominent place in history is vastly increased. Many of them surrendered their lives on southern battle-fields, including a Wallace, a Wyman, a Mulligan and many more. Others survived to serve the State in official stations, such as Logan, Oglesby, Palmer, Henderson, P. Sidney Post, Beveridge, Lippencott, Jesse J. Phillips, E. N. Bates, John C. and George W. Smith, McNulta, Rinaker, Fifer and scores of their comrades. A name with which to conjure among both soldiers and civilians, was that of the gifted Yates, Illinois' patriotic "War Governor." But two names from the ranks of Illinoisans have been assigned a higher place than all others, and have left a deeper impress upon the history of the State and the Nation; these are Ulysses S. Grant, the organizer of victory for the Union arms and conqueror of the Rebellion, and Abraham Lincoln, the Great Emancipator, the preserver of the Republic and its martyred President.

' the v of nited reme nited ives; f the nd, at ming n who k and Bonds m, the Wood . Hubothers

ater

ons, as ck, Ed-; Prof. ; B. G. Newton -houses of the of pioeligious

> by the rprises, erected Id Kas-Furner,

> > per who

# CHAPTER XIII.

### ILLINOIS OFFICIALS.

# LIST OF EXECUTIVE OFFICERS UNDER THE TERRITORIAL AND STATE GOVERNMENTS.



OV. ARTHUR ST. CLAIR was the first regularly appointed Governor of the Northwest Territory (of which Illinois then formed a part), receiving his appointment February 1, 1788, and serving until 1800, when Indiana Territory (including "the Illinois Country") was set off from Ohio. Gen. William Henry Harrison was then

(May 13, 1800) appointed Governor of the new Territory, continuing to serve so long as Illinois continued to be a part of it. By act of Congress of February 3, 1809, Illinois Territory was organized, and a few weeks later John Boyle of Kentucky, was appointed Territorial Governor, but declined. Ninian Edwards then (April 24, 1809) received the appointment and continued to serve until after the first State election, October, 1818.

The following were the other chief officers during the Territorial period:

Secretaries.—Nathaniel Pope, March 7, 1809, to December 17, 1816; Joseph Philips, December 17, 1816, to October 6, 1818.

Auditors of Public Accounts.—H. H. Maxwell, 1812–1816; Daniel P. Cook, January 13, 1816, to April, 1817; Robert Blackwell, April 5, 1817, to August, 1817; Elijah C. Berry, August 28, 1817, to October 9, 1818.

Attorneys-General.—Benjamin Doyle, July 24, 1809, to December, 1809; John J. Crittenden, December 30, 1809, to April, Illinois. 1810 jami: June

min \$

26; N L. D. Decem 1838– Janua to Man 1860, 1865–9 1873, elected 1877–8 Senato 1889–9 *Li* 

bard, 1. to Mar March 1834–6 Stinson Wells, 1849–53 Françis herty, 1 1873; Jo Glenn ( 1877–81

#### ILLINOIS - OFFICIALS.

1810; Thomas T. Crittenden, April 7, 1810, to October, 1810; Benjamin M. Piatt, October 29, 1810, to June, 1813; William Mears, June 23, 1813, to February 17, 1818.

Treasurer.—John Thomas, 1812–18.

Delegates to Congress.—Shadrach Boud, 1812-14; Benjamin Stephenson 1814-17 Nathaniel Pope, 1817-18.

#### STATE OFFICERS.

Governors.—Shadrach Bond, 1818–22; Edward Coles, 1822– 26; Ninian Edwards, 1826–30; John Reynolds, 1830–4; William L. D. Ewing (vice Reynolds, resigned), November 17, 1834, to December 3, 1834; Joseph Duncan, 1834–8; Thomas Carlin, 1838–42; Thomas Ford, 1842–6; Augustus C. French, 1846 to January, 1853; Joel A. Matteson, 1853–7; W. H. Bissell, 1857 to March 21, 1860; John Wood (vice Bissell, deceased), March, 1860, to January, 1861; Richard Yates, 1861–5; R. J. Oglesby, 1865–9: John M. Palmer, 1869–73; R. J. Oglesby, January 13, 1873, to January 23, 1873; John L. Beveridge (vice Oglesby, elected to United States Senate), 1873–7; Shelby M. Cullom, 1877–83; John M. Hamilton (vice Cullom, elected United States Senator), 1883–5; R. J. Oglesby, 1885–9; Joseph W. Fifer, 1889–93; John P. Altgeld, 1893—

Lieutenant-Governors.---Pierre Menard, 1818–22; A. F. Hubbard, 1822–6; William Kinney, 1826-30; Zadock Casey, 1830 to March I, 1833; W. L. D. Ewing (vice Casey, resigned), March I, 1833, to December 5, 1834; Alexander M. Jenkins, 1834–6; William H. Davidson (vice Jenkins, resigned), 1836–8; Stinson H. Anderson, 1838–42; John Moore, 1842–6; Joseph B. Wells, December, 1846, to January, 1849; William McMurtry, 1849–53; Gustavus Kcerner, 1853–7; John Wood, 1857–60; Françis A. Hoffman, 1861–5; Wm. Bross, 1865–9; John Dougherty, 1869–73; John L. Beveridge, January 13, to January 23, 1873; John Early (as President of Senate), 1873–5; A. A. Glenn (as President of Senate), 1875–7; Andrew Shuman, 1877–81; John M. Hamilton, 1881–3; William J. Campbell (as

L AND

t regnst Tera part), 38, and ory (inoff from as then ry, cont of it. ory was ky, was kdwards nued to

he Ter-

ecember 6, 1818. 2–1816; t Black-Angust

, to Deo April,

President of Senate), 1883–5; John C. Smith, 1885–9; Lyman B. Ray, 1889–93; Joseph B. Gill, 1893–

Secretaries of State.—Elias Kent Kane, 1818–22; Sannel D. Lockwood, December, 1822, to April, 1823; David Blackwell, 1823–4; Morris Birkbeck, October, 1824, to January, 1825; George Forquer, 1825–8; Alex. P. Field, 1828–40; Stephen A. Douglas, November, 1840, to February, 1841; Lyman Trumbull, 1841–3; Thompson Campbell, 1843–6; Horace S. Cooley, 1849–50; David L. Gregg, 1850–53; Alex. Starne, 1853–7; Ozias M. Hatch, 1857–65; Sharon Tyndale, 1865–9; Edward Rummel, 1869–73; George H. Harlow, 1873–81; Henry D. Dement, 1881–9; Isaac N. Pearson, 1889–93; William H. Hinrichsen, 1893—

Auditors of Public Accounts.—Elijah C. Berry, 1818-31; James T. B. Stapp, 1831-5; Levi Davis, 1835-41; James Shields, 1841--3; W. L. D. Ewing, 1843-5; Thomas H. Campbell, 1846-57; Jesse K. Dubois, 1857, to December, 1864; Orlin H. Miner, 1864-9; Charles E. Lippencott, 1869-77; Thos. B. Needles, 1877-81; Charles P. Swigert, 1881-9; C. W. Pavey, 1889-93; David Gore, 1893—

State Treasurers.—John Thomas, 1818–19; Rob't K. Me-Laughlin, 1819–23; Abner Field, 1823–7; James Hall, 1827–31; John Dement, 1831–6; Charles Gregory, 1836–7; John D. Whiteside, 1837–41; Milton Carpenter, 1841–8; John Moore, 1848–57; James Miller, 1857–9; William Butler, 1859–63; Alex. Starne, 1863–5; James H. Beveridge, 1865–7; George W. Smith, 1867–9; E. N. Bates, 1869–73; Edward Rutz, 1873–5; Thomas S. Ridgway, 1875–7; Edward Rutz, 1877–9; John C. Smith, 1879–81; Edward Rutz, 1881–3; John C. Smith, 1883–5; Jacob Gross, 1885–7; John R. Tanner, 1887–9; Charles Becker, 1889–91; Edward S. Wilson, 1891–3; Rufus N. Rausay, 1893–

Attorneys-General.—Daniel P. Cook, 1819; William Mears, 1819–21; S. D. Lockwood, 1821–3; James Turney, 1823–9; George Forquer, 1829–33; James Semple, 1833–4; N. W. Edwards, 1834–5; Jesse B. Thomas, 1835–6; W. B. Scales, 1836–7;

Ί severa I son; Monro ton; 1 Green 1823-Wabas cer, P Vermi Macon ham, J 1836---1837son; 18 Jersey, liamsor Richlan Pulaski -Ford. Th

Usher F. Linder, 1837–8; George W. Olney, 1838–9; W. Kitchell, 1839–40; Josiah Lamborn, 1840–3; James Allen McDougall, 1843–6; David B. Campbell, 1846; Robert G. Ingersoll, 1867–9; Washington Bushnell, 1869–73; James K. Edsall, 1873–81; James McCartney, 1881–5; George Hunt, 1885–93; M. T. Moloney, 1893–

Superintendents of Public Instruction.—N. W Edwards, 1854-7; Wm. H. Powell, 1857-9; Newton Bateman, 1859-63; John P. Brooks, 1863-5; Newton Bateman, 1865-75; Samuel W. Etter, 1875-9; James P. Slade, 1879-83; Henry Raab, 1883-7; Richard Edwards, 1887-91; Henry Raab, 1891—

#### ORGANIZATION OF COUNTIES.

The following table shows the date of organization of the several counties of the State:

1809-Randolph, St. Clair; 1812-Gallatin, Johnson, Madison; 1814-Edwards; 1815-White; 1816-Crawford, Jackson, Monroe, Pope; 1817-Bond; 1818-Frauklin, Union, Washington; 1819-Alexander, Clark, Jefferson, Wayne; 1821-Fayette, Greene, Hamilton, Lawrence, Montgomery, Pike, Sangamon; 1823-Edgar, Fulton, Marion, Morgan; 1824-Clay, Clinton, Wabash; 1825-Adams, Calhoun, Hancock, Henry, Knox, Mercer, Peoria, Putnam, Schuyler, Warren; 1826-McDouough, Vermilion; 1827-Jo Daviess, Perry, Shelby, Tazewell; 1829-Macon, Macoupin; 1830—Coles, McLean; 1831—Cook, Effingham, Jasper, La Salle, Rock Island; 1833-Champaign, Iroquois; 1836---Kane, McHenry, Ogle, Whiteside, Will, Winnebago; 1837-Boone, Bureau, Cass, DeKalb, Livingston, Stephenson; 1839-Brown, Carroll, Christian, DeWitt, DnPage, Hardin, Jersey, Lake, Lee, Logan, Marshall, Menard, Scott, Stark, Wilhamson; 1841-Grundy, Henderson, Kendall, Mason, Piatt, Richland, Woodford; 1843-Cumberland, Massae, Moultrie, Pulaski; 1847-Saline; 1851--Kankakee; 1857-Douglas; 1859 -Ford.

The settled portion of the "Illinois Country" was organized

man

nmel awell, 1825; en A. nbull, 9–50; as M. mmel, ement, chsen,

18–31; James npbell, lin H. os. B. Pavey,


X. Me27-31;
hn D.
Moore,
Alex.
Smith,
homas
Smith,
Jacob
Becker,
1893Mears,
823-9;
V. Ed\$36-7;


into "Illinois County" for the purposes of government, by the Virginia House of Delegates, a few months after the conquest of Illinois by Col. George Rogers Clark, in 1778. After the organization of the Northwest-Territory (1780) this region was reorganized and received the name of St. Clair County, after the first Governor, who had been appointed in 1788. Randolph, the second county, was set off in 1795, both being then under the jurisdiction of the Northwest-Territory. No further changes were made in the county organization in the "Illinois Country" until after the organization of Illinois Territory.



1.ERIDA

by the uest of organiorganie first he sece juriss were y"un-





# Illinois Institutions.

# FORT SHERIDAN — THE ART INSTITUTE — THE ARMOUR MISSION — THE ARMOUR INSTITUTE — THE UNIVERSITY OF CHICAGO.

HE inception of a Government Post at Chicago originated with Gen. Philip Henry Sheridan, who suggested to prominent citizens the importance of there locating a military school. On April 25, 1885, Gen. John M. Schofield, while attending a dinner given under the auspices of the Commercial Club of Chicago, in the course of his remarks expressed the same thought which

was made the subject of discussion by the Club on May 25th. On March 27th, of the following year, the matter was still further debated and a committee appointed to carefully consider the advisability of establishing a Fort. The report of this committee was favorable to the enterprise, and was, in effect, that steps should at once be taken by the Club to secure the necessary funds to purchase a suitable location.

About this time a committee was delegated by General Sheridan to examine certain sites which were reported desirable, and, as the result of their investigation, the station of Highwood, on Lake Michigan, about twenty-one miles north of Cook County Court-house, was selected. The Commercial Club, at all times interested in the welfare of the city, headed the subscription by contributing liberally, to which were appended the names of about four hundred business men of Chicago, so that, in addi-Illinois.

tion to the purchase price, \$300,000, \$13,045 was subscribed, which amount was returned, *pro-rata*, to all contributors.

In October, 1887, the land, which consisted of 633.32 acres, was purchased and a deed of the same transferred to the United States Government, on which to establish a military post, the location being named Fort Sheridan, in honor of the General whose thought first found expression in favor of the enterprise.

The site is one of the most picturesque and beautiful in the vicinity of Chicago, and, in fact, it would be difficult to find in any location one surpassing it in the attractiveness of its surroundings. The climate is not severe in winter, while the cooling breezes which blow from the Lake renders it one of the most delightful of summer resorts.

In 1888 Congress made the first appropriation for improvements, since which time seventy-one buildings have been erected, upon which, together with the improvements of streets, water supply, etc., there have been expended more than one million dollars.

The Fort is under command of Col. Robert E. A, Crofton, whose staff and garrison consist of 602 men belonging to the Fifteenth Regiment and Battery E, and two troops of the Seventh Cavalry, comprising 120 men.

Colonel Crofton has been in continuous service since the breaking out of the Civil War. In 1861 he was appointed Captain, and was made Lieutenant-Colonel in 1879 while serving on the frontier. In 1886 he was promoted to the rank of Colonel and placed in command of the famous Fifteenth Regiment, serving with it continuously from that time. Colonel Crofton is deserving of all the respect and esteem which is everywhere and at all times accorded to him by officers and soldiers; his promotions were well merited, being no more than a just ackowledgement of faithful service.

Lieut.-Col. Samnel Ovenshine and Maj. C. M. Bailey are next in command. Of Col. Crofton's staff, 1st Lieut. Will T. May is Regimental Adjutant, and 1st Lieut. J. A. Maney. Regimental Quartermaster. an of re th for pro tha ful bei

sett join Lie in M first vice onel 1864 parti Virg must

the r 1867 was his c Com he d Perce in th dier-O for fiv partm

#### ILLINOIS-INSTITUTIONS.

The history of the Fifteenth Regiment is an interesting one and, to those who have served in its ranks, the past is not devoid of stirring events. It was organized by act of Congress in 1861, reorganized in 1866, and again reorganized by consolidation with the Thirty-fifth Regiment. For sixteen years after the close of the Civil War its services were required in New Mexico, California, Arizona and Dakota, and its record is one of which to be prond; in fact, so hazardous and trying were these campaigns that it is generally acknowledged that the gallant "Fifteenth" is fully entitled to the best the government affords, Fort Sheridan being among the favorite posts.

Gen. Nelson A. Miles was born in Westminster, Massachusetts, August 8, 1839. At the outbreak of the Civil War he joined the Twenty-second Massachusetts Volunteers as Second Lieutenant, but was soon promoted to the rank of Captain, and in May, 1862, was appointed Lieutenant-Colonel of the Sixtyfirst New York Volunteers, in acknowledgement of gallant service. After the battle of Antietam he rose to the rank of Colonel, in September, 1862, and was brevetted Brigadier-General in 1864 for meritorious conduct throughout the campaign, and particularly for gallantry at the engagement at Ream's Station, Virginia. He was made Major-General in October, 1865, and mustered out of service in September, 1866.

As Colonel of the Fortieth Infantry, General Miles entered the reorganized army, but was brevetted Major-General, March 2, 1867, for gallant service at the battle of Chancell rsville. He was transferred to the Fifth Infantry in 1869, and at this date his career as an Indian fighter began by the subjugation of the Comanches and Kiowas in the Staked Plains country. In 1876 he drove Sitting Bull from Montana, and captured the Nez Perces, under chief Joseph, and, in 1878, subdued the Bannocks in the National Park. In 1880 he received the rank of Brigadier-General and commanded the Department of the Columbia for five years. In 1885 he was placed in command of the Department of the Missouri, where his services in Arizona, against

tibed,

acres, Juited t, the eneral rprise. in the ind in ts sure coole most

nproveerected, ter supdollars. Crofton, to the Seventh

nce the ed Capving on Colonel nt, servofton is nere aud promoowledge-

iley are Will T. Maney,

the savages, were crowned with the same success as attended his former expeditions against the savage tribes of the Northwest country. On the cessation of these hostilities, he was placed in charge of the Division of the Pacific, was promoted to rank of Major-General April 5, 1890, and, in September of the same year, was placed in command of the Department of the Missouri, reaching Chicago September 20, 1890. The campaign against the Sionx and the subjugation of the "ghost dances" are the latest testimonials of his effective measures in Indian warfare.

Through the efficient services of General Miles, Fort Sheridan has added much to its importance as a post. Among the improvements may be noted the bicycle corps, which has been found especially efficient as a messenger service. The ambulance corps and life-saving service have also been greatly improved during the present successful administration of Gen. Nelson A. Miles of the Division of the Missouri.

#### THE ART INSTITUTE.

The Art Institute of Chicago was incorporated, under the laws of Illinois, May 24, 1879, " for the purpose of maintaining a School and Museum of Art," and affords full courses of instruction in academic drawing and painting, sculpture, decorative designing and architecture. Students are admitted at any time without examination, and are classified according to their attainments after a month's attendance; each pupil is advanced individually, no time being prescribed for the course.

The School of Drawing and Painting is divided into four sections, elementary, intermediate, antique and life, the average beginner requiring about eight months to reach the antique class, when he is first permitted to use color, although a few exceptions are made to this rule. The regular Diploma is conferred upon those who have held the rank of Life Student for two years, a silver medal being awarded in cases of extraordinary merit.

Instructions are given in illustrating, for which the whole

train pupi vario of le requi term studi indiv

of th is ope Short fine e positi of the to Ch \$50,00 value '1

one of Journa teen h for the graphs and is more t tions o of the Old W in Anne Ea

ing a f Madiso ground erected,

#### ILLINOIS- INSTITUTIONS.

training of the school is a direct preparation, and many advanced pupils are at all times engaged in this work, for publications of various kinds. The course of Anatomy consists of two series of lectures—of about twenty each—yearly, the students being required to submit to a written examination at the close of each term. Classes in Decorative Designing are conducted upon the studio system, and the instruction is varied to suit the needs of individual cases.

The School of Architecture was founded in 1889 and is one of the most important departments of the Institute. Its course is open to both men and women, and is almost identical with the Short Course of the Massachusetts Institute of Technology. A fine collection of architectural casts, sent to the Columbian Exposition by the French Government, is to become the property of the Institute at the close of the Fair. The cost of bringing to Chicago the "Trocadero Collection," as it is called, was \$50,000, and it is by far the finest in the United States, while its value to the Institute can scarcely be overrated.

The Art Library was established in 1879, and now forms one of the important features of the school. The current Art Journals are kept on file, and books to the number of about thirteen hundred constitute both a circulating and reference library for the students. A complete collection of large carbon photographs, known as autotypes, is a recent purchase by the Trustees and is a most important accession to the library. It consists of more than eighteen thousand subjects, and includes reproductions of the most celebrated paintings, drawings and sculptures of the great masters, such as are found in the museums of the Old World, end being the only complete collection of the kind in America, its value is proportionately enhanced.

Early in 1891 the city of Chicago passed an ordinance granting a tract of land on the Lake Front, between Jackson and Madison streets, for the site of a Museum of Art, and upon this ground the permanent home of the Art Institute has been crected, although it is to be occupied during the Exposition by

his west 1 in k of anne ouri, ainst a the re. herig the been lance coved on A.

r the ining of inecorat any their anced

erage elass, xeepferred r two linary

four

whole

the various World's Fair Congresses which convene at that time. The means for carrying forward the plans of the Trustees were obtained from the sale of real estate belonging to the Institute, which netted about \$265,000; from the World's Columbian Exposition, which offered \$200,000 for the use of the building for Congresses from May 1st to November 1, 1893, and from private subscriptions amounting to \$120,000.

The ownership of the building is vested in the city of Chicago, but the right to occupy the same is given to the Art Institute so long as certain conditions are observed.

The building is described as "in style Italian Renaissance, the details classic, and of the Ionie and Corinthian orders." It is 320 feet long, with a depth of 208 feet including projections. It is two stories in height above the basement, and is without towe, or dome. The plan is rectangular, enclosing two squares, which will ultimately be used, the one as an audience room and the other as a library. The great staircase in the center of the building, with the main halls above and below, form the striking features of the interior. Every object has been subordinated to securing the best rooms for exhibition, with reference to light and simplicity of arrangement, and the architects have succeeded in this direction and, at the same time, furnished a dignified and imposing exterior. The material used is Bedford limestope, with a foundation of granite.

The President of the Institute is Charles L. Hutchinson; Director, W. M. R. French. With a full corps of competent teachers and lecturers, the best of material, models, costumes, still-life objects, library, etc., every facility is afforded the student for a thorough education in art.

#### THE ARMOUR MISSION.

Among the places of interest about which a stranger inquires when visiting the city of Chicago is the Armour Mission. This institution is the outgrowth of the City Mission, founded in November, 1886, to which Joseph F. Armour, who died in


time. were titute, Exng for m pri-


of Chie Art

ssance, s." It ctions. vithout quares, ni, and of the triking ated to ght and ded in ed and estone,

linson; 1petent tumes, tudent

ger inission. onnded ied in





1881, bequeathed \$100,000. Becoming at once much interested in carrying forward the purposes of his brother, Mr. Philip D. Armour increased the bequest to \$1,000,000, and incorporated the Armour Mission Company under the laws of Illinois. With characteristic business foresight Mr. Armour sought to provide a constant revenue for this enterprise, and purchased ground and erected tenement buildings, containing over two hundred apartments, the rental of which is applied to the support of the Mission.

Mr. Armour loves chilrdren, and his sympathes aud a helping hand are ever extended to assist those who would help themselves. He believes in the importance of early training and surroundings to develop the highest manhood and womanhood, and puts his theories into practice by providing for the temporal as well as spiritual well-being of the people with whom he is associated. Armour Mission is unsectarian and is open to all, "regardless of race or creed," and here a great Sunday-school assembles, the Auditorium accommodating twenty-five hundred people. Connected with the Mission are a day nursery, a kindergarten, an industrial school and free medical dispensary. A night school also affords an opportunity for study to those whose "daily bread" depends entirely upon their own exertions, and who would otherwise be deprived of all educational advantages.

#### THE ARMOUR INSTITUTE.

Armour Institute, Mr. P. D. Armour's splendid contribution to the cause of education, originally had in view industrial training for boys and girls rather than the comprehensive scheme of technical education to which it is now committed. Some of the purely industrial features are retained, nor is their importance slighted. But the latter form of organization is due to a conviction of the need in Chicago of a school for high-cless technical instruction. These two ideas have happily influenced each other, giving to the industrial work, as planned, a more thoroughly scientific basis, and making the technical departments

senools for the practical application of science and not mainly for theoretical instruction. It will be a specific aim of the Institute to produce men capable of addressing themselves in a practical and efficient manner to the solution of the various engineering problems.

The plan of organization of departments secures unity, together with the largest expression of individuality. The Academic Department co-ordinates all the *curricula* of preparatory and technical studies and embraces the Scientific Academy, which has a Latin, a Science, and a Technical course, and fits students for colleges in general, and for the advanced courses of Armour Institute in particular, and the Technical College, in which are included the advanced technical courses, each four years in length. Courses in Mechanical, Electrical, Mining, and Civil Engineering have already been established. The technical work of each course is conducted in a separate department, each being exclusively under the charge of its own director.

The equipment is of the completest description and includes, besides the scientific apparatus, a fine Gymnasium, a Technical Museum, and a choice Library, which already has over ten thousand carefully chosen volumes.

The officers of the Armour Institute are:

Frank W. Gunsaulus, D. D., President.

Thomas C. Roney, A. M., Director of the Academic Department.

Earnest W. Cooke, Director of the Department of Mechanical Engineering.

Wilber M. Stine, M. S., Director of the Department of Mining Engineering.

Mrs. Mary A. Hull, Director of the Department of Domestic Arts.

Miss Katharine L. Sharp, Ph.M., B. L. S., Director of the Department of Library Science.

Miss Eva B. Whitmore, Director of the Normal Department of Kindergartens.


nainly Instiin a arious

ty, toe Acaratory .demy, .d fits rses of ollege, .ch four 1g, and .chnical .t, cach

cludes, chnical ver ten

ic Delechantent of omestic of the trtment





Philip D. Armour was born in Stockbridge Hills, New York, May 16, 1832, and in country schools and the Academy at Watertown received such education as fitted him to enter the business world when he became of age. In 1852 he joined a California party, and made the long overland journey to the "far West," where he remained four years. After reaching home, he almost immediately turned westward, settling in Milwaukee, Wisconsin, where he entered into a partnership with Frederick B. Miles, in the commission business. He afterward became associated with John Plankinton, of that City, and their united efforts built up an enormous grain and provision trade.

Mr. Armour has many business interests, being director and principal stockholder of the Chicago, Milwaukee & St. Paul Railway, as well as heading the greatest elevator combination in the world, and in Lake transportation controlling one of the largest companies. It is through his packing enterprise, however, that he is most widely known, the main plant of which is located at the Union Stock Yards, Chicago, and the second largest, at Kansas City, Missouri, in the various branches of which business about 17,000 men, boys and women are employed.

Mr. Armour was married in 1862 to Miss Malvina Belle Ogden, of Cincinnati, and together they have lovingly journeyed, while two sons, Jonathan Ogden and Philip D. Armour, Jr., have been sharers of the comfortable but unostentations home. Mr. Armour is methodical in his habits, and is a constant example of industry to the thousands of employes connected with the vast establishments of which he is the head and chief. As to his kindness of heart, the Mission and Institute speak more eloquently than written volumes, ever testifying of the philanthropic purposes which actuate his daily life.

#### THE UNIVERSITY OF CHICAGO.

The name, University of Chicago, has long been a familiar one, although the present institution was not projected prior to 1888. In 1855 several citizens of Chicago called upon Stephen

A. Douglas and presented the idea of securing for the city an institution of higher learning, and, as a result of this meeting, Mr. Douglas donated ten acres of land for a campus, and a charter was granted to the University of Chicago in 1857, the laying of the corner-stone, which occurred on the fourth of July of that year, being an event of great interest. The building, when completed, was an imposing granite structure, occupying a portion of the grounds belonging to the Douglas homestead, and was supplied with the necessary class-rooms, dormitories, halls, library, parlors, professors' rooms, etc., and all the conveniences which were obtainable at that date. In 1886 the University passed into the hands of an insurance company, and was thereafter occupied by tenants of every description until January, 1889, when the walls were razed, and the material used in the construction of other buildings.

In 1888, Professor Harper, now President of the institution, conferred with John D. Rockefeller, and at the close of that year presented to the Baptist Board of Education a proposition "to establish an educational institution upon a broader and more liberal basis than that of any other college or university in this country." The subject was presented to a committee of prominent men in the spring of 1889, and Chicago chosen as the seat of the Institution.

Mr. Rockefeller's conditional gift of \$600,000 was supplemented by the \$400,000 which he required of others, and, in addition, \$15,000 in books and \$125,000 in land was also contributed. In September, 1890, the University of Chicago was incorporated under the laws of Illinois, Dr. William Rainey Harper, of Yale, accepting the presidency.

Again Mr. Rockefeller generously contributed to the institution, giving \$1,000,000, "conditioned upon the Baptist Union Theological Seminary at Morgan Park—a suburb of Chicago being made the Divinity School of the new University, and that an Academy be organized," which proposition was immediately accepted. first Dor form first enro in el \$900 term whic

Stree ton 2 cons: Jack: Field and Univ

dona first 000, Scho Mr. S tion; Chica Labo of Cl for w Rust. Mars citize most togetl cago,

The erection of the buildings began November 26, 1891, the first being a four story Recitation Building  $168 \times 85$  feet, and Dormitory Buildings for the University and Divinity School, the former costing \$210,000. This institution, which admitted its first pupils in October, 1892, has at the present time a large enrollment of students, and one hundred and twenty instructors in charge. Seven buildings have been completed, at a cost of \$900,000, and it is estimated that, by the opening of the October term, 1893, five more will be ready for occupancy, the cost of which will aggregate \$2,000,000.

The University of Chicago is located between Fifty-seventh Street on the north and Midway Plaisance on the south, Lexington Avenue on the east and Ellis Avenue on the west, the tract, consisting of twenty-five acres, lying between Washington and Jackson Parks. The original site was donated by Marshall Field, though some additions have been made thereto by purchase and the vacating of land by the city, which now gives to the University an undivided tract.

In addition to the gifts of Mr. Rockefeller, other generous donations have been made. The estate of William B. Ogdenfirst Mayor of Chicago-has contributed to the University \$700,-000, which amount will be used to establish the Ogden Scientific School; the Kent Chemical Laboratory has been provided for by Mr. S. A. Kent of Chicago, who donated \$200,000 to the institution; the Walker Museum, costing \$100,000, is the gift of another Chicago citizen, Mr. George C. Walker; the Ryerson Physical Laboratory, costing \$200,000, is a donation of Martin A. Ryerson of Chicago, and is now in process of construction; Rust Hall. for which the amount of \$70,000 was furnished by Maj. H. A. Rust, and the Field Biological Laboratory, a contribution of Marshall Field, costing \$250,000, are also donations of Chicago citizens. The Yerkes Laboratory will contain the largest and most powerful telescope in the world, for the purchase of which, together with the construction of the tower, Mr. Yerkes of Chicago, donated \$500,000. The lenses of this wonderful telescope

an ineting, charaying of that n comortion d was lls, liiences versity therenuary, in the

tution, at year on "to ore libin this promhe seat

supplend, in so congo was Rainey

e insti-Union cago— 1d that diately are forty-two inches in diameter, and will cost \$46,000 when ready for mounting.

The ladies of Chicago have also interested themselves in this new University, and several have generously donated means to further the cause, among them being Mrs. Henrietta Snell, Mrs. Mary Beecher, Mrs. N. S. Foster and Mrs. E. G. Kelly, and the buildings for which their donations provide are either in process of construction or will be erected in the near future.

The University is organized into four distinct divisions: the University proper, the University Extension, the University Library and Museum, and the University Press. The University proper includes Schools, Academies and Colleges; the University Extention is organized into six Departments lecture-study, class-work, correspondence, examination, library and training; the University Library and Museum embrace the General Library and General Museum and all apparatus and material pertaining thereto, and the University F ess includes the Departments of Printing, Publication and Purchase.

The Divinity School is open to students of all denominations of Christians, and prepares them for the ministry, for missionary fields or for Christian teachers.

princ

he w

worth

ready

Chris

Ninet

herois cause T doing King, and h Zion, "glad

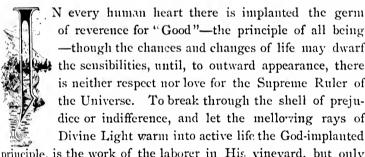
I

The question of co-education of the sexes was seriously and earnestly considered at the inception of the enterprise, and resulted in the adoption of a section in its charter obliging the University "to provide, impart and furnish opportunities for all departments of higher education, to persons of both sexes, on equal terms."

# Religion.

DWIGHT L. MOODY-BISHOP J. L. SPAULDING.

#### DWIGHT LYMAN MOODY.



of reverence for "Good"-the principle of all being -though the chances and changes of life may dwarf the sensibilities, until, to outward appearance, there is neither respect nor love for the Supreme Ruler of the Universe. To break through the shell of prejudice or indifference, and let the melloving rays of Divine Light warm into active life the God-implanted principle, is the work of the laborer in His vineyard, but only he who can forget self and speak truth for Truth's sake, is worthy of the plaudit: "Well done, good and faithful servant."

In all the ages of the world there have been those who were ready to *die* for the cause rearest their hearts, and we honor the Christian martyrs who perished for conviction's sake. The Nineteenth Century-no less than the past-demands religious heroism, but it is required of us that we *live* and not die for the cause of Christ and His Truth.

The religious denominations of this age have done and are doing a noble work. They are holding aloft the banner of the King, and welcoming beneath its ample folds the world's "weary and heavy laden." One of the watchmen upon the towers of Zion, whose voice has been heard in many lands, proclaiming "glad tidings of great joy," is Dwight Lyman Moody, who Illinois.

when

es in neans Mrs. id the rocess

sions: ersity Unis; the entsibrary .ce the s and les the

nations ionary

ly and und reng the for all es, 011 speaks to the people and the people listen, because he takes them by the hand and calls them "brother."

The subject of this sketch was born in Northfield, Massachusetts, in 1837, and is therefore in the fifty-seventh year of his age. Earnest years they have ever been, from the period of early life, spent upon the little plat of ground on the mountain side-the family home-to the more eventful ones which followed. At four he was left fatherless, and the family, then consisting of seven children, were under a mother's watchful guidance, the oldest child being but thirteen years of age; and tender, indeed, must be the recollections of that mother's care and love, since upon her devolved the management of affairs, and the principal education of her family. The district school afforded the only instruction outside of home-teaching, and at the ag of seventeen Mr. Moody's school days were over, and he eng ' in business as a salesman in a boot and shoe store in Boston. He there attended the Congregational church, and afterward became a member of that denomination.

He was only nineteen years of age when he followed a strong inclination to seek a western home, and in Chicago soon became identified with the Plymouth Congregational Church, and began the career of a home missionary, hiring several pews, and attracting hither the young men of the city to hear the word of God. From this small beginning grew the thought of Sunday School work and the establishment of one on a broad basis, his talent being especially directed to missionary labors, where his efforts were crowned with abundant success.

Other cities and towns were sharers in the "glad tidings," and Mr. Moody, with his co-worker, Mr. Sankey, went fearlessly forward, recruiting the army of the Lord and giving Him the glory. In 1872, Europe was visited, and the Old World responded to the invitation, and thousands enlisted under the "banner of the Cross."

While many Nations have been the field of his earnest labors, Illinois, and particularly Chicago, is his home, and here has the ilar rais con Mr. are of 1 life

a te Lyn

chui of P

Wor see o from Illin ing occas more want inter giver dioce were Illino fifty-o of M ligiot olies, hospi

#### ILLINOIS - RELIGION.

has been erected a church, the building of which has engaged the thoughts of a greater number of people than any other similar structure in the world. Brick by brick the walls were raised, and each one in all the vast edifice stands for an earnest contributor to the cause of Christ. A preacher for the people is Mr. Moody. Simple his diction, but eagnest and enthusiastic are his words. Denominational lines fall before the earnestness of his appeal for better living, for practical Christianity, for a life hid with Christ in God

"Let not thy left hand know what thy right hand doeth" is a text which finds its true interpretation in the life of Dwight Lyman Moody.

### BISHOP SPALDING.

One of the most interesting personages in the Catholic church in America to-day is the Rt. Rev. J. L. Spalding, Bishop of Peoria, Illinois.

His appointment as President of the Catholie Exibit at the World's Fair, the connection of his name with the archiepiscopal see of St. Louis, as well as the vigorous pastoral recently issued from his pen in the name of the Archbishop and Bishops of Illinois, have brought him so prominently before the public during the past few weeks that the Colorado Catholic thinks the occasion opportune for giving a brief sketch of his life and the more important acts of his career as priest and bishop, which for want of space we cannot in detail publish, though it is of a most interesting ch hat the important work to which he has given his energies was in organizing the new and scattered diocese of Peoria, and it showed the good judgment of those who were responsible for his appointment. The thirty-two counties of Illinois, which at that time comprised the diocese of Peoria, had fifty-one churches scattered over a territory as large as the State of Massachusetts, twenty-eight priests, few schools and no religious institutions. To-day the diocese has over 100,000 Catholies, 180 churches, 142 priests, fifty schools and academies, seven hospitals, two orphan asylums and a prosperous college.

#### them

lassaof his od of intain lowed, ing of e, the ndeed, since ncipal e only sevenn busie there came a

owed a to soon Church, 1 pews, 1e word Sunday sis, his ere his

dings," trlessly im the orld ree"ban-

iest laid here

Bishop Spalding, with his well known modesty, gives credit for all this good work to the priests of the diocese, but it is well known whose hand has guided all the work, whose wise councils and hearty encouragement has been so large a part of the success attained. It is not often that close students and those who love to dwell with the master minds of the past and present are very successful in the ordinary affairs of life. Bishop Spalding is a brilliant exception to this rule. His practical shrewdness and clear-ent business tact have made his opinion on business matters highly valued and much sought after by men of the world.

That the efforts of Archbishop Ireland, Bishop Spalding and those associated with them were eminently successful can be seen in the thrifty Catholic population in the parts of Minnesota and Nebraska where their colonies were located.

Those who have once read one of his works seek with avidity all further productions of his pen. This longing is expressed so much better than we can say it by the editor of the *Catholic Union and Times*, that we reproduce here in full his remarks on the subject:

"The charm of Bishop Spalding's writings—both in prose and verse—is that he never repeats himself. 'The world abounds to-day with literary pushers who display a woeful poverty of originality. Once read, you have their entire stock in trade; for in all their after efforts there is nothing but the same old thought trotted out to do magazine or newspaper service in a sort of newfangled verbose dress. The cool imposition of such writers is not more surprising than the patient endurance of the public with such shallow pretense. How different the Bishop of Peoria! His thoughts are copious, clear and deep as the waters of a limpid spring, and, while heart and brain are bathed in their crystalline flow, there is ever a quenchless longing and a sigh of the soul for more."

His principal productions not mentioned elsewhere in this article are "Essays and Reviews," "Education and the Higher Life," and "Lectures and Discourses." He is not a frequent, but

### alwa vers

Spal educ our their force deav One light tion are 1 of oi expe whic only when also, cheri be loo of th wise ( rick i study heart "May by his

#### ILLINOIS - RELIGION.

always a valued and much-sought-for contributor in prose and verse to our best magazines and reviews.

We must not close this sketch without referring to Bishop Spalding's efforts to erect in this country a school for the higher education of Catholic youth, both lay and cleric. He saw that our educational institutions were merely preparatory, fitting their students for the ordinary affairs of life, but leaving no forces in reserve for times of emergency. This deficiency he endeavored to supply by the erection of a Catholic University. One would imagine that such a project would be hailed with delight as soon as broached, especially when along with the proposition were offered the funds necessary to carry it into effect. We are nevertheless compelled to record the fact that the foundation of our Catholic University met with opposition where it was least expected, and that its inauguration was attended by obstacles which at times threatened to destroy it. Bishop Spalding in this only experienced the reception met with by his illustrious uncle when he founded the American college at Louvain. Like him also, be snatched success from the jaws of defeat, and placed his cherished institution on such a firm basis that it can no longer be looked upon as an experiment. His appointment as president of the Catholic Educational Exhibit at the World's Fair was a wise one. Whether he be appointed to succeed Archbishop Kenrick in St. Louis, or be permitted to pursue in peace his life of study in Peoria the Colorado Catholic believes that it echoes the heart-felt wish of all who may read these lines when it says: "May he long be spared to the church in America, to strengthen by his voice and pen the sacred cause of God and truth."

redit well neils ccess love very is a s and utters

g and 111 be 1esota

vidity ressed *atholic* ·ks ou

prose onnds rty of e; for ought f newers is public eoria! limpid calline ie soul

n this Tigher ut, but

# Illinois Societies.

GRAND ARMY OF THE REPUBLIC — YOUNG MEN'S CHRISTIAN ASSOCIATION — WOMEN'S CHRISTIAN TEMPERANCE UNION — CHRISTIAN ENDEAVOR — EPWORTH LEAGUE.

#### GRAND ARMY OF THE REPUBLIC.



Illinois.

HE first Grand Army Post in the United States was organized at Decatur, in this State, April 6, 1866, with Gen. Isaac C. Pugh as Commander. The Department of Illinois was organized July 12, 1866, at Springfield, and Gen. John W. Palmer was elected the first Department Commander. The history of the Grand Army, in the State which gave it birth, is one of struggle

and misfortune. Although there were reported to be about 330 Posts in the State in 1869, two years later the number had decreased to less than twenty-five, and a little later the number was narrowed down to only one—Nevins Post, now Number 1, at Rockford. Since that time the Department has steadily gained in numbers and influence, and in 1892 was represented at the National Encampment by 620 Posts. The membership, December 31, 1891, was 32,984, and the deaths reported for the year were 477.

The Women's Relief Corps is reported in excellent condition and in hearty sympathy with the Grand Army, in whose charitable labors they are co-workers. The Sons and Daughters of Veterans are also faithfully carrying forward the ministry of love inaugurated by their honored sires. sist Swa stat to n vidi a bi to be linui

ation enou in th weat

for bu 1889 562 a comm

Illino State. 1858, voted great due in ceived cago. God, d other a T tending and 18

#### ILLINOIS - SOCIETIES.

At the Department Encampment in 1884 a committee consisting of Post Department Commanders H. Hilliard, E. D. Swain, J. W. Burst and T. G. Lawler, was appointed to obtain statistics as to the number of dependent soldiers in the State; to memoralize the Legislature on the necessity of at once providing a Heme for the comfort of these veterans, and to prepare a bill for the consideration of the Legislature covering the objects to be accomplished, in order that a Home could be provided for a limited number of veterans at the earliest date.

The committee secured from the Legislature an appropriation of \$200,000 for the construction of the buildings, and enough cottages were built to accommodate all veterans who were in the charitable institutions of the State before the severe cold weather of the late fall came upon them.

The Legislature of 1886 and 1887 made an appropriation for buildings and maintenance and the total appropriations up to 1889 were \$605,500. The number of inmates at that date was 562 and cottages have since been constructed, increasing the accommodations to 750 men.

#### THE YOUNG MEN'S CHRISTIAN ASSOCIATION.

The growth of Young Men's Christian Association work in Illinois is a most noteworthy feature of the history of this great State. The first Association organized was at Chicago, in June, 1858, largely under the leadership of Mr. D. L. Moody, who devoted his energies to this line of work for some years. The great work which he has accomplished and is accomplishing is due in no small measure to the training and development received while in the Young Men's Christian Association of Chicago. He has spoken thus of the Association: "It has, under God, done more in developing me for christian work than any other agency."

The growth during the next twenty years was steady, extending into many of the important cities of the State. In 1869 and 1870 a closer supervision of the Association was taken up,

TIAN

States oril 6, under. July n W. Comiy, in nggle it 330 id deer was Rockied in ht the Deceme year

> condiwhose ghters try of

Mr. Robert Weldensall, Western Secretary of the International Committee, devoting much time to traveling in the State and organizing and directing Associations in their work. In 1877 Mr. C. M. Morton was secured as State Secretary for Illinois; after three years of faithful service he resigned to take up general evangelistic work. In June, 1880, Mr. J. E. Brown was secured as State Secretary, and under his able leadership the Association work has steadily grown and prospered. There are now but three cities with over ten thousand population in the State which are without a well-equipped Young Men's Christian Association. The lines of work maintained are numerous and varied, as the following brief outline shows:

Socially-through pleasant, home-like quarters, social gatherings, games and entertainments.

Physically—through gymnasiums, athletics, out-door sports, bath-rooms, health talks, etc.

Intellectually-through lectures, practical talks, reading rooms, and educational classes, giving evening instruction in practical studies.

Spiritually-through Gospel meetings and Bible classes, Christian friendship, and direction into church relations.

In addition to these the association is helpful to young men in finding suitable boarding places, in securing employment, by visitation and care in sickness and in many other ways.

The Associations are also organized among young men in the small towns, where a necessarily circumscribed, but not unimportant, work is accomplished. Associations also exist in thirty of the leading colleges of the State, where systematic and thorough work by christian students is being organized and conducted. A number of Railroad Branches also exist, and the prospect for the further organization of this department is encouraging, as a number of the leading Railroad corporations are asking that pleasant rooms with christian influence be established for their men at important division points. Another interesting feature is the system of corresponding members of the State As-

ional and 1877 nois; e up n was p the e are n the istian s and

social

sports,


eading ion in

lasses,

g men nt, by

ten in at not xist in tic and ad conad the is enons are plished resting ate As-





#### ILLINOIS - SOCIETIES.

sociation, in towns where no Association exists. The plan is to secure a capable christian man in every town, who is the official representative of the Association for his community. Whenever a young man leaves his town to locate in a large city or to enter college, he is supplied with a note introducing him to the Young Men's Christian Association where he goes, so that he may be cordially welcomed to the privileges there.

There are at present (June 1893) ninety-nine Associations in the State, beside 364 towns having corresponding members.

The Associations, at their annual State Convention, appoint a State Executive Committee consiting of twenty-seven leading business men from all parts of the State, who have charge of the supervision and extension of the work. They employ a corps of secretaries, consisting of the State Secretary (having general supervision of the whole field), a traveling secretary for the city and railroad Associations, for the college departments and for the village Associations; also a Financial Secretary, Secretary for the Corresponding Membership Department and an Office Secretary.

The Young Men's Christian Association is recognized as a special department of church work, confining its efforts to young men. It is established by the churches, supported by the churches and governed by the churches, being interdenominational in its work. Pastors everywhere bear testimony as to its value. The total membership in the State is 14,000.

## WOMAN'S CHRISTIAN TEMPERANCE UNION.

The organization of the Woman's Christian Temperance Union for Illinois was effected in 1874, the first Annual Convention being held at Bloomington, in October of that year. The State officers for 1892–93 are: President, Mrs. Louise S. Rounds, Chicago; Vice-President, Mrs. Daisy H. Carlock, Hudson; Corresponding Secretary, Miss Mary C. Gregory, Chicago; Recording Secretary, Mrs. Carrie L. Grout, Rockford; Treasurer, Mrs. Amelia E. Sanford, Bloomington.

Illinois is divided into eventy Districts, which are practically identical with the Congressional Districts of the State, with presidents in the order named: Mrs. Theo. Basset, Grand Crossing; Mrs. M. A. Gordon, Chicago; Mrs. H. L. Clarke, Chicago; Mrs. T. C. Reiley, Evanston; Miss Emma Norton, Marengo; Miss M. Lena Morrow, Freeport; Mrs. E. F. Reed, Geneseo; Mrs. V. M. Taxis, Gardner; Miss Lucy P. Gaston, Lacon; Mrs. Elizabeth G. Hibben, Peoria; Miss Emma Bell, Warsaw; Mrs. Wm. P. Kuhl, Beardstown; Mrs. Don. R. Frazer, (*pro tem.*), Springfield; Miss Margaret Crissey, Decatur; Mrs. Clara F. Gould, Windsor; Mrs. M. K. West, Edwardsville; Mrs. M. C. Board, Harrisburg; Mrs. M. A. Phillips, Carbondale.

Again, there are County Organizations, with their presidents, the counties being divided into auxilliaries. As reported at the last convention, which met in October, 1892, at Dauville, there were 800 Unions in the State, and a membership of 16,000, Illinois standing third in rank in the United States, New York holding first and Ohio second place.

The various Departments of work are placed in charge of Superintendents, who report at the annual convention the results of their labors, and encouraging indeed are these statements of progress, as made by the earnest women who are identified with this good cause.

The Chicago Central Union may be mentioned, in this connection, as doing a noble work through its several Missions. From twenty-five to thirty children are cared for daily at the nursery of the Bethesda Mission, which has also a free kindergarten with a regular attendance of about forty pupils. Sunday School is held at this Mission and is well attended, as are also the evening meetings at the same place. Hope Mission and reading-room, for Scandinavians, sustrins a gospel temperance meeting every evening, and Sunday-school every Sunday, at which latter gathering about eight thousand children have been present during the past year. Anchorage Mission, for Women, has same garte datee the p cago 800, This Flow larly

ance

۲ Bloot electe delega attend sixty was o New Ί 1892-Presid Mills, C. A. Thoma Depart intende Bloom Ca Pr Ba Me

168

£

#### ILLINOIS - SOCIETIES.

has placed in good positions several hundred girls during the same period. Talcott Mission has also a day nursery and kindergarten, and, for the year 1892, 10,000 children were accommodated in the Home and about 14,000 meals were given away to the poor of the district. The cost of Mission work of the Chicago Central Union, for the year ending October, 1892, was \$10,-800, which amount was raised by subscriptions and donations. This Union has also other Departments of work, such as a Flower Mission, Press Work and Franchise, in charge of regularly appointed Superintendents.

The State Headquarters of the Woman's Christian Temperance Union are at Room 1101, "The Temple," Chicago.

#### SOCIETY OF CHRISTIAN ENDEAVOR.

The State organization was perfected in October, 1886, at Bloomington, Illinois, at which time Chas. B. Holdrege was elected president. At the first State Convention about thirty delegates were present; in 1892, two thousand representatives attended the International meeting in New York, out of the sixty thousand membership in the State at that time, and Illinois was only surpassed in the number of societies by the States of New York and Pennsylvania.

The officers of the Illinois Christian Endeavor Union for 1892-3, are: President, Chas. B. Holdrege, Chicago; Vice-President, Hope Reed Cody, Chicago; Secretary, Charles F. Mills, Springfield; Treasurer, F. D. Rugg, Champaign; Auditor, C. A. Chappell, Chicago; State Superintendent Junior Work, Thomas Wainright, Chicago; State Superintendent Missionary Department, Miss Frances B. Patterson, Chicago; State Superintendent Normal Department (Bible Study), J. D. Templeton, Bloomington. The following are the Advisory Board:

Congregational—Rev. J. M. Sturtevant, D. D., Galesburg. Presbyterian—Rev. W. H. Penhallegon, D. D., Decatur. Baptist—Rev. L. A. Crandall, D. D., Chicago. Methodist—Rev. W. O. Shepard, D. D., Rockford.

practi-State, Grand Clarke, Norton, Reed, on, Laa Bell, Frazer, ; Mrs. t; Mrs. e; Mrs. le. r presireported )anville,

16,000, w York

narge of e results nents of led with

his conlissions. z at the kinder-Sunday are also ion and perance iday, at ve been Women,

Christian—Rev. G. A. Miller, Normal. Cumberland Presbyterian—Rev. R. M. Tinnon, D.D., Lincoln. Methodist Protestant—Rev. A. H. Widney, Cuba. Lutheran—Rev. M. F. Troxell, D. D., Springfield. Reformed Episcopal—Rev. M. Fairly, Peoria. United Presbyterian—Rev. John Knox Montgomery, Sparta.

Vice-President of the United Society for Illinois—Rt. Rev. Charles Edward Cheney, D. D., Chicago.

#### EPWORTH LEAGUE.

A week after the formation of the Epworth League an enthusiastic speaker predicted that within five years 5,000 chapters would be organized. At the time it seemed a daring assertion, but figures prove that the speaker did not over-estimate its wonderful growth, since in less than four years over 10,000 chapters have been organized in one religious denomination (the Methodist) alone.

Illinois has been bearing well her part in point of numbers and interest. The first State Convention was held in Chicago, July 18, 1892, at the Centenary Methodist Episcopal Church, and about 1,000 delegates were present. The closing services of the convention were conducted at the Auditorium, which was filled with interested listeners.

The State has at present about 1,200 ehapters, averaging fifty members each, with officers, as follow: President, H. V. Holt, Evanston; First Vice-President, Chas. E. Piper, Chicago; Second Vice-President, A. G. Johnson, Galesburg; Third Vice-President, R. G. Hobbs, Champaign; Fourth Vice-President, R. W. Ropiequet, Belleville; Sectary, F. H Cumming, Galva; Treasurer, J. R. Lindgun, Chicago.

The Epworth *Herald* is the official organ of the League and is published weekly in Chicago, Joseph F. Berry editing the interesting sheet. The central office of the Epworth League is located at 57 Washington street, Chicago.

Lincoln. Sparta. t. Rev. an enhapters sertion, its wonhapters Methodumbers Chicago, Church, services ich was veraging H. V. hicago; rd Viceresident, , Galva; gue and the inague is

