Technical and Bibliographic Notes/Notes techniques et bibliographiques

The Institute has attempted to obtain the best original copy available for filming. Features of this copy which may be bibliographically unique, which may alter any of the images in the reproduction, or which may significantly change the usual method of filming, are checked below.

L'Institut a microfilmé le meilleur exemplaire qu'il lui a été possible de se procurer. Les détails de cet exemplaire qui sont peut-être uniques du point de vue bibliographique, qui peuvent modifier une image reproduite, ou qui peuvent exiger une modification dans la méthode normale de filmage sont indiqués ci-dessous.

T tr

T

P

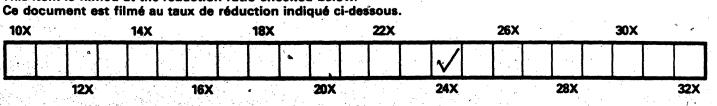
0

ĩ

ſ b

8 C t

	Coloured covers/ Couverture de couleur		Coloured pages/ Pages de couleur
· · ·			
	Covers damaged/ Couverture endommagée		Pages damaged/ Pages endommagées
	Covers restored and/or laminated/ Couverture restaurée et/ou pelliculée		Pages restored and/or laminated/ Pages restaurées et/ou pelliculées
	Cover title missing/ Le titre de couverture manque		Pages discoloured, stained or foxed/ Pages décolorées, tachetées ou piquées
	Coloured maps/ Cartes géographiques en couleur		Pages detached/ Pages détachées
	Coloured ink (i.e. other than blue or black)/ Encre de couleur (i.e. autre que bleue ou noire)		Showthrough/ Transparence
	Coloured plates and/or illustrations/ Planches et/ou illustrations en couleur		Quality of print varies/ Qualité inégale de l'impression
	Bound with other material/ Relié avec d'autres documents		Includes supplementary material/ Comprend du matériel supplémentaire
	Tight binding may cause shadows or distortion along interior margin/ La re liure serrée peut causer de l'ombre ou de la		Only edition available/ Seule édition disponible
	distortion le long de la marge intérieure		Pages wholly or partially obscured by errata slips, tissues, etc., have been refilmed to
	Blank leaves added during restoration may appear within the text. Whenever possible, these have been omitted from filming/ Il se peut que certaines pages blanches ajoutées lors d'une restauration apparaissent dans le texte, mais, lorsque cela était possible, ces pages n'ont pas été filmées.	. J	ensure the best possible image/ Les pages totalement ou partiellement obscurcies par un feuillet d'errata, une pelure, etc., ont été filmées à nouveau de façon à obtenir la meilleure image possible.
	Additional comments:/ Commentaires supplémentaires:	*	
•			



This item is filmed at the reduction ratio checked below/

ETHNOGRAPHICAL ALBUM

OF THE

NORTH PACIFIC COASTS OF AMERICA AND ASIA

Jesup North Pacific Expedition

PART I.

NEW YORK AMERICAN MUSEUM OF NATURAL HISTORY

1900

		C	CONT	ENTS	5						,	
												PLATE
	THOMPSON INDIANS		• •			• •	· ·	•	•			. I
,	THOMPSON INDIANS		• •	•			•	•		•	•	. 2
	THOMPSON INDIANS					• •	•	• .		•		• 3
	THOMPSON INDIANS	• •	• ••				• •	•	•	•	•	• 4
	THOMPSON INDIANS	•	• •	•	•	• • •	•	•	• .	•	• •	• 5
	THOMPSON INDIANS				. • .		•	•	•	•		. 6
•	THOMPSON INDIANS			•	•	• •	• .	•	•	•	•	: 7
	THOMPSON INDIANS		• •		•	• • •	•	•	•		•	. 8
	THOMPSON INDIANS		• •	•	•	• •		•	•	•	•	• 9
	THOMPSON INDIANS		• •	•	• .		•		•	•	•	. 10
	THOMPSON INDIAN. CHILD AND SHUSWAP INDIAN	N .		•	•	• •	•	•	•	•	•	. 11
	SHUSWAP INDIAN		• •	•	•	• •	• *.	. •	•	•	•	. 12
	SHUSWAP INDIAN	•	• •	•	, •	••••	•	•	••	•	•	. 13
	SHUSWAP INDIANS	· -	• •	• •	•	• •	•	•	•	•	•	· 14
	HALF-BLOOD SHUSWAP INDIANS		• •	•	•	• •	•	•	•	•	•	. 15
	THOMPSON RIVER AT SPENCES BRIDGE		• •	•	•	• •	, •	•		•	•	. 16 🤝
	THE COYOTE ROCKS NEAR SPENCES BRIDGE .	•	• • •	•	•	•	•	•	•	•	•	. 17
	ROCK IN NICOLA VALLEY		• •	· •	•	•	•	•	. •	•	•	. 18
	UNDERGROUND HOUSE, NICOLA VALLEY			•	•	• ••	•	•	•,	•	•	. 19
	RUINS OF UNDERGROUND HOUSE, NICOLA VALLE	Y.	• •	•	•	•••	•	•	•	•	•	. 20 .
		•	• •	•	• .,	• •	•	•	•	•	•	. 21
	FRAMEWORK OF LODGE, THOMPSON INDIANS .	•	• •	•	•	•	•	•	•	•	•	. 22
	FRAMEWORK OF SWEAT-LODGE, THOMPSON INDIA		•`•	•	•	• •	•	•	• 、	•	•	. 23
	FRAMEWORK OF SWEAT-LODGE, NICOLA VALLEY.		• • •	•	•	• •	•	•	•	• •	•	. 24
	LILLOOET INDIANS		• •	. ·	•	•••	•	•	•	•.	•	. 25
	LILLOOET INDIANS	•	•	• •	•	• •	.•	•	•	•	•	. 26
	LILLOOET INDIANS	•	• •	•	. •	• •	. •	• •	•	•	•	. 27
	LILLOOET INDIANS	. •	• •	• •	•	• •	•	•	•	•	•	. 28

ETHNOGRAPHICAL ALBUM

OF THE

NORTH PACIFIC COASTS OF AMERICA AND ASIA

PLATES I-II. THOMPSON INDIANS. — The Thompson Indians speak a language belonging to the Salishan stock. They inhabit the southern interior of British Columbia around the confluence of Fraser and Thompson Rivers. In type they resemble other tribes inhabiting the plateaus of southern British Columbia. They are rather short of stature. Their heads are broad, though small. Their faces are narrow, as compared to those of the Coast Indians, and the nose is in most cases of a marked Indian type. Following is a list of average measurements obtained from a series of seventy men and sixty-five women:—

					,				-		MEN	•	WOMEN	
											mm.		mm.	
Stature .	•		•	•	•			•			1634		1540	
Length of he	ad.	• '	•	•					•		186		179	•
Breadth of h	ead		•				•.				156	- I	150	
Breadth of fa	ace.		•		••				•		147		139	
Height of fa	ce.	•	•	•		•	•	. •	•	•	120		112	~

A full description of the customs of these Indians has been published in the "Memoirs of the American Museum of Natural History," under the title "The Thompson Indians of British Columbia," by James Teit. The plates are reproduced from negatives taken by Mr. Harlan I. Smith.

PLATES 12-15. SHUSWAP INDIANS. — The Shuswap Indians speak a language closely related to that of the Thompson Indians. It also belongs to the Salishan stock. They inhabit a large portion of the interior of British Columbia, extending in a general way from the upper course of Thompson River northwestward to the upper course of Fraser River. They are divided into a number of bands. The individuals represented on Plates 12-15 belong to the Kamloops band, who inhabit the region near the confluence of North and South Thompson Rivers. In type the Shuswap Indians are quite similar to the Thompson Indians. The plates are reproduced from negatives taken by Mr. Harlan I. Smith.

- 3

ALBUM OF THE NORTH PACIFIC COAST.

PLATE 16. THOMPSON RIVER AT SPENCES BRIDGE.—Reproduced from a photograph taken by Mr. Harlan I. Smith.

PLATE 17. THE COVOTE ROCKS. — The Thompson Indians, who inhabit the region around Spences Bridge, have traditions in regard to many rocks and bowlders of remarkable shape found in their country. According to their beliefs, they are transformed beings. The three rocks shown on this plate are believed to be the Coyote, his wife, and her basket, transformed into stone. Reproduced from a photograph taken by Mr. Harlan I. Smith.

PLATE 18. ROCK IN NICOLA VALLEY. — The trail up Nicola Valley leads past the foot of the 'igh cliffs shown on this plate. The Indians were in the habit of shooting arrows toward the top of the cliff to test their strength. Reproduced from a negative taken by Mr. Harlan I. Smith.

う

PLATES 19, 20. UNDERGROUND HOUSE, NICOLA VALLEY. — In former times the Thompson Indians lived in underground houses which were supported by four heavy beams. Access was had through a hole in the top by means of a ladder. The plate shows the ruins of one of the last houses of this kind in existence. The details of construction of the house are recognized on Plate 20. Reproduced from negatives taken by Mr. Harlan I. Smith.

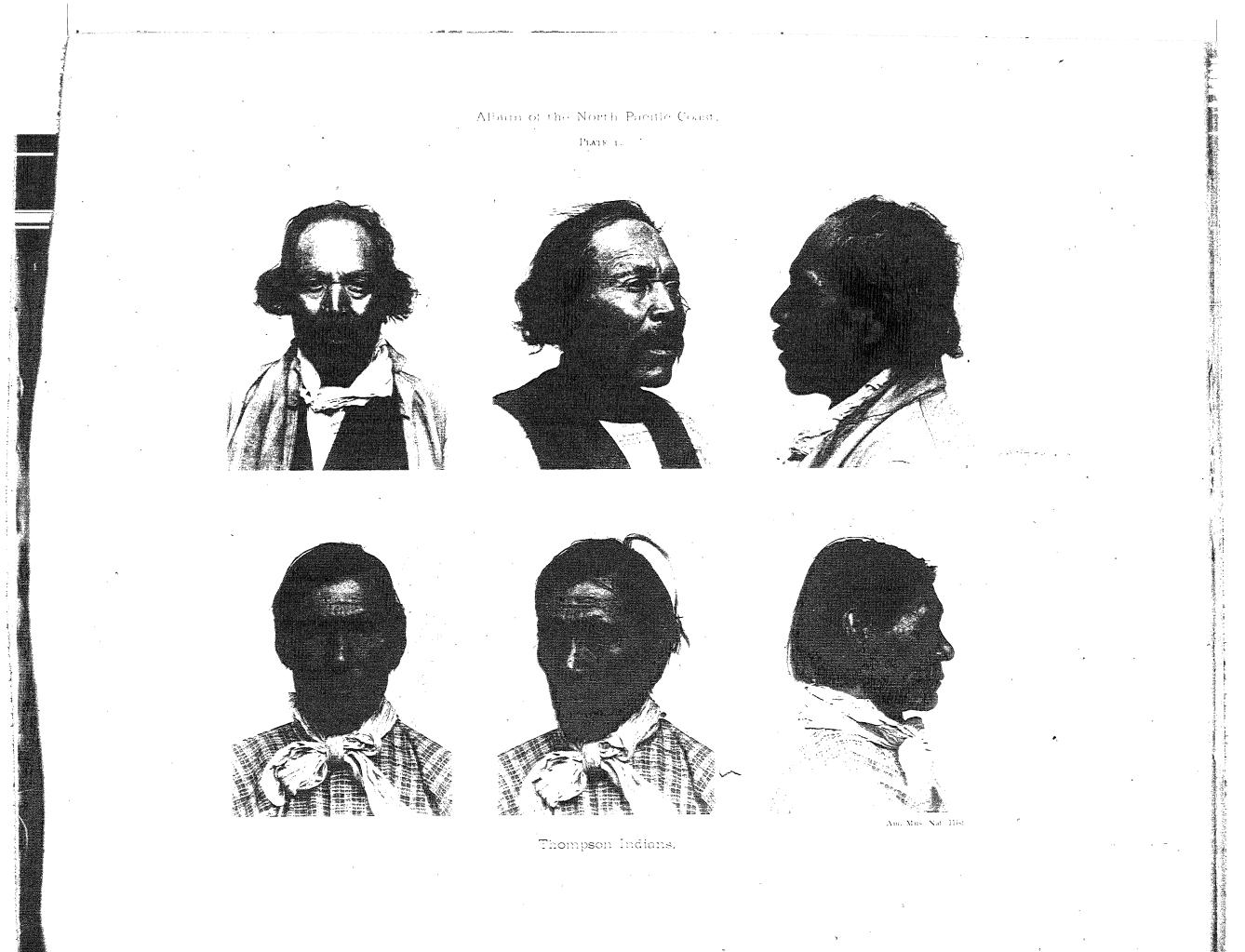
PLATES 21, 22. FRAMEWORK. OF LODGE, THOMPSON INDIANS. — In summer the Thompson Indians live in lodges covered with mats. Several styles of lodges are in use. Some have a somewhat rectangular ground plan (Plate 21), while others are conical, like the tents of the Plains Indians (Plate 22). On the tree to the right in Plate 22 a number of cradles may be seen suspended from the branches. It is customary among these Indians, after the children have outgrown their cradles, to suspend the latter on branches of trees. The cradles are never used for more than one child. Reproduced from negatives taken by Mr. Harlan I. Smith.

PLATES 23, 24. FRAMEWORK OF SWEAT-LODGE. — The Thompson Indians use the sweat-lodge quite extensively. It is generally made of supple wands both ends of which are stuck into the ground (Plate 23),

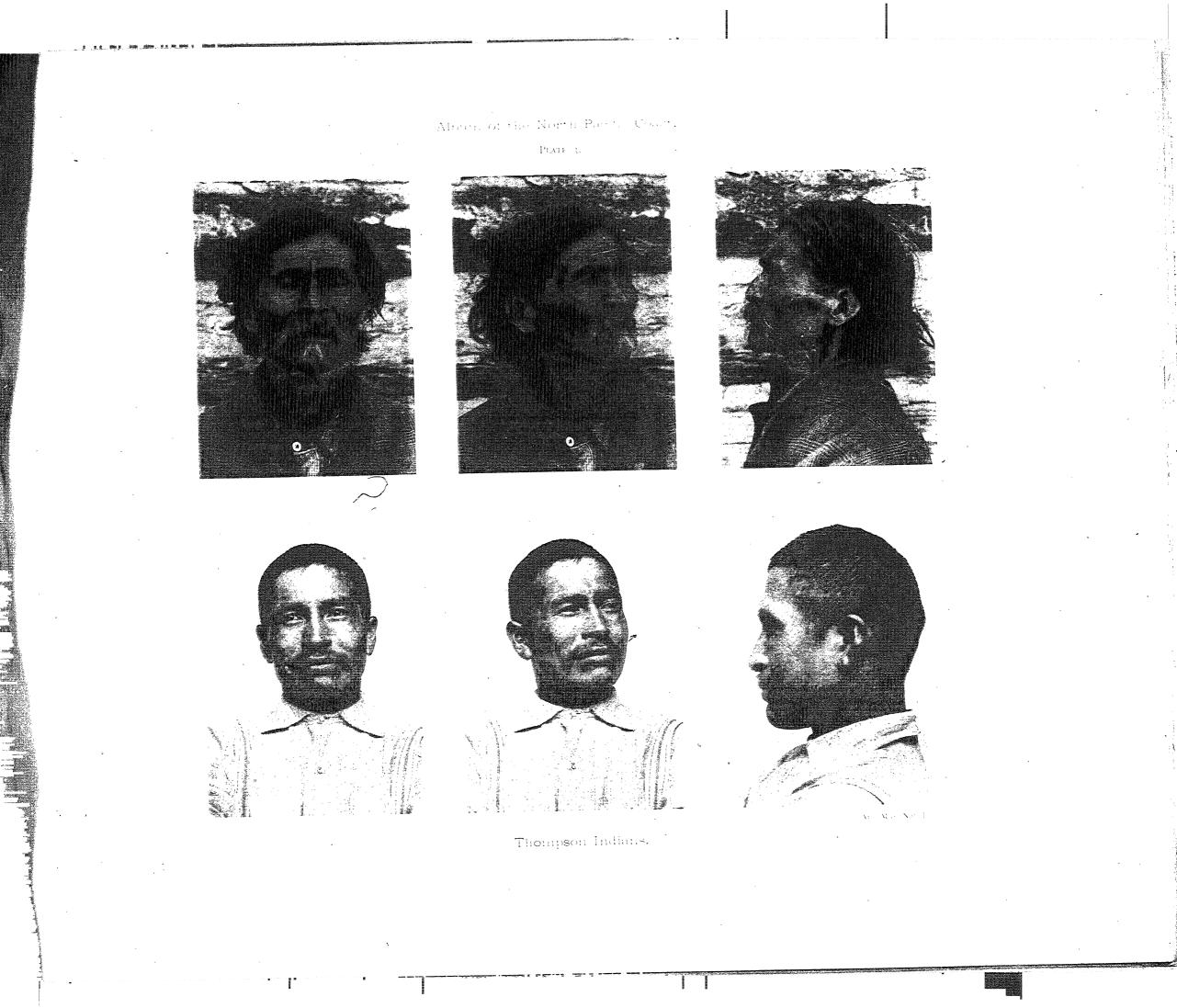
ALBUM OF THE NORTH PACIFIC COAST.


or sometimes of poles arranged in the form of a small conical tent (Plate 24). The framework is covered with mats or other material. A fire is lighted outside of the lodge, in which stones are heated. When hot, these are put into the lodge, which is covered over. The person who wants to take a sweat-bath crawls into the lodge, and sprinkles water on the hot stones. After he has staid inside for a sufficient length of time, he takes a plunge in cold water. Reproduced from negatives taken by Mr. Harlan I. Smith.

PLATES 25-28. LILLOOET INDIANS. — The Lillooet Indians speak a language of the Salishan stock, which is closely related to the languages of the Thompson and Shuswap Indians. They inhabit a valley extending from Harrison Lake northward to Fraser River. They present a very peculiar type. They are very short of stature, and their heads differ remarkably from those of the neighboring tribes. The heads are small and very broad. Their faces also are broader than those of other tribes of the interior. This may be due to intermixture with Coast tribes. The plates are reproduced from negatives taken by Mr. Roland B. Dixon.

















.

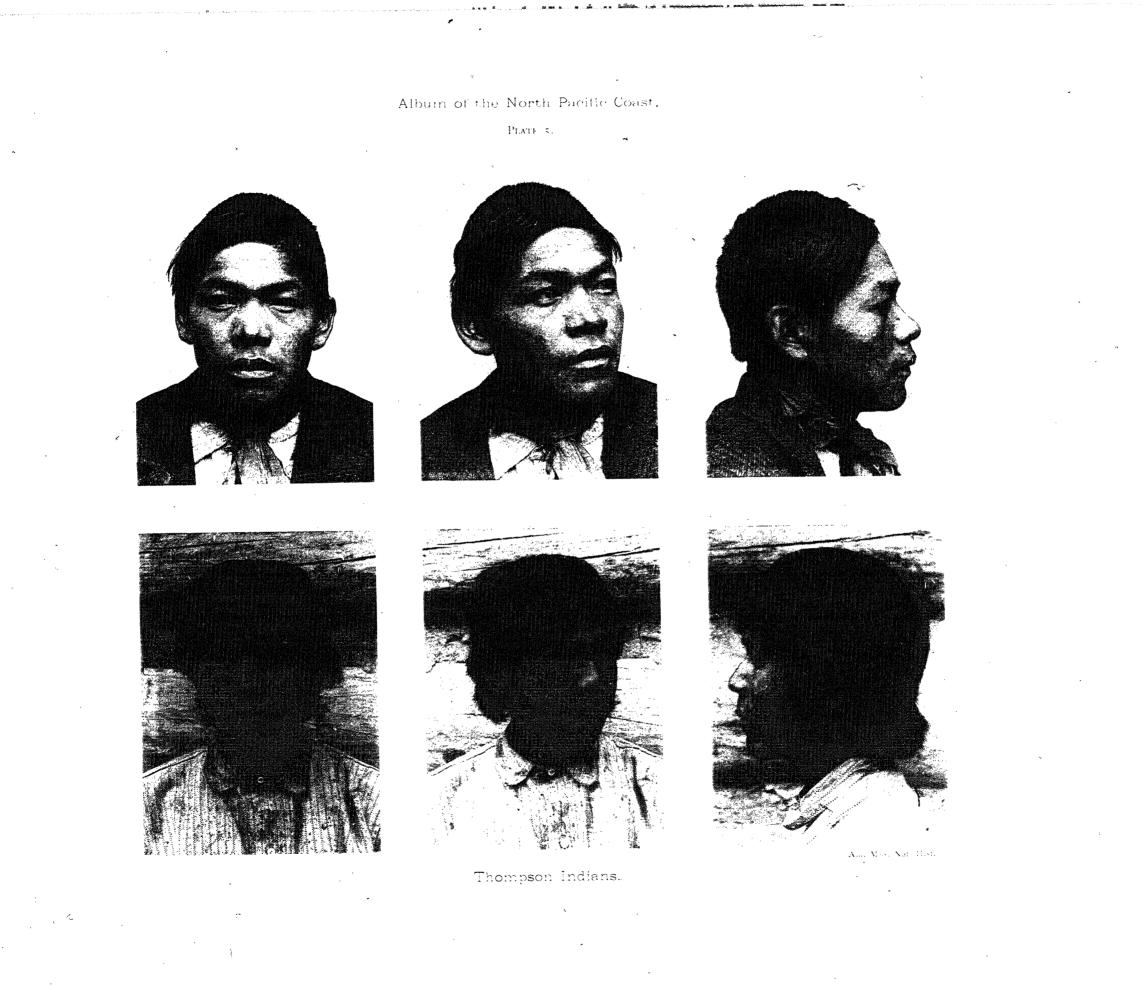


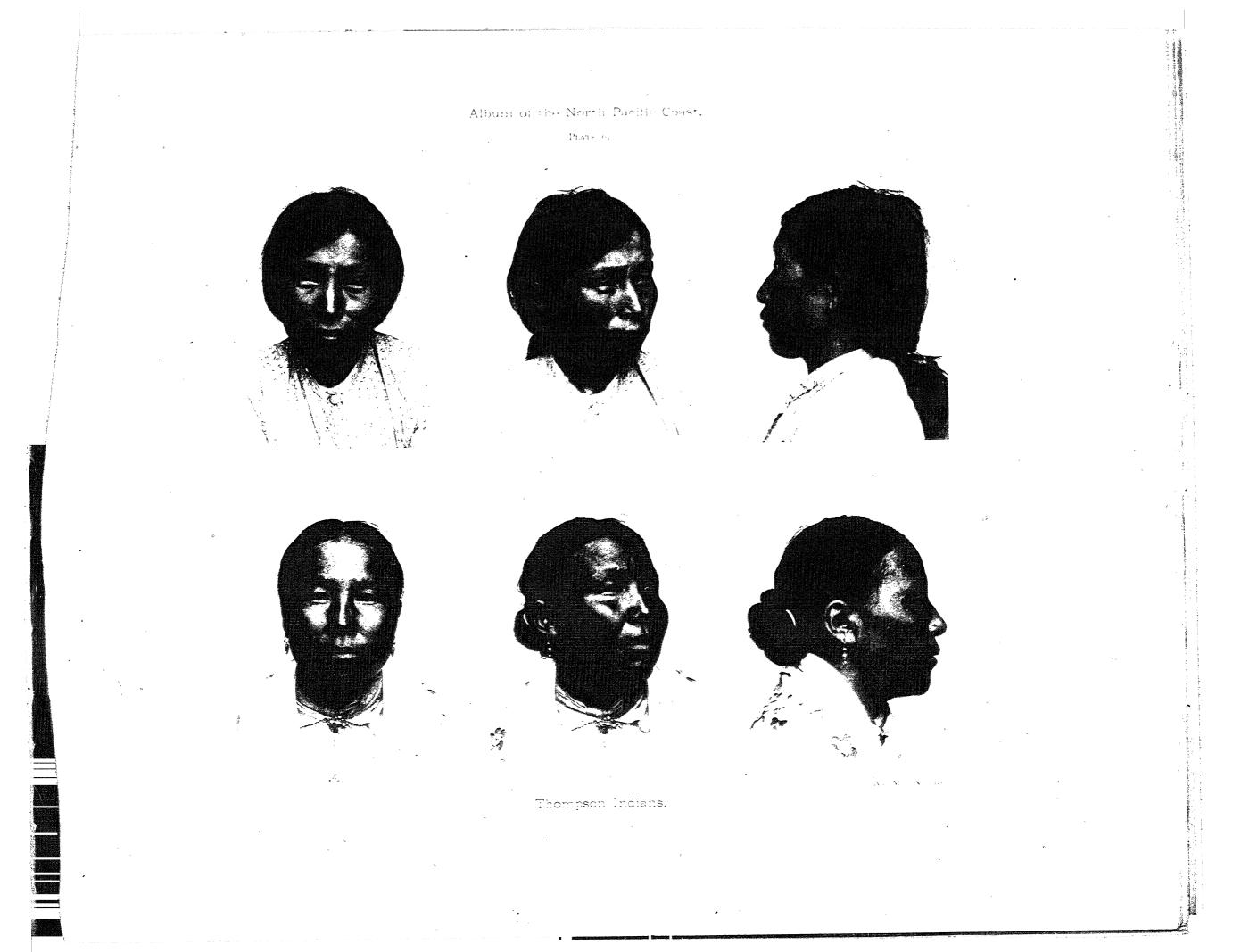
Thompson Indians.




Ave. Mar. Nat. Here.
















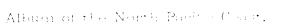
Thompson Indians.



Am. Mos. Nat. Hist.



•



Privia a








· .



Thompson Indians.



Thompson Indian Child and Shuswap Indian.

PLATE 12.



Am, Mus, Nat. Hist

Shuswap Indian.



Am, Miss Nat. Heri.

Shuswap Indian.





PLATE 16.



Thompson River at Spences Bridge.

Am. Mus. Nat. Hist.



The Coyote Rocks near Spences Bridge.

PLATE 18.



Rock in Nicola Valley.

Am. Mus. Nat. Hist.


PLATE TO.

\$

And Most Nationist

Underground House, Nicola Valley.

All a contraction of more strained



Buins of Underground House, Nerous Valley.

:

.


, '

N N H



Frimmert of Look Then, south in its






Am. Mus. Nat. Hist.

Framework of Lodge, Thompson Indians.

.

PLATE 23.



Am, Musi Nati Histi

Framework of Sweat-Lodge, Thompson Indians.


.

.

· ·

Album of the North Pacific Coast.

PLATE 21



Framework of Sweat-Lodge. Nicola Valley.

-

•

Am. Mos. Nat. Hot


• •

.

Album of the North Paelile Coast.

2

Privite 28.



Lillooet Indians.

Am. Mus. Nut. Hist



=



. .

As Mar No. .

