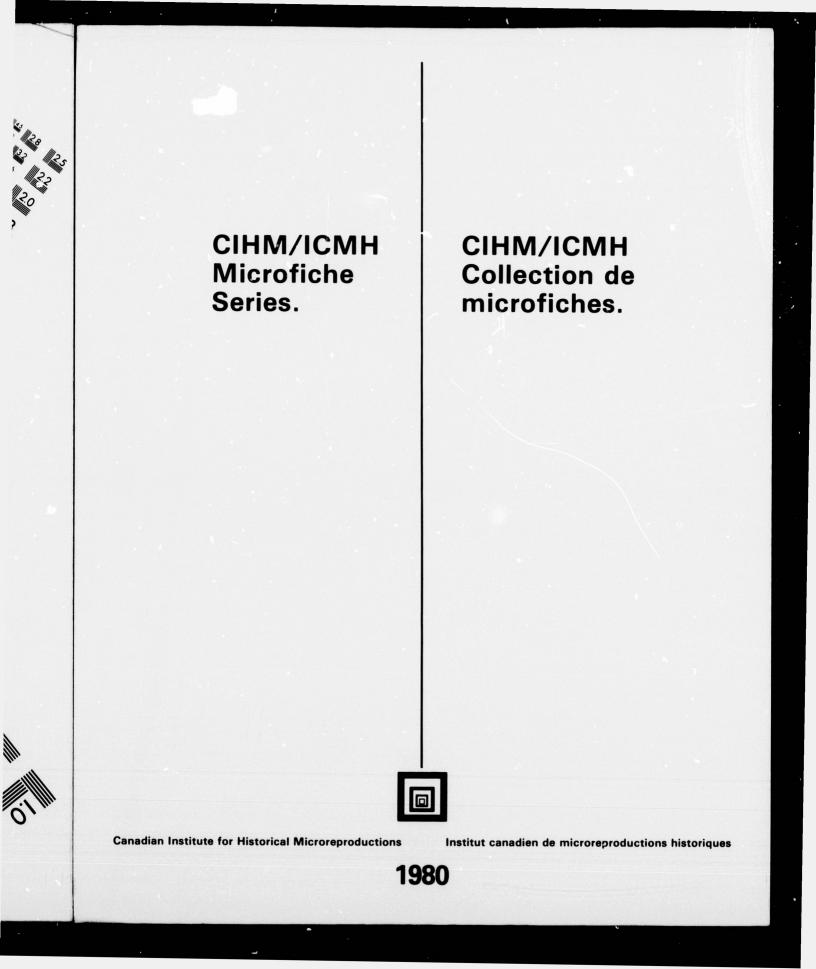
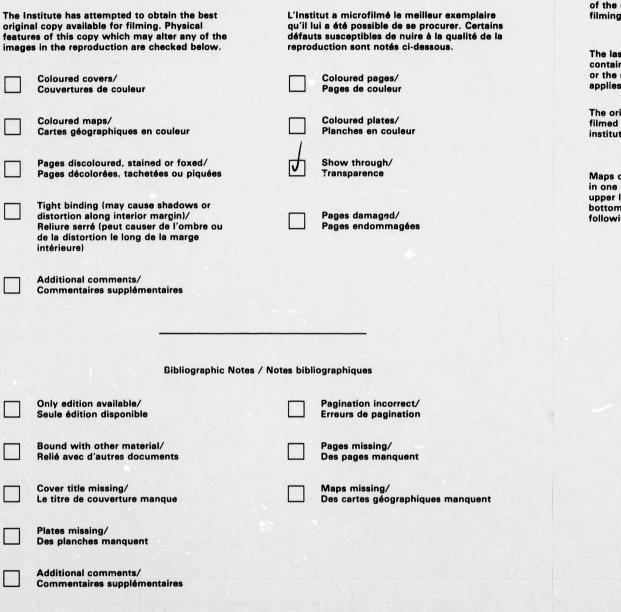


Canadi



Technical Notes / Notes techniques



1

The im possibl of the filming

The las contair or the : applies

The ori filmed institut

Maps c in one upper I bottom The images appearing here are the best quality possible considering the condition and legibility of the original copy and in keeping with the filming contract specifications.

The last recorded frame on each microfiche shall contain the symbol \longrightarrow (meaning CONTINUED"), or the symbol ∇ (meaning "END"), whichever applies.

The original copy was borrowed from, and filmed with, the kind consent of the following institution:

National Library of Canada

Maps or plates too large to be entirely included in one exposure are filmed beginning in the upper left hand corner, left to right and top to bottom, *as* many frames as required. The following diagrams illustrate the method: Les images suivantes ont été reproduites avec le plus grand soin, compte tenu de la condition et de la netteté de l'exemplaire filmé, et en conformité avec les conditions du contrat de filmage.

Un des symboles suivants apparaîtra sur la dernière image de chaque microfiche, selon le cas: le symbole — signifie "A SUIV?E", le symbole Ø signifie "FIN".

L'exemplaire filmé fut reproduit grâce à la générosité de l'établissement prêteur suivant :

Bibliothèque nationale du Canada

Les cartes ou les planches trop grandes pour être reproduites en un seul cliché sont filmées à partir de l'angle supérieure gauche, de gauche à droite et de haut en bas, en prenant le nombre d'images nécessaire. Le diagramme suivant illustre la méthode :

1	2	3
	1	

2	
3	

1	2	3
4	5	6

ns la

Can, Pam. Untgo
 Untgo
 Untgo Io (SI exar view tor s out to of The are 1 to a to a and surf loca a co 1. timl of t

Cani Chapman

REPORT

THE IVES MINE,

BOULTON TOWNSHIP, P. Q.

Io C. S. GZOWSKI, Esq., &c. &c., Toronto.

Siz,—Having received your instructions to make a careful examination of the Ives Mine and Mineral Location, with a view, more especially, to determine the amount of ore ready for stoping, and the average richness of the ore, I have carried out these instructions to the best of my ability, and I now beg to offer the annexed summary of the results of my inspection. The small plan and section which accompany these statements are merely hand sketches, it will be understood, given simply to assist the explanations. My time at the mine was limited to a couple of days, but I passed several hours underground, and made careful measurements of the heaps of ore upon the surface. I extended my observations also to the Huntingdon location, the copper-bearing beds of the latter being evidently a continuation of those of the Ives mine.

1. The Ives mineral location comprises 400 acres of heavily timbered land lying in the 8th and 9th Ranges of Bolton, one of the Eastern Townships of the Province of Quebec. It is situated at a distance of about 12 miles from the Village of Waterloo, and 10 miles from Frost Village, the present terminus of the Stanstead, Shefford and Chambly Railway, which communicates with Montreal, Portland, Boston, &c., via St. Johns. The River Missisquoi, a comparatively narrow stream, flows through a portion of the property, and along the western limit of the location generally. The east bank of this stream rises into a long escarpment or bluff, running, roughly, north and south; and the copper-bearing ground lies on the eastern edge of this bluff, throughout the entire length of the location. The country-rock consists essentially of magnesian slates belonging to Sir William Logan's Lauzun Division of the Quebec Series of strata, and forming an intermediate part of one of the remarkable synclinals which the officers of the Geological Survey have traced out in that section of the Province. The strike, dip, and mineral characters of these magnesian beds are given below.

2. The copper ore, which consists essentially of the ordinary or yellow pyrites, mixed more or less with cubical and magnetic pyrites, does not occur in a vein, but is disseminated through a bed of chloritic slate bounded on its western edge by a bed of slaty tale, locally known as the "soapstone bed."

3. These strata have a general strike in the direction of N. 26° to 30° E., and they dip towards the south-east at an angle of 77° or 78° .

4. They can be traced entirely across the location, a length of about 125 ehains, or rather more than a mile-and-a-half; and they evidently form a continuation of the copper-bearing beds of the Huntingdon mine.

5. The copper ore, although disseminated through a thickness of probably 50 feet, or even more, appears to run chiefly in two bands or lodes parallel with the stratification.

exhib part . 20 pe feet. 7. the in and j sidera ore n calcul menti 8. ' right but t bands the be 9. 1 tinct : to a "Ferr stoppe mile f shafts a dept (farthe united band (wester stone.

6.

bed :

runs

3

e ot

rmi-

hich

St.

eam,

stern

ream

orth

stern

tion.

lates

f the

irt of

f the

Promag-

linary

mag-

edge

ed."

of N. angle

length

a-half;

earing

artite

thick-

chiefly

8. ,011038

6. One of these bands is in close proximity to the soapstone bed: it averages about 6 feet in thickness. The other band runs parallel with this, at a distance of about 5 fathoms, and exhibits an average width of about 8 feet. It carries, at one part of its course, a solid mass of copper ore, averaging at least 20 per cent. of metal, and varying in width from two to three feet.

7. Bunches and strings of ore occur here and there within the intermediate space, but as these are of more or less partial and irregular occurrence, they have not been taken into consideration in the calculations which follow. Other bands of ore may also be found to the east of the 8-feet band, but the calculations, given below, refer only to the two bands already mentioned.

8. The copper-bearing slates are cut in one place, almost at right angles, by a dyke of trap of about two feet in thickness; but this has caused no practical interruption of the copper bands, as these continue on each side of it; nor has it displaced the beds beyond the extent of an inch or two.

9. The workings at the mine belong to two, at present, distinct areas. The first shaft was put down on the 8th Range, to a depth of about the fathoms. This is known as the "Ferrier Shaft." The sinking at this spot was subsequently stopped, and new workings were opened about two-thirds of a mile farther north, on Lot 2 of the 9th Range. Here two shafts have been carried down: one, the "Brydges Shaft," to a depth of fathoms, and the other, or "Galt Shaft," (farther north) to a depth of 22 fathoms. These are being united at the 15-fathom level by a drift on the run of the 8-feet band of ore, and cross-cuts have been carried from them in a westerly direction to the 6-feet band on the edge of the soapstone, another drift having been carried along the course of this over a length of about 50 fathoms. Rails are laid down in these drifts, and solid timbering has been put up where necessary. Other cross-cuts have also been taken across the intervening ground; and one has been carried eastwards, to the distance of a few fathoms, from the Brydges Shaft, in order to test the ground in that direction. The shafts are well housed, and each is provided with a horse-whim,* carrying a drum of 8-feet diameter. The Brydges Shaft is braticed off and provided with ladders from the surface; but in the Galt Shaft the ladders commence only at the 15-fathom level. These

Rogan, who has shewn much skill and judgment in their execution. A blacksmith's shop, powder-house, stables, and good buildings for the accommodation of the superintendent and miners, have also been erected in the vicinity of these shafts.
10. To obtain a thoroughly satisfactory estimate of the actual percentage of metal carried by these bands of ore, it would be

works have been carried on under the superintendence of Capt.

percentage of metal carried by these bands of ore, it would be necessary to crush and dress several tons of material. To get, however, as close an approximation as possible to the average percentage of copper, I sub-divided the area of these bands within the present workings into six distinct parts, and took samples in fair proportions from each. The samples, united, amounted to just 45lbs. The whole was then carefully crushed, and the particles were thoroughly mixed together. Portions subjected to wet assay (in which the copper was weighed as black oxide) gave the following results:

No. 1. Me	tallic Cop	per5.22 per ct	1. B. F. B. B. B. B. B.
No. 2.	"	5.36 per ct	Av. yield=5.24 per ct.
No. 3.	abond ou	5.14 per ct	Av. yield=5.24 per ct.

Captain Rogan, the superintendent of the mine, has made an innovation in the arrangement of these whims, which cannot be too highly recommended. The horse works without shafts. There is thus no strain or drag upon it when stopping, and it can be turned with great ease and rapidity. accompan

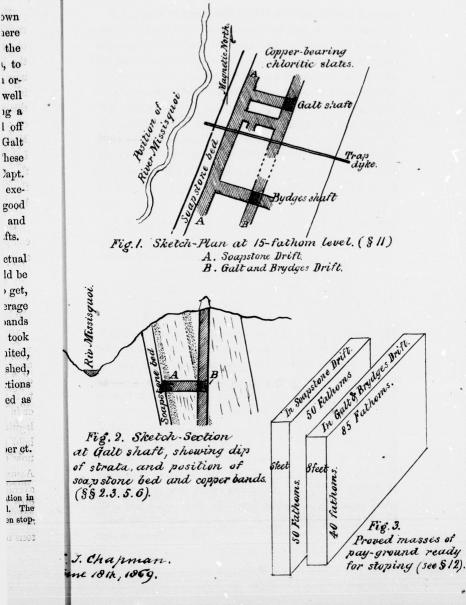
Fig. 2. at Galt of strata soax ston (§§ 2.3.:

iv Missisquoi

Fi


J. Chap

accompany Report on the Ives Mine.



, to 1 orwell 1g a 1 off Galt hese Japt. exegood and fts. ctual ld be) get, erage ands took nited, shed, tions ed as er ct.

> tion in l. The en stop-



This result, referred to its corresponding dry-assay value, may be taken as equivalent to about 4 per cent. It must be observed, however, that the value thus obtained refers only to the bands of pay-ore within the comparatively limited space now opened out. Richer and also poorer ore may be met with in other parts of the copper-bearing slates. But, comparing this result with the ore taken from the Ferrier Shaft, two thirds of a mile farther south, and with that from the Huntingdon Mine, beyond the limits of the property in the same direction., I think it may be regarded as likely to prove a fair average of the general yield of the Ives ore. The present workings at the Galt Shaft appear to be in a comparatively rich part of the band.

11. In the portion of ore taken for assay No. 2, the other components were also determined. The complete analysis shewed the following results:

Sulphur	12.33
Copper	
Iron	10.79
Rock matter	

12. As these copper deposits are not in the form of a true vein, but are contained in altered and folded beds of sedimentary rock, their extension in a vertical direction is undoubtedly more or less limited. But, confining our calculations to the two bands of ore within the workings now opened out or in progress around the Galt and Brydges shafts, we may legitimately assume that the 6-feet or sonpstone band will hold good to a depth of at least 50 fathoms, and the length now exposed for stoping may also be taken at 50 fathoms. Assuming, as above, that the ore in these bands will only average 4 per cent. metal, and taking the specific gravity at $3\cdot10$, this 6-feet band will carry within the indicated limits about 46,573 tons, which, at 4 per cent., should yield 1,863 tons of metallic copper. The Galt-and-Brydges, or 8-feet band, is laid open to a length of about 85 fathoms, and its proved depth may be averaged at 40 fathoms, a lower value being here taken on account of a pointed mass of apparently barren ground which comes up in the form of a so-called "horse" near the bottom of the Brydges shaft. With these dimensions, we obtain 84,452 tons of ore, which at 4 per cent. should yield 3,378 tons of copper. We have, consequently, within this comparatively limited area, now under stoping, 131,025 tons of ore, carrying 5,241 tons of metallic copper. Fig. 3 may serve to convey an idea of the relative positions, &c., of the two rectangular masses of ore referred to in these calculations.

13. The amount of slack ore, id est, ore that cannot be profitably hand-dressed for transportation—on the ground at the time of my visit (June 10th, 1869), was approximatively as follows:

540 tons of about 6 per cent. ore ("smalls").

3,570 tons of about 4 per cent. ore, in several heaps.

To these, which are being constantly increased, must be added a small parcel of dressed ore, about $4\frac{1}{2}$ tons of 12 or $12\frac{1}{2}$ per cent., and another of 9 tons of undressed 3 per cent. ore, or thereabouts, lying at the Ferrier shuft. A considerable amount of ore, roughly dressed by hand to about 13 or 14 per cent., has also been boxed for market within the last ten months.

14. Estimating the ore to average, as above, 14 feet of payground, and to contain 4 per cent., copper (with sp. gr.=3·1), a square or running fathom will carry $43\frac{1}{2}$ tons of 2,240 lbs., or about one ton and three-fourths metallic copper. Assuming further, that the ore run only to a depth of 25 fathoms—an assumption certainly much within the true limits, as the Galt shaft has proved the ground to that depth, with increasing one c

groun

which appea

as it is

other

more

when

neithe

of fine

by the

can ma

the ore

* In se

there a f

trace of only in t

rich

pen to a may be taken on id which e bottom b obtain 378 tons aratively earrying onvey an tangular

nnot be

ound at matively ps. must be 2 or 121 ent. ore. iderable r 14 per last ten ; of payr.=3·1), 240 lbs., ssuming oms-an the Galt ereasing richness of ore—the entire band of copper-holding slate throughout the property could yield no less than 1,435,000 tons of ore, or 57,400 tons of metallic copper. As no allowance is here made for the anticipated occurrence of pay ore in other parts of the slate band, this amount may be regarded as at least a safe estimate. It is probably much below the truth.

15. If proper dressing floors were put up at the mine, and suitable machinery provided, all the ore might be brought to about 15 per cent.; but it would not be advisable to carry the dressing beyond this, as much copper would inevitably pass into the slimes if a higher degree of concentration were attempted.

16. The preceding statements are sufficient to shew the value of the Ives location as a mineral property. In order, however, to render the mine a source of profit to its owners. one condition, namely, the reduction of the copper on the ground by some cheap and effectual mode of treatment by which practically the whole of the copper can be got out, appears to be absolutely necessary. The ore is of good quality, as it is entirely free from galene, zinc blende, heavy spar, and other substances, by which its chemical treatment might be more or less impeded or complicated ; * but, at the same time, when viewed generally, it cannot be regarded as a rich ore ; neither can it be dressed, without undue 1. 16, to a great degree The duty lately placed on copper and other ores of fineness. by the United States' Government, virtually closes the American market to this ore; and, at the present low price of copper, the ore can scarcely be transported to Europe with fair profit

* In some of the heaps of ore at the Huntingdon Mine, I observed here and in there a few specks and particles of mispickel, but I have not found, as yet, a trace of that substance in the Ives ore. If present at all, it will probably occur if only in traces: to the owners. By shipment also of the dressed ore, a large amount of good material is necessarily left, as refuse on the mining ground, and is thus permanently lost.

My conclusions, therefore, may be briefly recapitulated as follows:

The mine is well situated as regards drainage, supply of timber, and other conditions.

The ore is of good quality, and evidently present in large quantity; but the successful working of the mine requires the reduction of the copper to be effected on the ground itself.

E. J. CHAPMAN, Ph. D.,

Professor of Mineralogy and Geology in University College, Toronto, and Consulting Mining Engineer.

1650

412.50

TOBONTO, June 18, 1869. the short of children in

A stand draft a grant and the stand of the start of the 330 stands Ben Million Anna Aldridge and the feather and a started 412.50

Supplican inter the an

Maar stematic boat accuracy, of the based on given are add under condition incomments of the last of ore when the

timbered land bring in the Sth and Sta Manges of Lolten, out of the Eastern Townships of the Province of Quebec. 16 is ore, a large use, on the

itulated as

supply of

nt in large equires the d itself.

ollege, Toronto, 12 03 61 Law minas NEWS STATE . 50 .50 March and Mark lorous ore to assist of to a contra blans bas location, t a continua L. Tho . fimbered 1 of the Eas

