



E WANT you to see our store, and to see it at your leisure. Our establishment is worth your inspection. That it will interest you we are positive. It will advertise us more effectively than anything we can say or write.

Friday, April 5, 1907.

To intending purchasers we offer what is, by common consent, the most complete and modern Home Furnishing Stock in Western Canada. Every day sees new arrivals in nearly every line. Charming pieces in the Crockery and Glassware departments and new creations in the Furniture line are continually coming in. We always endeavor to display an attractive array of extra values in all departments-and there is satisfaction in knowing that every one of them is honest and true.

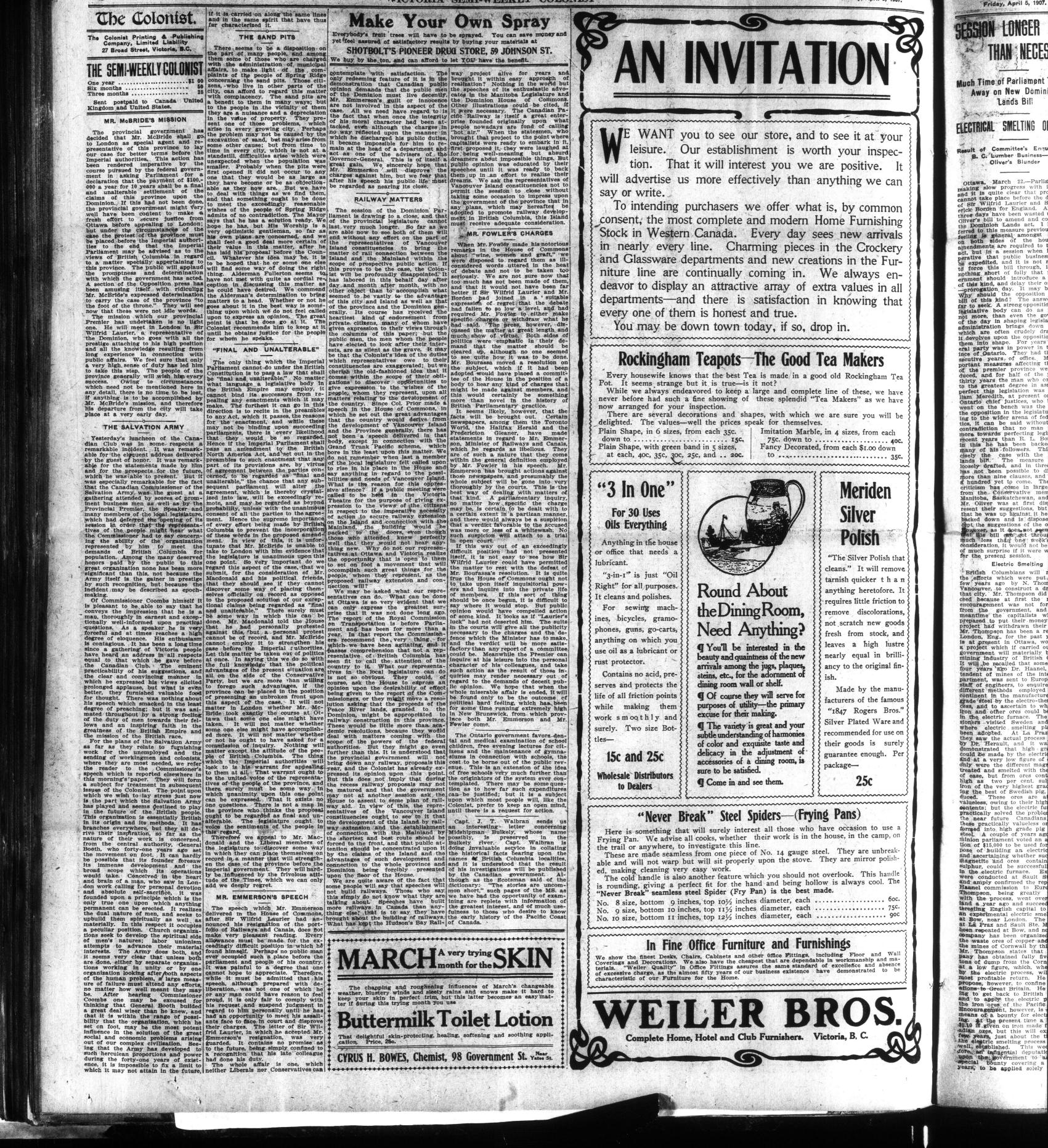
You may be down town today, if so, drop in.

**Rockingham Teapots**—The Good Tea Makers Every housewife knows that the best Tea is made/in a good old Rockingham Tea Pot. It seems strange but it is true-is it not?

While we always endeavored to keep a large and complete line of these, we have never before had such a fine showing of these splendid "Tea Makers" as we have now arranged for your inspection.

There are several decorations and shapes, with which we are sure you will be delighted. The values-well the prices speak for themselves.

Plain Shape, in 6 sizes, from each 35c. Imitation Marble, in 4 sizes, from each 75c. down to ..... 40c. down to ..... 15c. Fancy Decorated, from each \$1.00 down Plain Shape, with green band in 5 sizes, at each, 40c, 35c, 30c, 25c, and .. 20c. 



Lumber Business-Oliver's Blunder Ottawa, March 22.-Parlia making slow progress w and it is quite clear that cannot take place before t sir Wilfrid Laurier and Borden for England. hree days have been waster Jiver's bill to amend and he Dominion Lands act, i erred to this measure previ ferred to this measure previo feeling is general amongst on both sides of the ho amendments are required to act, but in a session when perative that public busines be expedited, and it is not to force this bill through, nothing short of folly that ernment should introduce a ernment should introduce a of this kind, and delay their --prorogation day. It may Why should the opposition bill of this kind? The ansy bill of this kind: The far to seek. A strong opp fegislative body can do not more, than even th of the day in shaping 1 administration brings d administration often crude which are often crude it devolves upon the op them into shape. For eral party was in powe ince of Ontarlo. They secutive years, of office. portant measures affecting of the premier province v duced, and for half of the thirty years the man who to the greatest degree in a perfect this legislation wa liam Mæredith, at present Ontario chief justices, who went on the bench was th the opposition in the legisla ing to the wider arena of f tics, it can be said witho secutive years, of ics, it can be said wit nore towards perfecting more towards perfecting leg recent years than R. L. B in this he has been back many of his followers. TI cisely the case with the lands bill. The measure loosely drafted, and in thr has not been possible to more than nine clauses, and a hundred yet to come. T riticism has come in large rom the Conservative men Manitoba, Saskatchewan, Mr. Oliver was at first resent their suggestions, bu that he was up against it h ked down and is dispo acked down and is dispose opt the suggestions of the c bucker, as it does not sen at the bill conject throu uich less that one week onsideration, it would not be much europies (if the work) f much surprise if it were the present session. Electric Smelting British Columbians will the efforts which were pu lew years ago by N. The iver, to construct a d that city. Mr. Thompson did ceed because at first the encouragement was not fo from the government, and meantime the capitalists v prepared to put their mo the past is at present in Ottawa, a project which if carried a project which if carried government will materially mining industry of British It will be recalled that som four years ago Dr. Haane tendent of mines of the in partment, was sent to Eur staff of engineers, to e different methods emp continent in the manu-grade steel by the elect cess, and to ascertain to w iron and other ores could

Friday, April 5, 1907

LONGER

SMELTING

Committee's Eng

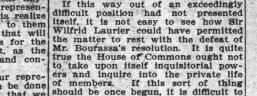
Much Time of Parliament Away on New Domini Lands Bill

THE SAND PITS

There seems to be a dis

The Colonist.

Colonist Printing & Publishir Company, Limited Liability







esh from stock, and eaves a high lustre early equal in brillincy to the original fin-

re positive.

p in.

a Makers

Meriden

Silver

Polish

Made by the manucturers of the famous "1847 Rogers Bros." ilver Plated Ware and commended for use on heir goods is surely uarantee enough. Per ackage-

Pans)

25c

re occasion to use a ouse, in the camp, on

They are unbreakley are mirror polish-

verlook. This handle is always cool. The

..... 6oc. ..... 75c. ..... 900

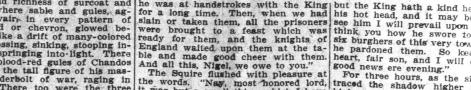
hings nding Floor and Wall in workmanship and ma-excellence and absence demonstrated to

OS ia, B. C.





ment" "With your leave, little master, you speak like a fool," suid the gruff sea man. "Tou and all your kind are as ordidren when once the blue water is there is no wind, and that the French-man can warp her as swilly as well there is no wind, and that the French-man can warp her as swilly as well there is no wind, and that the French-man can warp her as swilly as well there is no wind, and that the French-man can warp her as swilly as well there is no wind, and that the French-man can warp her as swilly as well there is no wind you do?" Nigel pointed to the boat which is hip or die worshipful in the attempt." "His bold and fiery words found ther edo in the brave roug hhearts around from both archers and seamen. Even Arlwarfd sat up, with a wan smile up-on the spreen face. Bat Cock Badding shook his head. "I have never met the man who could hed where i would not follow," stit he, "but by 'Saint Leemard." this is a mad business, and i should be a fool it i wære to risk my men and my ship Betfink you, little master, that the skiff can hold only five though you have? Your best stove and you in the water—fhere is the end of it. No man of mine goes on such a fool's errand and so I swear!" "The shipman smilled at the words but he sonie theore high lock, leaned for when Nigel, with features set, puile for man eas as hard as siele, puile on the rope so as to bring the skiff in de san the fool's errand and so I swear!" The shipman smilled at the words but the same time Aylward raise the ise will come the I will ge alone." The shipman smilled at the words but the same time Aylward raise the buikk form from the deck, leaned for a moment against the bulwarks, and then tourer at the bulwarks, and then tourer at the bulwarks, and

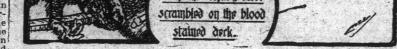


"He was, fair sir." "And where is he now?" "Below in the castle." A smile stole over Nigel's path face. T know what I will do with him," said he. "To you to rest, fair sir," said head if the bandage was torn from your head you would surely die." "Nay, good archer, I will not move. But tell me what befell upon the beat?" "There is little to tell, fair sir. Had this Ferret not been his commades harness ft is likely that they would have had the better of us. He did not reach the battle till his commades becks. Him we took to the Marrie." "Every man of them." "T was an evil deed." "Every man of them." "T was an evil deed."

the dead?" "Every man of them." "It was an evil deed." Aylward shrugged his shoulders. "I tried to save one boy," said he; "but t Cock Badding would not have it, and he had. Black Simon and the others at his back. 'It is the custom of the Newsee Seco.'

ward of England may not do, Master Loring?" Nigel faced the King with a face as grim as his own. "You may not put to death the Red Ferret." "Pardieu! And why?" "Because he is not thine to slay, ire. Because he is mine. Because I





<text><text><text><text><text><text><text><text><text><text><text><text><text><text><text><text><text><text><text><text><text><text><text><text><text><text><text><text>

E. J. White conduin the Whitehorse St Stroller." In a rec White prints the fo

It is up to our late successor some regarding the positi as the Stroller has s and "vale tristies" of more governors, he m gest to Mr. McInnes along the line of the not be out of place: Hon, Ralph Smith: Dear Friend and I Townie! I take my typewrite let you know that I

Friday, Apri

ON THE

Be Lai

PROGRESS OF

Surveying Going That Rails \

J. D. Wells, of Port very largely inter and timber properties Kitselas, and Skeena returned north, acco Mutter. Mr. Wells ca couver to close severa the nature of which not care to divulge vews-Advertiser rep When asked regar development work no on in his part of Wells seemed verv the great future in British Columbia. of the numerous said Mr. Wells, 'is now be realized by any been through them an self." Asked as to v referred to re replied Oosta Lake, Lake Stewart Lake countri mineral wealth. The areas of available horticulture, and cat Although the hortic Skeena Valley is (being about 40 or 5 and 3 or 4 miles wid ceedingly rich. Thre Valley some of land in the world is tlers are going into idly and although t thousands and thous will soon be all take ues are increasing ra

to show that the dis reported to be. The tively easy to clear T. P. is completed the ting out farm produ "When do you think start to lay rails in interviewer. "The company h

vey parties workin men are doing splei severe conditions. Ju pidity with which being prosecuted ar made by persons w osition to know what at Montreal purpos as if some of the tra will be laid this yea "Is the timber ind ishing condition aro ton as in other parts "Yes, there is a gr being cut and many being projected for of lumber, ties, etc., mana as the pop I think that an an Lands Act of the for the removal of a cord on ties which utside of B. C. wou able one. If it were 'outside of Canada' I give an impetus to the

s in the province. 50 cents Imposed

one and a half cents a to me to be quite a

growth of trade in duct of the mills of the Dominion. "You might also n another suggestion to the mining man. were to open up a ro Canyon and the Kits the bringing out of G. T. P. railway it. tremendously rich dis be about 65 miles sou ton. Extensive deposi per have been found i tween the places me Mr. Wells was ask any likelihood of Kitin terminus of the new road instead of Princ "I think not" he will very likely run Kitimat by virtue of P. & O. charter which acquired" Mr Wolls Rupert town lots w market early in Augu

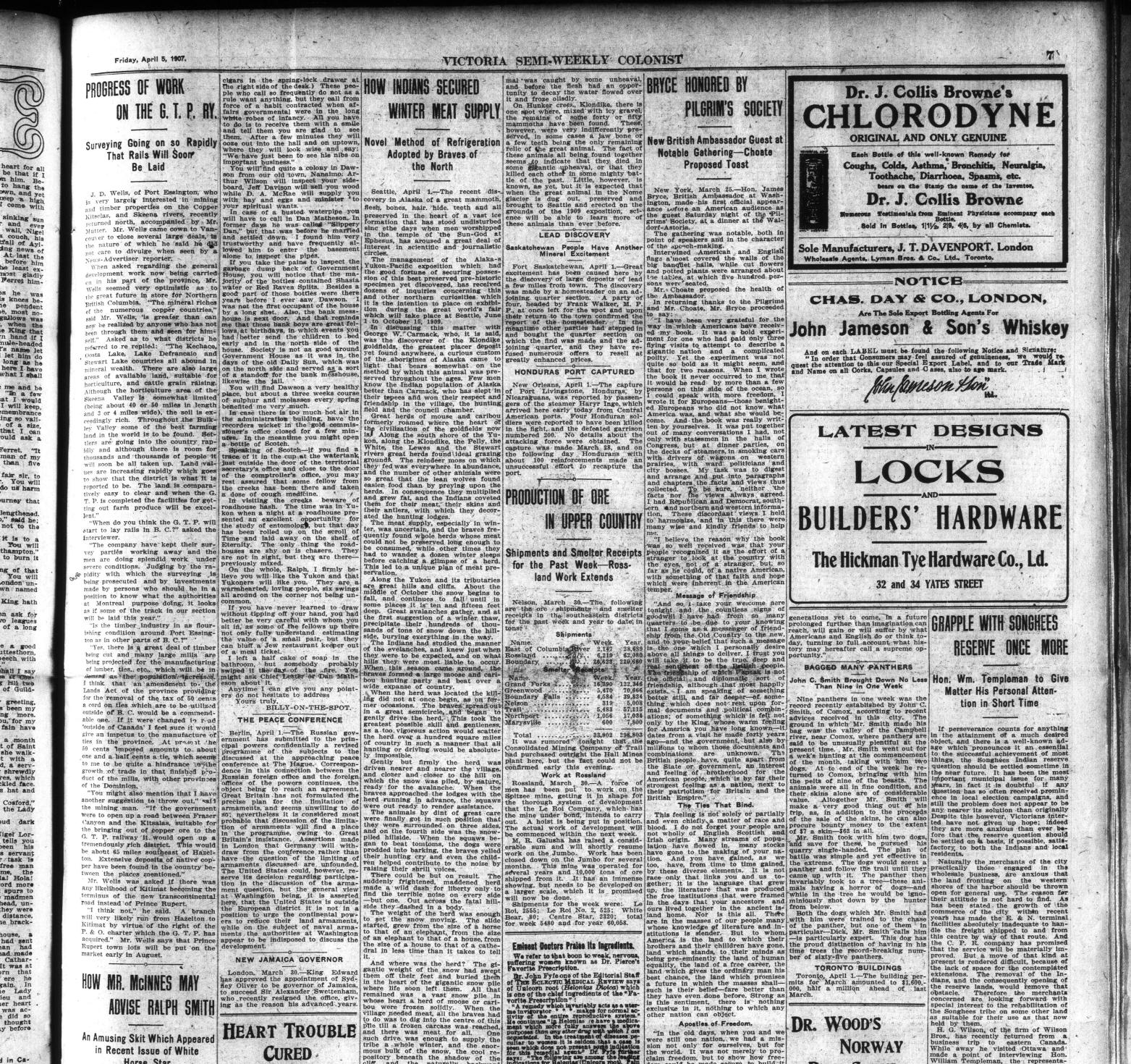
HOW MR. MCIN

An Amusing Skit W in Recent Issu Horse

ADVISE R

let you know that I a well, thank you, and hope that you are en ing; also to c which I held for which I held for e months—a period in and vicissitudes were ivy on the gable of an In only one way. Ra tion a snap. It pays You will find Dawso any place you have ev is a class of people done nothing for nine on the governor in a on the governor in a in at all hours of the them even put their fo ture: (You had be

Married State



DOYLE

he King hath a kind heart for all ot head, and it may be that if I lim I will prevail upon him. Be-you how he swore to hang the urghers of this very town, and yet urdoned them. So keep a high fair son, and I will come with news ere evening." three hours, as the sinking sun I the shadow higher and ever I upon the chamber wall, Nigel I feverishly upon his couch, his

r upon the chamber wall, Nigel i feverishly upon his couch, his straining for the footfall of Ayl-or of Chandos, bringing news of ate of the prisoner. At last the flew open, and there before him the one man whom he least ex-l, and yet would most gladly seen. It was the Red Ferret him-ree and joyous.

ee and joyous. swift furtive steps he was h swift furtive steps he was the room and on his knees be-the couch, kissing the pendent "You have saved me, most no-"!" he cried. "The gallows was and the rope sking, when the Lord Chandos told the King that yould die by your, own hand if I stain. 'Curse this mule-headed ould die by your, own hand if I slain. 'Curse this mule-headed !' he cried. 'In God's name let ive his prisoner, and let him do he will with him so long as he s me no more!" So here I have fair sir, to ask you what I shall

ray you to sit beside me and be ur ease, said Nigel. "In a faw I will tell you what I would you do. Your armor I will keep, may have some remembrance good fortune is meeting so vali-gentieman. We are of a size, make little doubt that I can make little doubt that I can it. Of ransome I would ask a it. Or rans.

nay!" cried the Ferret. "It be a sad thing if a man of my was worth less than five

usand will suffice, fair sir, t y charges for the war. You will ain play the spy, nor do us harm the truce is broken." I lastly there is a journey that all make."

renchman's face lengthened. e you order I must go," said he; pray you that it is not to the

Land." "," said Nigel; "but it is to a which is holy to me. Tou will rour way back to Southampton." how it well. I helped to burn it me years ago." de you to say nothing of that when you get there. You will urney as though to London un-come to a fair town named rd."

rd." We heard of it. The King hath

same. You will then ask for e named Cosford, two leagues he town on the side of a long

osford you will see a named Sir John Buttest u will ask to have speech with ghter, the Lady Mary." Il do so; and what shall I say Lady Mary who lives it cost a the slope of a long hill two from the fair town of Guild-

only that I sent my greeting, it Saint Catharine has been my only that and nothing more. w leave me, I pray you, for my weary and I would fain have

it came about that a month the eve of the Feast of Saint v, the Lady Mary; as she walk-a Cosford gates, met with a horseman, richly clad, a serv-behind him, looking shrewdly im with quick blue eyes, which from a red and freckled face. t of her he doffed his hat and his horse.

house should be Costord," "Are you by chance the Lady ho dwells there?" ady bowed her proud dark

and y bowed with proud dark ," said he, "Squire Nigel Lor-ds you greeting and tells you int Catharine has been his Then turning to his servant d: "Heh, Raoul, our task is You're master is a free man hore. Come, lad, come, the port to France! Hola! Hola! And so without a word more , master and man, set spurs to press and galloped like madmen he looked after them they were o dark spots in the distance, igh in the ling and the brack-

urned back to the house, on her face. Nigel had sent eting. A Frenchman had it. His bringing it had made ree man. And Saint Cathar-been Nigel's friend. It was at that the had durant that ne that he had sworn i eds should be done ere set eyes upon her again. In vacy of her room the Lady ank upon her prie-dieu and forth the thanks of her heart Virgin that one deed was ac ed; but even as she did so but even as she did so was overcast by the thought two others which lay before

XVI. King's Court Feasted in Ca-lais Castle

a bright sunshiny morning gel found himself at last able his turret chamber and to n the rampant of the castle. as a brisk northern ab a brisk northern white sea, felt, as he turned his face to life and strength surging in a and bracing his limbs. He hand from Aylward's support-and stood with his cap off. and stood with mis carbing on the rampart and breathing bol strong air. Far off upon nt sky-line, half hidden by e of the waves, was the low inge of cliffs which skirted D to be and them lay Between him and them lay blue Channel seamed and ith flashing foam, for a sharp unning and the few ships in e laboring heavily. Nigel's ersed the wide-spread view, in the change from the gray in the change from the gray is cramped chamber. Finally ed upon a strengt is cramped chamber. led upon a strange object at

feet. a long trumpet-shaped engine r and iron bolted into a rude stand and fitted with wheels. t lay a heap of metal slugs ps of stone. The end of the was raised and pointed over lement. Behind it stood an which Nigel opened. It was h a black coarse powder, fike arcoal.

(To be Continued.)

<text><text><text><text><text><text><text><text><text><text><text><text><text><text><text><text><text><text><text><text><text><text>

E. J. White conducts a department in the Whitehorse Star termed "The Stroller." In a recent issue, Mr. White prints the following amusing wit:

The whitehorse star termed "The stroller." In a recent issue, Mr. White prints the following amusing it is up to our late governor to give his successor some inside information regarding the position he is to fill, and as the Stroller has seen the inducting and "vale tristies" of half a dozen or more governors, he makes free to sug-set to Mr. McInnes that something along the line of the following would not be out of place: along the line of the follow not be out of place:

An Amusing Skit Which Appeared

in Recent Issue of White

Horse Star

Ralph Smith: ar Friend and Former Fellow-

PILLS Mrs. Ells Dingman, Morganston, Ont., Writes of her experience with them: "It is any on the gable of an old house. It only one way, Ralph, is the posi-on a snap. It pays well. You will find Dawson different from W Flace you have ever seen, as there a class of people there who have me nothing for nine years, but wait it he givernor in a body. They but at all hours of the day, and some of the cone put their feet on the furni-re. (You had better keep your) Flace by The T. Willbarn Ca, Limited. The prove of the the pound of the the pound of the termine of the the pound the pound of the the pound the pound of the the pound the p

exclusive in it, nothing to which any other nation can object. Apostles of Freedom. "In the old days, when you and we were still one nation, we had a mis-sion not only for ourselves, but for the world. It was not merely to pro-claim freedom, but to show how free-dom could be made secure, to build it up upon the rights 'of individuals and upon taw, to work it out through re-presentatives institutions. When we marted 130 years ago, we each pur-sued the other mission in our several ways. We in Britain popularized our constitution. Had it been more popu-lar in 1775 there need not have been such a parting. We have so developed it as to make it a model for many European countries. We have found ed new self-governing communities of whose progress, as in Canada and Aus-tralia, we are justly proud. We have acquired and we administer vast ter-ritories in which we are giving order. PINE SYRUP This wonderful cough and cold medicine contains all those very pine principles which make the pine woods so valuable in the

restment of all lung affections. Combined with this are Wild Cherry Bark and the soothing, healing and expectorant properties of other pectoral herbs and

For Coughs, Colds, Bronchitis, Pain in the Chest, Asthina, Croup, Whooping Cough, Hoarseness or any affoction of the Throat or Lungs, you will find a sure cursacquired and we administer vast ter-ritories in which we are giving order, peace and western knowledge to backward races. You have got rid of slavery. You have established perfect religious equality and remain more or less a religious people.

## Dr. Wood's Norway Pine Much Still To Do. Syrup

Much Still To Do. "You have done further than any other nation in giving comfort, enlight-ment and opportunities for progress to the individual man in whatever sta-tion or of whatever stock. Yet how much there is still to do! May God avert anything which should divert either you or us from the task of mak-ing our own people prosperous, tran-quil and happy. The friendship of na-tions, the co-operation of nations, and above all, those nations who, by the closeness of their sympathles, are best fitted to help one another, should be put on the highest ground. It is the ground of the service we can both render to humanity at large, to those Mes. H. A. Missner, Port Williams, N.S., says: "My son had a dreadful cough. It started in the fall and lasted all through the winter. At last we became very much alarmed about it and started to use Dr. Wood's Nor-way Pine Syrup and before he had used one bottle his cold was completely cured." Price 25 cents per bottle. Put up in a yellow wrapper. Three pine trees the trade

mark. Roture anha

render to humanity at large, to those

H. G. Wilson, of the firm of Wilson Bros., has recently returned from a business trip to eastern Canada. While away he visited Ottawa and made a point of interviewing Hon. William Templeman, the representa-tive of the province of British Colum-bia in the cabinet of the Dominion legislature, in regard to the Songhees Indian reserve question. The minister evenessed regret that so far the efforts indian reserve question. The minister expressed regret that so far the efforts made to achieve a settlement of the problem has not met with success and promised that the efforts along that line would not be dropped because of the set-back which F. Pedley, the guarmant's emission with with

government's emissary, met with while in Victoria some months ago. He said that it was his intention to go into the matter thoroughly personally on his return from Ottawa

some two months hence. In fact he gave Mr. Wilson every encourage-

ment. Discussing the commercial situation in Victoria at present, Mr. Wilson asserts that it never was brighter. Business is steadily increasing and the indications are that it will continue to do so for an indefinite period. He affirms that there is no doubt that the E. & N. terminal facilities are inadequate for the fulfilment of the re-quirements of local shippers and that quirements of local shippers and that something will have to be done in the near future to improve the facilities of the present service. He is hopeful, however, that sometime soon it will be possible for the C. P. R. to con-struct the freight yards, projected for some time, upon the property now in the hands of the Indians. Such a thing there is no doubt in his mind would stimulate the commercial as well as the industrial activity of Vic-toria to, a material extent.

itates. Dr. Wood's is the

toria to a material extent.

NORWAY

8.

<page-header><page-header><page-header><section-header><section-header><section-header><section-header><section-header><section-header><section-header><section-header><section-header><section-header><text><text><text><text><text><text><text><text><text><text><text><text><text><text><text><text><text><text><text><text><text><text><text><text><text>

VICTORIA' SEMI-WEEKLY COLONIST

Some Pecul RAILWAY MAGNATI

Different Versions and Conversatio Different

ster.

wrote me, was of our eyes alone. In letter which he wrote 1905, he warned n drawn into politics, whether I had any to call my busine drew from me the ster's inquiry which correct form has been lished. This letter Jan. 2, 1906, a time v doubt the cordialit with the president. "About ten days as a discharged stenog to sell to some ner duction from his no private letters. I o lieve that any mat would be accepted of made every effort to I learned late yester a New York newspa cript of these not publisher at once o urged upon his atter rage that the publi circumstances would deploring, of course, ness of private corr be thus violated, I anything in the letter "I have read the ment. I am most an and his utterances tion due to the high holds. Nevertheless, call attention to certa

gard to which he "In his letter to clearly seeks to sion that the

him in the fall of 1904 ing and not his. He riman's) and my lette in the fall of 1904 ru his return from spe in Europe, on Septer stating if I thought would come to see me later he had been, a a delegate to the Re

convertion, having vo ination. On Sept. 23 long letter, saying: is nothing for me t There were one or letter of acceptance

like to have discusse "Let me present th 29, 1904, the present th 29, 1904, the preside following letter, which clude in the correspondence today. It presided

today. It reached White House, Was

white House, wash 1904. (Personal) My man, I thank you fo soon as you come ho to see you. The fig be hot then. It has h

ver to see you this yours. Theodore Ro "In reply to this I return from Europe Sept. 20, the openin which he eliminated 'New York, Sept. 20 President. I am wor

'New York, Sept. 20 President: I am ver your note of June 29 in Europe. I am n ters that accumulate sence somewhat clea you think it desirably you at any time, eithe seems to me that th not be in better sh cerely, E. H. Harrin "Then followed a tions from the Whit from the president a

"On October 10 the

In view of the trout ticket in New York, I to have a few word you think you can within a few days unch or dinner with dent dwells at length that he did not ask for the presidential of his personal benefit. this statement, nor is

New York, April 2. late tonight gave of statement in respon-ment made public by velt at Washington "For many years an intimate confid ence with my friend ter. What I wrote





Lead Packets





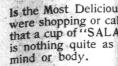
Stolen Correspond

elation







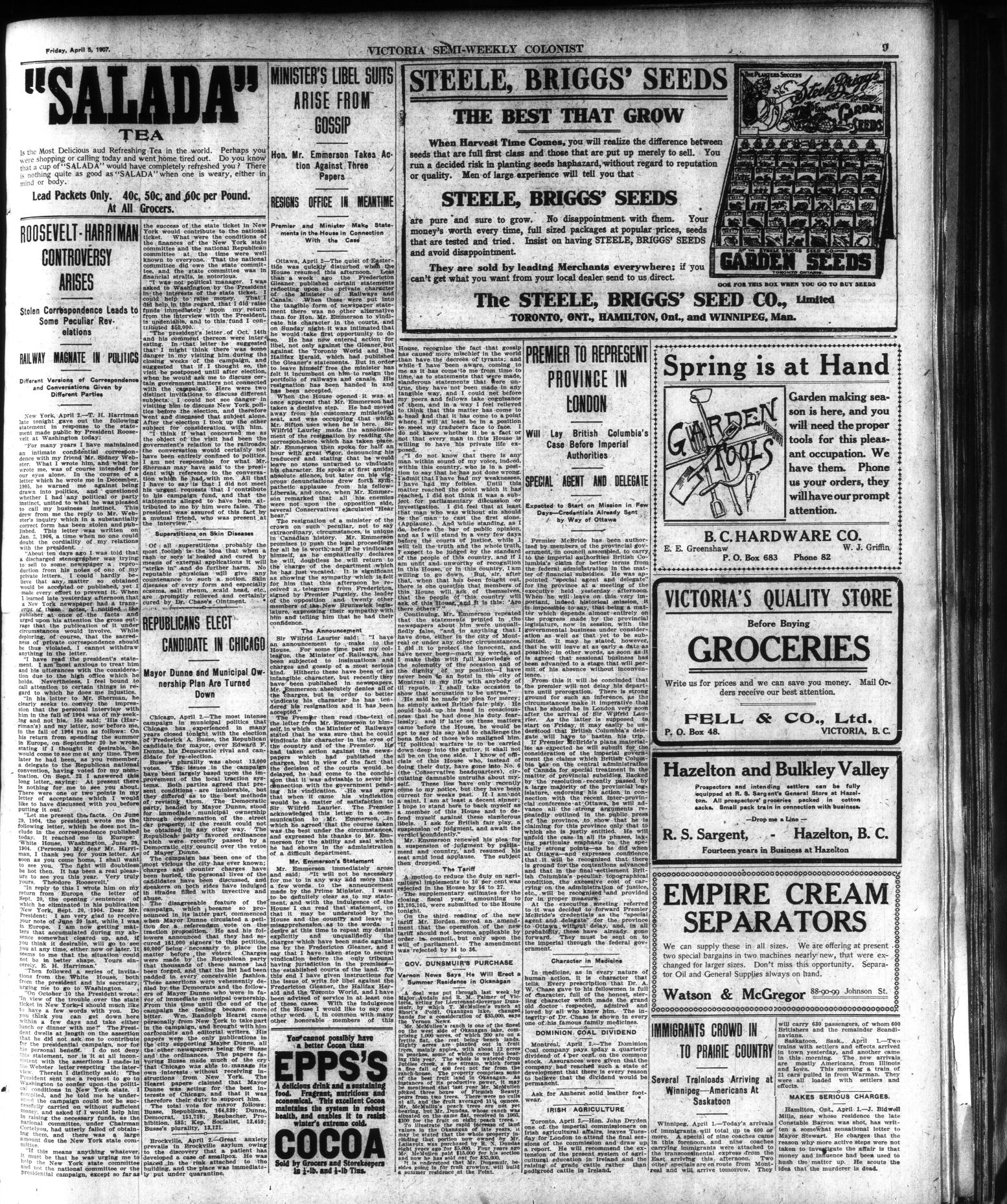


Friday, April 5, 1907.

<text><text><text><text><text><text><text><text><text><text><text><text><text><text><text><text><text><text><text><text><text><text><text><text><text><text><text><text><text><text><text><text>

this statement, nor is sistent with the asse the Webster letter res view. Therein I disti President sent me a Washington to confer cal conditions in Ne complied, and he tol stood the campaign of cessfully carried on money, and asked if 1 in raising the necessa national committee.

national committee, Cortelyou, had utterly ing them, and their amount due the New mittee. If this means an It must be that he to help the New York and not the national presidential campaign



of Claim No. 2, then thence east 40 chains chains; thence west 4 a post planted at the thence east 40 chains; chains; thence west 40 commencement. t. a post nignted at the of Claim No. 4, thence thence east 40 chains; chains; thence west 40 t a post planted at the f Claim No. 5, thence thence east 40 chains; chains; thence, west 40 west 40 ouver, B.C., this 2nd day

Friday, April 5, 1907.

H. J. FALLS H. J. FALLS: hereby given that 30 days intend to apply to the Hon-lef Commissioner of the Hon-lef Commissioner of the Hon-istuate in the Colowing de-situate in the Cariboo Dis-of British Columbia: "Of a at a post planted on the e of Raft Lake and about one sterly from the month of the g into the said Take; thence 80 chains; thence southeasterly 80 these sterly from the southeasterly for a southwesterly 80 chains tol. thence southeasterly Scuthwesterly So chains fol-e line of the said lake to

increase a post planted on the error of Claim No. 1; thence 80 chains; thence southwesterly 80 e northerly and following the point of commencement. er, B.C., this 2nd day H. J. FALLS.

y given that 30 days to apply to the Hon-mmissioner of Lands S for a special license to out, and y timber from the following de-nds situate in the Carboo Dis-ince of British Columbia: tencing at a post planted on the of Raft Lake about three miles from the shore; thence south a point from the shore; thence south a nce east 80 chains; thence norti thence west 80 chains to place chains along the shore to this 2nd day of April, A.D. 1907. H. J. FALLS.

s hereby given that 30 days intend to apply to the Hon-hief Commissioner of Lands or a special license to cut and timber from the following do Chief Commissioner of Lands for a special license to cut and furber from the following de-ls situate in the Carlboo Dis-ce of British Columbia: neing at a post planted on the of the lake about five miles tilet thereof; thence south 160 ce east 40 chains to the shore said lake; thence northerly 160 5 the shore thereof; thence

of April A.D. 1907. H. J. FALLS.

s hereby given that thirty days intend to apply to the Hon. commissioner of Lands and a special license to cut, and timber from the following de-s.

S. GRANT. B. F. Jacol

about six miles up Kwatna District, on the north shore the B. C. D. Co's Claim L outh boundary, thence com-the northwest corner east 80 south 40 chest south 40 chains, more a liver, thence following th

on the west side of Kwatna the entrance to Gosalk Inlet the southeast corner post lile east of S. S. Roger's tim-ice west 40 chains; thence is; thence west 40 chains; 50 chains; thence east 40 s less, the shore line, thence outh side of Burke's

Grant's two loca-commencing from

ated about 3 miles up Taleman unning east 160 chains; thence chains; thence west 160 chains; orth 40 chains to point of com-

int. int. r Limit No. 30.—Commencing st a uced about 4 miles east of the lay Mineral Claim, situated at An-ske, running east 80 chains; thence 0 chains; west 30 chains; thence 0 chains; west 30 chains; thence 1 chains to point of commencement. r Limit No. 31.—Commencement t 50 chains; thence north 50 chains; west 80 chains; thence south 50 o point of commencement. vest so chains, encement, a point of commencement, 1 this 28th day of March, 1907.

D. MCDONALD, Locator.

The is hereby given that thirty (30) er date I intend to apply to the te the Chief Commissioner of Lands this for special licenses to cut and way timber from the following de-lands, situated in the Renfrew Dis-

ands, situated in the Remnew Dis-No. 1.—Commencing at a post "". W. McG. S. S. corner," planted ne half mile north of Bugaboo ind about three miles from the of said creek with the Gordon hence north 80 chains; thence west say thence south 80 chains; thence thains to point of commencement. No. 2.—Commencing at a post "J. W. Mc.G. S.W. corner," plant-he east line of Claim No. 1 about ns north of the southeast corner thence north 80 chains; thence chains; thence south 80 chains; west 80 chains to point of com-but.

west 80 chains to point of com-lent. No. 3.—Commencing at a post "J. W. McG. S.E. corner," planted west line of Claim No. 1, about 30 orth of the southwest corner ther-ce north 80 chains; theree west '80 thence south 80 chains; theree chains to point of commencement. No. 4.—Commencing at a post "J. W. McG. S.W. corner," planted north 80 chains; thence east 80 thence south 80 chains; theree east 80 thence south 80 chains; theree east to point of commencement. No. 5.—Commencing at a post "J. W. McG. S.E. corner," planted north 80 chains; thence east to point of conmencement. No. 5.—Commencing at a post "J. W. McG. S.E. corner," planted north 80 chains; thence east to thence south 80 chains; thence east to thence south 80 chains; thence east to the conth 80 chains; thence east to point of commencement. No. 6.—Commencing at a post "J. W. McG. S.E. corner," planted northeast corner of Claim No. 5. north 80 chains; thence east s to point of commencement. S. to chains; thence east s to point of commencement. J. W. McGREEGOR. in, B.C., 3rd April, 1907.

MATTER of the Rivers and

Act, the Matter of an application of rnational Timber Co. to construct in Campbell River, Sayward Dis-itish Columbia.

The formation of the fo

nly land affected is Government Indian Reserve, and land owned on Hedges, David M. Rogers and k L. Munns. INTERNATIONAL TIMBER CO., their Solicitors.

their Solicitors, BODWELL & LAWSON. this 3rd day of April, 1907.

10

<page-header><page-header><page-header><text><text><text><text><text><text><text><text><text><text><text><text><text><text><text><text><text><text><text><text><text><text><text><text><text><text><text><text><text><text>

VICTORIA SEMI-WEEKLY COLONIST

NOTICE is hereby given that 30 days after date I intend to apply to the Hon the Chief Commissioner of Lands and Works for special license to cut and carry away timber from the following described indis in the Carlboo District: No. 1. Beginning at a post planted on the east shore of Clear Water lake dont

Friday, April 5, 1907.

so chains sould, intercent acres.
2. Commencing at claim No 1, running thence west 80 chain chains; thence east 80 commencement.
3. Commencing at 1 claim No 2, running no cast 80 chains; then thence west 80 chain mencement.
4. Commencing at 4 running north 80 cha chains; thence south so chains; then thence south 80 chain mencement.
6. Commencing at No. 4, running worth so chains to poin 5. Commencing at north 80 chains; then thence south 80 chain mencement.
6. Commencing at No. 5, running north east 80 chains to poin T. Commencing at No. 6, running north west 80 chains; then thence east 80 chain

west 30 chains; t thence east 80 ch mencement. 8. Commencing No. 7, running no west 80 chains; t

thence east No. 5, running w north 80 chains; thence south 80

mencement. 10. Commence No. 7, running north 80 chain thence south 80

Comm

Chence south 80 chain mencement. 12. Commencing at No. 5, running west north 80 chains; thei thence south 80 chains; mencement. 13. Commencing at No. 4 running west

No. 4, running wes north 80 chains; the thence south 80 chai mencement. 14. Commencing at

No. 3, running wes north 80 chains; the thence south 80 cha

March 13, 1907.

NOTICE is here

NOTICE is her days after date. I Hon. Chief Com works for a special away timber from lands in Rupert I 1. Commencing east bank of Tash as "Natural Brid, two miles, thence south two miles, place of commen-Staked February 2. Commencing and running north one mile, thence east one mile to 3. Commencing Southwest corner

3. Commencing southwest corner ning north one-1 mile thence sout one mile, thence place of commen 4. Commencing

4. Commencir northwest corne ning north one of thence south of mile to place of 5. Commencir west corner of north two miles

No. 6, runnt thence south 80

NOTICE is hereby given after date, 4 intend to an the chief Commissioner Works for permission t Vollowing described lands: Kitsumkalum valley, Ran, etct: Commencing at

Riteumkalum valley, trict: Commencing anarked R.H. W'S sou at the northesast con purchase claim; then thence west forty forty chains; thence point of commence hundred and sixty (1 Dated March 27, 1 RAY

per C. F. A. G

NOTICE is hereby mouths after date, I the Chief Commissione for a lease of 640 ac about 3 miles from Hi-as follows: Commencing at a south from T. Olser post; thence west 80 80 chains; thence eas south 80 chains to st Hazelton, March 7,

NOTICE is days after date cation to the H er of Lands an the following d Rupert District Commencing matked No. 1 a section No. 4. in running south 1 erve; thence ea corner of Indian Quatsino Na Quatsino Quatsino Sound 1 ment, containing No. 2. Comme shore of Marble tween section 34

ment, containing No. 2. Commen shore of Marble tween section 34 : thence west 80 chains; thence we Narrows; thence we Narrows; thence sout ment containing of Marble Creek; to post marked chains; thence no a Commencing 3. at southwest thence south 80 chains; thence no east 80 chains Containing 640 ac The White Th Date at Port and 23. 1907. ENC

NOTICE is hereby

NOTICE is hereby days after date we in Honourable the Chi Lands and Works fr cot and carry away f lowing described land 1. Commencing at the southwest corner clay District, marked S. Wood's, southeast chains north; thence 8 80 chains south; then point of commencem acres.

<text><text><text><text><text><text><text><text><text><text><text><text><text><text><text><text><text><text><text><text><text><text><text><text><text><text><text><text><text><text><text><text><text><text><text>

Works for special license to cut and carry is works for special license to cut and carry is any timber from the following described lands in the Carlboo District:
 No. 1. Beginning at a post planted on the east shore of Clear Water lake about 7 miles from foot of lake, thence east 40 chains; thence east 50 chains; thence east 40 chains; thence east 50 chains to point 60 chains; thence east 50 chains to point

Certificate of Improvements. Southern Cross., Ballerat, Little Dipper Fraction, Constance Fraction mineral claims, situate in the Alberni mining di-vision of Clayoquot district. Located on the cast side of Uchucholsit Harbor. Take notice that the Southern Cross Copper Mine Co., Limited, free miner's certificate No. B70,928, intend, sixty days from the date hereof, to apply to the Mining Recorder for a Certificate of Im-provements, for the purpose of obtaining a crown Grant of the above claim. And further take notice that action, un-der section 37, must be commenced hefore the issuance of such Certificate of Im-provements.

80 provements. Dated this 24th day of January, A.D. ast 1997. MINERAL ACT\_

(Form F.) Certificate of Improv

NOTICE

KOKSILAH MINING COMPANY, LTD., (Non-personal Liability.) WILLIAM FORREST, Agent. No. 7. Commencing at the north-west corner of No. 6, thence south 80 chains; thence west 80 chains; thence north 80 chains; thence east 80 chains to point of beginning. MOTICE IS HEREBY GIVEN that, thirty days after date hereof. I intend to make application to the Honorable the Chief Commissioner of Lands and Works for a license to cut and carry away tim-ber from the following described lands in ber from the following described lands and Dated February 26, A.D. 1907. H. J. FALL.

for a license to the following described for a license to commencing a coast District: Commencing a planted on South side Newik Cr 14 miles from salt water, mari 14 miles from salt water, mari N.W. Corner, thence South N.W. Corner, thence South N.W. Corner, thence South N.W. How chains, North 40 cha

114 miles from the South 15 N.W. Corner, thence South 16 East 160 chains, North 40 chains more the less to creek, thence west 160 chains to point of commencement. Located by F. COLBOURNE. 1907.

Carlboo Carlboo Carlboo but nine with 360 thence o placed and carry away timber from the following t

ovements

north two miles thence south tw baif mile to p 6. Commencin southwest corner ning north two mile, thence souto one-half mile to 7. Commencin east corner of south two miles thence north two west corner of two miles; them mile to place of 9. Commenci west corner of two stiles; then thence east on two miles to place Andre Conter of a set one-half milt thence east one-half milt then will be to place.
An conter of claim 't two miles thence is two miles thence at the set one mile; is then the set corner of claim 't two ends on a mile; is the set one mile; is

E. to point of commencement. W. E. Garrard, Agent. W. E. Garrard, Agent. NorTiCE—Thirty days after date 1 in-tiend to apply to the Hon. Chief Commis-sioner of Lands and Works for a Special License to cut and carry sway Timber from the following described lands in thence south 80 chains thence east 80 chains; thence north 80 chains; thence east 80 chains; thence south 80 chains thence south 80 chains to point of beginning. No. 5. Commencing at the Southeast cor-rent post situate at the Southeast cor-the dwest thence following same South and East to the contrain the carlow North for 80 chains. The following at a post on north shore of Lot 72, thence 60 North, thence W. E. GREEN. W. E. GREEN. W. E. GARRARD. February 25, 1907. W. E. GARRARD. February 25, 1907. W. E. GREEN. M. W. E. GREEN. W. E. GREEN. M. W. E. GREEN. W. E. GREEN. M. C. Commencing at the north-west corner of No. 1; thence north 80 chains; thence south 80 chains; thence conner of No. 2; thence north so chains; thence south so chains; thence west so chains; thence north so chains; thence south so chains; t

The start of

H. J. FALL. NOT., E 's hereby given that 50 days after date I intend to apply to the Hun, the Chief Commissible of Lards and Works for special leense to cat and carry away timber from the following G. Arthed lands in the Lillooet District: Commencing at a post twenty chains south and twenty chains west of the south-west corner of Lot No. 814, Lillooet Dis-trict; thence south 20 chains; thence east 160 chains; thence north to Upper Lillooet river; thence westerly along sold river to the 'south-east corner of Lot S14; thence west about 120 chains; thence south 20 chains to point of commencement. Dated March 13, 1907. H. J. FALL.

# W. McDONALD. Joseph Martin, Agent.

## VICTORIA SEMI-WEEKLY COLONIST

Friday, April 5, 1907.	Friday, April 5, 1907.		VICTORIA SE	MI-WEEKLY COLON	nsr		11	
ed lands situated at Nikinat take, v District: No. 3, commencing at the 8, W. of W. McDonald's No. 1 claim; S0 chains north; thence 80 chains hence 80° chains south; thence 80 east to point of commencement. ed 10th March. 1907. W. McDONALD.	NOTICE is hereby given that sixty days first date, 4 intend to apply to the Hon. da the Chief Commissioner of Lands and H Works for permission to purchase the la Works described lands: situated in the an following described lands: situated in the Kitsumkalum valley, Range V, Coast Dis- de Kitsumkalum valley, and a ninitial post of the Court W's southeast corner planted	NOTICED is hereby given that thirty ys after date, I intend to apply to the nourable the Chief Commissioner of nds and works for permission to cut d carry away timber from the following scribed lands, situated in Clayoquot Dis- ict: 11. Starting at a post on shore of ET-	east one mile, thence south to place of commencement. 8. Commencing at a point one mile north of timber limit No. 8,041, thence north one mile, thence west, one mile, thence south one mile, thence west one mile, of Lot No. 8, thence west one mile, thence north one mile, thence south one mile to point of commencement. • 10. Commencing at a point one mile thence north one mile, thence ensuit one mile to point of commencement. • 10. Commencing at a point one mile thence west one mile, thence south one mile to point of commencement. • 10. Commencing at a point one mile of A J. Saye chains to th bence south so place of commencement of Alleson sou ment.	100 chains; thence east 80 ce south 80 chains; thence as, more or less to the shore und to the point of commence ncing at a post planted at the eson sound where it turns at Victori	Tress is the same is the attorney ompany, not empowered to issue for stock. The of the existence of the Com- rity years, from the 8th day of 1907. Inder my hand and seal of office a, Province of British Columbia.	running south 80 chains; thence west 80 chains; thence north 80 chains; thence sast 80 chains to point of commencement. 15. Commencing at a post planted at the southeast corner of Claim No. 1, run- ning south 80 chains; thence west 80 chains; thence north 80 chains; thence at the chains to point of commencement	1. Commencing at a post planted about 40 chains north of the mouth of File Creek, Carlboo District, thence west 160 chains; thence south 40 chains; thence east 160 chains; thence north 40 chains to place of commencement. 2. Commencing at northeast corner of No. 1, thence east 160 shains; thence south 40 chains; thence west 160 chains	
Joseph Martin, Agent. CE.—Thirty days from date 1 intend y to the Hon. Chief Commissioner is and Works for a special license and carry away timber from the g described lands in Clayoquot Dis- commencing at the S. corner	Dated March 27, 1904. RAY H. WILSON, Locator. fin	pham inlet on the west side, about 2 les in from mouth of inlet; thence west 0 chains; thence north 40 chains; thence st 160 chains; thence south 40 chains to ginning. 12. Commencing at a point above one- if mile in northerly from head of Ef- gham inlet, alongside of Messrs Snell d Gariard's post; thence northerly 160	of Lot No. 8, thence west one mile, horth; thence thence north one mile, thence south one is commencing at a point one mile west of lot 8, thence west one mile, thence south north one mile, thence east one mile, thence south to place of commencement. Dated Victoria, B. C. March 27, 1907. W. GLENNINGS.	east 100 chains; thence north this 251a hore or less to the south line hund er's No, 10 chaim; thence ten in dwesterly along the shore ound to point of commence- incing at a post planted on e of the head of Mereworth to sub-dy	iny of January, one choising fred and seven. S. Y. WOOTTON, gistrar of Joint Stock Companies. lets for which the Company has blished and registered are: engage in the business of buying mproving and selling real estate. ride and plat real estate and	NOTIOE, 30 days after date I intend to opply to the Hon. Chief Commissioner of Lands and Works for a special license to cut and carry away timber from the following described lands in Clayoquot District:	thence north 40 chains to point of com mencement. 3. Commencing at the northwest cor ner of No. 2, thence west 160 chains thence north 40 chains; thence east 160 chains; thence south 40 chains to place o commencement. 4. Commencing at the southeast cor ner of No. 3, thence east 160 chains; thence	
and lying about 1 mile E. of Lot nee 70 chains W.; thence 120 N.; E. to W. boundary of W. E. timber application; thence S. and g boundary to the shore line; thence g shore southerly to point of com- tent. W. A. SHARPLES W. B. Gartard, Agent.	NOTICE is hereby given that, two here the second se	<ul> <li>a call and s post. Challes interesting and a call is thence east 40 challes; thence south .</li> <li>a chalms; thence west 40 challes; thence south .</li> <li>b challes; thence west 40 challes; thence life interest 160 challes; thence north 40 challes; thence east 160 challes; thence south 40 challes; thence east 160 challes.</li> <li>a line to beginning.</li> <li>commencing at southeast corner is southeast corner is shown of a ball miles.</li> </ul>	NOTICE is hereby given that thirty days after date, we intend to apply to the Hon. Chief Commissioner of lands and works for special license to cut and carry away timber from Bise following, described, land, situated in Rupert District: 1. Commencing at a work of the based of	ance south 120 chains; thence east also ose of 2. To the shore of Mereworth sell or tr is not and worth sound to point of com- worth sound to point of com- incing at a post planted of a to former of the former of the south 20 chains; sale or the former of the south 20 chains; sale or the linears; thence north 80 linears;	bue same in lots of tlacts, piedge ansfer personal property of any orporate stocks, boads or obliga- any individual or corporation: build, buy, lease or otherwise stels, or boarding houses: manufacture and sell by, whote- retail all manners of spirituous	1. Commencing at the southeast corner post structe on the north shore of Great Central lake and about 40 chains west of lot 81; thence 400 chains north; thence 400 west; thence 100 chains north; thence west to east boundary of lot 88; thence fol- lowing boundary to lake shore; thence east 80 chains; thence south to shore line; thence east along shore to point of com-	south 40 chains; thence west 160 chains thence south 40 chains to place of com mencement. 5. Commencing at the northwest cor ner of No. 4, thence west 160 chains thence north 40 chains; thence east 160 chains; thence south 40 chains to point o commencement. 6. Commencing at the southeast cor ner of No. 5, thence east 160 chains	
CE IS HEREBY GIVEN that, hays after date, I intend to apply Hon, the Chief Commissioner of and Works for a special license to carry away timber from the fol- described lands, situate in Skeena immencing at the Southeast corner	A south S0 chains to starting point. Hazelton, March 7, 1907. W. H. PHERCE.	rth from head of Effingham Inlet, thence ext 160 chains, north 40 chains, east 0 chains; south 40 chains; to beginning. 15. Commencing at southwest corner st planted about two miles northwesterly om head of Effingham inlet (at about W, corner of No. 14), thence north W, being the part of the source of the source the source of the source	80 chains west; thence 30 chains south; thence 80 chains east to place of commence- ment. 2. Commencing at same post as No. 1 marked "N. E. Corner"; thence 80 chains; south; thence 80 chains west; thence 80 chains as to chains north; thence 80 chains east to small bay or thence 80 chains west; thence 80 chains; south; thence 80 chains west; thence 80 chains worth sound the source 10 chains west; thence 80 chains worth sound the source 10 chains west; thence 80 chains worth source the source 10 chains west; thence 80 chains worth source 10 cha	e west 50 chains to the shore 5. To i h sound; thence north and ontrol b menchement. noting at a post planted in a n the north side of Mere four miles west of the S.W. and to end	build, buy, lease or otherwise reweries and to engage in the are or sale of al kinds of malt build, buy lease or otherwise unlidings for the canning of fish, neage in the business of canning beaweice meserving and disposite	March 18, 1907. E. J. HUTTON, S. KENT, W. B. GABRARD. 2. Commencingta the southest correr ner post same point as northwest correr	thence north 40 chains; thence west 16 chains; thence south 40 chains to place o commencement. 7. Commencing at the northwest cor- ner of No. 6, thence west 160 chains thence north 40 chains; thence east 16 chains; thence south 40 chains to place o	
bout 2½ miles South of Labonchere , and on the East side of King's Burke's Channel, thence West 40 thence North 40 chains, thence 0 chains, thence North 80 chains, East 40 chains, thence South 40 thence East 40 chains more or the shore linc, thence following re line to the point of commence-	the following described lands situated in	Staked March 13, 1907.	place of commencement. 8. Commencing at a stake at the out- let of Athuck lake, marked "International Lumber Co."; thence 40 chains north; thence 80 chains east; thence 50 chains south; thence 80 chains west; thence 40 commencement. 4. Commencing at a stake about one mile east from the outlet of Athet's lake, marked "International Lumber Co."; S. W. corner"; thence 50 chains north; thence 80 chains east; thence 80 chains south; thence 90 chains west to place of com- mencement. THOMAS MARKS, Located February 24, 1007.	h sound; thence west along canneries Mereworth sound to point of 8. To-	or otherwise: build, buy, own, lease, manage	boundary of lot 70; thence following Sound- ary east to point of commencement.	thence north 40 chains; thence west 16	e tri
<ul> <li>this 21st day of February, 1907.</li> <li>S. GRANT.</li> <li>B. F. Jacobson, Agent.</li> <li>mmencing at the Southeast corner</li> <li>S. Grant's Timber Claim No. 1,</li> <li>2% miles South of Labouchere,</li> <li>on the East side of King's Isl- burke's Channel, thence West 40</li> </ul>	shore of Marble Creek on section line be- tween section 34 and 27, Township No. 11; ch thence west 80 chains; thence south 40 so chains; thence west to shore of Quatsino Narrows; thence northeast to end of Nar-	, thence east 80 chains; thence north 80 ains; thence west 80 chains; thence uch 80 chains to beginning. Staked March 14, 1907. 18. Comfhencing at southeast corner	NOTICE is hereby given that 30 days after date, I intend to apply to the Hon- ourable the Chief Commissioner of lands to the shore to the shore	small creek in the centre at they may Village bay, Mereworth sound; 11. To 60 chains; thence north 80 ing busine e west 80 chains more or less advisable: of Mereworth sound; thence 12. To	carry on a grinting and publish- ess in any manner they may think engage in any manner of mer-	boundary east to lake shore; thence fol- lowing shore to point of commencement. March 20, 1907. E. J. HUTTON,	11. Commencing at the southeast con- ner of No. 10, thence north 160 chains thence cast 40 chains; thence south is chains thence west 40 chains to place o commencement.	
thence North 40 chains, thence chains more or less, thence South ins, thence following the shore the point of commencement, 1007. S. GRANT. B. F. Jacobsen, Agent.	ment containing 640 acres more or less. In 3. Commencing at post No. 2, on shore of Marble Creek; thence south 80 chains 55 post marked No. 3, thence west 80 beins: thence north 80 chains; thence east set	ence west 80 chains; thence north 80 ains; thence east 80 chains; thence south chains. 20. Commencing at southwest corner. anding with nost No. 19 thence nerth 80	carry away timber from the following des- cribed lands, situated in the Clayoquot District: 1. Commencing at a post planted at the northeast corner of T. L. No. 34 on the on chains: thence	east 60 chains; thence south otherwise	of articles to be used in mercan- ness, and to build, buy, lease of acquire all lands and premises for such mercantile business;	after date we intend to apply to the Hon.	12. Commencing at the southeast con- ner of No. 11, thence west 160 chains thence east 40 chains; thence south 16 chains; thence west 40 chains to place of commencement. Dated this day of March, A.D. 1907 H. J. GALL. NOTICE is hereby given that 30 day	ic r r
a mile East of Creek, along line of Section 36, Town- commencing from the Northeast of Section 36, thence West 80 thence South 40 chains, thence chains, thence South 80 chains, East 40 chains, thence North 120 nore or less to the point of com- ent, containing in all 640 acres	and 23, 1907. ENOCH O. WHITE. Asent. po	st, standing with post No. 21, thence orth 80 chains; thence west 80 chains;	north side of Sproat Lake, thence north 160 chains; thence east 40 chains; thence south 160 chains; thence west 40 chains Staked 13th day of March, 1907. 2. Commencing at a post planted along- side of post No. 1, thence west 40 chains thence north 160 chains; thence east 40 chains thence south 160 chains to point of commencement: Staked 13th day of March 1907. 3. Commencing about 40 chains west of the southwest corner of No. 2, thence north 160 chains; thence east 40 chains ber sound; the south 160 chains west of the southwest corner of No. 2, thence 19. Comme					
this 26th day of February, 1907. S. GRANT. B. F. Jacobsen, Agent. mencing at a post marked "S. near Beila Coola Townsite, and Lot 127, thence East 40 chains, North 160 chains, thence West 40	days after date we intend to apply to the Honourable the Chief Commissioner of po- Lands' and Works for special license to cut and carry away timber from the fol- train the southwest corner of Township 1, Bar- chay District, marked C. W. Frank's and states and the southwest corner of the	23. Commencing at southeast corner st situated about five miles in north om head of Effingham inlet and standing northeast corner of No. 21, thence- rith 80 chains, west 80 chains, south 80 ains, thence east 80 chains to beginning. 24. Commencing at S. W. corner post anding with No. 23, thence east 80	4. Commencing at the southwest corner post of No. 3, thence west 40 chains thence north 160 chains; thence east 40 chains; thence south 160 chains to point of com- mencement.	the line of D. W. Trotter ness of k to the shore of Drury Inlet south and westerly along Drury Inlet and Grappler to for mmencement.	n roads, and constructing, own- fring, leasing, operating any and e facilities and equipment useful ssary or convenient in the Jusi- ogging timber, of buying, owning, rating vessels, whether operated or other power, of entering into for the logging of timber owned construct, erect, operate and	thence 80 chains west to place of com- mencement. 2. Commencing at a stake planted about a mile from the Skeena river, in a south- erly direction, marked N.W. corner; thence south 80 chains; thence east 80 chains; thence north 80 chains; thence west 80 chains to place of commencement, in the Kilutseen Valley. Expld. March 11. 1907. R. CUNNENGHAM & SON, Ltd. Per G. A. Huson, Agent.	thence west 40 chains; thence south 8 chains; thence east 40 chains; thenc south 60 chains to the point of commence ment. Victoria, March 20, 1907. GEORGE T. FOX. CERTIFICATE OF THE REGISTRA TION OF AN EXTRA-PROVIN-	
nore or less to the Necleetsconnay hence South along said river to commencement, containing 640 ore or less. this Sth February, 1907. S. GRANT. A. C. Christiansen, Agent. mencing at the Northwest cor-	chains north; thence 50 chains west; thence 50 chains south; thence 50 chains east to point of commencement, containing 640 arres. 2. Commencing at northeast corner of Do claim No 1, running north 50 chains; 24 thence west 50 chains; thence south 50 60 chains; thence east 50 chains to point of commencement.	chains; thence south 80 chains, to begin- ng. 25. Commencing at southeast corner st situated at northeast corner of No.	5. Commencing at a stake planted about 40 chains north of the southeast corner of No. 1; thence north 120 chains; thence east 40 chains; thence south 40 chains more base to the north more corner of timber	A. J. SAYER, Vancouver, B. C. es and hereby given that 30 days	electric works and power houses, plants and such other applian- conveniences as are necessary er for the generating of electri- identic nower:	NOTLICE is hereby given that thirty days after date I intend to make applica- tion to the Chief Commissioner of Lands and Works for a special license to cut and	CIAL COMPANY. "Companies Act, 1897." I hereby certify that the "British Co	
he Bella Coola Development Co.'s new, Lot 238, North side of South Arm, thence North following the te 40 chains more or less, thence chains, thence North 40 chains, ast 40 chains more or less, thence chains more or less to the West the said Pulp Lease, thence fol- he survey line of said Pulp Lease	calim No. 2, running north 80 chains, thence point east 80 chains; thence south 80 chains; the thence west 80 chains to point of com- mencement.	sts 23 and 24, thence west 80 chains; ence north 80 chains; thence cast 90 ains; thence south 80 chains to begin- ng. 27. Commencing at southeast corner thated about one mile north of, No. 26 st, thence north 80 chains; west 80 ains; thence south 80 chains; thence east Chains.	Staked the 14th day of March, 1907. A. F. GWIN, per Thos, Rowley, Agent. 	north one mile, thence east one phace of commencement. encing at a stake set at the context of the state set at the b one mile, thence east one b adaptic connection of claim No. 31 and b one mile, thence east one b adaptic connection of the state set at the state set at the phace of commencement. b one mile, thence east one which ele	power for propelling tranwars, or ing, hauling, lifting, pumping, crushing, smelting, drilling mill- por any other operations of any skind whatever to which it may ed, or to be used or supplied in n with any other purpose for setricity or electric power may be r required: comstruct exect maintain a line	Southwest corner of claim; thence so chains east; thence 80 chains north; thence 80 chains west; thence 80 chains along the bank of river to commencement. March 22, 1907. IDA E. BONSER, A. E. JOHNSTONE, Agent. NOTICE is hereby given that thirty days	any or the objects of the Company of the which the legislative authority of the Legislature of British Columbia extends. The head office of the Company is sitt ate in the City of Portland, County of Multanomah, State of Offegon, U. S. A. The amount of the capital of the Com pany is Ten million Dollars, divided int Ten million shares of One Dollar each. The head office of the Company in thi	e 19 19 10 10 10 10
olnt of commencement, containing 0 acres more or less. 18th February, 1907. S. GRANT. B. F. Jacobsen, Agent. meneing at the Northeast corner at one and a quarter miles more Southeast of the Bella Coola De-	<ul> <li>Commencing at solitivest corner of north 80 chains; thence east 80 chains; thence north 80 chains; thence east 80 chains; thence south 80 chains to point of com- e.</li> <li>Commencing at southwest corner of No. 5. running north 80 chains; thence the chains; thence south 80 chains; thence fill cast 80 chains to point of commencement. The commencing at southwest corner of come</li> </ul>	Staked March 16, 1907. A. F. GWIN, Per W. Corkish, Agent. NOTHCE is hereby given that thirty ys after date, I intend to apply to the onourable the Chief Commissioner of nds and works for permission to cut and rr away timber from the following des-	NOTICE is hereby given that, 30 days after date, I intend to apply to the Hon. Chief Commissioner of lands and works for a special license to cut and carry away timber from the following described lands in New Westminster District; Commen- cing at a post planted on the shore of Malaspino strait, at the northwest corner to the west line of T. L. 7,967; thence south S0 chains; thence west about 70 chains to the shore of Malaspino strait; bo contin of commencement. Staked March 12, 1907. E. B. MARSH, Vancouver, B.C. NOTICE is hereby given that, thirty	place of commencement. at corner of claim No. 32, and h one mile, thence east one place of commencement. as the co- determine to serva. It is serva.	construct, erect, manually a line of telephone or telegraph along the across or under any such place proration may from time to time to the Corporation may by nts, workmen, or agents, enter highway, street, public bridge or the place as aforesaid, for the of erecting and maintaining its	after date, I intend to apply to the Hon. the Chief Commissioner of Lands and Works for a license to cut and carry away imber from the under-mentioned lands in Uchucklesit Harbor, Clayoquot District, B. C. No. 24. Commencing at E. Winerals' northeast corner stake, thence west 40 chains more or less, thence east 40 chains	Province is situate in the City of Vi- toria, and Albert Edward McPhillip K. C., whose address is Davie Chamber Bastion Street, Victoria, B. C., is the a torney for the Company, not empowere to issue and transfer stock. The Company is limited. Given under my hand and Seal of Offic at Victoria, Province of British Columbia	c s s s d d
t Co's Pulp Lease, Lot 149, on with side of South Ben- Arm, thence West 40 chains, or less, thence South 40 thence West 40 chains, thence chains, thence East 40 chains, North 40 chains, thence East 40 nore or less to the shore line, ollowing the shore line to point	No. 7, running north 80 chains; thence ea west 80 chains; thence south 80 chains; m	st 80 chains; thence north 80 chains, ore or less to shore of lake, thence fol-	days after date, I intend to apply to the running north	h 1/2 mile; thence west one sary for south one mile; thence east using, er	making, completing, operating, ecting and maintaining the sys-	Staked March 16, 1907.	The objects for which the Company ha	18
nencement, containing 640 acres less. this 19th day of February, 1907. S. GRANT. B. F. Jacobsen, Agent. mencing at the Southeast corner ella Coola Indian Reserve, thence chains, thence West 80 chains.	<ul> <li>No. 5, running west 80 chains; thence 2, north 80 chains; thence east 80 chains; thence east 80 chains; is northeast corner of 0.0, 7, running west 80 chains; thence is north 80 chains; thence east 80 chains; thence is thence south 80 chains; thence east 80 chains; thence is thence east 80 chains; thence is thence east 80 chains; thence east 80 chains;</li></ul>	2. Commencing at a post marked No. function of the shore, about one mile from No. thence south 80 chains; thence east chains; thence north 80 chains; thence est 80 chains to beginning. 3. Commencing at a post standing with o. 2, thence north 80 chains, more or so, to shore line, thence following shore as westerly and southerly and easterly beginning containing 600 ceres more or	Const District, Range No. 1. 1. Commencing at a post planted at the of crown Grant 13; thence south 60 chains; thence of Crown Grant 13; thence south 60 chains; thence point of commencement. 2. Commencing at s post planted at the point of commencement. 2. Commencing at s post planted at the point of commencement. 2. Commencing at s post planted at the point of commencement. 30. Comme	nering at a sinke set at the mile thence west one mile; i mile thence west one mile; north 3/2 mile to place of at. encing at a sinke set at the mer of claim No. Si and run- ther of the sinke set at the mer sinke set at the mer sinke thence east one mile, one mile thence west one mile, mer sinke set at the sinke set at the sengers a mer sinke set at the sinke set at the mer sinke set at the sinke set at the the sinke set at the sinke set at the mer set sinke set at the sinke set at the sengers a sinke set at the sinke set at the sinke set at the sengers a sinke set at the sinke set at the sinke set at the sengers a sinke set at the si	ay out, constant, addute and y steam, electricity or any kind e power and maintain a single track, standard or narrow, gauge for the purpose of conveying pas- nd freight, including all kinds of ise, and to build and operate s in connection therewith; and re the power to construct, equip, and onerate all necessary roads.	date, I intend to apply to the Honorable the Chief Commissioner of Lands and Works for a special license to cut and carry away timber from the following des- cribed lands, situated in Barkley District in the Province of British Columbia, to wit: Commencing at a post planted forty chains south of the southeast corner of lot number forty forus [44] San Mateo bay,	or British Columbia, Canada, celleved t contain coal, precious metals, valuabl stone, oll or other valuable products. 2nd. To develop and prosecute coal min ing, mining of precious metals, boring for fas, quarrying of stone, oll productio and manufacture of humber; the sale of coal, precious metals, gas, stone, onl an iumber; or the manufacture and sale of	
orth 80 chains more or less to yton's pre-emption, thence East, John Clayton's South boundary Indian Reserve, to the point of ement, containing 640 acres more this 27th day of February, 1907. S. GRANT. B. F. Jacobsen, Agent.	north 80 chains; thence east 80 chains;	Staked February 28, 1907. 5. Commencing at a post marked No.	<ul> <li>thence east 100 chains; more or less to point of commencement.</li> <li>2. Commencing at a post planted at the S0 chains; thence north 80 chains; thence north 80 chains; thence morthwest corner of L. P. Strong No. 2</li> <li>Commencing at a post planted at the lie to place south 80 chains; thence west 120 chains, more or less, to the northeast 120 chains to the north line of L. P. Strong No. 24. Comme southest thence and the north line of the place south 80 chains to the north line of the southeast tow interest two southeast tow interest two southeast tow interest tow interest tow interest southeast tow interest southeast tow interest southeast tow interest southeast tow interest tow interest southeast tow interest tow interest tow interest tow interest tow interest tow interest southeast tow interest southeast tow interest tow interest tow interest tow interest southeast tow interest tow interest tow interest tow interest southeast tow interest tow interest tow intere</li></ul>	encing at a stake set at the poration,	and to levy and collect toll from	thence east eighty (80) chains, thence south forty chains, thence, west forty chains, thence south forty chains, thence west eighty chains, thence north forty chains, thence east forty chains, thence ment. March 16, 1907. E. L. BAILEY, Per E. J. Conner.	or switches to connection with existin lines of railroad; to purchase, own, lease	
mencing at the Northeast corner illa Coola Development Co.'s Pulp bt 44, North side of South Ben- a, thence East 120 chains, thence chains, thence West 120 chains less, thence following the Easter- ary of the Balla Coola Develop- nip Lease, Lots 43 and 44, to commencement, containing 640	13. Commencing at northeast corner of No. 4, running west 80 chains; thence horth 80 chains; thence east 80 chains; thence south 80 chains to point of com- imencement.	chains; thence south 80 chains; thence est 80 chains to beginning. 6. Commencing at a post marked No. standing with No. 5, thence east 80 ains; thence south 80 chains; thence	<ul> <li>No. 1 Chains; thence cast 80 chains; thence north 20 chains to point of com- mencement,</li> <li>4. Commencing at a post planted about 50 chains cast of the northwest corner inits south 3/2</li> </ul>	two miles, thence south ½ of commencement. the of claim No. 24 and run- lieges as 6 mile, thence east one mile; or condu	and vessels owned and operated Company, and for all other real ssary rights and powers or priv- may be necessary or incidental icive to the attainment of the purposes of any of them:	LAND REGISTRY OFFICE In the matter of an application for a Duplicate of the Certificate of Title to. Sections 1 and 2. Ranze VIL, and E 14 of	the development of the properties of sai corporation; to exercise the power of en inent domain; to acquire by deed, gift of purchase or otherwise, rights of way fo any railroad, track, switch, siding, statio	
re or less. the 20th day of February, 1907. S. GRANT. B. F. Jacobsen, Agent. MINERAL ACT. (Form F.)	March 13, 1907. C. W. FRANK. S. WOOD. NOTICE is hereby given that thirty H days after date, I intend to apply to the Hou. Chief Commissioner of lands and works for a special license to cut and carry do	AF. GWFN. Per H. Lynn, Agent. NOTICE is hereby given that thirty iys after date, I intend to apply to the ononrafile the Chief Commissioner of nds and works for permission to cut id carry away timber from the following scribed lands, situated above the head	lagoon; thence south along the shore of Crown Grant No. 427; thence east 80 chains to the point of commencement. 20 chains west of the S. W. corner of D. W. Trotter No. 35 claim; thence east 160 chains; thence south 40 chains; thence west 160 chains; more or less, to the shore thence north	The second secon	n this Company, and to that end, the notes, bonds, drafts acceptan- ther contracts of this Company, ecure the payment thereof by its s of personality of reality, and h the objects and execute the d franchises of this corporation:	the first publication hereof, to issue a Duplicate of the Certificate of Title to above lands issued to Joseph Richards ou the 12th March, 1878, and numbered 2212A.	chandise business. 6th. To acquire by gift, purchase, leas or otherwise, and to own. hold, improve or interview lease and exchange, sell, con	
rtificate of Improvements. n Cross., Ballerat, Little Dipper Constance Fraction mineral trate in the Alberni mining di- Clayoquot district. Located on side of Uchucholsit Harber. otice that the Southern Cross line Co., Limited, free mimer's No, B70,928, intend, sixty days	Jands in Rupert District: 1. Commencing at a stake set on the cast bank of Tashish river at place known as "Natural Bridge" and running north two miles, thence east 1/2 mile, thence south two miles, thence west 1/2 mile to place of commencement. Staked February 28, 1907.	<ol> <li>Commencing at a post standing ongside of No. 17 about one mile up nderson river, from the head of Anderson ke, thence west 80 chains, thence north chains; thence east 80 chains; thence with 80 chains to beginning.</li> <li>Commencing at a post about two do not miles up Anderson river, thence</li> </ol>	the shore of Simoon sound to point of commencement. Victoria B. C., March 27, 1907. L. P. STRONG, Vanconver. B. C.	Moritor mer of claim No. 29 and run- tend to a sioner of '4 mile, thence east two miles '4 mile, thence west two ce of commencement. encling at a stake set at the of the follow District:	Lands and Works for a special cut and carry away timber from wing described lands in Barclay	Application for grant or lease of fore- shore and submerged lands in Esquimat harbor, Vancouver Island, British Col- umbla.	vey, mortgage or otherwise dispose o lands or any or all kluds of property, pel sonal or mixed, or any interest therein; t lay out or dedicate lands for public o private use, and to construct houses o buildings for any purpose whatsoever. The to horrow money and secure th	2. 0. 1. 1. 1. 1. 1. 1. 1. 1. 1. 1. 1. 1. 1.
date hereof, to apply to the ecorder for a Certificate of Im- is, for the purpose of obtaining a ant of the above claim. ther take notice that action, un- n 37, must be commenced before nce of such Certificate of Im- bis 24th day of January, A.D.	and running north one mile, thence west me mile, thence south one mile, thence east one mile to place of commencement. 3. Commencing at a stake set at the southwest corner of claim No. 2 and run, the mile thence south one mile, thence west i mile thence south one mile, thence east one mile, thence north one-half mile to place of commencement.	nin So chains, thence west so chains, nence north 80 chains; thence east 80 21. Commencing at a post alongside of 0. 20, thence north 80 chains, thence; ence west 80 chains; thence south 80 nains; thence east 80 chains to begin- ng. Staked February 17, 1907.	in Coast District, Range 2, Scymour In- let: 1. Commencing at a post planted on the east side of Seymour lulet, and six miles north of the Eelypse Narrows; thence east 40 chains; thence south 160 chains; thence west to 0. Commencing at a post planted on the init to place 10. Commencing at a post planted on the southeast two 10. Commencing at a post planted on the 10. Commencing at a post planted on the planted on the 10. Commencing at a post planted on the 10. Commencing at a	o miles, thence north ½ mile two miles; thence south ½ encing at a stake set at the mer of claim No. 25, and run- thence w in the thence east two miles thence we chains; ti	commencement. nmencing at a post planted 80 orth from northeast corner of 0. 1, running south 80 chains; rest 80 chains; thence north 80 hence east 80 chains to point of	Statutes of Canada, 1906, section 34, chap- ter 143, the undersigned by petition, dated this day have applied to the Governor in Council for approval of the area plans and site of the following proposed works to occupy the foreshore and submerged grounds adjoining or abutting on all that piece or parcel of land knowu as glichard's	Sth. To lease, sell, dispose of or conversion of the property or all of its property or any part thereof when deemed necessary or proper and generally to do each and every ac and thing which at any time it may be necessary, requisite or convenient to do order to accomplish the purposes ex	
MINERAL ACT (Form F.) tificate of Improvements NOTICE Dora and Ruby Fraction mineral	4. Commencing at a stake set at the northwest corner of claim No. 3, and running north one mile, thence west one mile, thence south one mile, thence east one mile to place of commencement. 5. Commencing at a stake set at south H west corner of claim No. 4 and running in north two miles; thence west one-half mile to thence south two miles; thence east one half mile to place of commencement.	per D. C. McDonald, Agent.	Seymour Inlet; thence northerly along the miles to place shore of Seymour Inlet to point of com- 17. Comme	e of commencement. encing at a stake set at the northwest	mencing at a post planted at the t corner of Claim No. 2, running	eighty-seven one-hudredths (87 1-100) parts of an acre more or less; and all	its corporate powers.	
tuate in the Helmcken Anima of Victoria District, located on Mountains. Dice that the Koksilah Mining Ltd., (Non-personal Liability). r's certificate No. B1688, intend, s from the date hereot, to apply Ining Recorder for a Certificate ements for the ourpose of ob-	nair mile to place of commencement. 6. (Commencing at a stake set at the southwest corner of claim No. 5 and run- ming north two miles; thence west one-half cl mile, thence south two miles, thence east of one-half mile to place of commencement, 7. Commencing at the stake on the south- period running south two miles; thence west one-half mile m theore north the running thence east one of the	1. Commencing at a post planted nine ples up the Upper Stave river and 20 nains east of the river; thence north 80 rains; thence west 80 chains; thence uth 80 chains; thence east 80 chains to int of commencement. 2. Commencing at a post planted seven lies up the Upper Stave river and 20 usins east from the river; thence north	2. Commencing at a post planted on the west side of Seymour lulet in a small bay about 44 miles north of Eclypse Narrows on the north side of the bay; thence north and contains; thence west 160 chains; thence south 40 chains; thence east 160 chains; thence south 40 chains; thence east 160 chains; thence ast to point of commencement. 3. Commencing at a post planted on the S. E. corner of A. J. Sayer's No. 2 claim; thence west 40 chains; thence south 80 chains; thence west 40 chains; thence south 80 chains; thence or less to the shore of Seymour lulet; thence north and east- erly along the shore of Seymour lulet to point of commencement.	24 mile; thence west two ce of commencement. mer of claim No. 22 and run- to miles; thence south 1/4 mile two miles; thence north 1/4 of commencement. encing at a stake set at the north set of the commencement. Southwest two miles; thence south 1/4 mile thence set two miles; thence south 1/4 mile thence set the commencement. Southwest the commencement south 1/4 mile the commencem	point of commencement. mencing at a post planted at the t corner of Claim No. 4, running chains; thence west 80 chains; outh 80 chains; thence east 80 point of commencement. immencing at a post planted at the t corner of Claim No. 3, running chains; thence west 80 chains;	in victoria city Land, Registry office in absolute fee book, volume 13, follo 320, number 10912 B, namely: (a) A wooden bridge with pile founda- tions having a width of fifty (50) feet more or less and connecting Richards Island, with the shore; and a wooden platform with pile foundations running along the east side of the said bridge for the whole length thereof and also connecting Rich-	a post planted at the south-east corner o Lot 104, Sayward District; thence north along the lines of Lot 104 and Lot 11 about 50 chains to the angle of Lot 119 thence east about 30 chains to Lot 40 thence south to the south-west corner o Lot 40; thence east about 26 chains t shore of Okishollow Chand; thence south westerly along shore to point of commence	•
Crown Grant of the above claims. ther take notice that action, un- n 37 must be commenced before ree of such Certificate of Im- s. his 8th day of February, 1907. AH MINING COMPANY, LTD., (Non-personal Liability.) WILLIAM FORREST, Agent.	West corner of claim No. 4 thence south the two miles; thence east one-half mile thence of north two miles; thence west one-half mile to place of commencement. 9. Commencing at the stake on south- west corner of claim No. 4, and running West one-half mile, thence south two miles,	victoria, B. C., March 27, 1007. L. P. STEIONG, Vancouver, B. C., Smith, Locator.	the cast shote of beins north of Eclypse Nar- rows; thence east 60 chains; thence north 40 chains; thence east 40 chains; thence thence north 40 chains; thence east 40 chains; thence north 40 chains; thence east 40 thence west thence north 40 chains; thence east 40 thence west thence north 40 chains; thence as 40 thence west thence north 40 chains; thence as 40 thence west thence north 40 chains; thence thence west thence thence north 40 thence west thence the thence thence	ner of claim No. 17, and run- mile; thence south one mile; thence south one mile; east one mile, thence north lace of commencement.	west corner of Claim No 6, run- th 80 chains; thence west 80 hence north 80 chains; thence east to point of commencement. imencing at a post planted at the corner of Claim No 5 running	ard's island with the shore: (b) A saw mill having a length of two humdred (200) feet by a width of one hun- dred (100) feet, situated partly on Richards island, and partly on the foreshore and submerged land abutting on the northern shore of Richard's island: (c) An L shaped wooden wharf com- mencing on the southerly shore of Rich- ard's island aforesaid having a width of	NOTICES. NOTICE is hereby given that thirt: days after date we intend to apply to tai third: commissioner of Lands and Work	
IS HEREBRY GIVEN that, s after date hereof, I intend to lication to the Honorable the missioner of Lands and Woxks nee to cut and carry away tim- the following described lands in trict: Commencing at a post South side Newik Creek, about South water marked F. C.	100 miles to place of commencement. 10. Commencing at stake on southwest fromer of claim No. 6 and running south two miles thence west one-half mile to place of commencement. 11. Commencing at a stake on south- west corner of claim No. 6 and running west corner of claim No. 6 and running	NOTICE is nevery given that, so days ter, date, I intend to apply to the Hon. hief Commissioner of Lands and Works or a special Heence to cut and carry away mber from the following described lands: nommencing at a post at the northeast cor- er of Lot 165, Sayward District; thence unth 61 chains; thence west to Discovery assage; thence westerly along the shore	along the shore of Seymour Inlet to point of commencement. 5. Commencing at a post planted on the S. W. corner of A. J. Sayer's No. 4 claim, thence east 60 chains; thence south 40 chains; thence east 100 chains; thence south 40 chains to the shore of Frederick south 40 chains to the shore of State and State a	THOMAS MARKS. ROVINCIAL COMPANIES, TE OF THE REGISTRATION IXTRA-PROVINCIAL COM- PANY TE OF THE REGISTRATION Company Compan	outh so chains; thence east of point of commencement. imencing at a post planted at the t corner of Claim No. 8, run- th 80 chains; thence west 80 hence south 80 chains; thence hains to point of commencement. inwest corner of Claim No. 7,	one hundred (100) feet extending out from the foreshore and submergred land in a southerly direction for a distance of five hundred and twenty-two (522) feet more or less and thence by means of an "L" along the submergred land in an easterly direc- tion for a distance of three hundred (300) feet more or less. A plan of the proposed works and a	No. 1. Commencing at post planted or east side of the Skenn river. No. 1. Commencing at post planted or east side of river about 60 chains norti of Legate Creck; thence east 40 chains thence south 40 chains; thence east 44 chains; thence south 40 chains; thence west 40 chains thence south 40 chains; thence west 40 chains to river; thence northerly	
from salt water, marked F. C., mer, thence South 40 chains, thenks. North 40 chains more or eek, thence West 160 chains to commencement. ted by F. COLBOURNE. of February, 1907. is hereby given that sixty days	to place of commencement. 12. Commencing at stake set at the north-west corner of claim No. 11 and run- ing west one mile, thence south one mile	point of commencement. DAVID VANSTONE. March 10, 1907.	6. Commencing at a post planted in Cahlotta bay, Seymour Inlet; thence east 160 chains; more or less, te the shore of Seymour Inlet; thence westerly, southerly ed as an Exi-	CERTIFY that "The Mill- east 80 cl tra-Provincial Company under ites Act 1897." to carry out south west	hains to point of commencement. mmencing at a post planted at the t corner of Claim No. 8, running fhains: thence west 80 chains:	for and to be occupied thereby have been deposited with the Minister of Public Works, and duplicates thereof have been demosited in the Land Registry Office at	No. 2. Commencing at post planted or west bank of river at Oliver's Hiffle thence west So chains; thence north S chaims; thence east So chains to river thence southerly along bank of river to	
I intend to apply to the non- Commissioner of Lands and a four yeans lease of the fol- scribed 'ands situate in Esqui- ict, Province of British Columbia ion (10) one hundred and ten, district. t Victoria, B. C. this 4th day	there and running north one-half mile, for thence west two miles, thance south one- half mile, thence east two miles to place of commencement. 14. Commencing at a stake on south- north one mile, thence east one mile, thence south one mile, thence west one mile to place of commencement.	or a special license to cut and carry away mber from the following described lands, tuated on Gilford island, B. C. 6. Commencing at the northeast cor- er-of No. 11133, thence north one mile, hence cast one mile, thence south one edile, thence west to place of commence- ent. 7. Commencing at the northwest cor- er of the licent No. 2014, thence were	Indet and Charlotta bay to point of Com- mencement. T. Commencing at a post planted at the N. W. corner of A. J. Saver's No. 6 claim thence east 40 chains; thence north 40 chains; thence west 40 chains: thence north 40 chains; thence west 80 chains; thence west to shore of Seymour Inlet thence east and southerly along the shore of Seymour Inlet to point of commence- ment. 10. Commencing at a post planted on the west side of the head of Alleson sound; A	officer of the Company is sits South 80 to f Everett, in the County a, State of Washintgon. It of the capital of the Com- nity thousand dollars, divided andred shares of one hundred south 80 thence n office of the Company in this shunte at 35 Fort street, Vic.	chains; thence west So chains; orth SO chains; thence east SO point of commencement. mmencing at a post planted at the t corner of Claim No. 4, running chains; thence west SO chains; orth SO chains; thence east SO point is commencement. mmencing at a post planted at	B. F. Graham Co., Limited, CHAS, L., BETHERTON, Pres. D. O. CAMERON, Secretary-Treas. NOTICE is hereby given that 60 days after date I intend to apply to the Hoh- wable the Chief Commissioner of Lands and Works for special license to cut and carry away timber from the following des-	Mc C & C's claim about two miles north	
i i	THOMAS MARKS.	er of timber limit No. 8,044, thence west ne mile, thence, north one mile, thence	the west side of the head of Alleson sound; toria, and Sy	rdney Child, Barrister-at-Law the south	hwest corner of Claim No. 1,	cribed lands, in the Carlboo District?	March 5, 1907.	L. L.



<text>

be offset by the advantages offered by the lake route. He thought that the elevator plants at the lake would have to be materially increased to meet the increase in the supply of wheat, as a

Contraction of the second s

result of the rapid settlement of the west. He expressed satisfaction with the amount of business the British American is doing through its Port

Regins, April & — The segniture was increase over those of March, 1900 on the improvement of the special meeting of the surger considered in March 1900 shares of the surger constant the surger constant the surger constant the transman was special meeting of the surger constant the surger constant the transman was special meeting of the surger constant the constant surger constant the constant surger constant the surger constant the constant surger constant constant surger constant surger constant surger constant sur

New York, April 3 .- The publication

Sidney Webster and of the corres-

VETERAN OF 1837 Winnipeg, April 3 .- P. H. Bradt, a Fort Garry pioneer, died yesterday, aged 93. 11 had been a resident of this city since 157 and had a remarkable career. He was on of the few curvivors of those who took pe in the stirring events of 1837. having s

Fancy Print Shirts for Business Wear

MEN'S FURNISHING DEPARTMENT.

A large purchase of Fancy Print Shirts especially suitable for

business wear has left us with a limited stock of this quick

selling and favorite line. The balance on hand we will offer

as a Friday bargain, making room for new stock constantly

Monkey Brand Scap makes copper like

given way even me he has shown hi performing the sm rank. "The lower hous to be abolished, formed a military formed a military the object of stam and putting an er Bussia" Russia." The paper furth marriage has been Grand Duke Micl

**50c** 

ambassador to Gre terview regarding in the Daily Mirr prise thereat, and nothing officially a firm the statemen

G. A. R. OF

Albany, N. Y., A iel J. O'Brien, sen of the New York s A. R., died sudde heart disease. Ma years of age, and record.

CAMPAIGN CONTRIBUTIONS



Special White Washing Vests for Dressy Wear

MEN'S CLOTHING DEPARTMENT.

An exceptionally favorable opportunity presented itself to secure a lot of splendid White Wash Shirts at a special price

for the whole consignment. These have been reserved for a

Friday bargain. The Yests are plain white with stripes and

broken checks in all the new and dainty patterns for smart arriving. These Shirts are in blue and black checks, regular value 75c. Friday's special wear. Our special sale tomorrow \$1.00 wear. Our special sale tomorrow

each .....

SPRING CLEANING AND THE HOUSEWIFE --- Here's a Bargain Chance for Additional Brightness in the Home

at a Fractional Cost, offered by the House Furnishings Dept., 2nd Floor. TAPESTRIES

FIN

At Less Than One-Half. Special Clearance Sale Tomorrow at per yard 75c

We too have been doing a little "Spring Cleaning" through our stock, and find that recent heavy sales have left us with considerable lengths of these Choice Silk Finished Tapestries that we can afford to dispose of as Friday Bargains. There

Good News From Our Boot and Shoe Department-Edwin C. Burt's Shoes for Women Have Arrived. Special Display Today.

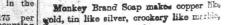
DAVID SPENCER, L

## OFFER MADE FOR PHOENIX

Books of Republican Committee Would British Columbia Mines Controlled in Afford Much Light the East Are Under Option the East Are Under Option

Mr. F. P. Buck, of Sherbrooke, president of the Phoenix Amalgamated Mines, has issued a corcular explaining the con-

templated deal, says the Montreal Star. The Phoenix Amalgamated Copper Mines, Limited, comprising War Eagle, the Red Deep, the Bald Eagle, the Lulu, the Dandy, the Missing Link, and the Pin-hook, all in the Phoenix mining camp, quite near the Granby properties, have vectored a favorable offer from a New York syndicate.



of the letter from E. H. Harriman to

gold, tin like silver, crockery like merbie,

Vietoria of Schle that the visit to L ager Empress of for the purpose of marriage. Count Benckend ambased on the Cont

cliffe college in the

San Salvador, An bardment of Amap

steamers only dam

chored off Acajutla ders from Washingt direction of the Gu order to be near t

of war developme illa has established

quarters at Amapa are protected by a

CZAR TO ABD

London Paper

London, April 5.-to be in a position the "highest authon peror of Russia pu within a month, an Michael will be app ing the infancy of t the past three or paper says the ev

the past three or paper says, the ev tion have been pro-ming rapidity in St. secret has been we lng, the Daly Mirr "Lately the Em fiven way even m

Changes Wi

ne church.

CENTRAL AMI

The c

THRONE

Big