Technical and Bibliographic Notes / Notes techniques et bibliographiques

L'Institut a microfilmé le meilleur exemplaire qu'il lui a

été possible de se procurer. Les détails de cet exem-

plaire qui sont peut-être uniques du point de vue bibli-

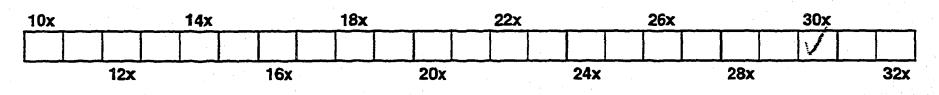
ographique, qui peuvent modifier une image reproduite,


ou qui peuvent exiger une modification dans la métho-

The Institute has attempted to obtain the best original copy available for filming. Features of this copy which may be bibliographically unique, which may alter any of the images in the reproduction, or which may significantly change the usual method of filming are checked below.

checl	ked below.	de no	ormale de filmage sont indiqués ci-dessous.
	Coloured covers / Couverture de couleur		Coloured pages / Pages de couleur
			Pages damaged / Pages endommagées
	Covers damaged /		Pages restored and/or laminated /
	Couverture endommagée		Pages restaurées et/ou pelliculées
	Covers restored and/or laminated /		
]	Couverture restaurée et/ou pelliculée	V	Pages discoloured, stained or foxed / Pages décolorées, tachetées ou piquées
	Cover title missing / Le titre de couverture manque		Pages detached / Pages détachées
	Coloured maps / Cartes géographiques en couleur		
			Showthrough / Transparence
	Coloured ink (i.e. other than blue or black) / Encre de couleur (i.e. autre que bleue ou noire)		Quality of print varies /
	Encre de couledi (i.e. adrie que biede ou noire)	\checkmark	Qualité inégale de l'impression
	Coloured plates and/or illustrations /		
	Planches et/ou illustrations en couleur		Includes supplementary material / Comprend du matériel supplémentaire
	Bound with other material /		
	Relié avec d'autres documents		Pages wholly or partially obscured by errata slips, tissues, etc., have been refilmed to ensure the best
	Only edition available /		possible image / Les pages totalement ou
	Seule édition disponible		partiellement obscurcies par un feuillet d'errata, une pelure, etc., ont été filmées à nouveau de façon à
	Tight binding may cause shadows or distortion along interior margin / La reliure serrée peut causer de		obtenir la meilleure image possible.
	l'ombre ou de la distorsion le long de la marge		Opposing pages with varying colouration or
	intérieure.		discolourations are filmed twice to ensure the best
	Blank leaves added during restorations may appear	•	possible image / Les pages s'opposant ayant des colorations variables ou des décolorations sont
	within the text. Whenever possible, these have been		filmées deux fois afin d'obtenir la meilleure image
	omitted from filming / II se peut que certaines pages		possible.
	blanches ajoutées lors d'une restauration		
	apparaissent dans le texte, mais, lorsque cela était possible, ces pages n'ont pas été filmées.		
	Cover title page	is bound	in as last page in
\checkmark	Additional comments / book but filmed as	s first p	age on fiche.

This item is filmed at the reduction ratio checked below / Ce document est filmé au taux de réduction indiqué ci-dessous.





ORDERS IN COUNCIL

AND RETURNS

RESPECTING

THE SALE OF LANDS IN UPPER CANADA;

vīz.

- COPY of all ORDERS in COUNCIL and INSTRUCTIONS sent to Upper Canada by His Majesty's Secretary of State for the Colonies, for the Regulation of the Sale or Grant of Lands in that Province.
- COPY of all the ORDERS of the Lieutenant-Governor in Council, and of the Lieutenant-Governor in Upper Canada, for the Regulation of the Location or Grant of Lands in that Province, in force on the 1st January 1835, and Copies of every Order in Council in that Province respecting the same up to the 1st of August 1836.
- RETURN of all the PATENTS for Grants of Lands from the Crown in Upper Canada, between the 1st April and 1st August 1836; stating the Names of the Persons to whom Granted; the quantity of Lands and the Township and County in which such Land is situated; the date of the Petition or other Application for such Land, and the date of Location, with the Terms and Conditions of the same; also, the dates of the Patents issued for such Lands; stating also, the several Payments made in Money, or by Note or other Security, distinguishing what part has been paid in Money or otherwise; and also the Amount of Fees paid for the same.
- COPY of the INSTRUCTIONS OF ORDERS in COUNCIL from His Masty's Secretary of State sent to Upper Canada, under which the Surrender by the Indians of their Lands were made to His Majesty; the Number of Acres of Land surrendered since 1820; stating the date of each Surrender, and the Terms or Conditions of each Surrender.
- COPY of the ORDERS in COUNCIL of the Lieutenant-Governor in Council, or Orders by the Lieutenant-Governor, for the Acceptance of such Surrender from the Indians and for the subsequent Sale or Grant of the same; stating also the Number of Grants, and the quantity of Land so Granted; the Number of Sales, and the quantity of Land so Sold; together with the Amount of Money received for the same, and the Amount of the Purchase-Money remaining due and unpaid, and the Nature of the Security for the same.

Ordered to be printed 15th July 1837.

UPPER CANADA LANDS.

Copy of a Despatch from Sir F. B. Head to the Right Hon. Lord Glenelg.

Despatch from Sir F. B. Head 10 Right Hon. Lord Glenelg.

No. 1. Regulations of the Land Granting Department.

Report of the Select Committee to whom was referred the subject of Lands granted to U. E.'s and others.

My Lord, Toronto, Upper Canada, 27 February 1837. WITH reference to your Lordship's despatch of the 25th August, transmitting the copy of an Address of the House of Commons, dated the 20th of that month, calling for certain information on points connected with the granting of land in this colony, I have the honour to forward to your Lordship the accompanying Returns prepared by the Secretary and Registrar, the Surveyor General, the Commissioner of Crown Lands, and the Clerk of the Executive Council; which I trust will be found to contain the information required by the Address of the House of Commons.

> I have, &c. F. B. Head. (signed)

No. 1.

REGULATIONS of the LAND GRANTING DEPARTMENT.

REPORT of the Select Committee to whom was referred the subject of Lands granted to U. E.'s and others; together with the Addresses to His Excellency the Lieutenant-Governor; His Excellency's Answers, and accompanying Documents relating thereto; and an Address to His Majesty on the Subject.

The select committee to whom was referred the message of his Excellency the Lieutenant-Governor, together with other documents and papers relating to the system of granting and settling the lands of the Crown, sent down in answer to an address of this house, have agreed to the following report:

Your committee, upon entering on the inquiry, perceived at once that all the information necessary to enable them to do so satisfactorily was not before them, and therefore agreed to and reported an address to his Excellency for more full information, which was adopted and presented on the 16th January last, and to which his Excellency, on the 25th of the same month, replied, that he would transmit the Address to His Majesty's Secretary of State, to receive His Majesty's pleasure thereon.

In the absence of the information required in said address, it has not been in the power of your committee to investigate the subject as thoroughly as they could wish, but from the consideration your committee have been able to give, they are of opinion that the bounty of land awarded and granted to the first loyalists in this province, and their sons and daughters when arriving at the age of 21 years, or when married, was considered and understood as a recompense and reward for their many valuable and meritorious services rendered His Majesty during the sanguinary struggle in (what was called) the American Revolution, and for their fidelity and attachment to His Majesty's person and Government; and was granted and awarded upon no other condition than that the head of the family should be resident in the province previous to the year 1798, and should also settle upon and improve some part of his own grant, or become possessed of and reside upon some other lands in the province; in which opinion they are borne out, not only by the practice of the colonial government and by facilities afforded for locating those claims from the first settlement of the province up to the year 1818, but also by such proclamations and instructions of His Majesty's Government as your committee have been enabled to examine

Taking these to be the grounds and intentions of the original grant, the restrictions and impediments which have been from time to time imposed since the year 1818, your committee conceive are most unjust and unwise, and your committee can regard them in no other light than a breach of faith on the part of the Government; and that, in the opinion of your committee, in point of practice, they have had a tendency, if not been the sole cause, of reducing the value of those grants very materially, thereby affording an opportunity for speculators to avail themselves of large quantities for a mere trifle, and retarding the progress of the country.

That in the opinion of your committee the late Orders in Council respecting these grants are altogether the most unjust and objectionable of any heretofore made, viz.: two years actual residence, to clear and fence a certain quantity of land, and build a house 18 by 20 feet,

feet, and then only allowing them to be located, even on these terms, in a few of the sur-veyed townships, and generally in the most unfavourable situations, or on the land Regulations of the remaining to be located, which is but of little value or mere refuse.

That although your committee are aware that the Executive Government profess that the Department. various regulations have been, and are at present made with a view of favouring the original holders of those rights, and to prevent them accumulating in the hands of speculators, yet your committee are compelled to state that, from all the information they have been enabled to procure from persons best qualified to judge of the effect, they have had a direct contrary tendency; and that the more obstacles and impositions are imposed by the colonial government, the more will facility be afforded for speculation in those claims, and the more their value will be reduced in the hands of the original owners. And your committee feel it to be their duty further to remark, that if what is professed by the Government were the real object, they are at a loss to conceive how the late regulations could by possibility have that effect, particularly in excluding them from locating in townships favourably situated, &c.; and they have good reason to believe that it will be viewed as altogether unjust and partial, (as it really appears to your committee to be,) as creating a distinction between those grants and applications to purchase the lands of the Crown, and calculated to weaken the faith of the subjects of His Majesty in the justice of the Government. That in the opinion of your committee all restrictions and impositions should at once be removed from all grants to the first loyalists and their sons and daughters, and also to those who served in the flank companies in the year 1812, and in the incorporated militia during the late war; and that it would conduce much to the prosperity of the province if the system of selling lands at auction, and at stated periods only, were abolished, and Crown lands sold at a moderate valuation to be fixed upon, and that agencies or boards be established in the several districts for the purpose of affording full and correct information to all persons desirous of locating or purchasing the lands of the Crown, and to locate and sell the same as occasion might require, thereby saving much expence, inconvenience and delay; and that in order that the system of selling and granting lands should be based on the most permanent footing, and on such principles as best to suit the localities and interest of all parts of the province, and be conducted on the most simple and economical plan, it is highly desirable that it should be regulated by statute law, in the framing of which would not only be combined the wisdom of the Executive, but also that of the Legislative Council and House of Assembly, together with their local knowledge and experience of the wants and interests of the several parts of the province. Your committee also herewith report an address to His Majesty, which they recommend for the adoption of your honourable house,

All of which is respectfully submitted.

Committee-room, Commons House of Assembly,] 27 February 1834.

Peter Perry, Chairman.

ADDRESS to His Excellency for Information on the subject of Lands to U. E.'s and others.

To His Excellency Sir John Colborne, K. C. B., &c. &c. &c.

May it please your Excellency,

WE, His Majesty's dutiful and loyal subjects, the Commons House of Assembly of Address to his Upper Canada in provincial Parliament assembled, humbly request your Excellency to lay Excellency. before this House, with as little delay as possible, all such communications and instructions from His Majesty's Government, since the first settlement of the province, as relate to the conditions and regulations for the location of, and obtaining patents for lands in this province by U.E. loyalists and militia, discharged officers and soldiers, pensioners, and all persons entitled to grants of land; and also as relate to the purchase of lands by individuals; together with a full and detailed statement of the present system of granting and selling lands of the Crown to the above description of persons, showing the prices, regulations and conditions upon which the above several descriptions of persons are permitted to obtain lands from the Crown.

Commons House of Assembly, 28 November 1833.

Archibald M'Lean, Speaker.

ANSWER.

Gentlemen,

I will direct the information which is requested in this address to be laid before the Answer. House of Assembly.

MESSAGE from His Excellency the Lieutenant-Governor, with Documents relating to Message from his Claims of U. E. Loyalists, &c. &c.

J. COLBORNE.

THE Lieutenant-governor transmits to the House of Assembly copies of the documents applied for in their address of the 28th November; and with reference to the annexed Order (244.)

Excellency with Documents relating to U.E.'s &c.

in Council of the 8th November, acquaints the House that, whilst it has been found necessary to check a description of traffic that conveys to speculators in land a great proportion of the rights of U, E. loyalists to free grants, and retards the settlement of particular townships, the interests of the U.E. loyalists and their descendants, and militia claimants, have in every respect been consulted, in the provisions of the Order in Council adverted to; in conformity to which, U.E. loyalists may receive patent deeds for their grants, either by residing on their land, or by improving them without actual residence; or they may obtain the full value of the lots assigned to them, by authorising the commissioner of Crown lands to dispose of them at his public sales.

The Lieutenant-governor requests the attention of the House to the instructions issued to the commissioner of Crown lands during the last two years, and to the accompanying forms of location tickets, Nos. 1, 2, 3, attached to the general regulations of 1789, on which free grants of land have been made; and also to those issued by the surveyor-general since the Order of 1818, for the performance of settlement duties, has been rescinded. Government House, 12 December 1833.

DOCUMENTS accompanying the Message of His Excellency the Lieutenant-Governor on the subject of Granting Lands to U. E. Loyalists and others.

Schedule of Documents transmitted to the House of Assembly, with the Lieutenant-Governor's Message of the 12th December 1833.

From the Executive Council Office, marked (A).

1. Rules and regulations for the land department, dated at Quebec, 17 February 1789, with three forms of location tickets.

2. Additional rules and regulations for the land department, dated at Quebec, 25 August 1789.

3. Second addition to the rules and regulations for the land department, dated at Quebec, 20 January 1790.

4. Third addition to the rules and regulations for the land department, dated at Quebec, 20 January 1790.

5. Extracts from the rules and regulations for the land department, dated at Quebec, 20 January 1790.

6. Extract from the proceedings in council at Quebec, on Monday, the 9th November 1789, respecting lands to the sons and daughters of U.E. loyalists.

7. Proclamation of Lieutenant-governor Simcoe to such as are desirous to settle on the waste lands of the Crown dated at Quebec, 7 February 1792.

8. Proclamation of Mr. President Russel of the 15th December 1798. Loyalists and their children to consider themselves entitled to receive 200 acres of land free from expense, &c.

9. Extract from the minutes in council of the 20th October 1818, respecting settlement duties

10. Rules and regulations for the land boards, by order in council, 13 March 1819.

11. Order in council 19th January 1820, with respect to the lands to be located by the militia who served during the late war.

12. Rules and regulations for granting of land by order in council, 21 November 1825.

13. Extracts from the minutes in council, 14 May 1830, respecting an alteration in the location ticket to discharged soldiers.

14, Copy of the minutes in council, 2 June 1831, when the general order from the Horse Guards was read, bearing date 24 February 1831.

15. Copy of the minutes in council, 16 November 1831, when the general order from the Horse Guards was read, bearing date 1 August 1831.

16. Copy of the minutes in council, 13 September 1832, when the order from the Admiralty-office was read, bearing date 3 March 1832.

17. Extract from the minutes in council 24 May 1832, respecting settlement duties.

18. Minute in council respecting lands to the childen of U.E. loyalists and other privileged claimants, dated 8 November 1833.

From Surveyor-General's Office, marked (B).

1. Orders in council, commencing 14 October 1818.

2. Reference of the Lieutenant-governor and order in council, 20 November 1830, regarding settlement duties.

3. Licutenant-governor's letter, 27 September 1833, requesting quarterly lists of townships proposed for location, &c. 4. Order in council, 24 May 1832, regarding locations and settlement duties.

5. Letter from the Lieutenant-governor, 15 October 1833, touching certain instructions regarding lands to military claimants, and likewise alluding to the sale of U.E. rights, and an order in council thereon.

Schedule.

From the Commissioner of Crown Lunds' Office, marked (C).

1. Lord Goderich to Sir John Colborne, respecting the disposal of Crown lands, dated Land-Granting Downing-street, 7 March 1831.

2. Regulations for granting lands in the British North American provinces, Colonialoffice, February 1831.

3. Regulations respecting officers purchasing land, dated Horse Guards, 1 August 1831.

4. On the subject of the claims of U. E. loyalists to land, by letter from Colonel Rowan, to the commissioner of Crown lands, dated York, 25 October 1832.

5. Letter from Edward M'Mahon to the commissioner of Crown lands, respecting the claims of U. E. loyalists to free grants, and the locations of officers of the army and navy, dated York, 13 November 1832

6. Letter from the commissioner of Crown lands to Colonel Rowan, on the subject of locating U. E. loyalists, dated York, 20 November 1832.

7. Letter from Colonel Rowan to the commissioner of Crown lands, on the subject of locating U. E. loyalists, dated York, 21 November 1832.

8. Letter from the commissioner of Crown lands to Colonel Rowan, on the subject of locating U. E. loyalists, dated York, 6 April 1833. 9. Forms of the certificates given to purchasers at the public sales of Crown lands.

10. Schedule of the townships in which lands have been offered for sale in 1833, and the upset prices.

From the Lieutenant-Governor's Office, marked (D.)

Copy of a circular despatch from the Secretary of State for the Colonies to the Lieutenant-Governor, dated Downing-street, 31 August 1831.
 Extracts of a despatch from the Secretary of State for the Colonies to the Lieutenant

governor, dated Downing-street, 31 October 1831.

3. Extracts of a despatch from the Secretary of State for the Colonies to the Lieutenantgovernor, dated Downing-street, 21 November 1831. 4. Extracts of a despatch from the Secretary of State for the Colonies to the Lieutenant-

governor, dated Downing-street, 1 February 1832

5. Extracts of a despatch from the Secretary of State for the Colonies to the Lieutenant-

governor, dated Downing-street, 1 January 1833. 6. Copy of a despatch from the Secretary of State for the Colonies to the Lieutenantgovernor, dated Downing-street, 1 July 1833.

(A.)

(1.)-RULES and Regulations for the conduct of the Land-Office Department.

Council Chamber, Quebec, 17 February 1789.

1. Every board appointed or to be appointed by the Governor in any part of the province, Rules and Regulafor the more easy accommodation of persons desirous of forming immediate settlements on tions for conduct the waste lands of the Crown, shall consist of not less than three members, and if composed of Land-Granting of more, any three of them shall be a quorum for the business intrusted to the whole Department. board.

2. Every such board shall be empowered to receive applications for grants of parcels of the waste lands of the Crown, within the extent of their trust, until the first day of May, in the year 1791, when the authority shall be determined, unless continued by a new appoint-ment; every such application shall be by petition to the Governor in council, stating the quantity, and the situation of the land prayed for, and the merits and pretensions of the petitioners. And all His Majesty's good and faithful subjects, and all others worthy of being admitted as such, shall be considered as proper objects of his bounty and grace, and within the sphere of this trust.

3. It shall be the duty of every such board to hold stated and periodical meetings, made publicly known, to give free and easy access to petitioners, and to examine into their loyalty, character and pretensions, and upon these and all points requisite to take sufficient and satisfactory proofs by affidavit, deposition or otherwise; and, to avoid discontents, all petitions and applications shall be taken up in the order of their being preferred, where there is no special cause for a different course of proceeding.

4. The safety and propriety of admitting the petitioner to become an inhabitant of this province being well ascertained to the satisfaction of the board, they shall administer to every such person the oaths of fidelity and allegiance directed by law; after which the board shall give every such petitioner a certificate to the surveyor-general, or any person authorised to act as an agent, or deputy-surveyor for the district within the trust of the board, expressing the ground of the petitioner's admission. And such agent or deputysurveyor shall, within two days after the presentment of the certificate, assign the petitioner a single lot of about 200 acres, describing the same with due certainty and accuracy, under his signature. But the said certificate shall nevertheless have no effect, if the petitioner shall not enter upon the location and begin the improvement and cultivation thereof within one year from the date of such assignment, or if the petitioner shall have had lands assigned to him before that time in any other part of the province. 269.

No. 1.

5

Regulations of the Department.

5. Every such board shall, at the end of every three months, or as soon after as opportunity offers, transmit to the office of the Governor's secretary, the petitions of that period, and a copy of the certificates given thereon; and when a petition contains a request for a greater quantity of land than the surveyor-general and his agents or deputy-surveyors are authorised, by the fourth and seventh articles of these regulations, to assign, upon certificates given by the said boards, they shall report the ground of such claim and pretensions, the consideration of which is reserved to the Governor and council; the board transmitting with the petitions of every period, a list expressing the names of the petitioners and the date of their certificates, and the quantum of the locations.

6. The boards shall, from time to time, forward like lists to each other every three months, or as soon after as opportunity offers.

7. The respective boards shall, on petitions from loyalists already settled in the upper districts, for further allotments of land under the instructions to the deputy-surveyorgeneral of the 2d of June 1787, or under prior or other orders, for assigning portions to their families, examine into the ground of such requests and claims, and being well satisfied of the justice thereof, they shall grant certificates for such further quantities of land, as the said instructions and orders may warrant, to the acting surveyors of their districts respectively, to be by them made effectual in the manner before mentioned; but to be void nevertheless, if prior to the passing the grant in form it shall appear to the Government that such additional locations have been obtained by fraud. And, that of these, the boards transmit to the office of the Governor's secretary, and to each other, like reports and lists as hereinbefore as to other locations directed.

8. And to prevent individuals from monopolizing such spots as contain mines, minerals, fossils, and conveniences for mills, and other singular advantages of a common and public nature, to the prejudice of the general interest of the settlers, the surveyor-general and his agents, or deputy-surveyors in the different districts, shall confine themselves in the locations to be made by them upon certificates of the respective boards, to such lands only as are fit for the common purposes of husbandry, and they shall reserve all other spots aforementioned, together with all such as may be fit and useful for ports and harbours, or works of defence, or such as contain valuable timber for ship-building or other purposes, conveniently situated for water carriage, in the hands of the Crown.

And they shall, without delay, give full and particular information to the Governor or commander-in-chief for the time being, of all such spots as are hereinbefore directed to be reserved to the Crown, that order may be taken respecting the same.

And the more effectually to prevent abuses, and to put individuals on their guard in this respect, any certificate of location given contrary to the true intent and meaning of this regulation is hereby declared to be null and void, and a special order of the Governor and council made necessary to pledge the faith of Government for granting of any such spots as are directed to be reserved.

9. The surveyor-general's office, for the purpose of combining the strength of the settlers and rendering them mutually assistant to each other, shall lay out the tracts or townships to be granted as nearly contiguous to each other as the nature of the country will permit; exercising all due care to give them certainty in the descriptions of their boundaries and locations, observing in each township to lay out town-plots, glebes, and other spaces for public uses, and certain equal portions at the corners thereof, to remain unlocated by any certificates to be given to individuals, by the authority of either of the boards above mentioned, the grant of such portions of every township so to remain to the Crown, being reserved to the future consideration of the Governor and council, or as His Majesty shall be pleased to command respecting the same.

10. The dimensions of every inland township shall be ten miles square; and such as are situated upon a navigable river or water shall have a front of nine miles, and be twelve miles in depth; and they shall be laid out and subdivided respectively in the following manner, viz:*

And the surveyor-general's office shall prepare accurate plans according to the above particulars, which shall be filed in the council-office, to be followed as a general model, subject to such deviations respecting the site of the town and direction of the roads as local circumstances may render more eligible for the general convenience of the settlers; but in every such case, it shall be the duty of the surveyor-general, and his agents or deputysurveyors, to report the reasons for such deviation to the Governor, or commander-in-chief for the time being, with all convenient speed.

11. The surveyor-general's office shall prepare a plan of each district of the province, exhibiting thereon every tract granted under certificate of location, and there shall be added to it from time to time all tracts hereafter to be pledged, or promised, or granted; and as often as a petition shall have the proper sanction for the patent therein prayed for, the surveyor-general shall without delay file in the council-office his returns of survey, with such clear description of the tract as shall enable the attorney-general to prepare the draft of the patent or grant intended to be engrossed for the great seal.

of the patent or grant intended to be engrossed for the great seal. 12. The clerk of the council shall put the same returns of survey into the hands of the attorney-general, who shall return them with his draft of the patent into the office of the Governor's secretary, to be there stayed, or thence issued, as the Governor may see cause to direct.

13. The

• The detail for the subdivision of townships above alluded to, referring to the diagrams to be filed in the Council-office, is omitted.

13. The surveyor-general's office shall consult the best means and give correspondent orders to its deputies for preventing unnecessary expense in the surveys, the Crown's interest requiring that the patentee receive no more, nor any other tract, than it shall appear from the patent to be the intention of the Governor to grant him, and the patentee having cause to be contented if the descriptive words in his grant shall enable him to locate and discover with due certainty what tract he is to take; and it being manifest that after such actual surveys as shall be requisite to ascertain any particular township or tract, the description of another contiguous thereto, or depending thereon, will not require any field work previous to the grant thereof—all subsequent grants in contiguity and succession, properly described in the returns of survey, being connected with or dependent upon the accurate description and ascertainment of the first tract surveyed.

14. The committee of the council for reporting upon petitions for lands shall lay aside all such as contain no specific quantity or location of lands desired, and from time to time cause a notification of such imperfect petitions to be published in the Quebec Gazette.

15. The faith of Government being to be considered as pledged to all such as have acquired or shall in future acquire certificates of occupation in due course, the surveyor-general's office shall form a schedule of all lots under such certificates in any part of the province, specifying the petitioners' names, the quantum of the location, the place where, and the date, and a copy thereof shall be lodged in the office of the Governor's secretary, another in the office of the clerk of the council, and a copy shall be sent to each of the boards in the different parts of the province, and the like practice shall be continued as to all subsequent certificates, at the end of every three months.

16. And to the intent that there may be as little trouble and as much expedition as possible, with a saving of all unnecessary expense in obtaining grants and patents, and more especially to favour the loyalists and other settlers remote from the capital of the province, the secretary shall from time to time notify in the Gazette all such applications

for lands as are so far advanced as to be ready for the great seal. ORDERED,—That all the boards and officers of the land-granting department govern themselves according to the foregoing rules and regulations; and that the clerk of the council cause the same to be printed, and transmit copies thereof to the different boards, to be made public in their respective districts, and to all the officers concerned.

By his Excellency's commands,

J. Williams.

Town.

Certificate of the board appointed by his Excellency the Lieutenant-governor for the district of in the province of Upper Canada, under the rules and regulations for the conduct of the land-office department, dated Council Chamber, Quebec, 17th February 1789.

The bearer, having on day of preferred to this board a petition, addressed to His Excellency the Lieutenant-governor in council, for a grant of in the township of in the district of We have examined into his Ioyalty and character, and find him duly qualified; we hereby assign to him the town-lot, No. which he is hereby authorised to occupy and improve; and having improved the same according to the ninth article of additional rules and regulations hcreunto subjoined, he shall receive a grant of the said to him and his heirs, or devisees, in due form, on such terms and conditions as it shall please His Majesty to ordain. And all persons are desired to take notice, that this assignment, and all others of a similar nature, are not transferable by purchase, donation or otherwise, on any pretence whatever, except by an act under the signature of the board for the district in which the lands are situated, which is to be endorsed upon this certificate.

Given at

this

one thousand seven hundred and

EXTRACT from the Additional Rules and Regulations for the conduct of the Land-Office Department, dated Council Chamber, Quebec, 25th August 1789.

day of

IX. The boards shall not issue any certificate for more than one town-lot of one acre, or Additional Rules I.X. The boards shall not issue any certificate for more than one town for or one actes of Additional Rules one town-lot and one town-park of twenty-four acres together, to the same person (being and Regulations for the head of a family) and this only upon condition of his building a dwelling-house on such town-lot and occupying the same, within the space of one year from the date of the Office Department. certificate. And in cases of competition the boards are to give the preference to such applicants, for whose trades and occupations the respective lots, on account of their situation near the water, or otherwise, may be best calculated; and to such sober and industrious mechanics whose trades are most necessary to the convenience of the township in general. And the boards are to be particularly careful to discountenance frivolous applications, and not to authorise any transfers of unimproved town-lots and town-parks, which only tend to create a mischievous monopoly of the ground. Nor shall any town-parks be granted separately from town-lots, the former being intended for the convenience of the settlers upon the latter; and a failure in the condition upon which the town-lots are granted shall operate the forfeiture of both. B 2

No. 1.

Regulations of the Land-Granting Department.

7

269.

ORDERS IN COUNCIL RELATING TO THE

Family Lands and Additional Bounty.

No. 1. Regulations of the Land-Granting Department_

Family Lands, &c.

Certificate for

Certificate of the board appointed by his Excellency the Lieutenant-governor for the in the province of Upper Canada, under the rules and regulations for the district of conduct of the land-office department, dated council-chamber, Quebec, 17th February 1789. a petition addressed to his Excellency the Lieutenant-governor in council for a grant of acres of land in the township of in the district of examined into his character and pretensions, and find that he has received and that he is settled on, and has improved the same, and that he is entitled as a in conformity to the seventh article to a further assignment of acres,

of the rules and regulations aforementioned. one thousand seven hundred Given at the Board at day of this and

Acting Surveyor-general.

acres

Certificate of the Acting Surveyor.

in the I assign to the bearer the Lot No. in the township of chains. containing acres

district of Which lot he is hereby authorised to occupy and improve; and having improved the same, he shall receive a grant thereof to him and his heirs or devisees in due form, on such terms and conditions as it shall please His Majesty to ordain. And all persons are desired to take notice, that this assignment, and all others of a similar nature, are not transferable by purchase, donation, or otherwise, on any pretence whatever, except by an act under the signature of the board for the district in which the lands are situated, which is to be endorsed upon this certificate.

Given at

day of this Acting Surveyor for one thousand seven hundred and the district of

EXTRACT from the Rules and Regulations for the conduct of the Land-office Department, dated Council Chamber, 17th February 1789.

IV. The safety and propriety of admitting the petitioner to become an inhabitant of this province being well ascertained to the satisfaction of the board, they shall administer to every such person the oaths of fidelity and allegiance directed by law; after which, the board shall give every such petitioner a certificate to the surveyor-general, or any person authorised to act as an agent or deputy-surveyor for the district within the trust of that board, expressing the ground of the petitioner's admission: and such agent or deputy-surveyor shall, within two days after the presentment of the certificate, assign the petitioner a single lot of about 200 acres, describing the same with due certainty and accuracy, under his signature; but the said certificate shall nevertheless have no effect, if the petitioner shall not enter upon the location and begin the improvement and cultivation thereof within one year from the date of such assignment, or if the petitioner shall have had lands assigned

to him before that time in any other part of the province. VII. The respective boards shall, on petitions from loyalists already settled in the upper districts for further allotments of land under the instructions to the deputy-surveyorgeneral of the 2d June 1787, or under prior or other orders for assigning portions to their families, examine into the grounds of such requests and claims, and, being well satisfied of the justice thereof, they shall grant certificates for such further quantities of land as the said instructions and orders may warrant, to the acting surveyors of their districts respectively, to be by them made effectual in the manner before mentioned, but to avoid, nevertheless, if, prior to the passing the grant in form, it shall appear to the Government that such additional locations have been obtained by fraud; and that of these, the boards transmit to the office of the Governor's secretary, and to each other, like reports and lists as hereinbefore, as to other locations, directed.

VIII. And to prevent individuals from monopolizing such spots as contain mines, minerals, fossils, and conveniences for mills and other singular advantages of a common or public nature, to the prejudice of the general interests of the settlers, the surveyor-general and his agents, or deputy-surveyors in different districts, shall confine themselves in the locations to be made by them upon certificates of the respective boards, to such lands only as are fit for the common purposes of husbandry, and they shall reserve all other spots aforementioned, together with all such as may be fit and useful for ports and harbours, or

aforementioned, together with all such as may be nt and useful for ports and harboards, of works of defence, or such as contain valuable timber for ship-building, or other purposes, conveniently situated for water carriage, in the hands of the Crown. And they shall, without delay, give full and particular information to the Governor, or commander-in-chief for the time being, of all such spots as are hereinbefore directed to be reserved to the Crown, that order may be taken respecting the same. And the more effectually to prevent abuses, and to put individuals on their guard in this

respect, any certificate of location given contrary to the true intent and meaning of this regulation, is hereby declared to be null and void, and a special order of the Governor and council made necessary to pledge the faith of Government for granting of such spots as are directed to be reserved.

Surveyor's Certificate.

Rules and Regulations for the conduct of Landoffice Department.

S

No.

Τo

SALE OF LANDS IN UPPER CANADA.

(2.)-ADDITIONAL Rules and Regulations for the conduct of the Land-office Department. Regulations of the

Council-chamber, Quebec, 25th August 1789.

I. WHEREAS there is reason to apprehend that delays and abuses have arisen in the land-granting department, on account of the distance of the surveyor-general's office from its Additional Rules agents or deputy-surveyors, in various parts of the province, and that some of the said and Regulations surveyors have, in divers instances, attempted to dispose of the waste lands of the Crown for the conduct of without authority, under pretext of executing the King's instructions to the Governor, Land-office relative to the allotments of lands to be made to disbanded troops, and under other colours and pretences: It is therefore hereby ordered and directed, that all surveyors employed by the Government, under instructions from the surveyor-general's office for making surveys and allotments of the waste lands of the Crown, in any part of the province, forthwith make reports to the land-boards of the respective districts, of all allotments made by them (the said surveyors) specifying their authority, that individuals, conceiving themselves secured in the possession of such unauthorised locations as are aforementioned, may be apprised of the error. And the boards are to keep a vigilant eye over all encroachments by individuals upon the waste lands of the Crown, under pretext of such unauthorised locations, or otherwise; communicating such full information as may be requisite for discriminating the case of deceived and incautious settlers, from other intruders, that those who may reasonably expect the favour of Government may receive such indulgences as their cases may be found to require.

II. No allotment whatever shall henceforth be made by any of the said surveyors, except by the written authority, directions or certificate of the respective boards. And as often as such certificate or authority of the board shall come to the hands of the surveyor, to whom the same is directed, it shall be his duty to locate the tract therein mentioned, and give his certificate of location to the intended grantee, at the foot or on the back of the authority of the board accordingly.

And as often as an order of the Governor in council issues for a grant of lands to be made, the clerk of the council shall transmit a copy thereof to the board of the district in which the lands to be granted are situated, to enable the board to give the authority before directed, for the tract being located by the surveyor.

I. The boards are to take care that the orders contained in the tenth article of the rules and regulations for the conduct of the land-office department, of the 17th of February last, relative to the dimensions and subdivision of townships, be duly executed by the different surveyors; and for this purpose, the said orders are here inserted at length for the information and guidance of the board, viz:

The dimensions of every inland township shall be ten miles square, and such as are situated upon a navigable river or water shall have a front of nine miles, and to be 12 miles in depth.

The town-plot in every township shall be one mile square. In an inland township, it shall be situated in the centre thereof; and in a township upon a navigable river or water, it shall be in the centre of the front bordering upon the river or water.

Every town lot shall contain one acre, more or less.

Every town park shall contain 24 acres, more or less.

Every farm lot shall contain 200 acres, more or less.

There shall be a public square or parade in the centre of the town, containing four acres, more or less

There shall be four more public squares or parades of the like extent, at equal and convenient distances from the centre.

A square of four acres, more or less, shall be reserved on each side of the centre square, for places of Divine worship, one parsonage-house, one school-house, a court or town-house, a prison, and a poor or work-house.

A square of four acres, more or less, shall be reserved at each of the four corners of the town-plot, for a common burying ground, hospital, &c.

Four squares of four acres each, more or less, shall be reserved for market-places, at the four extremities of the town, in a line with, and at equal distances from the four corners. The eight principal streets leading from the centre square, shall be 96 feet wide. All

other streets shall be 60 feet wide. All the squares shall be open at the angles or corners.

An area of half a mile, more or less, in depth, surrounding the town, shall be reserved for works of defence if necessary, or such other disposition as shall be thought proper at a future period.

The town-parks shall adjoin and surround the area just mentioned, and shall be 280 feet in number in every inland township, and 218 in number in every township situated upon a navigable river or water.

One town-park shall be reserved for a minister, and one for a school-master, adjoining each other.

The remainder of the township shall be laid out in farm lots, the number of which, in every inland township, is to be 252, and in every township situated on a navigable river or water, 300.

> Note.-The letters in the margin refer to the plans above mentioned. вЗ

Land-Granting Department.

No. 1.

9

Land-office De-

(B.) C. (D.) (E.) (F.) (H.)

(G.)

(G.)

(A.)

(I.) (K.)

Two

269.

No. 1.

Regulations of the and-Granting Department.

(A.)

Two farm lots shall be reserved for a minister, and one for a school-master, situated behind the town-parks, to be reserved for them respectively, and in that division of the farm lots which is nearest the town,

In each of the four corners of every inland township, eight farm lots adjoining each other shall be reserved in the hands of the Crown.

In each of the four corners of every township, situated upon a navigable river or water, 10 farm lots, adjoining each other, shall be reserved in the hands of the Crown.

The roads in every township shall be 60 feet wide.

And all streets and roads are to intersect each other at right angles, at the distances and in the directions laid down in the approved plans, filed in the council-office, according to the foregoing particulars, copies of which are to be transmitted to each of the boards for their more ample information.

IV. And, inasmuch as local circumstances may sometimes render a deviation from the foregoing orders, respecting the site of the town, and the directions of the roads, more eligible for the general convenience of the settlers, the boards are hereby authorised to direct such deviations therefrom in the said particulars as the circumstances may require; but the surveyors shall, on no pretence whatever, make any deviation from the general orders in these or any other respects, but by the written authority of the boards.

And it shall be the duty of the boards, in every such case, to report the reasons for their act to the Governor or Commander-in-chief for the time being, with all convenient speed.

V. For the exercise of due caution in the ordering of any such deviations from the general models respecting the sites of towns and the directions of roads, as may be authorised by the boards under the preceding article, it shall be the duty of the boar is, as often as one or more new townships are to be laid out, to call in the magistrates, the officers of the militia, and other intelligent planters of the vicinity thereof, or the district at large, as the importance of the case may require, to assist in their deliberations respecting the aforesaid particulars; the majority of whom, and the members of the board present, shall determine the necessity of the deviation proposed, and the proper spot for the town, and the proper directions of the roads in every such township, and the board shall thereupon proceed to authorise and report the same, as directed in the preceding article.

VI. With respect to all townships laid out prior, and not according to the foregoing regulations (many of which townships are now considerably advanced in their settlements), the boards are, nevertheless, to deliberate and fix upon the proper sites for towns, town-parks, glebes for a minister, and school-master, and the directions of the roads in the manner directed in the preceding article. If the choice shall fall upon lands already located in due form, the consent of the occu-

pants or rightful claimants must first be obtained, by an agreement between them and the inhabitants of the township in general; to facilitate which, the boards are hereby authorised to give them, severally, certificates directed to one of the acting surveyors of their district, for as many acres of the vacant lands of the Crown, in that or any other township, as they shall have relinquished their claims to, by the agreement so made.

VII. As often as the complete execution of the directions, contained in the third article of these regulations, shall be prevented by reason of the necessary space for that purpose being already under promises of grants to individuals, who may be unwilling to relinquish their claims to the same, the boards are to observe the following order, in providing spaces for the general convenience of the township, viz.

1. One or more place or places for the public worship of God.

2. A common burying ground.

3. One parsonage-house.

4. A common school-house.

5. A town-park for one minister.6. A town-park for one school-master, common to the town.

7. A glebe for one minister.

8. A glebe for one school-master, common to the town.

g. The court or town-house.

10. The prison. 11. The poor or work-house.

12. A market-place.

Proceeding therein, and in the other off-sets pointed out in the third article of these regu-

lations, as far as circumstances may permit. VIII. As often as the settlements of the farm-lots in a township are sufficiently advanced, in the opinion of the boards, to render the distribution of the town-lots useful for the establishment of mechanics, and the erection of a church, parsonage, and school-house, &c.; the boards are to order the surveyor to lay out the town lots and number the same; after which the boards are to receive applications, and, upon due examination of the character and pretensions of the petitioners, to issue to them certificates for such lots, in the usual manner.

IX. The boards shall not issue any certificate for more than one town-lot of one acre, or one town-lot and one town-park of 24 acres together, to the same person (being the head of a family), and this only upon the condition of his building a dwelling house on such townlot, and occupying the same, within the space of one year from the date of the certificate; and in cases of competition, the boards are to give the preference to such applicants, for whose trades and occupations the respective lots, on account of their situation near the water, or otherwise,

SALE OF LANDS IN UPPER CANADA.

otherwise, may be best calculated; and to such sober and industrious mechanics whose trades are most necessary to the convenience of the township in general; and the boards are Regulations of the to be particularly careful to discountenance frivolous applications, and not to authorize any Land-Granting transfers of unimproved town-lots and town-parks, which only tend to create a mischievous Department. monopoly of the ground; nor shall any town-parks be granted separately from town-lots, the former being intended for the convenience of the settlers upon the latter; and a failure in the condition upon which the town-lots are granted, shall operate in the forfeiture of both

X. Nothing contained in the foregoing rules and regulations shall be construed to prevent the surveyor-general, or deputy surveyor-general, from the execution of their duty and instructions, in whatever part of the province either of them may be present; nor to extend to the abolition, relaxation, or restriction of the accustomed chain of duty or official intercourse between the surveyor-general's-office and its agents or deputy-surveyors respectively, in any part of the province.

By command of his Excellency the Governor,

J. Williams.

(3.)

At the Council Chamber at Quebec, on Wednesday, 20th January 1790.

Present, His Excellency Lord Dorchester, Governor; the Hon. William Smith, Esq., Chief Justice; the Hon. Hugh Finlay; the Hon. Edward Harrison; the Hon. John Collins; the Hon. J. G. C. Delery; George Pownall, Esq., Henry Caldwell, Esq., William Grant, Esq., Charles De Lanaudiere, Esq., Le Cte. Dupre, Esq.

WHEREAS there was this day read at the board the following draft of regulations, recommended by a committee of the whole council, in their report dated the 12th instant, on a report of the land committee, dated the 4th December 1789; viz.

Second Addition to the Rules and Regulations for the conduct of the Land-office Department.

Whereas the establishment of a uniform, clear, and expeditious course of proceeding in the land-granting department, the late measures for settling the waste lands of the Crown considered, as important to the interests of the Crown as well as the subject, particularly as the means of preventing uneasiness that may arise on a question of so delicate a nature as the extent of the promised faith of Government on the one hand, and the security of the settler or occupant claiming lands on the other; It is therefore ordered:

1. That the several boards which are or hereafter may be constituted by the government, for the disposal of the waste lands of the Crown, in any part of the province, keep a regular the Rules and Re-journal of their transactions, prefixing to every day's entries the date and the names of the gulations for the members present.

II. That the minute, upon every petition, express the name and prayer of the petitioner, office Department. and show the nature of the proof exhibited in support of his pretensions, and the determination thereon.

III. That all orders or instructions given to the boards, be entered at large on their

minutes, for preserving a complete record, both of their authorities and proceedings. IV. That a full and fair copy of such journals be transmitted every three months or oftener, as the case may require, to the office of the governor's secretary, under the signature of three or more members of the board, together with all the petitions therein reported

upon, whether granted, rejected or recommended. V. That the copies of the said journal or minutes be accompanied, or followed, by regular returns of the locations made from time to time, by the acting surveyors of the respective districts, under the authority of the boards, expressing the name of the grantee, the number of acres located, the number of the lots, and the name of the township, and the date of the certificate or authority of the board under which the location was made.

VI. That all reports, journals, writings and papers of any kind whatever touching the business of the land-office department, and coming to the council-office, as the proper deposit, be kept by the clerk of the council separate from all the other books, writings and papers in his office, and that they be so disposed of as to make a resort to them at all times as casy and satisfactory as possible; and that whenever the mass of the land-office papers shall be so greatly increased as to embarrass the daily ordinary researches, they be put up into boxes of convenient sizes, numbered, and that there be a book kept for an alphabetical index, showing in the readiest manner the contents of each box, and that every paper be marked with the number of the box, to the end that it may be restored to its proper place, and confusion be thereby avoided; and it is committed to the land-committee for the time being to superintend the execution of the latter part of this order, and to report what may be done thereon, for directing such further course as the case may require.

And it is also ordered, that the said book or index be always open to public access in the council-office, and a copy ready for the call of any committee of the council, and especially of the land-committee, together with such additions as may be thereunto made by the increase of the number of boxes.

269.

Second addition to gulations for the conduct of Land-

His

No. 1.

ORDERS IN COUNCIL RELATING TO THE

No. 1.

Regulations of the Land-Granting Department.

His Lordship, taking the said regulations into consideration, was pleased, with the advice of the council, to approve the same, and to order, as it is hereby ordered, that they be duly and punctually complied with and carried into execution, whereof the different land-office boards, and all other persons whom it may concern, are to take notice, and govern themselves accordingly.

J. Williams, C. C.

At the Council Chamber, at Quebec, on Wednesday, the 20th January 1790.

Present, His Excellency Lord Dorchester, Governor; the Hon. William Smith, Esq., Chief Justice; the Hon. Hugh Finlay; the Hon. Edward Harrison; the Hon. John Collins, the Hon. J. G. C. Delery; George Pownall, Esq., Henry Caldwell, Esq., William Grant, Esq., Charles De Lanaudiere, Esq., Le Cte. Dupre, Esq.

WHEREAS there was this day read at the board the following draft of regulations recommended by a committee of the whole council, in their report, dated the 12th instant, on a report of the land committee, dated the 4th of December 1789; viz.

Third Addition to the Rules and Regulations for the conduct of the Land-office Department.

Whereas it is expedient, on account of the remoteness of the new districts and the variety of other duties, which require the attention of the surveyor-general's office at Quebec, to relieve that office from the burden of executing the order of the Governor in council of the 22d October 1788, for putting certain reduced officers upon an equal footing with those of the late S4th regiment, and to render that labour more easy, by dividing it among the land-office boards in the several districts, where, on account of the residence of the persons concerned, their pretensions may be investigated with accuracy and dispatch, provided a pro-per course be prescribed to the boards for enabling them, with due certainty, to discriminate the proper objects of the intended bounty of the Government; It is therefore ordered :

1. That all proceedings by the surveyor-general's office, for executing the aforementioned order of the Governor in council of the 22d October 1788, be discontinued; that the period for admitting claims under that order be extended to the 1st day of May in the year 1791; and that all applications for lands, in consequence thereof, be made to the respective boards which are or hereafter may be appointed by the Governor in any part of the province, in the usual form of petitions to the Governor in council.

II. That upon the receipt of all such applications, the boards investigate the grounds of the pretensions of the petitioners, requiring for that purpose satisfactory proof, by docu-ments, affidavits or otherwise, carried as high as the nature of the case may admit to the following points; viz.

(a) Whether the petitioner, as a reduced officer, was entitled to and has received any lands under the King's instructions of 1783.(b) Whether, and how far, he has improved the same, so as to render him a proper

object of the order.

(c) What quantity of lands he has already received, whether on account of his rank or his family, or by the additional bounty of 1787, or in any other way whatever; and what further quantity he is entitled to, after deducting the tracts already granted to him, under all or any of the foregoing descriptions, in order to receive, upon the whole, an equal number of acres with officers of the same rank of the late 84th regiment.

III. These and all other points requisite being ascertained, the boards are to locate the number of acres to which they shall think the petitioner entitled, as nearly as may be, according to the prayer of the petition, conforming themselves nevertheless to the directions contained in the 8th, 9th, 10th, 11th and 13th articles of the rules and regulations of the 17th of February, and the second, third and all the following articles of the additional rules and regulations of the 25th of August last, all which, as far as they regard the surveyor-general's office, shall be executed by the acting surveyors of the respective districts under the superintendence and orders of the boards.

IV. That as often as any competitions arise, by a diversity of applications or otherwise, for one and the same tract, the boards shall endeavour amicably to adjust the same among the parties interested, and, on failure thereof, they shall hear the different competitors in support of their claims, and decide between them with due impartiality, according to the merits of the case, and where there is no equitable ground of preference to either, the issue

shall be determined by lot. V. That the boards make full and distinct reports upon all the foregoing particulars, annexing copies of the proofs exhibited to them as often as their nature may permit, declaring themselves satisfied therewith, and concluding with a recommendation of the petitioner for a grant of the specific number of acres located by them, to which, under all or any of the considerations aforementioned, and which of them in particular they shall think him justly entitled.

VI. That all such reports be made by the respective boards at the end of every three months or oftener, to the office of the Governor's secretary, by the transmission of a fair

copy

Third addition to Rules and Regulations, &c.

copy of the minutes of their proceedings during that period, under the signature of three or No. 1. more members of the board, together with the petitions reported upon, whether rejected or Regulations of the recommended, subject to the final approbation, disallowance or order of the Governor in Land Granting council upon every such case; after the receipt of which approbation or order the boards Department. are hereby authorised to pledge the faith of Government to the respective petitioners, for the grants of the tracts therein to be specified, by issuing certificates of occupation to them

under their signature, agreeable to such form as the Governor shall be pleased to direct. VII. The boards are to take due care that a sufficient space of country be always previonsly laid out for comprehending all locations, which, in their judgment, may probably be ordered from time to time, under these or any other orders or instructions, in townships contiguous to each other, and according to the general rules and regulations, in such parts of their respective districts as contain vacant lands of the Crown, the settlement of which shall have been approved of, upon their timely representations to the Governor, to whom they are likewise to state all doubts and difficulties which may occur, with their opinion of the proper course for removing them, that there may be no obstruction to the industry, ease, and comfort of the loyalists.

His Lordship, taking the said regulations into consideration, was pleased, with the advice of the council, to approve the same, and to order, as it is hereby ordered, that they be duly and punctually complied with and carried into execution, whereof the different land-office boards, and all other persons whom it may concern, are to take notice and govern themselves accordingly.

J. Williams, C. C.

(5.)-EXTRACTS from the Rules and Regulations for the Land Department, dated at Quebec, the 20th of January 1790.

At a Council holden at Quebec, on Wednesday, the 20th January 1790.

Present, His Excellency Lord Dorchester, Governor; the Honourable William Smith, Esq., Extracts from Rules Chief Justice; the Hon. Hugh Finlay; the Hon. Edward Harrison; the Hon. John Collins; and Regulations the Hon. J. G. C. Delery; G. Pownall, Esq., H. Caldwell, Esq., William Grant, Esq., Charles relating to Land de Lanaudiere, Esq., Le Cte. Dupre, Esq. Department.

WHEREAS there was this day read at the board the following extract from a report of the committee of the whole council, respecting the schedules of locations in Luneburg and Mecklenburg; viz.

Read a letter from his Lordship, by Mr. Secretary Motz, with its enclosures, in these words :

Quebec, 9 January 1790.

The 42d article of the royal instructions of the 23d of August 1786, requiring that all persons applying for lands shall take the oaths directed by law and subscribe the declara-tion mentioned in the said article, I have it in command to signify Lord Dorchester's desire that the committee of the whole council, to whom was referred the report of the land committee on the schedules of locations exhibited by the surveyor-general's office, cause inquiry to be made whether the proper records be extant of all or any of the persons therein men-tioned, having taken and subscribed the said oaths and declarations, and that they report to his Lordship whether it may not be advisable, on transmitting the said schedules to the respective boards, to direct them to take course for completing the record of the signatures of all landholders in the respective districts; if it shall be found defective, that nothing may be neglected to clear the way for the loyalists being put into possession of legal titles for their lands, agreeable to His Majesty's expected instructions, as soon as they shall arrive.

His Lordship also commands me to transmit to you divers extracts from public letters, as connected with the general subject of your deliberations upon the present reference, and to signify his desire that the committee make it a part of their report in what way their contents may best subserve the end of giving comfort and tranquillity to the loyalists, and encouraging and strengthening the western settlements and frontiers.

The Hon. William Smith, Esq. President to the Hon. His Majesty's Council for the Province of Quebec.

Sir.

I am, &c. Henry Motz.

EXTRACT of a Letter from the Right Hon. Lord North, one of His Majesty's Principal Secretaries of State, to his Excellency Governor Haldimand, dated Whitehall, 24 July 1783.

AND as a part of that instruction directs that all persons whatever, upon their application for lands, besides taking the usual oaths as directed by law, shall make and subscribe a declaration acknowledging His Majesty in Parliament to be the supreme Legislature of the province, I think it necessary to observe to you that the declaration, however general, cannot extend to taxation, Parliament having, by the Act of the 18th of His present Majesty, intituled, "An Act for removing all doubts and apprehension concerning Taxation by the Parliament 269. C.

ORDERS IN COUNCIL RELATING TO THE

No. 1. Regulations of the Land Granting Department.

14

Parliament of Great Britain, in the Colonies, Provinces and Plantations in North America and the West Indies, &c." in the most express terms restrained itself from ever imposing any taxes or duties in the colonies, except for the regulation of trade : the produce of which taxes or duties to be disposed of by the provincial assemblies; such being the case, it was judged not only unnecessary, but implying some doubt of the sincerity of Parliament, to make any exception in the declaration; the exception being already made by Parliament itself, in a manner so solemn and effectual, that nothing can add to the security the subjects in the colonies derive under it. These observations you will naturally make a proper use of, should any objection be made to the declaration or the construction of it; and I doubt not but the necessity of guarding against disaffected persons becoming settlers in Quebec will convince His Majesty's loyal subjects of the propriety of that test, by which they cannot be affected or deprived of any indulgence or encouragement, to which they are so justly entitled.

(A true Extract.)	•	(signed)	
(A true Copy.)		(signed)	Henry Moiz.

EXTRACT of a Letter from the Right Hon. Lord Sidney, one of His Majesty's Principal Secretaries of State, to the Right Hon. Lord Dorchester, dated Whitehall, 3 September 1788.

Your Lordship will, however, understand that it is the King's intention that the new settlers in that part of the province *, who now hold their lands upon certificates of occu-pation, shall at all events be placed upon the same footing, in all respects, as their brethren in Nova Scotia and New Brunswick, by having their lands granted to them in free and common soccage, with a remission of quit rents for the first 10 years.

(A true Extract.)

Henry Motz.

On the communication from his Lordship in the letter to the chairman, the committee put several questions to the deputy surveyor-general, who reported,

That he believes all persons holding under occupation the certificates issued prior to November 1787, did subscribe the declaration, as well as take the oaths by His Majesty's instructions required; but as to what has been done since that period, under the conduct of the land boards and his country agents and deputies, he can give the committee no certain information, but he supposes it may be obtained by the aid of those boards.

Resolved thereon to be the opinion of the committee, 1. That the several land boards be desired to make the proper inquiries, and to take course for exacting a compliance with the royal instructions, from all persons holding or to hold in future, under occupation certificates, and that they return a list into the office of the clerk of the council, of such as have neglected or shall refuse such compliance, that the grants of title may be suspended as to such as shall wilfully make default. 2. To the intent of informing the settlers of the benevolent design and true use of the

royal requisitions, as well as to convince them of the solidity of the plighted faith of Government, and the manner of preserving the evidence of it, it is expedient that there be transmitted to each of the land boards (to be made known in their districts) a copy not only of the report of the land committee, but of the present report thereon.

Signed by order, 12th January 1790.

William Smith, Chairman.

His Lordship, taking the said extract into consideration, was pleased with the advice of the council, to approve of the resolves of the committee of the whole council therein contained, and to order, as it is hereby ordered, that the same be duly and punctually complied with, and carried into execution; whereof the different land-office boards, and all other persons whom it may concern, are to take notice and govern themselves accordingly.

J. Williams, C. C.

(6.)—EXTRACT from the Proceedings in Council at Quebec, on Monday, 9 November 1789.

Present, his Excellency the Right Hon. Lord Dorchester; the Hon. William Smith, Esq., Chief Justice; Hugh Finlay, Thomas Dunn, Edward Harrison, John Collins, Adam Mabane, J. G. C. Delery, George Pownall, William Grant, Francis Baby, Henry Caldwell, C. De Lanaudiere, and Le Cte. Dupre, Esqrs.

His Lordship intimated to the council that it remained a question, upon the late regulations for the disposition of the waste lands of the Crown, whether the board constituted for that

· Meaning the districts west of Point au Baudet.

that purpose were authorized to make locations to the sons of loyalists, on their coming to full age, and that it was his wish to put a mark of honour upon the families who had Regulations of the adhered to the unity of the empire, and joined the royal standard in America before the Land Granting

treaty of separation in the year 1783. The council concurring with his Lordship, it is accordingly ordered, that the several land boards take course for preserving a registry of the names of all persons falling under the description aforementioned, to the end that their posterity may be discriminated from future settlers, in the parish registers and rolls of the militia of their respective districts, and other public remembrancers of the province, as proper objects, by their persevering in the fidelity and conduct so honourable to their ancestors, for distinguished benefits and privileges.

And it was also ordered, that the said land boards may, in every such case, provide not only for the sons of those loyalists, as they arrive at full age, but for their daughters also of that age, or on their marriage, assigning to each a lot of 200 acres, more or less, provided nevertheless that they respectively comply with the general regulations, and that it shall satis-factorily appear that there has been no fault in the due cultivation and improvement of the lands already assigned to the head of the family of which they are members.

Executive Council Office, York, Upper Canada, Monday, 4th November 1833: truly extracted from what is called in this office "The Quebec Book."

John Beikie, Clerk Executive Council.

-A PROCLAMATION to such as are desirous to settle on the Lands of the Crown in (7.) Province of Upper Canada, by his Excellency John Graves Simcoe, Esq., Lieutenautgovernor and Commander-in-chief of the said Province, and Colonel commanding His Majesty's Forces, &c. &c. &c.

BE it known to all concerned, that His Majesty hath, by his royal commission and instruc- Proclamation to tions to the Governor, and in his absence, to the Lieutenant-governor, or person adminis- Persons settling on tering the government for the time being of the said province of Upper Canada, given Crown Lands. authority and command to grant the lands of the Crown in the same by patent under the great seal thereof; and it being expedient to publish and declare the royal intention respecting such grants and patents, I do accordingly hereby make known the terms of grant and settlement to be:

1. That the Crown lands to be granted be parcel of township; if an inland township, of 10 miles square, and if a township on uavigable waters, of nine miles in front and 12 miles in depth, be run out and marked by His Majesty's surveyor, or deputy-surveyor-general, or under his sanction or authority.

2. That only such part of the township be granted as shall remain after a reservation of one-seventh part thereof for the support of a Protestant clergy, and one other seventh part thereof for the future disposition of the Crown.

3. That no farm lot shall be granted to any one person which shall contain more than 200 acres; yet the Governor, Lieutenant-governor or person administering the government, is allowed and permitted to grant to any person or persons such further quantity of land as they may desire, not exceeding 1,000 acres over and above what may have been before granted to them.

. That every petitioner for lands make it appear that he or she is in a condition to cultivate and improve the same, and shall, besides taking the usual oaths, subscribe a declaration (before proper persons to be for that purpose appointed) of the tenor of the words following, viz. "I, A. B. do promise and declare that I will maintain and defend, to the utmost of my power, the authority of the King in his Parliament as the supreme Legislature of this province."

5. That applications for grants be made by petition to the Governor, Lieutenant-governor or person administering the government for the time being, and where it is advisable to grant the prayer thereof a warrant shall issue to the proper officer for a survey thereof, returnable within six months with a plot annexed, and be followed with a patent granting the same, if desired, in free and common soccage, upon the terms and conditions in the royal instructions expressed and hereinafter suggested.

6. That all grants reserve to the Crown all coals, commonly called sea coals, and mines of gold, silver, copper, tin, iron and lead; and each patent contain a clause for the reservation of timber for the royal navy, of the tenor following: "And provided also, that no part of the tract or parcel of land hereby granted to the said

and his heirs, be within any reservation heretofore made and marked for us, our heirs and successors, by our surveyor-general of woods, or his lawful deputy; in which case, this our

grant for such part of the land, hereby given and granted to the said and his heirs for ever as aforesaid, and which shall upon survey thereof being made be found within any such reservation, shall be null and void, anything herein contained to the contrary notwithstanding."

. That the two sevenths reserved for the Crown's future disposition, and the support of a Protestant clergy, be not severed tracts, each of one seventh part of the township, but such lots or farms therein as the surveyor-general's return of the survey of the township, shall be described as set apart for these purposes, between the other farms of which the C 2 269. said

No. 1. Department.

said township shall consist, to the intent that the lands to be reserved may be nearly of the like value with an equal quantity of the other parts to be granted out as aforementioned.

8. That the respective patentees are to take the estates granted to them severally free of quit-rent and of any other expenses than such fees as are or may be allowed to be demanded and received by the different officers concerned in passing the patent and recording the same, to be stated in a table authorized and established by the government, and publicly fixed up in the several offices of the clerk of the council of the surveyor-general, and of the secretary of the province.

9. That every patent be entered upon record within six months from the date thereof, in the secretary's or register's office, and a docket thereof in the auditor's office.

10. Whenever it shall be thought advisable to grant any given quantity to one person of 1,000 acres or under, and the same cannot be found by reason of the said reservations and prior grants within the township in the petition expressed, the same or what shall be requisite to make up to such person the quantity advised, shall be located to him in some other township, upon a new petition for that purpose to be preferred.

And of the said several regulations all persons concerned are to take notice, and govern themselves accordingly.

Given under my hand and seal, in the city of Quebec, the 7th day of February, in the 32d year of His Majesty's reign, and in the year of our Lord 1792.

John Graves Simcoe.

By his Excellency's command,

Thomas Talbot, Acting Secretary.

(8.)—PROCLAMATION.

Peter Russell, Esq., President, administering the Government of Upper Canada.

WHEREAS by letters received from his Grace the Duke of Portland, one of His Majesty's Principal Secretaries of State, since the issuing the proclamation of the 31st of October last, it appears that in consequence of a representation made by the Executive Government of this province to His Majesty's Ministers on the exemption of the U. E. loyalists and their children from every expense attending the grants of land made or to be made to them, His Majesty has been graciously pleased to signify his royal pleasure that the first loyalists, and their sons and daughters, shall continue to receive His Majesty's bounty of 200 acres each as heretofore, free from any expense whatever. And that it is to be understood that this mark of the royal munificence is expressly confined to those loyalists only who were actually resident in the province on or before the 28th of July last.

Be it therefore known, that, notwithstanding what has been declared to the contrary in the proclamation aforesaid, all loyalists coming within the above description, whose names have been enrolled upon the U. E. lists previous to the date of this proclamation, and their sons and daughters when of age or married, to whom the King's bounty in lands has not been already extended, may continue to consider themselves entitled to receive from this Government 200 acres of land, free from the payment of fces and all other charges; but that, except to the extent allowed by His Majesty's instructions, neither U. E. loyalists nor their children, can be considered as exempted from the standing fces, it having been ordered that they shall be annexed to every further grant of land, to them as well as to others, be its extent what it may.

Given under my hand and seal at arms, in council at York, this 15th day of December, in the 39th year of His Majesty's reign, and in the year of our Lord 1798.

Peter Russell.

By command of the President in Council,

John Small, c. e. c.

(9.)-EXTRACT from the MINUTES in COUNCIL, of 20th October 1818.

Extract relating to Land Department. It is ordered, That no grant of land will issue in future to persons of any description until a satisfactory certificate is filed in the Surveyor-General's Office, that a habitable house is erected on some part of the land to be granted, and a sufficient clearing thereon under fence, in the proportion of five acres per 100.

(Truly extracted.)

John Beikie, Clerk Executive Council.

(10.)—RULES and REGULATIONS for the LAND BOARDS, by Order in Council, 13 March 1819.

(Circular.)

Executive Council Office, York,

Sir, I HAVE received the commands of his Excellency the Lieutenant-governor to transmit to Rules and Regulavon copy of an order in council, constituting a land board, of which his Excellency has been tions for Land Boards. pleased to appoint you a member.

By the same command, I inclose for your information copy of a letter from his Excellency's private secretary to Major Rogers, being an answer to certain queries proposed by him as a member of the board in the Newcastle district, and also the form of a certificate of location.

I have, &c.

COPY of a LETTER to D. M'Gregor Rogers, Esq., Chairman of the Land Board, Neucastle District.

Sir.

269.

Lieutenant-governor's Office, April 26th, 1819.

I AM directed by his Excellency the Lieutenant-governor to reply to your letter of the 15th instant, in explanation of those particular points on which you, in the name of the land board of the Newcastle district, solicit more precise information than that contained in the instructions transmitted to you by the clerk of the executive council. In the first place,—With regard to such other persons besides emigrants as the board

may be authorized to grant locations to, I am to explain to you, that by such "other persons," are to be understood such able settlers as resided in the district before the late

war, and produce due certificates of having done their duty in its defence. Secondly,—With regard to military claimants. No military claimant, as such, is referred to the board: being to receive their lands gratuitously in the military settlement, any dispensation of that sort must be approved on application to the lieutenant-governor in council.

Thirdly,-The sons and daughters of U. E. loyalists being entitled to gratuitous grants

of 200 acres, must apply to the lieutenant-governor in council. Fourthly,-Persons arriving from the United States, and bringing due certificates of their being British born subjects, are admissible by the board.

Fifthly,--A form of ticket of location will be transmitted to the chairman of the board, in which will be specified the conditions of settlement.

Sixthly,-His Excellency is of opinion that the presence of the chairman is not necessary at every meeting of the board: any three of the members constitute a board, and may proceed to act accordingly.

Seventhly,—The settler should be thoroughly instructed, that in the event of his finding any improvement on the lot to which he may be located, he is immediately to return with his ticket of location to the board, and report the circumstance for the information of the government. Should he fail in this particular, he can expect no confirmation of the grant

to him. In this case the board will appoint him another location. Eighthly,—With regard to the difficulty that may be experienced by the settler in finding his particular lot; his Excellency bids me observe, that in order to remunerate the person who might be employed to point it out to him, the settler must be burthened with another fee; and as in the case of persons located by the surveyor-general's office no such precaution is practised, his Excellency does not perceive the necessity of the regulation.

I am, &c.

(signed) George Hillier, Private Secretary.

Form of Location Ticket.

- Land Board

District.

A. B. born at [place] in [country] of the age of years, having arrived in this province [date] and petitioned to become a settler therein, has been examined by us, and we being satisfied with his character, and of the propriety of admitting him to become a settler, and having administered to him the oath of allegiance, do assign to him 100 acres of land, being the concession of [township] in [district,] half of lot No. in the for which, upon due proof of having cleared and cropped five acres, and cleared half the road in front of his land, of having erected and inhabited a house thereon for one year, he will be entitled to receive a grant to him and his heirs, he paying the patent fee of 5 l. 14 s. 1 d. sterling.

N.B. If the settlement duty is not performed within two years, this location to be of no value, but assigned to another settler.

c <u>3</u>

Regulations of the Land Granting Department.

No. 1.

Executive Council Chamber, 13 March 1819.

Present,

His Excellency Sir Peregrine Maitland, K. C. B., Lieutenant-governor in Council.

WHEBEAS great inconvenience accrues to emigrants desirous to become settlers in this province, from the necessity of presenting themselves at York, before they can obtain a location on the waste lands of the Crown; for remedy thereof, his Excellency the Lieutenantgovernor, by and with the advice and consent of the executive council, is pleased to appoint in each of the districts certain persons to form a board, with power to locate any emigrant or other person desirous to become a settler in the respective district, on a lot of 100 acres within the same, under such limitations, restrictions and rules as from time to time may be made for the government of the said boards by any order in council. district to consist of

The land board in the

Rules and Regulations.

THE boards will assemble one day at least in each week, of which public notice shall be given in the district.

They shall examine every applicant, and minute his place of birth, age and time of coming into the province; shall receive and minute a declaration that he has not before received

any land from the Crown within it. Whereupon being satisfied as to his character and the propriety of admitting him to become a settler, the board shall administer to him the oath of allegiance, and deliver to him a certificate to that effect, signed by two members at least, and having entered his name in the township plan, shall, at the foot of the said certificate, assign to such settler the said lot, and deliver the certificate with such assignment, in order that upon the production thereof, with proof of having performed the settlement duties, he may receive a patent grant of the land.

To which purpose the surveyor-general shall furnish the boards with plans of each township, showing the lots therein unlocated.

After the deposit of such plans with the board, no location to be made thereon by the surveyor-general, until he shall have received, on special reference, a certificate from the board that no settler is located thereon.

In case of any apparent occupation or improvement made on a lot vacant on the plan, no location to be made thereon without further order from the surveyor-general.

The land boards may appoint a clerk to preserve a minute of their proceedings and countersign their certificates, upon delivery of which he may receive from the applicant the sum of 7 s. 6 d.

(11.)-ORDER IN COUNCIL, 19th of January 1820, with respect to the Lands to be located by the Militia, who served during the late War.

Executive Council Office, York, 19th January 1820.

It having been suggested to his Excellency the Lieutenant-governor that a general permission to locate on the waste lands of the Crown would be more acceptable to the militia, than setting apart for that purpose a particular tract in each district, as heretofore intended : Notice is hereby given, that the militia who served during the late war with the United States of America, in the first Flank Companies, in the Provincial Artillery, in the Incorporated Regiment, in the Corps of Artillery Drivers, in the Provincial Dragoons, in the Marine and General Staff of the Militia, will upon due certificate of their respective service from the adjutant-general, receive tickets of location from the surveyor-general for the portion of land ordered by His Royal Highness the Prince Regent, and, upon due proof of having performed the settlement duty, will receive patent grants.

N.B. By express command of His Royal Highness the Prince Regent, the patents will be gratuitous, but the settlement duty in no case dispensed with. By order of his Excellency the Lieutenant-governor in council.

John Small, Clerk Executive Council.

Militia General Orders.

Adjutant-general's Office, York, 21 January 1820. THE attention of officers commanding regiments of militia is called to the order in council of the 19th instant, herewith inclosed, declaring the gracious intention of His Royal Highness the Prince Regent of making grants of land to the officers, non-commis-sioned officers and privates of the different corps therein recited.

All officers, non-commissioned officers and privates of the militia, &c. comprehended in the description contained in the order in council above referred to, will be required to submit their claims for his Royal Highness's bounty to the adjutant-general, who, on being

Orders Respecting the Location of Militia Claimants.

being satisfied of their correctness, will give to each party concerned a certificate thereof.

which will be an authority to the surveyor-general to locate him. The application of officers on the general staff of the militia should be accompanied by a Land Granting copy of the general order, notifying their appointment, as should also those of the field Department. officers of the incorporated battalions.

The applications of captains and regimental staff officers should be supported by certi-ficates agreeably to the form A. Those of officers of companies, non-commissioned officers, drummers and privates, by certificates according to the form B.

In order to prevent confusion or disappointment to the claimants, the applications from officers on the general staff and incorporated battalion should be presented at the office of the adjutant-general, between the 25th February and the 24th May inclusive; those from the flank companies between the 25th May and the 24th September; and from the marine and remaining corps, between the 25th September and 24th December 1820.

All applications which are not received in time to be taken into consideration with those of the classes they respectively belong to, will be taken up after the last-named day.

Certificate A.

regiment Certificates A.&B. I do hereby certify that commanded a flank company of the militia, employed in actual service between the and the (or acted as adjutant, quarter-master, pay-master, surgeon, &c., as the case may be.) day of

Witness my hand this

Colonel, or Senior Surviving Officer.

Certificate B.

actually served as I do hereby certify that in the regiment of , (as the case may be) then comcompany of the and the 182 manded by , between the Witness my hand this day of 182

Captain, or Senior Surviving Officer of the Company.

I certify the above to be correct, according to the best of my knowledge and belief. , Colonel, or Senior Surviving Officer of the Regiment of

_ All applications must be made on or before the 24th February 1821.

By command of his Excellency the Lieutenant-governor,

N. Coffin, Colonel, Adj. Gen. Militia, U. C.

(12.)-RULES and Regulations for granting of Lands by Order in Council, 21st November 1825.

In Council, 21 November 1825.

FOR the information of persons arriving in Upper Canada as settlers, the following sum- Rules and Regula-mary of the rules which His Majesty's Government has thought fit to lay down for the tions for the grantfuture regulation of grants of land in the province, in conformity to the system which has ing of Lands. recently been adopted with respect to other colonies of His Majesty, has been prepared in conformity to instructions from Earl Bathurst.

1. A valuation will be forthwith made of the lands throughout the colony, and average prices will be struck for each district.

e. All the lands in the colony, not hitherto granted and appropriated for public purposes,

will be offered for sale at the average prices thus fixed. 3. All persons proposing to purchase lands must transmit a written application to the Government, through the office of the surveyor-general, in a certain prescribed form, which will be delivered to the party applying, by the surveyor-general, or by an officer to be appointed by him for that purpose, in the several districts, on payment of a fee of 2s. 6d. 4. All correspondence with the Government, respecting grants of land, must take place

through the same office.

5. The purchase money is to be paid by four quarterly, or five annual, instalments, as the party applying may desire, but in the latter case legal interest shall be charged, and shall be payable annually from the time of making the agreement. A discount of 10 per cent.

will be allowed for ready-money payments. 6. On payment of the money, a grant will be made in fee simple to the purchaser, at the expense of the Crown, with the usual reservations of minez and minerals, and of white pine timber

7. The largest quantity of land which will be sold to any individual is 10,000 acres, and when put up to sale, it will be offered in such tracts, not less than 100 acres, as may be directed. Persons wishing more extensive purchases must apply in writing through the 269. Lieutenant-C4

19

Regulations of the.

No. 1.

Lieutenant-governor in council, to His Majesty's Principal Secretary of State for the Colonies, with full explanations of their objects and means.

8. Lands may also be obtained without purchase, but upon different conditions.

9. Persons desirous to acquire lands without purchasing, will make their application to the Government in writing, through the surveyor-general's office, in a prescribed form, copies of which will be furnished by the surveyor-general upon payment of 2s. 6 d.

10. The largest grant that will be made without purchase is 1,200 acres, the smallest 100 acres.

11. No grant will be made to any person without purchase, unless the Government is satisfied that the grantee has both the power and the intention of expending in the cultivation of lands a capital equal to half the estimated value, or, in case the grant do not exceed 200 acres, that he intends to reside upon and improve the same.

12. A quit rent of 5 l. per cent- per annum upon the estimated value, will be fixed upon the land granted without purchase.

13. The quit rent will be redeemable within the first 25 years next following the grant, on payment of a sum equal to 20 times the annual amount of it.

14. Until the expiration of the first seven years next succeeding each grant, without purchase, no quit rent will become due upon the lands comprised in it.

15. Every grantee, without purchase, must, at the expiration of the before-mentioned term of seven years, prove to the satisfaction of the Lieutenant-governor in council that he has expended in the cultivation and improvement of his land, a capital equal to half its value, as that value was estimated at the time of his grant, or in case the grant shall not exceed 200 acres, that he has during that time resided on and improved his land: on failure of such proof, his claim to the land shall be forfeited, and the same may be granted to another applicant. It is to be understood, however, that if at any time within that period the condition of expenditure and cultivation shall have been complied with, the patent may immediately issue.

16. No additional grant of land will be made to any person who has not proved, as last mentioned, the necessary expenditure of capital on the lands already granted to him.

17. Persons receiving a grant of land, without purchase, will become liable to pay a quit rent upon the land comprised in such second grant immediately from the date of it.

18. Persons desirous to receive grants of land, without purchase, on terms different from those above stated, must lay before the Lieutenant-governor in council a full explanation, in writing, of the circumstances which they may conceive to exempt them from the fair operation of these general rules.

19. U. E. loyalists, and other persons, entitled to gratuitous grants by the general regulation of His Majesty's Government, are not to be affected by these rules.

The above rules to take effect from the 1st of January 1826.

By order of His Excellency the Lieutenant-governor.

John Small, Clerk Executive Council.

(13.)—EXTRACT from the Minutes in Council, 14th May 1830, respecting an alteration in the Location Ticket to Discharged Soldiers.

THE following form of a location ticket for grants of land to discharged soldiers, was laid before the board, with his Excellency the Lieutenant-governor's remarks thereon.

Location Ticket.

(Not transferable.)

Location Ticket for Under the a discharged Soldiers. granting unto

Under the authority of an order in council of the granting unto of the township of acres of land, I do hereby assign to the said in the county of in the district of day of in the district of in the township of

18

in the county of in the district of containing acres, subject to the settling duties required by an order in council of the that is to say, to clear and fence five acres for every 100 acres granted; to build a dwelling house of 16 feet by 20; and to clear one-half of the road in front of each lot; and to file a certificate of the due performance of the same within two years; and after having been actually resident on said lot five years from the date of this ticket, the locatee will be entitled to receive from the Crown a patent for the same.

Lieutenant-governor's Remarks.

That soldiers who receive grants of land may not be induced to sell their location tickets, it is proposed to make this alteration in the location ticket specified above.

The council fully concur in the alteration suggested by his Excellency.

(Truly extracted.)

John Beikie, Clerk Executive Council.

SALE OF LANDS IN UPPER CANADA.

(14.)-COPY of the Minutes in Council, 2d June 1831, when the General Order from the Regulations of the Horse Guards was read, bearing date 24th February 1831. Land Granting

(Copy.)

Executive Council Chamber, at York, Thursday, 2d June 1831.

Present.

The Hon. James Baby, Presiding Councillor; The Hon. Peter Robinson; The Hon. Documents relating George H. Markland; The Hon. Joseph Wells.

Read the following letter, with its inclosures.

Government House, 1st June 1831. Sir, I HAVE the honour, by the direction of the Lieutenant-governor, to forward for the information of the honourable executive council the enclosed communication from the Secretary of State for the Colonies, respecting grants of land to military settlers in the North American provinces.

The Hon. The Presiding Councillor, &c. &c. &c.

I have, &c.

Z. Mudge, Secretary.

(Duplicate.)

(Circular.)

Sir, Downing-street, 6th March 1831. I HAVE the honour to transmit to you the copy of a general order which has been issued 24th February 1831, by direction of the general commanding-in-chief, regulating the sale of land in the Australian colonies to military settlers, and to acquaint your lordship that it is intended to introduce a similar regulation, with reference to grants of land to military settlers in the North American provinces.

Major General Sir John Colborne, &c. &c. &c.

I have, &c. Goderich. (signed)

General Order.

Horse Guards, 24 February 1831.

His Majesty's Government having deemed it expedient to substitute new regulations for those at present in force, concerning the system of granting land in the Australian colonies, and under which no land will, in future, be disposed of otherwise than by public sale, it has become necessary to make a corresponding change in the arrangements which have hitherto been in force with respect to the military settlers, and which have been published to the army, in the General Orders, dated Sth June 1826, 16th May 1827, and 24th August 1827

His Majesty has accordingly been graciously pleased to declare that all the advantages held out to the officers of the army under those orders, as far as relates to the sale of commissions, shall continue and remain in force. And with a view that each individual officer may derive the same benefit from an allotment of land as has been held out in the said orders respectively, His Majesty has been pleased to command, that the following regulations shall be promulgated for the information and guidance of officers who may be disposed to become settlers in New South Wales and Van Diemen's Land, in substitution for those contained in the General Orders above referred to.

The officers of the army wishing to become settlers, shall, like all other individuals, procure lands by purchase at the public sales, but they will be entitled to a remission of the purchase money to the following amount, provided they shall produce testimonials of unex-ceptionable character from the general commanding-in-chief.

Officers who have served 20 years and upwards, shall have a remission of 300 l.

Officers who have served 15 years and upwards, 250 l. Officers who have served 10 years and upwards, 200 l. Officers who have served seven years and less than 10, at 150 l.

Each individual officer who may obtain this remission will be required to give security that he and his family shall reside at least seven years in the settlement. And he will also be required to provide for his own passage to the colony, as well as for that of his family.

D

By command of the Right Honourable the General Commanding-in-chief.

John Macdonald, Adjutant-general. (signed)

(A True Copy.)

John Beikie, Clerk Executive Council.

No. 1.

Land Granting Department.

to Military Settlers.

269.

ORDERS IN COUNCIL RELATING TO THE

Regulations of the Land Granting Department.

No. 1.

(15.)-COPY of the Minutes in Council, 16th November 1831, when the General Order from the Horse Guards was read, bearing date 1st August 1831.

(Copy.)

Sir,

Documents relating to Grants of Land to Military Officers.

Executive Council Chamber at York, Wednesday, 16 November 1831.

Present,

His Excellency Sir John Colborne, K. C. B., Lieutenant Governor; The Hon. James Baby, The Hon. Peter Robinson, The Hon. George H. Markland, The Hon. Joseph Wells.

His Excellency was pleased to lay before the council the following despatch, with its inclosure, from Lord Goderich.

(Circular.)

Downing-street, 31 August 1831.

As I have deemed it advisable that all lands should be indiscriminately offered for public competition, it is not intended to continue the practice which has hitherto prevailed, of making grants of land to officers on the half-pay of the army or navy, or to those who have disposed of their commissions under the provisions of the General Order of July 1829, for the purpose of settling in one of the North American Provinces.

I therefore propose that in future, instead of making grants of land to officers, a certain sum shall be remitted from the price of that which they may purchase, proportioned to the rank and length of service of the officer.

The General Order of the 1st instant has been framed accordingly, and you will give the necessary orders to the commissioner of Crown lands to carry these regulations into effect, with regard to officers who may arrive in the province subsequently to the receipt of this despatch. I have, &c.

Major-General Sir John Colborne, K. C. E. &c. &c. &c.

No. 504.

General Order.

Horse Guards, 1 August 1831.

(signed)

Goderich.

His Majesty's Government having revised the regulations concerning the system of granting land in the British Colonies of North America and Australia, so as to ensure to the officers of the army wishing to become settlers, the combined advantages arising from rank and length of service;

The King is graciously pleased to declare, that officers purchasing land according to the regulations established in the respective colonies, shall, in proportion to their rank and services, be entitled to a remission of the purchase money according to the following gradu-ated scale, on producing testimonials of unexceptionable character, from the general commanding-in-chief :-

Field officers of 25 years' service and upwards, in the whole, 300 l.

Field officers of 20 years' service and upwards, in the whole, 250 l.

Field officers of 15 years' service or less, in the whole, 200 *l*. Captains of 20 years' service and upwards, in the whole, 200 *l*. Captains of 15 years' service or less, in the whole, 150 *l*.

Subalterns of 20 years' service and upwards, in the whole, 150 l.

Subalterus of seven years' service or less, in the whole, 100 l.

In all other respects, the regulations promulgated to the army, in the General Orders of 8th June 1826, 16th May 1827, 24th August 1827, 18th July 1829 and 24th February 1831, remain in force.

By command of the Right Honourable the General Commanding-in-chief.

John Macdonald, Adjutant-general. (signed)

(A true Copy.)

John Beikie, Clerk Executive Council.

(16.)-COPY of the Minutes in Council, 13th September 1832, when the Order from the Admiralty Office was read, bearing date 3 March 1832.

Present,

(Copy.)

Executive Council Chamber at York, Thursday, 13 September 1832.

Documents relating to Grants of Land to Naval Officers.

The Hon. James Baby, Presiding Councillor, The Hon. and Venerable John Strachan, D.D., Archdeacon of York, The Hon. Peter Robinson, The Hon Joseph Wells. Read the following despatch with its inclosure.

(Circular.)

Downing-street, 5 April 1832. Sir, I am directed by Viscount Goderich to transmit to you herewith, for your information, a memorandum which has been issued by the Lords Commissioners of the Admiralty, expla-natory of the regulations by which officers of the Royal Navy, who may proceed to British North America as settlers and become purchasers of land, will be entitled to a remission of the purchase money in proportion to their rank and length of service.

Major-General Sir John Colborne, &c. &c. &c.

Memorandum.

Admiralty Office, 3 March 1832.

I have, &c.

(signed)

His Majesty's Government having revised the regulations concerning the system of granting land in the British Colonies of North America and Australia, so as to ensure to officers of the Army and Navy and Royal Marines, wishing to become settlers, the combined advantages arising from rank and length of service, the Lords Commissioners of the Admiralty hereby signify to the officers of the Royal Navy that the King has been graciously pleased to declare, that officers purchasing land according to the regulations established in the respective colonies shall, in proportion to their rank and length of service, be entitled to a remission of the purchase money, according to the following graduated scale, on producing a certificate of servitude from their Lordships' secretary :

Commanders, and officers of the Royal Navy above that rank, and field-officers of Royal Marines, of 25 years' standing and upwards, in the whole, 300 l.

Commanders, and officers of the Royal Navy above that rank, and field-officers of Royal

Marines, of 20 years' standing and upwards, in the whole, 250 L Commanders, and officers of the Royal Navy above that rank, and field-officers of Royal Marines, of 15 years' standing or less, in the whole, 200 l.

Lieutenants of the Royal Navy and warrant-officers ranking as such, and captains of Royal Marines, of 20 years' standing and upwards, in the whole, 200 L Lieutenants of the Royal Navy and warrant-officers ranking as such, and Captains of

Royal Marines, of 15 years' standing or less, in the whole, 150 l.

Subalterns of Royal Marines, and assistant-surgeons of the Royal Navy, of 20 years'

standing and upwards, in the whole, 150 l. Subalterns of Royal Marines, and assistant-surgeons of the Royal Navy, of seven years' standing or less, in the whole, 100 l.

(A true Copy.)

In all other respects, the regulations dated 11th August 1827 remain in force.

John Barrow. (signed)

John Beikic, Clerk Executive Council.

(17.)-EXTRACT from the Minutes in Council of the 24th May 1832, with respect to Settlement Duties.

THE Lieutenant-governor submitted to the council a proposal to cancel the present Orders Extracts from in Council with respect to settlement duties, on the following grounds :

There are three classes to which the settlement duties now apply.

1. To officers receiving land under the last regulations, but as they purchase land at public sales, and residence or occupation of the land they may acquire is the condition of their being allowed to locate Crown lands, the performance of settlement duties should not be demanded in such cases.

2. Militia officers, non-commissioned officers and privates, who have served in the province, military claimants, free grants to individuals which may be sanctioned on particular occasions by His Majesty's Government.

3. Children of U. E. loyalists; these grants are confined to lots of 200 acres to each person claiming the right to receive land.

It is therefore proposed to cancel the present orders in council relating to settlement duties, and to dispense with settlement duties in future, but not to permit patents to be issued to individuals who may receive location tickets until it shall be ascertained by the surveyor-general or by the commissioner of Crown lands that a resident settler has been

established on some part of the grant. The council concur with his Excellency, and it is ordered, that the present orders in council relating to settlement dutics shall be cancelled from this date, but that no patent shall be permitted to issue to individuals who may receive location tickets, until it shall be ascertained by the surveyor-general, or by the commissioner of Crown lands, that a resident settler has been established on some part of the grant.

269.

No. 1. Regulations of the Land Granting Department.

Minutes in Council relating to Settlement Duties.

Howick.

It is however to be understood that these regulations shall not interfere with the order in council of the 14th May 1830, which applies exclusively to discharged soldiers and sailors, and in respect to whom the period of residence is hereby appointed to be three years instead of five, as prescribed by that order.

(Truly extracted.)

John Beikie, Clerk Executive Council.

Executive Council Office, York, 24 May 1832.

NOTICE is hereby given that the present orders in council relating to settlement duties are cancelled from this date; but that no patent shall be permitted to issue to individuals who may receive location tickets till it shall be ascertained by the surveyor-general or the commissioner of Crown lands, that a resident settler has been established on some part of the grant. It is, however, to be understood that these regulations shall not interfere with the order in council of 14th May 1830, which applies exclusively to discharged soldiers and sailors, and in respect to whom the period of residence is hereby appointed to be three years instead of five, as prescribed by that order.

By order of his Excellency the Lieutenant-governor in council.

John Beikie, Acting C. E. C.

(18.)-COPY of a Minute in Council, approved by his Excellency the Lieutenant-governor, respecting Lands to the Children of the U.E. Loyalists, and other privileged Claimants.

In Council, 8th November 1833.

IT was the intention of the Government, in granting the privileges commonly called the U.E. rights, to confer upon the children of those brave men who during the American revolution adhered to the Crown, a lot of land on which they might comfortably reside, as a mark of distinction for their loyal services.

A similar munificent intention influenced the Government in directing free grants of land to certain classes of the militia who served meritoriously during the last war.

From numerous facts, it having become notorious to the council that the benevolent intentions of Government in favour of U. E. loyalists and other privileged claimants are daily frustrated, and the settlement of the province impeded by speculators acquiring by the purchase of their rights vast quantities of land which they are not disposed to part with but at the highest prices:

For remedy of these evils, and to put a final end to a traffic in itself so detrimental to the parties and to the colony,

It is ordered, that in future no such rights will be allowed, except on the condition of actual settlement by the parties found entitled, nor any deed issue unless they have been living on their land for the space of two years, except that such persons as are entitled to land under any of the rights aforesaid, who can satisfactorily prove to the Government the impos-sibility of their going upon the same, shall nevertheless be allowed to make their location, and receive a ticket from the Crown commissioner entitling them to the price at which the said land so located shall be sold at the public sales, and payable to them according to the usual conditions of such sale.

John Beikie, Clerk Executive Council.

COPY of a Minute in Council, approved by his Excellency the Lieutenant-governor.

In Council, 7th December 1833.

WITH reference to a communication from his Excellency the Lieutenant-governor, together with a letter from Mr. John S. Cartwright, on the subject of U. E. claimants, it is respectfully stated with regard to the first question;

That the council not having any power to interfere with locations already made, understand that the order of 8th November last shall take effect upon all claims of U. E. loyalists that have not been acted upon by the surveyor-general up to that period. That the order was intended to affect U. E. and militia claimants.

That it does not prevent persons who are desirous of retaining the distinction in their family as intended by the King's Government, and who are residing in the province, from receiving their grants, subject to the order in council of the 24th May 1832, which requires that a resident settler be established on some part of the lot.

That a statement in the petition to the Lieutenant-governor in council, that the parties do not wish to retain the location in the family, and are unable, from being on a farm elsewhere, or from other causes, to occupy their grants, will be deemed sufficient, and entitle him or her to the produce of the lot, when sold by the commissioner of Crown lands.

John Brikie, Clerk Executive Council.

Copy of Minutes respecting Grants of Land to U. E's. and others.

(B.)

ORDERS respecting SETTLEMENT DUTY.

In Council, 14th October 1818.

His Excellency the Lieutenant-governor in council was pleased to direct this public notice to be given, that no order for land will in future be made but on condition of actual settlement.

In Council, 20th October 1818.

It is ordered, that no grant of land will issue in future to persons of any description until a satisfactory certificate is filed in the surveyor-general's office, that a habitable house is erected on some part of the land to be granted, and a sufficient clearing thereon under fence in the proportion of five acres per 100.

In Council, 26th April 1819.

PENETANGUISHENE ROAD.

It being desirable to open the road to Penetanguishene, which commences on the north side of Kempenfeldt Bay, his Excellency in council is pleased to order that to such persons qualified to receive grants from the Crown as are able and willing to perform settlement duty, locations of 200 acres will be made, upon their undertaking to begin their settlement duty within one month after receiving the certificate of location, and continuing the same until a dwelling-house be erected, and 10 acres cleared adjacent to the road, and one-half the road in front of the location cleared also.

Ordered, That notice of the above order be published in the York Gazette.

In Council, 18th August 1819.

It is this day ordered, that all locations of land subject to settlement duty made prior to. the 1st of this month, be rescinded, and the land otherwise disposed of, if within 12 months from this date, certificate of settlement duty being performed be not lodged with the surveyor-general, and the patent sued out within one month thereafter; and that all locations subject to settlement duty, made since the 1st of this month or hereafter to be made, will be rescinded, and the land otherwise disposed of, if certificate of settlement duty being performed be not lodged with the surveyor-general within 18 months of the date of the order for such location, and the patent sued out within one month thereafter.

Revised 25th August 1819.

In Council, 25th August 1819.

The order in council of the 18th instant, respecting locations subject to settling duties being revised,

It is ordered, that all locations of land subject to settlement duty, made prior to this date, be rescinded, and the land otherwise disposed of, if certificate of the settlement duty being performed be not lodged with the surveyor-general within the time limited within the ticket of location, and the patent sued out within three months thereafter; and that all locations subject to settlement duty hereafter to be made will be rescinded, and the land otherwise disposed of, if certificate of settlement being performed be not lodged with the surveyor-general within 18 months of the date of the order for such location, and the patent sued out within three months thereafter.

In Council, 30th September 1819.

Ordered, that in future the location ticket, with the surveyor-general's certificate thereon of settling duties being performed, and the usual receipts for the patent and surveying fees, and in privileged cases, certificates of exemption from fees, be sufficient authority in all cases to the attorney-general to issue his fiat to the surveyor-general, whose description shall be authority for the secretary of the province to prepare the patent grant.

In Council, 3d November 1819.

Ordered, that it be added in the location ticket to privileged persons, after the words "subject to the settling duties required by the order in council of the 20th October 1818, of five acres cleared and fenced," along the front adjacent to the road.

In Council, 14th December 1819.

Whereas it is desirable to alleviate the situation of poorer classes of settlers by an exemption from any charge on the patent deed, and also to remove all obstacles from the more free accommodation of others with larger grants than have been usually made, his Excellency the Lieutenant-governor in council has been pleased to order that the first-mentioned class of settlers may receive a gratuitous grant of 50 acres, under exclusion from any further grant from the Crown, but with liberty to lease the reserves.

To meet the above gratuity and increased burthen attending the purchase and distribu-tion of land, &c., it is ordered that the scale of demands on the grant of the 100 acres and upwards shall be regulated according to the table, to take effect from the 1st of January 1820

It is further ordered, that the restriction for sale for three years be abolished, and that deeds may issue on proper certificates of settlement duties being produced. The grantee 269. D 3 will

Regulations of the Land Granting Department.

No. 1.

Orders respecting Settlement Duty.

will be required to clear one-half of the road in front of each lot, and the depth of two and one-half chains from the road the whole length of every lot, and erect a dwelling-house. No petition can be entertained unless accompanied by a written character, or a satisfactory reason shown for such not being produced.

(Copy.)

EXTRACT.

Lieutenant-governor's Office, 21 February 1820. It having been represented that the settlement duty required by the order in council of the 14th December last is in many cases, from the difficulty of the ground and other circumstances, found too burthensome to the settler, his Excellency the Lieutenant-governor is pleased to direct that the clearing of half the road, and cutting down without clearing a chain in depth from the road along the front of each lot, shall be considered as part of the five acres per 100 required for settlement.

Traly extracted from letter to the chairman of the district land boards of the 21st February 1820.

(signed) George Hillier.

In Council, 6th March 1820.

His Excellency the Lieutenant-governor in council is pleased to direct that a location of 100 acres of land on the north side of the road through the Mohawk tract in the bay of Quinté, and on the north side of the road through the Long Woods, on the Thames, may be made to any person having an order in council for land, who will perform the ordinary settlement duty, and make and maintain the whole road in front of his respective lot.

Militia grants in such case will be exempt from all fees, and others will pay only the patent fee of 3 l. 5 s. 2 d. provincial currency.

The surveyor-general to lay off in the new townships, as they come in, four blocks in each township, from 300 to 600 acres each, for the better kind of settlers; also to transmit to the land boards plans of all lands surveyed within their respective districts, without exception.

No location, requiring settlement duty, to be confirmed by patent, without a certificate from the land board of the district in which such location may be situate, that the settlement duty has been *bonû fide* performed within the time specified by the location ticket.

In Council, 22d March 1820.

Read an extract from a circular letter to the several land boards, dated Lieutenantgovernor's office, 21st February 1820.

"It having been represented that the settlement duty required by the order in council of the 14th December last, is in many cases, from the difficulty of the ground and other circumstances, found too burthensome to the settler, his Excellency the Lieutenant-governor is pleased to direct that the clearing of half the road, and cutting down without clearing a chain in depth from the road along the front of each lot, shall be considered as part of the five acres per 100 required for settlement.

Recommended to be published from the Lieutenant-governor's office.

In Council, 9th August 1820.

Ordered, that lessees of Crown and clergy on the north side of the road through the Mohawk tract in the Bay of Quinté, and on the north side of the road through the Long Woods on the Thames, shall make and maintain the road in front of the said reserves, in the same manner as settlers who obtained grants on the north side of the said road in fee simple.

(Copy.)

With reference to the mode of performing sentlement duties, to the frequent evasion of them, and to the doubts entertained by many settlers and experienced farmers of any great benefit arising, should they not be fully executed, the Lieutenant-governor suggests the necessity of rescinding the order in council of the 20th October 1818, and of framing another that may be more calculated to produce the improvement to the country expected to result from imposing the present settlement duties.

(signed) J. C.

(A true copy.)

John Beikie, Clerk Executive Council.

Executive Council Office, York, 20 Nov. 1830.

Notice is hereby given, by order of his Excellency the Lieutenant-governor in council, that in lieu of the settlement duties heretofore exacted, the following settlement duties shall be required in respect of all locations made after this date, viz.:

The locatee shall clear thoroughly the half of the road in width opposite to the front of his lot, by burning or totally removing all the timber, wood and underwood of every kind therefrom. He shall cut down the stumps for the space of 10 feet from the centre of the road

und,

road, so low that a waggon wheel may easily pass over anything that stands within that space, and he shall sow with grass-seed the road so cleared.

Upon proof that this has been done, and that some person has been constantly resident upon the lot for the space of two years, a patent may issue without other condition of Department: settlement duty. But in cases where the lot has not been so occupied, a patent shall not issue until the locatee, in addition to the road duties above prescribed, shall have wholly cleared the timber from the front of his lot for the space of one chain.

If proof of settlement duties, as above required, with or without residence, he not produced to the surveyor-general within two years and a half, the lot shall be again open to location.

It is further ordered, that the above regulation shall not interfere with the order in council of 14th May 1830, which applies exclusively to discharged soldiers, and in respect to whom the period of residence is hereby appointed to be three years instead of five, as prescribed by that order.

And further, that in respect to all locations made before this date, the grantee shall have the option of performing the settlement duties either according to this regulation, or to the regulations which were in force before the making of this order.

Lastly, it is ordered, that where a grantee has a grant of more than one lot in a township, and resides upon one of them, the settlement duties in respect to those lots on which he does not reside shall consist of the road duty, and the clearing the chain in front of the lot. as above mentioned.

John Small, C. E. C.

Location Ticket.

(Not transferable.)

Pursuant to a general order in council of the 19th January 1820, respecting militia grants, and under the certificate No. of the adjutant-general of militia, in favour in the county of of the township of in the òf I do hereby assign to the said in the township of district of as in the county of district of containing in the acres, subject to the conditions required by the annexed order in council of the 20th November 1830.

day of Given at the surveyor-general's office at York, U.C. this 183 . No. of Certificate S. G. O.

(3.)

(Copy.)

Government House, York, 27th September 1833. Sir, 1 am directed to acquaint you that the Lieutenant-governor requests that a list of townships proposed to be opened for location may be transmitted to him on the 1st March and on the 1st September, with a report of any tract of ungranted land in an old township which may have been discovered during the preceding year, or of any tract of land appearing to be particularly valuable from its situation, as under such circumstances it will be necessary to prevent locations from being made until the decision of the lieutenantgovernor has been ascertained respecting the disposal of the land.

I have, &c.

(signed)

Wm. Rowan.

S. P. Hurd, Esq., Surveyor-general, &c. &c.

(Copy.)

(4.)

COPY of a Minute in Council whereby the Orders in Council with respect to Settlement Duties are cancelled.

In Council, 24th May 1832.

The lieutenant-governor submitted to the council a proposal to cancel the present orders Orders respecting in council with respect to settlement duties on the following grounds : There are three classes to which the settlement duties now apply.

1st. To officers receiving land under the last regulations; but as they purchase lands at public sales, and residence or occupation of land they may acquire is the condition of their being allowed to locate Crown lands, the performance of settlement duties should not be demanded in such cases.

2d. Militia officers, non-commissioned officers and privates who have served in the province, military claimants, free grants to individuals which may be sanctioned on

particular occasions by His Majesty's Government. 3d. Children of U. E. loyalists; these grants are confined to lots of 200 acres to each person claiming the right to receive land.

It is therefore proposed to cancel the present orders in council relating to settlement duties, and to dispense with settlement duties in future, but not to permit patents to be 269. issued D4

Settlement Duties cancelled.

issued to individuals who may receive location-tickets till it shall be ascertained by the surveyor-general or by the commissioner of Crown lands that a resident settler has been established on some part of the grant.

The council concur with his Excellency, and it is ordered, that the present orders in council relating to settlement dutics shall be cancelled from this date, but that no patent shall be permitted to issue to individuals who may receive location-tickets till it shall be ascertained by the surveyor-general or by the commissioner of Crown lands that a resident settler has been established on some part of the grant.

It is, however, to be understood that these regulations shall not interfere with the order in council of the 14th May 1830, which applies exclusively to discharged soldiers and sailors, and in respect to whom the period of residence is hereby appointed to be three years instead of five, as prescribed by that order.

(A true Copy.)

(signed) John Beikie, Acting Clerk Executive Council.

To the Surveyor-general.

(Copy.)

Sir,

S. P. Hurd, Esq., Surveyor-general.

Government House, 15th October 1833.

With reference to instructions which have been lately received from His Majesty's Government, regulating grants. of land to military claimants, I am directed by the Lieutenant-governor to acquaint you, that no free grant will be sanctioned by the local government to military claimants not included in the classes named in the accompanying document, except to non-commissioned officers and privates discharged in these provinces.

(5.)

I have also to communicate to you, that with a view of preventing the traffic which it is understood has been carried on to a great extent in the purchase of U. E. loyalists' rights by speculators, with much inconvenience to particular townships, the following regulations will be observed :

All detached lots in townships not open for general location or lots forfeited for nonresidence and at the disposal of His Majesty's Government, will be reported by you to the commissioner of Crown lands, who has received instructions to sell them by auction. A list of the townships open for location will be reported by you every quarter. In these

A list of the townships open for location will be reported by you every quarter. In these U. E. loyalists, or sons and daughters of U. E. loyalists or provincial public claimants, or non-commissioned officers or privates of the regular army, entitled to land, may be located, subject to the conditions specified in the order in council which will be transmitted to you.

I have, &c.

(signed.) Wm. Rowan.

FORM of Certificate given to Purchasers of Crown Lands upon the payment of the full amount of the Purchase-money.

Upper Canada.

Commissioner of Crown Lands' Office, York, I certify, that in pursuance of the authority vested in me as Commissioner of Crown Lands, and in consideration of paid to me by of the in the in the concession lot No. district, I have sold to him in the in the township of district, containing acres, more or is entitled to receive a patent for the same without charge. less, and that the said

No. of Certificate.

Commissioner of Crown Lands.

(C.)-No. 1.

Lord Goderich to Sir John Colborne, respecting the disposal of Crown Lands.

(Copy.) Sir,

Downing-street, 7th March 1831.

Having had under my consideration the regulations which are at present in force for the disposal of lands in His Majesty's North American provinces, I am of opinion, after having consulted those who are the most competent to give an opinion on the subject, that some of the clauses or heads of instructions by which the commissioner of Crown lands is now governed are liable to considerable objection. I allade more particularly to those clauses which have reference to the disposal of Crown lands on a quit rent of five per cent. on the estimated value. I altogether disapprove of this system; and I therefore desire that the practice may be immediately discontinued.

I enclose for your information and guidance a copy of the new regulations which I proposed to establish for granting lands in the North American provinces, and if upon consideration you should be of opinion that they are liable to no serious objection, I am to desire that you will forthwith convey the necessary directions to the commissioner of Crown lands, in order that they may be brought into immediate operation.

Orders respecting Settlement Duties.

I think it necessary to apprize you, that in future grants of land will not be given to any person whatever, with the exception of military settlers. I therefore request that you will decline to forward to me any applications which may be addressed to you for free grants of land.

Maj.-General Sir John Colborne, K. C. B.

I have, &c. (signed)

Goderich.

No. 1. Regulations of the Land Granting Department

(C.)-No. 2.

REGULATIONS for the granting Lands in the British North American Provinces.

(Copy.)

The Hon. Peter Robinson.

Sir, Government House, 12th October 1831. I am directed by the Lieutenant-governor to forward to you the accompanying instruc-tions, and to request that in future they may be attended to in disposing of the waste lands of the Crown.

I have, &c.

(signed.) E. M. Mahon, Acting Secretary.

REGULATIONS for granting Lands in the North American Provinces.

No. 1.

For the information of persons desirous of proceeding as settlers to His Majesty's Regulations for provinces in North America, the following summary of the rules which have been granting Lands. established for the future regulation of grants of land, has been prefixed by the direction of His Majesty's Principal Secretary of State for the Colonial Department.

No. 2.

The commissioner of Crown lands will at least once in every year submit to the Governor a report of the land which it may be expedient to offer for sale within the ensuing year, and the upset price per acre at which he would recommend it to be offered; the land so offered having been previously surveyed and valued in one or more contiguous tracts of those most adapted for settlement, according to the local peculiarities of the province, and in proportion to the number of deputy-surveyors who can be employed.

No. 3.

The lands to be laid out in lots of 100 acres each, and plans of such parts as are surveyed to be prepared for public inspection, which plans may be inspected in the office of the surveyor-general, or in that of his deputies, in each district, on payment of a fee of 2s. 6 d.

No. 4. The commissioner of Crown lands will proceed to the sale in the following manner:

He will give public notice in the Gazette, and in such other newspaper as may be circulating in the province, as well as in any other manner that circumstances will admit of, of the time and place appointed for the sale of lands in each district, and of the upset price at which the lands are proposed to be offered; that the lots will be sold to the highest bidder; and if no offer should be made at the upset price, that the lands will be reserved for future sale in a similar manner, by auction.

No. 5.

The purchase money will be required to be paid down at the time of sale, or by four instalments with interest; the first instalment at the time of sale, and the second, third, and fourth instalments at the intervals of half a year.

If the instalments are not regularly paid, the deposit money will be forfeited, and the land again referred to the sale.

No. 6.

Public notice will be given in each district in every year, stating the names of the persons in each district who may be in arrears for the instalment of their purchases, and that if the arrears are not paid up before the commencement of the sales in that district for the following years, the lands in respect of which the instalments may be due will be the first lot to be exposed to auction at the ensuing sales; and if any surplus of the produce of the sale of each lot should remain, after satisfying the Crown for the sum due, the same will be paid to the original purchasers of the land who made default in payment.

No. 7.

The patent for the land will not be issued, nor any transfer of the property allowed until the whole of the instalments are paid. The lands sold under this regulation are not to be chargeable with quit reats, or any further payment beyond the purchase money for the expenses of the patent.

No. 8. Persons desirous of buying land in situations not included in the tracts already surveyed must previously pay for the expense of survey, and the price must of course depend upon the quality of the land and its local situation. E 269.

No. 9.

No. 9.

The Crown reserves to itself the right of making and constructing such roads and bridges as may be necessary for public purposes in all lands purchased as above; and also to such indigenous timber, stone, and other materials, the produce of the land, as may be required for making and keeping the said roads and bridges in repair, and for any other public works. The Crown further reserves to itself all mines of precious metals.

No. 10.

The regulations for granting licences to cut timber will be learnt by application at the surveyor-general's office in the province. Colonial Office, February 1831.

(C.)-No. 3.

REGULATIONS respecting Officers purchasing Land.

No. 504.

(Copy.)

General Order. Horse Guards, 1st August 1831. His Majesty's Government having revised the regulations concerning the system of granting land in the British colonies of North America and Australia, so as to ensure to officers of the army, wishing to become settlers, the combined advantages arising from rank and length of service, the King is graciously pleased to declare, that officers purchasing land according to the regulations established in the respective colonies, shall, in proportion to their rank and services, be entitled to a remission of the purchase money, according to the following graduated scale, on producing testimonials of unexceptionable character from the general commanding-in-chief:

	 Ste	rling.	,	Currency.		
Field-officers of 25 years' service and upwards in the whole Field-officers of 20 years' service and upwards, in the whole Field-officers of 15 years' service and upwards, in the whole - Captains of 20 years' service or less, in the whole - Subalterns of 20 years' service and upwards, in the whole Subalterns of seven years' service or less, in the whole -	£. 300 250 200 200 150 150 100	s. 	d	£. 346 288 230 1 230 1 173 173 115	9 15 15 1	d = 2 4 4 5 4 4 5 4 4 5 4 5 4 5 4 5 4 5 4 5

In all other respects, the regulations promulgated to the army in the general orders of the 8th June 1826, 16th May 1827, 24th August 1827, 18th July 1829, and 24th February 1831, remain in force.

By command of the Right Honourable the General commanding-in-chief.

(signed) John Macdonald, Adjutant-general.

(C.)-No. 4.

Colonel Rowan to the Commissioner of Crown Lands, on the subject of the Claims of U. E. Loyalists to Land.

(Copy.)

Sir, With respect to the enclosed memorial of Mr. Durand, and the U. E. loyalist rights which he appears to have purchased, I am directed to acquaint you, that his Excellency will not authorise U. E. loyalists' claims for land to be acknowledged by the executive government, unless the applicant who petitions for a grant is the person entitled to it, in conformity to His Majesty's proclamation; and also to observe that although his Excellency has sanctioned the location of U.E. loyalists on any vacant lands grantable by the Crown, on condition of their residing on their lots or occupying them, he cannot authorise the lands in the new townships, which it is for the interest of the province to settle immediately, to get into the possession of persons who may find it convenient to purchase U. E. loyalist rights.

I have, &c.

(signed) Wm. Rowan.

Regulations respecting Officers purchasing Land.

(C.)-No. 5.

Edward M'Mahon to the Commissioner of Crown Lands respecting the Claims of Land Granting U. E. Loyalists to free Grants, and the Location of Officers of the Army and Navy. Regulations of the Department.

(Copy.) Sir,

Government House, York, 13th November 1832.

I am directed by the Lieutenant-governor to acquaint you, with reference to the regulation Communications sanctioned by him respecting the claims of U. E. loyalists to free grants of land, and to the relating to the location of officers of the navy and army entitled to a remission of the purchase money at Location of U. E. which their land may be valued in proportion to their periods of service, that U. E. loyalists Rights. and their children or heirs entitled to land, may be located in any township in which there are waste lands at the disposal of the Crown, provided that they will reside on the lots which they may select, or place on them resident settlers but his Excellence connect which they may select, or place on them resident settlers, but his Excellency cannot authorise you to admit the claims that may be preferred by land speculators holding location tickets, or the purchasers of U. E. loyalist rights (as they are termed), for it is obvious that the interests of the province may be much injured were such a description of persons allowed to get possession of blocks of land in the new townships which his Excellency is anxious to see filled with settlers who will bring their lots into immediate cultivation. Thus, if the purchasers of U. E. loyalist rights could select their land, the opening of new townships to emigrants would be the signal for their taking up the most

advantageous locations with a view of retaining them till their value would increase. With respect to location of officers, the Lieutenant-governor is of opinion that they should be allowed to select their lands without purchasing them at a public sale as directed by the late regulations, but this permission he thinks should be withdrawn six months after their arrival in the province. This arrangement will afford every officer an opportunity of fixing on his land and of removing to the location without incurring a risk of being disap-pointed in his purchase after he may have removed his family to the township pointed out to him by the surveyor-general.

I have, &c.

Edward M'Mahon, in absence of Mr. Secretary Rowan. (signed) The Honourable the Commissioner of Crown Lands.

(C.)-No. 6.

THE Commissioner of Crown Lands to Colonel Rowan, on the subject of locating U. E. Rights.

(Copy.)

Sir, Commissioner of Crown Lands' Office, York, 20th Nov. 1832. The persons named in the within application referred to me, are sons of the original settlers in Lanark, and of a very good description to form a new settlement, and I have no doubt that if they are allowed to locate, it is their full intention to reside permanently in the township.

On questioning them I find they gave 30 l. for the U.E. right, in the full confidence that it would secure to them the original grant; and although it is quite necessary for the Government to discourage the traffic in U. E. rights, still I am inclined to think that the present applicants who, not aware of the intentions of the Government, have expended their means in procuring the rights in question, and in removing to this part of the country, might be so far indulged as to be allowed to locate upon condition of actual residence for five years

I have further to add, that in the vicinity of Lanark there are no lands fit for settlement at the disposal of the Crown.

Colonel Rowan, Civil Secretary.

I have, &c.

Peter Robinson. (signed)

This communication was returned to the Commissioner of Crown lands with the following remarks:

The two settlers may be placed on land which they can purchase, but the Lieutenant-governor cannot think that the U. E. loyalist rights should be acknowledged, except the original holders of the order for land make the application to the commissioner of Crown lands.

J. C. (signed)

(C.)-No. 7.

Colonel Rowan to the Commissioner of Crown Lands, on the subject of locating U. E. Loyalists.

(Copy.)

Sir, Government House, 21st November 1832. With reference to a former communication on the subject of the U. E. loyalists' rights, I am directed by the Lieutenant-governor to acquaint you, that although many of them it is 269. understood E 2

No. 1.

ORDERS IN COUNCIL RELATING TO THE

No. 1. Regulations of the Land Granting Department.

understood are now in the hands of speculators in lands, his Excellency sees no objection to a lot being granted to any settler presenting an order to you, provided that the settler holding the order will immediately reside on the lot on which he may wish to be located.

This regulation, it is hoped, will prevent land from being taken up in the new townships by the purchase of U. E. loyalist rights, with a view of reserving them till their value may increase, and at the same time it will afford an opportunity of locating settlers, with advantage to the province, who have become possessed of these orders for land.

I have, &c.

I have, &c.

(signed)

Wm. Rowan-(signed)

(C.)-No. 8.

THE Commissioner of Crown Lands to Colonel Rowan, on the subject of the location of U. E. Loyalists.

(Copy.)

The Hon. Peter Robinson.

Sir, Commissioner of Crown Lands' Office, York, 6th April 1833. In consequence of the communication from the Lieutenant-governor respecting U. E. loyalists, I wrote to Mr. Mount on the subject, and enclose a copy of the letter for his Excellency's information.

It appears by the statement made by David Scott, the holder of the enclosed right, that Mr. Mount does not feel himself authorised to locate U. E. rights upon the surveyorgeneral's certificate in the present form; although my impression is, that it was not the desire of his Excellency to withhold the location of U. E. rights from actual settlers, as in the present instance, still I feel unwilling to take upon myself the responsibility of sanctioning this location, for fear I may have misunderstood his Excellency's intentions.

Colonel Rowan.

This communication returned to the commissioner of Crown lands with the following remarks

The Lieutenant-governor sees no objection to Abel Cole being allowed to place a settler on his lot, provided that he becomes a resident settler.

(signed) J. C.

Peter Robinson.

(C.)-No. 9.

FORMS of the Certificate given to Purchasers at the Public Sales of Crown Lands.

I certify, th	nat at the public s	ale of Crown la	nds held unde	the authority of the commis		
soner of Crow	vn lands at	on the day of		183		
formerly of	now of	 became th 	e purchaser of	of Lot No.		
in the	in the	of	in the	district		
containing	Acres, m	ore or less, at th	e rate of	currency, per acre.		
And it is	understood, that	this certificate	shall be void	l, unless transmitted to	the	
commissioner	of Crown lands	at York, toget	her with the a	mount of the first instalm	ient,	
being	on or before t	ne d	ay of	next, and the land sha	ll be	
	-sold at any futur		-	-		

On production of this certificate, and payment of the first instalment, the commissioner of Crown lands will give to the purchaser a written acknowledgment of the payment on account, and authority to take possession of the lot. But the obtaining of a perfect title must of course depend on the punctual fulfilment of the conditions of the purchase.

(C.)---No. 10.

SCHEDULE of the Townships in which Lands have been offered for sale in 1833, at the Upset Prices.

Lots fronting on the St. Clair, at 20 s. c'y. per acre. Plympton, Sarnia, Moore, Warwick, Harvey, Verulam, Dummer, Burleigh, Fenelon, Ops, Douro, Otonabee, Ross, Pembroke, Westmeath, at the upset price of 10 s. c'y. per acre.

Adelaide, Seymour, 12s. 6 d. per acre. Sunnidale, Nottawasaga, 5s. per acre. Tyendinaga, 15 s. per acre.

Certificate given to Purchasers at Public Sales.

Upset Prices for

Land.

(D.)-No. 1.

COPY of a Circular Despatch from the Secretary of State for the Colonies to the Regulations of the Lieutenant-governor. Department.

(Copy.)

Sir,

(Circular.)

Downing-street, 31st August 1831.

As I have deemed it advisable that all lands should be indiscriminately offered for Copy of Despatch public competition, it is not intended to continue the practice which has hitherto prevailed relating to Lands of making grants of land to officers on the half-pay of the army or navy, or to those who to Officers. may have disposed of their commissions under the provisions of the general order of July 1829, for the purpose of settling in one of the North American provinces. I therefore propose that in future, instead of making grants of land to officers, a certain sum shall be remitted from the price of that which they may purchase, proportioned to the rank and length of service of the officer. The general order of the 10th instant has been framed accordingly, and you will give the necessary orders to the commissioner of Crown lands to carry these regulations into effect, with regard to officers who may arrive in the province subsequently to the receipt of this despatch.

I have, &c.

Goderich.

(D.)-No. 2.

EXTRACT of a Despatch from the Secretary of State for the Colonies to the Lieutenantgovernor, dated Downing-street, 31 October 1831.

I HAVE the honour to acknowledge the receipt of your despatch, No. 36, of the 5th ult., Extract of Des-transmitting a plan of the townships which have been regularly surveyed in Upper Canada, and patch relating to describing the situation and advantages of those which you would particularly recommend Free Grants. for the location of emigrants.

I shall take an early opportunity of referring to the commissioners of emigration the various suggestions contained in your despatch, and I shall not fail to communicate with you more at large upon the subject.

There are two modes by which emigrants may find the means of supporting themselves upon their arrival in Canada, viz.: working for wages, or settling themselves at their own expense upon land which, if they bring with them adequate means, they may purchase in the same way and upon the same terms as any other person desirous of so obtaining it; but it is clear, that if by the location of proper emigrants, it is meant that lands should be given to them, and that they should be established and for a time maintained upon those lands out of the public revenue, such a system would be utterly inconsistent with and destructive of the whole plan of disposing of land by public sale.

(D.)-No. 3.

EXTRACT of a Despatch from the Secretary of State for the Colonies to the Lieutenantgovernor, dated Downing-street, 21 November 1831.

It has been urged, that to compel the bonu fide settler to pay for his land anything beyond the necessary expense of surveying it and marking out the limits, is to deprive him of a portion of his capital, which (if allowed to retain it) he might employ to great advantage. Plausible as this objection is, experience has demonstrated that by yielding to it, and by making free grants, much more in convenience is incurred than can arise from this alleged defect in the system of sale. If no consideration is to be given in return for land all persons will be desirous to obtain it, and that too in quantities not limited by their ability to turn it to advantage.

It is likewise found practically, that under the system 1 am now considering, no degree of caution is sufficient to prevent large tracts of land from getting into the possession of persons whose object is not to improve it, but at a future day to dispose of it, when it shall have acquired an increased value from the settlement and improvement of the vicinity; the effect of this being to enable the idle or fraudulent proprietor not only to put his more indus-trious neighbours to great inconvenience, but also to derive a profit from their exertions to which he has in justice not the slightest claim.

As far as I am acquainted with the history of new settlements, there is no instance in which the practice of making free grants has been followed without leading to the abuse I have described; various regulations have been adopted with a view of guarding against it, but these, though complicated and otherwise inconvenient, have uniformly failed to accomplish their intended object.

(D.)-No. 4.

EXTRACTS of a Despatch from the Secretary of State for the Colonies to the Lieutenantgovernor, dated Downing-street, 1 February 1832.

I HAVE had the honour of receiving your despatch of the 24th November, inclosing the patch relating to report which had been made to you respecting " the number of labourers and mechanics, Employment of £69. ЕЗ

Extracts of Deswho Emigrants.

No. 1. Land Granting

who might probably find employment in different districts, the prices of provisions and the rate of wages." These papers I have laid before the commissioners of emigration, who will, I trust, shortly be able to publish, for general information, an abstract of the statements upon these topics furnished by yourself and by the governors of the other North American colonies.

If, contrary to all expectation, the natural demand for labour in the province should leave a greater number of persons unemployed than you can find profitable work for on the roads, you may possibly be under the necessity of employing the remainder in clearing and culti-vating the land; it would be to be regretted if such a necessity should arise, but even in that case I should not be induced to depart from the general rule which I have laid down by establishing emigrants as proprietors on land of their own, before they are able to support themselves without assistance.

(D.)-No. 5.

EXTRACTS of a Despatch from the Secretary of State for the Colonies to the Lieutenantgovernor, dated Downing-street, 1 January 1833.

WHEN, therefore, I approved the settlement of poor emigrants, reported in some of your despatches of last year, and adverted to in your despatch, No. 24, of the 4th of May last, I proceeded on the supposition that the parties could not possibly have been provided for in any other way. I by no means proceeded on an assent to the doctrine suggested in your despatch of the 4th May, that as every industrious emigrant can in two years become an owner of land, it is better for the province that he should commence immediately on his own property.

I object to it as it affects the welfare of the colony, because, as I have stated, to the good of every society a supply of labour and a division of employment must be indispensable. For these reasons I have to desire that in future no one class of emigrants may be allowed to acquire lands on more favourable terms than another, but that all be required alike to make their purchases at sales where the lands shall be put up at a minimum price; and that those emigrants who may not be able to pay the price shall be left to work for themselves at wages until they can earn the means of buying in accordance with established regulations. The only events in which I could sanction an exception in favour of indigent emigrants would be the case of there being no other possible means of providing for their subsistence than by their settlement on land.

(D.)-No. 6.

COPY of Despatch from the Secretary of State for the Colonies.

(No. 17.)

Downing-street, 1 July 1833.

Sir, I HAVE the honour to acknowledge the receipt of your despatch, No. 54, of the 4th of December last, containing various applications for grants of land in consideration of military services performed in Upper Canada. I have no doubt of the merit of the individuals whose cases are thus brought under my notice, but considering the very important grounds on which the present system with respect to the disposal of the Crown lands has been adopted, I cannot sanction a departure from it in order to comply with the requests of the gentlemen whose memorials you have forwarded on the present occasion.

I have, &c.

(signed) E. G. Stanley.

ADDRESS to his Excellency the Lieutenant-governor for Despatches and Communications relating to Settlement of the Province.

To his Excellency Sir John Colborne, &c. &c.

May it please your Excellency,

WE His Majesty's dutiful and loyal subjects, the commons of Upper Canada in provincial Parliament assembled, request that your Excellency will be pleased to lay before this House, further information. with as little delay as possible, all despatches or other communications from the executive government of this province to His Majesty's Government since the first settlement of the province, as also from the King's Government to the government of this province, relating to the granting or sale of lands to any person or persons whatever, together with all orders in council relating to the same subject that are not contained in the documents accompanying the message of your Excellency to this House relative to the granting and sale of lands.

Extract of Despatch.

34

Address to his Excellency for ANSWER of his Excellency the Lieutenant-governor to Address for further Information Regulations of the relative to the granting of Lands, &c.

Gentlemen,

I wILL transmit to His Majesty's Secretary of State for the Colonies this Address of the Answer. House of Assembly, and I can see no objection to the information requested being forwarded to the House, with the permission of His Majesty's Government.

ADDRESS to His Majesty on the subject of U. E. Loyalist Rights.

To the King's Most Excellent Majesty.

Most Gracious Sovereign.

WE, your Majesty's faithful subjects, the commons of Upper Canada in provincial Address to His parliament assembled, beg leave humbly to represent to your Majesty, that a vast number Majesty. of the most faithful and loyal subjects of His Majesty King George 3, Your Majesty's late father of glorious memory, residing in his colonies, now the United States of America, at the commencement of the American revolution, did unhesitatingly sacrifice, not only their possessions and worldly effects, but also the peace and comfort of themselves and their families, by voluntarily joining the royal standard of His Majesty, and on various occasions during the sanguinary struggle displayed the most uncompromising zeal and fidelity to His Majesty's cause, person and government; fought and bled; and many lost their lives, while almost all spent their best days of vigour and strength; suffered more or less fatigue, privations, and hardships; for which very conspicuous and meritorious conduct His Majesty was most graciously pleased, by his proclamations and instructions, to signify his royal will and pleasure that the first loyalists who had thus distinguished themselves, and who should become resident in the province on or before the year 1798, and their sons and daughters when of age or married, should receive a bounty of lands in any of the townships which they might desire, in proportion to their several grades, viz :--- a private, 300 acres; a captain, 3,000 acres; the son or daughter of a U. E. loyalist, 200 acres; to be granted and obtained "free from any expense whatever;" and upon no other condition than that the head of the family should cultivate or improve some part of his own grant, or possess and reside upon some other lands in the province; and it was expressly declared as being intended, in the first place, as a recompense and reward for their valuable services, losses and sufferings, and in the next place, as a mark of His Majesty's royal munificence and favour; and further, it was ordered, that "a course should be taken for preserving a registry of the names of all persons falling under the description aforementioned, to the end that their posterity might be discriminated from future settlers in the parish registers and rolls of the militia of their respective districts and other public remembrances of the province, as proper objects, by their persevering in the fidelity and conduct so honourable to their ancestors, for distinguished benefits and privileges, in consequence of which they have been heretofore denominated and known by the title of U. E. loyalists;—That these grants, or rights of land, were always considered and understood in the shape of a debt due by the government to the several individuals claiming, or in other words, as a reward for meritorious services performed, and for which they considered they held the pledge and faith of government;—That although an order in council was made in this province in the very 1707 that all claims by the abovernment council was made in this province, in the year 1797, that all claims by the above-mentioned persons for military lands must be made previous to the end of that year, yet the said orders were afterwards rescinded in the year 1806; and it was then ordered (of which public notice was given) that military claimants themselves were again admitted to make application, and upon proving their claim, to receive all their military land as if they had applied previous to the said orders in council, in the year 1797; after which time, the said description of persons continued to receive grants of land according to the gracious intentions of His Majesty, free from any expense or charge whatever, and with very little interruption or impediment, until the 20th of October in the year 1818, when the following order was made and acted upon by the executive government of this province.—" It is ordered, that no grant of land will issue in future to persons of any description, until a satisfactory certificate is filed in the surveyor-general's office, that a habitable house is erected on some part of the land to be granted, and sufficient clearing thereon, under fence, in the proportion of five acres for every 100." We would here beg leave to remark that neither your faithful commons nor the country at large are informed whether these restrictions were imposed with the approbation or direction of His Majesty's Government, or whether the whole matter originated with the executive government of this province, as the lieutenant-governor, in answer to an address of this house of the 16th of January last, almost unanimously adopted, declined affording us that information until he received, of your Majesty's Government, permission so to do .- That, from that time to the present, various restrictions and requirements have been imposed, and many obstacles thrown in the way of obtaining lands, by the Government, varying, it is true, from time to time, but in the opinion of your faithful commons and the country, altogether unjust, objectionable and injudicious; and the present restrictions, obstacles and impositions, the most so of any heretofore adopted by the government- viz: two years' actual residence on the grant in 269. addition E 4

No. 1. Land Granting Department.

No. 1. Regulations of the Land Granting Department.

Address to His Majesty on the subject of U.E. Rights.

addition to the other duties; and furthermore, we feel it to be our duty to state to your Majesty, that for the last four or five months scarcely any locations have been allowed to be made even on these conditions, and then not without extreme difficulty, inconvenience and delay. Although applications have been frequently made for permission to locate during that time on unquestionable claims, yet, when allowed, they were not permitted to have lands in situations which were anywise favourable, the government, by their late orders, only allowing those grants to be made in a few of the townships surveyed, most of which are unfavourably situated, the good lands being already taken up in other townships, and the remainder of little or no value, and only to a certain extent, even in those town-ships, while they are excluded altogether from other surveyed townships more favourably We beg leave to submit that those restrictions and obtacles, and particularly situated. the last mentioned, made by the executive government of this province to the free grants of your royal father, are considered and viewed as a breach of faith and pledge on the part of the government, and a violation of the just rights of the individuals concerned, and, if persisted in, when thus submitted and fully explained, cannot but have a tendency to shake the confidence of your Majesty's subjects in the justice and wisdom of your Majesty's councils and government, and that, in the opinion of your faithful commons and subjects generally, these unjust restrictions, impositions, obstacles and proceedings by the government, have tended, and in fact are the sole causes of reducing the value of those grants in the hands of the original owners very materially, inasmuch as many of those entitled, being desirous of settling themselves in the neighbourhood of their fathers and friends, and not being able to locate their rights in such neighbourhood, or adjacent thereto, have purchased and become possessed of other lands on which they have settled and improved; and which they are not willing to leave to avail themselves of a location at a distance from their friends, and in back and refuse townships: they consequently part with their rights, in many cases, for a trifle, and far below what they would be able to realise under similar circumstances, were all restrictions and obstacles removed at once, as they undoubtedly should be, and locations permitted to be made on the same terms as previous to the year 1818, in which case opportunity would not be afforded for persons having money who desire to avail themselves of large quantities of those rights being for sale at low prices, and who, to answer the letter of the various requirements by the orders in council, procure the performance of the settlements and clearings as cheaply as possible; not with a view of making actual and permanent settlements, but merely to comply with those conditions and afterwards hold them at high prices-a hindrance to the prosperity of the country-whereas if these grants were permitted to be obtained with the same facility, and in the same way and manner as previous to the year 1818, the original holders would either locate themselves or demand a price corresponding with other lands in general; and if thus sold for valuable consideration, they would, in general, be bought for immediate cultivation and use, and consequently would be permanently improved, as there would be no inducement to speculators to purchase those lands in preference to any others, as they would bear a corresponding price. We would also beg leave to represent that there are also in this province other classes of persons who have His Majesty's pledge for a grant of a portion of lands, whose meritorious conduct and valuable services entitle them to the favourable consideration of your Majesty, viz. : those volunteers who comprised the flank companies of militia in this province in the year 1812, and those who served in the incor-porated militia or provincial corps during the late war between the King's Government and the United States of America, which description of persons equally suffer by the said regulations, according to the quantity of land to which they are entitled—they, in general, having become possessed of lands in like manner as above mentioned.

All which is respectfully submitted for the gracious consideration of your Majesty, trusting and requesting that your Majesty will take such steps as you in your wisdom may deem expedient, in order that speedy and ample justice may be done in the premises, and that the just claims and rights of persons of the foregoing description may be duly respected by all persons acting under your Majesty's authority.

Arch. M'Lean, Speaker.

Commons House of Assembly, 4th day of March 1834.

- No. 2. -

RETURN OF THE SECRETARY AND REGISTRAR.

RETURN of PATENTS for GRANTS of LAND that have passed the Great Seal of the Province, between the 1st April and 1st August 1836, stating the Names of the Grantees, the Dates of Orders in Council, the Dates of the Patents, the Extent and Situation of the respective Grants, and the Services for which each Person received his Grant, as taken from the Records in the Office of the Secretary and Registrar of the Province.

	NAME	Date of the Order in	Date of		EXTENT A	ND SIT	UATION OF GI	RANT.	REMARKS.
	GRANTEE.	Council.	Patent.	Lot.	Con.	Acres	Township.	County.	REMARKS.
	Asoph, John – – Althouse, Sarah –	10 Aug. 1632 11 July 1833	1836 : 6 April 8 April	w. <u>1</u> 4 12	4 10	100 200	Essa – – Brooke –	Simcoe - Kent	discharged soldier. daughter of an U. 1
	Anderson, James - Anderson, Robert -	28 Sep. 1832 27 Dec. 1835	12 April	N. 1 11 a tract	6	100 460	Gloucester - ouGrand River	Russell Haldima -	loyalist. discharged gunner. Indian land claimant.
	Adams, William S	1 July 1797	13 April	1 Part 2.	14	\$50	Sunnidale -	Since	to complete his complete ment as a serjeant, and a family lands.
	Aulin, Francis - Adams, George -	19 Jan. 1820 7 Mar. 1833	16 April	E. 13 W. 14	- North Mal- den-road.	600	Colchester -	Essex	discharged shipwright.
			18 April	-w.½*10, 11. ∫s. } 8			Huntley -	Carleton -	son of an U.E.
	Annable, Hiram - Anderson, Daniel -	18 May 1833 12 Mar. 1833	 21 April	15.4 0 (part 9 w.36	11 12 10	} 200 100	Goulburn - Belmont -	Northumberland	ditto.
	Assekinack, Jean B. Adams, Elizabeth - Adams, John -	27 Oct. 1852 11 Jan. 1834	20 May	1	11 2	200	Tay Pembroke -	Simcoe Lanark	Indian interpreter. D. U. E.
	Alguire, Daniel -	18 July 1834 3 Dec. 1835	24 May	1 ∫N. ↓ 12	0 0	h -	ditto	Simcoe	S. U. E. ditto.
	Abrams, Henry - Archer, William -	7 Aug. 1884 23 July 1882		LN. 1 37 26 W. 1 69	9 5 East Pe-		Nottawasaga – ditto – – Medonte –	Simcoe	ditto. discharged soldier.
	Anguish, Jacob -	18 Oct. 1796	-	N. 1 6	netan ^{ne} -rd. 3	_	Collingwood -	_	S. U. E.
	Alguire, David -	28 Oct. 1835		(N.] 19 (8.] 27	2 4	200 }	Nottawasaga -		ditto.
	Ansley, Hannah - Adams, Ezra Armitage, Mark -	16 May 1818 28 Sep. 1820 4 Oct. 1832		5 20	5 2 5	 	Collingwood - Nottawasaga - Verulam -	 Durham -	D. U. E. S. U. E.
	Anderson, William Abbott, George -	19 July 1820	_	N. 1 9 W. 1 24	5 1		Collingwood - Marmora -	Simcoe Hastings -	discharged soldier. militia. ditto.
•	Anderson, Andrew - Abrahams, Jonas - Anderson, T. B	4 May 1836 5 Sep. 1833 7 Dec. 1830	23 May 26 May	113 E. <u>]</u> 30 7	Talbot-road 7 Water-street	200 	Bayham – Verulam – Cornwall –	Middlesex - Northumberland Stormont -	S. U. E. ditto. Crown land sale, 10 <i>l</i> .
	Allan, James – – Armstrong, Thomas	28 Nov. 1835	30 May	E.] 19	10	100	Huntley -	Carleton -	Irish emigrant, locate by the Hon. P. Robinson.
	Arwison, Gustavus -	19 Jan. 1820	1 June	$\begin{cases} 28 \\ 22, 23, \end{cases}$	11. 4 11	 } 800	Ramsay - Moore	Lanark – – Kent – –	ditto. master of a Governmen
	Armstrong, Robert -	28 Nov. 1835	_	L24. w. 17	12	100	Ramsay _	Lanark	transport. located by Iton. P. Ro
	Adams, John -	6 Apr. 1836	S June	12, 13	Gore -	_	Malahide -	Middlesex -	binson. located by Colonel Talbot.
	Arnold, Christopher Amos, Thomas -	7 Dec. 1830 28 Nov. 1821	10 June	20 N. 1 3	Gaol-street -	1 100	Chatham - Mariposa -	Kent – – Durham –	Crown land sale, 6 l. regulations, 6 July 1804.
	Arthur, John Andrews, Richard -	20 Oct. 1852 12 May 1836		N. 1 13 N. 1 8	8 5	=	Innisfil Smith	Simcoe Northumberland	discharged soldier.
	Armstrong, James - Aurey, John	1 Nov. 1824 19 Jan. 1820	13 June	E. ½ 21 w. ½ 23	11 5	=	Pakenham - Esquesing -	Carleton - Halton	patent fee and survey paid. militia.
	Armstrong, Blyth - Allibone, George -	24 Oct. 1831 9 June 1836	14 June	$W.\frac{1}{2}$ 4 E. $\frac{1}{2}$ 9	9 8	=	Eldon Medonte -	Durham - Simcoe	discharged soldier. ditto.
	Anderson, George - Anderson, John -	2 Feb. 1819 6 Sep. 1832	15 June	6 ∫n.j 19	First-street 2'	1 100	Cornwall - Innisfil	Stormont -	regulations, 6 July 1804.
	Amiotte, Cuthbert -	28 Feb. 1835		\s. ⅓ 13 -s.∄•16, 17.	13 15	200	Tecumseth - Tiny	ditto	discharged serjeant. discharged artificer, Kingston dock-yard.
	Arthurs, John -	-26 Aug. 1834		{ 24 [w.∦25]	1 2	} 300	Adelaide -	Middlesex -	discharged scrjeant-major.
	Atkinson, W., assig- nee of John Berris- ford.	- 34th claim, commission- ers'report i n July 1835.	17 June	-w. <u>1</u> *4 and 5.	5	200	Mulmor -	Simcoe	regulations, 6 July 1804.
4	Armstrong, James - Ault, Nicholas -	30 June 1819 19 Jan. 1820	<u> </u>	25 E. 1 4	4 5	100	Esquesing - Madoc	Halton Hastings -	S. U. E. militia.
ંત	Ansley, Daniel – Askin, Charles –	7 Dec. 1830	20 June 23 June	5 26	S Bedford-st.	200 1	Enniskillen - Sandwich -	Kent – – Essex – –	militia serjeant. Crown land sale, 7 L 10s.
2	Anderson, Adam - Adams, Ezra	20 Oct. 1819 1 Oct. 1823	24 June 28 June	E. 1 12 29	9 4	100 200	Trafalgar - Esquesing -	Halton ditto	regulations, 6 July 1804. patent fee and survey paid (continued

NAME	Date of	Date of		EXTENT AN				
of GRANTEE	the Order in Council.	Patent.	Lot.	Con.	Acres.	Township.	County.	REMARKS.
Alian, John	19 Jan. 1820 13 June 1836	1886 : 16 July 19 July	11 5	11 1	100	Colchester – Toronto –	Essex York	militin. regulations, 6 July 1804.
Adamson, Peter - Archer, William - Airey, Richard - Abbatt, Francis - Askin, Madelaine -	31 Mar. 1886 7 July 1884 26 Nov. 1884 4 Feb. 1880 2 June 1886	20 July 23 July 28 July	4 10 3 1 34 - 10 and vater lots in front.	1 6 6 Dalhou- sie-street.	$ \frac{-200}{100} -sq. ft. 18, 543 $	ditto Dummer - Westminster - Nepenn - Amherstburgh	ditto Northumberland Middlesex - Carleton - Essex	ditto. discharged serjeant. school-land sale, 150/. clergy reserve sale, 37 /. 10s. regulations, 6 July 1302.
Mguire, Hannah - Pennett, Jesse - Pholgett, Orrix - Barritt, Calvin - Bowen, Henry W., heir-at-law of his father.	19 Dec. 1833 19 Jan. 1820 	6 April	9 31 8.4 9 8.4 3 8.4 3 8.4 12	10 Front - 1 3	200 30 100 —	Nottawasaga - Plympton - Pembroke - ditto Kingston -	Simcoe - Kent Lanark ditto Fiontenac -	D. U. E. militia. ditto. ditto. regulations prior to July 1796.
Bronse, George – Brooke, Dennison – Linck, John – – Brader, Dennis – Butler, Edward – Bushap, Ahner – Bushap, Ahner – Brown, John – – Brown, Elias C. – Buston, Arthur, as- signee of Michael Bileau.	18 July 1233 2 Oct. 1834 10 Aug. 1832 18 Aug. 1839 19 Jan. 1820 		$1 \\ 9 \\ Part 6 \\ E, \frac{1}{2} 19 \\ N, \frac{1}{2} 23 \\ N, \frac{1}{2} 13 \\ \frac{1}{4} \\ 13 \\ S, \frac{1}{2} 7 \\ r, \frac{1}{2} 25 \\ S, \frac{1}{2} 13 \\ S, \frac{1}{2} 13 \\ \frac{1}{2} 3 \\ \frac{1}{$	3 7 3 0 11 9 King-street 2 14 9	200 	Plympton - Collingwood - Albion Chinquacousy Gostield - Hungerford - Chatham - London - Tyendinaga - Dawa Plantagenet -	Kent Sincoe York ditto Essex Hastings - Kent Middlesex - Hastings - Kent Prescott -	S. U. E. discharged artificer. discharged soldier. regulations, 6 July 1804. militia. ditto. militia serjeant. regulations, 6 July 1804. Crown-land sale, 75 /. militia. ditto.
Birdsell, Benjamin A. Baby, Francis -	July 1834. 2 Oct. 1834 25 Feb. 1856	13 April	30 - Water lot-,79,80		200 18	Hungerford - Sandwich -	Hastings - Essex	S U. E. patent fee and survey paid.
Beam, James Blackley, James - Bartley, Anne -	19 Jan. 1820 21 Mar. 1836 18 Aug. 1834	19 April 22 April —	w. 1 17 w. 1 17 w. 1 17 12 3	2 10 4 12	100 	Enniskillen – Dummer – Belmont – Zorra – –	Kent Northumberland ditto	militia. discharged soldier. D. U. E.
Betteridge, William	27 Nov. 1834	25Apr.	6 Part 20 15	12 1 5	76 25 52	Biandford - ditto ditto	Oxford -	late a lieutenant 31st Regiment.
Barry, Thomas - Hoyce, David - Bradshaw, George - Bradshaw, George - Bratov, Cornelius - Barbow, Michael - Bowce, Theophilus - Babcock, William - Babcock, William - Brackenridge, Robert Barton, Mallory - Backhanan, Eliz, - Borne, William - Ball, Belnap - Ball, Agnes - Barrit, Joseph - Berlinger, Rachel -	27 May 1853 19 Jan, 1820 1 May 1834 29 Oct, 1835 19 Jan, 1820 19 Mar, 1836 2 Oct, 1834 28 Feb, 1835 3 Nov, 1852 2 Oct, 1834 3 Dec, 1835 29 Sep, 1834 27 Nov, 1834 19 Jan, 1830 27 Jane 1853	29 April 13 May 24 May 	$\begin{array}{c} 19\\ \text{L}, \frac{1}{2}, \frac{3}{8}\\ 1\\ 6\\ \text{W}, \frac{1}{2}, \frac{3}{9}\\ \text{S}, \frac{1}{2}, 9\\ \text{S}, \frac{1}{2}, 9\\ 14\\ 14\\ 23\\ 25\\ 0\\ \text{L}, \frac{1}{2}, 13\\ 25\\ 0\\ \text{W}, \frac{1}{2}, 13\\ -8, \frac{1}{2}, 26, \\ 27. \end{array}$	11 8 2 8 9 7 4 8 2 4 1 7 5 6 5 12 5	32 200 100 200 100 200	Vespra - Plympton - Plympton - Sarnia ditto Madoc Ops Collingwood - ditto Warwick - Nottawasaga - Dalhousie - Enniskillen - ditto Paniskillen - ditto Plympton -	Simcoe - Kent ditto ditto Hastings - Durham - Kent Simcoe ditto Kent Kent Kent Lanark - ditto	discharged serjeant. militia. S. U. E. ditto. militia. discharged soldier S. U. E. ditto. ditto. ditto. discharged artificer. D. U. E. military emigrant. S. U. E. D. U. E. militia. D. U. E. ditto.
Bingham, Ann M Babcock, John -	28 Oct. 1835 28 Feb. 1835	=	18 7 10	10 4 Front -		Enniskillen - Collingwood -	ditto Simcoc	ditto. S. U. E.
Bartlett, Catherine - Balliss, Daniel - Barger, Andrew - Brown, Heman - Brown, Ruth - Brouse, Nicholas -	6 Dec. 1332 19 Jan. 1820 	25 May{ 	F. 1 11 N. 1 0 E. 1 13 S. 1 0 5 33 5 & 6 Part 4	10 10 2 7 2 2 4 10	200 100 	Plympton - Nottawasaga - Plympton - Nottawasaga - ditto ditto Tilbury (East)	Kent	D. U E. militia. ditto. ditto. S. U. E. D. U. E. S. U. E.
Babcock, Sarah -	4 Sep. 1835	_ l _ {	Part 6 19		 200	Westmeath -	Lanark	D. U. E
Bourque, Jacques - Ewice, Jacob Boyd, Andrew - Bostwick, Gideon - Brenner, John - Bowan, Thomas - Bell, Daniel F. Booth, Harriett - Booth, Charles A	7 Dec. 1830 19 Jan. 1820 — 19 Mar. 1836 11 Feb. 1836 27 Nov.1334 4 July 1833	26 May	N. pt. 18 22 F. <u>1</u> 32 S. <u>1</u> 24 S. <u>1</u> 24 S. <u>1</u> 72 E. <u>1</u> 7 1 8 9	Front - G 3 11 East 8 G 1 1		Moore Eramosa - Harwich - Moore Medonte - ditto Collingwood - Nottawasaga - ditto	Kent Halton Kent ditto Sinncoe ditto ditto ditto ditto	Crown-land sale, 25 <i>l</i> , militia. ditto. ditto. discharged soldier. ditto. S. U. E. D. U. E. S. U. E. S. U. E.

NAME	Date of	Date of	 !	EXTENT A				
of GRANTEE.	the Order in Council,	Patent.	Lut.	Cun.	Acres.	Township.	County.	REMARKS.
Barnhart, Charles Bell, Magdalen – Buck, George – Baxter, Melinda –	28 Feb. 1835 4 Dec. 1834 20 Oct. 1832 28 Oct. 1835		8 21 21 21 8. <u>1</u> 26, 27	6 3 4 12	200	Enniskillen - ditto Collingwood Sombra -	Kent ditto Sinicoe - Kent	S. U. E. D. U. E. discharged artificer. D. U. E.
Bowden, James - Butcher, Joseph - Booth, William - Bell, Margaret - Bogert, David D.	7 July 1831 21 June 1832 6 Oct. 1831 5 Feb. 1835 15 Dec. 1832		s. <u>1</u> 80 8 5. <u>1</u> 14 5 36, 37	West - 12 10 5 - East Bal- doon-street.	100 200 100 200 —	Tiny Medonte - Innisfil - Sombra - Dover	Sincoe ditto ditto Kent ditto	discharged soldier. discharged serjeant. discharged soldier. D. U. E. S. U. E.
Belknapp, Eleanor Bink, Joseph - Beauport, Constant. Ball, Edward C Babcock, Belnap - Bowman, Geo. A. Bowman, Abraham Bowman, Jacob - Bowman, Philip - Boice, Zachariah - Boice, Nicholas - Bristnahan (1), Th.	30 Dec. 1819 19 Jan. 1820 27 Nov. 1834 8 Dec. 1835 7 Dec. 1825 8 Dec. 1825 4 Sept. 1834 28 Nov. 1835	27 May	2520284555555448 	4 6 5 8 5 8 10 6 6 4 1 10	100 200 1 200 1 1 1 100	Caledon - Collingwood Chatham - Collingwood Enniskillen - Nottawasaga ditto - ditto - Euniskillen - ditto - Huntley -	York Sincoe - Kent Sincoe - Kent Sincoe - ditto ditto ditto Kent ditto Carleton -	D. U. E. militia. ditto. S. U. E. ditto. ditto. ditto. ditto. ditto. ditto. ditto. ditto. ditto. - located by Hon. P. Robinson.
Bristnahan (2), Th. Boyle, Thomas - Barton, Joseph - Brundage, Joseph Barnhart, Samuel Bradshaw, James - Buckley, Timothy		 30 May 	w. 121 { 124 { 255 s. 147 x. 147 w. 147 w. 114 E. 114 E. 112	9 10 11 11 7 2 6		ditto ditto Nottawasaga ditto Belmont - ditto Ramsay -	ditto ditto Sincee - ditto Northumberland ditto Lanark -	ditto. ditto. militia. ditto. ditto. ditto. located by Hon. P.
Buckley, James - Barry, John Bensou, John - Berkley, Gaspar - Betteridge, Ilev. W.	 19.Jan.1820 27 Nov. 1834	 31 <u>M</u> ay	52 town lots.		1 1 2	Goulburn - ditto Ramsay - Nottawasaga Woodstock -	Carleton - ditto Lanark - Sincoe - Oxford -	Robinson. ditto. ditto. ditto. militia. - as an endowment to the rectory of Woodstock.
Buckley, Timothy Bradshaw, James - Banks, Daniel - Bulliss, Richard - Beatty, James -	28 Nov. 1885 4 Oct. 1832 7 Dec. 1830 19 Jan. 1820 7 Dec. 1830	1 June 3 June	w. ½ 2 E. ½ 7 w. ½ 7 s. ½ 31 4 town		100 — — 4	Goulburn - Verulam - Oro Nottawasaga Sandwich -	Curleton - Durham - Simcoe - ditto Essex	located by Hon. P. Robinson. discharged soldier. Crown land sale, 52. militia. Crown land sale, 411. 4s. 6d.
Blott, James - Burnham, Oliver - Browning, Thomas	-		lots. 1 & 2 Part 19 4 town lots.	4 3 	205 37 10	Dunn Cayuga - Brantford -	Haldimand - ditto Wentworth -	ditto - ditto 1991. 0s. 3d. ditto - ditto 27 l. 15 s. ditto - ditto 40 l.
Bolton, Mercy -	21 Feb. 1821	-	s. 3* 17 & 18	11	200	Sombra -	Kent	D. U. E.
Barnes, Benjamin Burke, Edmund -	23 Dec. 1825 2 June 1836	8 June 10 June	{ N. 122 121 W. 110	$\left[\begin{array}{c}13\\4\\6\end{array}\right]$	150 100	Cavan Marmora -	Durham - Hastings -	reg ¹¹⁴ 5 January 1819. located by Hon. I [*] .
Belyea, James -	7 Dec. 1830	11 June	15	Ontario-st.	sq. lks. 615,090	Bronte -	Halton –	Robinson. Crown land sale, 81. 54.
Baker, William -	21 May 1834	-	$\begin{bmatrix} 33 \\ 20 \end{bmatrix}$	North Malden-rd. 10	200	Colchester -	Essex	discharged artificer.
Bowbeer, Benjamin Bolster, John -	16 July 1816 12 May 1836	13 June	9	8 4	60 100	Warwick - Smith	Kent Northumberland	regns 6 July 1804. located by Hon. P.
Bell, John Bunton, Conway - Baker, Christr Bogert, Gilbert C. Barry, John Butter, John -	9 June 1836 28 June 1832 19 Feb. 1818 15 Dec. 1832 5 May 1836 9 June 1836	 14 June	8 E. 1 5 E. 1 11 7 W. 1 3 18 Broken	7 5 2 11 4	200 100 200 100 200	Medonte – ditto – – Monaghan – Harvey – Huntly – Tosorontio –	Simcoe – ditto – – Northumberland ditto – – Carleton – Sincoe –	Robinson. discharged serjeant. discharged soldier. ditto. S. U. E. discharged soldier. discharged serjeant.
Baldwin, Connel J. Bilow, Catherine -	25 Oct. 1828 3 Dec. 1835	- (- (13 & 14 10	} 18 13	138 200	Otonabee – Colchester –	Northumberland Essex	captain on half-pay. D. U. E.
Baker, Sarah - Babcock, John - Brazil, Patrick - Brimsmead, Richard Bailey, John - Bannon, John - Byrnes, James - Burney, George - Bray, William -	28 Nov. 1826 3 April 1834 6 Mar. 1822 9 June 1836 8 June 1832 25 July 1832 15 May 1832 10 Aug. 1832	15 June	s. 1*23 & 24 11 Part 24 E. 1 5 6 W. 117 s. 16 E. 128 W. 14	8 7 11 12 10 7 4 6	100 200 100	Sombra - Moore Tecumseth - Medonte - ditto Belmont - Eldon Dunmer - Adelaide -	Kent ditto ditto ditto Northumberland Durham - Northumberland Middlesex - ditto	ditto. S. U. E. reg ¹¹⁸ 1 January 1820. discharged soldier: discharged soldier. discharged soldier. ditto. ditto.
Batterham, Wm 260.	18 July 1834	-	Part 1	5 F 2	-	ditto		ditto. (continued)

NAME	Date of	Date of	ENTENT AND SITUATION OF GRANT.						
of GRANTEE.	the Order in Council.	Patent.	Lot.	Con.	Acres.	Township.	County.	REMARKS.	
Bulger, John – Brady, Joseph – Burke, Edward – Birdsall, Anthony Burgess, Henry –	23 July 1832 2 Aug. 1832 18 Aug. 1819 19 May 1836	1836: 15June 	w. 1 10 E. 13 10 15 3	7 6 6 10 4	100 200	Adelaide - ditto ditto Otonabee - Smith	Middlesex - ditto ditto Northumberl. ditto	discharged soldier. ditto. discharged serjeant. reg ^m 5 January 1819. located by Hon. P.	
Brundage, Samuel Brady, Charles J.	13 June 1836	-	78 14	Talbot-road King-street		Howard - London -	Kent Middlesex -	Robinson. located by Col. Talbot. - patent fee and survey paid.	
Brennan, Michael Broffey, James - Body, Michael - Baker, Jeremiah - Brown, James - Blizzard, John -	6 Oct. 1831 6 Feb. 1830 23 July 1832 2 Aug. 1832 12 Jan. 1822		E. 137 W. 17 E. 17 W. 12 E. 117 W. 118	13 6 3 2 2 2 2		Smith Marmora - Adelaide - ditto ditto Otonabce -	Northumberl. Hastings - Middlesex - ditto ditto Northumberl.	discharged soldier. ditto. ditto. ditto. ditto. ditto. - patent fee and survey	
Bowlby, Daniel - Backus, Stephen - Burke, Michael -	13 June 1836 19 Jan. 1820 16 June 1836	17 June 18 June	42 s. 1 6 25	Talbot-road 12 King-street	200 100 1	Sonthwold - Howard - London -	Middlesex - Kent Middlesex -	paid. ditto. militia. patent fee and survey paid.	
Bell, John Breakenridge, F. A. Bullis, William -	14 Sept. 1825 7 Mar. 1833 19 Jan. 1820		(E. 1 5 (w. 1 25) 13 Part 4	12 14 3 12	200	Dawn Sarnia Fitzroy -	Kent ditto Carleton -	S. U. E. ditto. militia.	
Burton, William - Benn, Florence - Boyce, Jane -	19 Aug. 1833 18 May 1833	=	E. 1 6 30 21 (N. 1 10	5 5 8	200	ditto Plympton - Brooke -	ditto Kent ditto	ditto. S. U. E. D. U. E.	
Burley, William - Bull, Thomas -	26 Sept. 1831 14 Sept. 1825	-	לאי. ג 2 {w. ג 23 נ ג 20		150	Pakenham - Nassagiweya	Carleton - Halton -	discharged serjeant. reg ^m 6 July 1804.	
Baker, John Blain, William - Black, William - Brown, Margaret - Bezer, Augustus - Birdsall, William Baycroft, George - Burgess, Daniel -	19 Jan. 1820 4 Feb. 1830 19 Jan. 1820 5 May 1831 6 Nov. 1834 18 June 1817 1 July 1830 20 June 1836	22.June	w. 5 7 N. 5 2 S. 5 2 24 23 10	6 5 3 4 4 9 4	100 50 100 200 	Fitzroy - Toronto - Nottawasaga Amaranth - Collingwood Toronto - Tecumseth - Smith -	Carleton - York Simcoe - ditto ditto York Simcoe - Northumberl.	militia. clergy reserve sale, 50 L militia. D. U. E. discharged artificers. patent fee and survey paid. discharged gunner. located by Hon. P.	
Brown, Jonas Byrnes, John Blakely, Sophia Blakely, John Blakely, Samuel Bell, Wm. C. Bell, John Bannister, David Babcock, James	13 June 1833 23 July 1832 30 May 1834 		w. 1 18 57 & 58 24 21 20 85 16 5. 1 76 (Part 19	10 2 12 12 12 12 West - 12 East - 4	200 	Vespra – Medonte – Enniskillen – ditto – – ditto – Tiny – Harvey – Tay – Adelaide –	Simcoe - ditto Kent ditto ditto Simcoe - Northumberl. Simcoe - Middlesex -	Robinson. discharged soldier. discharged serjeant. D. U. E. ditto. discharged artificer. militia serjeant. discharged soldier. S. U. E.	
Bussell, John -	8 Sept. 1819		6 1 22	9	-	Trafalgar -	Halton -	patent fee and survey paid. Reg ^m 6 July 1804.	
Barreger, Henry - Buck, George -	19 Jan. 1820 13 June 1830	1	{		100	Hungerford - Otonabce -	Hastings - Northumberl.	Robinson.	
Barber, George A. Bull, Edward - Blake, Thomas -	29 Sept. 1819 4 Aug. 1831	9 29 June 30 June	19 (w. 119 (E. 12	35		Barrie Nassagiweya Caledon -	York		
Buckham, John - Baird, Andrew - Boyce, Lemuel - Burnham, Lyman Briggs, Nath. C Burnham, Avary - Burnfield, James - Baldwin, Josiah - Bradshaw, Jeptha Bellinger, Clarissa Coons, George Coons, Jacob Cliffin, Luther Clinansmith, Jaco Crowder, Paul Carpenter, Peter Chambers, Robert Chambers, Amos	19 Feb. 1817 2 Oct. 1834 18 June 183 16 June 183 24 Jan. 183 19 Jan. 182 4 Nov. 1815 28 Oct. 183 19 Jan. 182 30 May 183 7 Dec. 183 4 Feb. 1830	6 July 9 July 13 July 14 July 14 July 23 July 23 July 30 July 5	W. 1 33 2 A tract 14 4 4 5 5. 4 10 and 17 E. 12 W. 1 12 N. 1 2 N. 1 2 13	$ \begin{array}{c} 2 \\ 7 \\ - \\ - \\ - \\ - \\ - \\ - \\ - \\ - \\ - \\ -$	$ \begin{array}{c} \\ \\ \\ $	Torbolton - Elizabeth Tow St. Vincent - Canborough ditto - ditto - Medonte - Chatham - Dawn - Sombra - Plympton - ditto - Pembroke - Brooke - Harvey - Cornwall - Enniskillen - ditto -	Simcoe Haldimand - ditto Simcoe - Kent ditto ditto ditto Lanark - Kent Northumberl Stormont -	S. U. E. Indian land claimant. ditto. discharged serjeant. militia. S. U. E. D. U. E. militia. ditto. ditto. ditto. militia serjeant. S. U. E. Crown land sale, 10 <i>l</i> . S. U. E. ditto.	
Cronk, John, heir at-law of Jacol Cronk.		-	12	5		Cramahe -	Northumberl	. rcg [™] prior to July 1796.	

NAME	Date of the Order in	Date of		EXTENT AI	ND SITU	JATION OF GR	ANT.	REMARKS.
GRANTEE.	Council.	Patent.	Lot.	Con.	Acres.	Township.	County.	······································
Caverly, Joseph R. Calton, Richard -	29 Sep. 1824 7 Dec. 1830	1836: 6 April 7 April	34 81 22 22	10 Dalhousie-st. 1	200 3	Hungerford - Brantford -	U	S. U. E. Crown land sale, 161.7s. 6d.
Caldwell, William	19 Jan. 1820	7 April {	E. 1 23 24.26.27.	1 .	500	Mulmur -	Simcoe -	militia (captain).
Carscallen, John E. Clements, Gustavus Caton, Thomas - Caldwell, John M.		8 April 13 April	13 . w. $\frac{1}{2}$ 14 s. $\frac{1}{3}$ 31 Parts 21, 22	4 5 11 1	200 100 	Enniskillen – Gloucester – Hungerford – Marlborough	Kent Russell - Hastings - Grenville -	S. U. E. discharged soldier. militia. - In compensation for 150 acres covered with water granted to his de- ceased brother.
Coleman, Thomas, assignee of E. F. Soles.	71st claim, commission- ers' report in July 1832.	-	35	Pinnacle-st.	ł	Belleville –	Hastings -	Patent fee and survey paid reg ^{n.} 6 July 1804.
Collins, Margaret -	28 Feb. 1835	18April	Brok. 1 Parts 5 & 6.	8] } 4]	200	Sandwich -	Essex	S. U. E.
Cromwell, James - Cartier, Claude - Conway, Francis - Crumb, Benjamin Cole, Isaac	19 Jan. 1820 5 Sep. 1833 18 Aug. 1819 6 Sep. 1832 19 Jan. 1820	19 April — 9 May 17 May	5 4 0. 5 4 0. 9 5. 4 0 9 17 5. 4 1	11 5 10 3 1 1 1	$ \begin{array}{r} 100 \\ 200 \\ 100 \\ 200 \\ 200 \\ 200 \end{array} $	Howard – Moore – – W.Gwillimbury Warwick – Harvey – Sarnia – –	Kent Northumberl ^d	militia. discharged serjeant. to have patent free. S. U. E. militin serjeant. S. U. E
Cameron, Allan – Clark, Ann – – Caughel, John – Calvert, Margaret Chambers, Robert Campbell, Alex. –	21 Feb. 1832 5 Nov. 1828 3 April 1834 4 July 1833 19 Jan. 1820	·	$ \begin{array}{c} \mathbf{w. \frac{1}{2}2} \\ 19 \\ 26 \\ \mathbf{w. \frac{1}{2}28} \\ \frac{1}{6} \end{array} $		100	Enniskillen - Sarnia ditto Enniskillen - Osgoode -	Kent ditto ditto ditto Russell -	S. U. E. D. U. E. S. U. E. D. U. E. militia. ditto.
Castleman, John T. Cook, Edward – Crowder, Andros – Campbell, John – Coleman, Thomas–	6 Dec. 1832 2 Oct. 1834		4 30 w. 4 5 x. 4 25 24 13 1, 2, 3, 4	10 11 4 12		Moore Hungerford - Collingwood Enniskillen - Dover	Kent Hastings - Sincoe - Kent ditto	ditto. ditto. S. U. E. ditto. Captain Canadian Light
Campbell, Cath Cook, Sally Cone, Mary Campbell, Eleanor Campbell, Lanor -	6 Sep. 1832 24 Nov. 1832 28 April 1815 2 Oct. 1834 6 Sep. 1832		27 20 18 13 29	4 5 4 13 4	200	Marlborough Madoc ditto Enniskillen - Marlborough	Grenville - Hastings - ditto Kent Grenville -	Dragoons. D. U. E. S. U. E. D. U. E. ditto. ditto.
Clow, Jane Collings, Thomas - Collins, Thomas - Cozens, Nelson - Cozens, Matilda - Cozens, Emily - Cozens, Isaac B Cozens, Isaac B Cozens, Win. Z Clench, Johnson - Casselman, Martin Casselman, Martin Casselman, Marg.	26 Dec. 1835 4 Sep. 1834 	25 May	4 Part 30 w. $\frac{1}{2}$ 26 3 12 28 9 13 14 25 3 14 25 3 19		200 100 200 	Westmeath - Ramsay - Gosfield - Cumberland - ditto ditto ditto - Warwick - Collingwood ditto Ross	Lanark - ditto Essex Russell - ditto ditto ditto ditto Simcoe - ditto Lanark -	ditto. military emigrant. S. U. E. ditto. D. U. E. ditto. S. U. E. ditto. ditto. ditto. ditto. ditto. D. U. E.
Carpenter, Cath Crouse, Oliver - Coll, William - Coll, James - Chisholm, David - Cook, Abraham - Clement, Geo. M. Clendennin, Wm. Cronkheit, Darius Comer, Henry - Carscallen, George	19 Jan. 1820 — 27 Dec. 1833 14 May 1830 27 June 1833 4 Sep. 1834 15 May 1833		$ \begin{bmatrix} E, \frac{1}{2} & 17 \\ W, \frac{1}{2} & 18 \\ E, \frac{1}{2} & 7 \\ S, \frac{1}{2} & 20 \\ W, \frac{1}{2} & 3 \\ 3 & \text{tracts} \\ \frac{2}{43} \\ 19 \\ 14 \\ 21 \end{bmatrix} $	13 13 1 8 3 - 8 11 5 5 12	200 100 200 100 244 200 	Plympton - Enniskillen - Sombra - ditto - Fitzroy - Brantford - Vespra - Nottawasaga Sombra - Harvey - Nottawasaga	Kent ditto ditto ditto Carleton - Wentworth - Simcoe - ditto Kent Northumberl ^d Simcoe -	ditto. militia. militia serjeant. militia. ditto. Indian land claimant. S. U. E. ditto. ditto. ditto. ditto. ditto.
Collins, John M Christie, Abijah Cronkheit, Anthon Casselman, Eleano Crowder, Nancy - Carson, Charles	10 Oct. 183 4 Sep. 1834 5 Feb. 1835 22 April 183 4 Aug. 1831		$\begin{cases} E, \frac{1}{2}, 13 \\ w, \frac{1}{2}, 18 \\ 22 \\ 18 \\ 7 \\ 21 \\ Part 36 \\ - 3 \\$	3 11 5 5 6 3 3 5	}	Enniskillen – ditto – – Sombra – ditto – – Belmont – Albion – –	ditto ditto ditto Northumberl ⁴ York	discharged soldier.
Christy, Isaac Clendennan, Cath. Cameron, Alex.	- 4 Feb. 1830 17 Mar. 1830 - 19 Jan. 1820	5 ·	$\begin{cases} s. \frac{1}{2} 33 \\ w. \frac{1}{2} \\ 18 & 19 \\ w. \frac{1}{2} 12 \end{cases}$	9 } 3	200 100	Enniskillen -	ditto Kent ditto	clergy res ^{re} sale, 75 <i>l</i> . D. U. E. militia.
Clarke, William · Cronkheit, Alfred Card, Loraine	1		{ 2 town lots. 18 7 & 8	· }	{sq.lks \.101,70 200	Woodstock -	Oxford -	free. S. U. E. D. U. E.
269.	1			F 3	I	1.2 		(continued

41

.

NAME	Date of	•		EXTENT A	SD SIT	UATION OF GR	ANT.	
of GRANTEE.	the Order in Council.	Date of Patent.	Lut.	Con.	Acres.	Township.	County.	REMARKS.
Carroll, Apalona -	 17 April 1832	1826 : 27 May {	16 10	$\begin{pmatrix} 1\\ 4 \end{pmatrix}$	400	Warwick -	Kent	(D. U. E. reg ¹⁴ , 22 (Dec. 1797.
Campbell, William Cronin, Michael -			s. 161 w. 118	1 10	100	Flos Huntley -	Simcoe - Carleton -	discharged soldier. located by Hon. P.
Church, Jonn M	19 Jan. 1820	30 May {	$\frac{1}{1}\frac{4}{6}$	\$ 9 }	100	Landsdown -	Leeds	Robinson. militia.
Canadian, Jean B. Cadet. Joseph –			w. <u>1</u> 31 118,	North Mal- den-road. 3		Colchester - Sandwich -	Essex ditto	ditto.
Corkery, Michael-	28 Nov. 1835	_	Part 119. w. 1 10			Ramsay -	Lanark -	located by Hon. P.
Collins, Daniel – Collins, Richard – Carnes, Jacob – Campbell, Malcolm		 31 May	E. 1 1 W. 1 1 W. 2 31 S. 1 6	12 11 5 1		Goulburn – ditto – – Nottawasaga Ekfrid – –	Carleton - ditto Sincoe - Middlesex -	Robinson. ditto. ditto. militia. reg ^{as} prior to July 1796.
Cusick, Annever - Collins, Cornelius -	28 Nov. 1835	-	E.] I	-5 1-3		Pakenham -	Carleton -	located by Hon. P. Robinson.
Connell, William - Cunningham, Roger Cole, Simon -	7 Dec. 1830	1 June	2 w. <u>1</u> 1 30	12 10 11 North Base- line.	160 100 200 101	Goulburn - ditto ditto Big Islands	ditto ditto ditto	ditto. ditto. ditto. Crown land sale, 771. Sr. Sc.
Cole, Zachariah - Carn, Jacob	_	- {	29) 31 Part 7	יר	100 102 50	} ditto - Oxford West	 Oxford -	Crown land sale, 1541.178.4d. Crown land sale, 431. 158.
Clark, George A			10 $\left\{ { m (1)} \right\}$	Wellington- street.	23,666		Wentworth -	Crown land sale, 101.5s.
Campbell, Maleolm Cook, Andrew – Collett, Bartine –	19 Jan. 1820		$\begin{array}{c} 8.123\\ 8&9\\ 8.135\end{array}$	6 2 6	100 - 59 - 100	Carradoc – Brantford – Nottawasaga	Middlesex - Wentworth - Sincoe -	Crown land sale, 621 10s. Crown land sale, 591.10s. militia.
Cain, John Carr, Thomas, heir at law of Andrew Carr.	45d claim, commission- crs' report in	_	s. 1 43 E. 1 13	12 7		ditto Otonabee -	ditto Northumberl ⁴	ditto. patent fee and survey paid.
Corkery, Patrick -	July 1835. 28 Nov. 1835	-	<u>н 1</u> 0	ដ		Ramsay -	Lanark –	located by Hon. P.
Canby, Benjamin -	7 Dec. 1830	3 June	Parts 1, 2, 3, 4,	Indian re- serve.	265	Canborough -	Haldimand -	Robinson. Crown land sale, 180 <i>l</i> . 18 s. 9 d.
Clarke, John – Condon, Richard –	19 Jan. 1820 12 May 1836	10 June 		1 6	100 	Sombra – Otonabée –	Kent	nilitia. located by Hon. P. Robinson.
Carthew, John – Cronk, Paul –	2 Aug. 1892 7 Dec. 1899	{11 June	17 w. 1/2 16 35	9 & 10 } 10 } North Base-	500 98	Medonte - Big Island -	Simcoe -	late Licut. Royal Navy. Crown land sale, 731. 10s.
Cole, Isaac Calder, David -	28 Sep. 1820 22 May 1832	=	7 Part 21,	line. 6 9	200 946	Darling - Brooke -	Lanark - Kent	S. U. E. late Licut. 59th regt.
Caverley, Nathaniel	16 June 1884	-	23. 30	South Mal- den-road.	200	Colchester -	Essex	discharged artificer.
Commings, Thomas Coward, Sannel - Cotter, Edward -	9 May 1836 9 June 1836 12 May 1836	13 June 	s. 1 14 E. 1 6 w. 1 10	4 6 6	100 	Eldon Medonte - Douro	Durham - Simcoe - Northumberl ⁴	discharged soldier. ditto. located by Hon. P.
Cackburn, Joseph- Carr, Jein	12 June 1832 3 Nov. 1831	-	64 10	1 11	200 100	Medonte – Eldon – –	Simcoe - Durham -	Robinson. discharged serjeant. discharged soldier.
Crowe. John B. –	7 Dec. 1830	14 June	w. 1 19 E. 1 22 20	$\begin{array}{c} 17 \\ 16 \end{array}$	357	Harvey -	Northumberi ^d	Crown land sale, 901.14s.9d.
Cudney, Daniel – Callighan, Thomas	19 Jan. 1820 12 May 1836		w. <u>1</u> 1	10 13 2	$\frac{100}{200}$	Nissouri – Marmora –	Oxford - Hastings -	militia. located by Hon. P. Robinson.
Curry, George – Cledesdale, William Cowley, George –		-	w. ↓ 5 N. ↓ 17 E. ↓ 15	5 5 2	100 	Nassagiweya Dummer - Nelson	Hulton – Northumberl ⁴ Hulton –	discharged soldier. discharged gunner. ditto.
Chisholm, Robert - Cavers, James -		{ 15June	32 4 27 w. 4 1	9 5} 7∫ 4	200 100	Essa Adelaide -	Simcoe - Middlesex -	discharged artificer. discharged soldier.
	2 Aug. 1832		E. 17 S. 11	4 5 8	=	ditto Lobo	ditto ditto	ditto. patent fee and survey
Coffey, Gilbert -	17 Nov. 1819	_	s. <u>1</u> 21	4		Tecumseth -	Simcoe -	paid; reg ¹¹ 1 Jan. 1820. patent fee and survey paid; reg ¹¹ 6 July 1804.
	23 June 1824 9 June 1836		E. ½ 1 N. ½ 9	6 6	=	Adjala Ennismore -	ditto Northumberl ^d	ditto. located by Hon. P. Robinson.
Cotter, William - Connors, Timothy Cruntmer, John - Carrigan, Hugh - Coates, Mary -	10 Aug. 1832		w. <u>4</u> 11 w. <u>4</u> 3 w. <u>5</u> 6 E. <u>5</u> 1 w. <u>5</u> 13	9 9 2 4 6		Belmont - Emily Adelaide - ditto Vespra	ditto Durham - Middlesex - ditto Simcoe -	ditte. ditto. dischurged soldier. ditto. soldier's widow.

NAME of	Date of			EXTENT AN				
	the Order in	Date of			.D SII	UATION OF GR	ANT.	REMARKS.
GRANTEE.	Council.	Patent.	Lot.	Con.	Acres.	Township.	County-	REMARKS.
Campbell, Patrick Clement, Martin - Conklin, Thomas - Carling, Isnac -	2 Aug. 1832 19 Jan. 1820 16 June 1836	1836: 17 June 18 June	3 E. <u>1</u> 16 W. <u>1</u> 28 17	i 1 2 York-street	200 100 	Adelaide - Hinchinbrooke Marmora - London -	Middlesex - Frontenac - Hastings - Middlesex -	discharged serjeant. militia. ditto. patent fee and survey paid.
Casselman, William Cameron, Alex	27 Nov. 1834 22 May 1832		29 ∫x.¦ 7	ן 1 3	200	Fenelon - Mara	Durbam – Simcoe –	S. U. E. ditto.
Campbell, Francis	5 May 1819		ls. 1 7	4 ° 5 2	I	Chinquacousy	York	ditto.
Cass, Joseph -	7 Dec. 1830		{E.]13 (w.]14	10		Plympton -	Kent	ditto.
Collard, Abraham Castle, Henry Jas. Culp, William – Cook, George –	27 June 1833 7 Dec 1830 19 Jan, 1820	20 June	25 39 w. <u>1</u> 29 Rear <u>1</u> 21 26, 27, 1	2 11 6 7 8	15 100 —	Marmora - Collingwood Garrafraxa - Beckwith -	Hastings - Simcoe - Halton - Lanark -	ditto. Crown land sale, 37. 18s. 9d nilitia. ditto.
a	1 Eab 1000		28, 20) 27, 20	ך 9	900	Mara	Sincoe -7	
Creighton, Ogden	4 Feb. 1835	-	26 Part23 x.120	11 J Gore -	238	- Between Be- verly&Puslinch	Halton -	late captain 81st regiment.
Condon, James -	13June1836		w. 1 25	12	100	Otonabee -	Northumberl.	located by Hon. P.
Carling, Thomas - Carpenter, Lewis - Chamberlain, Jas.	25 July 1833 27 Aug. 1833	=	26 E. <u>1</u> * 18 30	6 13 and 14 3	200	London - Plympton - ditto	Middlesex - Kent ditto	Robinson. located by Col. Talbot. S. U. E. ditto.
Cock, Robert -	7 Aug. 1834		∫ 10 (Part11	5	369	Seymour -	NorthumberL	licutenant, Royal Navy.
Crowder, Anthony Caldwell, Aaron - Cumeron, Angus -	10 Mar. 1834 27 Nov. 1834 17 Nov. 1830		43 16	3 10 11	200 150	Collingwood Nottawasaga Richmond -	Simcoe - ditto - Lenox and Addington.	S. U. E. discharged artificer. discharged serjeant.
Crow, Joseph -	27 June 1833		∫ 6 [s.}7	$\frac{13}{2}$	200	Sunnidale -	Simcoe -	discharged shipwright.
Campbell, Peter S. Cain, Hugh Clark, Robert -	19 Jan. 1820 8 Aug. 1833 12 July 1831	23 June 	E. 1 33 S 81	1 12 West -	100 200	Chinquacousy Sunnidale - Tiny	York Simcoe - ditto	militia. discharged serjeant. ditto.
Crichton, John - Connolly, John - Cooper, John - Cordingley, David	26 July 1820 16 June 1836 2 Feb. 1832 21 April 1819	24 June 25 June		$5 \\ 10 \\ 3 \\ 10$	50 100 —	Caledon - Emily Caledon - Trafulgar -	York Durham - York Halton -	free. discharged soldier. ditto. - patent fee and survey
Clookey, George - Crowe, John B	26 Oct. 1825 7 Dec. 1830	27 June	s. ¦ 6 23 (Part 11	8 10	175	Innisfil - Verulam -	Simcoe - Durham -	paid. Reg ^{ns} 6 July 1804. ditto. Crown land sale, 521. 105.
Cronk, John Cameron, Finlay -	19 Jan. 1820 21 April 1819	_	E. 10		100	Ilungerford - Toronto -	Hastings - York	militia. patent fee and survey
Carman, George Cook, Andrew Jurley, Hugh Cooper, George Conne, James Clement, Lewis J. Connor, Anne, Caughter of Thos. Lloyd, deceased.	2 Dec. 1830 20 June 1836 3 May 1832 21 Dec. 1825 4 Oct. 1832 4 Feb. 1830 - 64th claim, commission- ers report in	28 June 29 June 30 June 1 July 5 July	9 A tract Part 14 E. 1 26 W. 1 7 S. 1 16 1 20	2 - 4 8 6 1 2	200 102 100 — 50	Essa Brantford - Tyendinaga - Albion - Caledon - Innisfil - Hallowel -	Simcoe - Wentworth - Hastings - York ditto Sincoe - Prince Edward	paid. Regn ^{ss} 6 July 1804. S. U. E. Indian land claimant. discharged soldier. Regn ^{ss} 31 January 1824. discharged soldier. clergy reserve sale, 37 <i>l</i> . 10 <i>s</i> . military claimant.
ozens, Diunn - ornwell, Nathaniel Jonger, Willson - Cowell, William -	July 1834. 4 Sept. 1834 11 Mar. 1819 10 June 1797 2 June 1826		Part 29 w. 1 10 14 15	Front - 3 1 4	200 100 200 100	Cumberland Chinquacousy Hungerford - Saltfleet -	Russell - York Hastings - Wentworth -	D. U. E. putent fce and survey paid. ditto. patent fee & survey paid.
Carscallen, Eliz Cozens, Julia A Cozens, Margaret-	2 Jan. 1834 4 Sept. 1834 —	26 July	4 3 4	4 11 11	200	Collingwood Cumberland ditto	Simcoe - Russell - ditto	Regn ⁿ prior to July 1796. D. U. E. ditto. ditto.
Cozens, Alex. F Cozens, Christy A. Coll, Jesse Ularke, Hannah - Cook, Elias Jampbell, Archibald ronyn, Thomas - rafford, Phœbe - ass, Simeon -	3 Mar. 1836 18 Feb. 1836 19 Jan. 1820 4 Feb. 1830 28 Feb. 1833 11 Feb. 1836 24 April 1833 5 Feb. 1835 24 April 1833 19 Dec. 1833 5 May 1836		4 6 A 96 5 18 14 13 3 11 38 11	9 11 2 9 6 1 King-street 5 7 2 7 5 and 6	1 100 176 200	ditto ditto Sombra - Malden - Nottawasaga Marmora - London - Warwick - Cumberland Warwick - Nottawasaga Belmont -	ditto ditto ditto Essex Simcoe - Hastings - Middlesex - Russell - Kent Simcoe - Northumberl.	ditto. S. U. E. D. U. E. militia. D. U. E. S. U. E. ditto. patent fee and survey paid. D. U. E. sitto. S. U. E. D. U. E. - hospital assistant to
Campbell, Henry -	24 Nov. 1832	_	N. 1* 19	7	200	Colchester -	Essex	the forces. S. U. E.
Dewitt, Mary - Durham, James - Derham, William-	8 Aug. 1833 8 Sept. 1819 2 Aug. 1832	2 April 4 Ap il	and 20 s. 1 3 E. 1 32	7 10 3	100 	Flos Esquesing - Huntley -	Simcoe - Halton - Carleton -	pensioner's widow. patent fee and survey paid. discharged soldier.

269.

F 4

43 -

NAME	Date of			EXTENT AN	D SIT	UATION OF GR	ANT.	
of	the Order in	Date of Patent.			1	1	······	REMARKS.
GRANTEE.	Council	I alemi.	Lot.	Con.	Acres.	Township.	County.	
Doan, Timothy - Delaseras, Valentine Dafoe, Calvin - Davis, Thomas - Durkee, Elizabeth Daly, William - Duchesne, Thomas Dwyer, Ellen - Del Tourneaux, P.J. Dennis, William - Denyes, Peter -	10 Mar. 1834 4 April 1821 6 Dec. 1832 5 May 1819 19 Jan. 1820 4 Feb. 1836	11 April 12 April 13 April 21 April 29 April	E. 13 W. 15 W. 15 Part 147 N. 13 N. 29 A tract S. 214	7 2 4	200 100 200 	Mulmur - Huntley - Collingwood Warwick - Garrafraxa - Chinquacousy Sandwich - Dunnner - Tilloury East On Grand River Collingwood	Simcoe - Carleton - Simcoe - Kent Halton - York Essex - Northumberl. Kent Haldimand - Simcoe -	S. U. E. discharged serjeant. S. U. E. ditto. D. U. E. patent fee and survey paid. militia. soldier's widow. clergy reserve sale, 50 <i>l</i> . Indian land claimant. militia.
Digby, John C. –	7 Dec. 1830	7 May	Part of 24, 25, 26, 27, 28. Part of 25, 26,	3	191]	Brantford -	Wentworth -	Crown land sale, 235 L
Doan, Mahlon – Diamond, John – Dobbs, Robert – Decow, Abuer – Dafoe, Michael – Davis, John –	9 Oct. 1810 6 Oct. 1831 4 Feb. 1830 19 Jan. 1820 25 Jan. 1831 28 Oct. 1835	18 May 24 May 25 May	27, 28, 1 (w.] 26 29 16 w.] 31 14 27	5 5 5 5 5 5 5 5 7 5 7 5 7 7 5 7 7	200 100 200	Sarnia Moore Yonge Nottawasaga Madoc - Sombra -	Kent ditto Leeds Simcoe - Hustings - Kent	S. U. E. ditto. clergy reserve sale, 100 <i>l.</i> militia. S. U. E. ditto.
Dowdle, David - Doan, Michael - Dorchimer, John - Dell, Edward - Douthwaite, George Donaldson, David Dunlop, James - Dunlop, Samuel - Dunlop, Samuel - Davis, Catherine - Dopp, Henry - Decow, Abraham - Davey, Peter -	1 Dec. 1831 8 Jan. 1835 19 Jan. 1820 24 Mar. 1836	_	{ 3 Part 4 4 5. $\frac{1}{2}36$ N. $\frac{1}{2}23$ Part 1 13 E. $\frac{1}{2}19$ E. $\frac{1}{2}75$ S. $\frac{1}{2}355$ S. $\frac{1}{2}165$ W. $\frac{1}{3}1$	775 1187204 121478	100 200 100 	Albion Dover Nottawasaga Bayham - Albion Tiny - Nh. Sherbrooke Lanark - Smith - Nottawasaga Collingwood Belmont -	York Kent Simcoe - Middlesex - York Simcoe -	discharged soldier. discharged artificer. militia. located by Col. Talbot. patent fee and survey paid. ditto. military emigant. ditto. discharged soldier. militia. ditto. disto.
Damby, Thomas - Donoghue, Jeffrey Dooland, John - Duff, Marthn - Dulmage, Richard Dulmage, Garret -	ļ		1 13 E. 1 15 E. 1 15 E. 1 1 Part 32 E. 1 5	5 10 11 3 10	50 100 — —	Leeds Huntley - Ramsay - Amaranth - Ramsay - ditto	Leeds Carleton - Lanark - Simcoe - Lanark - ditto	free. located by Hon. P. Robinson. ditto. soldier's widow. located by Hon. P. Robinson.
Davidson, Andrew Dixon, Alexander Dafoe, Elizabeth - Davis, James S Dulyea, Mary - Dewitt, Abraham Dowman, Robert -	19 Jan. 1820 14 Nov. 1831 10 Mar. 1834 28 Oct. 1835 2 Jan. 1834 4 Feb. 1830 2 June 1836	3 June 6 June 10 June 	w. ½ 5 s. ½ 11 (x. ½ 9 (s. ½ 16 18 20 (1 (Part 4 35 x. ½ 1	$ \begin{array}{cccccccccccccccccccccccccccccccccccc$	200	Collingwood W-Gwillimbury Plympton - Mulmur - Richmond - Ernest Town Tyendinaga -	Sincoe - ditto Kent Sincoe - {Lenox and Addington.} ditto Hastings -	ditto. militia. militia serjeant. D. U. E. S. U. E. D. U. E. clergy reserve sale, 140 l. located by Hor. P.
Dugg, James - De la Motte, James Driscoll, Florence	23 May 1836 12 May 1836		s. <u>)</u> 14 6 E. <u>]</u> 17	11 Waterville-st 14		London – Perth – – Otonabee –	Middlesex - Lanark - Northumberl.	Robinson. located by Col. Talbot. patent fee and survey paid. located by Hon. P.
Devine, Anne – Davis, James – Daly, Thomas – Donegan, Patrick Davis, Isaac – Dunwoody, George, assignee of James Brunkerd.	23 May 1836 8 June 1832 1 Aug. 1833 10 Dec. 1832 25 Feb. 1819 - 8th claim, commission- ers' report in	— .	S. 12 5 N. 12 8 N. 12 25 E. 12 3 3	6 12 5 1 4 9	200 100 200	Eldon W-Gwillimbury Moore Tyendinaga - Chinquacousy Essa	Durham - Simcoe - Kent Hastings - York - Simcoe -	Robinson. soldier's widow. discharged soldier. S. U. E. discharged soldier. patent fee und survey paid. ditto.
Davidson, James - Daly, Rachel - Deen, Emily - Dillon, James - Doan, Ebenezer - Dailey, Owen -	July 1835. 29 April 1824 19 Dec. 1832 19 Jun. 1833 13 June 1836 4 Feb. 1830 9 June 1836	=	Part 16 3 22 w. 1 E. 1 15 w. 20	ର ର ସ ନ କ 7	100 200 	Smith Enniskillen - Plympton - Adelaide - Et Gwillimbury Smith	Northumberl. Kent ditto Middlesex - York Northumberl.	reg ¹⁸ 31 January 1824. D. U. E. ditto. discharged soldier. clergy reserve sale, 87 <i>l</i> . 10 <i>s.</i> - located by Hon. P. Robinson.
Dailey, Andrew - Downey, Henry, heir-at-law of Wil- liam Downey.	lers' report in	17June	E. <u>1</u> 20 E. <u>1</u> 18	78	-	ditto Albion	ditto York	ditto. patent fee and survey paid.
Dunn, Patrick - Drury, Edward - Dunn, John	July 1827. 23 July 1832 1 Sept. 1831 2 Aug. 1832		w. <u>1</u> 16 26 E. <u>1</u> 9	4 2 4		Vespra – ditto – – ditto – –	Simcoe – ditto – – ditto – –	discharged soldier. ditto. ditto.

NAME	Date of the Order in	Date of		EXTENT AT	REMARKS.			
GRANTEE.	Council.	Patent.	Lot.	Con.	Acres.	Township.	County.	
Dowsley, Charlotte Detlor, George - Drew, Esther - Durrant, Samuel - Dolson, James M. Douglas, John - Daly, William - Duncan, Robert - Deverell, George - Dillabough, John - Dunn, John -	7 Aug. 1828 27 Aug. 1833 27 Mar. 1829 20 June 1836 20 Oct. 1834 20 June 1836 26 Aug. 1834 2 Oct. 1834 7 Dec. 1830 19 Jan. 1820 23 July 1832	20 June	19 29 6 15 8 19 w. 1 18 1 w. 1 4 E. 18 18 1 W. 1 4 S. 1 4 V. 1 14	4 2 1 York⇒treet 8 Bathurst-st. 7 5 2 4 11 5	200 ~~~~~~~~~~~~~~~~~~~~~~~~~~~~~~~~	Medonte - Plympton - Flos London - Collingwood - London - Vespra Caledon -] Brantford - Mara Vespra	Simcoe Kent Simcoe Middlesex - Simcoe Middlesex - Simcoe York Wentworth - Simcoe ditto	D. U. E. S. U. E. D. U. E. putent fee and survey paid. discharged artificer. patent fee and survey paid. discharged soldier. discharged serjeant. Crown land sale, 108 l. militia. discharged soldier.
Dolan, Michael - Dixon, Alexander Douglass, William Douglass, Peter - Doyle, Thomas - Doyle, Peter - Dafoe, David - Dochstader, George	21 Jan. 1832 7 Dec. 1830 28 Jan. 1819 2 Oct. 1834 27 June 1836 30 May 1834 23 June 1836	30 June	21	11 Toronto-st. 3 6 10 11	200 100 200 112 113	Essa Credit Toronto - ditto Enniskillen - Dummer - Belmont - Canborough -	ditto ditto ditto Kent Northumberl. ditto Haldimand -	ditto. Crown land sale, 26 L patent fcc and survey paid. ditto. discharged artificer. discharged soldier. S. U. E. Indian land claimant.
Dochstader, Geo. H. Dempsey, John - Davis, Henry - Dustin, Paul - Durand, George -		5 July 23 July 28 July		$ \begin{array}{c} -2\\ 14\\ -3\\ \end{array} $	87) 100 	ditto Trafalgar - Enniskillen - Sombra - Sarnia	ditto Halton Kent ditto ditto	ditto. patent fee and survey paid. militia. militia (serjeant). Crown land sale, 10%.
Dixson, Mary E Daily, Olive - Dulmage, Elizabeth Edge, George - Eastman, Nadab, and Wm. M'Gloch- lon, executors of	28 Feb. 1835 - 104th claim, commission-		lot. 8 9 41 Part 27 4	3 5 10 Perth-street Harvey-st.	$ \begin{array}{r} 11,550 \\ 200 \\ \hline 10 \\ 1 1 \end{array} $	Nottawasaga ditto ditto Goulburn - Perth	Simcoe ditto ditto Carleton - Lanark -	D. U. E. ditto. ditto. free. patent fec and survey paid.
James Campbell. Elliot, John F Eaman, George - Eaman, Lawrence Elliott, James - Elsworth, Ephraim Eligh, David - Elsworth, Magdalen	July 1833. 31 July 1834 9 July 1817 28 Oct. 1835 18 Aug. 1819 31 Mar. 1835 19 Jan. 1820	25 May	2 24 28 13 26 15 w. 1 7 12	12 5 6 Church-st. King-street 4 7	150 200 	Moore ditto Plympton - Belleville - Loudon - Madoe Moore	1	Second lieutenant, R.M. S. U. E. ditto. regr= 6 July 1804. patent fee and survey paid. militia. D. U. E.
Edwards, John - Eligh, George - Emery, St. Luke - Everitt, James - Ellsmere, Joseph - Everitt, Daniel, as- signee of Gilbert Orser.	6 Dec. 1832 19 Jan. 1820 4 Feb. 1830 7 Dec. 1830 5 July 1832 - 56th claim, commission- ers' report,	30 May 1 June 3 June —	{Part 24 24 w. 1 30 1 8 15 w. 1 1 E. 17	10 ∫ 5 8 Gaol-street 4	$ \begin{array}{c} 100 \\ \overline{50} \\ 1 \\ 100 \\ 15 \end{array} $	Brock Nottawasaga Dover Chatham - Oro Kingston -	York Simcoe Kent ditto Simcoe Frontenac -	discharged soldier. militia. clergy reserve sale, 25 <i>l</i> . Crown land sale, 6 <i>l</i> . discharged soldier. military claimant.
Ellison, Catherine	1833. 25 July 1833	10 June	-Part17	14	200	Plympton -	Kent	D. U. E.
Eligh, David - Empey, Thomas - Evans, Charlotte - Evans, Joseph - Easton, Thomas - Eadie, Andrew - Foster, James - Froat, John - Fraser, Thomas - Floyd, Thomas - Field, Gilbert - Field, George -	6 Nov. 1834 19 Jan. 1820 3 Nov. 1831 23 July 1832 27 June 1836 7 July 1824 19 Jan. 1820 11 July 1833 2 April 1835 19 Jan. 1820 19 Aug. 1833 12 June 1822	28 June 2 April 5 April 7 April 9 April 11 April 14 April	23 E ½ 8 ¼ 3 A tract E ½ 9 41 9 10 S.½ 6 26	7 10, 11 & 12 1 6 9 14 Front - 8 8 7 2 6 7	100 200 100 50 97 100 200 100 200 100 200	Moore Mariposa - Amaranth - Medonte - Innisfil Brantford - Cavan Plympton - Euniskillen - Collingwood - Innisfil - Plympton - Mosa ditto	ditto Durham - Simcoe ditto ditto Wentworth - Durham - Kent ditto Simcoe ditto Kent Middlesex - ditto	S. U. E. militia. D. U. E. discharged soldier. ditto. Indian land claimant. reg ^{ass} 31 July 1824. militia. S. U. E. discharged artificer. militia. D. U. E. S. U. E. ditto.
Fay, Henry	7 Dec. 1830	28 April		-Dalhousie-	sq. lks. 20,000		Wentworth -	Crown land sale,231. 13s. 6d.
Fyanes, Joseph - Fairman, William Felker, Frederick	24 Oct. 1831 19 Jan. 1820 —	10 May 18 May 19 May	s. ½ 4 N. ½ 30 Part 4	14 9 - South Mid-	100	Brock Hungerford - Maidstone -	York Hastings - Essex	discharged soldier. militia, ditto.
Fralick, Robert - Fraser, Donald - Flaghler, Thomas Frederick, Daniel Field, Linus, heir- at-law of Nathan Field.	2 June 1819 7 Feb. 1833 19 Jan. 1820 7 June 1820 - Order, 71st claim, com- missioners' report, 1835.		17 N. <u>18</u> 6 37 2	dle-road. 11 13 12 Rear-street 6	200 100 200 7 ³ 200	Enniskillen – Tecumseth – Sombra – Belleville – South Gower	Kent Simcoe Kent Hastings - Grenville -	S. U. E. discharged soldier. militia (serjeant). patent fee and survey paid. reg ^{me} 9 July 1706.
260.	1.	t	I .	E .	ľ i	I	1	(continued)

G

269.

2

		1					· · · · · · ·	1
NAME	Date of the Order in	Date of		EXTENT A	ND SIT	UATION OF GI	RANT.	PENARVe
of GRANTEE.	Council.	Patent.	Lot.	- Con.	Acres.	Township.	County.	REMARKS.
Foster. Edward & Daniel B.	30 May 1835	1836 : 24 May	12	5	200	Walsingham	Norfolk -	to make up the defi- ciency in another lot.
Fitzgerald, John - Frats, Elizabeth - Firman, Ilenry -	17 Mar. 1836 17 Feb. 1825 19 Jan. 1820		$\begin{array}{c} N. \frac{1}{2} & 4 \\ & 6 \\ S. \frac{1}{2} & 6 \end{array}$	7 5 3	100 200 100	London - Warwick - Collingwood	Middlesex - Kent Simcoe	patent fee and survey paid. D. U. E. militia.
Ferguson, John II. Forshee, Hannah -	28 Oct. 1835 2 Oct. 1834	- {	N. 1 30 S. 1 30 22	12 13 5	$\left. \right\} 200$ 200	Sombra – Belmont –	Kent Northum-	S. U. E. D. U. E.
Field, James -	15 May 1835	-	w. 1. 21, 22.	4	-	Amaranth -	berland. -Simcoe -	S. U. E.
Fortier, John – Foster, Edward – Fraser, Simon – Fraser, Alexander Foley, Patrick –	26 Dec. 1834 19 Jan. 1820 4 Feb. 1830 28 Nov.1835		25 w. 1 7 w. 1 7 w. 1 7 s. 1 2 27	3 9 10 11 2	100 	Nottawasaga Plympton – Fitzroy – Plantagenet- Ramsay –	ditto Kent Carleton - Prescott - Lanark -	discharged artificer. militia. ditto. clergy reservesale, 31 L 5 s. located by Hon. P. Ro- binson.
Flynn, James - Foucher, Charles - Forrest, James -	31 July 1834 28 Nov. 1835		9 10 w. <u>1</u> 20	12 2 11	188 200 100	ditto – – llinchinbrooke lluntley –	ditto – – Frontenne – Carleton –	discharged artificer. located by Hon. P. Ro- binson.
Forrest, Timothy - Fraser, Hugh -	19 Jan. 1820	31 May	w. 1 21 part 5 & 6.	11 14	- 36	ditto Adelaide -	ditto Middlesex -	ditto. militia.
Frymire, Conrad - Fink, Christian - Fisher, Thomas - Falconer, James - Falvey, John -			E. 1 31 E. 1 26 part 23 7 E. 1 29	9 10 9 3 11	$ \begin{array}{r} 100 \\ 100 \\ \hline 200 \\ 100 \end{array} $	Nottawasaga Enuiskillen – Chatham – Melanethon – Otonabee –	Simcoe - Kent - ditto - Simcoe - Northum- hopken	ditto. ditto. patentfee and survey paid. S. U. E. located by Hon. P. Ro-
Fisher, Henrietta - Fullarton, John - Fogel, Israel - Fant, Stephen -	4 Sep. 1834 7 Dec. 1880 —	11June{ 13June	11 12 11 16 8	l Monk-street Davis-street 6 Talbot-road	200 1 128 sq. lks 25,000.	Belmont - Kempenfeldt ditto Cayuga - ditto	berland. ditto Simcoe - ditto Haldimand - ditto	hinson. D. U. E. Crown-land sale, 10% ditto. Crown-land sale, 10% 12s. Crown-land sale, 10%
Fox, James Fullerton, John - Fisher, Donald - Fitzgerald, Maurice	9 Jan. 1836 17 Mar.1836 12 May 1836	1111	E 1 8 E 1 7 15 S 1 7	11 9 1 8		Medonte – ditto – – MacNab – Emily – –	Simcoe - ditto Carleton - Durham -	discharged soldier. ditto. regulations, 6 July 1804. located by Hon. P. Ro- binson:
Fitzgerald, Charles Fenton, James - Farley, Patrick -	9 June 1836 9 May 1832 11 Aug. 1831	14 June 	E. } 4 part 27 E. } 22	6 3 4	90 100	Medonte – Caledon – Douro – –	Simcoe - York Northum- berland.	discharged soldier. ditto. ditto.
Ferguson, Hugh - Foley, Darby - Foster, George -	19 Jan. 1820 22 Mar.1825 9 June 1836		23 22	9 3 13	200	Essa Marmora - Emily	Simcoe - Hastings - Durham -	ditto. patentfee and survey paid. discharged serjeant.
Fortunato. Angelo	2 Oct. 1834	- {	+ 8 + 7	6 8	} 100	Marmora -	Hastings -	discharged soldier.
Franklin, John – Franklin, William Franklin, Henry –	19 Jan. 1820 	18 June 	W. 1 29 E. 1 1 E. 1 29	2 1 3	Ξ	ditto ditto ditto	ditto – – ditto – – ditto – –	militia. ditto. ditto.
Ferguson, Maria - Fraser, Henry -	11 Feb. 1836 9 Jan. 1822		E. 1 5 W. 1 6 3	5 4 9	} 200 	Vespra - Fitzroy -	Simcoe - Carleton -	D. U. E. volunteer during the
Fennel, Robert - French, Samuel - Foster, Thomas - Fletcher, Dickinson Fraser, James - Fraine, John -	20 June 1836 5 July 1832 12 Sep. 1833 7 Dec. 1830 3 July 1834 6 Sep. 1832	21 June	23 E. j 7 E. j 18 4 E. j 26 N. j 11	York-street 4 10 9 10 4	100 200 100	London - Medonte - Vespra - Toronto Gore Torra Dummer -	Middlesex - Simcoe - ditto York Oxford - - Northum-	first American War. patent fee and survey paid. discharged soldier. ditto. Crown-land sale, 1621.10s. discharged soldier. ditto.
Frey, Amelia - Ferguson, George - Flanagan, Putrick	11 Feb. 1836 23 Sep. 1831 2 Aug. 1832	23.June{	E. 1 13 E. 1 15 E. 1 14 10	5 6 6 3	200 200 100 55	Plympton - Oro - W ^t Gwillim-	berland. Kent – – Simcoe – ditto – –	D. U. E. discharged soldier. ditto.
Frankyan, Funct Ferguson, James - Fralick, Benjamin Fraser, William - Fletcher, Edward - Fitzgibbon, Thomas Ferguson, Daniel -	12 June 1832 19 Jan. 1820 4 Aug. 1831 2 June 1819 8 June 1832 11 Feb. 1836	27 June 29 June	E. 1 6 S. 1 1 E. 2 2 1 13	9 9 14 2 13 7	100 	hury. Medonte - Tecunseth - Oro Chinquacousy Oro Belmont -	ditto ditto ditto York Simcoe - - Northum- berland.	ditto. militia. discharged serjeant. patentfee and survey paid. discharged serjeant. S. U. E.
Farr, Barton - Fraser, William H. Fleury, Henry -	16 June 1836 7 May 1828 26 Dec. 1834		a tract 6 s. <u>1</u> * 18 & 19.	 9 15	584 200 —	Canborough - Collingwood Tiny	Haldimand - Sincoe - ditto	Indian land claimant. S. U. E. discharged serjeant.
Farr, Barton - Frier, Simon -	7 Dec. 1830 19 Jan. 1820	— ,	part 4 w. j 3 19	3 9 A	8 100 200	Cayuga – Elzevir – Raleigh –	Haldimand - Hastings -	Crown-land sale, 6 <i>1</i> . militia. D. U. E.
Foster, Elizabeth -	18 July 1834	20 9 ary 1	s. j 25	9	5 200		Kent	

46 .

$ \begin{array}{c} Grand, Anno, J. & 20c. 1834 \\ Grand, March M. 1828 \\ Goodbody, Richard M. 1828 \\ Grand, March M. 1928 \\ Gr$									
of BLATTER Detail To Construct Detail Let. Const. Asset Township Commy Construct Detail State Construction Types 183 Marker Marker Types 183 Marker Types 183 Marker Types 183	-		Date of		EXTENT AN	D SITU	ATION OF GR.	ANT.	D. D. Y. Y. W. Y. C
Talles, Daniel (D.Z., 1980) 30 July = 3 17 - 2				Lot.	Con.	Acres.	Township.	County.	REMARKS.
	Gunn, Charles - Grawbarger, Peter Gould, Catherine -	7 Dec. 1839 19 Jan. 1820 18 May 1833	30 July 4 Apr. 6 Apr. 7 Apr.	water lot 10 26 14	 11 7	3	Hamilton – Fitzroy – – Nottawasaga	Wentworth - Carleton - Simcoe	Crown land sale, 10 L militia (serjeant), D. U. E.
Graham, George, Henderson Introhenm, 1a Apr. w, 13 2 100 Torono Yok $=$ ditto. Giber, Jance - 10 Jen. 2800 18 Apr. w, 221 - - Mildleer -<	Goodbody, Richard	24 Nov.1824	10Apr.	2, 3, & and		205	Sandwich -	Essex	patent fee and survey pai .
	devizee of James	commission- ers' report	ا 15 Apr.			נ 100	Toronto -	York	dittə.
$ \begin{array}{cccccccccccccccccccccccccccccccccccc$		19 Jan. 1820	18 Apr.		-South Long-	100			
Gald, Thomas 2 Dec. 1833 10 May a tract - - 113 Brantford Wentworth Indian land claimant. Gouin, Claude 10 Jan. 1830 23 Mar. 23 1 32 4 100 Some Kent - regulations, 22 Dec. 1707. Gates. Joingh - Jan. 1830 23 Mar. 13 0 100 Some Kent - ditio - ditio. - ditio. - ditio. - dito. - - - - - - - dito. - dito. - <th< td=""><td></td><td>23 July1832</td><td>21 Apr.</td><td>- N-3*</td><td>- 1</td><td>200</td><td></td><td>ditto – – Russell – –</td><td></td></th<>		23 July1832	21 Apr.	- N-3*	- 1	200		ditto – – Russell – –	
Geuns, John - Jamie - 10 Jan 1820 - 23 May $\frac{1}{3}$ 1 $\frac{1}{1}$ 1 $\frac{1}{2}$ 100 Koots - Ref				a traet 32	4	200	Eramosa -	Halton	regulations, 22 Dec. 1797.
Gates, Joseph -	Gouin, Claude -	19 Jan. 1820	24 May			+ 450	Moore – –	Kent	militia (ensign).
Groom, Zergis - 3 Jan. 1833 - 10 - 200 Richmond - - Leave and S. U. E. Gernat, John 5 Feb. 1833 - 15 10 - ditto - ditto ditto. milif. ditto. milif. ditto. milif. ditto. milif. ditto.			- • u			100	Sombra	ditto	
$ \begin{array}{c} \mbox{William} & - & \mbox{Feb. 1835} & - & \mbox{III} & \mbox$	Groom, Zeph ^a -			- 10	-	200	Richmond -	Addington.	S. U. E.
Green, Benjamin - O'Sop 1822 - 21 1 - Adelaide Midlaces - ditic. Gallinger.Margaret 10 Doc. 1833 - 18 4 - Notavesage - D.U.E. - D.U.E. - D.U.E. - D.U.E. - D.U.E. - - Subscrept 1 - - - - - - - - - Notavesage -	German, John -					•			
Grant, John - 2.3 July 1832 - 1 5 - Mediate Simes - Jack and k - Junk - Junk - Junk - Junk - Junk - Junk - July Eargeant. Galinger. Marguet 19 Jan. 1820 28 May 11 7 - Adaladia - Mull Reser - IU L gergiant). Grindo, Jichand - 11 F Ebs - - 18.2 - - Adaladia - Mull Reser - IU L gergiant). Grindo, Jichand - 10 Dec. 1823 - (18.2) - 18.2 - Cathon - - Cathon - - JU L E. Grant, Angus - 10 Dec. 1823 - (18.2) - - 4 - Cathon - - - ditto. - ditto. -	Green, Beviumin -					•		Middlesex -	
Gale, Harry 10 Jan. 1820 28 May 12 4 - Notigwasgen Since	Grant, John	23 July 1832	-			-4			
$ \begin{array}{c} \hline Green, Archhold \\ Griffits, Mindel - i F Nor.1833 \\ Gordon, Michael - i F Nor.1834 \\ Green, Jalexander - i O Der.1833 \\ Grent, Alexander - i O Jan.1830 \\ Grent, Jan. 28 Nov.1833 \\ Grent, Jan. 28 Nov.1833 \\ Gilmore, Herry - S Der.1833 \\ Gilmore, Millam - 28 Fol.1830 \\ Grent, John - I D Jan.1820 \\ Grent, John - i D Jan.1820 \\ Grent, John - i D Jan.1820 \\ Grent, John - 28 Nov.1835 \\ Grent, John - i D Jan.1820 \\ Grent, John - i Jan.1820 \\ Grent, Rubert, & -331 dill Man.1830 \\ Grent, Rubert, & -331 Man.1830 \\ Grent, Rubert$						-			
$ \begin{array}{c} \operatorname{Carrison, Alichand}{2} = - & \operatorname{Spen}, 1833 & & \operatorname{Spen}, 1852 & & \operatorname{Spen}, 185$			26 May						
$ \begin{array}{cccccccccccccccccccccccccccccccccccc$	Gordon, Michael -			8. 1*		-	Camden -	Kent	D. U. Ě.
$ \begin{array}{cccccccccccccccccccccccccccccccccccc$	Green, Braman -	27 Nov.1834	_		6		Enniskillen -	ditto	S. U. E.
$ \begin{array}{cccccccccccccccccccccccccccccccccccc$			- {	18&19	11 13	}	Chatham -	ditto	ditzo.
Gordon, John Garrison, Catherine Gordon, Ephrain10 Jan. 1820 3 Mar. 1886 9 May10 Jan. 1820 820 May 820 May 820 May 821 Collingwood 4ditto ditto -millin (serjeant). DU E.Galloway, John Gregg, William Gilmore, William Gilmore, William - 28 Nov. 18357 Jan. 1824 - 28 Nov. 1835-24 - - - - 30-Warwick - Warwick - - 00 Humley - Carletondittoditto - - - DU E.Gilmore, William Gilmore, William - Grim, John - - 28 Nov. 1835-3111 200200 Nottawasaga - 	Grant Angus -	5 Feb. 1835	26May	$E \frac{1}{2} 19$		3-	Medonte -	Simcoe	ditto.
$ \begin{array}{c} \overline{\operatorname{Carrison}, \operatorname{Catherine}} & 3 \operatorname{Mar} 380 \\ \overline{\operatorname{Gordon}, \operatorname{Ephrain}} & 11 \ \overline{\operatorname{Feb}} 1830 \\ \overline{\operatorname{Feb}} 18 \\ \overline{\operatorname{Feb}} 1840 \\ \overline{\operatorname{Feb}} 1840 \\ \overline{\operatorname{Carrego}}, \overline{\operatorname{Villiam}} & -28 \ \operatorname{Nov}, 1835 \\ \overline{\operatorname{Carrego}}, \overline{\operatorname{Villiam}} & -28 \ \operatorname{Rov}, 1835 \\ \overline{\operatorname{Carrego}}, \overline{\operatorname{Villiam}} & -28 \ \operatorname{Feb}, 1820 \\ \overline{\operatorname{Carrego}} & -31 \\ \overline{\operatorname{Carrego}} & -31 \\ \overline{\operatorname{Carrego}} & -30 \\ $	· · · · · · · · · · · · · · · · · · ·	· · · · ·	1		4	μ	1		militin (serieant).
	Gordon, John -		98 May		4				
$ \begin{array}{c} \text{Callowar, John} & - & 7 \text{Jnn.1824} & - & 24 & 4 & - & Warvick & - & \text{ditto} & - & - & - & \text{ditto} & - & - & - & \text{ditto} & - & - & - & - & \text{ditto} & - & - & - & - & - & - & - & 1 \\ \text{Griefin, Join} & - & 28 \text{ Nov.1835} & - & & & & & & & & & & & & & & & & & $				N.]*		-			
$ \begin{array}{c} \hline Greegg, William - 28 Nov.1835 & - w. \frac{1}{2} 16 & 9 & 100 \\ Gilmore, III and the set of t$	• •		1			1	Wommiele	ditto	ditto
$ \begin{array}{c c c c c c c c c c c c c c c c c c c $	Galloway, John - Gregg, William -					100			located by Hon. P. Ro-
$ \begin{array}{cccccccccccccccccccccccccccccccccccc$	Gilmore, William -	28 Feb.1820				200	Nottawasaga		
Galvin, John - 28 Nov.1853 - $k_1 = k_1 = 10$ Green, Thomas - $-$ - $k_2 = 10$ Green (1), John - $-$ - $k_2 = 22$ Green (1), John - $-$ - $k_1 = 22$ Green (1), John $-$ - $-$ - $k_1 = 22$ Green (1), John $-$ - $-$	Gilmore, Henry -					-			
Green, Thomas $ k \neq 1$ 3 $-$ Fitzroy $-$ Carleton $-$ ditto.Green (1), John $ k \neq 21$ 7 $-$ Pakenham $-$ ditto. $-$ ditto.Garony, Stephen19 Jun. 1820 $ x, \pm 20$ 8 $-$ NottawasagaSimcoe $-$ militia.Garsey, Bridget $-$ 9 May1836 $ x, \pm 20$ 8 $-$ NottawasagaSimcoe $-$ militia.Galvin, Denis $ 1$ June $k \pm 15$ 11 $-$ Ramsay $-$ Lanark $-$ ditto. $-$ Galvin, Denis $ 1$ June $k \pm 15$ 11 $-$ Ramsay $-$ Lanark $-$ ditto.Green, John $ 1$ June $k \pm 15$ 11 $-$ Ramsay $-$ Lanark $-$ ditto.Galvin, Denis $ 1$ June $k \pm 15$ 11 $-$ RamsayLanark $-$ ditto.Green, John $ 4$ Feb. 1830 11 June $k \pm 2$ 4 5 6 00 Corra $ 0xford$ $-$ regulations, 22 Dec. 179Givens, James $ 14$ Apr. 1836 13 June 12 23 4 5 6 $ ditto$ $ ditto$ Gordon, George $ 7$ Jan. 1836 $ 1$ 2 $ ditto$ $ ditto.$ $-$ <td></td> <td></td> <td></td> <td></td> <td></td> <td></td> <td></td> <td></td> <td> located by Hon. P. Ro-</td>									located by Hon. P. Ro-
$ \begin{array}{c c c c c c c c c c c c c c c c c c c $	Green, Thomas -	-	_	N. 1 1		-	Fitzroy	Carleton -	- ditto.
$\begin{array}{cccccccccccccccccccccccccccccccccccc$	Green (1), John -			E. 1 21		(<u> </u>			
Griffin, IsaiahJim 1Jim 2Jim	Green (2), John -	1.0.7	· · · · ·						
$\begin{array}{cccccccccccccccccccccccccccccccccccc$	Garlough, Stephen	19.741.1820				1			
Green, Busted -28 Nov.1835 $-$ w. $\frac{1}{2}22$ 8 $-$ Pakenham $-$ Carleton $ -$ - located by Hon. F. AuGalvin, Denis $ 1$ June E , $\frac{1}{2}15$ 11 $-$ Ramsay $-$ Lanark - $-$ dittoGrant, Robert, & executors of Wm. Dunbar. $ 33d$ claim, $ 1833$ 11 $ 0xford$ $ ditto$ $ 0xford$ $ ditto$ $ 0xford$ $ 0xford$ $ 0xford$ $ 0xford$ $ 0xford$ $ 0xford$ $ 0xford$ $ 0xford$ $ 0xford$ $ 0xford$ $ 0xford$ $-$	Glassev, Bridget -	9 May1836		E. 116			1		- soldier's widow.
Galvin, Denis Grant, Robert, & Dunbar, Executors of Wm. Dunbar, Grivens, James1 June JuneI. June F. J 15I. June w. J 19Ramsay 10Lanark - ZorraLanark - Oxford -ditto. patent fee and survey painGivens, James11 Aug.1816- $\begin{bmatrix} 1 & k & 2 \\ 23 & 5 \\ 1 & 2 \\ 23 & 2 \\ 1 & 2$	Green, Busted -	28 Nov.1835	-	W. 1 22		-		Carleton	
$\begin{array}{c ccccccccccccccccccccccccccccccccccc$	Colvin Donia		1 1.	1 8. 1 15	11	-	Rameny -	Lanark -	
$\begin{array}{c ccccccccccccccccccccccccccccccccccc$	Grant. Robert. &	- 33d claim.				200			- patent fee and survey paid
$\begin{array}{c ccccccccccccccccccccccccccccccccccc$	David Thorburn	commission	- ¹	1	-	1 .			
Green, John -4 Feb. 183011 Junen. $\frac{1}{3}$ 1310100Elizabeth TownLeedsclergy reserve sale, 1257Givens, James -11 Aug.1818- $\left\{ \begin{array}{c} 1 & & 2 & & 2 \\ 23 & 5 & & 5 \\ 23 & 5 & & 5 \\ 23 & 5 & & 5 \\ 23 & 5 & & 5 \\ 23 & 5 & & 5 \\ 23 & 5 & & 5 \\ 23 & 5 & & 5 \\ 23 & 5 & & 5 \\ 23 & 5 & & 5 \\ 23 & 5 & & 5 \\ 23 & 5 & & 5 \\ 23 & 5 & & 5 \\ 23 & 5 & & 5 \\ 23 & 5 & & 5 \\ 23 & 5 & & 5 \\ 23 & 1 & 8 & 4 & & 3 \\ 30 & & & 1 & 2 \\ 1 & & & 4 & & 3 \\ 31 & & & 1836 & - \\ 6 & & & & 19 \\ 7 & Jan. 1836 & - \\ 6 & & & & & 19 \\ 7 & Jan. 1836 & - \\ 6 & & & & & & - \\ 7 & Jan. 1836 & - \\ 6 & & & & & & & - \\ 7 & Jan. 1836 & - \\ 6 & & & & & & & & & - \\ 7 & Jan. 1836 & - \\ 6 & & & & & & & & & & & & & & & & & &$			· .		1 · · · · ·	1			
Givens, James-11 Aug.1818- $\left\{ \begin{array}{c} 1 & \overline{x} & 2 \\ 23 & 5 \\ 1 & 2 \\ 3 & 1 \\ 2 \\ 1 & \overline{x} & 4 \\ 3 \\ 1 & \overline{x} & 4 \\ 1 & \overline{x} & 4 \\ 3 \\ 1 & \overline{x} & 4 \\ 1 & \overline{x} & \overline{x} & \overline{x} & 1 \\ 1 & \overline{x} & \overline{x} & \overline{x} & 1 \\ 1 & \overline{x} & \overline{x} & \overline{x} & \overline{x} & 1 \\ 1 & \overline{x} & \overline{x} & \overline{x} & \overline{x} & \overline{x} \\ 1 & \overline{x} & \overline{x} & \overline{x} & \overline{x} & \overline{x} \\ 1 & \overline{x} & \overline{x} & \overline{x} & \overline{x} & \overline{x} \\ 1 & \overline{x} & \overline{x} & \overline{x} & \overline{x} & \overline{x} \\ 1 & \overline{x} & \overline{x} & \overline{x} & \overline{x} & \overline{x} \\ 1 & \overline{x} & \overline{x} & \overline{x} & \overline{x} & \overline{x} \\ 1 & \overline{x} & \overline{x} & \overline{x} & \overline{x} & \overline{x} \\ 1 & \overline{x} & \overline{x} & \overline{x} & \overline{x} & \overline{x} \\ 1 & \overline{x} & \overline{x} & \overline{x} & \overline{x} & \overline{x} \\ 1 & \overline{x} & \overline{x} & \overline{x} & \overline{x} & \overline{x} \\ 1 & \overline{x} & \overline{x} & \overline{x} & \overline{x} & \overline{x} \\ 1 & \overline{x} & \overline{x} & \overline{x} & \overline{x} & \overline{x} \\ 1 & \overline{x} & \overline{x} & \overline{x} & \overline{x} & \overline{x} & \overline{x} \\ 1 & \overline{x} & \overline{x} & \overline{x} & \overline{x} & \overline{x} & \overline{x} \\ 1 & \overline{x} & \overline{x} & \overline{x} & \overline{x} & \overline{x} & \overline{x} \\ 1 & \overline{x} \\ 1 & \overline{x} \\ 1 & \overline{x} \\ 1 & \overline{x} \\ 1 & \overline{x} \\ 1 & \overline{x} & x$			11 June	R. 1 13	10	100	Elizabeth Tow	n Leeds -	- clergy reserve sale, 125 /.
Givens, Adolphus- Glass, Samuel Goulding, James - Gordon, George - $ \left\{ \begin{array}{c} 1 & 2 & 3 \\ 1 & 8 & 4 & 3 \\ 13 & June \\ - & 19 \\ 19 \\ York-street \\ - & 19 \\ York-street \\ - & 19 \\ York-street \\ - & 20 \\ - & adjs \\ - & - & - & adjs \\ - & - & - & - & - \\ - & - & adjs \\ - & - & - & - & - \\ - & - & adjs \\ - & - & - & - & - \\ - & - & adjs \\ - & - & - & - & - & - \\ - & - & adjs \\ - & - & - & - & - & - \\ - & - & adjs \\ - & - & - & - & - & - & - \\ - & - & adjs \\ - & - & - & - & - & - & - \\ - & - & -$			1	1 & 2	4	h .	1	1	- regulations, 22 Dec. 1797
Givens, Adolphus - $ 1 & \& 4$ $1 & 3$ Glass, Samuel - 14 Apr. 1836 13 June 19 King-street $\frac{1}{2}$ $1 & \& 4$ 17 100 Middlesex - 10 Middlesex	•			•		K		di++0	
Goulding, James - Gordon, George -31 Mar. 1836 7 Jan. 1836-19York-street 41dittodittoditto.Greggs, Eve -19 July 182615 June1711200			1 - 1	1 & 4	3	1			
Gordon, George-7 Jan. 1836-Park 820-adjs Pe- netanguishine. Tiny.Simcoe-free.Greggs, Eve-19 July 182615 June1711200HarveyNorthumber- Innd.D.U.E.Gripton, Robert-23 Aug.1831-E ½ 137100Adelaide-Middlesex-discharged corporal.Gibson, James-10 Aug.183216 Junew. ½ 172-ditto-ditto-discharged soldier.Glynn, Thomas-23 July 1832-w. ½ 162-ditto-ditto-ditto.Gee, Henry23 July 1832-w. ½ 162-ditto-dittoditto.Gallowny, James-10 Aug.183217 JuneE. ½ 23-Norwich-Oxford-clergy reserve sale, 45 L (continue)Gillard, James-4 Feb.183018 Junex. ½ 238-Norwich-Oxford-clergy reserve sale, 45 L (continue)									
$ \begin{array}{c ccccccccccccccccccccccccccccccccccc$							adjs Pe	- Simcoe -	
$ \begin{array}{c ccccccccccccccccccccccccccccccccccc$				1.			netanguishin	B	
Gripton, Robert - 23 Aug.1831 — E 1 13 7 100 Adelaide - Middlesex - discharged corporal. Gibson, James - 10 Aug.1832 16 June w. 17 2 — ditto ditto discharged soldier. Glynn, Thomas - 2 Aug.1832 — w. 16 2 — ditto ditto ditto ditto. Gee, Henry - 23 July1832 — E 1 5 3 — ditto ditto ditto. Galloway, James - 10 Aug.1832 17 June E 2 3. — ditto ditto ditto. Gillard, James - 4 Feb.1830 18 June x. 1 23 8 — Norwich - Oxford clergy reserve sale, 45 L (continual continual continuation continuat	Gregos Eve -	19 July 1826	15 June	17	. 11	200		- Northumber	r- D.U.E.
$\begin{array}{c ccccccccccccccccccccccccccccccccccc$						4		land.	이 것은 것은 걸 것을 가운 것 것을 물을
Glynn, Thomas - 2 Aug.1832 w. 16 2 ditto ditto. Gee, Henry - - 23 July1832 E. 1 5 3 ditto ditto. Galloway, James - 10 Aug.1832 17 June E. 1 2 3 ditto ditto. Gillard, James - 4 Feb.1830 18 June N. 1 23 8 Norwich - Oxford clergy reserve sale, 45 I		23 Aug.1831				100			- discharged corporal.
Gee, Henry - - 23 July 1832 - E. 1 5 3 - ditto - - ditto. Galloway, James - 10 Aug.1832 17 June E. 1 2 3 - ditto - - ditto. Gillard, James - 4 Feb.1830 18 June N. 1 23 8 - Norwich - Oxford - - clergy reserve sale, 45 L	Gibson, James -	10 Aug.1832	s 10 June			1 -			
Galloway, James -10 Aug.183217 JuneE. 123ditto-ditto.Gillard, James -4 Feb.183018 JuneN. 1238-Norwich-Oxfordclergy reserve sale, 45 L(continual									
Gillard, James - 4 Feb. 1830 18 June N. 1 23. 8 - Norwich - Oxford clergy reserve sale, 45 I (continu			17 June						- ditto.
Continua de la contra de la continu									- clergy reserve sale, 45 l.
G 2 south the state of the stat			$\{\mathbf{t}_{i}\}_{i=1}^{n}$				1	6	(continued
	269.				G 2				

							· · · · · · · · · · · · · · · · · · ·	·····
NAME	Date of	Date of	EXTENT AND SITUATION OF GRANT.					
of GRANTEE.	the Order of Council.	Patent.	Lot.	Con.	Acrés.	Township.	County.	REMARKS.
•	-	1836 :						
Gunsolus, Nancy -	13 June 1818	18 June	N. 1 32	9	200	Hungerford -	Hastings -	D. U. E.
Gilmore, Nancy -	20 May 1817	- 1	1 W 1 23 LE 1 20			Nissouri -	Oxford -	ditto.
Green, Elizabeth -	23 Dec. 1825 19 Jan. 1820		22	3	100	Marmora -	Hastings -	ditto.
Gurrison, Caleb - Griffin, Eben. C	31 Mar. 1824		w.3-17	14	200	Hungerford - Garrafraxa -	ditto Halton	militia.
Gruet, William -	6 Feb. 1830		and 18) 22	13	~00	Medonte -	Simcoe -	Reg ^{as} 31 Jan. 1824.
Groom, John -	27 June 1833	-	5	7	=	Enniskillen -	Kent	Indian interpreter. S. U. E.
Gibson, David - Gouin, Anthony -	19 Jan. 1820 6 Nov. 1834	21 June	N. 1 2 1	3	100 200	Nottawasaga Collingwood	Simcoe – ditto – –	militia. discharged artificer.
Groves, John -	7 Dec. 1830	22 June	E. 1 3	7	100	Toronto Gore	York	Crown land sale, 1007.
Green, William – Green, William –	19 Jan. 1820 1 Mar. 1832	23 June	w. <u>3</u> 32 32	6 5	200	Dawn ditto	Kent – – ditto – –	militia. S. U. E.
Gurnett, George -	7 Dec. 1830	25 June	12	Bury-street	*	Port Credit -	York	Crown land sale, 121 10s.
Graham, Thomas - Gates, Daniel -	12 July 1831	27 June	30 N. J. 9	Dunlop-st.	100 ±	Barrie – – Dummer –	Sincoe - Northumberl.	Crown land sale, 101. 5s. discharged soldier.
Garlock, Jacob -	19 Jan. 1820	28 June	8. 1 10	10	<u> </u>	Mara	Simcoe -	militia.
Gates, Henry - Gracey, John -	27 June 1836 5 May 1819		E 1 I	3	107 400	Brantford - Albion	Wentworth - York	Indian land claimant. patent fee and survey paid.
Haviland, Esther - Haviland, John -	17 Aug. 1816 7 Aug. 1816	2 April	12	4 3	200	Warwick -	Kent ditto	D. U. E.
Hull, Samuel -	19 Jan 1820	5 April	E. 17	9 9	100	ditto Plympton -	ditto – –	S. U. E. militia.
Hopper, Jemima - Hawley, Martin,	28 Sep. 1832 - 90th claim.	6 April	22 E. 1 27	6 3	200 100	Westmeath - Ernest Town	Lunark -	D. U. E. patent fee and survey paid.
assignce of Russel	commission-		1. 2 - 1	Ů	100	Linest IVWA	Lenoxeeridangton	pareneree and survey paid.
Pitman.	ers' report, 1885.							
Harris, James. as- signce of Adam	- 33d ditto. 1804.	. —	5	Church-st.	ł	Belleville -	Hastings -	ditto.
Kidd. Higgins, William	22 Aug. 1832				100	Essa	Simcoe -	divelopment celting
Hunter, Thomas -	19 Nov. 1831		E. 15 16	4 4	100 200	Gloucester -	Russell -	discharged soldier. discharged serjeant.
Harris, John -	2 Dec. 1830	15 April	33	- Wharneliff Highway.	25	London -	Middlesex -	free.
Hixon, Henry -	19 Jan. 1820	16 April	(E. 11	ື ສຳ ໄ	500	Enniskillen -	Kent	militia (lieutenant).
Hill, Abraham -		18 April	[1 & 2 s. ⅓ 7	4 J 12	100	Collingwood	Simcoe -	ditto.
Hales, William – Hill Stephen	10 May 1819 18 Feb. 1836		20	Pinnacle-st.	ţ.	Eelleville - London -	Ilastings -	patent fee and survey paid.
Hill, Stephen - Hart, John	18 May 1823	_	s. } 20 ∫s. } 7	13 5	100	Huntley - 7	Middlesex - Carleton -	discharged soldier. S. U. E.
Hoffman, Matthew	29 Sept. 1834	19 April	le.; 7 17	10 7	200	Goulburn - j Sombra -	Kent	ditto.
Halloch, Mary -	27 Nov. 1884	25 April	-4 town		2	Woodstock -	Oxford -	free.
Holmes, William -			lots. a tract		458	Brantford .	Wentworth -	Crown land sale, 5721. 10 s.
Henderson, Jonath. Hawkins, Andrew	5 Nov. 1835 4 May 1836	14 May	3	7	200	Bastard - Flos	Leeds Simcoe -	Regr 9 July 1796.
Hill, Nathaniel -	27 Aug. 1833	20 May	73 25	1 9	=	Collingwood	ditto	discharged serjeant. S. U. E.
Hawley, Isabel - Hart, Mary	7 Feb. 1833 24 Mar. 1836	23 May	25 w. j 21	18 6	100	Harvey - Eldon	Northumberl. Durham -	D. U. E. soldier's widow.
Hicks, Joseph -	8 May 1833	25 May	7	6	200	Belmont -	Northumberl.	S. U. E.
Holmes, Joseph - Hilts, George G	19 Jan. 1820	_	W. 18 E. 12	8 6	100	Plympton - Mono	Kent – – Simcoe –	militia. ditto.
	11 1.1. 2000		(Տ. է 19 լ	3]				
Hawley, Abijah –	11 July 1833	-	Pari24 Part 6	13	200	Adelaide -	Middlesex -	S. U. E.
Hartel, Rachel - Hawn, Purlina -	8 Nov. 1832 28 Oct. 1835	_	18 13	4 2	_	Warwick - Nottawasaga	Kent – – Simcoe –	D. U. E. ditto.
Hokkitern, Lorentz	4 Feb. 1830	27 May	34	7 & 8	200	Puslinch -	Halton -	Clergy reserve sale, 200 L
Hanes, Joseph – Hill, Nathaniel –	19 Jan 1820 12 May 1836	_	w. <u>1</u> 17 - 2 town	5	100 1	Madoc Woodstock -	Hastings - Oxford -	militia. free.
Hawley, Jephtha -	21 Mar. 1833	_	lots. 18	10	200	Richmond -	Lenox&Addington	· · · ·
Hawley, James C.	28 Feb. 1833		14	- 10	· — ·	ditto	ditto	ditto.
Hawley. Charlotte Holcomb, John -	3 Oct. 1833 19 Jan. 1820	28 May	17 w. ½ 6	1 4	100	Enniskillen - ditto	Kent – – ditto – –	D. U. E. militia.
House, Joseph -		- 1	3	11	200	Moore	ditto	militia (serjeant).
Hanes, David - Hutchins, John -		_	E. § 17 W. § 14	4 5	100	Madoe	Hastings - ditto	ditto. ditto.
Hickey, John – Harvey, John –		_	w. ‡ 13	4	_	ditto Enniskillen -	ditto Kent	ditto. ditto.
Hurdiphant, Wm.			e. 18 8. 12	2	_	Collingwood	Sinicoe -	ditto.
Hubbell, Justus –	17 310- 3000	_	N 2 24 ∫Part19]	C .	·	ditto	ditto	ditto.
Hamilton, SidneyS. Hare, Margaret -	17 Mar.1.336 18 Feb. 1836		〔 21 ∫ 22	2 9	200	ditto Enniskillen -	ditto Kent	S. U. E. D. U. E.
Hollister, William	9 May 1834	_	4	6	=	Collingwood	Simcoe -	S. U. E.
Hartman, Susannah		-	∫Part10 (6	15) 17 J		Chatham -	Kent	D. U. E.
Hazen, Mary - Hunt, Lewis -	6 Feb. 1519 7 Aug. 1884	- 	14 89	1 12	Ξ	Nottawasaga ditto	Simcoe - ditto	ditto. S. U. E.
Hunt, Thomas -		-	35	.10		ditto	ditto	ditto.
Hoffman, Chris	29 Sept. 1834	-	8	12	-	Sombra -	Kent	ditto.
· · · · · ·		, '	i	. 1	•			•

								the second s
NAME of	Date of the Order in	Date of		EXTENT A	ND SII	UATION OF G	RANT.	
GRANTEE.	Council.	Patent.	Lot.	Con.	Acres.	Township.	County.	- REMARKS.
Hoffman, William Hoshall, Anna – Huyck, Elizabeth– Hartwell, Thomas	4 April 1833 17 July 1817 7 Feb. 1821 2 April 1835		13 46 30 12	6 2 3 1	200	Moore Nottawasaga Collingwood - Dummer -	Kent Simcoe - ditto Northumberl.	S. U. E. D. U. E. ditto. - upon condition of erect-
Hare, William - Hacon, Jacob - Hartley, Abm. K. Huff, William - Hart, James - Haines, Peter - Hansinger, John - Hickey, William - Haley, Patrick -	26 Dec. 1834 8 Jan. 1835 27 Nov. 1834 19 Jan. 1820 28 Nov. 1835		{ 15 20 36.39 5 E. 1 6 W. 19 33 E. 1 32 E. 1 16 E. 1 9	Baldoon-st. 5 6 11 Front - 6 11 2		Dover ditto ditto Belmont - ditto Plympton - Dawn Ramsay - ditto	Kent ditto ditto Northumberl. ditto Kent ditto Lanark - ditto	ing a grist-mill discharged artificer. ditto. militia. ditto. ditto. ditto. ditto. located by Hon. P. Robinson.
Ilolmes, Peter - Ilarlin, Michael - Hart, Samnel - Huntingdon, Aru- nah. Ileeney, Thomas -	19 Jan. 1820 5 May 1836 7 Dec. 1830 —	31 May 	N. 1 35 { Part 24 24 18 & 19 31	6 1 2 Sixth-street Dalhousie-st. Colborne-st.	25,000 sq.lks.	Nottawasnga Brock – – Cornwall – Brantford – ditto – –	Sincoe York Stormont - Wentworth - ditto	ditto. militia. discharged soldier. Crown land sale, 20%. Crown land sale, 13% 11 s. Crown land sale, 12%.
Haley, Denis - Huffman, Peter - Hunt, Stephen - Helmer, Joseph -	28 Nov. 1835 2 Nov. 1834 19 Jan. 1820		w. ½ 7 { 23 { 52 N. ½ 30 N. ½ 33	1 9 5 9 8	20,000 100 	Ramsay - Portland - Camden - Nottawasaga ditto -	Lanark - Frontenac - Lenox & Ad- dington. Simcoe - ditto -	located by Hon. P. Robinson. S. U. E. militia. ditto.
Hall, William - Hess, John Heward, James - Huff, Asa B Hughson, Robert - House, John -	7 Dec. 1830 19 Jan. 1820 2 May 1833 19 Jan. 1820 7 Dec. 1825		- water lot. N. <u>1</u> 6 {27. 28 N. <u>1</u> 27 - N. <u>1</u> B & C.	$ \begin{bmatrix} 5 \\ 15 \\ 14 \\ 7 \end{bmatrix} $ 1 2	2 100 500 200 195 200	Sandwich - Colchester - Sombra - ditto Tay - Mulmur -	Essex ditto Kent ditto Simcoe ditto	Crown land sale, 71. 10 s. militia. militia (ensign). discharged artificer. militia. S. U. E.
Hopper, Mary - Hough (1), Isaac - Hogoboorn, Gilb Hanan, Denis - Hanes, Christopher Hough (2), Isaac -	24 April 1835 25 July 1833 4 Feb. 1830 12 May 1836 5 Sept. 1833 21 May 1834	 11 June 	13&14. 4 14 31 5. <u>1</u> 24	1 5 7 12 7 Malden-road.		Warwick - St. Vincent - Ernest Town Smith Moore Colchester -	Kent Simcoe Lenox&Addington Northumberl. Kent Essex	D. U. E. discharged artificer. clergy reserve sale, 1501. located by Hon. P. Robinson S. U. E.
Hunter, James - Hughson, Jacob - Harvey, Robert - Hanan, George - Hartwick, Nelson	11 Oct. 1832 25 Feb. 1836 12 May 1836 13 May 1836 31 Mar. 1836	13June 	18 19 w. <u>1</u> 2 n. <u>1</u> 2 n. <u>1</u> 24 n. <u>1</u> 26	2 4 7 12 12		Westmeath - Darlington - Adelaide - Smith London -	Lanark – Durham – Middlesex – Northumberl. Middlesex –	discharged artificer. S. U. E. reg ²⁶ 9 July 1796. in lieu of another lot, as discharged soldier. located by Hon. P. Robinson.
Hassell, William - Hoffman, Jacob - Harper, James - Hart, James -	7 Dec. 1830	14 June —		Fourth-street 2 4 South - 12	1 100 200	Cornwall - Warwick - Seymour - Tyendinaga - Adelaide -	Stormont - Kent - Northumberl. Hastings -	located hy Col. Talbot. Crown land sale, 104 militia. lientenant in Royal Navy.
Hughes, John Healey, James Hackett, Stilson Holmes, James Huntsberger, H. Hanlon, Michael	23 July 1832 2 Aug. 1832 4 Feb. 1830 7 Dec. 1830 13 June 1836	16June 17June 	w. ½ 13 w. ½ 5 17 s. ½ 16 11 E. ½ 30	9 3 4 4 6 9	100 1201 100	Eldon Adelaide - Oxford West Norwich - Cayuga - Otonabee -	Middlesex - Durham - Middlesex - Oxford ditto - Haldimand - Northumberl.	discharged dragoon. discharged soldier. ditto. clergy reserve sale, 621.10s. clergy reserve sale, 701. Crown land sale, 901.7 s. 62. located by Hon. P.
	9 June 1836 19 Jan. 1820 7 Feb. 1833 -Land Board Order, 1820.		41 31 E. <u>1</u> 31 10 s. <u>1</u> 22 N. <u>1</u> 22	Talbot-road. ditto	200 100 200 100	Southwold - ditto Nissouri - Moore Mariposa -	Middlesex - ditto Oxford Kent Durham -	Robinson, patent fee and survey paid. located by Col. Talbot. militia. D. U. E. patent fee and survey paid.
Hamblin, Silas -	19 Jan. 1820 13 June 1836 23 July 1832 23 Dec. 1825 4 Feb. 1830 15 Oct. 1819 14 Jan. 1812 6 Aug. 1831.	20 June 21 June 22 June 23 June 	N. $\frac{1}{4}$ 22 w. $\frac{1}{4}$ 6 w. $\frac{1}{4}$ 19 w. $\frac{1}{4}$ 17 w. $\frac{1}{4}$ 17 w. $\frac{1}{4}$ 17 90, 91 E. $\frac{1}{4}$ 6	3 5 9 3 7 10 7 2 18		ditto Fitzroy - Otonabee - Medonte - Otonabee - Cavan Esquesing - Tiny Oro	ditto - Carleton - Northumberl. Simcoe - Northumberl. Durham - Halton - Simcoe - ditto -	ditto. militia. located by Hon. P. Robinson. discharged soldier. patent fee and survey paid. clergy reserve sale, 504 patent fee and survey paid. D. U. E. artillery pensioner. (continued)

269.

G3

(continued)

NAME	Date of	Date of		EXTENT AN	d situ	VATION OF GRA	INT.	DEMADIC
of GRANTEE.	the Order in Council.	Patent.	Lot.	Con.	Acres.	Township.	County.	REMARKS.
Hawke, Anth. B Healy, John - Higgins. William - Hicks, William - Hare, James - Houghton, Rufus -	7 Dec. 1830 9 Sept. 1819 8 May 1833 29 April 1824 7 Dec. 1830	15 July	12 w. 14 E. 14 E. 14 9 7 4; town lots.	Port-street 8 5 4	4 100 200 sq. lks. 45,155	Port Credit - Toronto Gore Chinquacousy Belmont - Melanethon - Brantford -	York ditto ditto Northumberl. Simcoe - Wentworth -	Crown land sale, 10% 10s. Crown land sale, 75% patent fee and survey paid. S. U. E. ditto. Crown land sale, 20%
Hamblin, Margaret Hunter, Peter – Johnson, Joseph – Jones, Augustus – Johnston, George- Jackson, Erastus – Jackson, Mark –	28 Feb. 1833 	28 July 29 July — 7 April 24 May 26 May —	E. 17 town lot 21 25 26 11 26 16 6 7 E. 19	4 19 11 4 2 6 1 1	100 200 1	Adelaide - Peterborough Nottawasaga ditto Collingwood Nottawasaga Enniskillen - ditto Warwick - Nottawasaga ditto Adelaide -	Middlesex - Northumberl. Simcoe - ditto ditto ditto ditto ditto Simcoe - ditto Middlesex -	soldier's widow. Crown land sale, 10%. D. U. E. ditto. ditto. S. U. E. ditto. ditto. ditto. ditto. ditto. ditto. ditto. ditto. ditto.
Ivir, George Johnston, Ann Johnston, Aun M. Johnson, John Jessup, Fs. K. Jones, David D. Johnson, Justin	28 Mar. 1833 28 Nov. 1835 19 Jan. 1820 —	28 May	27 9 20 (E.] 13 (w.] 14 5.] 45 5.] 15	$ \begin{array}{c} 2\\ 2\\ 13\\ 5\\ 10\\ 12\\ 11\\ 1\\ 1\\ 1\\ 2\\ 2\\ 2\\ 2\\ 2\\ 2\\ 2\\ 2\\ 2\\ 2\\ 2\\ 2\\ 2\\$	200 100 	Enniskillen – ditto – – Gloucester – Ramsay – Nottawasaga ditto –	Kent ditto Russell - Lanark - Simcoe - ditto York	D. U. E. discharged serjeant. f located by Hon. P. Robinson. militia. ditto. Crown land sale, 621. 10 s.
Jefferson, John – Jones, Stephen – Johnson, Isaac – Jameson, John – Joyce, Thomas – Johnston, David –		10 June	E. 12 {E. 131 32. 34 Part 5 16 E. 17 26	8 5 1 4 14	500 100 200 100 200 100	Vaughan - Nottawasaga Alnwick - Collingwood Esquesing - Plympton - Medonte -	Simcoe - Northumberl. Simcoe - Halton - Kent - Simcoe -	militia (licutenant). discharged artificer. patent fec and survey paid. S. U. E. discharged seaman, R.N.
Jameson, John Jackson, William James, Thomas Jemison, Robert Johnston, John Johnston, Robert Johnson, Cornelius Jones, Philip Johnston, James	2 Aug. 1832 19 Jan. 1833 2 Aug. 1833 11 July 1833 19 Jan. 1820 10 Mar. 1834	16 June 17 June 18 June 20 June 21 June	w. <u>1</u> 2 w. <u>1</u> 4 11 Part 24 Part 14 22	13 7 6 2 7 11 10 5	200	Ops Adelnide - Colchester - Adelnide - Warwick - Brock - Hungerford - Collingwood	Durham - Middlesex - Essex - Kent - York - Hastings - Sincoe -	discharged soldier. ditto. ditto. ditto. S. U. E. militia. ditto. S. U. E. patent fee and survey paid.
Jones, James Joice, Patrick Johnson, Thomas Jones, Anna - Jones, Rev. P. Judd, Hannah	27 Oct. 183	24 June 30 June 32 July	A & B	8 2 8 6 Indian reserve. 6	100 	Brock Orillia Albion - Belmont - Toronto - Sombra -	York Simcoe - York Northumberl. York Kent	discharged soldier. ditto. D. U. E. free: resident missionary. D. U. E.
Jones, David Kelly, Francis Kemp, David Kiernan. Patrick Kimmerly, Adam- Kerr. George H. Keunedy, John Knapp, Reuben A Kimmerly, George	 4 July 1813 5 Nov. 1823 24 April 1833 3 Nov. 1831 27 Sept. 1833 19 Jan. 1823 14 Nov. 1823 3 Jan. 1833 	29 July 2 April 3 4 April 6 April 3 7 April 1 1 April 5 18 April 3	14 w. 1 18 11 w. 224 24 F. 28 F. 10 6 36		100 200 100 200 100 200 100 200	Collingwood Cavan Sarnia Eldon Nottawasaga Dawn Huntley - ditto Nottawasaga	Sincoe - Durham - Durham - Sincoe - Kent - Carleton - ditto - Sincoe -	S. U. E. militia. patentice and survey paid. S. U. E.
Kains, Thomas	- 18 April 182	$1 \left\{ \begin{bmatrix} 18 & Ma \\ \end{bmatrix} \right\}$	y [19, 20 8 13 13 13 19, 12		400	Westmeath - Ross -	Lanark -	purser in Royal Navy.
Kennedy, Lancy Knight, Sally Kettle, Jeremiah	- 6 Dec. 183	2 25 May	$ E, \frac{1}{2} $ 3 $ -N, \frac{1}{2} $	5 6 11		Dawn Warwick - Sombra -	Kent ditto ditto	D. U. E. ditto. S. U. E.
Kintner, Fredericl Kilborn, Hiram Kerlin, John Kendrick, Joseph King, Robert Ketcheson, Wm. Kennedy, Timothy	k 19 Jan. 182 - 5 Sept. 183 - 10 April 183 - 23 May 183 - 19 Jan. 182	0 26 May 3 27 May 6 28 May	s. <u>1</u> 26 18 Part 6 w. <u>1</u> 1 (11 & 1: (E. <u>1</u> 4 E. <u>1</u> 21	3 6 4 5 6 7 11	100 200 100 500 100	Plympton Collingwood Moore - Yonge - Hoxton Madoe - Huntley	Hastings	 militia. ditto. S. U. E. discharged soldier. military emigrant. militia (ensign). located by Hon. P. Robinson.
Keefe, John - Kennedy, John Kinney, John King, Walter Kingsmill and Wi liams. Kennelly, William		6 1 June	$ \begin{array}{c c} E & 11 \\ \hline \\ & 2 & 3 \\ \hline \\ & Part \\ \hline \\ & 19 \end{array} $	$ \begin{array}{c cccc} 10 & 5 \\ 5 & 10 \\ 6 & 6 \\ 2 & 5 \\ 2 & 2 \\ 2 & 2 \end{array} $	} 220 30 100	Otonabce	Northumber	 ditto. ditto. ditto. patent fee and survey paid. in lieu of land surrendered patent fce and survey paid.

NAME	Date of		 	EXTENT AN		ATION OF GR.	ANT.	
of	the Order in	Date of Patent.						REMARKS.
GRANTEE.	Council.	Fatent.	Lot.	Con.	Acres.	Township.	County.	
Keane, William – Kay, William – Keating, Nicholas	8 June 1825 11 Jan. 1836 9 June 1836	1836: 6 June 10 June	E. ½ 21 Part 12 E. ½ 25	8 1 2	100 	Brock – – Seymour – Otonabee –	York Northumberl. ditto	discharged soldier. purser in Royal Navy. located by Hon. P. Robinson.
Kropp, Salome - Klinkerbroomer, C. Kirkpatrick, Helen Kells, James - Kelly, Thomas - Kerr, John - Killman, William	8 Jan. 1835 20 July 1825 4 Sept. 1834 28 Sept. 1832 9 June 1836 8 Jan. 1823 8 Feb. 1827	11 June 13 June 14 June	17 E. 11 11 24 E. 10 S. 19 Parts 14	Erle's-road 2 7 9 10 1	50 100 200 	Wilmot - Brock Belmont - Ops Medonte - Wt. Gwillimbury Esquesing -	Halton - York Northumberl. Durham - Simcoe - ditto Halton -	half-fee grant. patent fee and survey paid D. U. E. discharged serjeant. discharged soldier. patent fee and survey paid S. U. E.
Kinna, Timothy - Keys, John Kellogh, Deborah Keeler, Mary A Knapp, Sarah - Kinghorn, Andrew Keating, Richard - Kingsmill, George Kerr, William J King, John	13 June1836 19 Aug. 1833 20 Oct. 1819 4 Feb. 1830 28 June 1832 10 Aug. 1832 23 June 1836 7 Dec. 1830	15 June 20 June 23 June 25 June 27 June	24 29 52, 53 14 w.1 6 s. 19 E. 14 A tract 3	10 1 5 2 6 5 11 6 Bay-street	100 200 	Adelaide – ditto – – Plympton – Flos – – Marlborough Medonte – Tecumseth – Essa – – Brantford – Port Credit –	Middlesex - ditto Kent Simcoe - Grenville - Simcoe - ditto ditto Wentworth - York	discharged soldier. discharged serjeant. D. U. E. ditto. discharged soldier. discharged soldier. ditto. ditto. Crown land sale, 228,L Crown land sale, 14. 10 s
Keller, Daniel - Kyle, William - Keele, William C. Kern, Dawson - Kennedy, George Loucks, John W Lucas, Dennis, as- signee of Jephtha Hawley.	5 Nov. 1835 8 June 1832 7 July 1836 7 Dec. 1830 15 May 1832 19 Jan. 1820 - 36th claim, commission- ers' report, 1834.	28 June 30 June 16 July 23 July 29 July 5 April 6 April	$\begin{cases} E \cdot \frac{1}{2} & 21 \\ w \cdot \frac{1}{2} & 21 \\ w \cdot \frac{1}{2} & 1 \\ A \text{ tract} \\ 1 \\ N \cdot \frac{1}{2} & 25 \\ 16 \\ w \cdot \frac{1}{2} & 27 \end{cases}$	2 5 12 Cockburn-st. 6 13 3	200 100 306 1 100 200 100	Enniskillen – Oro – – Cayuga – Perth – – London – Plympton – Ernest Town	Kent Simcoe - Haldimand - Lanark - Middlesex - Kent - Lenox and Addington.	S. U. E. discharged serjeant. Indian land claimant. Crown land sale, 15 L located by Col. Talbot. militia (serjeant). patent fee and survey paid
Lull, Caleb Lowe, Thomas - La Farier, Joseph Lownsbury, John Larose, Pierre - L'Heureux, Franc. Lockwood, Henry Lockwood, David Lutes, John Land, Stephen -	19 Jan. 1820 28 Sept.1820 8 Dec. 1832 19 Jan. 1820 24 Nov. 1824	12 April 13 April 14 April 	$ \begin{array}{c} 13\\ \textbf{F. } \frac{1}{2} 24\\ \left\{\begin{array}{c} \text{Part } 153\\ \textbf{I} 8\\ \textbf{E. } \frac{1}{3} 13\\ \textbf{N. } \frac{1}{3} 95\\ \textbf{I} 8\\ \textbf{I} 9\\ \textbf{I} 9\\ \textbf{I} 8\\ \textbf{W. } \frac{1}{2} 12\\ \textbf{I} 8 \end{array} $	8 } 9 Russell-st. 1 2 5	$ \begin{array}{c} 200 \\ 100 \\ 200 \\ 100 \\ -1 \\ 200 \\ -1 \\ 100 \\ 200 \end{array} $	Collingwood Mons Sandwich - Enniskillen - Malden - Sandwich - Adelaide - ditto Enniskillen - Warwick -	Simcoe - ditto Essex Kent Essex ditto Middlesex - ditto Kent ditto	discharged artificer. discharged soldier. militia. ditto. ditto. patent fee and survey paid S. U. E. ditto. militia. S. U. E.
Link, John Lecuca, Louis - Lacey, Rebecca - Lott, John Lott, Peter	7 Aug. 1834 19 Jan. 1820 12 Sept. 1833 27 Nov. 1834	—	$\begin{cases} w. 1 \\ 21, 22 \\ w. 1 \\ w. 15 \end{cases}$	7 5 10 } 2 10 \	100 200 	Williamsburgh Osgoode – Enniskillen – Marmora – ditto – –	Dundas - Russell - Kent Hastings - ditto	military claimant. militia. D. U. E. S. U. E. ditto.
Lenox, And. E Longchamp, Ann - Laughton & Roc -	4 Sept. 1834 2 July 1835 7 Dec. 1830	26 April 28 April 6 May	23,24,25. 5	9 4 Dunlop-st.	468 sq. lks. 25,000	Collingwood Tyendinaga - Barrie	Simcoe - Hastings - Simcoe -	D. U. E. commander, Royal Navy Crown land sale, 151.
Logan, Eleanor - Lane, John Levi, Frederick - La Porte, Louis - Loucks, Peter J Lazier, James - Lane, George - Lampman, Henry Lewis Thaddeus - Lcc, Joseph - Lymburner, Martin Lindsay, Ralph B. Lindsay, Lucius -	10 Mar. 1834 19 Jan. 1820 9 May 1836 19 Jan. 1820 	23 May 25 May 26 May 	E. 1 4 8.5 N. 1 35 230 Part 25 N. 1 15 N. 1 25 S. 1 30 6 20 42 11	2 4 Talbot-road 15 4 5 2 13 5 12 11 2 11	200 100 200 100 100 100 100 100 100 100	Melancthon - Nottawasaga Mersea - Raleigh - Sombra - Nottawasaga Enniskillen - Collingwood Nottawasaga ditto - ditto -	ditto ditto Essex Kent Hastings - Kent Simcoe - Kent Simcoe - ditto ditto ditto	D. U. E. militia. located by Col. Talbot. militia. ditto. ditto. ditto. S. U. E. ditto. ditto. ditto. ditto. ditto. ditto.
Loucks, Isaac - Loucks, Charles - Loucks, George - Loucks, Margaret Lestre, Abraham - Laforty, Joseph -	7 Mar. 1833 	{ { 	- Parts 13 & 14. Part 11 Brok. 12 12 21 29 3	10 5 2 8	200 182 200 —	ditto Richmond - ditto ditto Sombra - Nottawasaga Leeds	ditto - Lenox and Addington. ditto ditto Kent Simcoe - Leeds	ditto. ditto. ditto. D. U. E. discharged artificer. discharged serjeant. ∫located by Hon. P. Ro
Lynch, Patrick - Lambier, Francis - Lester, Nancy - Lighthall, William Landergan, Michael Leahy, David -	28 Nov. 1835 7 Dec. 1830 4 Sept. 1834 30 June 1834 12 May 1836	11 June	33, 34	} 1 1 2 Malden-road 8 5	200 68 200 100 -	Pakenham - Cayuga - Mulmur - Colchester - Douro - Asphodel -	Carleton - Haldimand - Sincoe - Essex - Northumberl: ditto -	located by Hon. P. Ro binson. Crown land sale, 51 l. D. U. E. discharged artificer. located by Hon. P. Robinson ditto. (continued

G 4

NAME	Date of	Date of .		EXTENT AN	D SITU	JATION OF GR	ANT.	
of GRANTEE	the Order in Council	Patent.	Lot.	Con.	Acres.	Township.	County.	R E M A R K S.
Lawler, Neil – Legore, Baptiste – Loucks, Jacob –	9 June 1836 19 Jan. 1820 18 May 1833	1836: 13 June	w.j 1 x.j 10 11	12 10 10	100 200	Medonte - Mara Richmond -	Simcoe - ditto Lenox and Addington.	discharged soldier. militia. S. U. E.
Landers, Edward - Labatte, Louis G. Lucy, Jane Lynes, Cornelius - Little, John Langford, John - Lally, Jannes - Lundy, Azariah - Lewis, Benjamin - Leslic, William - Leahy, Phæbe - Leman, James - La Garde, Eustache	7 July 1831 31 May 1830 9 June 1836 13 June 1836 28 Feb. 1833 26 Mar. 1836 24 April 1835 19 Jan. 1820 2 Sept. 1830 9 May 1836 8 June 1832 19 Jan. 1820 26 May 1836	_	s. 4 16 w. 4 7 x. 1 20 20 18	17 -17 8 11 5 -1 1 2 12 10 8 1 3 Pointz-street		Otonabee - Tiny Medonte - Emily Marmora - Zone Marmora - Enniskillen - Dawn Innisfil - Marlborough Garrafraxa - Penetanguishine	Northumberl. Simcoe - ditto Durham - Hastings - Kent Hastings - Kent ditto - Simcoe - Grenville - Halton - Simcoe -	discharged soldier. ditto, soldier's widow. located by Hon. P. Robinson. discharged artificer. located by Col. Talbot. discharged soldier. militia. S. U. E. discharged scrjeant. D. U. E. militia. frec.
Lymburner, Robert Lane, Allan – – Landon, John – Lumby, William – Le Chappelle, Jos. Lymburner, Christ. Lymburner, Jay J.	4 Feb. 1836 10 Mar. 1819 3 April 1834 9 June 1836 19 Jan. 1820 16 June 1836	25 June 27 June 2 July 14 July	$ \begin{array}{c} 2 \\ E. \frac{1}{3} 30 \\ 37, 38 \\ N. \frac{1}{2} 29 \\ Part 11 \\ A tract \end{array} $	$ \begin{array}{c} 10 \\ 3 \\ 1 \\ 4 \\ 6 \\ 14 \\ \\ \\ \\ \\ $	200 100 340 100 	Collingwood Esquesing – Tyendinaga – London – Innisfil – Canborough – ditto –	ditto - Halton - Hastings - Middlesex - Simcoe - Haldimand - ditto -	S. U. E. patent fee and survey paid. captain on half pay. located by Col. Talbot. militia. Indian land claimant. ditto.
Long, John Littleworth, James M·Leod, John - Mercure, Jean B	7 Sept. 1831 11 July 1833 20 Oct. 1832 19 Jan. 1820	28 July 2 April 4 April		} 1 8 & 9 5 Maldon-road	200	Esquesing - Plympton - Mcdonte - Colchester -	Halton - Kent Simcoe - Essex	militia serjeant. discharged serjeant. discharged soldier. militia.
M'Donell, John - Miller, Robert - M'Donald, Mary - Mott, Esther - M'Cuan, Duncan - Markle, Richard - Macaulay, Daniel Mott, Elizabeth - M'Kay, Catherine	4 Dec. 1824 12 Aug. 1835 5 Nov. 1818 24 April 1835 4 Feb. 1830 19 Jan. 1820 22 May 1822 23 Dec. 1835		E. 9 17 17 N. 16 13 7 E. 21 W. 14 W. 9 A tract 23	1 3 1 2 2 10 3 6 	200 100 200 100 	Sarnia March Belmont - Sarnia Beckwith - Harvey - Marmora - Brantford - Medonte -	Kent Carleton - Northumberl. Kent Lunark - Northumberl. Hastings - Wentworth - Sincoe	S. U. E. patent fee and survey paid. D. U. E. ditto. clergy reserve sale, 50 <i>l</i> . militia. patent fee and survey paid. Indian land claimant. D. U. E.
M'Alay, Outletine M'Lennan, Hugh - M'Cargar, Philand. M'Cargar, Milo - M'Daniel, James - Mallory, Joseph - M'Donell, John - M'Crank, John - Millikin, Patrick - M'Michael, James	8 Dec. 1835 1 Aug. 1833 4 Feb. 1830 19 Jan. 1820 6 Oct. 1825 19 May 1819 7 Dec. 1830	6 April	S. 111 N. 1 2 E. 2 2 S. 111 N. 1 2 E. 2 2 E.	12 5 12 12 10 5 1 Colborne-st.		Tecumseth - South Gower ditto Enniskillen - ditto Belmont - Plantagenet Mariposa -	ditto Grenville - ditto Kent ditto Northumberl. Prescott - Durham - Wentworth -	discharged serjeant. clergy reserve sale, 100 <i>l</i> . clergy reserve sale, 100 <i>l</i> . militia. ditto. ditto. patent fee and survey paid. ditto. Crown land sale, 13 <i>l</i> . 9 s.
Mayby, Godfrey - Mayby, Francis M'Coll, Dugald - M'Gruer, William Moore, Francis - M'Crinnuon, Rache M'Kinloss, Sarah - Murphy, James - Mason, Godfrey - Malotte, John - Miller, Samuel - Mallon, Bridget - Murphy, Timothy Montreuil, Luc - M'Kinney, Sam. S. M'Neill, James - Miller, Martha - M'Kenny, Elijah - M'Kenny, Elijah - M'Kenney, Samuel Munger, Joseph - M'Leod, Alexandc M'Dougall, Joseph	19 Jan. 1820 4 Feb. 1836 8 Jan. 1835 9 Feb. 1832 12 Aug. 1833 13 May 1833 2 April 1835 27 Nov. 1834 6 Nov. 1834 23 June 1805 19 Mar. 1830 26 Sept. 1806 19 Jan. 1820 23 Nov. 1810 6 Dec. 1832 8 Dec. 1822 10 Jan. 1820 29 Sept. 1823 7 9 April 1833		(5 10 Part 149 19 28,29 18 20 3 17 N. J 22	10 10 Talbot-road 2 5 8 6 9 13 2 5 13 2 5 5 8 Malden-road 14 3 6 1 3 5 9	100	Mariposa - ditto Southwold - Brooke - Plympton - Enniskillen - Collingwood Brooke - ditto - Enniskillen - Vespra - Colchester - Sandwich - Plympton - Moore - Adelaide - Plympton - Moore - C lchester - Lochiel - Sandwich -	Durham - ditto Middlesex - Kent ditto ditto ditto Simcoe - Kent ditto Simcoe - Essex ditto Kent ditto Kent ditto Kent ditto Kent ditto Glengary - Essex	S. U. E. discharged corporal.
Mowerson, Jacob MPherson, Mal. M'Mullen, George Moorhouse, Wm. Messmore, Jacob Morden, Daniel M'Collum, Stepher	4 Feb. 1836 7 Jan. 1836 27 June 183		E. 15 N. 131 N. 133 W. 120 16 29 6	1	100 	Goulburn - Hungerford - ditto Zone London - Plympton - Collingwood	Carleton - Hastings - ditto Kent Middlesex - Kent Simcoe -	militia. ditto. ditto. located by Col. Talbot. ditto. S. U. E. ditto.

52

и [.]

NAME	Date of the Order in	Date of		EXTENT AN	ID SIT	UATION OF GR	ANT	REMARKS.
GRANTEE.	Council.	Patent.	Lut.	Con.	Acres.	Township.	County.	
···		1000						
	20 35 1000	1836: 18 Арг.	∫w.]17	9	100	Goulburn -	Carleton -]D. U. E.
M'Ewen, Mary -	28 Mar.1833	10 10 10	Ն ա.∦18 Չ5	8 14	200	Beckwith - Plympton -	Lanark - Kent	ditto.
Morden, Eleanor - M'Kenzie, Duncan	28 Oct. 1833 21 June1821	19 Apr.	10	Gore -	100	Gloucester -	Russell -	patent fee and survey paid.
Markley, George -	4 Feb. 1830	20 Apr.	- 22	. 8	200	Williamsburgh	Dundas -	clergy reserve sale, 100L
M'Donell, Archi- bald, assignee of	-155th claim, commission-	.	E. † 8	9	50	Cornwall -	Stormont -	military claimant.
Philip Eamer.	ers' report						1	
M'Queen, James -	1834. 5 Sep. 1833	7 May	24	Talbot-road	200	Southwold -	Middlesex -	located by Col. Talbot.
Merrill, Samuel,	-119th claim,		22	1		Hinchinbrooke	Frontenac -	fees remitted.
assignce of John Baumo	commission-							
Bayne.	ers' report 1835.							
Mitchell, George -	6 Apr. 1836	18 May	N. 1 7	2 6	100 200	London – Sarnia – –	Middlesex - Kent	located by Col. Talbot. D. U. E.
M'Call, Anet – Meredith, Abraham	16 July 1816 27 June18 3 3	19 May	W. 14	2		Dawn	ditto	S. U. E.
•			21, 22	e e		Belmont -	Northumberland	discharged artificer.
Moclair, Thomas - M'Dougald, Wm	7 Aug. 1834 26 Mar. 1836	24 May	5. 1 C	6 7	100	Tilbury, East	Kent	located by Col. Talbot.
M'Gee, Andrew -	4 Feb. 1836	_ `	E. 1 3	9		Ops	Durham -	discharged soldier.
Mason, Hugh - Moore, Mary J	28 July 1819 4 Apr. 1833		E. 13 6	10	200	Trafalgar - Moore	Halton - Kent	patent fee and survey paid. D. U. E.
Merckley, Eliz	20 May 1819		8	5		Sombra	ditto – –	ditto.
M'Lean, Barbara - Martin, Denis -	5 Nov.1818 26 Nov.1831		E. 17	47	100	ditto Vespra	ditto Simcoe -	ditto. discharged soldier.
M'Henry, Edward	3 Apr. 1828	_	s. 1 10	3		Mariposa -	Durham -	ditto.
M [•] Pherson, James Medcalf, Henry -	28 Oct. 1835	95 Morr	w. 14	5 10	200	Dummer – Boyliam –	Northumberland Middlesex	located by Col. Talbot.
M'Kay, Angus -	2 May 1836 27 June 1833		5	6	-	Plympton -	Kent	S. U. E.
M'Donell, Catherine	8 May 1833	— —	w. 3*17	7&8	-	ditto Nottawasaga -	ditto – – Simcoe –	D. U. E. ditto.
M·Lean, Hannah -	7 May 1828			9	3 800	Madoc	Ilastings -	militia captain.
Myers, John W	19 Jan. 1820	26 May	1-1.3.6.	11	}	1114000	masungs -	minua capanii.
M'Dougall, Angus		<u> </u>	L17&20.	5	100	Enniskillen -	Kent	ditto.
M'Arthur, Neil -	-		W. 12	16	-	Chatham -	ditto – –	ditto.
38/0-11 70	70 T 7000		E. 1 23 25	}· 6	h	Bi-moton -	Fort	
M'Call, Daniel -	19 Jan. 1820		E. 19	5 7	600	Plympton -	Kent	militia captain.
M'Farlane, Malcolu	25 Aug. 1819		U 24 w. j 7	3	100	Esquesing -	Halton -	patentfee and survey paid.
Myers, Jacob W	30 Aug. 1727	1 -	E. 1 3		-	Madoc	Ilastings -	regulations 9 July 1796.
Marrion, John – Matthews, George	14 Nov.1825 9 Feb. 1832		E 18	<u>9</u> 9	200	Huntley - Sombra	Carleton - Kent	patentfee and survey paid. S. U. E.
Myers, Jacob W	7 Feb. 1833	— 'ı	2	10		Madoc	Hastings -	ditto.
Mosure, Nicholas -	8 Dec. 1835	-	N.]* 5 & 6.	8		Sombra -	Kent	ditto.
Mosure, Lewis -	28 Oct. 1835		N. 3"	4	-	ditto	ditto	ditto.
Middagh, George -	19 Apr. 1816	; <u> </u>	20&21.	4	-	Caledon -	York	• <u></u>
Miller, Edward -	2 Apr. 1835		s.]* 29& 30.	8	1 -	Sombra	Kent	ditto.
Marsh, Mary -	10 Oct. 1834	·		6	-	ditto	ditto – –	D. U. E.
			5 & 6. ∫ N. ½ 18	13	h	Cimelina	TTolan	
Miller, Poeta -	7 Mar. 1827	1	18. 4 17	14	}	Garrafraxa -	Halton -	ditto.
Merrills, Catherine			∫w.j10	32	200	Collingwood -	1	ditto.
Manhart, Mary -	3 Oct. 1833		Lw.119	. 3	} =	Esquesing -	Halton -	ditto.
M'Donald, Mary - M'Intire, John -	6 Nov. 1834 28 Feb. 1835		24	11 3	\perp	Sombra - Nottawasaga -	Kent Simcoe -	ditto. S. U. E.
Miller, Eliza E	28 Mar.1835	i — ·	30	93	-	Sombra	Kent	D. U. E.
Mitchell, Robert - M'Gregor, Alex	4 Feb. 1830	27 May	E. 1 24	37	100	Landsdown - Beckwith -	Leeds Lanark -	clergy reserve sale, 372.10s.
M'Queen, Alex		—	N. 1 12	2	100	Woodhouse -	Norfolk -	clergy reserve sale, 627. 10s.
Morrow, Alexander Middogh, Benjamir			s. ½ 20 86		200	Hope	Durham - Simcoe -	Clergy reserve sale, 751. S. U. E.
Mills, Joseph –	19 Jan. 1820		28, 20	- 5.	100	Brooke	Kent	militia.
Millar, Adam - "Moss, Peter	<u> </u>	-	N. 1 30	29		Nottawasaga Enniskillen -	Simcoe Kent -	ditto. ditto.
M'Intyre, Joseph -			E. 13 14	9	200	Ross	Lanark -	S. U. E.
M'Naughton, Alex		1 .	13		5-	ditto	ditto	ditto.
M'Arthur, Duncan	-	4	${ w.}{24 \\ w.}{24}$. 5	}	Medonte -	Simcoe -	· ditto.
M'Grigor, Duncan Mitchell David	8 Dec. 1835		18	5	-	ditto	ditto -	ditto.
Mitchell, David - Miller, Jacob -	4 Apr. 1833 10 Oct. 1834		13			Moore - Plympton -	Kent - ditto	ditto.
M'Micking, James	15 May 183	5	1 41	11		Nottawasaga -		ditto.
Miller, Justus - Miller, Luke C	4 Dec 1834	1 -	1 3			Collingwood - ditto	ditto ditto	ditto: ditto.
M'Donell, Ronald	27 Nov.1834	L	21	12		Sombra	Kent	ditto. D. U. E.
M'Millan, Margare M'Dougal, Helen -			23			ditto Orillia	Simcoe	ditto.
<i>c</i>			i	I			1	(continued)

H

269.

NAME	Date of		1	EXTENT A	ND SIT	UATION OF GR	ANT.	
of	the Order in	Date of Patent.		1	1	1	1	REMARKS.
GRANTEE.	Council.		Lot.	Con.	Acres.	Township.	County.	· · · · · · · · · · · · · · · · · · ·
M·Intyre, Mary – Munro, Isabella –	26 Dec. 1834 4 Sep. 1834	1836 : 27 May —	14 - W. 12 7 V. 0	8 3	200 —	Ross Orillia	Carleton - Sincoe -	D. U. E. ditto.
M-Kay, Elizabeth	8 Dec. 1835	-	7 & 9. - E. J 8 & 10.	10	-	ditto	ditto	ditto.
Masters, Catherine M'Naughton, Mary M'Taggart, Deboral M'Kenzie, Lucretia	18 July 1833 8 Dec. 1835 21 Mar. 1833 5 Sep. 1833		30 15 23 7	10 8 8 7		Hungerford - Ross Madoc Belmont -	Hastings - Lanark - Hastings - - Northum-	dītto. dītto. dītto. dītto. dītto.
M-Kenzie, Caroline	-		-22,23, 24.	4		ditto	berland. ditto – –	ditto.
Morgan, Mary – M'Guinn, Leslie – Mann, Patrick –	1 July 1830 2 Aug. 1832 28 Nov. 1835		• 7 w. <u>1</u> 9 Part 2	8 5 12		Plympton - Adelaide - Ramsay -	Kent Middlesex - Lanark -	ditto. discharged soldier. located by Hon. P. Robinson.
M'Neil, William -	6 Dec. 1832	28 May	25 Part 25	13 14	200	Raleigh -	Kent	S. U. E.
Mantle, James -	28 Nov. 1835	-	27	10	140	Huntley -	Carleton -	located by Hon. P. Robinson.
M'Cormick, John -	19 Jan. 1820	30 May	{5 & 6 \E. 1 6	67	500	Gosfield -	Essex	militia ensign.
May, James - Merkley, Jacob H. M'Nearin, William Mann, Timothy -	 28 Nov. 1835		E. 1 24 29 E. 1 2 E. 1 23	9 6 8 12	100 200 100 80	Nissouri – Nottawasaga Bathurst – Beckwith –	Middlesex - Simcoe - Lanark - ditto	ditto. militia serjeant. ditto. located by Hon. P.
Mealy Patrick - Marsalis, Peter - M'Carty, John -	19 Jan. 1820 28 Nov. 1835	31 May	w. <u>1</u> n. <u>1</u> w. <u>1</u> 9	5 10 8	100	Pakenham - Nottawasaga Goulburn -	Carleton – Simeoe – Carleton –	Robinson. ditto. militia. located by Hon. P. Robinson.
Marn, James - M'Laren, Duncan -	4 Feb. 1830	1June	E. 1 13 E. 1 24	10 9	=	ditto Beckwith -	ditto – – Lanark –	ditto. clergy reserve sale,
Mann, Mercy Marsailis, Garret - M'Bride, Thomas - M'Kenney, Thomas	17 Mar. 1836 19 Jan. 1820 - Land Board		1 s. <u>1</u> 22 s. <u>1</u> 3 s. <u>1</u> 17	6 10 4 15		Gosfield - Nottawasaga Dover Mariposa -	Essex Sinicoe - Kent Durham -	50Z D. U. E. militia. ditto. patent fee and survey
Morris, Christeen - M'Closkey, John - M'Pherson, David M'Gaurin, Michael	1821. 30 June 1819 7 July 1831 28 Feb. 1835		20 3 E. 4 4 E. 425	10 9 8 1	200 100	Dover Medonte - Dummer - Ramsay -	Kent Simcoe - Northumberl. Lanark -	paid. D. U. E. discharged serjeant. military emigrant. - located by Colonel
Moran, David -	7 Dec. 1830	June	7	South	103	Big Island -	PrinceEdward	Talbot. Crown land sale,
M'Arthur, Donald M'Leod, Murdock M'Laughlin, John Murphy, Daniel -	19 Jan. 1820 19 Mar. 1836	GJune	w. <u>12</u> 33 28 w. <u>1</u>	base line. 1 Front - 2 1	$ \frac{100}{200} 100 $	Horton - Ross Plympton - Dummer -	Curleton - ditto Kent Northum-	81 2. 10 s. 10 d. militia. ditto. militia serjeant. discharged soldier.
Moss, James M'Hutcheon, Thos. M'Kernan, John -	31 Mar. 1824 2 Aug. 1832 26 July 1832		E. 1 25 E. 1 16 W. 1 26	12 2 4	=	Moore Adelaide - Dummer -	berland. Kent – – Middlesex – – Northum-	discharged seaman. discharged soldier. ditto.
M'Laughlin, Wil- liam.	19 Jan. 1820	9June	s. 1 6	9	-	Mara -	berland. Simcoe -	militia.
M'Cracken, Hugh Murphy, Denis -	2June 1836	10June	N. 1 4 E. 1 2	.0 2	=	ditto Marmora -	ditto – – Hastings –	ditto. located by Hon. P.
Mills, Robert - M'Donell, Doneld Morse, Moses, ns- signee of Wil- liam Marsh.	28 Apr. 1836 19 Jan. 1820 - 56th claim, commission. ers' report,		E. 1 3 S. 1 10 W. 1 4	1 9 Front -	<u>–</u> 46	Ramsay - Thorah - Sidney -	Lanark - Simcoe - Hastings -	Robinson. discharged corporal. militia. regulations prior to July 1796.
M'Donald, Daniel M'Burney, Hugh - Murray, John -	1831. 10 Dec. 1832 24 Apr. 1833 9 May 1836	 11 June	6 E. <u>1</u> 16 41	7 3 8 & 9	200 100 200	Moore Eldon Grimsby -	Kent Durbam - Lincoln -	S. U. E. discharged soldier. - regulations prior to July 1796.
Moore, John Musselman, Fred M'Donald, Finley	2 June 1836 8 Jan. 1835 14 Apr. 1836	13June	N. 416 41 16	4 Erb's-road King-street	50 	Saltfleet - Wilmot - London -	Wentworth - Halton - Middlesex -	ditto. half-fee grant. patent fee and survey paid.
Murphy, Jeremiah	2June1836	-	w. 1 2	2	100	Marmora -	Hastings -	located by Hon. P. Robinson.
M'Clure. Samuel - M'Donald, William	9 June 1836 12 May 1836	=	E 1 3 N. 1 21	7 - 4	=	Medonte - Smith	Simcoe - Northum-	discharged soldier. located by Hon. P.
	19 May 1836 31 Mar. 1836	=	2 n. 1 20	1 3	200 100	Adelaidc - London -	berland. Middlesex - ditto	Robinson. discharged serjeant. located by Colonel Talbot.

· · · · · · · · · · · · · · · · · · ·						UNTION OF CT	1. NPP	
NAME	Date of the Order in	Date of		EATENT A		UATION OF GR		REMARKS.
GRANTEE.	Council.	Patent.	Lut.	Con.	Acres.	Township.	County.	
Mason, John P	5 Jan. 1835	1836: 13 June	3	Dundas-st.	ł	London -	Middlesex -	patent fee and survey paid.
Mosher, Reuben -	7 Oct. 1830		$\begin{cases} \mathbf{E}, \frac{1}{2} & 1\\ & 17 \\ & & 17 \end{cases}$	3	} 150	Sarnia	}Kent	S. U. E.
Miller, John - Madden, Thomas - M'Carrol, Robert -	11 Aug.1831		LE. 124 7 13 s. 1	12 14 8 1	50 200	Moore Emily ditto ditto	Durham - ditto ditto	discharged serjeant. ditto. ditto.
Mills, James -	4 Feb. 1830	14June	14. 19. 4	10	_	Marlborough	Grenville -	clergy reserve sale,
M'Collum, Hugh -	7 Dec. 1830		26	Fifth-street	1	Cornwall -	Stormont -	37L Crown land sale,
MBurney, David	15June1820	_	N.] 23	6	100	Tecumseth -	Simcoe -	10 L 10 s regulations 1 January
MDonald, John -	8 Mar. 1826		4	7	200	Eldon	Durham -	1820. Patent fee and survey
Murray, Joseph -	8 Nov. 1831			5	100	Douro	Northum-	paid.
Mulvogue, Hugh -	7 Apr. 1831	_	w.1 7			Mono	berland. Simcoe	discharged soldier. ditto.
M'Dermid, John - M'Intyre, Archibald	28 Sep. 1832	-	E 1 21 W. 1 1 4 24	4 11 9		Huntley - Otonabee -	Carleton - Northum- berland.	ditto. ditto. free.
M'Intyre, Duncan	·	—	1 34	9	-	ditto – –	ditto	d itto.
M'Pherson, David	13June1836	15June	{ 29 (E. <u>↓</u> 13	1 4	} 300	Adelaide -	Middlesex -	discharged quarter-
M'Ilwain, Baptiste Morrow, Samuel - M'Condra, Thomas Marshall, James -	9 June 1836 24 Nov. 1824		E. 1 E. 1 W. 1 N. 1 4	13 12 5 8	100	ditto – – ditto – – Medonte – Innisfil –	ditto ditto Simcoe - ditto	master serjeant. discharged soldier. ditto. patent fee and survey
M'Clure, James -	23 Dec. 1825	_	E.]*	6	200	Essa	Simcoe -	paid. regulations 31 January
M'Laughlin, Francis		-	14, 15. E.↓ 1	7	100	Mono	ditto	1824. patent fee and survey
M'Gee, James -	8 Apr. 1819	<u> </u>	N.] 8	8		- West Gwil-	ditto	paid. ditto.
Mangin, Matthew	6 Sep. 1832		w. 1	6	-	limbury. Adelaide -	Middlesex -	discharged soldier.
M'Kuy, George - Mitchell, Elisha -	7 July 1831 4 Feb. 1830	 16June	N. 172 W. 116	· 1 4		Medonte - - North Gwil-	Simcoe - ditto	ditto. clergy reserve sale,
M'Carty, Dennis -	9June1836	-	w. <u>1</u> 8	6	-	limbury. Douro	Northum-	56L 5s. located by Hon. P.
Messett, Patrick - Menely, Andrew -	13 June 1836		E. ½ 4 1	1	 200	Caledon - Adelaide -	herland - York Middlesex -	Robinson. discharged soldier. patent fee and survey
Marshall, Alex Melotte, Paul - M'Donald, John - M'Cormick, Shep- herd.	24 Nov. 1823 17 Feb. 1825 19 Jan. 1825 18 July 1833		$5. \frac{1}{2} \frac{4}{29} \\ \frac{26}{16} \\ -16$	8 Sixth-street First-street 1	$ \begin{array}{c} 100\\ 1\\ -\\ 200 \end{array} $	Innisfil – Cornwall – ditto – – Adelaide –	Simcoe - Stormont - ditto Middlesex -	paid. ditto. ditto. ditto. late Lieutenant Royal Navy.
Middleton, William M'Kenna, Bernard	10 Aug. 1832	-	w. 1 E. 1	4	100	ditto ditto	ditto – – ditto – –	discharged soldier.
M'Hugh, Peter - M'Lean, Alexander Martin, James -	7 Dec. 1830 14 Apr. 1836	17 June	w. 1 1 87	5 First-street Talbot-rd.		ditto Cornwall - Malabide -	ditto Stormont - Middlesex -	ditto. Crown land sale, 11 L located by Colonel
M'Gowen, Hugh - M'Clure, David -	18 Feb. 1836 21 Dec. 1825		N. 1 19 W. 1 15	7 6	100	S ^{ul} Sherbrooke Essa	Lanark – Simcoe –	Talbot. military emigrant. patent fee and survey
Miller, Robert - M'Ewan, Duncan -	23 July 1832 4 Feb. 1830	18June	w. j 5 j 21	2 10	=	Adelaide – Beckwith –	Middlesex - Lanark -	paid. discharged soldier.
M'Donald, Peter -		-	E. 1 27	2	—	Whitby -	York	50 L clergy reserve sale,
Mitton, Edmond -	16June 1836	, 1	10	Middle-rd.	100	Howard -	Kent – –	100 L located by Colonel
Morgan, Elizabeth Miller, Joseph -	17 Feb. 1825 4 Feb. 1836	20 June	7 s. ½ 27	2 13	200 100	Flos London -	Simcoe - Middlesex -	Talbot. D.U.E. located by Colonel
M'Intyre, Malcolm	14 Apr. 1836		N. 1 4	Long-		Ekfrid	ditto	Talbot. ditto.
Mitchell, Ephr. C. Moore, John – M'Arthur, William	13 June 1836 19 Jan. 1820 18 Jan. 1834		118 E. <u>1</u> 12 7	wood-road. Talbot-rd. 2 11	200 100 200	Bayham - Enniskillen - - West Gwil- limbury.	ditto Kent Simcoe -	ditto. militin. patent fee and survey - paid.
M'Donell, Mary - Miller, Elizabeth -	26 Aug. 1818 11 July 1833	_	Part 16 Part 11	8 14		Ross Brooke -	Carleton - Kent	D. U. E. ditto.
Marsh, Christine - M'Donough, Mich' M'Tavish, John -	27 Aug. 1833 21 June 1832 4 Feb. 1830	21 June	29 E. 4 W. 17	3 3 9	100	Plympton - Adelaide - Beckwith -	ditto - Middlesex - Lanark -	ditto. discharged soldier. clergy reserve sale-in
								lieu of W. 1 17, 9 Con., Bathurst. (continuca)

269.

(continuca)

J.								
NAME	Date of the Order in	Date of		EXTENT AN	D SITU	JATION OF GRA	NT.	REMARKS.
of GRANTEE.	Council.	Patent.	Lot.	Con.	Acres.	Township.	County_	
	20 June 1836	1836 : 21 June	23 28	King-street Dundas-st.	<u>}</u> sq. lks	London - ditto	Middlesex - ditto	patent fee and survey paid. ditto.
Matthews, Edward Morey, Samuel - M·Lean, George -			s. 1 28 N. 1 30		21.710 100	Nottawasaga Oro	Simcoe - ditto	militia. –- patent fee and survey
M'Guire, Patrick M'Dongull, David Morden, William - M'Masters, Ewen	27 June 1833 9 Dec. 1826 6 Nov. 1834 6 Feb. 1823		E. 19 44 5 E. 13	10 West - 9 1	200 	Vespra – Flos – – Collingwood Caledonia –	ditto ditto ditto Prescott -	paid. discharged soldier. discharged coxswain, R.N. discharged artificer. patent fee and survey paid.
Murray, John Monaghan, James M'Gowan, Robert Moore, George M'Lean, Archibald Mosher, Nicholas -	8 Aug. 1833 8 Nov. 1832 20 Oct. 1832 23 July 1832 29 April 1831 19 Jan. 1820	-	29 w. 1 15 Part 21 56 1 4 10	12 7 14 2 5 and 6 15	200	Zorra Vespra - ditto Medonte - Caledon - Tilbury, East	Oxford - Simcoe - ditto ditto York Kent	discharged serjeant. discharged soldier. ditto. ditto. ditto. militia.
MKenzie, John -		. –	$ \begin{array}{c} 14 \\ s.1 \\ 16 \\ x.1 \\ 20 \\ x.1 \\ x.1 \\ 20 \\ x.1 $	∫ 9 ∫ 10	500	Mara	Simcoe –	militia quarter-master.
M'Cleran, Hugh - Monro, George - M'Nally, James -	26 July 1820 7 Dec. 1830 Land- board, 1821.	-	x. <u>122</u> 14 5 22	10 5 Toronto-st. 6	50 1 200	Caledon - Port Credit - Cumberland	York ditto Russell -	free. Crown land sale, 40 L patent fee and survey paid. S. U. E.
M'Gillis, Donald - Mowat, John - Mason, David - M'Leay, John - Miller, John -	7 Feb. 1833 6 Sept. 1833 3 April 1819 27 June 1833 30 June 1819	28 June	w.1 18	6 } 11 9 1 6	100 —	Enniskillen - Richmond - Trafalgar - Warwick - Chinquacousy	Kent	discharged serjeant. discharged soldier. discharged seaman. patent fee and survey
Moorhead, James Martin, Richard – Marsalis Peter –	6 Sept. 183 20 June 1830 14 Nov. 1821	2 1 July	N. 1 53 A tract E. 1 22,	1 7	202 200	Medonte On GrandRiver Nasagiweya -	Simcoe - Haldinand - Halton -	paid. discharged corporal. Indian land claimant. S. U. E.
M'Donald, Neil – M'Mahon, James – M'Mahon, William Moody, Martin – M'Donell, John – M'Nee, Colin –	7 July 1836 18 July 1834 2 Oct. 1834	8 July 9 July	23. w. j 18 15 n. j 12 30 23 E. j 2	4 14 13 5 7 12	$ \begin{array}{r} 100 \\ 200 \\ 100 \\ 200 \\ \hline 100 \end{array} $	Caledon - London - ditto Enniskillen - Verulam - Nissouri -	York Middlesex - ditto Kent Durham - Oxford -	discharged artificer. S. U. E.
M'Intosh, William M'Donell, Angus - Mendell, Wm. F	28 May 182	B 16 July		5 7 Gore -	200 300 100	Toronto - Belmont - - Between Be- verly&Puslinch		Crown land sale, 65 l.
M'Gennerty, Denni Matthews, Abner - M'Rory, Thomas - M'Kay, John - Meredith, John - M'Laughlin, Wm. Miner, Salmon - M'Guire, John - M'Neil, William -	7 July 1836 26 Oct. 182 4 Feb. 1836 19 Jan. 1826 7 Dec. 183 4 Oct. 183	3 20 July 5 22 July 0 23 July 0 25 July 2	A tract E. 1 19 24 E. 1 23 1 N. 1 17	5 14 Front - 11 9		Flos Brantford - Erin Whitchurch - Esquesing - Colchester - Moulton - Iunisfil - Raleigh -	Simcoe Wentworth - Halton - York -	reg ^{ns} 31 January 1824. clergy reserve sale, 250 <i>l</i> . militia. ditto.
M'Nab, Archibald M'Nab, Allan M'Kay, John Miller, Robert Mighells, Flor. H. Moore, William May, Mary - Merrill, Lewis	24 Mar. 183 17 Nov. 181	5 28 July 9 6 5 29 July 2	5 8 & 9 3 5. 1 4 A tract	8 3 1 2 - 7 7	$\begin{array}{c} 200 \\ 320 \\ 200 \\ 100 \\ - 63 \\ 200 \\ - 63 \\ 200 \\ - \frac{1}{2} \\ + \frac{1}{2} \\ \end{array}$	MacNab ditto Elzevir - Innisfil - Brantford - Nottawasaga Collingwood London -	Carleton ditto - Hastings Simcoe Wentworth Simcoe ditto - Middlesex	 patent fee paid. ditto. discharged artificer. frec. Indian land claimant. S. U. E. D. U. E. - patent fee and survey paid.
Montgomery, Jess Montgomery, Arch Moore, Peter M'Cann, Rachel M'Gillis, Nancy, as signee of Donald Ross.	1. 28 Feb. 183 - 28 Mar. 183 - 5 Feb. 183 5- -79th claim	11 — 13 — 15 — 1, 30 July	36 32 31 2 7 8	7 3 8	200	Nottawasaga ditto ditto Cumberland Cornwall -	Simcoe ditto - ditto - Russell Stormont	 S. U. E. ditto. ditto. D. U. E. - patent fee and survey paid.
M.Leod, Catherine	e 21 Mar. 182		s. 1* 11 & 12.		200	Colchester -	Essex -	D. U. E.
Notson, John Neill, Esther Nelles, John Nelles, Abraham Nelles, Mary A. Nortop, George	- 27 Sept. 183 - 14 April 183 - 23 Dec. 183 - 27 Mar. 189 - 21 Feb. 189 - 19 Jan. 182	5 18 Apri 5 16 May 9 17 May 1 18 May	1 18 7 A tract 7 21 7 13	3 1 6	- 325 200 - 100	Plympton Adelaide OnGrand Rivo Warwick Enniskilien Moore -	r Haldimand Kent -	- D. U. Ĕ.

	1	1	·					<u></u>
NAME of	Date of the Order in	Date of		EXTENT AN	ND SIT	UATION OF GR	ANT.	REMARKS.
GRANTEE.	Council.	Patent.	Lot.	Con.	Acres.	Township.	County-	
Nirding, Catherine Nagle, Michael -	28 April 1835 28 Nov. 1835	1836 : 27 May 30 May	{Part 27 {Part 26 E. 1 19	$\left.\begin{array}{c}9\\10\\5\end{array}\right\}$	100	Albion Bathurst -	York Lanark -	soldier's widow. located by Hon. P.
Nagle, Garret - Nichol, John - Nappen, Trueman Nunan, Charles -	4 Feb. 1836 19 Jan. 1820 12 May 1836	1 June 3 June 10 June	27 w.j 1 w.j 20 Part 29	10 11 8 10	92 100 —	Ramsay – Beckwith – Belmont – Verulam –	ditto ditto Northumberl. Durham -	Robinson. ditto. military emigrant. militia. located by Hon. P.
Nichol, Stephen -	13 July 1819	13 June	12	7		Smith	Northumberl.	Robinson. patent fee and survey
Nagle, Gerard -	28 Nov. 1835	-	E. 1 26	9		Ramsay -	Lanark -	paid. located by Hon. P Robinson.
Nelson, Thomas - Nadeau, John - Nelles, Mary - Nelson, John -	10 May 1820 5 Sept.1833 20 May 1817 14 Nov. 1831	18 June 24 June	14 27 Parts 13 & 14	5 3 10 1	200 100	Otonabee - Marmora - Enniskillen - -Gwillimbury, West.	Northumberl. Hastings - Kent Simcoe -	free. discharged artificer. D. U. E. discharged soldier.
Nesbitt, James - Newcomb, Eliakim Nickerson, Eleaz. F. Orser, Jesse -		28 July	W. 1 4 62 A tract E. 1 21	1 Talbot-road	200 478 200	Toronto - Oxford - Brantford - Dawn	York Kent Wentworth - Kent	patent fee and survey paid. located by Col. Talbot. Indian land claimant. S. U. E.
Osborne, Nathaniel Odel, John – – Outwater, Elizabeth O'Bryan, Catherine Ogden, Jane – Orchard, Mary – Orser, Joseph – O'Brien, Timothy	19 Jan. 1820 27 Nov. 1834	27 May	292 N. <u>1</u> 3 E. <u>1</u> 17 E. <u>1</u> 12 3 30 15 24 W. <u>1</u> 0	$1 \\ 11 \\ 13 \& 14 \\ 12 \\ 10 \\ 1 \\ 5 \\ 9$	100 200 — —	Huntley - Moore Enniskillen - Chatham - Sombra - Enniskillen - Sombra - Ramsay -	Carleton - Kent ditto ditto ditto ditto ditto Lanark -	militia. ditto. D. U. E. ditto. ditto. ditto. S. U. E. located by Hon. P.
Olmstead, Ephraim O'Brien, James - Ondercunk, Fred. O'Keefe, Patrick -	19 Jan. 1820 28 Nov. 1835	31 May 1 June	w. <u>1</u> 20 s. <u>1</u> 30 s. <u>1</u> 30 w. <u>1</u> 15	6 9 11 11		Ross Nottawasaga ditto Ramsay -	ditto Simcoe - ditto Lanark -	Robinson. militia. ditto. ditto. located by Hon. P
O'Regan, John - O'Regan, Daniel - O'Reilly, Michael O'Keefe, James - O'Donald, Patrick Overholt, John - Oliver, George - O'Brien, John -	12 May 1836 9 June1836 26 May 1836 19 Jan. 1820 20 June 1836	15 June 18 June	E. 12 140	5 5 1 6 Talbot-road 2 York-street		ditto ditto ditto Otonabee - Medonte - Houghton - Marmora - London -	ditto ditto ditto Northumberl. Simcoe - Norfolk - Hastings - Middlesex -	Robinson. ditto. ditto. ditto. ditto. discharged soldier. located by Col. Talbot. militia. patent fee and survey
O'Donell, John – O'Connor, Patrick O'Brien, John –	22 May 1832 6 Sept.1832 12 June 1823	_	N. 112	13 7 Charlott e- st.	100 	W.Gwillimbury Sunnidale - Peterborough	Simcoe - ditto Northumberl.	paid. discharged soldier. ditto. patent fee and survey paid.
Owen, Richard, as- signeeofCornelius Sullivan.	-68th claim, commission- ers' report, 1829.		w. <u>1</u> 27	7	100	Albion	York	ditto.
Osburn, Nathan - Powell, Francis - Pudney, Robert - Phillips, James - Parrent, Joseph - Paul, Anson Peltier, Alexis - Papst, John Porterfield, George Pratt, Francois - Pratt, Theodore -	3 Oct.1797 4 Feb.1830 6 Sept.1832 18 May 1833 6 Nov.1834 3 Mar.1836 19 Jan. 1820 19 Dec. 1833 10 Aug.1832 19 Jan. 1820	9 April 13 April — — —	Part 1 16 w. <u>1</u> 7	3 12 5 11 1 1 10 1 3 3 3	$ \begin{array}{c} 200 \\ 100 \\ - \\ 200 \\ - \\ 100 \\ - \\ 200 \\ 100 \\ 48 \\ 58 \end{array} $	Scarborough Goulburn - Oro Brooke - ditto Ekfrid - Colchester - Sarnia - Sandwich - ditto	ditto Carleton - Sincoe - Middlesex - Kent Middlesex - Kent - Essex Middlesex - Essex ditto	ditto. clergy reserve sale, 48 <i>l</i> . discharged soldier. S. U. E. discharged artificer. located by Col. Talbot. militia. S. U. E. discharged soldier. militia. ditto.
Parlow, John - Papts, John, de- visee of Adam Papts.	23 Oct. 1835 -25th claim, commission- ers' report, 1827.		6	4 } 3	200 —	Sombra - Osnabruck -	Kent Stormont -	S. U. E. reg ^{as} prior to July 1796.
Phelan, Mary - Peach, John - Peck, James - Pettingell, Martin Peters, Stephen - Peebles, Archibald Price, Abraham -	28 April 1836 24 Mar. 1831 6 Oct. 1831 18 July 1834 24 Mar. 1835 6 Dec. 1832 17 Mar. 1836	10 May 19 May 24 May 	E.] 14 3 5 18 E.] 2 E.] 7 26 W.]*26,	$\left. \begin{array}{c} 3\\9\\9\\1\\2\\6\\1\\3\end{array} \right\}$	100 200 	Douro Chatham - ditto Harvey - Sarnia Warwick - Dawn	Northumberl. Kent ditto Northumberl. Kent ditto ditto	discharged soldier. S. U. E. ditto. ditto. ditto. ditto. ditto. ditto.
Phillips, John – Peebles, Alexander Pearsall, Ann – Perry, Mary – 269.	6April1836 6 Dec. 1832 4 Sept.1834 7 Feb.1833	25 May	27. 13 16 17 25	Talbot-road 1 2 8		Southwold - Warwick - Plympton - ditto	Middlesex - Kent ditto ditto	located by Col. Talbot. S. U. E. D. U. E. ditto. (continued)

269.

и З

NAME	Date of	Date of		EXTENT AN	d siti	JATION OF GR.	ANT.	REMARKS.
of GRANTEE.	the Order in Council.	Patent.	Lot.	Con.	Acres.	Township.	County.	
almer, Thomas -	26 Nov. 1823	1836 : 23 May	31	 Сі	200	Verulam -	- Northumber-	S. U. E.
eterson, Samuel -	19 Jan. 1820	27 May	s. 19	5	100	Collingwood -	land. Simcoe	militia.
Pollard, Francis -	-	-	N. 1 36	11 3	200	Nottawasaga - Erin	ditto – – Halton – –	ditto. regulations, 31 Jan. 1824
Palmer, Jonathan – Pettit, Robert –	17 Mar. 1825 10 Mar. 1819	=	14 w. ½ 1	3 0	100	Trafalgar -	ditto	patent fee and surv paid.
Palmer, Hazleton -	4 Dec. 1834	-	50 (E. j. 0)	4	200	Enniskillen -	Kent	S. U. E. ditto.
Putnam, Jacob -	18 Feb. 1824	-	Land 7.	15	-	Garrafraxa -	Halton	
Putnam, Henry -	9 May 1821	·	$\{w, \frac{1}{2}, 7\}$ and 8.	16	_	ditto Collingwood -	ditto – – – Simcoe –	ditto. ditto.
Park, Milo Prindle, Drury -	12 June 1884 4 Dec. 1834		6 17	4		Enniskillen -	Kent	ditto.
almer, Daniel -	22 Feb. 1834	—	23	10	-	ditto	ditto – –	ditto. discharged artificer.
latt, Wilson -	2 Oct. 1854	- 1	25	2 12		Nottawasaga - ditto	Simcoe	S. U. E.
latto, Cornelius - latrick, Hannah -	24 Mar. 1835 4 Sep. 1834	-	\$1 9	7		Enniskillen -	Kent	D.U.E.
ickard, Elijah -	28 May 1832	<u> </u>	3	5		Dover	ditto	S. U. E.
Phillips, Jehiel -	19 Jan. 1820	S0 May	32	3	-	Nottawasaga -	Simcoe	militia serjeant. ditto.
rimer, Peter -	-		E. 1 32	9 2	100	ditto – – ditto – –	ditto	ditto.
Park, David	23 Dec. 1835	S1 May	E. J 31 a tract		58	Brantford -	Wentworth -	Indian land claimant.
auling, Wm. Y.	27 Oct. 1834	- 1	15	2	200	Plympton -	Kent	S. U. E. located by Hon. P. I
Phelan, John -	28 Nov. 1835	1 June	E. 1 18	1	100	Ramsay -	Lanark	binson.
Philips, Peter -	19 Jan. 1820	S June	24	6, 7 & 8	1 -	Mariposa -	Durham - York	militia. discharged soldier.
Pardon, William -	28 June 1852	6 June	E. 14	4 5	200	Brock Medonte -	York Simcoe	militia serjeant.
Powell, Jacob -	19 Jan. 1820	9 June 10 June	20 5. <u>1</u> 7	3 9	100	Mara	ditto	ditto.
omaville, Joseph - ost, Sarah	3 April 1854	10 June	6	7	200	St. Vincent -	ditto	D.U.E.
arkes, Jason -	10 Mar. 1834	-	16	5		Plympton -	Kent	S. U. E. militia.
itts, Cheseley -	19 Jan. 1820		w. 16	1	100	Mulmur - Lobo	Simcoe Middlesex -	ditto.
ayette, Joseph - awling, Ruth -	19 Aug. 1833	14 June 15 June	N. 1 13 10	11	200	Sarnia	Kent	D. U. E.
otts, Thomas -	4 Mar.1824		s. 3 9	10	100	Hungerford -	IInstings -	discharged soldier.
Peterson, Leah - Pegley, Robert -	6 Jan. 1827 2 Aug. 1832	16 June	8 20	11 1	200	ditto Adelaide -	ditto Middlesex -	D. U. E. late quarter-master,
Parant, Hypolite -	19 Jan. 1820		w. 1 17	G	100	Sarnia	Kent	Vetcran Battalion. militia.
Pence, Frederick -			w. 1 29	3	200	Marmora – ditto – –	llastings - ditto	ditto. S. U. E.
Purdy, Joseph -	5 Feb. 1835 19 Jan. 1820		26 E. <u>1</u> 29	3 2	100	ditto	ditto	1
Powley, Francis - Park, Wm. A	19 June 1836			Dundas-st.	4	London -	Middlesex -	patent fee and sur paid.
Pettir, John	19 Jan. 1820	21 June	w. 1 1	10	100	Collingwood -	Simcoe	militia.
Palmer, Daniel -	17 Mar. 1836	» —	24	5	200	ditto	ditto	S. U. E. patent fee and sur
Parker, Jeremiah -	18 June 1817	' —	E. 1 2	1	100	Monaghan -	land.) naid.
Phair, William -	12 June 1839		7	4	200	Clarke	Durham -	discharged serjeant.
Ponton, Mongo -	4 Aug.1831	22 June	۶ 7 ۱ 14	12] 13]	400	Seymour -	Northumberl.	free.
Parish, Horace -	19 Jan. 1820		14		200	Enniskillen – Marmora –	Kent Hastings -	militia serjeant. S. U. E.
Purdy, Samuel D Powell, John -	12 July 1820 7 Dec. 1830		26 7	Port-street	1	Port Credit -	York	Crown land sale, 14 l.
Pilsworth, Joseph -	-	27 June	3{	Wellington- street.	sq.lks 25,10		Wentworth -	Crown land sale, 12 l.
Perrin, Thomas -	27 June 1836			Front -	151		ditto Kent	Crown land sale, 25 l.
Papineau, Louis - Pertingall, Joseph -	7 Dec. 1830 5 Jan. 1835	•	12, 18	9	200		ditto	S. U. E.
Post, Isaac, assigned of Serjeant Bogle.	- 36th claim	, 9 July		4	100			- military claimant.
Peterson, Samuel -	ers' report.	1 12 July		6	200		Kent -	
Peterson, Elizabeth	1	1		6	-	ditto ditto	ditto ditto	
Peterson, James -		-	11, 12)	1 15	-	1	ditto -	D. U. E.
Peterson, Sarah -		20 July	a tract	6	104	ditto – Brantford	Wentworth	
Pickell, Francis - Palmer, James -	. 7 July1336 19 Jan. 1820	0 22 July		13	100	Hungerford	- Hastings -	- militia.
Pruter, Julia -	28 Oct. 183	3 26 July	25	10	200	Collingwood		- D. U. E. - ditto.
Pruner, Polly Quinn, Timothy		SO July 5 1 Jun		74	100	Nottawasaga Ramsay	- ditto [.] - - Lanark -	located by Hon. P.
Quig, John -	. 10 Jan. 1839	2 0 Jun	e w. 3 8	4	-	Sarnia -	- Kent - - Hastings	 binson. discharged soldier. located by Hon. P.
Quinlan, John	. 2 June 1850		-	3		Marmora Medonte	- Simcoe -	 binson. discharged soldier.
Quail, Thomas Quin, Christopher			e N. 1 23	9	-	Smith -	- Northumberl	ditto.
Quant, Henry	. 5 Mar. 182	3 18 Jun	e [E.]*] [20, 27]		20		- Kent -	- S. U. E.
Quider, William	. 16 June 183	6 14 Jul 3 4 Apr			- 4		- Haldimand - Durham	- Indian land claimant. - D. U. E.

GRANTEE Control Faster Lst. Con. Aeres. Torusip. County. Ransfer, Willing - 14 Sep. 138 5 Agr. 4 3 200 Mainur Sincce							*			~~~~~~~~~~~~~~~~~~~~~~~~~~~~~~~~~~~~~~~
GRANTEE Council, Patenti Lat. Con. Acra. Tormakip, County, Kall MARAS Bausier, William 14 Sen 1820 6 Apr. 4 3 200 Mulmer Sinces Sin	-		Date of		EXTENT	AN	D SITI	JATION OF GR	ANT.	
Bansier, William 1 459, 1825 6 Apr. 4 4 3 200 Malnur Sinces S. U. Z. patch with the start of start o			Patent.	Lot.	Con.		Acres.	Township.	County.	REMARKS.
$ \begin{array}{c} \begin{array}{c} \begin{array}{c} 1 \\ 1 \\ 1 \\ 1 \\ 1 \\ 1 \\ 1 \\ 1 \\ 1 \\ 1 $										patent fee and survey
Boss, Alcxander 19 Jan. 1820 11 Apr. 10 Jan. 1820 11 Apr. 500 Gosfield Esson - militin. Rohins, Robert 7 Dec. 1830 13 Apr. 23 21 20 30 Enniskillen Esson - D. U. E. SU E. Rohins, Robert 1 Bay. 1820 14 Apr. 7 4 200 Warwick Kent S. U. E. militin. Rowland, William 11 Aug. 1831 15 Apr. 5 1 6 - Jilliah - - Adjulah Sincee - militin. Heutemart, Royal N Rowland, William 11 Aug. 1831 14 My trant - - - Jilliah -	Randell, Elizabeth	23 July 1830	7 Apr.	25 93	4 13		200	Melancthon -	Simcoe -	free. D. U. E.
Robins, Mary - <	Rose, Alcxander -	19 Jan. 1820	11 Apr.	19	5		500	Gosfield -	Essex	militia.
Robins, Robert - 11 Mary 1255 14 Apr. 7 4 100 Varwick - Kent - N. U. E. Ross, Richard C 27 Oct. 1829 - 15^{+} Apr. 5 6 7 923 Medonte Sincee militia. Ross, Richard C 27 Oct. 1829 - - - - 100 Octeheter - Escure - militia. Rowind, William 11 Aug. 1831 - - - 200 Brantford Wentworth - militia. Rowind, William 11 Apr. 1833 20 May - - - 200 Brantford Wentworth - militia. Raumodi, Marger, Sandi - 10 Jan. 1820 10 May x. $\frac{1}{2}$ 30 7 100 Marmor - Hator - Non-commission and transk - Non-commission and transk - Non-commission and transk - - - - - - - - - - - - -<			13 Apr.	-3town	11 	-				D. U. E. Crown land sale, 65 l. 5 s.
Ross, Richard C 27 Oct. 1832 - 14.21.8 8 923 Medonte - Simcee - lieutenant, Royal N Rowland, William 11 Arg. 1831 - - 16.9 μ - -	Robbins, Robert - Rowland, Thomas			7 5.36	5		-			
Rowind, William 11 Aug. 1831 - s. 1 9 100 Ops - Durham discharged soldier. Rowind, Xugaret 23 Aug. 1831 Ayr. 4 - - 200 Bantford - - - 200 Bantford -<	Ross, Richard C	27 Oct. 1832	-	14,21,28 -16, pt.	8		∫ 923 ∫	Medonte -	Simcoe -	lieutenant, Royal Navy.
Arose, Andrew16 June 183018 And y1 a tract200BrankfordWentwerhIndian land claimanRamdohi, Xurjuxeti10 Ang10 May14dito-dito.Redman, Robert10 Jan. 182024 May x_{14} 10B200Garanfraxa.Halton-G.U.E.Redman, Robert10 Jan. 182024 May x_{11} 18100Ramsay-Indian land claimanRedman, Robert10 Jan. 182024 May x_{11} 10Ramsay-Indian land claimanRessequire, Timothy22 June 1823-216200Dava-Note-Ressequire, Timothy22 June 1823-216200Dava-Non-commissions of Queen's RangersRoss, Locard-19 Jan. 182028 May x_{1} 3500Plympion-Kent-Non-commissions of Queen's Rangers.Ross, Locard-19 Jan. 182028 May x_{1} 3100Malden-Essexclaicharge delder.Ross, Locard-19 Jan. 182028 May x_{1} 3100Malden-Suceclaicharge delder.Ross, Locard-19 Jan. 182029 May x_{1} 3100MaldenRoss, Locard-19 Jan. 182029 May x_{1} </td <td></td> <td></td> <td>18 Apr.</td> <td>s. 1 1</td> <td></td> <td></td> <td></td> <td></td> <td></td> <td> patent fee and survey</td>			18 Apr.	s. 1 1						patent fee and survey
Ruttan, David 11 Apr. 1633 20 May $\begin{bmatrix} 2 & 1 & 3 \\ 2 & 2 \\ 2 & 2 \\ E & 3 \end{bmatrix}$ B 200 Garrafraxa - Halton S. U. E. Redman, Robert - 19 Jan. 1820 24 May $E + 1$ 100 Ramsay - Lanark militia. Redewood, Phoebe 7 Aug. 1834 25 May 23.34 6 200 Dawn Lanark militia. Rabideaux, Jean B. 4 Feb. 1830 27 May s. § 73 6 100 Malden Essex - olergy reserve Ross, Leonard - 19 Jan. 1820 28 May r. s. § 1 16 - Chatham - Kont - nilitia. Northwash - St. U. E. Rowe, George - 7 Feb. 1833 - 12 12 1200 Ramsay - Lanark - St. U. E. - of goffeld - St.	Randolph, Lydia - Raymond, Margaret	12 Nov. 1827 2 June 1819	17 May	11 26	67	-	_	Moore	Kent ditto	Indian land claimant. D. U. E. ditto.
$ \begin{array}{c} \text{Medman, fockert - 19 Jan. 1820} & 24 May & 24 10 & 8 & 100 \\ \text{Raymer, Samth - 27 June 1833} & -2 & -2 & -2 & -2 & -2 & -2 & -2 & -$	Ruttan, David -	11 Apr. 1833	20 May	3	B D F		200	Gartafraxa -	U	
Ressequire, Timothy $22 June 1825$ $26 May$ $\left[\frac{29}{29}, 30 \\ 14 \\ 14 \\ 10 \\ 10 \\ 10 \\ 10 \\ 10 \\ 1$	Raymer, Sarah -	27 June 1833		E. J 19 21	86			Dawn	Kent	D. U. E.
Rabidenux, Jean B. 4 Feb. 1830 27 May s. $\frac{1}{2}$ 7 6 100 Malden Essex - - clogy reserve 021 Jos. Ross, Colin - 23 May $\frac{1}{2}$ $\frac{1}{2}$ 16 - Chatham - Chatham Kent - Dillin. Sincee Coll and the second of the second o	Ressequire, Timothy	22June 1825	26 May	f 29, 30	13		} 500	_		- Non-commissions officer,
Moss, Leonard19 Jan. 182029 May $k \neq 2$ 16-ChathamKent-militiaRows, George7 Feb. 1833- $k \neq 4$ 14100TecumsethStute <t< td=""><td>Rabideaux, Jean B.</td><td>4 Feb. 1830</td><td>27 May</td><td>s. 1 73</td><td>6</td><td></td><td>100</td><td>Malden -</td><td>Essex</td><td> clergy reserve sale,</td></t<>	Rabideaux, Jean B.	4 Feb. 1830	27 May	s. 1 73	6		100	Malden -	Essex	clergy reserve sale,
Ryan, Cornelius28 Nov. 1835-w. $\frac{1}{2}$ 100RamsayLanark-Richely, Andrew19 Jan. 182030 Mayw. $\frac{1}{2}$ 2511-BelmontNorthumberl.Rae, James-19 Jan. 182030 Mayw. $\frac{1}{2}$ 2511-BelmontNorthumberl.Rutherford, Joseph18 June 161731 Mayw. $\frac{1}{2}$ 25Cavan-Durhamacted by HoRoike, Richard-29 Apr. 1824-w. $\frac{1}{2}$ 6-Adjalaacted by HoRoike, Richard-29 Spt. 1834-w. $\frac{1}{2}$ 6-AdjalapaidRoike, Richard-29 Spt. 1834-w. $\frac{1}{2}$ 8-Tecumsethdittoacted by Col. TalbRoike, Richard-31 Mar. 1835 $\frac{1}{2}$ 200MadocHastingsS. U. E.Ioented by Col. TalbRowe, John-31 Mar. 18351314100More -Kent-Iieut. Indian departRobusenu, George-3 Apr. 1834-(13, 141400AdelaideMiddlesexIieut. Rida mepartRobus, John-12 July 1831-No 71Corwa had sale, 106Robus, John-29 Oct. 1833-No 71Northumberlaut, R	Ross, Colin Rowe, George - Rousehorn, Hannah	22 July 1824 7 Feb. 1833 11 Feb. 1836		28 N. <u>1</u> 4 12	9 14 1		200 100	Belmont - Tecumseth - Nottawasaga	Northumberl. Simcoe -	militia. S. U. E. discharged soldier.
$\begin{array}{llllllllllllllllllllllllllllllllllll$	Ryan, Cornelius -	28 Nov. 1835	-	w.1 4			100			located by Hon. P.
Rutherford, Joseph18J une 18131 Mayw. $\frac{1}{4}$ 1110—Cavan -Durhampaid. ditto.Reilly, William - Rorke, Richard - 29 Sept.183429 Apr. 1824—w. $\frac{1}{2}$ 26—Adjala - Tccumseth -Simcoepaid. ditto.Rorke, George - Rowke, John - Rowley, Mary - Buttan, Margaret - 29 Oct.1835-s. $\frac{1}{3}$ 138100ditto <td>Rae, James</td> <td>28 Nov. 1835</td> <td> <u> </u></td> <td>w. 1 21</td> <td></td> <td></td> <td>_</td> <td></td> <td></td> <td>militia. located by Hon. P.</td>	Rae, James	28 Nov. 1835	<u> </u>	w. 1 21			_			militia. located by Hon. P.
$\begin{array}{cccccccccccccccccccccccccccccccccccc$		i.	31 May	f			-		Durham -	patent fee and survey
Ranken, Thomas12 June 1832 $ E$ i^{2} <	Rorke, Richard -	29 Sept. 1834	=	-N.W. 3			_			ditto.
Rowe, John - Rowley, Mary - Rowley, Mary - 3 Dec. 183531 Mar.1836 - 3 Dec. 1835 $25, 26.$ N, 430 30 2 200Malahide - SimcoeMiddlesex - Simcoe - ditto -Iocated by Col. Talb D. U. E. ditto -Rousseau, George - Rousseau, George - Robinson, Thomas Rowley, John - Robinson, Thomas Rowley, John - Rahilly, Timothy - Raped, Stephen Range, James -23 Oct. 1833 - 20 Oct. 1833 - 12 July 1831 - 20 Oct. 1833 - - 12 July 1831 - Robinson, Thomas - 20 Oct. 1833 - 20 Oct. 1833 - 20 Oct. 1833 - 20 Oct. 1833 - - 20 Oct. 1833 - 20 Cot. 1833 - 				İ.	1				ditto	regulations 1 January 1820.
Rowley, Mary-3 Dec. 1835-162200NottawasagaSimcosDurbarRuttan, Margaret-28 Oct. 1835-3211-dittodittoditto -Rousseau, George3 Apr. 1834- $\begin{bmatrix} 13, 14\\ 12, 415 \end{bmatrix} \\ 4 \end{bmatrix}$ 4500Moore -Kent-dittoditto -Radeliff, John-28 Oct. 1833-13, 141400Adelaide-Middlesex-lieutenant, Royal N.Robinson, Thomas28 Oct. 1833-13, 141100Ops-Durham-discharged soldier.Rowley, John-3 Nov. 1831 $x, 70$ 1-Flos-Simcoe-ditto.Robb, John-7 Dec. 18301 June106120Cayuga-Haldimand-Crown land sale, 105Robb, JohnNottawasagaNothawasagaRobb, JohnNothawasagaNothawasagaNothawasaga-Robb, John-7 Dec. 18301 JuneNothawasagaNothawasagaNothawasagaNothawasagaNothawasagaNothawasagaNothawasaga <td< td=""><td></td><td></td><td></td><td>25, 26.</td><td></td><td></td><td>i</td><td>· · · · ·</td><td></td><td></td></td<>				25, 26.			i	· · · · ·		
Radeliff, John28 Nov. 1833- $13, 14$ 1400AdelaideMiddlesex-Radeliff, John-28 Oct. 1833-13, 141400Adelaide-Middlesex-Robinson, Thomas12 July 1831Nov. 1831Part 1411100OpsMiddlesex-Robinson, Thomas3 Nov. 1831Nov. 1831-Nov. 1831discharged soldier.Robb, John106120Cayuga-Haldimand-Robb, John106120Cayuga-Haldimand-Rabilly, Timothy-28 Nov. 1835-E. $\frac{1}{2}$ 235-ditto-Nortant asle, 105Reynolds, Ebenezer19 Jan. 18203 June21,22,238-ditto-ditto-Range, James-21 July 18316 June158200DummerNothun-Raymond, Stephen14 Apr. 183610 JuneN. $\frac{1}{4}$ 131100CarradocMiddlesex-located by Col. TalkRoss, George-4 Feb. 1836-162-EldonNiddlesexRoach, Patrick12 July 1832162-EldonNothun </td <td>Rowley, Mary - Ruttan, Margaret-</td> <td>3 Dec. 1835</td> <td> I</td> <td>16 32</td> <td>2</td> <td></td> <td>200</td> <td>Nottawasaga</td> <td>Simcoe -</td> <td>D. U. E. ditto.</td>	Rowley, Mary - Ruttan, Margaret-	3 Dec. 1835	I	16 32	2		200	Nottawasaga	Simcoe -	D. U. E. ditto.
Rabilly, Timothy - Riorden, William - Reynolds, Ebenezer28 Nov. 1835-E. $\frac{1}{2}$ 74-Ramsay - ditto -berland. LanarkCrown hand sale, 20 berland.Reynolds, Ebenezer19 Jan. 18203 June $21, 22, 23$ $23, w, \frac{1}{2}22$ $23, w, \frac{1}{2}22$ $23, w, \frac{1}{2}22$ 9 -dittodittolootated by Hor Robinson.Range, James-21 July 18316 June $3June$ 15 220, w, \frac{1}{2}22 9 1,000MooreKentmilitia majorRange, James-21 July 18316 JuneN. $\frac{1}{2}$ 131100Carradoc-Middlesex-located by Col. Talk berland.Raymond, Stephen Rogers, John-1 May 1834 	Radcliff, John - Robinson, Thomas Rowley, John - Rittenhouse, Mich ¹	28 Oct. 1833 12 July 1831 3 Nov. 1831	-	LE. 2 15 13, 14 Part 14 N. 2 70 10) 11 11 6		400 100 120	Adelaide - Ops Flos Cayuga -	Middlesex - Durham - Simcoe - Haldimand -	during the late wars. lieutenant, Royal Navy. discharged soldier. ditto. Crown land sale, 102 <i>l</i> .
Riorden, William- $ E. \frac{1}{2}$ $\frac{23}{21, 22, 23}$ 5 $-$ ditto -ditto -Robinson.Reynolds, Ebenezer19 Jan. 1820 $3 June \begin{cases} 21, 22, 23 \\ 23, w, \frac{1}{2}$ 9 $1,000$ Moore -Kent -militia majorRange, James $ 21 July 1831$ $6 June$ 15 8 200 Dummer $-$ Northumberland.Raymond, Stephen $14 Apr. 1836$ $10 June$ $N. \frac{1}{4}$ 13 1 100 CarradocMiddlesex $-$ Ross, George $ 4 Feb. 1836$ $ 16$ 2 $-$ Eldon -Durham $-$ discharged serjeant.Roach, Patrick $ 12 May 1832$ $ E. \frac{1}{2}$ 17 100 Otonabee $-$ Northumberland.Robertson, John $ 3 July 1832$ $ W. \frac{1}{4}$ 5 11 $-$ Medonte $-$ Robertson, John $ 13 Mar. 1827$ $ 14$, 15 7 400 Westmenth $-$ Lanark $-$		28 Nov. 1835		1					berland.	
Range, James21 July 18316 June $w \cdot \frac{1}{4}$ 11J200Dummer Northumberland.Raymond, Stephen14 Apr. 183610 June $x \cdot \frac{1}{4}$ 131100CarradocMiddlesex-Rogers, John-1 May 1834-195200Plympton-Kent-S. U. E.Ross, George-4 Feb. 1836-162-Eldon-Durham-discharged serjeant.Roran, Patrick-12 May 1832-w. $\frac{1}{4}$ 511-Medonte-Northumberland.Roran, Timothy-5 July 1832-w. $\frac{1}{4}$ 511-Medonte-Sincoe-Robertson, John-13 Mar. 1827-14, 157400Westmenth-Lanark	Riorden, William-			E. 1 23	· ·		_	•		Robinson.
Range, James21 July 18316 June158200Dummer Northum- berland.discharged serjeant.Raymond, Stephen14 Apr. 183610 JuneN. 1 131100CarradocMiddlesexlocated by Col. TalkRogers, John-1 May 1834195200PlymptonKentlocated by Col. TalkRoss, George-4 Feb. 1836162EldonDurhamdischarged serjeant.Roach, Patrick-12 May 1836E. 1217100OtonabeeNorthum- berlandlocated by HonRoran, Timothy-5 July 1832W. 157400WestmenthSimcoedischarged soldier. erigent.Robertson, John-13 Mar. 182714, 157400WestmenthLanarkfees suspended; S	Reynolds, Ebenezer	19 Jan. 1820	3June	23, w. j 22	8 9	Ŋ	1,000	Moore	•	
Raymond, Stephen14 Apr. 183610 JuneN. $\frac{1}{2}$ 131100CarradocMiddlesexIocated by Col. TalkRogers, John-1 May 1834-195200Plympton-Kent-S. U. E.Ross, George-4 Feb. 1836-162-Eldon-Durham-discharged serjeant.Roach, Patrick-12 May 1836-E. $\frac{1}{2}$ 17100ConabeeNorthum-Roran, Timothy-5 July 1832-w. $\frac{1}{2}$ 511-Medonte-Simcoe-discharged soldier.Robertson, John-13 Mar. 1827-14, 157400Westmenth-Lanarkfees uppended, S	Range, James -	21 July 1831	6 June	w-14 15	11 8	1	200	Dummer -		discharged serjeant.
Roran, Timothy-5July 1832-w. $\frac{1}{2}$ 511-Medonteberland.Robinson.Robertson, John-13 Mar.1827-14, 157400Westmeath -Sincoe-discharged soldier.Lanarkfees suspended, S	Rogers, John - Ross, George -	1 May 1834 4 Feb. 1836	=	19 16	5 2		200	Plympton - Eldon	Middlesex - Kent Durham - - Northum-	discharged serjeant. located by Hon. P.
i i i i i i i i i i i i i i i i i i i							400	Medonte - Westmeath -	Simcoe -	Robinson. discharged soldier. fees suspended, Scotch
Röcker, John - 8 Jan. 1835 — $\frac{19}{22}$ Erb's-road 50 Wilmot - Halton - hulf-fee patent.	Rose, John Röcker, John -		11 June	19 + 22		a				emigrant. S. U. E. hulf-fee patent. (continued)

Û

		The second se	the second s					
NAME	Date of the Order in	Date of		EXTENT AN	D SIT	JATION OF GR	ANT.	DDIADTO
GRANTEE.	Council.	Patent.	Lot.	Con-	Acres.	Township.	County.	REMARKS.
Ross, Sophia - Robinson, Hannah Robins, Jethro - Rutherford, Justus Rotchford, James -	28 Mar.1833 25 Aug.1834 9 June1836 12 May1836	1836: 11 June 13 June	12 30, 31 E. 1 7 9 N. 1 23	13 Front - 7 6 5	200 	Brooke Pembroke - Medonte - ditto Emily	Kent Carleton - Simcoe - ditto Durham -	D. U. E. ditto. discharged soldier. discharged serjeant. located by Hon. P.
Ross, David S. – Rea, Thomas –	7 Dec. 1830 20 July 1825	14June —	$ \begin{array}{c} 20 \\ 7 \\ 12 \end{array} $	Dunlop-st. 10 9	$\frac{1}{400}$	Barrie Ops	Simcoe - Northum- berland.	Robinson. Crown land sale, 157.15s. regulations, 5 January 1819.
Rogers, Mary A Rousseaux, Mar- garet.	3 Jan. 1833 8 May 1833	1	N. 1 29 9	10 13	100 200	Smith Colchester -	ditto Essex	soldier's widow. D. U. E.
Roach, Maurice -	12 May 1836	-	w. 1314	16	100	Otonabee -	Northum- berland.	located by Hon. P. Robinson.
Reardon, Jeremiah Ross, Arthur – Ryan, William – Reiley, James – Ryan, Matthew – Rutledge, John –	9 June 1836 11 Sep. 1832 2 Aug. 1832 6 Sep. 1832 11 Oct. 1832 22 Apr. 1819	16June	w.1 2	7 12 2 4 8 5	11111	Medonte - Adelaide - ditto ditto Marmora - Toronto -	Simcoe - Middlesex - ditto ditto Hastings - York	discharged soldier. ditto. ditto. ditto. ditto. ditto. - patent fee and survey
Rollings, William- Rogers, James –	6 Sep. 1872 24 Oct. 1831	=	8 20	4 11	200 —	Vespra - Smith	Simcoe - Northum- berland.	paid. discharged serjeant. ditto.
Richardson, John - Runion, Henry - Robinson, Henry -	2 June1836 20 Oct. 1832 5 May 1819	-	24 7 6	3 1 1	111	Marmora - Flos Oro	Hastings - Simcoe - ditto	S. U. E. ditto. patent fee and survey
Roblin, Mary – Reynolds. William Rorison, Robert –	28 Feb. 1835 10 Aug. 1820 27 Jan 1819		4 N. 3 14 - N. 3*	ວ ວ ວ	100 200	Plympton - Pickering - Leeds	Kent York Leeds	paid. D. U. E. militia. S. U. E.
Routledge, Thomas	13 June 1836	-	9 & 10.	4		London -	Middlesex -	located by Col. Talbot.
Ryan, Thomas - Raymond, Edmund	19 Jan. 1833 20 June1836	21 June	25, 26. E. <u>}</u> 2 19	6 Horton-st.	100 날	Colchester - London -	Essex Middlesex -	discharged soldier. patent fee and survey paid.
Robertson, Archib ^d Ross, William – Rusk, Andrew – Rogers, Peter –	3 Mar.1831 23 July 1832 4 Feb. 1836 20 June1836		18 8 8 25	11 5 10 York-street	200 	Vespra – Medonte – Collingwood London –	Simcoe - ditto ditto Middlesex -	discharged serjeant. ditto. S. U. E. - patent fee and survey
Route, James – Ross, John – – Richardson, Rachae Robinson, Peter –	23 July 1832 1 Aug. 1833 2 June 1836 7 Dec. 1830	23 June	E. 1 4 E. 1 20 23 - 2 town	4 7 2	100 200 1 1	Orillio Zorra Marmora - City of To-	Simcoe - Oxford - Hastings - York	paid. discharged corporal. discharged soldier. D. U. E. Crown land sale, 756L
Ruston, Robert - Runion, Jane -	20 July 1830 26 Mar. 1836	28June	lots. w. <u>1</u> 23 - s. <u>1</u> * 13, 14.	10 12	100 200	ronto Albion Mara	ditto Simcoe -	discharged soldier. D. U. E.
Redden, Stephen -	1 July 1830	30 June	17	12		Harvey -	Northum- berland.	S. U. E.
Roblin, David - Roblin, David - Rickley, Jacob - Robbins, William-	4 Sep. 1822 19 Jan 1820 28 Mar.1833 11 May 1825	4 July 23 July 29 July —	26 s. <u>1</u> 31 28 27 (10	9 13 2 9 Brook-street	$\frac{100}{200}$	Hungerford - ditto Verulam - Collingwood	Hastings - ditto Durham - Simcoe -	ditto. militia. S. U. E. ditto.
Reade, George II.	12 Mar.1827	30 July	﴿ 10	Cockburn-st.	/ 12 <u>1</u>	Perth	Lanark -	patent fee and survey paid.
Shirreff, Robert - Stanley, Thomas -	13 July 1823 28 Feb. 1835	6 Apr.	- Parts 17, 18. Part 8	12 	70 10	Fitzroy - adjoining	Carleton - ditto	military emigrant. free.
Smith, William - Snyder, Mary - SchwerdfegerHenr, assignee of Philip Cook.	23 July 1832 19 Feb. 1823 - 52d claim, commission- ers' report, 1828.		w. <u>}</u> 1 11 w. <u>}</u> 20	7 11 2	100 200 100	Richmond. Medonte - Fitzroy - - Williams- burgh.	Simcoe - Carleton - Dundas -	commuted pensioner. D. U. E. regulations prior to July 1796.
Storms, Clarissa – Smith, Ashman – Smith, Sebustian – Shipman, John – Smith, Benjamin –	18 May 1833 4 Dec. 1834 19 Jan. 1820		12 16 18 N. 1 6 4 lots -	11 4 4 7 	200 100 6	Brooke – Enniskillen – ditto – – Innisfil – Keswick –	Kent ditto ditto Simcoe - York	D. U. E. S. U. E. ditto. militia. Crown land sale, 331. 10s.
William. Souillier, Baptiste Shaver, Jchn H. – Sipes, James – Switzer, Norris – Smith, John – –	19 Jan. 1820 19 Aug. 1833 19 Jan. 1820	14 Apr.	w. <u>j</u> 2 x. <u>j</u> 21 23 s. <u>j</u> 27 Part 13	6 7 2 6	$ \frac{100}{200} \frac{100}{100} $	Chatham - Gosfield - Moore Nottawasaga Belmont -	Kent Essex Kent Simcoe - Northum-	militia. ditto. S. U. E. militia. ditto.
Stevens, Elizabeth Swarts, James -	2 July 1929 8 Dec. 1832		7 26	7 4	200 —	Enniskillen - Warwick -	berland. Kent ditto	D. U. E. S. U. E.

Ð

NAME	Date of the Order in	Date of		EXTENT AN	ID SIT	JATION OF GR	ANT	REMARKS.
of GRANTEE	Conneil.	Patent.	Lot.	Con.	Acres	Township.	County.	
Sheers, David, de- visee of his father.	- 14th claim, commission-	1836 : 20 April	e.] 33	2	100	Comwall -	Stormont -	military claimant.
Smith, Israel	ers' rep.,1831. 19 Jan. 1820	22 April	. 7	12	200	Howard -	Kent	militia serjeant.
pragge, Joseph -	28 Apr. 1825	25 April	{n.}20} {21,22}	2 -	500	Dover	ditto	reg ¹¹⁸ prior to July 1796.
St. John, Pierre -	7 Nov. 1833	6 May	28	G	200	Fencion -	Durham -	discharged serjeant.
Sage, Lavinia -	13 Sep. 1832 5 May 1832		25 7	4 13		Mocre – – Tecumseth –	Kent Simcoe	D. U. E. ditto.
bherwood, Margaret bilvester, Peter -	10 Dec. 182S	—	+1	1	50	ditto	ditto	gratuitous.
Shackleton, William	23 Dec. 1835 18 Feb. 1824	16 May 17 May	a tract 15	11	112 200	Brantford - Howard -	Wentworth - Kent	Indian land claimant. D. U. E.
Switzer, Matthias -	19 June 1832	18 May	24	18	-	Harvey	Northumberland	S. U. E.
Sills, Conrad	13 June 1853	19 May	17	8	-	Fenelon -	Durbam -	ditto.
Straw, Nathan -	4 Feb. 1830	24 May	Part 2	1 & Front -	102]	Hope	ditto	clergy res ^{we} sale, 1151. Gr. 3
Shields, Edward - Shaver, Henry A	6 Dec. 1832		Part 25 26	2 7	92 1 200	Puslinch - Horton	Halton Carleton -	clergy reste sale, 691.35.90 S. U. E.
Sypes, Jacob	18 Mar. 1818	. <u> </u>	5	3	_	Collingwood	Simcue	ditto.
Schram, Catharine - Sherman, Mary -	20 May 1817 6 Dec. 1832		32	3 7		Nissouri - Plympton -	Middlesex	D. U. E. ditto.
Shaver, Martha -	17 Mar. 1836		Sw. 3 17	3 ไ	<u>i</u> 1	Dawn	ditto	ditto.
Stevens, Alfred -	19 Jan. 1820	25 May	LE. 1 17 E. 1 1	4 ∫ . 6		Fenelon -	Durham -	militia.
Sipes, Andrew -	7 Feb. 1833	—		5 -	1	Warwick -	Kent	S. U. E. ditto.
Sutherland, John – Seelye, Guy – –	19 Dec. 1833 21 Feb. 1821	-	13	8 10		Enniskillen - Moore	ditto	ditto.
Schram, Benjamin -	31 Mar. 1836	— .	26	King-street	· · 1	London -	Middlesex -	patent fec and surve
Souillier, Bernard	19 Jan. 1820	26 May	17	12	100	Sandwich -	Essex	paid. militia.
Sarke, William -	6Nov.1834	·	15	2	200	Brooke	Kent	discharged artificer. militia.
Seeloy, John – – – Seron, David – – –	19 Jan. 1820	27 May	E. 1 6 W. 1 S	11 5	100	Pakenham - Madoc	Carleton - Hastings -	ditto.
Sweet, Charlotte -	17 May 1836	-	4	6	200	Gosfield -	Essex	D.U.E. S.U.E.
Schram, Peter - Spurgin, Samuel -	9 July 1817 19 Feb. 1817		5	5		ditto – – Harwich –	ditto Keut	ditto.
Simson, Jacob -	7 Feb. 1821		18	8.	-	Chatham -	ditto	ditto. S. U. E.
Segar, Frederick - Sager, Frederick A.	27 Jan. 1816 22 Feb. 1834	1	N. 1 10 ∫Part 13	7	100 200	Hungerford - Chatham -	Hastings - Kent	ditto.
•	-	<u> </u>	Brok.14	K -	200			D. U. E.
Servis, Catharine -	27 June 1833	-	L w. 17.			ditto Gosfield -	ditto Essex	S. U. E.
Sweet, Timothy - Snider, William -	17 Mar. 1836 11 Feb. 1836		3	6		Nottawasaga -	Simcoe -	ditto.
Sharp, Huldah -	4 Dec. 1834 27 Nov. 1834		- 12	6	-	Enniskillen - ditto	Kent ditto	D. U. E. ditto.
Simpson, Eunice - Switzer, Ilclen -	19 June 1832		21	7		Collingwood -	Sincoe	ditto.
Simmons, Mary A Smith, Absaloin	7 Feb. 1833 19 Jan. 1820		2 E.] 22	4 3	100	ditto Melancthon -	ditto ditto	ditto. militia
Shain, Henry -	27 Jan. 1819		W. 14	2		Chinquacousy	York	patent fee and surv
Sullivan, Charles -	28 Nov. 1835	_	w. 1 23	11	<u> </u>	Huntley -	Carleton -	paid. located by Hon. P. R
Sudworth, Abraham	12 May 1836		- 2 town		sq.lks.	Woodstock -	Oxford -	binson. free.
Sills, Peter	19 Jan. 1820		lots.	7	101,700	Belmont -	-Northumber-	militia.
Sharp, Lawrence -				9		Sombra -	land. Kent	ditto.
Stevenson, Hugh	31 Mar. 1836	= .	8. 1 13 N. 1 27	9	-	London -	Middlesex -	patent fee and surv
Smith, Angus	4 Sep. 1834		18	7	200	Sombra -	Kent	S.U.E.
Simmons, Timothy -	SApril 1834	-	• 16	1 '	-	Moore	ditto	ditto.
Smith, Randall -	27 Nov.1834	-	אר גיין אין S7	12	-	Nottawasaga -	Simcoe	ditto.
Shannon, Henry -	15 May 1835		128,28	6	-	Amaranthe -	ditto	D.U.E.
Shaw, Dorothy – Simpson, Aurelia –	5 Feb.1831		16 20	13 8		Brooke Enniskillen -	Kent	ditto.
Shea, Robert	28 Nov. 1835		w. 115	11	100	Lanark -	Lanark	located by Hon. P. R binson.
Sheehan, Timothy -	· · · ·		E. 1 16	S	·	Ramsay -	ditto	ditto.
Sheehan, James -	5 Nov.1835	<u> </u>	E. 11	4	—	ditto Yonge	ditto Leeds	ditto. militory emigrant.
Steadman, Michael - Smith, William -	12 June 1839	- I	E. 14 E. 14	1 2		Brock	York	discharged seamap.
Sullivan, John -	28 Nov. 1835		E. 1 2	10		Goulburn	Carleton -	located by Hon. P. R binson.
Snure, Flizabeth -	25 July 1833	-	- 34	9	200	Nottawasaga -	Simcoe	D.U.E
Servos, Rebecca - Servos, Mary -	4 Feb.1836		49 48	12 13		ditto ditto	ditto ditto	ditto. ditto-
Stratton, John -	6 Oct. 1831	- , .	-16	2,	100	Vespra	ditto	discharged soldier.
Snider, Jacob -	13 Nov. 1818	31 May	$\left\{\begin{array}{c} Parts \\ 6 \& 7 \end{array}\right\}$	14	200	Hungerford -	Hastings -	S.U.E.
Sencihaugh, Christian		1	25	11		Nottawasaga -	Simcoe -	ditto.
Seucibaugh, Sarah A.	1	1.	26	11	1 .	ditto	ditto	D.U.E.

						<u> </u>		•
NAME	Date of	Date of		EXTENT AN	ND SIT	UATION OF GR	LANT.	
of GRANTEE.	the Order in Council.	Patent.	Lot.	Con.	Acres.	Township.	County.	REMARKS.
Sayward, James -	28 Nov.1835	1836 : 31 May	E. J. 26	5	100	Pakenham -	Carleton -	located by Hon. P. Ro-
Selca, Anthony - Still, Charles G	4 Feb. 1830	LJune	s. ; 31 8	3 1	200	Mulahide - Adelaide -	Middlesex - ditto	binson. clergy reserve sale, 75/.
Saxton, Alexander			9	2	-	Bayham -	ditto	clergy reserve sale, 100 L clergy reserve sale, 200 L
Searle, George - Smith, Archibald.	6 Sept. 1832 4 Sept. 1834	_	part 31 19	2 and 6	100 200	Caledon – Sombra –	York Kent	discharged soldier. S. U. E.
Sencibaugh, Henry	28 Mar. 1835	 .	31	8		Nottawasaga	Simcoe -	ditto.
Stringer, Henry - Shannon, Robert -	12 May 1836 1 Dec. 1824		E. S. 1 7	Talbot-road 4	100	Southwold - Huntley -	Middlesex -	located by Col. Talbot. patent fee and survey paid.
Syer, Henry -	31 Dec. 1825		N.1 8	6	-	Mariposa -	Durham -	ditto.
Stuats, Peter - Stodert, Arvin -	19 Jan. 1820		N. 1 15 S. 1 44	1 10		Nottawasaga ditto	Simcoe - ditto	ditto.
Soper, Solomon -	-	3 June	1&2	8		Plympton -	Kent	ditto.
Stull, Julia A	17 Nov. 1830	—	(w.j. 4) (E.j. 14)	$\left[\begin{array}{c}5\\1\end{array}\right]$	200	Erin	Halton -	D. U. E.
Sheridan, Charles	4 May 1836	6 June	E. J 17	9	100	Dummer -	Northumberl.	Chelsea pensioner.
Seney, Robert - Springsteen, Robert	23 Dec. 1825 10 April 1834	8 June	3 21	14	$150 \\ 200$	Cavan Moore	Durham - Kent	regns 5 January 1819. S. U. E.
Swazey, Caleb -	19 Jan. 1820		E. J 13	4	100	Melancthon -	Simcoe -	militia.
Slack, John	13 June 1819	·	E. 1 12	11 Binnenle et	-	Lanark -	Lanark -	ditto.
Stimers, Isaac -			33	Pinnacle-st.	3	Belleville –	Hastings -	patent fee and survey paid.
Stewart, Benjamin Sargeant, Philip -	5 May 1819 12 May 1836	=	w. 1 13 E. 1 28	3 10	100 —	Toronto – Otonabee –	York	ditto. located by Hon. P. Ro- binson.
Storings, Jacob - Sheeban, Michael	4 Feb. 1836 2 June 1836	11 June	20 w. } 20	5 3	200 100	Plympton - Marmora -	Kent Hastings -	S. U. E. located by Hon. P. Ro- binson.
Sellick, Thomas -	7 Aug. 1829		18.1 2	1 1	200	North Gower	Grenville -	S. U. E.
Smith, Elizabeth -	5 April 1820		LN.1 4 -	3) 10 and 11		Osgoode -	Russell -	D. U. E.
Snyder, Abigail -	28 Sept. 1832		Ĵ 23	6 1		Westmeath -	Lanark -	ditto.
Snyder, John -	19 Jan. 1820	1	Lpart 27 E. 1 22	A. ∫ 5	100	Esquesing -	Halton -	militia.
Sliney, Edward -	12 May 1836	_	s. j 23	5	-	Emily	Durham -	located by Hon. P. Ro- binson.
Sheehan, Dennis - Steurns, James -	31 Mar. 1836	· ·	w. 19 6	3 Dundas-st.		Asphodel - London -	Northumberl. Middlesex -	ditto. patent fee and survey paid.
Seal, John	28 Sept. 1832		w.1 6	G	100	Medonte -	Simcoe -	discharged soldier.
Schwartfager, Hen. Storing, Timothy -	19 Jan. 1820	14 June	s.] 9 w.] 19	9 10		Mara Marmora -	ditto Hastings -	militia. ditto.
Simpson, Robert -	8 Nov. 1831		N. 1 19	4	-	Douro	Northumberl.	discharged soldier.
Sutherland, Wm	25 Aug. 1819	_	5. 1 5	5	-	- W'Gwillim- bury.	Simcoe -	patent fee and survey paid.
Stodars, James -	3 Nov.1819	<u> </u>	N. 1 10	10		ditto	ditto	ditto.
Simmerman, Marg. Sheets, David -	4 April 1833 2 May 1832		12 1	92	200	Moore – – Westmenth –	Kent Lanark -	D. U. E. S. U. E.
Smyth, John -	7 Dec. 1820		1	11		Nottawasuga	Simcoe -	Crown-land sale, 50L
Smyth, Samuel - Sills, Peter	9 June 1836 5 Sept-1833		w. <u>1</u> 18 17	1 10	100 200	Douro – – Harvev –	Northumberl. ditto	discharged soldier. S. U. E.
Sills, William -	19 Dec. 1833		4	3 -	'	Enniskillen -	Kent	ditto.
Smith, John	10 Aug. 1832 1 July 1819	16 June	w. 1 2 E. 1 8	4 5	100	Adelaide - Chinquacousy	Middlesex - York	discharged soldier.
				-				paid.
Smith, Samuel - Snider, Jacob -	2 May 1836 2 Mar. 1825	17 June	59 w. 1 10	Talbot-road 4	200	Orford - Adjala	Kent Simcoe -	ditto. ditto.
Silk, Michael -	26 Aug. 1834	 .	19	2	<u> </u>	Vespra -	ditto	discharged soldier.
Squires, Eliakim - Simmerman, Wm.	19 Jan. 1820 11 April 1833	1	31	8 10	200	Madoc	Hastings - Kent	discharged serjeant. S. U. E.
Simmerman, John	8 Ang 1821	—	7	9	-	ditto	ditto	ditto.
Singleton, Marg	23 July 1833 7 Feb. 1833	_	35 13	.7 .9		Hungerford - Moore	Hastings - Kent	D. U. E. S. U. E.
	19 Jan. 1820	1 - <u>-</u> - 1	w. 1 29	4	100	Marmora -	Hastings -	militia.
Sutherland, George	17 Feb. 1825	20 June	25:	Third-street	1	Cornwall -	Stormont -	patent fee and survey paid.
Shaw, George -	3 April 1822	_	18 N. 1 19	} 2	} 400	Mariposa –	-Durham -	reg ^m 5 January 1819.
Smith, James - Scott, Amarilla -	16 June 1836 28 Feb. 1833	-	$\lfloor s. \frac{1}{2} \ 19 \\ \frac{1}{2} \ 3 \\ 20, 21$	3 7 10	50 200	Hungerford - Richmond -	Hastings Lenox and	free. D. U. E.
Smyth, Marg. H	28 Jan. 1834	_	{w.j 14 E. j 16	$\begin{array}{c}11\\12\end{array}\right\}$	_	Vespra -	Addington. 7 Simcoe -	ditto.
Swayze, Jane -	10 Feb. 1819		2	9	- 1	Erin	Halton -	S. U. E.
·	12 June 1832 16 June 1836		w.1 8	9 7		Medonte - Hungerford -	Simcoe - Hastings -	discharged seaman.
Smith, John		21 June	1 3 10	G	200	Ennismore -	Northumberl.	emigrant; located by
	20 June 1836	-	15	Simcoe-st.	3	London -	Middlesex -	Hon. P. Robinson. patent fee and survey
Scholfield, Marg		· .	13	5	200	Collingwood	Simcoe -	paid. D. U. E.
convicting margine								

	NAME	Date of	Date of		EXTENT AN	D SITU	JATION OF GR	ANT.	
	of GRANTEE.	the Order in Council.	Patent.	Lot.	Con.	Acres.	Township.	County.	REMARKS.
	Sager, David - Sharp, Gilbert - Sharp, Jacob - Sullivan, Petrick - Smith, Hugh - Sutherland, Donald Sutherland, Robert Smith, Matthew - Swackhammer, Jac. Shaver, Henry - Sweeney, Patrick - Scallon, Hugh - Shaver, Nich. J Smith, Thomas - Sharp, Michael - Sharp, Philip - Second, Daniel - Sims, Mark - Scott, John - Smith, Sarah - Sanger, John -	19 Jan. 1819 		$\begin{cases} 1.8 \\ S. \frac{1}{2} 4 \\ S. \frac{1}{2} 2 \\ N. \frac{1}{2} 2 \\ P. \frac{1}{2} 2 \\ E. \frac{1}{2} 2 \\ R. \frac{1}{2} 2 \\ S. \frac{1}{2} 2 \\ R. \frac{1}{2} 1 \\ S. \frac{1}{2} 2 \\ R. \frac{1}{2} 1 \\ S. \frac{1}{2} 2 \\ R. \frac{1}{2} 1 \\ S. \frac{1}{2} $	<pre> } 12 7 8 6 7 9 7 3 4 3 11 10 7 1 11 11 7 6 9 10</pre>	500 200 100 110 100 100 100 200 200 200 100 200 100 200 100 200 100 1	Collingwood ditto ditto Hungerford - Vespra ditto Zorra ditto Oro Erin - Mara Smith Marmora - Essa Brock Mara ditto Brantford - Warwick - Maroce - Harvey - Canborough -	Simcoe - ditto ditto Hastings - Simcoe - ditto Oxford - ditto Simcoe - Halton - Simcoe - Northumberl ^d Hastings - Simcoe - ditto - Simcoe - York Simcoe - ditto - Simcoe - York - Simcoe - Morthumberl ^d Hastings - Northumberl ⁴ Haldimand - Simcoe - Simcoe -	militia lientenant. militia serjeant. ditto. discharged soldier. discharged corporal. discharged soldier. ditto. ditto. ditto. militia. ditto. dischargel soldier. gratuitous. militia. reg ^{as} 31 January 1834. S. U. E. ditto. Indian land claimant. S. U. E. Indian land claimant. S. U. E. Indian land claimant. S. U. E.
	Sheets, Abraham - Stallmayer, Sarah Sherman, William Smith, Eleazar - Smith, Tyrus - Sherwood, Reuben Scovell, Hiram - Sipes, Peter - Sills, Conrad - Spencer, John - Sellick, Joseph - Sellick, Joseph - Sellick, Daily - Stoneburner, Jacob Sly, Margaret - Toole, James - Tuffs, James, as- signee of J. Mal- lory.	3 Mar.1836 28 Feb.1833 30 June 1836 4 Sept. 1834 19 Jan. 1820 19 July 1836 27 June 1833 18 May 1833 17 Feb. 1816 28 Oct. 1833 28 Feb. 1833 26 Mar. 1817 20 May 1817 28 July 1833 31 Dec. 1825 -95th claim, commission- ers' report,	9 July 	12 1 18 1 27 27 A tract Part 24 E. <u>1</u> 17 42 34 13 38 14 N. <u>1</u> 6 W. <u>1</u> 8	11 11 Bathurst-st. 6 7 1, 2 & 3 4 - 9 8 10 11 11 10 6 11 8 1 Front -	200 200 143 56 79 200 	Mara Sunnidale - London - St. Vincent - ditto South Crosby Burgess - Brantford - Garrafraxa - Nottawasaga ditto ditto Collingwood Nottawasaga ditto Mariposa - Yonge	Simcoe ditto Middlesex - Simcoe ditto Leeds - Halton Simcoe ditto - ditto - di	S. U. E. D. U. E. patent fce and survey puid. S. U. E. ditto. militia captain. Indian land claimant. S. U. E. ditto. ditto. ditto. ditto. ditto. ditto. ditto. ditto. ditto. ditto. militia.
	Thorner, John - Teeple, Lemuel - Tuttle, Susannah - Thompson, Ellen - Tipping, Jonathan Treadwell, Chas. P. Taylor, Sarah -	1835. 7 Dec.1830 2 Feb. 1832 7 Aug.1834 11 Feb. 1836 2 May 1833 8 Aug.1833 17 May 1820	14 April 15 April 25 April 29 April 12 May	14 { 14 { 12} 14 w. 4 23 A gore		sq. lks. 43,660 200 100 900		Kent ditto Northumberl ^d Simcoe - Northumberl ^d Prescott -	Crown land sale, 10 <i>l</i> . S. U. E. D. U. E. serjeant's widow. discharged soldier. to make up a deficien- cy in the survey of the seigneury of L'Orignal of 3,344 acres. D. U. E.
-	Thompson, George Tincombe, Mary A. Tompkins, Nathan Thomas, Ann – Tinks, Devina – Terry, Isaac – Thomson, Eliz. – Thair, Thompson – Teskey, Joseph – Teskey (2), John – Teskey (2), John – Teskey (2), John – Teskey (2), John – Teskey, Robert – Turner, David L. – Thompson, Thomas, devisee of his fa-	19 Jan. 1820 28 Feb. 1835 19 Jan. 1820 2 Sept.1835 19 Jan. 1820 31 July 1817 2 Oct. 1834 28 Nov. 1835 	25 May 28 May 28 May 30 May 31 May	E. 4 5 E. 4 16 24,25 4 18,19 E. 4 5 26 29 W. 4 4 W. 4 7 E. 4 7 W. 4 8	4 9 10 12 10 4 12 5 5 1 10 10 11 11 11 11 5	100 300	Hinchinbrooke Fenelon - Verulam - Harvey - Moore - Melancthon - Nottawasaga Warwick - Marmora - Nottawasaga Ramsay - ditto - ditto - ditto - Nottawasaga	Frontenac - Durham - Northumberl ⁴ ditto Kent - Simcoe - ditto - Hastings - Simcoe - Lanark - ditto - ditto - Simcoe Prince Edward	militia. widow of a lieutenant. D. U. E. ditto. militia. D. U. E. discharged artificer. located by Hon. P. Robinson. ditto. ditto. militia.
	ther. Thompson, Marg 269.	ers' report, 1835. 1 May 1834		36	12	200	Nottawasaga	Simcoe -	D.U.E. (continued)

•								
NAME	Dute of the Order in	Date of		EXTENT AN	D STTU	ATION OF GR	ANT.	REMARKS.
of GRANTEE.	· Council.	Patent.	Lot.	Con-	Acres.	Township.	County.	
		1836:		5	100	London -	Middlesex -	located by Mr. Richard
Turner, John - Tupper & Heeney-	31 Mar.1836 7 Dec.1830	31 May 1 June	N. <u>]</u> 17 5	- Dalhousie-	sq. lks.	Brantford -	Wentworth -	Talbot. Crown land sale, 10 l.
Tupper, John M	_	_	6	street.	25,100 	ditto	ditto York	ditto. clergy reserve sale, 871. 10s.
Tipp. John Thomson. John -	4 Feb. 1830 28 Nov. 1835	-	e. 1 24 e. 1 12	2 11	-	Markham - Ramsay -	Lanark	located by Hon. P. Ro- binson.
Taylor, John -	26 Feb. 1828	3 June	16 (1.3.6,7	4 8]	200 1,424	Hungerford -	Hastings -	S. U. E.
Treadwell, Chas. P.	8 Aug.1833	$\begin{cases} 10 \text{June} \end{cases}$	$\begin{bmatrix} 1, 2, 3 \\ 8 \end{bmatrix}$	9 11 J	1,401	Ross	Lanark -	of 3,344 acres in the sur- vey of the seigneury of
		ι	3&4 4&5	$\left[\begin{array}{c} \frac{9}{3}\\ 4\end{array}\right]$	820 100	Pembroke - Medonte -	J Simcoe	L'Orignal. discharged soldier.
Tearning, John - Thompson, Stewart	9 June 1836 26 Oct. 1825	13 June 15 June	w. <u>1</u> 10 7 20	9 1 9	200	Tosorontio - Marlborough	ditto Grenville -	regulations, 31 Jan. 1824. D. U. E.
Tompkins, Nancy - Thody, Thomas - Tupper, Mayhew -	1 Mar. 1832 2 Aug. 1832 19 Jan. 1820	16 June 18 June	w.110	2 4		Adelaide - Madoc	Middlesex - Hastings -	discharged soldier. militia.
Triller, Charity -	7 Feb. 1833		5 9	9	200	Moore	Kent	D. U. E. militia.
Tibbodeaux, Peter	19 Jan. 1820	20 June		11	100	Essa Nottawasaga	Simcoe	ditto.
Throop. Calvin - Thompson, Thomas	15 Oct. 1819	21 June 23 June	s. 3 48 E. 3 15	7	-	Esquesing -	Halton	patent fee and survey paid.
Thompson, Wm., heir-at-law of his	- 10th claim, commission-	2.1 Lune	∫w.161 [7&8∫	5 ך	G4 0	Dorchester -	Middlesex -	ditto.
father. Tice, John	ers' report, 1827. 28 Oct. 1833	[]	Part 7 N. 1 8		100	Seymour -	Northumberl.	lieutenant on half-pay.
Thompson, Robert		29 June	2 10	10	50	Erin	Halton -	gratuitous.
Trudel, Rose A	19 Mar. 1836	30 June	[[X.4*] [[7&8]	12	200	Mura	Simcoe	D. U. E. discharged artificer.
Traxler, Louis - Titus, Ebenezer -	26 Dec.1834 12 Jan. 1820		30 E. ½ 5	7 10	100	Enniskillen - Nissouri -	Kent Oxford	patent fee and survey paid.
Thompson, James -	2 June 1836	16 July	- the re- servat ⁿ front of x.116&		4	Douro	Northumberl.	on condition of the appropriation of a sufficient road in lieu thereof.
Treadwell, Chas. P.	20 Jun. 1836	26 July	s. j 17. 19	8	200	Ross	Lanark	- to complete the deficiency of 3,344 acres in the survey of the seigneury of L'Orignal.
Tripp, Nathan - Unsworth, Abra	4 Feb.1830 21 July 1831		Part 2 140, 141	13	1 200	Hamilton - Sandwich -	Northumberl. Essex -	
Ullman, Henry -	0.00	_	1 8.3.1		-	Mara	Simcoe -	S. U. E.
Vandresser, Amelia	1	1	(11&15) Parts	1		Plantagenet -	Prescott -	D. U. E.
Vanalstine, Lamb.					109 1,960	Brooke -	Kent -	- militia. (in lieu of certain pro-
Vansittart, Henry	20 Jan. 1836	27 Apr	(1.2.4,5)] Balsam ∫ Lake -	1.226	Bexley -	Durham -	perty surrendered to the Crown for the church at
		ll	11,12,13 Part 14 BlockE		503 522	ľ	ļ	Woodstock.
			F	<u> </u>	136	Bexley -	Durham ·	·h
Vansittart, Henry	3 July 1834	29Apr.	C Part 20	1	50		- Oxford - ditto -	\as a rear-admiral.
VanDeVoort,Sam., assignce of P.			10 w. <u>‡</u> 24		200 100		- Hastings	privileged as U. E.
Hartmann.	ers' report 1831.	,			200	Warwick	Kent -	_ S. U. E.
Van Allen, Gilbert Van Allen, Henry			17 20	7	1 -	Plympton -	- ditto -	- ditto. - ditto.
Van Allen, Isaac	- 2 May1833	s	5	1		Warwick - Sombra -	- ditto - - ditto -	- ditto.
Vanalstine, Barnar		5 -			12	Collingwood		- ditto.
Vanalstine, Jacob Vanalstine, Hannal	- 11 Mar. 181 h 18 May 183		10	1	_	Richmond	Lenox and Addington.	I D.U.E.
Vanduzen, Rachae		5 31 Ma	v a			Collingwood	- Simcoe -	- ditto.
Vanduzen, Charlot	te —	'	4	8	1	ditto - Nottawasaga	- ditto - ditto -	- ditto. - militia.
Ven Allen, John					100		Kent -	- S. U. E.
Vanderlip, William Vanarnam, William	n 4 Sep. 183 n 19 Jan. 182		· · · · ·	5	100	Nottawasaga	Simcoe -	- militia.
Vint, Benjamin	- 1 Aug.183	3 24 Jun	е Е. 1 15	5 7		Vespra -	- ditto - r Haldimand	- discharged soldier. - Indian land claimant.
Van Every, Andw					- 327 200		- Northumberl	. D. U. E.
Weart, Dorothy Whitney, Hannal				4	-	Verulam	- Durham	- ditto.
Wait, John J.	- 19 Jan. 182	0 0	w. 113	3	100		- Northumberl	- militia. - S.UE.
Wright, Chas. W.				-	200		- Kent - - Durham	- discharged soldier.
Walker, William	- 11 Feb. 183	6 6 Ap	. w. 110				1	
	I							, -

	_				<u> </u>			
NAME	Date of	Date of		EXTENT AN	DSITU	ATION OF GRA	ANT.	REMARKS.
of GRANTEE.	the Order in Council.	Patent.	Lot.	Con.	Acres.	Township.	County-	
Willson, Hill - Williams, William Walters, Paulina - Wager, Anna - Wickware, Jonathan Wells, Martha - White, William, de-	5 Jan. 1832 15 Mar. 1832 8 June 1798 27 Sept. 1833 19 Jan. 1820 14 Mar. 1826 - 15th claim,	1	₩. ½ 4 ₩. ½ 18 20 23 5. ½ 21 5. ½ 21 5. ½ 28 5. ½ 28 5. ½ 28 5. ½ 3	6 6 3 6 7 Baldoon-st. 6 3	100 200 100	Medonte – Huntley – Alnwick – Collingwood Gosfield – Dover – – Clarke – – Woodhouse –	Simcoe - Carleton - Northumberl. Simcoe - Essex Kent Durham - Norfolk -	discharged pensioner. discharged soldier. reg ²⁸ 9 July 1796. D. U. E. militia. }D. U. E. reg ²⁸ 9 July 1796.
visce of his father.	ers' report, 1834.							сяр
Wickwire, James - White, David - Wilcocks, Caleb - Wenp, Margaret - Waldroff, Martin - White, Samuel - Woodley, Matthias	20 May 1817 4 Feb. 1836 17 Mar. 1836 16 June 1819 19 Jan. 1820 4 Feb. 1836 10 Oct. 1834	13 April 14 April 15 April — — — —	20 220 3. 1 6 25 3. 1 8 219 Parts 144, 145, 146	7 Talbot-road 1 8 11 Talbot-road 3	200 	Gosfield - Mersea - Mosa Marmora - Howard - Mersea - Sandwich -	Essex ditto Middlesex - Hastings - Kent Essex ditto	S. U. E. located by Col. Talbot. ditto. D. U. E. militia. located by Col. Talbot. S. U. E.
Wilson, William - Waddle, Robert - Walsh, Aquilu - Wigle, Isabella - Wright, Thomas - Willson, Iliram -	7 Jan. 1836 4 Feb. 1830 19 Jan. 1820 30 Jan. 1808 27 June 1833 —	19 April 18 Muy	N. 129 49 A	9 3 12 2 11 Front -) 5		London - Woodhouse - Sombra - Gosfield - Hungerford - Plympton -	Middlesex - Norfolk - Essex Hastings - Kent	located by Col. Talbot. clergy reserve sale, 1124 10 militia (serjeant). D. U. E. S. U. E. ditto.
Wallison, Margaret Wright, Mark - Weveley, Margaret Wood, Huldah - Way, Benjamin -	24 Oct. 1831	25 May	9 11 28 17 5 29, 30		500	Enniskillen - Tarbolton - Nottawasaga ditto Hungerford -	ditto Carleton - Simcoe - ditto Hastings -	D. U. E. S. U. E. D. U. E. ditto. militia ensign.
Wilson, Joel - Watson, Susannah	3 April 183 2 Oct. 1834	-	[8.w. <u>1</u> 32 10 [E. 1]) <u>11</u>	200	Moore Belmont -	Kent Northumberl.	S. U. E. D. U. E.
Williams, Elizabeth Weir, Hannah -	1 5 Feb. 1835 4 Feb. 1830	1	(^{₩.2}) 7 ∫_‡ 32		100	Harvey - Erin	ditto – – Halton –	ditto. ditto.
Willock, Francis - Wright, George - Warner, Stephen - Ward, Abel R Wager, George - Wortman, Daniel - Welch, John - Watson, Jumes - Wilson, William -	4 Dec. 1834 - 4 Dec. 1834 - 19 Jan. 1820 Lund- board, 1821	28 May — — — — — — — — — — — — — —	s. <u>1</u> 17 29 E. <u>1</u> 18 7 E. <u>1</u> 30 E. <u>1</u> 27 S. <u>1</u> 30	3 1 5 Front - 5 8 5 8 13	200 100 	Ops Fenelon - Sombra - Pembroke - Enniskillen - Collingwood Mono - Mulmur - Smith	Durham - ditto Kent Lanark - Kent Simcoe - ditto ditto Northumberl.	paid.
Wannamaker, An- drew& Hermanus Welbank, David Weart, Daniel Waggoner, Solomo Woodcock, David Weart, George Wood, Henrietta Wood, Henrietta Williams, Margare Weir, Hannah Willock, Francis Willock, Francis Willion, Bogart White, William	28 Oct. 1833 5 Nov. 1818 4 July 1833 27 Feb. 1816 17 Jan. 1811 t 3 May 1833 4 Feb. 183 12 July 1833 5 Mar. 1833 6 Nov. 183		Part 78 30 6 41 22 24 7 12 21 w. <u>1</u> 15 w. <u>1</u> 30 w. <u>1</u> 20 24 7 21 w. <u>1</u> 15 w. <u>1</u> 15 w. <u>1</u> 15 w. <u>1</u> 10 21 w. <u>1</u> 15 w. <u>1</u> 15 w. <u>1</u> 15 10 10 10 10 10 10 10 10 10 10	7 1 12 11 11 11 8 2	2000	Ameliasburg Sombra - Collingwood Nottawasaga P'ympton - ditto - St. Vincent - Enniskillen - Plympton - Nelson - Bathurst - Essa - Nottawasaga Huntley -	Prince Edward Kent ditto ditto ditto Simcoe - Kent ditto Halton - Lanark - Simcoe - ditto Carleton -	S. U. E. ditto. ditto. ditto. ditto. D. U. E. ditto. ditto. ditto. discharged serjeant-maj discharged soldier. discharged artificer.
Welch, Wilfiam White, James White, John White, Cornelius Woodcock, Paul Woolcutt, Roger Walker, John Winter, Frederick Whitley, Samuel Wall, William	- 5 April 183 - 19 Jan. 182 - <u>-</u>	0 — 10 June	8 { 19 {26.w.}2 N.}31	10 11 11 2 11 7 12 4 4 4 11	<pre></pre>	ditto ditto Goulburn - ditto Flos Enniskillen - Nottawasaga Mulmur - Belmont - Marmora -	ditto - ditto - ditto - ditto - Simcoe Kent Simcoe ditto - Northumberl Hastings	ditto. ditto. ditto. S. U. E. militia lieutenant. ditto. ditto. S. U. E. located by Hon.
Will, George Warner, Silas Whelan, John	- 3 Feb. 183 - 19 June 183 - 19 Jan. 182 - 14 April 185 - 9 June 185 - 3 Nov. 181	2 11 June 0 13 June 36	e w. 1 20 1 20 w. 1 7	7 3 7 12 6	200 100 50 100 	Elmsley Westmeath Esquesing London Medonte Wt. Gwillimbary Moore -	Halton Middlesex Simcoe ditto -	Robinson. discharged soldier. S. U. E. militia. free. discharged soldier. patent fee and surv paid. D. U. E.
260.			+ ~	1 .				(continued

269.

8

13

66

NAME	Date of the Order in	Date of		EXTENT AN	D SITU	ATION OF GR	ANT.	DENGADIG
of GRANTEE.	the Order in Council.	Patent.	Lot.	Con.	Acres.	Township.	County.	REMARKS.
		1836 :						
Warren, Peregrine	4 May 1836	14 June	{ 38 39 √x. 1 23	8 7 & 9 10	700	Nottawasaga	Simcoe -	late captain 66th regi- ment.
Witherup, John - Walsh, Aaron - Wade, William -	6 Sep. 1832 7 Dec. 1830	=	s. <u>j</u> 17 24 24	5 Third-st Fourth-st	100 1 1	Dummer - Cornwall - ditto	Northumberl. Stormont - ditto	discharged gunner. Crown land sale, 10 L
Wilkinson, William	4 Feb. 1830	-	w. 1 20	5	100	Richmond -	Lenox and Addington.	ditto. clergy reserve sale, 754
Williams, Benjamin Winter, Paddick -	19 Jan. 1820 24 Dec. 1825	15 June	N. 3 21 N. 1 1	4 15	=	Ops Mariposa -	Durham - ditto	militia. – – patent fee and survey paid.
Walker, George - Walbrooke, Robert	9 June 1836 6 Feb. 1822	17 June	F. 1 W. 17	7 4	=	Medonte - Trafalgar -	Simcoe - Halton -	discharged soldier. regulations, 1 January
Wood, William W. Wait, Gracy -	31 Mar. 1836 24 Apr. 1835	18 June	N. 3 6	11		Howard - Warwick -	Kent	1820. located by Col. Talbot. D. U. E.
Weegar, Nancy -	13 Nov. 1818		4	1		ditto	ditto – –	ditto.
Wright, Daniel - White, William -	7 June 1826 16 June 1819	20 June	26 N. J 10	3 9	100	Melancthon - - West Gwil- limbury.	Simcoe - ditto	S. U. E. patent fee and survey
Winterbottom,Sam. Wintermute, Abr	4 July 1833	21 June	s. 1 4 2	2 6	200	Collingwood ditto	ditto ditto	paid. militia. S. U. E.
Wintermute. Abr Williams, Christo- pher.	4 July 1833 20 June 1836	21 June —	27	6 Dundas-st.	3	ditto London -	Sincoe - Middlesex -	ditto. patent fee and survey paid.
Wintemute, Alex. Wees, William -	20 Oct. 1832 3 Mar. 1836	=	1 25	11 5	200	Collingwood ditto	Simcoe - ditto	S. U. E. ditto.
Wilks, Charles H.	6 Nov. 1834		6	6		ditto	ditto	discharged artificer.
Watt, William	25 July 1833 27 Nov. 1834	23 June	E. 11 27	4	100 200	Medonte – Marmora –	ditto Hastings -	discharged soldier. D. U. E.
Walden, Thomas -	9 Mar. 1830	-	w. 3 13	ŷ	100	Richmond -	Lenox and Addington.	discharged soldier.
Wilson, John -	26 Oct. 1825	25 June	s. j 1	6	-	Innisfil -	Simcoe -	patent fee and survey paid.
Wright, Arthur -	Land Board 1821.		E. 1	10	50	Marmora -	Hastings -	gratuitous.
Wright, George - Walton, George -	7 Dec. 1830	27 June —	$1 & \frac{1}{2} \\ 1 & \frac{1}{2} \\ $	10 Bay-street	sq. lks. 23,675.	ditto Port Credit -	ditto York	ditto. Crown land sale, 27 l.
Winniett, James -	-	-	- Parts 28,29,30.	3	acres, 40.	Brantford -	Wentworth -	Crown land sale, 501.
Willson, Matthias		—	-2 town lots.		sq. 1ks. 8,375.	ditto	ditto	Crown land sale, 5%.
Wilson, Benjamin		-	-1 town lot.		sq. 1ks. 3,835.	ditto	ditto	Crown land sale, 34
Whaley, William -	_	29 June	w. j 15	5	100		York	regulation% 5 January 1819.
Whelan, Fenton -	27 June 1836	-	E.] 14	10		Dummer -	Northum- berland.	discharged soldier.
Waggoner, Nancy	17 Mar. 1836	1 July	[N.]13 [8.]13	12 13	200	Mara	Simcoe -	D. U. E. militia.
Wilson, Andrew - Williams, Joseph -	19 Jan. 1820 28 June 1832	2 July 7 July		9 7		Sombra - Medonte -	Kent Simcoe -	discharged soldier.
Weagant, Cath Waters, Charles -	19 Dec. 1833 13 Oct. 1825			5 9	200	Collingwood Cumberland -	ditto Russell -	D. U. E. patent fee and survey paid.
White, John - Williams, Thomas	5 Sep. 1833 6 Nov. 1829		16 16	9 5	=	Collingwood Sarnia	Simcoe - Kent	S. U. E. ditto.
Wright, Elizabeth	7 Mar. 1833	29 July	40	11]	Nottewasaga	Simcoe -	D. U. E.
Yager, Jacob - Young, Jane -	19 Jan. 1820 13 June1818			17	100 200	Dawn Belmont -	Kent Northum-	militia. D. U. E.
Young, George -	19 Aug. 1833	28 May	23	4	-	Warwick -	berland. Kent	S. U. E.
Young, Joseph - Young, William -	9 Aug. 1820 3 Jan. 1827		6 21			Moore Enniskillen -	ditto ditto	ditto. ditto.
Young, Hiram - Young, John -	19 Jan. 1820 7 Dec. 1830		N. 1 44 - 2 town	11	100 sq. 1ks.	Nottawasaga Brantford -	Sinicoe - Wentworth -	militia. Crown land sale, 20 L 10 .
Young, William -	4 Feb. 1836		lots. E 1 1	11	47,332	Beckwith -	Lanark -	military emigrant.
Young, Daniel -	5 Sep. 1833	10 June	$-\mathbf{n}$	4	200 100	St. Vincent -	Simcoe - Middlesex -	S. U. E. discharged soldier.
Young, John - Young, John -	2 Aug. 1832 13 June 1836			3 12		Adelaide - Smith	Northumberl.	
Young, Samuel - Young, Stephen -	23 June 1836		8. 1 26	12 10	200	ditto Hungerford -	ditto Hastings -	ditto. S. U. E.

Provincial Secretary and Registrar's Office. } 8 December 1836.

D. Comeron, Secretary and Registrar.

: .

1,879 Patents.

67

No. 3.-RETURN OF THE SURVEYOR-GENERAL.

					· · · · · · · · · · · · · · · · · · ·	<u> </u>						<u> </u>	- <u>.</u>	
D I S T R I C T and		L. and Grants.	By Po	rcbase.		d under I Devisee ission.	Na and M	wal Ilitary.	Sett and othe	lers' r Grants.	to Males.	Total to Females.	Canada Company.	General Total.
COUNTY.	Males.	Females.	Males.	Females	Males.	Females.	Males.	Females.	Males.	Females.	Total to 1	Tota		Gen
EASTERN : Dundas Glengary Stormont	1 - -	-	- - 7	-	1 1 3	-	- 1 -	-		-	2 2 14	-	• • •	2 2 16
OTTAWA: Prescott Russell	- 5	- 6	- -	-	1	-	-	-	3	· • •	4 9	- 6	3. 	7
Johnstown : Grenville Leeds	1	3-	2 2	-	1	-	- 3		1	-	5 12	3 -	- 4	8 16
BATHURST: Carlton Lanark	11 17	- 12	2 5	-	-	-	3 3		4 12	-	20 37	12	2. 2	22 51
PRINCE EDWARD: Prince Edward -	-	-	1	-	. <u>.</u> .	1		-	-	-	1	1		2
MIDLAND: Frontenac Hastings Lenox & Addington	3 42 4	- 8 2	- 1 3		333	-	- 11 3	-	17	-	6 74 13	82	1	6 82 16
NewCASTLE: Durham – – Northumberland –	10 25	- 14	35	-	- 2	-	24 32	1 3	21 53	•	58 117	1 17	35	62 139
Hong: City of Toronto - York, 2d Riding - - 3d - 4th Simcoe	2 1 1 172	- - 2 57	1 13 2 3 8	-	- 3 - 2		16 6 106	- - 1 5	23 3 32	-	1 57 3 13 320	- - - - - - - - - - - - - - - - 	- 1 3 2	1 57 4 19 384
Gore: Hatton Wentworth	5	3	1 13	•	-		6	-	25 21	-	37 34	3	4	44 34
NIXGARA: Haldimand Lincoln	-		5	-	-	-	- ·	-	16 1	-	21 -1		•	21 1
LONDON: Huron Middlesex Oxford Norfolk	- 9 3	- 2 2 -	- 2 3 1		- 1 - 1	- - -	52 8		·61 7 1		- 125 21 3	- 4 2 -	25 4 6 4	15 133 29 7
Western: Essex Kent	.38 169	8 76	.3 .5	•		•	3 10	-	7 12		51 196	8 76	- 5	59 277
Тотаl	522	195	91		26	2	288	12	330		1,257	209	70	1,536

ABSTRACT of Descriptions for PATENTS issued between 1st April and 1st August 1836.

EXPLANATORY REMARKS.

The dates of the applications or petitions for the lands referred to in this Return, can in few instances be afforded by this department; the dates of the original orders or authorities are therefore inserted in lieu.

The locations by Colonel Talbot and by the Hon. Peter Robinson were generally made some years ago; the Orders in Council quoted in those cases are special orders directing the patents to issue, the grantees having fulfilled the conditions. This remark also applies to some cases of discharged soldiers, located by agents in 1832 and 1833.

All Patents are free of fees, except where otherwise specified.

The sales of the Crown and clergy lands, with the conditions annexed to those sales, are under the superintendence of the Commissioner of Crown Lands.

200.

Canada.	
of Unner	
Province	
1846.	
Allenet	
1st	
pue	
Anril	
191	
between	
issued	
f Land	
GRANTS OF	
Gr	
rintions	
Desc	
Jo I	
-RETURN	

District and County.	Townshin.	Grantee.	Nature of Claim.	Number of	Date of Warrant or	Date of Location.	Conditions.	When the Description	Purchase	Fres.
				Acres.	other Authority.			issued.	Money.	
EASTERN : Dundas	Williamsburgh	Henry Schewidfeger -	Claim allowed	100	Claim allowed under com., July 1828.	n., July 1828.	•	6 Apr. 1836	£, s, d, 	Pat. fee paid.
		John Link	[July 1828] M. C	200	Special O. C., 7 Aug.	an old date,	•			
Glengarry -	Lochiel -	Alex. M'Leod	Discharged soldier	100	9 April 1831 -	settled on in 1824	{ Reside on grant } { three years	15		
	Lancaster .	Neil M'Donald -	•	200	Claim allowed under com., July 1824	n., July 1824 •		20 1 1	8	Pat. fee paid.
Stornont .	Cornwall -	David Sheets Arch. M ⁴ Donell -	•••	100 50	ditto • • • • • • • • • • • • • • • • • •	1821. 1834.				
	Finch	Canada Company -	•	200	O. C., 4 Feb. 1836 -	•	, ,	5 May -		
	Osnabruck -	John Papts, sen	•	200	Claim allowed under com., July 1827	., July 1827 •	•	5 Apr		
	Town of Corn-	Peter Carpenter -	Crown land sale -		Cert. C.C.L., 27 Mar.	•	1 1	,	10 -	
	wall.	T.B. Anderson & anoth	ditto	-	ditto. 13 Feb. 1836 -	•	•	14	10 1	
		Hugh M'Collum -	ditto • • •		ditto, 10 June 1836 -	•	• •	- 'un(01	10 10 -	
		Aaron Walsh	ditto	• ••	ditto	 	• •			
		William Hassell	ditto		ditto, 2 Mar. 1836 - ditto. 16 June 1836 -	· · ·	• •	1 1	1 1 1 1 1 1 1 1	
		George Anderson -	(Settler regulations,)	•	O. C., a Feb. 1810		Settleint duty and	1	l 1	f Pat. fee and
		Paul Malotta inn	(0 July 1804 - J		. 14 Feb. 842	· · · · · · · · · · · · · · · · · · ·	lices			Lsurvey paid.
		John M'Donald -	ditto	• ••	- 19 Jan	 	ditto,			
		George Sutherland -	ditto		— 17 Feb. – • – • – • – • Chim allowed under com. July 1834	. July 1894	ditto	18		•
O'TTAWA:			•	•		toot find to		fmafie		
Russell	Caledonia -	Ewen M'Masters -	Settler regulations,] 6 July 1804 -]	100	O. C., 6 Feb. 1823 -	•	[Settlem' duty and] 21 Jun	21 Jun	•	Pat. fee and survey naid.
	Hawkesbury, E.	Canada Company •		100	- 4 Feb. 1836 -			5 May -		
	Plantagenet -	John M'Crank -	Settler regulations, []	200		By Ld. Bd., 6 Oct. 1825.	Settlem' duty and [fees []	5 Apr		Pat. fee paid.
		Moses Ryan	ditto	100	ditto	26 Jan. 1821 -	ditto		1	- ditto.
		Canada Company -	• •	100	Claim allowed under com., July 1834 O. C., 4 Felu. 1836 • 1 •	- 1834 -	•••	15 Apr 5 May -		
		Ditto - · ·	•	100	ditto.			•		
	Clarence .	Ditto	•	100	O.C., 4 Feb. 1836 -	• •	• • • •	5 May -		
	Cumberland -	Ditto	*	200	• • ditto		•	ditto.		
		James M'Nally -	Settler regulations,)	200	Gen. O. C., 13 Mar.	previous to 31	Settlem ^t duty and 32 Jun	25 Jun. –	•	Pat. fee and
			f toot find of) 	Dec. 1825 -]				Louisey James
	_	-	-	•	-	-	-	-	-	

SALE OF LANDS IN UPP Pat. fee and survey paid. Pat. fee and survey paid. I. . . 1 10 ... 23 July 183(²9 – – • ditto. 8 Apr. – 1 1 1 14 Apr. --1 1 1 1 1 31 May - 5 17 Jun. -- 24 May -111 1 ထ လ္လ လ္လ 51 grant] and) and . Settlemt duty . Alleside on gr Athree years -Settlent duty • • . R 1 4 L 51 By Ld. Bd., 2 June 1821. 10 Mar. 1836 12 Feb, 1836 9 July -- - ditto - - ditto, 18 Feb. 1823 4 Mar. 1836 1836 26 Aug. 1833 13 Oct. 1825 a ditto. 18 Dec. 1832 C. C. 4 Sept. 1834 -183 - 183 - 1834 -183 - 1834 -183 - 1834 -1834 -1834 -5 Feb. 1835 -5 Jan. -28 Mar. 1833 -Gen. O. C., 13 Mur. [1819. O. C., 23 July 1832 -- 4 Feb. 1836 -Cert. Adj. gen. Mil., [11 Oct. 1820 - ...] - 15 Mar. 1836 -O. C., 5 April 1820 -4 Peb. 1836 -ditto. 101 Mar.) O. C., 7 Aug. 1829 ŧ anter lou | Cert. C. C. L., 22,016 April 1836 -3 ö (Gen. O. (1819) -1 200 200 200 200 200 200 200 200 200 200 100 100 100 200 200 100 200 200 Settler regulations,) 6 July 1804 - 1 Settler regulations, [6 July 1804 -] S. U. E. 1 1 . . () Discharged sergean Sale ditto -ditto -ditto -ditto -S. U. E. S. U. E. July 18 U.E. s. U. E. Militia ditto D. U. 1 C. L. Alex. Campbell . Louis Lecuen, or Lc. cugea. Elizabeth Smith -Canada Company -Ditto -. . Duncan M'Kenzie John Grant -Canada Company Dianu Cozens -Christy Ann Co Margaret Cozens Alex, F. Cozens Julia Ann Oozen Rachel M'Cann Simon Cass -**Cluarles Waters** Thomas Sellick John Johnson Hiram Naton Linus Field . **Fown of Prescott** South North Gloucester Osgoode Gower, 1 Gower, 1 . **NWOTSNHOU** Grenville 269. ĸ

٠

¥ - 12

68

PER	CÀ	N	AD	A.							6	9
				f Put, fee and	survey paid.							(continued)
	37 10 -									1 1 22		
				t								
- 11 Apr	- 10 Jun			- 100 12 -		<u>،</u>		- vlulo	5 May -	- June -	1 9	
•	•			, , ,				•	,		grant]	
•	•			Pavment of 6				•	•	•	[Reside on grant] 6	•
	,			•	1			1830	•	•	<u></u>	-
- 8 Jan. 1835 - 7 Apr. 1830	•	19 Jan. 1830	- 1 Mar 10 Aug. 1832.		•			19 Apr. 1820 - O.C., 7 Apr. 1836		,	•	
ي د	5		• •) <u> </u>				0	•	101	· · ·	-
an. 18;	C. L.,	une 18;	lar. eb. 18	0V 18	4 Feb. 1830 -		<u>.</u>	pr. 182	b. 183(''' ::	2b. 183.	
1 8 1	Cert. C. C. L., 16	0. C., 8 J		- 5	- + F	ditto.	ditto.	A 01	U. C., 4 Feb. 1836 .	[Cert. C. C. L., 10] June 1836	O. C., 3 Feb. 1834	
170	74	200	200 200	200	100	32	32	100	200	100		
sation) acres	e sale	•	•••	1796	•	•	•	•	•	. •	oldier	•
compen	Clergy reserve sale	्र	•••	g July	•		,	•	•	ale -	rged s	
As for los	Clergy	D. U. E.	ditto -	Regs. 9 July 1706	•		•	Militia		C. R. sale	Discharged soldier ditto	
• ≈	6			son -	,	. ,			,	•	•	
Caldwe	5	alıy -	mpkina upp	Hender	ynnpany	. •	•	Jerwood	mpany	•	nne	
John M.	James Mills	Pheebe Leally -	Sarah Knapp	Jonathan Henderson -	Canada Company	Ditto	Ditto	Reuben Sherwood	Canada Company	John Green	Patrick Winne	•
Marlborough - John M. Caldwell - { As compensation }		,		Bastard -		Burgess -			Crosby, N	Elizabethtown	Elmsley -	.
				•	 · · ·							•

Leeds

			CIL RELATING TO	J THE			244					DS IN UPP				
Fecs,			· · · ·	Pat. fcc and survey paid.					& pat. feo paid. pat. feo paid. ditto.	- Put. fee and survey paid.				- Pat. fee and survey paid.		
Purchase Money.	£. x. d. 37 10 -			•		-			• • •	1 ¹ 22 24		······		•	115	ζς ^Ω ς 1 1 1
When the Description issued.	1836 : 27 May - 30 - ditto. 16 June	7 April 27 May 38 –	 2 April 2 16 June ditto. ditto. 17 June 	< -	ditto. ditto. 6 April 27 May			31 May	10 June 21 July ditto 5 May	20 June 9 June 8 April ditto.	8 June 8 April	9 - 10 May		as July 6 April 5 July 11 May	23 1 1	10 - 11 17 - 11
Conditions.	Res. on grant 3 years	e. on grant 3 years Sett. duty	l'o complete his grant	Sett. duty and fees	ces, on grant 3 years ditto	- •	-1 5	•	Sett. duty and fecs ditto ditto	ditto	Res. on colony, 2 years and S. D.	• • • • • • • • • • • • • • •	· · · ·	Sett. duty and fees	•	••••
Date of Location.		om. July 1835 - 26 Oct. 1835 - prior to 1825 -	in 1836	12 Mar. 1836 - 18 Sept. 1834 - 12 Mar. 1836 - 18 Sept. 1834 - 18 Sept. 1832 -	8 Oct. 1832 - 1 27 Dec. 1833 - 16 Jan. 1833 - previous to 1825			30 May 1833 -	by MrNab ditto ditto	1 Aug. 1824 - 25 Feb. 1836 - (litto - 836 -	11 Cut. 1934 - - Jau. 1836 - 28 Aug. 1833 -	30 Apr. 1834 - 21 April – 4 Mar. 1836 - ditto - ditto - ditto -	4 Mar. 1836 - 12 Feb Jan. 1836 - 4 Mar. 1836 -	- Jan. 29 Oct. 1831 - 6 Feb. 1836 -		••••
Date of Warrant or other Authority.	1 2 2 2 4	Claim allowed under c O. C. 10 April 1834 - 5 Nov. 1835	- 31 July 1823 - 31 July 1823 Cert. A. G. M. 21 June 1820. ditto 18 March 1836 ditto - ditto - ditto - ditto - ditto - 1831 - O. C. 9 Jan. 1822 -	Cert. A. G. M. 26 January 1836. O. C 18 May 1833 - Cert. A. G. M. filed 15 February 1836. O. C. 18 May 1833 - - 1 Dec. 1824 -				Cert. A. G. M.	O. C. 17 March 18,36 - 19 July - - ditto - 4 Feb	 I. March 1836. J G. O. C. 13 March 1815 O. C. 26 Sept. 1831 O. C. 11 Jan. 1834 I. 8 July I. 7 Aug. 	- 25 Aug 23 Aug. 1833 Sp. 8 Aug. 1833 - 18 April 1821		Cert. A. G. M. [12 January 1836.] Ditto 8 May 1831 Sp. O. C. 8 Aug. 1833 O. C. 26 Aug. 1818	- 8 Aug. 1833 - 24 Oct. 1831 - 3 Jan. 1833 Cert. A. G. M.	Cert. C. G. L. 1936.	Ditto 20 April 1030 O. C. 23 May 1836 Cert. C. C. L.
Number of Acres.		62 50 100	100 ditto ditto ditto	100 00 100	100 100 100 100	-		100		ditto ditto	400 400	200 ditto ditto ditto	100 ditto 1424 200	ditto 100	300	100 100 100
Nature of Claim.	C. R. sale Militia Dis. serjeant - Dis. U. E Sett. regs., S. U. E	Dis. soldier [Emig. sett. loc. by] Qr. Mast. G. Dep.]	Emig. settler regs. 6 July 1804. Militia ditto ditto ditto		s. soldicr		Star.	Militia	Sctt. under M'Nab of N!Nab. ditto ditto	C. K. Sale Sett.regs. 6 July 1804 Dis. serjeant D. U. E	Bupplementary Brant as compen. Purser R.N.	D. U. E. ditto ditto ditto ditto	Militia ditto Sup. grant and com. D. U. E	Sup. grant and com. S. U. E. Sett. regs. 6 July 1804 Militia	ale •	ditto • • •
Grantee.	r ch · · ·	James Tuffs J Joseph Kendrick -] Michael Steadman - [Robert Shirreff - Simon Fraser, sen William Barton - Silas Hamblin William Bullis - John Baker, jun Henry Fraser E	· · · · ·	John M'Dernid - U_1 John Barry - d_1 Can. Co	- 		Donald M'Arthur -	Donald Fisher	Francis Abbott - James Armstrong - William Burley - Elizabeth Adams - John Adams Plache Rockwood -		Margaret Casselman - Margaret Gallinger - Joseph M'Intyre - Alex. M'Nunghton - Mary M'Intyre - Mary M'Naughton -	Ephraim Olmstead - Murdoch M'Leod - Chas, Platt Treadwell Mary M'Douell -	Chas. Platt Treadwell Mark Wright John Buckham - William Mr Nerrin -	Alex. M'Gregor	Duncan M'Laren - John M'Tavish - Duncan M'Ewen -
T'ownship.	 U.M	Yonge	Fitzroy	Goulburn - Huntley -	Horton				Nepcan	Pakenham - Pembroke -	Ross			Torbolton - Bathurat -		
District and County.	JOHNSTOWN- continucd. Leeds-con:1 ⁴ .	** <u>**</u> ******	BATHURST : Carleton		Lanark			269.	Carleton -	Lanark -	•	K 2		Carleton	***	

	ORDERS IN COUNCIL RELATING TO THE		SAI	LE OF LANDS IN UP	PER CANADA.	73
F. e.s.	- Pat. fee and survey paid.			- Pat. fee and survey paid.		- Pat. fco and survey paid. ditto. ditto. (continucd)
Purchase Money.	۲. ۲. ۲.	-		1 1 1	03 1 1	
When the Drscription issued.	1836: 1 June 1 June 1 June 2 May 5 May 5 May 5 May 5 June 13 - 13 - 13 - 13 - 13 - 13 - 13 - 13 -	· · ·	11 April 10 May 21 June 13 – 17 – 15 April 15 June 15 June	ditto ditto ditto ditto 13 June ²⁵ - ditto ditto 8 April	ditto ditto ditto 31 - 6 June ditto ditto 8 June 15 April	5 - 10 June 23 July 28 -
Conditions.	Sett. duty			Res. on grant 3 years 	Sett. duty	Sett. duty and fees
Dute of Location.	prior to 1825 - ditto		21 June 1832 - 23 Mar. 1833 - 8 Duc. 1832 - 10 June 1820 - ditto - 16 April 1821 - 2 Feb. 1836 - 2 Jan. 1832 - 8 Nov. 1831 -		28 June	om., July 1833 - prior to 1825 -
Date of Warrant or other Authority.	O. C., 4 Feb. 1836 - ditto - ditto - ditto - ditto - ditto - ditto - ditto - show, 1824 - show, 1824 - show, 1836 - ditto - a8 Peb. 1836 - 13 June 1833 - 18 Peb. 1836 - 13 June 1838 - 14 Mar. 1836 - 15 Peb. 1836 - 15 Peb. 1836 - 15 Peb. 1836 - 16 June 1836 - 16 Peb. 1836 - 16 Peb. 1836 - 16 Peb. 1836 - 16 Peb. 1836 - 15 Peb. 1836 - 16 Peb. 1836 - 1831 - 1832 - 1831 - 1831		O. C., 12 June 1833 - 21 Mar. 1833 - 6 Drc. 1833 Cert. A. G. M., 7 June 1820 - 17 Feb. 1836. [6] Cert. A. G. M., Cert. A. G. M., - 24 April 1835 - 24 April 1835	- 5 Sept. 1833 - 11 Oct. 1833 - 2 Oct. 1834 - 13 May 1819 - 28 Feb. 1833 - 13 Mar. 1819 - 13 Mar. 1819 18 April 1821	$\begin{array}{cccccccccccccccccccccccccccccccccccc$	Claim allowed under c O. C., 23 May 1836 Cert. C. C. L., 33 July 1836. O. C., 12 Mar. 1827
Number of Acres.	100 100 100 100 100 100 100 100 100 100		ditto ditto ditto ditto ditto ditto	· · · · · · · · · · · · · · · · · · ·	and ditto ditto ditto ditto ditto ditto	1 1 1 123200 81, 1k8,
Nature of Claim.	Sett. loc. by qr Miltio - by qr Miltin - by qr S. U. F. Miltin - bis soldier - litue - by qr Bis soldier - bis - ditto - by qr S. U. E. bis - ditto - bis - S. U. E. bis soldier - S. U. B. bis - ditto - bis - ditto - bis - ditto - bis - ditto - bis - S. U. B. bis - ditto - bis - ditto - bis - ditto - bis - ditto - bis - S. U. B. bis - ditto - bis - ditto - bis - Bis - bis - ditto - bis - Bis - Bis - bis - Bis - bis - Bis - bis - Bis - bis - B		S. U. E. ditto	Dis. artificer - Dis. actificer - ditto - Dis. artificer - Dis. artificer - Jis. artificer - Jisco, 6 July Sett. regs. 1 Jan. Sett. regs. 1 Jan. ditto - ditto - Purser R. N.	D. U. E	C. L. sale
Grantee.	William Young John Nicholl		Thomas Rankin Deborah Mraggart - John Scott, jun. Mahew Tupper - Nicholas Ault - Eliakim Squires - George Abbott - James Lally		Mary Ann Adams - Jane Clow Sarah Babcock - John Roge John Robertson - James Hunter Joseph Wiltze Abigail Snyder David Sheets	Nadab Eastman and another. Rev. Peter James de la Motte. Dawson, Kerr George Humeread -
Towaship.	Beckwith-contd. Darling - Lanark Ramsay - Hungerford -		Madoc Marmore -			Town of Perth Westmeath -
District and County.	BATHURST— continued. Lanark—cont ^d .		MIDLAND: Hastings -	. тапинт а	Lanark	Lanark -

ta ta farata a

Canada-continued.
Upper
Land,
Grants of
ſo,
otions
- Descrij
1

ċ

-		ORDEI	RS IN	COUN	ICIL R	ELAT	NING 1	го тн	E		
Fors.		Pees remitted.	Pat. fee paid.					•		· ·	• •
Purchase Money.	£. s. d. 73 10 -	•	•								
When the Description issued.	1836: 8 June - 4 July	7 May 17 -	10 June 6 April 1 June		8 April			10 June 14	ditto.	ditto.	ditto.
Canditions.	• •	•••	• • •	•••	• •			• • •	· · · ·		ditto
Date of Location.		m. July 1835 - 16 May 1836 -	16 Nov. 1834 - m. July 1835 - July 1833 -	21 Nov. 1834 - 13 May 1830 -	8 March	ditto. ditto.	3 April 1835. 8 Mar. 1836. ditto.	30 Oct. 1823 - 14 June 1836 - 31 May —	ditto or i	ditto	l prior to 1828 - J ditto ditto
Date of Warrunt other Authority.	Cert. C. C. L., 8 March 1836. Claim allowed under com. July 1834	Claim allowed under com. July 1835 Cert. A. G. M. filed J 16 May 18		O. C. 2 Nov. 1834 - 24 Mar. 1835 Cert. A. G. M. filed)	[2 July 1836.] Ditto - 14 July 1820 Ditto - 5 Mar. 1836 Ditto - 22 Sept. 1820	Ditto - 5 Mar. 1836 ditto		1821. J			
Number of Acres.	98 50	300 100	ditto ditto 15	200	ditto ditto	ditto ditto	200 ditto ditto	100 ditto	ditto ditto	ditto ditto	ditto ditto ditto
Nature of Claim.	C. L. sale	Militia .	ditto - • •	S. U. E Dis, artificer -	Allitto	ditto	D. U. E. S. U. E. S. U. E.	Militia	ditto	ditto	Emig. settler
Grantee.	Paul Cronk Anu Connor	Samuel Merrill • George Thomson •	Martin Clement - Henry W. Bowen - Daniel Everitt -	• 1 _ •	Simon Treyer Thomas Caton George M'Mullen - Abuer Bishop	Malcolm M'Pherson - William Fairman -	Catherine M'Master - Benjamin A. Birdsall Thomas Wright -	Timothy Storing • William Franklin • John Franklin •	George Oliver 'Thomas Conklin Henry Franklin -	Thomus Smith Frederick Peuce - Francis Powley -	Edmund Burko - John Quinlan Denis Murphy Jeremiah Murphy -
Township.	Big Island - Hallowell -	Ilinchinbroke	Kingston -	Portland - Elzevir -	Ilungerford -			Marmora -			
District and County.	PRINCE EDWARD: Prince Edward	NIDLAND: Frontenac			Hastings	-					

													Ś	SA	L	E	0	F	L	A	N	DS	5]	IN	τ	JPI	PE]	R.	C.	AN	A	DA	L.									7.	5
						-							Pat. fee paid.			-							L Dat Gand	survey paid.	Dat Farmer	survey paid.	ditto.						•										(continued)
	-											-	•		- 15									•		, ,	•																
-	; ; ;	ditto.					0110		(ilto.	ditto.	ditto.	20 July	10 June -		14 April -	- 38 -		10 June	13 -		1	- 12	0 -	6 April -	10 1	• • • •	- June -	10 May		6 April ditto.		o June	 1 ∞	8 July	31 June	24	ditto.	10 June	10 May	ditto.	aune z		
		ditto					s 1	•	•	•	t 1	•	, ,		1	Res. in colony 2	ys. & S. D.	Res. on grant 3 yrs.	Res. in colony 2	ye. & S. D.	Per on crowt o up	wes. on grant 3 ys.	Sett. duty	•	•	Sett duty and fees	ditto	•		• •		•	•	•	•	•	•	•	•	•	•		
		ditto -		- Nov 1806			7 June 1030 -	- Auto 18	1 June -	31 Mar	24 Dec. 1825 -	3 June 1830 -	8	-0- 6	•	10 Feb. 1836 -		Nov.	30 May 1836 -		18 April 1834 -	. Lion	nuiter to 1828 - 1	ni. July 1834	July 1834 -	23 Jan. 1826 -		21 Nov. 1834 -	•	y 1834	C001 1	•	•	m. July 1835 -	1 June 1833 -	Sept.	20 Aug	•	16 Mar. 1833 -			16 Mar	
-	1	0. C., 12 May 1836				•	-	ren. 1	-	- 27 Nov. 1834	- 23 Dec. 1825	Feb. 1	Ĩ		a March 1896	O. C. a July 1835		- 10 Dec. 1832	- 20 Sept. 1833		3 April 1834	3 May 1032	- 2 June 1836	Claim allowed under com.	ditto	D. C., 10 May 1819		- 2 Nov. 1834	- 4 rep. 1030	Allowed under com. July	Cert. C. C. L. JI	2 March 1836.	Ditto - 11 Peb. 1836	Jaim allowed under com.	D. C., 17 Nov, 1830	9 Mar.	6 Sept. 1	Auril 1896.				- 10 Multy 1033	
-		ditto		0000					ditto	ditto	ditto	ditto	46	<u>}</u>	100	462 1	 +	100	300		340	100	100			-	-13	.50	001	ditto		200	ditto 1	100	150 0	100	300	100	182 / (200	ditto	ditto	
		ditto -			0. U. I.	OIIIO	ditto	ditto	ditto	ditto	ditto	ditto		· · ·	C. L. sale -	Com. R. N.		Dis. soldier	Lt. N. N		Capt. 7th regt	Liis. soldier	Emig. settler -	•	3	Sett. regs., 6 July	ditto	S. U. E.	•	3 t	•	C. R. sale	C. R. sale		Dis. serjeant	Dis. soldier	Dis. scrjcant -	C. R. sale	S. U. E.	•		ditto	
-	-	Thomas Callaghan -	William Wall -	Michael Sheenan -	Samuel D. Furdy -	Abraham Collard	Kachael Richardson •]	Joseph Purdy	John Richardson -	Christiania Wood -	Elizabeth Green -	Arch Connholl inn	Mone More -		Elias C. Brown -	Iohn I angolianin -	Junit Guor mino	Patrick Donegan -	James Harper		John Landon	Hugh Carley	Robert Downman -	James Harris	Thomas Coleman -	William Hales		usu	Can. Co	Denis Lucas	•	Abraham Dewitt -	Gilbert Hogaborn -	Isaac Post	•	en .	John Mowat]	William Wilkinson -	Charles Loucks - 5	Isaac f.oucks	Mary Dulyca	Amarilla Scott -	
•		1	20		-		~						Sidnow .	faunice	Tycndinaga •))								Town of Belle-	ville.			Camden, E.	Ditto	Ernest-town -				Fredericksburg				· .					
																					-						•	Lenox and Ad.	ungton.			-											

К4

****** . •

۰.

*****'

269.

_ _ :
ت ا
=
C
•
U
-
- 1
÷.
~~~~~~~~~~~~~~~~~~~~~~~~~~~~~~~~~~~~~~~
ž
~ ~
2
_ e
0
-
<u>ہ</u>
ç
~
_ C_
5
~
~
1
=
~
÷
**
č –
2
<b>F</b>
<u> </u>
for
2
ŝ
=
-
•
7
. =
- <b>-</b>
C C
ŝ
-
$\frown$

1		Nature of Claim.	of Acres.	other Authority.	Date of Location.	Conditions.	When the Description	Purchase	Fecs.	
		change for)	g				Issued.	£. s. d.		
	Henry Vansittart - Henry Vansittart -	certain property surrendered - R. Adm. R.N	.6 ₅ 8	O.C., 20 Jan. 1836 - 3 July 1834 -	10 Apr. 1835	f Reside in colony)	27 Apr. 1836			
- munumi	Canada Company -	•	100					-		
Cavan	Joseph Rutherford -	Settler regulations,	ditto		11 June 1818 -	Settleme duty and	- Yunu c 18	•	f Pat. fee and	_
	Walter King -	ditto	ditto	ditto	•	(rees • • • • ] • • ditto • • •	• ditto.		Rurvey paid.	
	Benjamin Barnes -	[[Settler regulations, ]]	150	- 23 Dec. 1825 -	9 Feb. 1833 -		• ditto.			
	Robert Seney	· · ditto · ·	ditto	ditto	ditto	ditto	• ditto.			
	Gustavus Howden -	C. R. sale	100	Cert. C. C. I., 8 Feb.)	•	•	21 June –	0ÿ		
Clarke	Wilijam Phair	Dis. scrjcant	300	O. C., 12 June 1832 -	2.5 June 1833 -	f Reside on grant	• ditto.			
Darlington -	Jacob Hughson	Regs., 9 July 1796	100	- 25 Feb. 1836 -	•	fees,	- oml. 11		f Pat. fee and	
	Canada Company .	•	200	     	•		s May -		l survey puid.	
Eldon	Mary Hart, widow of discharged soldier	ischarged soldier -	100	- 2 Aug. 1832 -	17 Aug. 1832 -	[ Reside on grant)	4 Anr			
	George Ross -	Dis. sergeant	200	- 7 Jan. 1827 -	, 1 ) )	unree years	6 June –			
	filythe Armstrong -	UIS. soldier	ditto	- 24 Apr. 1833 -	19 Oct. 1833 .	•	0 1 1			
÷	John Carr	ditto	ditto	Nov.		•••	10			
	John Cummings -	ditto	ditto	- 2 Dec. 1830 -	July	· · ditto · ·	- ditto.	-		_
	John Hughes	· · ·	ditto	- 23 Jun. 1832 - 23 July 1832 -	12 Feb. 1836 - 11. July 1859 -	ditto	- ditto.			
	James Byrnes -	ditto	ditto	ditto	j ı	ditto -	- Jine -			
	John M'Donald	[ Follower of Mr.]	200	- 8 Mar. 1826 -		cm ^t duty and	i o June –	•	f Pat. fee and	
Fenelon -	Thomas Madden -		ditto	- 11 Alle 1891 -	01 Oct 1801	J			Lsurvey paid.	
	John Miller				31	•	- CIITO.		-	
	Robert M'Carroll -	· · ditto · ·	ditro	· · · (litto · ·	1831	- clitto -	- ditto.			
	George Foster	ditto	ditto	- 0 June 18,16 -	By arcut. 1832-3		- dilto.			
	John Conolly	Dis. soldier -	100		ditto	•	21			
-	Edward Sliney -	Emig. settler -	ditto	- 12 May {	Loc.byhon.P.R.	ر در	1			
•••••	James Rotchford .	•	ditto -	ditto	ditto -	ditto	· ditto.			

	SALE OF LANDS IN UPPER CANADA.	77
•	<ul> <li>[Pat. fee and</li> <li>[survey paid.</li> <li>ditto.</li> <li>ditto.</li> <li>ditto.</li> <li>ditto.</li> <li>frat. fee and</li> <li>[survey paid.</li> </ul>	(continued)
	23 · · · · · · · · · · · · · · · · · · ·	
	grant   14 June - 14 June - 14 June - 13 June - 13 June - 13 June - 13 June - 14 June - 11 June	8 July - 20
		1 1
	ditto ditto ditto ditto 16 July 1833 31 Mar. 1836  17 Feb. 1832  31 Dec. 1825   2 Feb. 1836        -	30 July 1835 - May 1836 -
•	ditto	8 Mar. 1830 - 28 Mar. 1833 -
	$\begin{array}{c c c c c c c c c c c c c c c c c c c $	aoo ditto
5	<ul> <li>ditto</li> <li>ditto</li> <li>u. ti.</li> <li>Jis. u. ti.</li> <li>Jis. u. ti.</li> <li>Jis. u. ti.</li> <li>Jis. soldier</li> <li>C. R. sale</li> <li>July 1804</li> <li>ditto</li> <liditto< li=""> <li>ditto</li> <liditto< li=""> <li>ditto</li> <liditto< li=""> <li>ditto</li> <liditto< li=""> <lidito< li=""> <l< th=""><th>s. U.E. s. U.E.</th></l<></lidito<></liditto<></liditto<></liditto<></liditto<></ul>	s. U.E. s. U.E.
	arald	John M'Donell - Jacob Rickley -
	Hope	

L

\$.

269.

SALE OF LANDS IN UPPER CANADA.

76

78		ORDERS IN COUNCIL RELATING TO THE	· · · · · · · · ·			
	Pces.				f Pat. fee and survey paid.	
	Purchaso Moury.	۲ ۲ ۲			•	
	When the Description issued.	4 Apr. 1836 31 May - 9 June - 15 Apr 21 21 21 21 21 21 21 21 21 11 - 11 -	:		- ditto. - ditto. - ditto. - ditto.                       	31 + 16 5 - 9
	Conditions.	Payment of fees - Settlement duty - Settlement duty - Iteside on grant three years                                              	<b>•</b> 5		In addition to former grant Residue of grant - f Reside on grant (three years - f Reside on grant (three years - - ditto - - ditto - - ditto -	Settle Settle Reser Reside three On Bettler by 1 J
	Date of Location.	(Old date) 13 Feb. 1836 13 Feb. 1836 15 May 1833 15 May 1833 2 Mar. 1836 2 Mar. 1836 2 Mar. 1836 2 Mar. 1836 2 Mar. 1836 2 Mar. 2 2 Mar. 1836 2 Sept. 1833 6 Oct. 1834 2 Sept. 1836 2 Sept. 1836 2 Sept. 1836 2 Sept. 1836 2 Mar. 1835 2 Mar. 1836 2 Mar. 1837 2 Mar. 1836 2 Mar. 1846 2 Mar. 1907 2 Mar.	-		a7 Feb. 1836         20         20         20         20 April         25 Jan. 1834         30 Nov. 1833         20m., July 1835         13y agent         13y agent         19y agent         19y agent         19y agent         19y agent         19y agent	<ul> <li>Liy Kon, P. R.,</li> <li>Prior to 1848 -,</li> <li>ditto -</li> <li>ditto -</li> <li>ditto -</li> <li>1834-3</li> </ul>
	Date of Watrant other Authority.	O. C., 8 June 1798 - (Cert. A. G. M., 5 Mar, 1834 - 7 Aug. 1834 - 7 Aug. 1834 - 7 Aug. 1834 - 10. C., 12 Mar, 1833 - (Cert. A. G. M., 19 June 1834 - 10. C., 7 Aug. 1834 - 10. C., 7 Aug. 1834 - 10. C., 2 May, 1834 - ditto, 21 June 1834 - ditto, 22 July 1834 - 10. C., 2 Oct. 1834 - 2 Sept. 1833 - 2 Sept. 1834 - 1010, 22 July 1834 - 2 Sept. 1834 - 1010, 22 July 1834 - 1010, 22 July 1834 - 1010, 22 July 1834 - 1010, 22 July 1834 - 100, C., 23 July 1834 - - 2 Sept. 1834 - - 2 Sept. 1833 - - - 3 June 1833 - - - 9 June 1833 - - - 9 June 1834 - - - 9 June 1834 - - - 9 June 1834 - - - 9 June 1834 - - - - 9 June 1834 - - - - 9 June 1834 - - - - 9 June 1834 - - - - 9 June 1834 - - - - - 9 June 1834 - - - - - - - 9 June 1834 - - - - - - - - - - - - - -		•	<ul> <li>11 Feb. 1836 - 37 Feb. 1836</li> <li>8 May 1833 - 20</li> <li>8 May 1833 - 39 April -</li> <li>5 May 1836 - 39 April -</li> <li>5 May 1836 - 30 Nov. 1833</li> <li>Claim allowed under com., July 1835</li> <li>O. C., 4 Feb. 1836 - 183 april -</li> <li>Aug. 1831 - 183 april -</li> <li>Aug. 1831 - 183 april -</li> <li>11 Aug. 1831 - 183 april -</li> <li>11 Aug. 1831 - 193 april -</li> <li>12 Aug. 1831 - 193 april -</li> <li>13 Aug. 1831 - 193 april -</li> <li>14 Aug. 1831 - 193 april -</li> <li>15 Aug. 1831 - 193 april -</li> <li>16 Aug. 1831 - 193 april -</li> <li>17 Aug. 1831 - 193 april -</li> </ul>	12 May
-	Number of Acres.		-		ditto ditto 300 400 100 100 100 ditto ditto ditto	
-continued.	Nature of Claim.	Regs., 9 July 1796 Militita		(F	ditto	ittler fier 1815
3Descriptions for Grants of Land, Upper Canada	Grantee.	Paulina Walters Isaac Jolunson			Daniel Ferguson William Hicks Angus M'Donell - William Cannon - Jonathan Tippiug - John Cronk Canada Company - Mary Phelan Robert Simpson Joseph Murray - Patrick Farley	
ations for Grants o	Township.	Continued. Asphodel I Belmont - I			Cramatic Douro -	• Dummer
3Descriț	District and County.	NewCASTLEco Northumberland			269.	L 2

ORDERS IN COUNCIL RELATING TO THE

SALE OF LANDS IN UPPER CANADA.

79

(continued)

ditto.
ditto.
ditto.
ditto. - ditto. · ditto. 13 June ditto July Settlement duty ditto ditto ditto ditto ditto Reside on three years Ē **C 8**10 By ngt., July 1839 By ditto - -1 Aug. 1834 lly agent, 1832-3 ditto -15 Mar. 1833 29 Aug. 1832 29 Aug. 1831 by ag 1833 Sept. Uct. 1 Loc. 4 Mny 1836 -21 July 1831 -23 July 1832 -19 Mar. 1836 -28 Feb. 1835 -. 1.1 ٠ 6 Sept. 1832 -11 Aug. 1831 -15 May 1832 -6 Sept. 1832 -12 July 1831 -27 June 1836 -ditto -7 July 1831 -<u>'</u> [ 100 200 100 ditto ditto ditto ditto ditto ditto 300 ditto Scot-. . 1... . . . . . . . - ditto -(Emig. from S land in 1815 Dis. soldier -Dis. serjeant Dis. soldier -Dis. soldie ditto Dis. ser ij; . . . . . . . A.hn Witherup William Cledesdale George Burney John Fraino Daniel Murphy David M⁴Pherson James Range -John M'Kennan **Charles Sheridan** Daniel Gates Peter Doylo Fenton Whela William Arch

	ORDERS IN COUNCIL RELATING TO THE		SALE OF LANDS IN UPPER CANADA. 8
Fees.	- Pat. fee and survey paid. ditto.		ditto. ditto. survey paid. ditto.
Purchase Money.	7: * ⁷ 30 14 30		
When the Description issued.	1836: 14 June 20 - 19 July - 15 April ditto. ditto. ditto. ditto. 21 - 10 - 11 June 20 July - 21 June ditto. 11 June 11 June ditto.		<ul> <li>¹⁰ June</li> <li>June</li> <li>June</li> <li>ditto.</li> <li>ditto.</li> <li>ditto.</li> <li>ditto.</li> <li>ditto.</li> <li>13</li> <li>14</li> <li>11</li> <li>15</li> <li>24</li> <li>June</li> <li>11</li> <li>11</li> <li>11</li> <li>11</li> <li>12</li> <li>13</li> <li>14</li> <li>11</li> <li>14</li> <li>11</li> <li>11</li> <li>11</li> <li>11</li> <li>11</li> <li>11</li> <li>11</li> <li>12</li> <li>13</li> <li>14</li> <li>14</li> <li>11</li> <li>14</li> <li>11</li> <li>12</li> <li>13</li> <li>14</li> <li>14</li> <li>15</li> <li>14</li> <li>15</li> <li>15</li> <li>16</li> <li>17</li> <li>17</li> <li>18</li> <li>19</li> <li>19</li> <li>10</li> <li>10</li> <li>10</li> <li>11</li> <li>11</li> <li>12</li> <li>13</li> <li>14</li> <li>15</li> <li>14</li> <li>15</li> <li>15</li> <li>16</li> <li>17</li> <li>17</li> <li>18</li> <li>19</li> <li>19</li> <li>10</li> <li>10</li> <li>10</li> <li>11</li> <li>12</li> <li>14</li> <li>15</li> <li>14</li> <li>15</li> <li>15</li> <li>16</li> <li>17</li> <li>18</li> <li>19</li> <li>19</li> <li>10</li> <li>10</li> <li>10</li> <li>10</li> <li>11</li> <li>12</li> <li>14</li> <li>15</li> <li>14</li> <li>15</li> <li>15</li> <li>16</li> <li>17</li> <li>18</li> <li>19</li> <li>19</li> <li>10</li> <li>10</li> <li>10</li> <li>11</li> <li>12</li> <li>14</li> <li>15</li> <li>14</li> <li>15</li> <li>14</li> <li>15</li> <li>14</li> <li>15</li> <li>15</li> <li>16</li> <li>17</li> <li>18</li> <li>19</li> <li>19</li> <li>19</li> <li>10</li> <li>10</li> <li>10</li> <li>11</li> <li>11</li> <li>12</li> <li>13</li> <li>14</li> <li>15</li> <li>14</li> <li></li></ul>
Conditions.	Sett. duty	• • • •	Sett. duty
Date of Location.	<ul> <li>[By Ion P. R., ditto</li> <li>I Feb. 1836</li> <li>I Feb. 1836</li> <li>I feb. 1835</li> <li>I feb. 1835</li> <li>I feb. 1835</li> <li>I feb. 1835</li> <li>Apr. 1831</li> <li>Apr. 1831</li> <li>Apr. 1831</li> <li>Apr. 1831</li> <li>Apr. 1831</li> <li>I feb. 2 May 1833</li> <li>May 1833</li> <li>and 1835</li> </ul>		<ul> <li>5 May 1825 and [By hon, P. R., [Prior to 1828 -]</li> <li>[Prior to 1828 -]</li> <li>[Irito - 1828 -]</li> <li>ditto -]</li> <li>ditto -]</li> <li>ditto -]</li> <li>ditto -]</li> <li>3 Jan, 1820 -]</li> <li>ditto -]</li> <li>ditto -]</li> <li>3 Jan, 1820 -]</li> <li>ditto -]</li> <li>ditto -]</li> <li>a Jan, 1820 -]</li> <li>ditto -]</li> <li>a Jan, 1820 -]</li> <li>ditto -]</li> <li>ditto -]</li> <li>a Jan, 1820 -]</li> <li>ditto -]</li> <li>a Jan, 1820 -]</li> <li>ditto -]</li> <li>a Jan, 1820 -]</li> <li>ditto -]</li> <li>a Jan, 1835 -]</li> <li>a Scot. 1831 -]</li> <li>by agent -]</li> <li>ditto -]</li> <li>ditto -]</li> <li>ditto -]</li> <li>ditto -]</li> <li>ditto -]</li> </ul>
Dute of Warrant or other Authority.	O. C. 9 June 1836 - 24 Apr. 1835 - 24 Apr. 1835 - 24 Apr. 1835 - 24 Apr. 1835 - 25 June 1836 - 7 Feb. 1833 - 19 July 1820. - 19 July 1820. - 19 July 1830. - 25 Dec. 1818 - 7 July 1830 - 25 Oct. 13 March - 7 July 1831 - 25 Oct. 13 March - 25 Oct. 13 March - 25 Oct. 13 March	•	G. O. C. 13 Mar. 1819 O. C., 12 May 1836 
Number of Acres.	100 100 100 100 100 100 100 100 100 100		50 50 50 50 50 50 50 50 50 50 50 50 50 5
Nature of Claim.	Emig. settler Emig. settler C. R. sale S. U. F. D. U. F. D. U. F. S. U. E. S. U. E. D. U. E. D. U. E. S. Soldier - Dis. soldier - Dis. soldier - Settler under Capt. II. P. Soth regt. Settler under Settler under		Settlers' regs.         Emig. settl.         Emig. settl.         ditto         ditto         ditto         ditto         ditto         settl. regs.         bitto         ditto         settl. regs.         bitto         settl. regs.         bitto         bitto         settl. regs.         bitto         cuist. settler         ditto         ditto         settl. regs.         bitto         cmig. settler         ditto         ditto         settler         ditto         settler         ditto         settler         ditto         settler         settler         ditto         settler         bitto         settler         ditto         settler         settler         ditto         settler         ditto         settler         ditto         settler         ditto
Grantee.	Michael Cortells, jum. Patrick Sullivan • Nathan W. Tripp • Isaac Cole • • Ifenry Comer • Elizabeth Williams • Isabel Hawley • Matthias 3witzer • John B. Crowe • John B. Crowe • John Bell • • Gilbert Curtis Bogert Eve Greggs • Peter Sills • Sarah Smith • Peter Sills • Sarah Smith • Peter Sills • Sarah Smith • Peter Sills • Peter • Peter Sills • Peter Sills • Peter • P		Archibald M'Intyre - Juncan M'Intyre - James O. Keefe - Philip, Sergeant - Nicholas Keating - John Falvey - Richard Condon - Florence Driscoll - Maurice Roach - James Condon - Thomas Hallahan - Michael Hantan - William Kny - William Kny - Wun. Kingsmill & Co. James Harper - Robert Cock - John Tice - Mungo Ponton - Catherine Davis Mary Ann Rogers - William Wilson - Catherine Davis Mary Ann Rogers - Patrick Sweeny - Stephen Nichol - William M'Donald - John Bolster - William M'Donald - Dennis Hanan -
Township.	Ennismore - Hamilton - Harvey Monaghan - Seymour -		Smith
District and County.	NEWCASTLE- continued. Northumberland continued.		2õg. L 3

그 물에 넣는 그 그에서 가슴을 즐는 것 같아. 신지 그는 그는 것은 것이 물 것에 가지 말을 가지고 갔다. 동물 방법에 가는 것은 것은 것을 못 바람들을 통

<u>82</u>		IN COUNCIL RELAT			-		SAL	E OF LANDS IN UP	PER CANADA.	S
Fces.	- Pat. fee and survey paid.	- Pat. fee e survey pai	- Pat. fce and survey paid.	- Pat. fee and survey paid. ditto. ditto. ditto.		- Pat fee and survey paid.	<ul> <li>Pat. fee and survey paid. ditto.</li> </ul>		<ul> <li>Put. fice and survey paid.</li> <li>Pat. fice and survey paid.</li> </ul>	<ul> <li>Pat. fee und survey paid,</li> <li>Pat. fee and ditto.</li> <li>ditto.</li> <li>ditto.</li> <li>ditto.</li> </ul>
Perchase Moticy.				• • • •		, ळ	· ·			
When the Drwription Issued.	1836 : 10 June 14 - ditto, 15 June	ditto. 5 May 25 June 26 July 20 July 29 July ditto -	6 April 11 May ditto. ditto. ditto - 23 - ditto.	16 June 18 – 1 29 – 2 2 July – 2 29 Apřil	-	6 May 1 0 ditto ditto - 6 June	July	ditto. ditto. 20 April 10 June 15 – ditto. 30 – 30 – 31 June 33 –	ditto. 2 June 3 July 9 April 4 June	· · · · · ·
Conditions.		• • • •	Res. on grant 3 yrs. ditto ditto Sett. duty and fees Res. on grant 3 yrs. ditto	Sett. duty and fees ditto	• 33	ditto 6 ditto 11 ditto 30 ditto 31 ditto 31 ditto 31 ditto 31 ditto 16	Sett. duty and fees 23 ditio • • • • 27 fles. on grant 3 yrs. 20.	$\begin{array}{c ccccccccccccccccccccccccccccccccccc$	ditto ditto. Sett. duty and fees 2 Jun Res. on grant 3 yrs. 2 Jul Sett. duty and fees 9 Apr ditto ditto - 14 Jun	Sett. duty and fees 13 - Sett. duty and fees 13 - Sett. duty and fees ditto ditto 24 June ditto ditto ditto
Date of Location.	<ul> <li>4 28 May 1824 -</li> <li>6 (By hon, P. R.)</li> <li>6 (prior to 1828 -)</li> <li>ditto -</li> <li>ditto -</li> </ul>	ditto		com. July 1827 - - 1829 - 13 Dec. 1834 - 21 Mar. 1836 - 21 Mar. 1836 -		1832 - 1832 - 1833 - 1833 - 1833 - 1833 - 1833 - 1833 - 1833 - 1833 - 1833 - 1833 - 1833 - 1833 - 1833 - 1833 - 1833 - 1833 - 1833 - 1833 - 1833 - 1833 - 1833 - 1833 - 1833 - 1833 - 1833 - 1833 - 1833 - 1833 - 1833 - 1833 - 1833 - 1833 - 1833 - 1833 - 1833 - 1833 - 1833 - 1833 - 1833 - 1833 - 1833 - 1833 - 1833 - 1833 - 1833 - 1833 - 1833 - 1833 - 1833 - 1833 - 1833 - 1833 - 1833 - 1833 - 1833 - 1833 - 1833 - 1833 - 1833 - 1833 - 1833 - 1833 - 1833 - 1833 - 1833 - 1833 - 1833 - 1833 - 1833 - 1833 - 1833 - 1833 - 1833 - 1833 - 1833 - 1833 - 1833 - 1833 - 1833 - 1833 - 1833 - 1833 - 1833 - 1833 - 1833 - 1833 - 1833 - 1833 - 1833 - 1833 - 1833 - 1833 - 1833 - 1833 - 1833 - 1833 - 1833 - 1833 - 1833 - 1833 - 1833 - 1833 - 1833 - 1833 - 1833 - 1833 - 1833 - 1833 - 1833 - 1833 - 1833 - 1833 - 1833 - 1833 - 1833 - 1833 - 1833 - 1833 - 1833 - 1833 - 1833 - 1833 - 1833 - 1833 - 1833 - 1833 - 1833 - 1833 - 1833 - 1833 - 1833 - 1833 - 1833 - 1833 - 1833 - 1833 - 1833 - 1833 - 1833 - 1833 - 1833 - 1833 - 1833 - 1833 - 1833 - 1833 - 1833 - 1833 - 1833 - 1833 - 1833 - 1833 - 1833 - 1833 - 1833 - 1833 - 1833 - 1833 - 1833 - 1833 - 1833 - 1833 - 1833 - 1833 - 1833 - 1833 - 1833 - 1833 - 1833 - 1833 - 1833 - 1833 - 1833 - 1833 - 1833 - 1833 - 1833 - 1833 - 1833 - 1833 - 1833 - 1833 - 1833 - 1833 - 1833 - 1833 - 1833 - 1833 - 1833 - 1833 - 1833 - 1833 - 1833 - 1833 - 1833 - 1833 - 1833 - 1833 - 1833 - 1833 - 1833 - 1833 - 1833 - 1833 - 1833 - 1833 - 1833 - 1833 - 1833 - 1833 - 1833 - 1833 - 1833 - 1833 - 1833 - 1833 - 1833 - 1833 - 1833 - 1833 - 1833 - 1833 - 1833 - 1833 - 1833 - 1833 - 1833 - 1833 - 1833 - 1833 - 1833 - 1833 - 1833 - 1833 - 1833 - 1833 - 1833 - 1833 - 1833 - 1833 - 1833 - 1833 - 1833 - 1833 - 1833 - 1833 - 1833 - 1833 - 1833 - 1833 - 1833 - 1833 - 1833 - 1833 - 1833 - 1833 - 1833 - 1833 - 1833 - 1833 - 1833 - 1833 - 1833 - 1833 - 1833 - 1833 - 1833 - 1833 - 1833 - 1833 - 1833 - 1833 - 1833 - 1833 - 1833 - 1833 - 1833 - 1833 - 1833 - 1833 - 18333 - 18333 - 18332 - 1833 - 1833 - 1833 - 1833 - 1833 - 1833 - 1833 -	Nov. 1820 - Mny 1826 - Nuy 1833 -	26 May 1836		<ol> <li>Scut. 1819 - Scut</li> <li>Dec Scut</li> <li>Scut Scut</li> <li>ditto - diu</li> </ol>
Date of Warrant or Nuthority.	O. C. 29 Apr. 1824 - 19 May 1836 - 9 June - 13 ditto	- 4 Feb. 1836 - 13 Jan. 1839 - 13 Jan. 1839 - Cert. C. C. L. 4 May 1836. 0. C. 30 May 1835 0. C. 30 May 1835 - ditto 1836.	- 18 Aug. - 18 Aug. - 1 Dec. - 15 Oct. - 20 July	ditto		24 Oct. 1831 6 Dcc. 1833 5 Sept. 1831 8 June 1835 28 June 1833 20 July 1335 7t. A. G. M.,	24 Mar. 1819 21 Dcc. 1825 6 Oct. 1831	ct. 1835 cc. 1835 pt. 1832 pt. 1834 pt. 1834 b. 1833 b. 1833 b. 1833 b. 1833 b. 1833 b. 1833 b. 1833	ditto	25 Feb. 1819 1 5 May ~ 1 1 July 1819 1 9 Sept 30 ditto
Number of Acres.	ditto	. dito 00 ++e, et - et - et - e				<u> </u>		50 100 100 100 100 100 100 100 100 100 1		
Nature of Claim.	- Sett. Regs. 31 January 1824. Emig. settler ditto		*****	Sett. regs. 31 Junuary 1824. ditto 6 July 1804. Dis. scaman.	• «19	Dis. soldier	1804. }		* · · · · · · · · · · · · · · · · · · ·	$\left\{\begin{array}{c} 6 \text{ July 1804.}\\ \text{S. U. E.}\\ \text{Sett. regs.}\\ 6 \text{ July 1804.}\\ ditto ditto $
Grantce.	<ul> <li>James Davidson</li> <li>Henry Burgess</li> <li>Andrew Dailey</li> <li>Sanuel Young</li> <li>John Young</li> </ul>		Catherine Nirding Charles Cuison David Dawdle - George Douthwaite Robert Puncan Robert Preston Thomas Johnson I lenry Dawney			cs cs	•	· · · · · · · · · · · ·	nnelly	Iseac Davis
Township.	Smith-cont	Town of Peter- borough. Town of Co. bourg. Albion, 2d Rid.		Brock, 4th Rid.				Caledon 2d R.	Chinguacousy M 2d Riding D	- 4 4 7032 
District and County.	NEWCASTLE- continued. Northumberland continued.			HOME- B					Chii 3	
						<b>2</b> 69.		<b>L</b> 4		

84	ORDERS IN COUNCIL RELATING TO THE		SALE OF LANDS IN UPPER CANADA:	85
Fccs,	First instand [First instand [put. fee paid. ditto. ditto. ditto. ditto. ditto. ditto. ditto.		Pat. fee and altto. filto. paid. dilto.	(continued)
Purchase Nouey.	<i>E. t. d.</i> <i>87</i> <i>56 5 -</i> <i>57</i> <i>75</i> <i>60</i> <i>75</i> <i>25</i> <i>25</i> <i>10 -</i> <i>100</i> <i>100</i> <i>100</i> <i>100</i>			
When the Description issued.	1836: 5 May 14 June ditto 5 May 5 May 16 June 5 May 26 May 15 April 25 June 20 - 16 - 13 June 20 - 13 June 13 June 13 June 20 - 20 - 21 June 29 June 29 June 20 - 20 - 21 June		¹⁷ June ⁵ May ²³ July ditto ditto ditto ditto ²⁵ July ditto ditto ²⁵ July ditto ²⁵ July ditto ²⁵ July ditto ²⁷ July ditto ditto. ¹⁶ - ditto. ditto. ditto. ditto. ditto. ditto. ditto. ditto. ditto. ditto. ditto. ditto. ditto. ditto. ditto. ditto. ditto. ditto. ditto. ditto. ditto. ditto. ditto. ditto. ditto. ditto. ditto. ditto. ditto. ditto. ditto. ditto. ditto. ditto. ditto. ditto. ditto. ditto. ditto. ditto. ditto. ditto. ditto. ditto. ditto. ditto. ditto. ditto. ditto. ditto. ditto. ditto. ditto. ditto. ditto. ditto. ditto. ditto. ditto. ditto. ditto. ditto. ditto. ditto. ditto. ditto. ditto. ditto. ditto. ditto. ditto. ditto. ditto.	ditto. ditto.
Condition.	•       •       •         •       •       •         •       •       •         •       •       •         •       •       •         •       •       •         •       •       •         •       •       •         •       •       •         •       •       •         •       •       •         •       •       •         •       •       •         •       •       •         •       •       •         •       •       •         •       •       •         •       •       •         •       •       •         •       •       •         •       •       •         •       •       •         •       •       •         •       •       •         •       •       •         •       •       •         •       •       •         •       •       •      •       •       •	Š.		•••
Date of Location.			<ul> <li>April 1824</li> <li>April 1824</li> <li>April 1824</li> <li>April 1833</li> <li>11 Dec. 1833</li> <li>12 Nov. 1835</li> <li>30 Mar. 1336</li> <li>ditto</li> <li>25 April 1832</li> <li>17 Nov. 1836</li> <li>ditto</li> <li>25 April 1832</li> <li>17 Nov. 1836</li> <li>ditto</li> <li>25 April 1835</li> <li>30 Mar. 1836</li> <li>4 Mar. 1836</li> <li>4 Mar. 1836</li> <li>11 Mar. 1836</li> <li>12 Mar. 1836</li> <li>30 Mar. 1836</li> </ul>	21 Mar. 1836 - ditto -
Date of Warrant or other Authority.	O. C., 4 Feb. 1836 - 7 June 1836. 7 June 1836. 7 June 1836. 0. C., 4 Feb. 1836 - 12 April 1820. 0. C., 4 Feb. 1836 - 10 March 1836. 10 March 1836. 11 May 1819 - 28 Jan. - 28 Jan. - 31 Mar. 1819 - 31 Mar. 1819 - 31 Mar. 1836. - 31 Mar. 1906. - 31 Mar. 1906. - 31 Mar. 1906. - 31 Mar. 1906. - 31 Mar.		Cert. C. C. L., May 1836. Alay 1836. Cert. C. C. L., 1936. Cert. C. C. L., 1936. June 1836. Cert. 20 June 1836. ditto - ditto - ditto ditto 23 June 1836. ditto 27 June 1836. ditto 28 March 1837. ditto 28 March 1836. ditto 28 March 1838. ditto 28 March 1836. ditto 28 March 1836. ditto 28 March 1838. ditto 28 March 1836. ditto 28 March 1837. ditto 28 March 1837. ditto 28 March 1838. ditto 28 March 1837. ditto 28 March 1837. ditto 28 March 18 March 1836. ditto 28 March 18 March 18 March 18 March 1	
Number of Acres.	200 ditto 100 ditto 100 ditto 200 ditto 200 ditto 100 ditto 200 ditto		ditto ditto ditto ditto ditto ditto ditto ditto	ditto ditto
i.	C. R. aule	100 m	C. R. sale	ditto
3.—Descriptions for Grants of Land, <i>Upper Canada</i> —continued. d County. Township. Grantee. Nature of C	Can. Co		ld 	zen. Luke Miller Justus Miller
iptions for Grants Township.	Georgina, 4th Riding. Willembury, E. 4th Riding. Ditto N. Ditto Reach, 4th R. Scarborough. 3d Riding. Toronto, 2d R. Gore of Toronto, 2d R.		Whiteby, 3d R. Whitehurch 4th Riding. City of Toronto Town of Port Credit, 2d R. Adjala Amaranth - Collingwood -	
3Dc3cri District and County.	HOMEcont ⁴ . Yorkcont ⁴ .		269. M	

SALE OF LANDS IN UPPER CANADA

.

<ul> <li>IIOME—cont⁴. Collingwood— Ann Eliza Lenox - continucd. John Jaureson - continucd. Abraham de Cow - Andrew Davison - Sidney S. Hamilton - Henry James Castle - James M. Dolson - Anthony Gouin - Charles Wilkes - James William Morden - Villiam Morder - John Pettit - Villiam Wintermute Abraham Wintermute - Abraham Wintermute - Abraham Wintermute - James Johnson - Robert Lymburner - Julia Am Pruner - Sidney K. William Mragaret Scholifeld - David Sager - Villiam Wintermute - Julia Am Pruner - Sidney Margaret Scholifeld - David Ann Pruner - Julia Am Pruner - Sidney K. William Wite Judia Am Pruner</li></ul>		D. U. F. Dis. artificer Dis. artificer ditto - S. U. F. S. U. F. S. U. F. Dis. artificer ditto - ditto	ditto ditto ditto 100 100 100 100 100		19 Mnr. 1836 29 Jan 11 Mar 8 Jan. 1834 25 Mur. 1836 30 Mar 15 April 1836 6 April 1836 6 April 1836 15 April - 19 May - 10 Anril -	· · · · · · · · · · · · · · · · · · ·	•••••	•••••••••••	1836 : 1836 : 31 Muy 10 - 20 June ditto. ditto. ditto.	ت: 3 18 ت 3 18 ت	
Abraham de Cow Andrew Davison Sidney S. Hamilt Henry James Cas James M. Dolson Anthony Gouin Charles Wilkes William Morden Augustus Bezer John Pettit - Gilbert G. Sharp David Sager - William Wees - James Johnson Robert Lymburnd Alex. Winternute Abraham Winter Abraham Abraham		ia . Salc . Salc . Salc . Salc 	100 ditto 200 200 ditto ditto ditto	Crt. A. G. A. G. A. G. J. June 183c D. June 183c 			• • • • • • • • • •		10	8	
Henry James Cas James M. Dolson Authony Gouin Charles Wilkes William Morden Augustus Bezer John Pettit - Samuel Winterbol Jacob Sharp - Gilbert G. Sharp David Sager - William Wees - James Johnson Robert Lymburnd Alex. Wintermute Abraham Winter Andrew Rusk, jurn Andrew Rusk, jurn Andrew Rusk, jurn Anthony Crowder Elizabeth Carsca Contherine Weaga William H. Frase John Mite - David Forno		. Sale	dirto dirto	- 17 Mar. ert. C. C. B. B June 1836 6 Nov. ditto - ditto - di	•		••••••	• • • • • • • • •	10 - 20 Junc ditto. ditto. ditto. ditto.	8	
James M. Dolson Anthony Gouin Charles Wilkes William Morden Augustus Bezer John Pettit - Samuel Winterbol Jacob Sharp Jacob Sharp Jacob Sharp Calibert G. Sharp David Sager - William Wees - James Johnson Robert Lymburnd Alex. Wintermute Abraham Winter Andrew Rusk, jur Anthony Crowder Eliza Thomas - Julia Ann Pruner Elizabeth Carsca Catherine Weaga William H. Frase John Mite -		artifice:	ditto ditto ditto	ditto ditto ditto ditto ditto a May 1821			•••••	•••••	ditto. ditto. ditto.		
Clharles William Morden Augustus Bezer John Pettit - Samuel Winterbol Jacob Sharp - Gilbert G. Sharp David Sager - William Wees - James Johnson Robert Lymburnd Alex. Winternute Abraham Winterr Abraham Winterr Abraham Winterr Abraham Winterr Abraham Verowder Eliza Thomas - Julia Ann Pruner Elizabeth Carsca Catherine Weaga William H. Frase John Mite -	····		ditte ditte ditte	ditto ditto ditto rt. A. G. rt. A. G. rt. Aay 182			••••		ditto. ditto. ditto.		
Augustus Bezer John Pettit - Samuel Winterbol Jacob Sharp - Gilbert G. Sharp - Margare - Margare Sciolic Daniel Palmer - Julia Ann Pruner Catherine Weaga William H. Frase John Mite - David K. Cursa		• • • • •	dinto	- ditto rt. A. G. 16 May 182	G April - 16 May - 19 May - 11 Anril -	• • • •	••	• •	ditto.		
Samuel Winterbol Jacob Sharp - Gilbert G. Sharp Gilbert G. Sharp David Sager - William Wees - James Johnson Robert Lymburnd Alex. Winternute Abraham Winter Abraham Winter Abraham Winter Abraham Winter Abraham Crowder Eliza Thomas - Julia Ann Pruner Catherine Weaga William H. Frase John White -	·	•••	dino	16 May 1	19 May	<b>،</b> ،	I		ditto.		
Jacob Sharp - Jacob Sharp - Gilbert G. Sharp David Sager - William Wees - James Johnson Robert Lymburnd Alex. Wintermute Abraham Winter Abraham Winter Abraham Winter - Andrew Rusk, jurn Andrew					11 April -	•	,	•	ditto.	-	
David Sager - William Wees - James Johnson Robert Lymburnc Alex. Winternute Abraham Wintern Andrew Rusk, jur Andrew Crowder Conference Weaga William H. Frase John Wilter - John Mathewa Conference Conference Weaga	arp - ditto		ditto 200	5 Feb. 1836	6 April -	•	•••	• •	ditto. ditto.		
James Johnson Robert Lymburne Alex. Winternute Abraham Wintern Andrew Rusk, jun Margaret Scholfie Daniel Palmer - Anthony Crowder Eliza Thomas - Julia Ann Pruner Elizabeth Carsca Catherine Weaga William H. Frase John Mhite -	ditto .		200	24 March 1836 -	8 April –	•	•	• •	ditto.		
Kobert Lymburne Alex. Winternute Abraham Winternute Andrew Rusk, jun Margaret Schoffe Daniel Palmer - Anthony Crowder Eliza Thomas - Julia Ann Pruner Catherine Weaga William H. Frase John Mhite -	•		ditto	30 March 1834	a7 April -	•••	••	• •	ditto.	·	
Abraham Wintern Andrew Rusk, jur Margaret Scholfic Daniel Palmer - Anthony Crowder Eliza Thomas - Julia Ann Pruner Elizabeth Cursea Catherine Weaga William H. Frase John White -	urner - ditto nute - ditto	•••	ditto ditto	4 Feb. 1836 -	6 April – ditto –	•••	•	• •	ditto.		
Margaret Scholfie Daniel Palmer - Anthony Crowder Eliza Thomas - Julia Ann Pruner Elizabeth Carsca Catherine Weaga William H. Frase John Mhite -	0	•	ditto	July Lob	ditto -	•	•	•	ditto.	·	
Daniel Palmer - Anthony Crowder Eliza Thomas - Julia Ann Pruner Elizabeth Cursea Catherine Weaga William H. Frase John White -			ditto		8 April -	• •	• •		ditto.		
Eliza Thomas - Julia Ann Pruner Elizabeth Cursea Catherine Weagal William II. Frasel John White -	r ditto xder ditto	•••	dito	Ę	15 April -	• •		• •	ditto.		
Junia Ann Fruner Elizabeth Cursen Catherine Weaga William H. Frase John White		•	_	Nov.	12 Mar. 1834	•	•		ditto.		
Catherine Weagai William H. Frasei John White	uner - auto urscallen ditto	•••	ditto	28 Uct	30 Mar	• •	••	• •	ditto.		
Villiam H. Frager John White		• • •	_	Dec.		•		•	ditto.		
- Our Wind	raser -   ditto	•	ditto	May	ditto -	•	•	•	ditto.		
	• •	• •	ditto	5 Sept. 1033 -	ao May -	•••	••	• •	ditto.		
Mary May	•	•	_	March 1832 -	12 Mar	'	•	•	ditto.		
Daily Sollick -	nblin •   ditto • • • ditto	•••	ditto	• •	30 May -		• •	• •	ditto.		
William Robbins				May 1825 -	30 May	• •			ditto.		

							-	\$	SAI	LE	01	F ]	LA	N	DS	IN	ŧ	JP	PE	R	CA	NA	DA	۱.								87
			- Pat fao and	survey paid.		- Pat. fee and	survey paid.													First inst.	and pat. fee	paid.	- 1'at, ree and survey paid.									(continued)
						•														•			•								37 10 -	
	ditto.	13 June 23 -	34	1	- 11	13	1 01	20 April	6 May	20 June 14 -	ditto.	17 June	ditto.	20 - 20	2	3 June	10 -	1 22	: ;	10	ditto.	dirto.	13 June	17 -	17 -	11 May	8 June ditto.	14 June	1	1 52	1 July	25 - 25
	•	res. on grant 3 years	ditto	• •	•	sett. duty and fees	ditto	res. on grant 3 years	ditto	· · · · · · · · · · · ·	•	•	• • • • • • • •	tee on grant 3 years	sett. duty.	res. on grant 3 years	ditto		ditto	sett. duty and fees	ditto	ditto	ditto -	ditto	ditto	res. on grant 3 years	ditto	ditto	• •	•	9. 9.	tes. on grant 3 years
-	ditto	•	11 July 1831 - om. July 1835 -	23 Sept. 1830 -	7 April 1836 •	16 Feb. 1827 -	ditto		Mar.	Nov.	Jan.	April	lou.	2 July 1836 -		19 June 1832 -		July 1822 -		15 Nov. 1819 -	16 Nov	ditto	•			Oct. 1831 -		· . •			•	15 Nov. 1832 - 1
	9 Dec. 1823 -		10 Nov. 1830 allowed under co	$\overline{}$	5 July 1835 -	. C., 21 Dec. 1825 16	- 13 Dec	Oct. 1832	- 28 Sept 9	Feb. 1835	Oct. 1834	Oct. 1819	- 27 Mar. 1029 14	Feb. 1832	Aug. 1819	1831	une 1832	<u> </u>	1831			- 20 Aug. 1810   0 - 8 Jan. 1820   11	1810	, ,	1824	6 Oct. 1831 12	1829 29	32 18	G. M., 1 6		ily 1836.	C., 4 Uct. 1832 • 15
- -	ditto 19	0	aco Ch	100	ditto file	ditto 0.	200	100	200	ditto	ditto –	ditto	100	200	•	200	100	ditto	ditto -	100	ditto -		ditto	ditto	100	100 ditto	200	001 05 05 05	<u> </u>		کسے۔	
	ditto	Dis. artificer - Dis. soldier	ditto •	Millitia	ditto	31 January 1824.	ditto	Dis. soldier	Dis. scrjeant - Dis. coxswain -	D. U. E	ditto • • •		Dis. soldier	D. U. E.	Settlerregs., 6 July	Dis. serjeant	Dis, soldier	ditto	ditto	Sett. regs., 0 July	• •	ditto 1 Jan, 1820 -	Sett. regs., 6 July	<u>,</u>	а.	Dis. soldier	cant -	Dis. soldier • •	•	•••	•	mis, serjeant -
-	Ann Carscallen -	Robert Chisholm . Michael Dolan	George Dunwoody .	Hugh Ferguson .	Peter Tibbodeaux -	David M'Clure, jun	James M'Clure, jun	William Campbell -	David M'Dougall -	Elizabeth Morgan -	Henry Runion, jun	Esther Drew	Dennis M'Gennerty .	Amey Boughuer .	Francia Conway -	Alex. Dixon	James Davis	Patrick Flanagan -	Jului Nelson	John Wallace  {	James Stodart	John Kerr	James M'Geo	William White	Wm, M'Arthur	William Booth	William Lesslie -	John Anderson •   Thomas Easton •	J. B.		•	
•		Essa						Flos							W. Gwillimbury			-	-	-						Indistrict -						<b>`</b>
_	<del></del>														-		•															<b></b>

86

269.

.

J

M 2

	ORDERS IN COUNCIL RELATING TO THE	SALE OF LANDS IN UPPER CANADA. 8
ferv.	Part. free and survey puid. - ditto. - ditto. - ditto. - ditto.	Free, granted by O. C. 19. Mar. 1835,
Purchase Money,	÷	
When the Description Issued.	13.Jum.1836         14       -         25       -         6       May         5       May         6       May         6       Jum. 1836         7       Jum         9       -         6       Jum         17       Jum         8       -         -       ditto.         8       -         -       ditto.	<ul> <li>8 Apr</li> <li>ditto.</li> </ul>
Conditions.	Settlem ¹ duty and fccs - ditto - ditto - ditto - ditto ditto  fccs - ditto                                         	Reside on grant three years
Date of Location.	3 Jan. 1847 - - ditto - 9 Oct. 1828 - 6 Nov. 1827 - 30 Mar. 1820 - 30 Mar. 1836 - 18 May. 1836 - 13 May - 13 May - 14 May - 14 May - 16 May - 16 May - 16 May - 16 May - 16 May -	Aug. 1832 - By agent, 1832 - Aug. 1832 - 22 Jan. 1836 - 25 July 1834 - 1 Oct. 1832 - 1 Oct. 1832 - 1 Oct. 1832 - 1832 - ditto - 1 July 1832 - ditto - 1 Oct. 1832 - July 1832 - ditto - 1 Oct. 1832 - ditto - ditto - ditto - ditto - ditto - ditto - -
Date of Warrant other Authority.	O. C., 24 Nov 1824 - - ditto - ditto - - 26 Oct. 1825 - - 17 Nov. 1819 - - 17 Nov. 1819 - - 13 June 1831 - - 13 June 1831 - - 13 June 1831 - - 13 June 1831 - - 13 Mar. 1836 - - 17 - 13 Mar. 1836 - - 17 - 26 Mar. 1836 - - 17 - 17 - - 17 - 17 - 17 10   3 Mar. 1836 -                                                                             	23 July 1832 - 23 July 1832 - 19 Mar. 1836 - 8 Dec. 1833 - 7 July 1831 - 2 July 1831 - 28 Sept 28 Jule - 28 Jule - 23 July 1832 - 23 July 1833 - 23 July 1833 - 23 July 1833 - 23 July - 20 July - 20 July - 5 Jul
Number of Acres.	ditto ditto ditto ditto ditto ditto ditto ditto ditto ditto ditto	100 ditto 200 300 300 300 300 300 100 ditto ditto ditto ditto ditto ditto ditto ditto ditto ditto ditto ditto ditto ditto ditto ditto ditto ditto ditto 100 100 100 100 100 100 100 100 100 10
Nature of Claim.	<pre>Settlet regulations, [31 Jan. 1824]  ditto  ditto  Settlet regulations, [6 July 1804] (Settlet regulations, [6 July 1804  ditto  br/></pre>	Dis. soldier
	James Marshall - James Marshall - John Wilson George Closkey - Cunada Company - Robert Miller Nilliam M'Laughlin Henry Schwartfager - Joseph Pomaville - Baptiste Legore - John M'Kenzie - John M'Kenzie - John M'Kenzie - Jahn Dillabough - Jacob Garlock - Mery Sharp - Michael Sharp - Jane Runion - Mary Waggoner - Rose Ann Turdel - Abraham Sheets -	William Archer John Brenner - Joseph Butcher Duncan M'Arthur Alex. M'Gregor John M'Closkey John Carthew - John Scal - John Scal - John Bell - Veil Lawler - Neil Lawler - John Bell - John Bell - John Bell - John Bell - John Nhelan - John Vhelan - John Vhelan - James Rox - James Rox - Jatues Rutherford - Justus Rutherford - Justus Rutherford - Justus Rutherford - Justus Rutherford - Justus Rutherford - Justus Rutherford - Jeremiah Reardon - George Walker -
Township.	Innisfilcont ^d , Mara	·
District and County.	HOMFcont ^d . Simcovront ^d .	269. м з

88

3 -Descriptions for Grants of Land, Upper Canada--continued.

мз

.

•

-

-

	ORDERS IN COUNCIL RELATING TO THE			SALE OF LANDS IN UPPER CANADA.
Fees.	- Pat, fee and survey paid.		• Pat. fee and survey paid.	
Purchase Money.			•	
When the Description Issued.	1836: 1836: 13 June 22 20 1 1 23 June 24 1 24 1 24 1 24 1 24 1 24 1 24 1 24 1 29 1 20 1 2 2 2 2 2 2 2 2 2 2 2 2 2		4 April 15 Juno - 8 - 8 - 8 - 8 -	A Market See See See See See See See See See S
Conditions.	<ul> <li>reside on grant irre years, ditto</li> <li>ditto</li> <liditto< li=""> <li>ditto</li> <li>ditto</li> <li>ditto</li> <li>ditto</li> <liditto< li=""> <liditto< li=""> <li>ditto</li> <li>di</li></liditto<></liditto<></liditto<></ul>	• \$50		· · · · · · · · · · · · · · · · · · ·
Date of Location.	Agt., 1832		14 Mar. 183a	26 Mar, 1836         26 Mar, 1836         28 Mar, 1836         29 Mar, 1836         29 Mar, 1836         29 Mar, 1836         29 Mar, 1836
Date of Warrant or other Authority.	O.C., 28 June 1832 - 21 - 21 - 21 - 21 - 23 6 Feb. 1830 - 6 Feb. 1830 - 23 July 1833 - 20 C., 7 Aug. 1834 - 1 June 1832 - 2 June 1834 - 2 June 184 -		Cert. A. G. M., 9 Sept. 1820	Cert. A. G. M., filed 1 March 1836 1 March 1836 1 March 1836 1 March 1836 1 P. C. 4 Dcc. 1834 1 P. C. 1835 1 P. C. 1835 1 P. C. 1835 1 May 1833 1 July 1837 1 July 1837 1 July 1837 1 Peb. 1836 1 Peb. 1986 1 Peb.
Number of Acres.			600 100 100 100 100 100 100 200	
Nature of Cluim.	Dis. soldier		Militia	Militia S. U. E. S. U. E. ditto - ditto - - ditto - - ditto - - - ditto - - - - - - - - - - - - - -
Grantee.	Thos. M'Condra - George Alibone - Jame Lucy (widow) - George M'Kay William Grult - William Grult - John Hynes - John Hynes - John Byrnes - George Moore - John Byrnes - Grines Moorhead - Joseph Evans - Grines Moorhead - Joseph Evans - Grines Moorhead - Joseph Williams - Jones Burnfield - John Taylor - Robert Young - Robert Young - James Falconer, jun. Daniel Wright - James Hare - James Mare - Hugh Mulobgue - Francis M'Laughlin -		William Caldwell - William Atkinson - Fred. Winter Cheselcy Pitts - Jamey Lester James S. Davis - John House, jun	Francis Pollard John Dorchiner John Dorchiner Brastus Jackson Geo. Adam Bowman Henry Seneibaugh Henry Seneibaugh Henry Gillmore Flizabeth Snure Margaret Thompson Lewis Hunt James MrMicking Chris. Seneibaugh Margaret Ruttan James MrMicking Chris. Seneibaugh Margaret Ruttan Jacob Bowman Benjamin Middaugh Anna Horshall Benjamin Middaugh Philip Bowman Ralph B. Lindsay William Gillmore Philip Bowman Ralph B. Lindsay William Gillmore Cornelius Platto Ana Miller Cornelius Buckner John Lane Cornelius Buckner John Lane Cornelius Buckner John Lane Stephen Carlough Peter Primer
Township.	Medontc— continued. Melancthon -		Mulmur -	Nottawasaga -
District and County.	HOME—contd. Simcoe—contd.			

269.

•

м4

continued.

92

Ŧ

olescri	utions for Grants		1-cont	mucu.	i							
						Yumber	Date of Warrant	the second se	Conditions.	When the Description		Fccs.
District and County.	Township.	Grantee.	Nat	Nature of Claim.		lof Acres.	or other Authority.	Date of Lucation.		lssued.	would y	
					   					18361	L. S. d.	
110 M E – cont _d .		Stenhen Jones	Militia	و	•	200	O C., 28 Mar. 1836 -	28 Mar. 1836 -	•	11 May		
Simeve – cont _d .	Nottawasugu		;			1		1	•	- 11		
		David D. Jones -	ditto	•	•	100	• :		•	1		
		Henry Dopp	ditto	••••		ditto		     	•	۱ =		
		Joseph Barton -	ditto	0	•	ditto	• • dilto •		, , ,	1		
		Joseph Bundage	ditto	• • 0	•	ditto	ditto	- ² 8	•	1		
		John Griffin	diu	ditto	•	ditto	11 March 1836 -	1	· ·	1		
		George Eligh -	ditto	, , 0	1	ditto	22 M	1	•	-		
		Bartine Collett -	-   ditto	· · 0	1	ditto	ditte	- 33 1	· · ·	1		
	•	John Cain, iun.	- ditto	- - 0	1	ditto	17 Oct.		•	; =		
		tohn Van Allen	-   ditto	• •	ľ	ditto	22 Aug. 1834 -	1	ı	ו : =		
		Amon Stollert - *	ditto	, 10	1	ditto	16 Oct. 1835 -		1	: :		
·		Dates Ctants -	ii ii	ditto	•	ditto	ditto	- 10	•	۱ : :		
		Dichard Rullice		ditto	•	ditto	22 March 1835	1 55	•	: =		
		Alcinativ Durinos		ditto -	•	ditto	- · ditto -	- 22 -	, , ,	: :		
		Touch on the second sec	;	ditto -	•	ditto	6 Feb. 1834	- 33 1	•			
		Fred. Ondercurk		ditto -	•	ditto	2 Aug.	- 22	•	۱ <u></u>		
		Garret Mursuics	5 °	uitte -	•	ditto	ditto -	- 38	, , ,	1 2		
		James O'Brien -	5 : 	- 011	•	11110	1	22 I	•	1 =		
		Stephen Hunt -	: 	ditto -	•	ditto	1 I	1 23 1	•	" "		
	-	Joseph Helmer		ditto -	•		1 1	- 22 -	•	- 11 -		
		Deter Marsalis -		ditto -	•	.   ditto		1	, , ,	1 =	-	
		Hiram Young -	ي  -	ditto -			21 May		•	י ב י		
		Gaspar Berkely	- -	ditto -		- ditto			•			
		David Park -	-5 	ditto -	,	- ditto			•	1 =		•
		David L. Turner	رم 	ditto -	1	-   ditto	18 Marc	1 6		! : 		
		Conrad Trvnire		ditto -	1	- ditto	to {{ Cert. A. G. M., V.	23 1	- Nong -			
			-		1	, litto	ر Aled	3 - 22	-   ditto	1 = 1		
		Peter Holmes -	3 ,	ditto -	•				_		-	
	- -	_ 1	-		•		•	•				
					i e				120	and the second secon	in chur an	
									Y		÷••	
	•	•			ð		<b>-</b>				•	-
		·   ·Isninh Griffin -		ditto -	•	-   -	ditto ditto 11 March -		-   ditto			
26g				ditto -	1			33 1	.   ditto	1 = •		
		Randell Smith -		S. U. E.	1	- 200	0. C., 27 Nov.	1834 11	-   ditto	- 10		
		Alfred Cronkheit		ditto -	1	. ) di		21 1	-   ditto	. 01		
		Lucius Lindsay		ditto -	ı	- di	ditto   - 27 Nov	- 6 May -	-   ditto	- 10		
		Mark Jackson -	•	ditto -	,		ditto - 4 Dec	- 11 Mar	-   ditto	- 10		
						-			:			

ORDERS IN COUNCIL RELATING TO THE

SALE OF LANDS IN UPPER CANADA.

30 20

1 ; 1

13 13 13 13

7 Mar.

ditto

.

ditto ditto ditto

ditto

Dls. artificer S. U. E. -ditto - -ditto - -

Archbld, Montgomery

Elizabeth Wright

Margaret Hanes Peter Moore -Olive Daily -

William Moore John Spencer -

Peter Hunter

Jesse Montgomery John B. Bertrand

1 1 1

1

28 Mar. 28 Fcb.

ditto ditto ditto

28 Feb.

ditto ditto ditto ditto ditto ditto

1 1

20

20 20

ditto ditto ditto

1 1

TIT

13

ditto

8 1

5 13

17 Feb. 28 Feb.

ditto

ditto

. .

1833 1816

ditto

1

ditto

. 1835 1834

12 Sept.

1835 1833

5 Feb. 28 Feb.

0. C.,

200

ditto

ditto ditto ditto ditto ditto

Mar,

13

Ŧ I 50

June

13 10

01 01

1

colony 'n Ξ - Res. fr yrs. and 20 20

onou

ł 1 1

t

28

27 Nov.

200

Dis. artificer

Aaron Caldwell

1

39

O. C., 18 July 1834

700

Capt. 66th regt.

Peregrine Warren

् । 🕈

t C. C. I., June 1836.

Cert

ditto

C. L. sale

.

Ruth Brown John Smyth

3 Mar.

ditto

. 1 1

ditto

ditto -ditto -ditto -

. t I ditto

12 May

Cert. A. G. M., filed 12 May 1836.

100

Militia

William Black

ditto

ditto ditto

1 1

I I

ditto ditto

William Vanarnam

David Gilman •

ditto ditto

ditto

1 1

12 12 12

12

ditto ditto

ditto

ditto ditto ditto ditto -

Samuel Morey -Calvin Throop -

É E E E E I I I I I I I

10

.

ditto ditto ditto ditto ditto ditto ditto ditto ditto

1 1 1 1

ditto ditto ditto ditto ditto ditto

ditto ditto ditto ditto ditto ditto

1

31 23

1828

7 May 28 Oct.

1

1835

**Margaret Werely** Hannah M'Lean

Devinah 'l'inkes Huldah Wood -Paulina Kawn -

10 10

1 .

1 1

1 23 23

1818 1835 1836

13 Juno 28 Oct.

1 1 1

1

22

•

ditto

93

(continued)

30

5

 $\mathbf{N}$ 

ditto	S. U. E. S. U. E. ditto				O. C., 23 July 1833 	13 Mar. 1834 - 14 14 13 13 13 13 13 13 13 13 13 13 13 13 13 13 13	ditto	1836 t	£. 5. 1.		ORDERS IN COUN
Oro - Orillia - Sunnidale	1 1 1		Dis. soldier		<ul> <li>6 Sept. 1833</li> <li>23 Sept. 1831</li> <li>24 Oct.</li> <li>5 July 1832</li> <li>5 July 1833</li> <li>6 Aug. 1831</li> <li>16 Aug. 1833</li> <li>16 Aug. 1833</li> <li>16 Aug. 1833</li> <li>16 Aug. 1833</li> <li>17 Aug. 1833</li> <li>18 Dec. 1833</li> <li>18 Dec. 1833</li> <li>18 Dec. 1833</li> <li>18 Dec. 1833</li> <li>23 July 18 19</li> <li>24 Sept. 1833</li> <li>25 July 18 33</li> <li>6 Sept. 1833</li> <li>6 Sept. 1833</li> <li>18 Aug. 1833</li> <li>18 Aug. 1833</li> <li>18 Aug. 1833</li> </ul>		res. on grant 3 years 	24 April 21 June 22 June 23 22 22 29 29 29 29 29 29 20 29 21 June 21 20 21 20 20 21 20 20 20 20 20 20 20 20 20 20 20 20 20 2	•	• Pat. fee and survey paid.	NCIL RELATING TO THE
Tay		Jean B. Assekinack - David Bannister Robert Hughson -		<b>[</b>		10 Nov. 1833 June 1833 9 May 1820	res. on grant 3 years	17 May 23 Juno 8 –			
Tecur	Tecumseth -	George Rorke Richard Rorke - Donald Fraser Peter Silvester - John Anderson - George Rowe George Baycroft - Richard Kenting -	<ul> <li>Sett. regs., 1 Jan. 1820.</li> <li>Sett. regs., 30 Jan. 1824.</li> <li>Dis. soldier -</li> <li>Sett. regs., 1 Jan. 1820.</li> <li>Dis. serjeant</li> <li>Dis. soldier -</li> <li>ditto -</li> <li>-</li> </ul>	100 ditto 50 100 100	O. C., 26 July 1826 — 29 Sept. 1824 — 7 Feb. 1833 — 10 Duc. 1833 — 6 Sept. 1833 — 6 Sept. 1833 [Lieut. governor's or- der, 26 Sept. 1833. O. C., 7 Feb. 1833. O. C., 1 July 1830 — 10 Aug. 1833		sett. duty and fees ditto res. on grant 3 years sett. duty	9 April 9 – 8 – 14 June 11 April 21 June 21 June	· · · · ·	<ul> <li>First inst. &amp; pat. fee pat.</li> <li>Pat. fee and survey pnid.</li> <li>It ceidue of grant.</li> </ul>	{
Thorah Tiny	1 1		y 1820. y 1820. regs., 6 July regs., 6 July refine rificer	100 100 100 100 100 100 100		17 May 2 July 2 July 13 April 13 April 10 April 10 April 17 Aug. 16 Mar. 23 May. 21 May	none			- Pat, fre and Survey puld. ditto, ditto. Free. Pat, fre and Survey puld. Free.	SALE OF LANDS IN UPPER
Tosoro Vispra	· itio	· · · · · · · · · · · · · · · · · · ·				<ul> <li>11 April 1836</li> <li>25 Sept. 1830</li> <li>5 Nov. 1825</li> <li>7 July 1832</li> <li>17 July 1832</li> <li>19 Sept. 1836</li> <li>28 July 1832</li> <li>28 July 1833</li> <li>23 Mar. 1833</li> <li>2 July 1833</li> <li>10 Sept. 1834</li> <li>11 Oct. 1831</li> <li>12 Sept. 1831</li> </ul>	res, on grant 3 yea - suttlement du and fees. res, on grant 3 yea res, on grant 3 yea - ditto - - ditto - res on grant 3 yea - ditto - - ditto -	20 July 20 July 13 Juno 6 April 8 14 13 Juno 15 15 15 15 15 16 16	7 F	- Pat, fee and Survey paid. Free,	CANADA. 95

Canada—continued.
Upper
ptions for Grants of Land,
3Descrip

District and County.	Township.	Grantee.	Nature of Claim.	Number of Acres.	nber Date of Varrant f es. other Authority.	Date of Location.	Conditions.	when the Description issued.	Purchase Money.	Fecs.
HOME—cont ¹⁴ . Simcoe—conta.	Vispra-contd.	Arch. Robertson William Daly -	Dis. scrjcant Dis. soldicr -	- 200	O. C., 3 Mar. 26 Aug.	August 1833 . 11 Mar. 1835 -	3 year	1836: 20 June 20 _	E. s. d.	
999-50		George Scadon Hugh Smith	- ditto - - ditto - Dis. soldicr -	- 100	11 July 1 Aug. 16 Aug.	6 Sept. 1833 - 3 Aug July 1833 -		0 0 0 0 0 0 0 0 0 0 0 0 0 0 0 0 0 0 0		Free.
		Thomas Foster - Patrick M'Guire - Robert M'Gowan -	- ditto - ditto - ditto	- 100	12 Sept. 27 June 20 Oct.		ditto · - ditto · - ditto	20 21 1		
		James Monaghan - George Hunt -	- ditto - ditto -	<u> </u>	- 8 Nov.		ditto	111		
		James Brown	ditto - ditto -	100	13 June 23 July 1 Aur.		ditto			
		Denjamin Vint	D. U. E	200		26 Mar. 1836 -	none	10 13		
	St. Vincent -	Isaac Hough Daniel Young, jun Sarah Post	Dis. artificer 8, U, F, - D, U, E, -	200	0 - 25 July 1833 0 - 5 Sept 0 - 3 April 1834	6 June 1834 - 12 22 Aug	none	111 നേയയ	•	Free.
		Tyrus Smith Elcazer N. Smith - Samuel Boyce	S. U. E ditto ditto	200		17 June 1835 - ditto ditto	ditto	8 July 8 - 8 -		
	Town of Barric	David S. Ross	C. L. sale - ditto		4 [Cert. com. C. Lands,] 9 June 1836. 1 20 June 1836. 1 20 June 1836.	· · ·	• • • •	11 June -	15	
	Town of Kes-	George A. Barber - Benjamin W. Smith -	ditto		<b>4</b> - 28 1 - 23 Jan	· ·	• • • •	9 April -	13 15 1	
	Town of Penc- tangueshine.	George Gordon	•		20 0. C., 7 Jan. 1836	- located by Capt. Phillpotts, R. E. about 1832.	settlement duty -	10 June		
	'l'own of Kem- penfeldt.	Eustache La Garde - John Fullarton -	c. L. S.	 1 ¹	<ul> <li>4 26 May -</li> <li>1 Cert. C. C. Lands,</li> <li>2 16 Feb. 1836.</li> </ul>	ditto	ditto -	110	11	
·					• •	-	4	-	<b>-</b> .	-

	SALE O	F LANDS I	N UPPER C	ANADA.		97
l'ree. • Patent feo & survey paid,	rree. - Patent feo & Survey paid.	Free. - Pat.fre and survey paid.	Free. - Pat. feo and survoy puld.	Free. - Pat feo and survey paid.	Free,	(continued)
1 1	· ·	. 8 8	• *	: •	2 E	
	• •	• •	, .	e 2	1	
6 May 20 April - 14 May -	6 April - 9 June 34 - 21 July -	10 June 10 110 18 1	10 11 11 11 11 11 11 11 11 11	25 - 20 July - 20 20	20 ° April - 6 April - 8 - 20 May	oun (11
none	none settlement duty - none sett. duty and fees	nono  sett. duty and fees	nonc	ditto - none sett. duty and fees ditto -	res, on grant 3 years	1 3 2
6 April 1821 1 May 1833 -	23 Nov. 1832 - 13 Sept. 1822 - 10 Jan. 1823 - 12 Nov. 1819 - 5 May 1827 -	10 Sept. 1820 - 19 31 Aug. 1819 -		16 Mar. 1 May 11 Sept. 3 –		16 Feb. 1833 -
• •		Ccert. A. G., 3 Mur. 1 1820. 15 Sept. 1820 0. C., 13 July 1819	8 Feb. 1827 13 June 1819 15 Oct - ditto	•	Sept. 18 Feb. 18 Dec. 14 May 18 Feb. 18 April 18	Cert. A. G., 13 April)
100	200 50 100 200 100	100	200 200 100 100	300 100 100	200 200 200 200	100
		Militia	2 July 1804 ditto	1 January 1820 - Nilitia Sett. 6 July 1804 - - 5 Jan. 1810 -	•	Militia
3 L T	uon					1
Canada Company Jacob Boice - Donald Gillis -	Julia Ann Stull Robert Thompson - Jacob Swarkhammen Jane Swayze - Thomas M'Rory -	John Snider - John Aurey - George Will - Thoinas Joyce -	William Killman James Armstrong Thomas Thomson John Harrison	Eyra Adams - Eyra Adams - John Meredith - Isaac Tecters - Samuel Warkins	John Long - Canada Company Elizabeth Durker Henry Putman Jacob Putman - David Ruttan -	James Leman -
	1	1			West a -	
Beverly Isramoza	Grin -	Esquising			Flamboro' West Garrafraxa -	
GORE: Halton						• • •
269.			N 3	• •	2. <b>4</b>	•

98	ORDERS IN COUNCIL RELATING TO'THE	SALE OF LANDS IN UPPER CANADA. 99
Fees.	<ul> <li>Pat. fee and survey paid.</li> <li>Pat. fee and survey paid.</li> <li>Free, Pat. fee and survey paid.</li> <li>Pat. fee and survey paid.</li> <li>Pat. fee and aurvey paid.</li> <li>Aut. fee and ditto.</li> <li>Pat. fee and ditto.</li> <li>Pat. fee</li> </ul>	Free.
Purchase Muncy.	E. S. C.	
When the Description Issued.	1836: 17 June 5 Muy 5 Muy 5 July 20 June 2 July 2 June 1 June 2 June 2 June 2 June 2 June 2 June 6 June 6 May 6 May 6 June 6 June 7 June 6 June 6 June 6 June 6 June 6 June 7 June 7 June 7 June 6 June 6 June 7 June 6 June 7	24 May 24 May 30 23 Juno 28 - 28 - 28 - 28 - 28 - 30 July 30 - 10 - 10 - 26 - 27 - 26 - 27 - 26 - 27 - 26 - 27 - 26 - 27 - 27 - 26 - 27 - 28 - 29 - 20 -
Conditions.	none feet, duty and fees rome - duty and fees - ditto none - ditto none - ditto none - ditto none - ditto yrs, and S, D, res, on grant 3 yrs, sett. duty and fees ditto - ditto - ditto - ditto ditto   	
Dute of Location.	16 Feb. 1833 - 17 April 1824 - 1 July 1833 - 6 April 1832 - 8 Aug. 1820 - 27 June 1823 - 27 June 1823 - 1 Feb. 1834 - 1 Feb. 1833 - 19 June 1819 - 13 Nov. 1833 - 19 June 1819 - 12 June - 25 Feb. 1822 - 15 April 1822 - 15 April 1822 -	
Date of Warrant or other Authority.	Cert. A.G. 8 May 1821 O. C., 31 May 1834 	O. C. 27 Dec. 1835 - Cert. C. C. Lands, 6 June 1836. Cert. C. C. Lands, 6 June 1836. - 23 June 1836. - 27 27 27 27 27 27 27 27 27 27 27 27 27 27 27 27 27 27 27 27 27 27 27 27 27 27 27 27 27 27 27 27 27 27 27 28 27 27 27 27 27 28 27 27 28 27 27 27 27 27 27 27 27 27 27 27 27 27 27 27 27 27 27 27 27 27 27 27 27 27 27 27 27 27 27 27 27 27 27 27 27 27 27 27 27 27 27 27 27 27 27 27 27 27 27 27 27 27 27 27 27 27 27 27 28 28 28 28 28 28 28 28 28 28 28 28 28 28 28 28 28 28 28 28 28 28 28 28 28 28 28 28 28 28 28 28 28 28 28 28 28 28 28 28 28 28 28 28 28 28 28 28 28 28 28 28 28 28 28 28 28 28 28 28 28 28 28 28 28 28 28 28 28 28 28 28 28 28 28 28 28 28 28 28 28 28 28 28 28 28 28 28 28 28 28 28 28 28 28 28 28 28 28 28 28 28 28 28 28 28 28 28 28 28 28 28 28 28 28 28 28 28 28 28 28 28 28 28 28 28 28 28 28 28 28 28 28 28 28 28 28 28 2
Number of Acres.	400 100 150 150 150 100 100 100 1	228 244 58 102 103 103 105 105 105 105 105 105 105 105
Claim.	· · · · · · · · · · · · · · · · · · ·	Indian lease
3.—Descriptions for Grants of Land, Upper Canada—continued. ad County. Township. Grantee. Nature of	William Culp - Ebenezer C. Griffin - Ebenezer C. Griffin - Canada Company - George Curry - Thomas Bull - Falvard Bull - Peter Marsales, jun. John Bull - George Cowley - George Cowley - Canada Company - George Cowley - Canada Company - George Cowley - Num. F. Mendall Robert Pettit - Robert Walbrooke - Buvid Mason - Robert Walbrooke - Buvid Mason - David Cordingley - John Dempsey Fred. Musselman - John Dempsey Fred. Musselman - John Bunkey Ropp Fred. Musselman - John Rocher - John Bulle - Wan-Shavekleton - John Cordingley - John Cordingley - John Dempsey Fred. Musselman - John Rocher - John Cordingley - John Cordingley - Mures Relyea - William Holme -	Abraham Cook Cricina Phelps - George Deverell - Vm. J. Ker James Winniett - James Venniett - Thomas Perrin - Henry Gates Maria Ann and L. V. Spuir. Andrew Eadic Maria Ann and L. V. Spuir. Andrew Eadic Henry Johnston - Henry Johnston - Henry Johnston - Henry F. Nickerson Florington F. Mighells and Cleanda Mig- hells. John Young - Henry F. Fay - Marthias Willson - Benjamin Wilson - Matthias Willson - Rufus Houghton -
ptions for Grants c Township.	Garrafraxa continued. Nassagaweya - Puslinch - - Gore Trafalgar - Wilmot - Ibrantford - Brantford -	- Saltfieet
3 Deseri District and County.	GORE-cont _d llalton-cont ^d Wentworth	269. N4

.

District and County.	Township.	Grantee.	Nature of Claim.	Number of Acres.	Date of Warrant or other Authority.	Date of Location.	Conditions.	When the Description issued.	Purchase Money.	Fers,
NIAGARA: Haldimand -	Cavuga -	Israel Fogel	C. L. sale	- 128	Cert. C. C. L., 22 April 1836.	1		1836: 6 June -	£. s. d.	Free,
		Henry Hemtsburger - Barton Farr - • William C. Keele -	dicto ditto	- 120 - 396	Cert. 13 June 1836 22 July O. C., 7	• • •	• • •	. 16 – 28 July – 16 –	90 7 0 0 1 0 1 1	
	Canborough -	Barton Farr	ditto	- { ²¹⁸ 366}	- 16 June -	•	•	28 June	- - -	
		John Sanger George H. Dochstader Chris Lymhurner -	ditto ditto	108	1 10 1 10 1 1 1 1 1 1 1 1 1 1 1 1 1 1 1	•••	• • •	2 5 55 55 5 65 55		
		George Dochstader - Nathaniel C. Briggs -	ditto	1113		• • •	· · ·	28 - 6 July		
		William Quider - Jay John Lymburner	ditto	- 42	16 - 1	•••	• •	11 00		•
		Avary Burnham - Lyman Burnham -	ditto	217	- 16	• •	•••	1 1 13 6		
	Moulton .	Solomon Miner	C. I., sale	176	Cert. C. C. L., ] 9 June 1836.	1 1	1	33	132	
	Nellis Settle- ment.	Robert Anderson	Indian lease	460	O. C., 27 Dec. 1835	•	1	7 April		· · · ·
		John Nellis	ditto	325	23 23 1 1	•••	• •	1 1 0 80		-
		Richard Martin - Archibald Vanevery	ditto • • •	327	- 20 June 1836	۰ ۱ ۰ ۱	• •	25 June 25 July		
· · .	Town of Cay-	Stephen Fa	C. I. sale	**	( Cert. C. C. L., ) 10 June 1836.	1 1	1 J 1	13 June -	1 10	
Lincoln	Grimsby -	John Murray	Regs. prior to July 1796.	200	O. C., 9 May 1836 -	• •	payment of lees	- 8 June -	1	Pat, fee paid.
					-					
		ALL MARINE APPROXIMATION IN A CONTRACT OF	X		•		ž			
L'ONDON ; Middlesex - Ad	Adelaide - G	Gcorge Porterfield -	Discharged soldier	100	C., 10 Aug. 1832 24	Sept. 1832 -	residence on grant	6 April -	. 4.	Free.
		1 1 1 1 1		200 200 200 200 200 200 200 200 200 200	- 8 Dcc 19 - ditto - ditto	Dec	3 ycars. none litto litto litto	113000	* * * * * *	ditto. ditto. ditto. ditto.
		•		400	- 28 Oct. 1833 23	ous to July 1834 Oct. 1835	- res. in coluny 2		 • •	Free, improv-
·		Leslie M'Quin - D Michael Griffith Thomas M'Hutcheon	Discharged soldier 	1 1 1	- 2 Aug. 1833 2 - 6 Sept 2 2 Aug 2	Sept	eston grant 3 years - ditto		2 1 1 2 5 5	Free. ditto. ditto.
	A F		Militia S. U. E	56 { 200 0.	$\left. \begin{array}{c} \operatorname{Cert. A. \dot{G}. Mi.} \\ 19 \operatorname{Oct. 1821.} \\ 0.11 \operatorname{July} 1833 \\ 26 \end{array} \right ^{26}$	t April 1836 n 3 July 1833 d	none		E 1	ditto. ditto.
			Discharged soldier ditto ditto	00100	2 Aug. 1832 20 10 Aug 30 2 Aug 30 6 6 6 7 8 00 100 1801 20	Aug. Aug. Aug.	cs. on grant 3 years - ditto	1+ June 14 14 14	• • • •	ditto. Atto.
		Edward Burke	ditto		2 3 Aug. 1832 22 2	Aug. 1832 - 3 July	- ditto	111	• • •	ditto. ditto.
	<u> </u>	James Hart	- ditto - ditto dis. serjeant-major	300	- 10 Aug 11 - 11 Sept 11 - 26 Aug. 1834 14	Aug	ditto		• • •	ditto. ditto.

ORDERS IN COUNCIL BELATING TO THE

PPER CANADA.

in.ed) (cont ************** . . . . . . . . . . . . . 19:19:19 ÷. 833 1832 1833 ŝ 4. Aug.
2. 5. July
2. 6. July
3. Aug.
3. Aug.
3. Aug.
3. Aug.
3. Aug.
1. July
1. July 833 833 1832 1 1 1 5 Sept. 6 Sept. 7 Aug. 7 Aug. 2 Aug. 10 Aug. 112 Mg. 12 Mg. 12 Mg Jul Ser Au ditto 10 a 3 rjeant Idier . . . . 1 55 schart dit - - - -분분분 Disc Disc Disc Disc Disc Disc • • Thor Mich Jame Robe **~ਯੂਯੂਸ≥**ਲੁਕੁ≞

ä

•	-
	Ξ
	5
	Ŷ
	ł
	T
	Ξ
	ž
	ž
	2
- 5	ت
	-
	2
	ž
	odda
÷	2
	Ξ.
	f
	Ξ
-	Jan
	-
e	_
- 7	0
	2
- 3	Ξ.
1	ran
ŕ	Ξ.
	_
1	-
ć	<u></u>
- 1	2
1	2
•	Ξ
- 3	č.
•	-
- i	5
	ŝ
2	۲
	-
	۰.
	3

	1	······································	The second se
	Fccs,	Free. Altro. Altro. Altro. Altro. Altro. Altro. Altro. Altro. Altro.	<ul> <li>Pat. fee and survey paid.</li> <li>ditto.</li> <li>Pat. fee and survey paid.</li> <li>ditto.</li> <li>ditto.</li> <li>Pat. fee paid.</li> <li>Pat. fee paid.</li> </ul>
	2.		1 1 1 1 1 1 1 1 1 1 1 1 1 1 1 1 1 1 1
	Purchasu Money.	· · · · · · · · · · · · · · · · · · ·	
		ui • • • • • • • • • • • • • • • • • • •	
	When the Description issued.	1 1 1 1 1 1 1 1 1 1 1 1 1 1 1 1 1 1 1	May  June May May May May
			0 5 5 1 1 2 5 7 1 1 2 5 6 6 7 1 1 2 7 5 7 1 1 2 7 5 7 1 1 2 7 5 7 1 1 2 7 5 7 5 7 5 7 5 7 5 7 5 7 5 7 5 7 5 7
	Conditions.	- res. in colony 2 yrs. and settlement duty. res. on grant 3 yrs. ditto ditto ditto ditto ditto ditto ditto ditto ditto ditto ditto ditto ditto ditto none  	settlement duty nud fees. ditto none settlement duty and fees. settlement duty fees
1	÷.	1833 1133 1133 1133 1133 1133 1133 1133	Col
	Date of Location.		5 !!! S
		1833 1832 1831 1831 1831 1831	1836 1
	Dule of Warraut or other Authority.	O. C., 18 July 1833 - 2 Aug. 1832 - 10 Aug 1832 - ditto 2 Aug	$ \begin{array}{c ccccccccccccccccccccccccccccccccccc$
	Number of Acres.	200 100 100 100 100 100 100 100 100 100	100 200 200 200 100 100 640 100
<i>nada</i> —continued.	Nature of Claim.	Lieutenant, n. N Discharged soldier ditto ditto ditto ditto ditto ditto ditto ditto ditto ditto Discharged serjent Discharged soldier S. U. E n Discharged soldier S. U. E n Discharged soldier Military claim- ants during revolu-	
3 Descriptions for Grants of Land, Upper Canadacontinued.	Grantee.	Shepherd MrCormick William Ryan James Gibson James Brown James Brown Thomas Glynn John Crunmer Henry Gee - James Mealy Robert Miller Nichael MrDonough John Young Patrick Campbell - James Babcock James Babcock - Mudrew Menly Mary Halpin, widow Margaret Boyle - Peter Barkley	Edward Dell Henry Medealf - Andrew Anderson - Epluraim C. Mitchell Canada Company - Maleolm Campbell - Stephen Raymond - Canada Company - William Thompson - Malcolm Campbell -
escriptions for Gre	Township.	Adelaide (continued.)	Bayhaun - Carradoc - Dorchester,south Ekfrid
3D	District and County.	LONDON—cantd, Middlesex— coxlinucd,	

-. Pat. feoand survey paid.

.

.

.

17

- - settlement duty and fees.

-- loc. by Col. Talbot.

14 April 1836

1

t. regs. prior v 1796. ttlers' rements regs. 6

-- Sett. to July -- Sett July 18


Malcolm M'Intyre

۶.

269.

May June

640 100 100



102

_			_	_	_		-			_	_	_	_					_		•				_
		_	_		- Pat. fee and	y paid.	•							. Ice and	survey paid.						_			(continued)
citto.			L'rce	ditto	- Pat	surve	ditto.	ditto.	ditto	litto		Thursday.		- Lat	surve	ditto.	ditto.	ditto.					ditto.	00)
,	ı	ı	ı	:	•		t	•	,	1		1	1	t		Ŧ	Ŧ		r	1	,		1	
•	1		·	:	•		ſ	•	1	1		1 40		ł	4	•	•	. 1				ı	1	
1	1		t	I	Muy		1	June	1	ı	Mav	1.1	A	unler		ł	May	, 1	June	1		I	1	
0	¢	0	α -	∞	10		8	9	16	<u>1</u> 0	¥	2	ļα	>		=	13	13	0	01		2	2	
ł	1	;	1	•	fees		t	ŧ	1	,			6.00	1000		1	t	1	1	,		4	•	-
1	1		•	1	duty and		•	•	•	•	. 1	. 1	- and	11111		1	•	1	,	•	;		۰.	
	- ditte		- ou	10 -	sett. duty		- 6110	- ditto	- ditto	- ditto		1	t duty and 6	uur)		- 0110	- ditto	- ditto	- ditto	- ditto		0111n -	- ditto	
•			2:	<del>اق</del>	SC		•	•	1	'	•	-		_		1	'	1	•	<b>.</b>		•	1	
•	,		'	•	•		1	'	1		'	•	odla.			•		•	1	•		,	,	
- 1111	- ditto			- ditto	- ditto	ditte.	- 00100	- ditto	- difto	- ditto	1 t	•	loc. hv Col. Talhat	,		- 11110	• ditto	ditto	. ditto	- ditto	ditto		- ditto	
	1		•	,	r T		•	•	•		1	•	100			•	1	1					•	
1	•		•	•	I		1	ı	•	t	1	1	1			ŧ	1	ı	•	1	0.02	33	836	-
5	1		•	•	pril		Į.	une	•	ine	Ъ.	,	- do			Ē	arch	ı	1		-			
- +	ditto	ditt.			6 April	1	- 	ں 13 ب	ditto	g June	4	• •	18 18		ŗ	2	31 N	ditto	ditto	· ditto -	e Jr		14 April	
	1 1		•	•	1		1	1	3. 1	I	1	1	١				1	•	*	1	1		1	
227	100	000		200	200	000	200	200	005	200	100	200	-	7	~	171-	-C > -	-01	-	÷	-	01-	477	
	•	1	1	',	July	!	•	ı	1	:	1	اد ۱	Julv			•	1		•	.J	•	_	•	
	1	•		• •	Bs. C	1		1	•	•	•	nds sn	g3, G.		I		•	•	¢	•	4	,	•	
	ditto	S. U. F.			5ett. regs. 6 July 1864	r. ditto			dilto	ditto	r	School lands sale -	Sett. rcgs. 6 July		ditto			0110	ditto	ditto	ditto	.litto		
	•	Ś		• 6	26			•	•	•	•	Scho	5	1804			•	1 1	*	+ - 1	•	1	•	•
	ł	1		I	•	. *		1	•	•	•	1	1		,		•	:	J	1	ţ	(	•	
Turner Others	IIIICS CIDSON -	George Fields -	Gilhort Fiolds	abe Dialities tous	Joint Fundes, Jun.	Henry Stringer	Charles Haunen	naries Marinall	- AUMUU DIAMU	reter House	Canada Company	Richard Airey -	John Browne		Jacob Messmore	Reninnin Sohram	Fuhreim 201 and		Jumes Goulding	James Stearns -	John P. Mason	Samuel Glass -	- contex taning	
-	^ا د	ى	C	- (	دَ 	H	Ċ						<u>n</u> Jc		J.	ž		- 1	<u>.</u>	<u>ج</u>	ž	ŝ	š 	•
				Combinel.	ouunwuu		•			W	w estiminster .		Town of London											
_	_			-					-				-		_					<u>.</u>				•

·		<del></del>	
Fccs.	- Pat fee an ditto. - Pat fee an ditto. ditto. ditto. ditto. ditto. ditto. ditto. ditto. ditto. ditto. ditto. ditto. ditto. ditto. ditto. ditto. ditto. ditto. ditto. ditto. ditto. ditto. ditto. ditto. ditto. ditto. ditto. ditto. ditto. ditto. ditto. ditto. ditto. ditto. ditto. ditto. ditto. ditto. ditto. ditto. ditto. ditto. ditto. ditto. ditto. ditto. ditto. ditto. ditto. ditto. ditto. ditto. ditto. ditto. ditto. ditto. ditto. ditto. ditto. ditto. ditto. ditto. ditto. ditto. ditto. ditto. ditto. ditto. ditto. ditto. ditto. ditto. ditto. ditto. ditto. ditto. ditto. ditto. ditto. ditto. ditto. ditto. ditto. ditto. ditto. ditto. ditto. ditto. ditto. ditto. ditto. ditto. ditto. ditto. ditto. ditto. ditto. ditto. ditto.	- Pat. fee an survey puid,	
Parchase Maney,	y     y     y     y     y     y     y     y     y     y     y     y     y     y     y     y     y     y     y     y     y     y     y     y     y     y     y     y     y     y     y     y     y     y     y     y     y     y     y     y     y     y     y     y     y     y     y     y     y     y     y     y     y     y     y     y     y     y     y     y     y     y     y     y     y     y     y     y     y     y     y     y     y     y     y     y     y     y     y     y     y     y     y     y     y     y     y     y     y     y     y     y     y     y     y     y     y     y     y     y     y     y     y     y     y     y     y     y     y     y     y     y     y     y     y     y     y     y     y     y     y     y     y     y     y     y     y     y     y     y     y     y     y     y     y     y <td>•</td> <td></td>	•	
When the Description issued.	¹⁸ , ¹⁸ , ¹⁵ ,		ditto ditto ditto ditto ditto ditto ditto ditto ditto ditto ditto ditto ditto ditto ditto ditto ditto ditto ditto ditto ditto ditto ditto ditto ditto ditto ditto ditto ditto ditto ditto ditto ditto ditto ditto ditto ditto ditto ditto ditto ditto ditto ditto ditto ditto ditto ditto ditto ditto ditto ditto ditto ditto ditto ditto ditto ditto ditto ditto ditto ditto ditto ditto ditto ditto ditto ditto ditto ditto ditto ditto ditto ditto ditto ditto ditto ditto ditto ditto ditto ditto ditto ditto ditto ditto ditto ditto ditto ditto ditto ditto ditto ditto ditto ditto ditto ditto ditto ditto ditto ditto ditto ditto ditto ditto ditto ditto ditto ditto ditto ditto ditto ditto ditto ditto ditto ditto ditto ditto ditto ditto ditto ditto ditto ditto
Conditions.	sett. duty and fccs - ditto - ditto  - ditto  - ditto  - ditto  - ditto  - ditto   - ditto       	sett. duty and fees	ditto - ditto res. in colony 2 res. in colony 2 res. on grant 3 
Location,	1       Taibot         1       Taibot         10       1         10       1         11       1         11       1         12       1         13       1         13       1         13       1         13       1         13       1         13       1         13       1         13       1         13       1         14       1         15       1         16       1         17       1         18       1         18       1         18       1         18       1         18       1         18       1         18       1         18       1         18       1         18       1         18       1         18       1         18       1         18       1         18       1         18       1         18       1         18	l	1 1 1 1 8 3 1 1 8 3 3 2 2 3 3 2 2 1 8 3 3 2 2 1 8 3 3 2 2 1 8 3 3 2 2 1 8 3 3 2 2 1 8 3 3 2 2 1 1 1 1 8 3 3 2 1 1 1 1 8 3 3 2 1 1 1 1 8 3 3 2 1 1 1 1 8 3 3 2 1 1 1 1 8 3 3 2 1 1 1 1 1 8 3 3 2 1 1 1 1 1 1 1 1 1 1 1 1 1 1 1 1 1
Date of	10c. by C           10c. by C           -           -           -           -           -           -           -           -           -           -           -           -           -           -           -           -           -           -           -           -           -           -           -           -           -           -           -           -           -           -           -           -           -           -           -           -           -           -           -           -           -           -           -           -           -           -           -           -           -           -           -      -	14 Jan.	1 March 1 March 2 July 2 July 2 July 2 July 2 July 1 July 1 July
Date of Warraut or other Authority.	O. C., 14 April 1836 - 13 June - - ditto - - ditto - - 20 June - - 25 June - - 20 June - - 35 June - - 31 July - - 31 July 1836 - 4 Feb. 1836 - 28 July 1836 - 28 July 1836 - 21 July 1836 - 21 May 1820 - 20 Kny 1817 O. C. 10 Kny 1817 O. C. 10 Kny 1817 O. C. 20 May 1817 O. C. 20 May 1817 - 20 Sept. 1820 - 11t0	- 20 Oct. 1819	Cert. C. C. L., 4 May 1836. 4 May 1836. 7 Cert. C. C. L., 3 July 1836. 0. C., 4 Feb. 1836. 12 Feb. 1836. 12 Feb. 1836. 13 Feb. 1836. 13 Feb. 1833 14 Mug. 1833 15 Feb. 1836. 16 Mug. 1833 16 Mug. 1833 17 Nov. 1834 18 Feb. 1836. 18 Feb. 18 Feb. 1836. 18 Feb. 18 Feb.
Number of Acres.	2 1 1 2 1 2 0 0 0 0 0 0 0 0 0 0 0 0 0 0	00	100 100 100 100 100 100 100 100
Nature of Claim.	Sett. regs, 6 July 1804 ditto	Sett.regs., 6July 180.	C. R. Sale - 1 Jun. 1820 C. R. Sale Rear-admiral, R.N. C. L. sale Lt. 81 reg Dis. soldicr As compensation As an endowm cu for rectory. Militia S. U. E Dis. artificer
Grantee.	Finlay McDonald - Finlay McDonald - Charles J. Brady William A. Park Michael Burke Isanc Carling - Peter Rogers - Peter Rogers - Ilugh MrNeal - Robert Pernel - Christian Williams - Christian Williams - Samuel Davant Edward Raymond Edward Raymond Edward Raymond Edward Raymond Edward Raymond Edward Raymond Edward Raymond Edward Raymond Edward Raymond Falward Raymond Edward Raymond Canada Company Canada Company		Ebenezer Titus James Gilland James Holmes - Canada Company - Henry Vansittart - Stillson Hackett - Rev. W. Betteridge - John Ross John Murray - Rev. W. Betteridge - Rev. W. Betteridge - Abreham Ludworth - William Clarke - ditto ditto ditto ditto ditto ditto ditto ditto ditto ditto ditto ditto ditto ditto ditto ditto ditto ditto ditto ditto ditto ditto ditto ditto ditto ditto ditto ditto ditto ditto ditto ditto ditto ditto ditto ditto ditto ditto ditto ditto ditto ditto ditto ditto ditto ditto ditto ditto ditto ditto ditto ditto ditto ditto ditto ditto ditto ditto ditto ditto ditto ditto ditto ditto ditto ditto ditto ditto ditto ditto ditto ditto  
Township.	Town of London (continued.) (continued.) (continued.) Houghton Townsend Windham Woodhouse Blandford Blenkeim Blenkeim Dereham Nissouri		Norwich
District and County.	LONDON—contin Niddlesex— continued. Norfolk		WESTERN: Hurron - Hurron

SALE OF LANDS IN UPPER CANADA.

104

. 105

00	ORDERS IN COUNCIL RELATING TO THE		S	SALE OF LANDS IN UPPER C.	ANADA.
Fers.	•		- Pat, feo and survey paid. - ditto. - ditto.	Fees paid. - Pat. fee and survey paid. - Pat. fee and survey paid.	- Pat. fcc and survey paid. - ditto.
Parchave Money.	<i>z. s.</i>		· · · · · · · · · · · · · · · · · · ·		21 2 6 20 2 1 2 6 7 10 1 1 10 1 10 1 10 1 10 1 10 1 10
W hen the Description Issued,	1836: 1836: 10 10 - 13 May 17 July 17 July 18 July 17 July 18 July 18 July 17 July 18 July		April May April		July April May April May
Conditions.	nome       -       -       -       -       -       -       -       -       -       -       -       -       -       -       -       -       -       -       -       -       -       -       -       -       -       -       -       -       -       -       -       -       -       -       -       -       -       -       -       -       -       -       -       -       -       -       -       -       -       -       -       -       -       -       -       -       -       -       -       -       -       -       -       -       -       -       -       -       -       -       -       -       -       -       -       -       -       -       -       -       -       -       -       -       -       -       -       -       -       -       -       -       -       -       -       -       -       -       -       -       -       -       -       -       -       -       -       -       -       -       -       -       -       -       -       -       -       -	والمتحكمين	duty and fees duty and fees tto tto tto tto	$\begin{array}{cccccccccccccccccccccccccccccccccccc$	sett. duty and fees 20 sett. duty and fees 11 
Date of Location.	12 July       1834         19 Feb.       1834         31 May       1834         4 Feb.       1835         27 Feb.       1836         28 Jan.       1836         29 Jan.       1836         21 May       1836         22 Feb.       -         28 Jan.       1836         29 Jan.       1836         21 May       1836         22 Jan.       1834         16 May       1836         21 March       1836         22 Jan.       1836         23 March       1836         24 June       1836         21 March       1836         22 March       1836         23 Nov.       1333         29 Nov.       1333         26 March       1836         28 March       -         28 March       1835         3 March       1835         24 Jan.       1835         25 Nov.       1332         26 March       1835         28 March       1835         29 March       1832         213 Feb.       1832		d by d by d by d by d by d	23 Feb. 1034 13 March 1835 14 June 1835 17 Jun. 1835 19 March 1835 19 March - -                           	an old date - 19 June 1821   26 June 1834 24 June 1835 7 Feb, 1835 12 April 1834
Date of Wurrant or other Authority.	O. C., 30 June 1834 (Cert. A. G. M., 833 B. May 1821 8 May 1821 8 May 1821 8 May 1833 O. C., 8 May 1833 23 Dec. 1833 19 Jun. 1833 19 Jun. 1833 Cert. A. G. M., 1833 ditto		- 4 Feb. 1836 - 4 Iteb. 1836 - $\frac{9}{100}$ May - $\frac{9}{100}$ May - $\frac{9}{100}$ May - $\frac{9}{100}$ Mag - $\frac{9}{100}$ Mg - $\frac{1}{100}$	6 April 1821. 6 April 1821 ditto - ditto - 10. C., 10 Oct. 1834 Speel.O.C. 25 Feb. 1835 O. C., 28 Feb. 1835 - 4 Feb. 1835 - 24 Nov. 1824 - 4 Feb. 1836 Cert. C.C. L., Feb. 1836 O. C., 26 March 1836 O. C., 26 March 1833 filed to June 1833 filed to June 1835.	Cert. 0.0 Cert. 0.0 May 15 Cert. 28 8 M
Number of Acres.	200 100 100 100 100 100 100 100		200 200 200 200 53 53 50 50 200 200		9. A. A. 10, 113 8,830 1 acre 4 lots, 1 acre 64,992 100 200 346 320
Nature of Claim.	Dis, artificer Militin ditto - Di, U. E. Di, U. E. Di, U. E. Dis, soldier ditto - ditto - di di d		Sett. regs 6 July 1804 - ditto Crown land sale - Dis. serjeant - ditto ditto	ditto	Regs. 6 July 1804 - Sett. regs. 6 July 1804 Crown land sales - - ditto Militia D. U. E D. U. E
Grantee.	William Lightall - John B ¹ , Canadian - John Hess - Margaret Rousseaux Catharine Bilow - Robert Jemison - Thomas Ryan - William M ¹ Laughlin James Moor John Jackson - Joseph B, Robinson - John Manklin - John Marked - John Manklin - Catharine M ¹ Leod Henry Campbell - John Mland Read - John Mlandlin - Catharine M ¹ Leod Henry Campbell - John M'Cornick - Lucinda Robinson - Charlotte Sweet - Preter Schram - Jacob Ham - Preter Schram - Preter Schram - Brederick Felker - Preter Larose - Hannah Clarke -		• • • • • • • • •	Anomus Ducnesne - Bernard Souillie - Joseph Cadet Mathias Woodley - Francis Baly Margaret Collins - Margaret Collins - Margaret Collins - Margaret Collins - Margaret Collins - Margaret Collins - Prichard Goodbody - Prichard Goodbody - Prichard Sungald - Nicholas Brouse - Joseph Pettingell - Nicholas Mosher -	Madlaine Askin - Francis L'Heureux - James Beatty Charles Askin Canada Company - Joseph Mills Dorothy Shaw David Calder
Tawnship.	Gusfield		Mersea	Tilbury, East	Town of Am- herstburgh, Town of Sand- wich, Bosanquet - Brooke
District and County.	W ES TER N continued. Essex cont ^d Colchester (continued) Gusfield Maidstone Malden				Easex

108	ORDERS IN COUNCIL RELATING TO THE	1. 1. 1. 1. 1. 1. 1. 1. 1. 1. 1. 1. 1. 1		SALE OF LANDS IN UPPER CANADA. 109
Fees.	Pees puid. ditto,	and the second secon		Pat. fce paid. (continued)
Purchase Money.				
When the Description Issned,	29 July 29 July 29 July 29 July 29 July 29 July 20	1 2 2 2 2 2 2 2 2 2 2 2 2 2 2 2 2 2 2 2		1       1       1       1       1       1       1       1       1       1       1       1       1       1       1       1       1       1       1       1       1       1       1       1       1       1       1       1       1       1       1       1       1       1       1       1       1       1       1       1       1       1       1       1       1       1       1       1       1       1       1       1       1       1       1       1       1       1       1       1       1       1       1       1       1       1       1       1       1       1       1       1       1       1       1       1       1       1       1       1       1       1       1       1       1       1       1       1       1       1       1       1       1       1       1       1       1       1       1       1       1       1       1       1       1       1       1       1       1       1       1       1       1       1       1       1       1       1       1
Conditions,	mone		2.43	
Date of Location.	9 Mny 1836 2 April - 1 Heb. 1834 ditto - 1834 5 Aug. 1826 5 Aug. 1826 5 Aug. 1836 2 Ang. 1836 2 March 1831 4 Nov 0 ditto - 11 April 1836 4 April 1839 11 April 1836 24 Nov. 1831 21 Aug. 1836 23 March - 20 March - 20 March - 20 March - 20 March - 21 March - 21 March - 21 March - 22 March - 23 March - 24 Nov. 1831 24 Nov. 1836 24 Nov. 1836 24 Nov. 1836 25 March - 26 March - 27 March - 28 March - 28 March - 29 March - 20 Ma			13       March       1834         13       March       1836         14       May       1835         18       13       April         18       1835       1835         18       1836       1835         18       1836       1835         18       1836       1836         18       1836       1836         18       1836       1936         18       1836       1836         18       1836       1836         18       1836       1836         18       1836       1836         18       1836       1836         19       1836       1836         10       1836       1836         110       1836       1836         110       1835       1836         110       1835       1836         110       1835       1836         110       1835       1836         1836
Date of Warrant other Authority.	Cert. A. G. M. April 1821. difto - 27 April 1821. O. C., 20 Oct. 1832. 	-		<ul> <li>A Mar. 1835</li> <li>A May. 1833</li> <li>Cert. 2. 5 Dec. 183</li> <li>Cert. A. G. M.</li> <li>Spuci, 30. June 181, 1835</li> <li>Cert. C. C. L., 1834</li> <li>Cert. A. G. M.</li> <li>B Jan. 1835</li> <li>Cert. A. G. M.</li> <li>A Dec. 183</li> <li>O. C., 27 Nov. 183</li> <li>A Dec. 183</li> </ul>
Number of Acres.	200     200       200     200       200     200       200     200       200     200       200     200       200     200       200     200       200     200       200     200       200     200       200     200       200     200       200     200       200     200       200     200       200     200       200     200       200     200       200     200	-		200       200       200       200       200       200       200       200       200       200       200       200       200       200       200       200       200       200       200       200       200       200       200       200       200       200       200       200       200       200       200       200       200       200       200       200       200       200       200       200       200       200       200       200       200       200       200       200       200       200       200       200       200       200       200       200       200       200       200       200       200       200       200       200 </td
continucd. Nature of Claim.	Militia Militia Militia Militia Militia Militia Militia Militia S. U. E. S. U. E. Nullitia D. U. E. S. U. E. S. U. E. Nullitia Militia S. U. E. S. U. E. S. U. E. S. U. E. S. U. E. Militia Militia S. U. E. S. U. E.			Militia Militi
Cana:la htte.	Abraham Waggouer Peter II. Kelly David Carpeuter Ephraim Gordon Baptiste Souillier Leonard Ross - Neil M'Arthur Gordon Buchanan Constantine Beuuport Contharine O'Bryan John Peck, jun Frederick A. Sager John Peck, jun Prederick A. Sager John Peck, jun Pretere Badichau Jesse Orser Martha Shaver Laney Kennedy Sarah Rayner Martha Shaver Laney Kennedy Sarah Badichau Jesse Orser Martha Shaver Martha Shaver Martha Banver Catharine Clendenna Abraham Price Wijliam Green Benjamin Lewis			Henry Quant - William Green Jeptha Bradshaw Levuis Lambert Jucob Dolsen - Abraham K. Hartley Jacob Hawn - Willium Hare - Thomas McBride Christeen Morris Joseph Spragge St. Luke Emery John Holcomb - Oliver Grouse - John Holcomb - Oliver Crouse - John Holcomb - Oliver Crouse - John Lounsbury John Lounsbury John Lounsbury John Lausbury John Lausbury Belmap Babcock Sarah Taylor - Thomas Doyle - Christian Fink - John Moore - Mary Nelles - John Moore - John Bacock Saraih Lundy Horace Parish - John Bacom Sila - Mary Nelles - Samuel Blakeley, sen.
-Descriptions for Grants of Land, Upper Township.		. · · ·		Buniskillen
3Descriptions	WESTERN—contin Kent—contd.			<b>2</b> 69.

σ	ORDERS IN COUNCIL RELATING TO THE		· · · · · · · · · · · · · · · · · · ·		SALE OF LAN	DS IN UPPER CAN	IADA.	111
Fces,	- Pat. fco and survey paid,		. —				- 1'at. Ico pald.	(continued)
Purchase Money.	י י י י י	a a state of the s			26 1 1		ا ب ا	·
When the Description issued.	1836: 10 June 10 June 8 July 8 July 8 July 9 June 29 29 29 29 17 May 8 April 17 May 8 April 18 11 16 16 17 May 8 April 17 May 18 17 May 18 18 18 18 18 18 18 18 18 18 18 18 18 18 18 18 18 18 18 18 18 18 18 18 18 18 18 18 18 18 18 18 18 18 18 18 18 18 18 18 18 18 18 18 18 18 18 18 18 18 19 19 19 19 10 10 11 11 11 11 11 11 11 11 11 11 11 11 11 11 11 11 11 11 11 11 11 11 11 11 11 11 11 11 11 11 11 11 11 11 11 11 11 11 11 11 11 11 11 11 11 11 11 11 11 11 11 11 11 11 11 11 11 11 11 11 11 11 11 11 11 11 11 11 11 11 11 11 11 11 11 11 11 11 11 11 11 11 11 11 11 11 11 11 11 11 11 11 11 11 11 11 11 11 11 11 11 11 11 11 11 11 11 11 11 11 11 11 11 11 11 11 11 11 11 11 11 11 11 11 11 11 11 11 11 11 11 11 11 11 11 11 11 11 11 11 11 11 11 11 11 11 11 11 11 11 11 11 11 11 11 11 11 11 11 11 11 11 11 11 11 11 11 11 11 11 11 11 11 11 11 11		_	1 1 1 1 1 1 1 1 1 1 1 1 1 1 1 1 1 1 1	11 11 11 11 11 11 11 11 12			
Conditions.	none	, <del></del>	چە 		ditto ditto ditto ditto ditto ditto 3 years.	alitto	fees nome ditto ditto ditto	3 - residence on gran 3 years. 4 none
Date of Location.	13       April       1836         26       April       1836         6       April       1835         6       April       1835         6       April       1835         8       April       1835         8       April       1835         19       May       -         10       May       -         10       1834       -         10       -       -         11       1834       -         12       -       -       -         14       March       1834         13       January       1835         13       January       1835         14       March       1834			- ditto -	3 22 May 1834 18 July 1833 20 Dec. 1833 6 Sept. 1833 - 16 March 1836	10 July       1833         29 July       -         29 Julo       -         3 20 June       -         3 21 Sept.       1833         3 28 Sept.       1833	8 24 Sept. 1833 9 5 Sept. 1833 9 Sept. 1833 17 June 1834 17 June 1834 24 Sept. 1833 6 June 1834	3 24 July 1833 3 20 May 1834
Date of Warrant or other Authority.	O. C., 5 Nov. 1835 - 26 Dec. 1834 Cert. A. G. M., Cert. A. G. M., April 1820, 24 Jume 1835 - 10 Dec. 1835 - 2 May 1821 - 16 June - 2 May 1821 - 2 May 1831 - 3 May 1831 - 5 Sept. 1833 - 5 Sept. 1833 - 5 Sept. 1833 - 5 Sept. 1833 - 6 Sept. 1833 - 6 Sept. 1832 - 6 Sept. 1833 - 7 May 1821 - 16 June - 7 May 1821 - 6 Sept. 1833 - 7 May 1821 - 16 June - 7 May 1820 - 10 June 18			ditto - 31 Aug. 1820 ditto - 19 June - ditto - 19 June - O. C., 5 Feb. 1833 - 9 July 1817 - 19 July 1813 - 13 Sept. 1833 - 13 Sept. 1833 - 13 Sept. 1833	<ul> <li>19 Aug. 183;</li> <li>19 Aug. 183;</li> <li>3 April 183;</li> <li>6 Dec. 183;</li> <li>18 April 183;</li> <li>18 April 183;</li> <li>18 Cert. C. C. L.</li> <li>0. C. 31 Mar. 1836.</li> </ul>	⊽		0 0 0. C, 2 June 1836. 0 C, 2 Mny 183; 1 Cert. A. G. M. 2 1 September 1820
Number of Acres.	200 200 200 200 200 200 200 200 200 200		·	200 200 200 200 200 200 200 200 200 200		800 1,000 200 200 200 200 200 200 200	600 500 500 500 500 500 500 500	
Nature of Claim.	S. U. E. S. U. E. Discharged artificer ditto - ditto - D. U. E. S. U. E. S. U. E. S. U. E. Militia - Militia - ditto - - ditto - - ditto - - ditto - - ditto - - ditto - - ditto - - - ditto - - - - - - - - - - - - - - - - - - -				ama	Militia ditto S.U.N.N. N.U.N. N.U.N. N.U. N.N. N. N. N. N. N. N. N. N. N. N. N.	- 2 2 2 2 2 2 2 2 2 2 2 2 2 2 2 2 2 2 2	Discharged soldier
Grantee.	Daniel Keller Martin Moody			Joseph House - John Odel - Samuel M'Kenney William Grant Francis Moore George Eaman Margaret Raymond Lydia Randolph Joseph Young - John Diamond, jun.	James Sipes Joel Wilson James MrNeill Timothy Simmons John Kcrlin, jun. Jacques Borque James Moss	Gustavus Arivison - Ebenezer Reynolds - David Mitchell - Magdaline Elsworth - William Hoffman - Thomas Daily - John Babcock - David Eligh -	Adolphus Givins John Simmerman Margaret Weaver William Simmerman Margaret Simmerman Jereniah Simmerman Daniel Mr Donell Charity Triller Reuben Mosher	Louis rapineau Donald M'Donald Freeman Durfy
Township.	· · · · ·							
District, and County.	WESTERN-continued. Kent-continued. Harwich Howard			26ე.		P G		

3.-Descriptions for Grants of Land, Upper Canada-continued.

	Purchaso Monoy, Feer,	s. d.	Pat. fee and survey paid.										• •	-											•
	When the Description issued. Ma	836: July -	June - July -	April –	i 1 l		May		<b>1</b> I	111	1 1 8	11		-			1 1	1 1 1	June	<b>1 1 t</b>	1 l 1	ŗ		1   1	
	Conditions.	none 29 ditto 29 ditto 29	- settlement duty 16 and fees. 20	nono 8 ditto 9	· · ·	· · ·	dence on grant	none 10	ditto 10 ditto 31	ditto 10 ditto 10 ditto 11	• • •	• • •	 	_	Â	>	ditto 31 ditto 11	* • • • •	• •	<b>8 9 7</b>	· · · ·	ce on grant	3 years. none 20 ditto 29 ditto 29	ditto 20 ditto 20 ditto 20	•
	Date of Location.	28 June 1834 no 5 Nov. 1833 di 16 July 1834 di	by Col.	19 Dec. 1834 no 39 August 1833 di	1836	1834 1833	Oct. 1834 July 1833	8 June 1833 110	12 Feb. 1836 di 26 Sept. 1833 di	st - 1834	Nov. 1835 July 1833 May -	July July More	Dec. 1835 April 1836 July 1833	~		· .	23 Sept di 2 August - di	1 1	1833	+£ar	1833	1833 -		1833	
	Date of Warrant or other Authority.	26 June 1834	336	Cert. A. G. M. 7 May 1821. ditto - 11 Dec. 1832	- 17 July 1833 28 Oct. 1835 23 Nov. 1816	1833	- 10 Oct. 1834 - 22 June 1825	Cert. A. G. M. }	, ⁶ .	0, C,, 6 Dec, 1833 - 1 July 1830 - 7 Feb, 1833	1834 1833 1833	July 1833 June -	Feb. July				27 Aug 8 May		- 27 Aug 25 July -	March		Feb.	- 10 Nov. 1834 - 2 May 1833 - 12 Feb. 1831		
	Number of Acres.	200 200	200 200		200 200 200 200	200 200	200	100	100 f	200 200	200	200 200	200 200 200	-		•	200	200 200	200	0 0 0 0	~~~~	200	200 200 200	200	
Canada—continued.	Nature of Claim.	Militia D. U. E S. U. E	- Settler regs. GJuly 1804.	Milicia	•	U. E. U. E.	E. -commis r Queen	gers. Militia	ditto	D. U. E.	D. U. E. S. U. E. D. U. E.	• • •	 	•		52)			ಷ ಲೆ ಜ	а	4 6 5 5 5 5 5 5 5 5 5 5 5 5 5 5 5 5 5 5	o. L scharged serjear	D. U. E. D. U. E. S. U. E.	1 E 1	
Descriptions for Grants of Land, Upper Ca	Grantce.	Christopher Lennox - Margaret Cameron - John Sipes -	Samuel Smith Eliakim Newcomb -	Elijah M'Kenney - Joseph Holmes -	Lawrence Eaman - Samuel S. M'Kennev	Sarah Freere Eleanor Morden - Daniel Morden -		Peter Haines	Solomon Soper - John M'Laughlin -	Mary Sherman Mary Morgan	Ann Pearsall Angus M'Kay Catharine Bartlett -	. 20	Mary Roblin	-			James Chamberlain - Catharine M'Donell	Pedorali Kellogg - Florence Benn - George Dettor -	Christine Marsh - Catharine Ellison -	David Johnston - Elizabeth Dufoe -		James Littleworth -	Ann Eberta Phœbe Read Francis Simmons -	William H. Simmons Abigail Jarvis	
escriptions for G	Township.	ted. Moore - (continued) -	Orford -	Plympt n				<u> </u>																	
3-D	District and County.	W ESTERN continued.		••••••••••••••••••••••••••••••••••••••																				P 3	

3.-Descriptions for Grants of Land, Upper Canada-continued.

ORDERS IN COUNCIL RELATING TO THE

SALE OF LANDS IN UPP

		~ • • •						
<u>UP</u>	PER	CAN	ADA.				113	
•			· · ·		A former	patentsurron- dered,	(continued)	
					•	2.9 2.9		
			ан 1917 г. – М		· •			
						2 N.		
1	1	April	111	11	Nay June	1	111	
30	5	ထဆဆ	000	ි ය	31	41	10	
	3		<b>\$</b>   1	• •	rant		4 <b>1</b> 4	
1	•	•••	s t i	<b>E</b> 1	ditto	1 <b>1</b> 	• • •	
•	•	•••	•••	• •	idenc	ars.		
ditto	ditto	ditto ditto	ditto ditto	ditto	ditto - resi	3 years. none	ditto	
1	1	1835 1835 1833 1834	1832	1836 1834	11	1833	1836 1834 1833	
11	oruary	je gust rch	May Dec.	يد			rch y iober	
11 April	13 February	6 June 30 August 34 March	a May 5 Dec. dit	15 March	6 June 21 April	5 Nov.	8 March 2 Nay 8 October	
				1834 1833	1830	~~~	1833	
J. N.	1001 V	24 March 1835 21 Feb. 1832 19 Dec. 1833	28 28 28 28 28 28		2 ¹	3. M. 1821.	3. 18 rch .	
Α. Ο	lul 8	1 Feb De	1 May 16 July 9 Oct.	3 April 28 Oct.	7 Oct. 10 Jan.	A. (	9 Au 7 Ma 4 Ser	
Cert. A. G. M.	O. C., 18 July			. ].]		Cert. A. G. M. 6 January 1821.	0. C., 19 Aug. 1 7 March 4 Sept. 1	E.
100	300	900	000	00	00	<u> </u>	200 200 200	• • • •
10	8	200 200	200 200 200	200	100	100	6 6 6 	
1	•			, <b>6</b> ° 4	ldler			
1				1 I 	sed so		• • •	
Militia	D. U. E.	3. U 8. U 8. U 8. U 8.	S. U. E. D. U. E. S. U. E.	S. U. E. S. U. E.	S. U. E Discharged soldier	Militia	D. U. E. S. U. E. S. U. E.	
W	<u> </u>	భ భ భ	<u>ທີ່ດີ ທີ່</u>	<u> స</u> స		NI NI	Dava	
	بر		<u>₹</u>	un.			Ruth Pawling Francis A, Brackenridge William Vandalip, Jun.	
William M'Neal	Elizabeth Foster	Stephen Peturs Allan Cameron John Papst	George Bradshaw Anet M'Call - Mahlon Doun -	John Caughel, jun. Adam J. Briscoo	Reuben Mosher John Quig	Hypolite Parant	ling Bracke andali	
iam A	abeth	hen F Paps	George Bradsha Anet M'Call Mahlon Doun	Caugar J. I	ben M Quig	olite I	Ruth Pawling - Francis A, Bracke William Vandali	
Will	Ellz	Step Allar John	Geol Anel Mah	John Adai	Reul	Hyp	Franc	
•								
hgh		. <u></u>						
Ralcigh		Samia	8		+			
				L.				

114		ORD	DERS I		JNCII	. REI		NG T	0 TH	E		•			• .		•	<del></del>		-	 	<b>S</b> .		OF I		OS IN	- Pat. fee and survey paid.	ER C	
Purchase Money.	£. 5. d. 10											 		•			•												
When the Description Issued	1836: 28 July	20 - 7 7 April	13 - 13 - 31 May		3 – 5 May	2 July	1 1 1	1 1		20 58 30 1 1			6 April 6 - 8 -	•					1 1	1 1	I I	11	May -	Jſ	1	1 1	1 1- 1	1 1	1
		• •		1 1 1	· · ·	1	1 1 1	• •	1	• • •	1 1 1		7 h F	-					1 1	~~~~ · ·	8 I • •	••• •••	16	- 30 nt 28	9 		0 0 0		- 38
Conditions.	•	1 I	· • • •	• • •		•		• •	•••	• • •	; t s	1	7 F F							1.1		J 1		- m grau	•.	• • •	nd fee		
Condi		• •	•••		• •	1	1 1 1 0 0 0		••••	• • •		'	• • •		57	ina.				•		.I. g		- lence c	şî î	• •	uty a		
		ditto	ditto ditto	ditto ditto	ditto -	ditto	ditto ditto ditto	ditto	ditto ditto	ditto ditto			ditto ditto	-				ditto ditto	ditto ditto	ditto ditto	ditto ditto	ditto ditto	ditto ditto	ditto - resic	3 yeau none	ditto ditto	sett. d none	ditto ditto	ann
Date of Location.		1833 1836	1820 1821 1825	1835 11 1835 1834	1835		1821 1835 1836	. 1 1	T I E	1 1 1	 1835	1	1833 1832					1833	t j	1835	1833 1832	1833	1832	1834 1833	1835	1821 1835	1833		_
Date of		s July 5 Feb.	27 Sept. 5 Jan. 7 Dec.			33 5	6 Jan. 6 Jan. 21 June	21 June 21 June	21 June 21 June 20 June	26 May	1 June 12 April 10 Jan.	10 Jan.	17 June 16 Jan. 9 Nov.	-			•	- ditto 12 Feb. - ditto	1 Feb. 19 July	14 Jan. 6 Nov.	3 May 19 Dec.		9 July 8 Sept.	15 Dec. 3 July	31 March	23 June 19 Oct.	<i>g</i> Oct. 19 July	27 Aug.	
2 3	18 July	1829 M.	5. 1820 1821	1835 1826 1833	1821 1836	VI. 820. }	1824	1831 1834	- - 1820	1835 1836	1834 1	1	1821 1832 -		<b>).</b>		-	1825 1833	1833	824 829	1825 1832	- 1824,	1832	1834 1833			1816 1833	·	
Date of Warrant of Warrant of Authority.	3. L. 1	Nov. G. N	Sept. 1 Sept. 1 Jan. 1 May	May Nov.	Feb.	cmber 1	y 1821 320 - Aug	21 March 7 Aug.	o - o April	Oct. May	Murch Nov. Feb.	Feb.	April Dec. Nov.		• • •			•		ુન્દ્ર			Sept.		G. M. 1821.				Ē
Date of uther A	Cert. C. C. L. 1836.	Cert. A	a 7300	204	21 4	Sert. A Septen	2 2 2	21	, ditt	8 4 I	1 2 4 4		400						6 D 11 Ju	7 Jan. 27 Mar	NO 8 D 8		17 AJ	4 Dec. 27 June	t. A. G anuary	13 Nov. 24 April	16 July 11 May	24 April 27 Aug.	4 vlv
	- CC	ے ذ	ditto ditto ditto	011	·     ·		5 5 C	 	· · · · · ·		[ ] ]. 	!	111					•							Cer 13 J	0. C,		•	]
Number of Acres.	Waterlot 11,550 sy. Jl.	200 пс.	200 200	200 200 200	200	100	200 200	300 300	200 200 200	500 500	500 500	200	5 0 0 5 0 0 5 0 0			-	5	200 200	200 200	200 200	200	200	400 200	100	100		200	200 200	200
Ē	•	• •	<b>4 9 9</b>	<b>4 1 1</b>	+ 1	1	• • •	<b>* *</b>				1	<b>1 1 1</b>		ST.		•		• ,•	1 1	1 1	1 1		1 •	'	• • •			1
-continued. Nature of Claim.	salc -	ਾ ਹੋ 'ਚ		. E J. E artificer	ы,	<u>e</u>			গ্ন ন			U. E.	संसंसं		•		•	ਸ਼ ਸ਼ਿਸ਼ ਸ਼	संस	ย่ย	៉ា ហ័ល់		1207	s aman -	1		ler regs. 04.	1 1	
Ĩ	C. L. sule	S. U. L. Militia	ditto ditto ditto	S. U. D. U. Dis. a	D. U. E.	Militia	ditto D. C.	S. U. D. U.			. – –	D.						л. . п.	р <u>р</u>	ם בי	<b>5</b> 5	8. U. ]		o. v. E. Dis. seaman	Militia	D. U. E. D. U. E.	July 1804 S. U. E.	1 11 1 1 11 1 1 11 1	5
mada	E .		1 4 1	1 1 1	1 1	<b>i</b>	<b>8 1 1</b>	1 1	 c	- llguo		nmer	n s - ridge		•					· · ·		t. 1		· ·			<u>י הי</u>	່ ຈຸດ	2
-Descriptions for Grants of Land, Upper Canada- County. Township. Grantee.	George Durand	Thomas Flagher	Aquila M. Walsh John Clark - James Haward	Jeremiah Kettle Sarah Baker - Asa Bell Huff -	Mercy Bolton - Canada Company	Andrew Wilson	Faul Dustin, jun. Jesse Coll - Sarah Peterson	Samuel Peterson Lucy Scott -	Elizabeth Peterson Hannah Judd -	Clarissa Bellinger - Mary C. Goodenough Nancy Elliott	Allan Grant - David Palmer -	Hannah Swackhammer	Thomas Davis, jun Archibald Peebles - Robert Breackenridge					Rachael Hartle Elizabeth Freats Andrew Sipes, jun,	Sally Knight - George Johnson	John Galleway Abraham Nelles	Kobert Robbins James Swats -	Lemuel C. Teeple Stephen Land - Annelone Council	Benjamin Crumb	John MrLeay .	Jacob Hoffman	Nancy Weegar Gracy Walt	Benjamin Bowbeer Robert Johnston	Mark Sims - Mark Sims - John Crafford -	- namora -
ptions for Grants Township.	nucd. Samia - • (continucd)	Sombra								1			Warwick -															- <b>F</b>	,
3Descri District and County.	WESTERNcontinued Kentcontinued Samia - (continued)																	269.								<b>P. 4</b>			

- Pat.fee and survey paid. - Pat. fee and survey paid. J. W. Macauley, Surv. General. . ÷ I S 38 April June July April  $(1,1) \in I \setminus L$ 258 283. 20 28 8 10 30 11 1.1 1.8 sett. duty and fees sett. duty and fees 1.6 1.1 - ditto ditto ditto ditto ditto - located by Col. Talbot. - ditto - -1833 1825 I 27 Aug. 24 April - ditto 7 Feb. 3 Nov. . - 27 Aug. 1833 2 - 24 April - 2 ditto - - - - - - - -1836 1836. O. C., 14 Sept. 1825 Cert. C. C. L. 18 June J 26 March 4 Feb. | | • 1 lots) acr. 200 200 200 100 127 C4 -44 1 1 1 4 9 llegs. 31 Jan. 1834 . regs., 1.1 . . - - Settler July 1804. C. L. sale S. U. E. S. U. E. D. U. E. D. U. E. • • 1.1 ı. William Moorhouse John Shipley, jun. Mark Sims -John Crafford -Phæbe Crafford Elizabeth Curtis John Langford William Emery Surveyor-General's Office, Toronto, 27th December 1836, Town of Chatham. Zone

115

**CARGE** 

116	OR	DERS IN COUN	NCIL RELA	TING TO	THE				SALE	OF LAN	DS IN	N UPPE	ER CAP	NADA.			
	utsive. Whether Jrown, Clergy, or Indian.	Indian. Indian. Crown.	Indian. Crown. Indian,	Indian.	Crown. Crown. Crown. Crown. Crown. Crown. Crown.	Lown. Indian.	Indian. Crown. Crown. Crown.	Crown. Crown.	Indian. Crown. Indian.	Indian. Crown <b>.</b>	Crown.				- Crown. Indian. Indian.	- Indian.	- Indian. - Indian. (soutinued)
	gust 1830 mcl Amount Counsideration Noncy puid.	£. 5. d. 10 5 - 13 11 - 10 - 10	105 12	572 10	21         221         105         105         105         105         105         105         105         105         105         105         105         105         105         105         105         105         105         105         105         105         105         105         105         105         105         105         105         105         105         105         105         105         105         105         105         105         105         105         105         105         105         105         105         105         105         105         105         105         105         105         105         10	15 15 15		3 15 1		ng 101 4 - 36. 7 17 10 -		- 3 18 9	40 - 75 -	228 -	1 1 1 1 1 1 1 1 1 1 1 1 1 1 1 1 1 1 1	10 10	1 1
	<ul> <li>1st (lay of August 1830 inclusive.</li> <li>DATE Amount Winder to Council Council Unice Crown, Under which Puid.</li> </ul>	1830 : December 7	11 1	. 1				1 1	- Certificate, Lewis Burwell, D. P. S.	rago. Fracti Indian / June 18,		11		11		1	11
•	April and the DATE of Issue of Certificate.	April 13 	May 22	, o 	g	61	<u>9</u> · · · · ·	1 1 1 1	 25 2	ب م	r I		I I	333	1111	1	
VN N	s 1st day of Ap DATE of Payment Consideration Money in full	April 13 - 18 - 18 - 18 - 19	May 4	ງ ອີ	unununununununununununununununununun	ດ.		1 I	13	<u>∞</u> ।	1	1 8 1 1	• ·	33		1   	
CROWN LANDS, UPPE	s LANDS, between the IN WHOSE NAME ISUED,	George A. Clarke - A original sale to Miles Shaw) Arunagh Huntingdon - Hiram Norton, esq	Israel Fogel	<b>.</b>	James Beatty James Beatty	David Smith Ross - Salmon Miner	Rephen Fant Stephen Fant Hugh M'Collum William Wade Aaron Walsh Benjamin Clark	George Strange Boulton George Strange Boulton	Henry Hunsberger - Alexander M'Lean - George Deverell (original sale to Thomas	B. Smith.) Joseph Grobb (original sale to Abraham Grobb.)	William Emery	Henry James Castle - John Powell -	George Monvoe John Groves	Charles Askin William Johnson Kerr •	Thomas Graham Joseph Pillsworth Alexander Dixon George Guraett	Anthony B. Hawke -	James Winniett, esq George Walton
. 1	COMMISSIONER FOR CROW COUNTY,	Wentworth	Haldimand   Northumberland -   Wentworth		Essex	Simcoe	Haldimand	Northumberland - Northumberland -	Haldimand Stormont Wentworth	Haldimand •	Kent	Simcoe - York, 2d Riding -	York, 2d Riding York 2d Riding	Essex Went	Simcoe Ventworth York, 2d Riding - York, 3d Riding -	York,	Wentworth York, 2d Riding -
OF THE	Office of the TOWN, or TOWNSHIP,	Brantford Brantford Town of Prescott	Cayuga Town of Peterboro' Brantfard	•	Town of Sandwich Town of Sandwich Gore of Torento Cayuga Harvey Harvey Harvey Mottawasaga -	Barrie	Cayuga Cornwall Cornwall Cornwall	Cobourg	Cayuga Corawall Brantford		- Chatham	- Collingwood - Port Credit -		- Town of Sandwich Brantford	Barrie - Barrie - Brantford	Port Credit	Brantford - Port Credit
No.4.—RETURN	issued from the Con. Acres.	reet	6 128 street and ' 3 2 188	4 / 5 33 3 458 4 58	Ord-street           9         200           9         128           10         175           17         182           17         76           11         200           11         200	941 -	t	Dundas-street	,0 <b>,</b> 4	- 6 1263	nes	Port-street	to-street	- 7	lop-street - ington-street - foronto-street -	Port-	East side Bay-
<b>Z</b>	the CERTIFICATES	10, N. Wellington-str 3, Town, N. side Dalh 10, Water lot in front	16 - 1, N. Sherbrooke F. Georges-struct. Part of 24, 25, 08.	art of 28.	E 23,	20, on Dunlop-street	8, S. Talbot-road - 26, N. Fifth-street 24, S. Fourth-street 24, N. of Third-street 26 and 27 N. Boultor 8 and 9 S. Dundas st	1834. 18 and E. § 17 S. D. 1834. 34 and W. § 35 N. Bo	1834. 11	4	29, on M'Gregor s Ci 52, on River Thame	side	5 Е	E. 4 3 N. D. Town, 26, East Bedfo - N. part of the firm known as the	Town Town		Part 28, 29, 30 Town, 1 & 2 street.
· ·	SNT, showing No. of Certificate.	414 41 <i>5</i> 41 <i>5</i>	-417 418 419	420	421 422 423 424 425 425 427 7	430	432 433 434 435 436 10 Council,	34	l, 3 July 430 440 441		6 443 n. 444 6 444			10 448 14 449 16 450 10 450	<b>.</b>		10.000 10.000 10.000 10.000 10.000 10.000 10.000 10.000 10.000 10.000 10.000 10.000 10.000 10.000 10.000 10.000 10.000 10.000 10.000 10.000 10.000 10.000 10.000 10.000 10.000 10.000 10.000 10.000 10.000 10.000 10.000 10.000 10.000 10.000 10.000 10.000 10.000 10.000 10.000 10.000 10.000 10.000 10.000 10.000 10.000 10.000 10.000 10.000 10.000 10.000 10.000 10.000 10.000 10.000 10.000 10.000 10.000 10.000 10.000 10.000 10.000 10.000 10.000 10.000 10.000 10.000 10.000 10.000 10.000 10.000 10.000 10.000 10.000 10.000 10.000 10.000 10.000 10.000 10.000 10.000 10.000 10.000 10.000 10.000 10.000 10.000 10.000 10.000 10.000 10.000 10.000 10.000 10.000 10.000 10.000 10.000 10.000 10.000 10.000 10.000 10.000 10.000 10.000 10.000 10.000 10.000 10.000 10.000 10.000 10.000 10.000 10.000 10.000 10.000 10.000 10.000 10.000 10.000 10.000 10.000 10.000 10.000 10.000 10.000 10.000 10.000 10.000 10.000 10.000 10.000 10.000 10.000 10.000 10.000 10.000 10.000 10.000 10.000 10.000 10.000 10.000 10.000 10.000 10.000 10.000 10.000 10.000 10.000 10.000 10.000 10.000 10.000 10.000 10.000 10.000 10.000 10.000 10.000 10.000 10.000 10.000 10.000 10.000 10.000 10.000 10.000 10.000 10.000 10.000 10.000 10.000 10.000 10.000 10.000 10.000 10.000 10.000 10.000 10.000 10.000 10.000 10.000 10.000 10.000 10.000 10.000 10.000 10.000 10.000 10.000 10.000 10.000 10.000 10.000 10.000 10.000 10.000 10.000 10.000 10.000 10.000 10.000 10.000 10.000 10.000 10.000 10.000 10.000 10.000 10.000 10.000 10.000 10.000 10.000 10.000 10.000 10.000 10.000 10.000 10.000 10.000 10.000 10.000 10.000 10.000 10.000 10.000 10.000 10.000 10.000 10.000 10.000 10.000 10.000 10.000 10.000 10.000 10.000 10.000 10.000 10.000 10.000 10.000 10.000 10.000 10.000 10.000 10.000 10.000 10.000 10.000 10.000 10.000 10.000 10.000 10.000
•	STATEMENT,	22 May 1834 18 April 1836 Public auction. 19 April 1836	Public auction. 20 June 1834 27 Feb. 1823 2 Sept. 1835	.G.May 1836 Public auction.	30 August 1834           30 August 1834           30 August 1834           31 Jan.           31 Jan.           31 Jan.           21 Jan.           20 March           1833           26 March           26 March           26 March           26 March           26 March           27 June           28 June	Public auction.	5 5 Sept. 1835 5 5 Sept. 1833 9 7 7 1833 1836 10 June 1836 10 June 1836 Per Order 1		Order in Counci 9 June 1834 23 April 1833 18 Feb 1836	Public auction 20 June 1834	18 June 1836 Public auction. O 18 June 1836	Public auction. 17 June 1834 20 June 1836	Public auction. 20 June 1836 Public auction.	13 Sept. 1830 3 Sept. 1834 23 June 1836 Six nations,	Counci 1 June 1833 1 Oct. 1833 23 June 1836 Public auction	23 June 1030 Public auction. 23 June 1836	Public auction 2 Oct. 1835 27 June 1836 Public auction.
-1 -																	

No.4.-RETURN OF THE COMMISSIONER OF CROWN LANDS, UPPER CANADA.

SALE OF LANDS IN UPPER CANADA.

			_												-
Whether Urown, Clergy of Indiau,	Crown. Indian	Crown.	Crown.	Clergy.	Clergy.	Clergy. Clergy. Clergy.	Clergy. Clergy.	Glorgy.	Clergy.	Clergy. Clergy.	Clergy.	Clergy.	Clergy.	Clergy.	Clergy.
Amount of Consideration Noney paid.	<i>L</i> . <i>s</i> , <i>d</i> . 75 14 10 -	12 15 -	25	75	45 115 6 3	2 20 1	89 7 6 125	50 1	50	37 IO 101 I 101 I	1 1 0	100 -	100	250	100
DATF. of Order in Council under which Cerlificate Issued.	1830: December 30	l š	Fahruaru A		 		11	I	I	11	I I	ı 1	1	1	1
DATE of Issue of Certificate.	1836 : June 27	ı İ	July 1 Amil of		May 4 23	Juno 7	8 <u>0</u>	- 17	1	July 1	- 18	20	1	1 5	1
DATE of Payment of Consideration Money in Full.	1836: June 27		July 1 .	07 07	May 4	June	∞ <u>°</u>	- 17	21		18	20	1	33	68
IN WIIOSE NAME ISSUED.	John Healy (original sale to John Falvey.) John King -	George A. Barber, (original sale to Benja- min Thorne.)	au -	- uosu	James Gillard Nuthan B. Straw		Benjamin Rogers - John Green	Duncan M'Ewan -	William Blain -	• •	Nathan W. Tripp -	Arthur J. Kingston -	Arthur J. Kingston -	John MrKay	Adam Easton
COUNTY.	York, 2d Riding - York, 2d Riding -	Sincoe	Kent	Carleton	Oxford Durham	Simcoe Simcae	York, 3d Riding - Leeds	Lanark -	York, 2d Riding -	Simcoe York, 3d Riding -	Northumberland -	Kent	Kent	York, 4th Riding -	Hastings
TOWN, TOWN, or TOWNSHIP.	Gore of Toronto Port Credit	Barric	Moore	Bichmond -	Norwich	East Gwillimbury North Gwillimbury Whitby	Whitby Elizabethtown -	Beekwith	Toronto	Innisfil Markham	Hamilton	Warwick	Warwick	Whitchurch -	Thurlow
Acres.	100 Ireet -	1	100	100	100 102 <del>4</del>	100	110	100	20	100 94	~	200	300	300	300
Con.	8 N. Da			00 	∞ ~	. 0 <del>4</del> 9	13F 10	10	••••	10	-	3	a	C4	<u>~~</u>
No. 4.—Certificates issued from the Office of the Commissioner IOT CLOWIL LAINUS—Commissioner OF CLOWI, No. of LOT. Com, Acres. or CONN, Conficate. TOWNSHIP.	W. $\frac{1}{2}$ 4 • • $\frac{8}{2}$ 100 Town, 3, East side Bay-street •	10, on Dunlop street	21, front Concession	E. J 24 W. J 20	N 3 23 Part 2, S. road	E. § 15	S. p ¹ 15	N. W. <u>1</u> 21 .	317 Credit Reserve, 2 - 4 May 1836.	N. § 16	a, S. E. angle	8 S. Road -	6 S. Road -	24	30
-Certificate No. of Certificate,	458	460	461	307 308	309 310	311 312 313	314 315	316	317 1, 4 May 18	318 319	320	321	322	333	334
No. 4 DATE OF SALE.	5 Oct. 1830 27 June 1836	rubuc auction. 17 March 1835		31 May 1833 16 June 1834	9 Nov. 1831 27 March 1832	3 Feb. 1829 18 April 1829 8 April 1830		17 June 1836 Public auction.	21 June 1836   Order in Council,	11 June 1829 27 Aug. 1833	Š	26 July 1833	26 July 1833	23 July 1836 Public auction.	i9'April 1832'

ORDERS IN COUNCIL RELATING TO THE

1.1.1.1.1.1.1.1.

With reference to the foregoing return, I beg to remark that the purchaser of lands from the Crown became entitled to his patent (without fees) upon the payment of the purchase-money in full, the certificate of the commissioner for Crown lands to that effect being (pursuant to an Order in Council of the 7th December 1830) sufficient authority for the issuing of the same, no settlement duty being required, except upon the purchase of town lots, when the erection of a stone, brick or frame house of not less than 18 by 24 feet was required; this settlement duty has been performed in every case contained in the foregoing return where the purchase was from the Crown; that is to say, where the town lots were the property of the Crown; but such settlement duty was not required before the issuing of the seven certificates on the town lots in Port Credit, agreeably to the wish of the Indians themselves, through their agents or representatives, Messrs. John and Peter Jones; the commissioner for Crown lands, in the sale of Indian lands, being merely the receiver of the money, and having no authority to propose conditions other than the Indians themselves stipulate.

This return likewise shows the authority by and the manner in which such sales were made; in addition, I beg to add the conditions of payment on Crown lands; viz., onefourth of the purchase-money down, the balance in three equal annual instalments, with interest on each instalment as it becomes due, or until paid; on clergy reserves the tenth is paid down, the balance in nine equal annual instalments, with interest on each instalment as it becomes due, or until paid.

The column "Date of Orders in Council under which certificates issued," has reference to the general Order in Council authorizing the certificate of the commissioner for Crown lands to be received as satisfaction by the Crown officers for the issuing the patents.

No certificate has been issued by this department until the full amount of purchasemoney has been paid in cash, neither bond nor any other security whatever being received as payment by this department; the commissioners by such certificate becoming responsible for the amount thereof to His Majesty's Government, to whom particulars are submitted in the half-yearly accounts furnished by this department. Upon the issue of the certificate, the purchaser becomes entitled to a patent free of expense.

Where lands are sold otherwise than by public auction, the date of the Order in Council authorizing such sale is inserted in the column under date of such sale, (in the year 1836,) on consideration that the certificates issued for sales made that year, previous to the 1st of August, are specially referred to in the address of the Honourable the House of Commons.

I send herewith the instructions (in printed form) from the Right Honourable the Lords Commissioners of His Majesty's Treasury, to the Commissioner for the sale and management of Crown lands in the province of Upper Canada.

Commissioner for Crown Lands Office, J

Toronto, 3 March, 1837.

R. B. Sullivan,

Commissioner for Crown Lands.

INSTRUCTIONS from the Right Honourable the Lords Commissioners of His Majesty's Treasury, to Peter Robinson, esq., Commissioner for the Sale and Management of Crown Lands in the Province of Upper Canada.

WHEREAS His Majesty, by a commission bearing date the 17th day of July 1827, did nominate and appoint you the said Peter Robinson to the office and trust of Commissioner for the sale and management of Crown lands in the province of Upper Canada, and did strictly enjoin you to follow such orders and directions as you might from time to time receive from the Commissioners of His Majesty's Treasury, or from any one of His Ma-jesty's principal Secretaries of State, or from the Governor, or officer administering the government of the province of Upper Canada for the Time being. Now we, the Commissioners of His Majesty's Treasury, do hereby require and enjoin you to govern yourself in the execution of the duties of your said office by the following instructions:-

That you do forthwith repair to Canada, and report your arrival to the Governor, or scer administering the government, and lay before him His Majesty's commission appointing you to the said office, and these our instructions for the guidance of your conduct in the execution of the duties thereof.

That you do immediately upon your arrival enter into security, to the satisfaction of the Governor or officer administering the government, yourself in 5,000 L and two sureties in 2,500L each, that you will diligently and faithfully perform the duties of your said office, and duly account for and pay over all monies which may come to your hands in the execution thereof.

That, as soon as possible after your arrival, you do proceed to ascertain the nature and particulars of all the Crown property within the said province, under the following heads:

Waste lands in those districts of the colony which have not heretofore been surveyed or laid out.

Waste lands in those districts of the colony which have been surveyed and laid out, but no part of which has been granted. (244.)

No. 4. Return of the Commissioner for Crown Lands.

R

No. 4. Return of the Commissioner for Crown Lands. 20

Ungranted lands and Crown reserve in those districts where grants have been made. Lands which have been granted in perpetuity upon payment of quit or other rents.

Lands and reserve which have been granted upon leases for series of years upon reserved rents or otherwise.

That you do make an annual report of the progress you have made in ascertaining these particulars, to us or to the Commissioners of the Treasury for the time being, and also to the Governor, or officer administering the government, of the province of Upper Canada.

That no lands or other Crown reserve arising from lands within the province of Upper Canada be hereafter disposed of or granted, except upon the following conditions:

By actual sale, or in cases of poor settlers by grants, subject to quit-rents in the manner hereafter directed :

That you do from time to time, and at least once in every year, submit to the Governor or officer administering the government, a report of the total quantity of each district of Crown property, within each district, of the reserve, so far as you may then have ascertained the same, together with your opinion of the quality of each description of property which it may be expedient to offer for sale within the then ensuing year, and the upset price per acre at which you would recommend the several descriptions of property to be offered, obtaining previously a certificate from the Surveyor General of Woods and Forests within the province, that the land proposed to be offered by you does not contain any considerable quantity of valuable timber fit for His Majesty's navy, or for any other purposes, it being the intention that no grant of the land upon which such timber may be growing should be made until the timber is clear.

That if the Governor, or officer administering the government should be pleased to sanction the sale of the whole or any part of the land recommended by you to be sold, at the upset price recommended by you, or at any other price which he may name, you will proceed to the sale in the following manner:

You will give notice in the York Gazette, and in such other newspaper as may be circulating in the province, as well as in any other manner that circumstances will admit of, of the time and place appointed for sale of the lands in each district, and of the upset price at which the lots are proposed to be offered; that the lots will be sold to the highest bidder, and if no offer should be made at the upset price, that the lands will be reserved for future sale in a similar manner by auction.

That no lot should contain more than 1,200 estimated acres. You will also state, in the notices of the conditions of the sale, that the purchase-money is to be paid by four instalments, without interest; the first instalment at the time of the sale, and the second, third and fourth instalments at the intervals of a year.

That if the instalments are not regularly paid, the deposit will be forfeited and the land again referred to sale.

In case purchasers of land at any sale, not exceeding 200 acres, being unable to advance the purchase-money by instalments as proposed, you may permit the purchaser to occupy the same upon a quit-rent, equal to five per cent. upon the amount of the purchase money, one year's quit-rent to be paid at the time of sale in advance, and to be paid annually in advance afterwards; upon the failure of regular payment, the lands to be again referred to auction and sold; the quit-rent upon lands so purchased in this manner to be subject to redemption upon payment of 20 years' purchase, and parties to be permitted to redeem the same by any number of instalments, not exceeding four, upon the payment of not less at any one time than five years' amount of quit-rent, the same proportion of the quit-rent to cease. In case, however, the parties should fail regularly to pay the remainder of the quitrent, the same to be deducted from the instalment paid, and the land to be resold by auction whenever the instalment may be absolved by the accruing payment of the remainder of the quit-rents.

That public notice should be given in each district in every year, stating the names of the persons in each district who may be in arrear, either for the instalments of their purchase or for quit-rents, and that if the arrears are not paid up before the commencement of the sales in that district for the following years, that the lands in respect of which the instalments or quit-rents may be due will be the first lot to be exposed to arction at the ensuing sales, and if any surplus of the produce of the sale of each lot should renain, after satisfying the Crown for the sum due, the same will be paid to the original purchasers of the land who made default in payment.

That no land be granted at any other time than at the current sales in each district, except upon application from poor settlers who may not have been in the colony more than six months preceding the last annual sale.

That settlers so circumstanced may be permitted to purchase land, not exceeding 200 acres each, at the price at which it may have been offered at the last annual sale, and not purchased, and may pay for the same, or by quit-rent computed at five per cent. on the sale price, and thenceforth these persons shall be considered as entitled to all the privileges, and be subject to the same obligations as they would have been subject to if they had purchased the land at the last sale.

In cases of settlers who shall be desirous of obtaining grants of land in distinct districts not surveyed, or in districts in which no unredeemable grant shall have been made, you will, under the authority of the Governor, at any time within the period of seven years from the date hereof, grant permission of occupancy to any such settlers for lots of land, not exceeding

exceeding 200 acres, upon condition that they shall pay a quit-rent for the same, equal to five per cent. upon the estimated value of the land at the time such occupancy shall be granted, and the persons to whom claim or occupation may be made shall have liberty to redeem such quit-rent at any time before the expiration of the seven years, upon the payment of 20 years' purchase of the amount, and at any time after the termination of the seven years upon the payment of any arrears of quit-rent which may be then due, and 20 years purchase of the annual amount of the rent.

That no patent shall be granted until the whole of the purchase-money shall have been paid; nor any transfer of the property made, except in case of death, until the whole of the arrears of the instalments or quit-rent shall have been paid.

That the purchase-money for all lands, as well as the quit-rents, shall be paid to you or to such persons as you may appoint, at the times and places to be named in the condition of the sale.

You will give public notice that you have received instructions to apply to all persons holding lands from the Crown in perpetuity, upon the payment of quit-rents, as well as to all persons holding lands upon lease for term of years for payment of the rents which may be due from them respectively, to commence from the 1st of January 1827; and you will, at any time within seven years from the date hereof, sell to the proprietor, at 20 years' purchase, any lands held in free and common socage, (but to no other person whatever,) any quit-rent which may be payable by them respectively, provided that all arrears up to the end of the year preceding the time of purchase be previously paid.

end of the year preceding the time of purchase be previously paid. If these quit-rents are not purchased by the proprietor within the period of seven years from the date hereof, further instructions will be given in regard to the sale by public auction, or otherwise, as may then be deemed expedient.

With respect to the lands upon lease for terms of years, you are desired on no account to sell the same by public auction if the rent is not more than two years in arrear, until the termination of the lease; but if the rent is more than two years in arrear, and if according to the terms of the lease the same is void in consequence of the nonpayment of the rent, you are at liberty to submit to the Governor, or officer administering the government, that any such lots should be sold. If, however, previously to the sale the rent is paid up, you will withdraw the same from the sale, and you will at any time sell to the lessee of such lands as may be held under lease, at such price as the Governor, or officer administering the government, may upon your recommendation approve of, the land so held, all arrears of rent being in every case paid up to the end of the year preceding the sale, but in no case at less than 20 years' purchase of the rent.

You will on the 1st January and 1st July in every year render a complete account of all your sales within the preceding half year to the auditor of provincial accounts, specifying the conditions upon which each lot is sold, and you will at the same period render a complete cash account of the money received and expended by you within the same period, carrying forward to each account any balance which may remain in your hands at the date of the preceding account. And you will on the 1st January, 1st April, 1st July, and 1st October, in each year, pay over to the receiver-general of the province any sum which may on those days respectively be in your hands over and above the sum of 500L, which you are permitted to retain for future contingent expences.

You will not charge the salary and remuneration to which you are entitled under your commission in your accounts, but you will receive the same annually by warrant of the Governor out of the treasure which you may have paid into the hands of the receiver of the province in the preceding year.

You are authorized to incur and defray such contingent expences for authorities, clerks, treasurer, and receiver of rents, office rent, &c., as you may find absolutely necessary, and as the Governor, or officer administering the government, may sanction and approve; provided, however, that the whole of such contingent expenses shall not exceed onesixth part of the money to be received by you under His Majesty's commission and these our instructions.

That you do transmit to us, or to the Commissioners of the Treasury for the time being, copies of the half-yearly accounts which you may render to the auditor of provincial accounts in Canada, and that the same be transmitted by the first direct conveyance which may offer, after the periods they are respectively rendered.

That in the execution of the duties of the said office you do be all such orders and directions as you may from time to time receive from us, or the Commissioners of the Treasury for the time being, or from any one of His Majesty's principal Secretaries of State, or from the Governor, or officer administering the government.

Whitehall, Treasury Chambers, the 18th day of July, 1827.

-MacNaghten, (signed) J. Leveson Go Eliot.

Instructions to Peter Robinson, Esq., Commissioner for the Sale and Management of Crown Lands in the Province of Upper Canada. No. 4. Return of the Commissioner for Crown Lands.