Technical and Bibliographic Notes / Notes techniques et bibliographiques

Canadiana.org has attempted to obtain the best copy available for scanning. Features of this copy which may be bibliographically unique, which may alter any of the images in the reproduction, or which may significantly change the usual method of scanning are checked below.

Canadiana.org a numérisé le meilleur exemplaire qu'il lui a été possible de se procurer. Les détails de cet exemplaire qui sont peut-être uniques du point de vue bibliographique, qui peuvent modifier une image reproduite, ou qui peuvent exiger une modification dans la méthode normale de numérisation sont indiqués ci-dessous.

Coloured covers / Couverture de couleur	Coloured pages / Pages de couleur
Covers damaged / Couverture endommagée	Pages damaged / Pages endommagées
Covers restored and/or laminated / Couverture restaurée et/ou pelliculée	Pages restored and/or laminated / Pages restaurées et/ou pelliculées
Cover title missing / Le titre de couverture manque	Pages discoloured, stained or foxed/ Pages décolorées, tachetées ou piquées
Coloured maps /	Pages detached / Pages détachées
Cartes géographiques en couleur	Showthrough / Transparence
Coloured ink (i.e. other than blue or black) / Encre de couleur (i.e. autre que bleue ou noire)	Quality of print varies / Qualité inégale de l'impression
Coloured plates and/or illustrations / Planches et/ou illustrations en couleur	
Bound with other material / Relié avec d'autres documents	Includes supplementary materials / Comprend du matériel supplémentaire
Only edition available / Seule édition disponible	Blank leaves added during restorations may appear within the text. Whenever possible, these have been omitted from scanning / II se peut que
Tight binding may cause shadows or distortion along interior margin / La reliure serrée peut causer de l'ombre ou de la distorsion le long de la marge intérieure.	certaines pages blanches ajoutées lors d'une restauration apparaissent dans le texte, mais, lorsque cela était possible, ces pages n'ont pas été numérisées.
Additional comments / . Commentaires supplémentaires:	



Vol. I.

TORONTO, ONT., APRIL 17, 1897.

No. 14.

Codes—Moreing and Neal's, Clough's. Cable address—" Dell," Toronto. W. H. BLEASDELL & CO.

brokerage, Treasury Stock, Incorporation.

CORRESPONDENCE INVITED.

CONGE STREET. - TORONTO. ONT. Official Brokers for the "HANSARD" Co.

CAMPBELL, CURRIE & CO.

Mining Brokers.

MINES and MINING STOCKS Bought and Sold on Commission.

AGENTS for TREASURY STOCK Office, 52 YONGE ST., Toronto.

ASSAY AND ANALYTICAL LABORATORY

130 KING ST. WEST, TORONTO,

Careful Analyses of Ores. Special rates to Mining Companies Companies. Mineral Locations and Manufacture.

Thos. Heys & Sons, Analytical & Consulting Chemists.

WM. HAMILTON MERRITT, F.G.S.

Associate Royal School of Mines, etc.

Mining Engineer

Report on Mines and Mineral Properties.

15 Toronto St., TORONTO ONT.

GOLD MINES AND STOCKS

WILLIAM C. FOX

Adelaide Street East, - TORONTO.

M. P. HATCH & CO.

Dealers, Promoters and Brokers in British Columbia Gold Mining

Properties.
& Co., Co. Solicited. References: R. G. Dun References: R. U. L. Bank, Russell, References: R. U. L. Bank, Russell Real Estate Exchange Building, Buffalo, N.Y.

THE IBEX OF SLOCAN

A SHIPPING MINE.

Send for Booklet, giving Prospectus, Maps Views, Smelter Returns.

JAMES LAUT

Financial Agent Ibex Mining and Development Company of Slocan

47 Canada Life Building, - TORONTO.

SAWYER, MURPHEY & CO.

CANADA LIFE BUILDING,

TORONTO, ONTARIO,

HANDLE ONLY.....

"The Standard" Stocks of the **British Columbia** and Ontario Mining Districts.

AGENTS ALSO FOR

The Eastern Mining Syndicate,

WHOSE

List of Directors and Properties Acquired

Can be obtained on application to

E. L. SAWYER, Manager,

Canada Life Building,

TORONTO.

E. STRACHAN COX, STOCK BROKER

MINING SHARE DEALER.

Nos. 7 and 9 Toronto Street. 'Phone 1639. Cable—"Revelyn."

J. W. EVANS

Mining Engineer and Assayer.

Mining C'aims Reported On. Assays and Analyses Made.

Laboratory, Cochrane Block, SUDBURY, ONTARIO.

Cable Address, "AHN" (all codes)

ROBT. H. AHN & CO. MINING BROKERS, Etc.

OFFICES:

75 Canada Life Building, Toronto and 411 Board of Trade Building, Montreal.

Refer to page 18.

R. J. FLEMING & CO.

OFFICIAL BROKERS FOR THE

GOLD and SILVER MINES

DEVELOPING COMPANY, LTD.

10 VICTORIA STREET, - - TORONTO.

Cable Address "AHN."

'Phone 2126.

J. W. CHEESEWORTH, Mining Broker

Promoter of Syndicates and Companies.

Properties Bought and Sold. Correspondence Solicited.

Canada Life Building, TORONTO.

Cable Address "Coulthard."

OULTHARD & CO. 28 VICTORIA ST., TORONTO

ROSSLAND, B.C., AND REPRESENTED AT SPOKANE

STANDARD STOCKS OF

British Columbia and Ontario ...Mining Claims for Sale

THOS. DAVIES & CO.

BROKERS AND FINANCIAL AGENTS

Buy and Sell on Commission Stocks, Bonds, Mining Shares, Real Estate

INSURANCE EFFECTED. Toronto Street,

REFERENCES:
R. L. Coady, Esq., City Treasurer,
W. S. Lee, Esq., Mgr. Western C. L. & S. Co.,
J. W. Boord, Esq., M.P.,
Claude Bishop, Mgr. Consolidated Trusts Co.;

Toronto.

PRICE, 10 CENTS.

Cable Address, "McPHILLIPS."

FRANK McPHILLIPS. MINING BROKER

Dealer in Mining Properties and Stocks Titles Investigated. Charters Obtained.

1 Toronto Street.

TORONTO.

Member N.Y. Mining Exchange.

J. BURLEY SMITH

CIVIL and MINING ENGINEER

30 Years Experience.

Glenalmond, Buckingham, Que.

Undertakes the Prospecting of Mines, and Mineral Lands.

C. H. SMITH & CO.

Stock Brokers

216 and 217 Carter Building,

7 Water Street. BOSTON, MASS.

'PHONE 2938.

SLOAN & SWALLOW

MINING BROKERS

AND REAL ESTATE AGENTS.

2 Victoria Street.

TORONTO.

MILTON L. HERSEY, B.Sc.

Consulting Chemist of the Canadian Pacific Ry.

ASSAYS and Analyses of Orcs, Minerals, Bullion, Coal, Waters, Paints, etc.

Results telegraphed at night rates on written request.

Samples by mail, 1c. per 4 oz.; limit, 24 oz. Instruction to business-men and others in Assaying and Testing Minerals.

16 ST. SACRAMENT ST., MONTREAL.

Cable Address "HAKING."

HENRY A. KING & CO., MINING BROKERS

12 King St. E., - Toronto

TELEPHONE 2031.

J. T. DONALD

ASSAYER and

MINING GEOLOGIST

156 St. James Street.

Analyses and Assays of Ores, Fuels, Furnace Products, Waters, etc. Mines and Mining Properties Examined and Valued.

J. ENOCH THOMPSON, J.P.K.C.R.

Mining and Syndicate Broker

.....ASSAYS MADE

49 King Street West, Toronto

F. H. THOMPSON & CO.

MINING AND INVESTMENT BROKERS

34 Toronto Street, - TORONTO

British Columbia, Ontario and Cripple Creek Mines, Mining Stocks and Mining Locations. CORRESPONDENCE SOLICITED.

WYATT & CO. Mining Brokers,

(Members Toronto Stock Exchange

MINING SHARES BOUGHT AND SOLD

46 King Street West, TORONTO

R S. WRIGHT & CO.

Mining Properties and Stocks

BOUGHT AND SOLD.

99 Bay Street, Toronto

R. P. FRASER,


MINING BROKER

Dealer in Mines and Minerals. Expert at Diamond Drill Work.

P. O. Box 278, - New Glasgow, Nova Scotia

PAST THAT RISKY EXPERIMENTAL PROSPECT STAGE.

The IBEX OF SLOCAN A SHIPPER,




APPLY TO

JAMES LAUT,

Financial Agent Ibex Mining and Developing Co.

47 Canada Life Building, **TORONTO**

Or to W. H. BLEASDELL & CO.. 50 Yonge St., Toronto.







SHARES \$30 per 100.

AUTHORIZED CAPITAL \$300,000.

Price will be advanced to \$40 per 100 on May ¹⁰ 1897.





PROVINCE OF ONTARIO

The Province of Ontario has a mineral bearing belt 1,000 miles long, by 100 miles wide, north of the Great Lakes from Ottawa river to Lake of the Woods, more easily reached by lake or railway than any other mineral district of the continent.

NICKEL SILVER ACTINOLITE

cks

oti**a**.

L

0r

GOLD IRON MICA COPPER APATITE PLUMBAGO

Exploration has shown the Gold districts of the Province to be extensive and rich, and new finds are constantly being made. In the Western fields the ore is mainly free milling, and wood, water, and labor in abundance provide the requisites for economic working. The yield of gold for the year ending October 31, 1895, was \$50,281, and in the period from November 1, 1895, to September 20, 1896, it reached \$142,605.

Crown lands are sold at \$1.50 to \$3 per acre, or leased at 60 cents to \$1 per acre for the first year, and 15 to 25 cents for subsequent years.

The fifth report of the Bureau of Mines contains a geological description and map of the new gold fields of the Rainy Lake and Seine river districts—free on application.

For further information address

HON. J. M. GIBSON,

Commissioner of Crown Lands.

ARCHIBALD BLUE,

Director Bureau of Mines, Toronto, Ont.

Northey Mnfg. Co. Ltd.





FOR MINING.

SINKING **PUMPS**

. . A SPECIALTY.

TORONTO.

MINING PROPERTIES FOR SALE.

Advertisements under this heading cost Two Cents per word.

GOLD,

A SNAP—Gold property for sale. \$1,500 cash. strong well mineralized veins panning gold; two and six feet wide, running directly through the property. In the Rainy River District, near the proposed Rainy River Railway. Apply to Box No. 32, MINER Office.

WE have several good Gold Mining Properties and a number of Prospects for sale at reasonable prices. We are the largest holders of gold mining locations in Canada. For reports, prices and particulars apply to Mines Contract Co, Office 75, Canada Life Building, Toronto.

TWO Gold Locations on Witch Bay, Lake of the Woods. Owners will sell either the whole or half interest. For report and price apply to Box 21, Canadian Miner Office.

GOOD Gold Mining Location for sale near the Scramble Mines. Good report. Only a few miles from Rat Portage. For price, etc., apply to Box 12, Canadian Miner Office.

SILVER.

SILVER Mining Location, 300 acres, on the Pic River, North Ontario, Will sell either whole or part interest. Apply Box 4, Canadian Miner Office.

NICKEL.

SEVERAL First-class Nickel Properties for sale, situated in the following Townships: two in Waters, four in Graham, and one in Dennison, all near the C.P.R. in the Sudbury District. For particulars apply Box 2, Canadian Miner Office.

DEVELOPED Nickel Mine for sale A DEVELOPED Nickel Band in the Township of Nairn, with first-For terms, etc., apply Box 19, Canadian Miner Office.

MICA.

FIRST-Class White Mica Property, 200 Ca of Peterboro', for sale. This is a rare opportunity. Price moderate. Apply Box 7, Canadian Miner Office.

WHITE Mica Property for sale in the Township of Hungerford, Ontario, adjoining Sheffield Station on the C.P.R. with good report. For particulars apply Box 3, Canadian Miner Office.

IRON.

A 1 IRON Location, 160 acres, for sale, near railway N.E. Ontario. Price reasonable. Apply Box 32, Canadian

PROPERTIES FOR SALE.

CALGARY -Lots 31, 32, 33 and 34, Block 90, Section 16, on Grenfell nue. Thriving town of 3,876 popu-Avenue. Thriving town of 5,000 population. Each lot measures 25 feet front-to a lane 20 feet age by 100 feet deep, to a lane 20 feet wide. Free from encumbrance. No back taxes. This is a most desirable town property ; and a snap. $-\Lambda pp^{\dagger}y$ Box 10, Canadian Miner Office.

SITUATIONS WANTED.

Advertisements under this heading cost Two Cents per word.

PRAUGHTSMAN—Experienced graduate of Technical School desires situation. Address S., Box 332, Port Hope, Out.

TWO practical miners open for engagement. Would prefer Lake of the Woods District. For particulars regarding salary, etc., apply Box 27, MINER

MISCELLANEOUS.

PARTIES having Gold, Silver, Nickel. Copper, Iron, Mica or any other mining properties to dispose of should forward particulars at once to the Mines Contract Company, 75 Canada Life Building, Toronto,

JOHN GALT, C.E. & M.E.

(Member Can. Soc. C.E.),

Consulting Mining Engineer Office: Canada Life Building, - TORONTO

Examinations made on Mining Properties, Supervision of Mining and Milling

Seine River Cold Fields Manitou Gold Fields Rainy Lake Gold Fields

For all information address

WALTER J. KEATING SOLICITOR, ETC.

FORT FRANCES, - ONTARIO.

A wide connection with the most reliable prospectors and mining experts in the above Gold Fields. The purchasing of or obtaining options on gold properties a specialty. Several fine properties on hand for sale or to be bonded.

In replying to advertisements in this paper, mention The Canadian



Mining Laws of Ontario.

ANY person may explore Crown Lands for minerals.

Mining lands may be taken up as surveyed locations or staked claims.

Locations range from 40 to 320 acres.

Claims range from 10 to 20 acres on vein or lode.

Locations may be acquired in fee or under leasehold.

Price of locations north of French River, \$2 to \$3 per acre, and south of it, \$2 to \$1.50, according to distance from railway.

Rent of locations first year 60c. to \$1 per acre, and subsequent years 15c. to 25c.

Rent of claims, \$1 per acre each year. Claims must be worked continuously.

Royalty on ores specified in the Act, 2 per cent. of value at pit's mouth less cost of labor and explosives.

Royalty not charged until seven years from date of patent or lease, nor (as provided in s. 4 (3) of the Mines' Act, 1892), until fifteen years in the case of an original discovery of ore or mineral.

Original discoverer of ore or mineral on claim entitled to stake out a second claim. Crown Lands sold under provisions of mining laws in force prior to 4th May,

1891, exempt from royalty. Copies of the Mines Act, 1892, Amendment Act, 1894, may be had on applica-

ARCHIBALD BLUE,

Director Bureau of Mines.

Toronto, May, 25th, 1894.

tion to

E. S. TOPPING,

Trail and Deer Park Lots.

Mines for Sale. Choice Stocks Handled. Ex amines and Reports on Mines.

TRAIL, B.C.

T. R. DEACON, C.E., O.L.S.,

CIVIL AND MINING ENGINEER.

ONTARIO LAND SURVEYOR.

Mines and Mineral Lands Reported on. RAT PORTAGE,

THE RAT PORTAGE HARDWARE (0.)

GENERAL HARDWARE Prospectors' and Miners' Supplies

MAIN STREET ONTARIO

GOLD HUNTERS

and Mining Companies

and Mining Companies

When needing supplies of Fresh or Cured Meats, Potatoes and other we make a Butter, Eggs, Lard, etc., specialty of catering for this class of trades having stores in Winnipeg and complete tions at country points, enables warket all orders promptly and at lowest market all orders promptly and at lowest prices. Your trade solicited.

A. GIBSON & CO. Corner Second and Matheson Streets

RAT PORTAGE, ONTARIO

PROMOTERS' STOCK

Mining Syndicate almost complete, a sor price A few shares for sale at ground floor price. R. S. WRIGHT & CO., 99 Bay St.

WILLIAM J. MORAN Solicitor, Barrister,

Scouil Block, RAT PORTAGE. Funds to Invest in Partially Developed Mining Properties.

MONEY TO LOAN.

PALMER HOUSE,

Corner KING and YORK STREETS, YORK STREE 13, DAY, Rates, . . . \$2.00 per DAY,

KENSINGTON (opposite)

EUROPEAN PLAN. Room.
50c. to \$1.00 per Day per Room. EUROPEAN PLAN.

J. C. PALMER, Proprietor

In replying to advertisements in conadian in replying to advertisements this paper, mention The Canadian Miner. ONT. Miner.

 $\lambda^{O\Gamma}$ HISTOR

 N_{OTW} cial gove that "T Scotia is country, Industr plant ir

this ster both mi across t prise. made } $^{
m chlorine}$

from ite coveries it to dr ^{continu} though. process be had

of the menta f Richten nently covery

comme duced 1 The m ore wi

by the hoiste: lowed lowed

The Canadian Miner.

Vol. I.

LT^{y.}

mplete.

Bay SL

AGE.

pposite)

Proprieton

ements in Canadia

TORONTO, APRIL 17, 1897.

No. 14.

HISTORICAL NOTES ON GOLD CHLORI-NATION.

Notwithstanding the statement in the official government report for 1896 on our mines, that "The mining and milling practice of Nova Scotia is abreast with that of any other mining country," we have only just succeeded, says the Industrial Advocate, in getting a chlorination plant in the province, and we may add that this step, like a great many improvements in both mining and milling, is due to our cousins across the border, rather than to local enter-

In 1848 Professor Carl Fredrick Plattner made his historic experiment in applying chlorine gas as a method of extracting gold from its ores. Like many other important dis-coveries the inventor of it would have allowed it to drop had not his colleagues at Freiberg Continued the investigation, and really, although, the early forms of the chlorination Process have always bore the name of Plattner, he had very little to do with the development of the process. A series of laboratory experiments followed Plattner's discovery.

Names of Duflas, Coster, Lange, Georgi, Richter, Guettler, and others appearing promi-

nently in these researches.

It was several years after Plattner's discovery that the chlorination process came into commercial value. In 1858 Deetkin introduced the process into Grass Valley, Nevada. The method he adopted was to mix the roasted Ore with from 4 to 5 per cent. of water, this hoistened ore was sifted on to a filter bed having a false bottom, and chlorine gas generated by the action of sulphuric acid on salt and per Oxide of maganese, was forced up through the moistened ore, the vat in which operation was ^{0eing} conducted was covered, and the ore allowed to remain in contact with the gas for Beveral hours, when the operation was considered be complete, the pipe conveying the chlorine was removed, and the ore was leached with water, thus removing the whole of the gold chloride, and the gold was afterwards recovered from this solution by precipitation with ferrous phate. By this method Deetkin treated om 7 to 8 tons of roasted sulphurets at the time, and the process lasted some 15 hours, and the cost was about \$15 per ton of

Many patent and suggested improvements collowed Deetkin's modification of the Plattner Process, but none came into commercial use antil in 1877 J. J. Howell Mears introduced a process in which the moistened ore was boolved in a barrel; chlorine gas being forced into the barrel from a generator outside of it during the operation. The agitation of the barrel was found to hasten the conversion of old into auric chloride, and this was really the andation stone of the present barrel chlorination system.

Adolph Thies in America and Claud Vautin Australia followed out a suggestion of Mears himself, namely, that of generating the chlorine the barrel with suitable reagents.

Both Thies and Vautin used chloride of lime and sulphuric acid, these are mixed in the required proportions in the barrel with the ore, the whole is revolved together until all of the gold is converted into chloride, the contents of the barrel are then turned out upon a filter bed, and the auriferous solution is allowed to drain through into settling tanks. The extracting of the gold from this solution is done by different methods, the most common of which is to syphon it from the settling tank into the precipitating tank, and precipitate with ferrous sulphate, the precipitated gold is allowed to settle, and then the solution is drawn off and the gold collected, pressed together, smelted and cast into ingots.

That the chlorination process is perfect no one who has made a study of it will for one moment admit, there are many points in which improvements will come and even now at the Mount Morgan Mine in Queensland, Australia. they have entirely thrown out the barrel process and substituted leaching in vats with chlorine water and it is claimed that a higher percentage of extraction is obtained and that the working expenses are reduced.

MISS-FIRES.

J. D. KENDALL.

THE following paper on miss-fires, published in the Transactions of the Federated Institute of Mining Engineers, though written some time ago will be of interest to mining men. Mr. Kendall said :-

The usual method of charging holes is to put the explosive into the hole first, the last cartridge having the cap in it, then to stem with a more or less clayey material to the top of the hole. In very wet ground water alone is usually employed for tamping.

Miss-fires arise either from defective materials or bad workmanship.

DEFECTIVE MATERIAL - Miss-fires from defective materials may arise as follows:

- (a) INFERIOR EXPLOSIVES Arising in many, if not most, cases from exudation of nitro-glycerine. This is a defect, however, which is fortunately not of very frequent occurrence
- (b) Inferior detonators—are also met with occasionally, but not often.
- (c) DEFECTIVE FUSE—This is a most abundant source of the miss-fires which arise from the use of inferior materials. Even in fuse of firstclass make there are sometimes found lengths in which for two or three inches not a trace of powder is to be seen and sometimes the powder is of an inferior quality for short lengths. Fuse of either of these descriptions may be most dangerous, for even if it should eventually "run," it must "hang fire" more or less, which may so deceive the miner as to lead him back again into his working, merely to be shot. The touch-thread or threads burn at rates varying from 13 to 5 inches per minute in the open air, but confined in the fuse they will burn much more slowly, and be much more likely to die out It is quite possible, too, that a deadening of the fire conveyed by the touch-threads may so occur that the rate of burning in a barren part of the fuse may be reduced to that at which the yarn enclosing the powder-train is consumed; that is, from 0.38 to 0.85 inch per minute in the open air. As confined, even this slow rate may be reduced to one-half; so that a piece of fuse barren for 3 inches may

hang fire for a quarter of an hour. This, to a miner, waiting for a shot to go off, is a very long time, and many cases have occurred in which he has gone back too soon and been seriously injured in consequence. The usual rate at which fuse runs is about 2 feet per minute, although in some cases it is much slower, only 1.4 foot per minute. Therefore from 11/2 to 21 minutes is sufficient for any ordinary length of fuse to run, and when this time is exceeded a miner concludes either there has been a miss or that the fuse is hanging fire. If he lack caution, or be very anxious about his work, he may go back too soon and suffer in consequence, as many have done. A miner should never return to a working in case of a miss-fire, unless he heard the cap explode, before the expiration of at least twenty min-

Fuse is no doubt, however, often blamed for miss-fires when the real cause is defective charging.

DEFECTIVE WORKMANSHIP-Miss-fires from defective workmanship may arise in several

(d) The detonators may be so insecurely fixed on the fuse that in course of stemming the two may be separated, especially if the swab-stick be rather too thick and draw back the fuse during the operation of stemming. In such a case the fire may not reach the detonatingmaterial. Before this could happen, however, the fuse must be pulled completely out of the detonator or it must be defective, so that it will not spit properly, to use the miner's expression; for when both the fuse and detonators are good the latter are exploded, even if the fuse only enters the cap. It is a common opinion among miners that the fuse must be cut very square at the end, and then fixed in contact with the detonating-material, but that is not necessary. All that is needed is that the denotators shall be firmly fixed on the end of the fuse, so that they cannot be separated in the course of stemming. It is of no consequence if the cap be pulled out of the dynamite; detonation of the latter will take place just the same, provided, of course, that they are in contact. Some miners knowing this, often, in charging their holes, put in the explosives first, and then the cap with the fuse attached, on the top of it. It is a common but erroneous opinion that the cap must be placed within the explosive.

(e) In wet ground it is necessary to grease the cap; that is, to fill up the space between the sides of the cap and the fuse with tallow, so as to prevent water from gaining access to inside of the cap. This is sometimes neglected or imperfectly done, and miss-fires are the consequence. The writer has had greased caps and fuse immersed in water for twenty-four hours, yet the fuse ran and the caps exploded, just as if they had not been in water at all. Caps with fuse attached, but not greased, would . not explode after immersion for the same length of time. The explanation is probably that a comparatively thick film of water intervenes between the fuse and detonating-material in the ungreased cap, so as to prevent the fuse fire from reaching the latter, because caps that have been immersed in water for three-quarters of an hour, and afterwards drained, explode in

the usual way, and fuse so treated runs as usual, so that mere dampness is not sufficient to account for miss-fires of this description.

(f) The sawdust, with which the caps are filled as they leave the factory, may also cause miss-fire if it be not removed. The writer has made experiments in this direction. Caps that contain only sufficient sawdust to barely cover the detonating material will explode, but onesixteenth inch of sawdust will prevent explosion. If the sawdust be not quite dry, it is most difficult, and in some cases impossible, to shake it out of the cap, and it is not advisable to attempt its removal by any sharp-pointed instrument, unless it be of wood; therefore caps in which the detonating material is not visible should be rejected. The writer has tried to explode caps both by scratching and hammering on the detonating material with pointed pieces of wood, but he never succeeded. Nor could he produce explosion by scratching with a sharp-pointed piece of iron, but hammering with the same instrument was always successful. Gently crushing the cap and the detonating material within it will not cause explosion.

Miss fires, whether arising from defective materials or bad workmanship, sometimes occur unknown to the miners; as, for example, when two holes are supposed to have exploded simultaneously, whereas in reality, only one of them has exploded, the other having missed fire. To prevent this kind of occurrence, there should be at least two inches difference in the length of any two fuses fired together even though all of the holes fired at that time be of the same

depth.

From whatever cause, however, miss-fires arise, it will probably not be possible to prevent them altogether although they may be greatly reduced in number; for we are not likely in the future, any more than in the past, to obtain at all times, either perfect material or faultless workmanship. The question, then, is: How can miss-fires be dealt with so as to avoid the serious accidents which sometimes follow on them? At present the usual practice is either to remove the stemming, or by either a wooden or iron pricker to make a passage in the stemming and pass through it another cap. these practices are most dangerous; the latter, however, is only so when an iron pricker is used, and this is occasionally done unknown to the managers. The principal danger in both cases is of the same kind, and arises from the possibility of coming into contact with an unexploded cap and causing it to explode by a blow, either from without or within, that is directly on the detonating material.

For the purpose of obviating any necessity or excuse for resorting to either of these practices, the writer sometime ago carried out two sets of experiments, which showed that missfires may be dealt with in a most simple manner and with absolute safety. One set had reference to the quantity of stemming necessary to enable the explosive to do its work properly. were fired in the presence of experienced miners, who were all in favor of heavy stemming, with various thicknesses of stemming, ranging, in the different holes, from fourteen inches down to half an inch, and these miners all agreed that the burden in each case was as well thrown as it would have been had the hole been stemmed up to the neck. A number of holes were also fired without any stemming whatever, and these were almost if not quite as satisfactory. The unanimous conclusion arrived at by all who witnessed these experiments was that two to five inches of stemming, according to the nature of the ground to be thrown, was as effective as two feet.

The other set of experiments were made for the purpose of determining the thickness of

stemming through which a charge of gelatinedynamite could be exploded by another charge placed on the top of the stemming. The modus operandi was this: Two cartridges, without a cap or fuse, were put into the bottom of the hole. These were stemmed with a certain thickness of clayey stemming; another cartridge or half-cartridge with a cap in it, and fuse attached was placed on the top of this stemming, and a further lot of stemming, generally not more than an inch or two, was put over this last cartridge or half-cartridge. primary stemming, that between the two lots of explosive, was tried of all thicknesses up to fourteen inches, and in every case the whole of the dynamite in the hole was exploded, and the work intended to be done by it executed satisfactorily. In one experiment five inches of paper was put between the two lots of explosive and two inches of paper on the top of the last cartridge, no clay stemming whatever being used. The hole was a very strong one, in the middle of a narrow forehead, but the ground got by it was all that could have been expected if any amount or quality of stemming had been

The lesson to be learned from these experiments is this: It is quite unnecessary to put more than three to six inches of stemming at the most into a hole; but if this were increased, say to eight inches in deep holes, so as to partly meet the prejudice of miners generally, yet even then in case of a miss-fire, all that has to be done is to put another cartridge, or part of one on to the top of the stemming, and the first charge will be exploded in the manner described above. No unramming of a hole is necessary, and no pricker need be used, so that all the risks attending these two operations will be

avoided.

The writer has caused the holes made in a number of mines to be charged as above suggested, for several months, with complete success, miss-fires being now most simply and easily dealt with.

These experiments were made with gelatine-dynamite, containing a higher percentage of nitro-glycerine than giant powder.

ABOUT GOLD MINING.

A VERY instructive lecture on gold mining was given recently by Mr. A. Clifton Mc-Micken. The lecturer began by giving a short synopsis on the formation of the earth's crust, stratification and mineral formation. He illustrated his explanations on the blackboard, showing as a typical example the chart published by the United States geological survey of the state of Colorado. He then followed by a rapid description and enumeration of the formation of metals and metal bearing rocks, explaining at the same time how the upheaval and contraction of the earth's crusts in its different stages of cooling and subsequent cohesion produced cracks or crevices which filled by internal molten matter are called fissures. It is in these fissures that gold, the precious metal, the subject of the lecture, is found. Gold, he said, although occupying our attention at present, is not the only metal whose value makes mining profitable. The term "mining" is applied to the extraction from the earth of all profitable geological productions, and as clay, coal, stone, etc., and all rock-bearing metal in profitable quantities is called ore, the next step after knowing the theoretical formation of ore is to acquire the practical knowledge necessary for the finding of them. After the prospector has found what he thinks may be mining ore he proceeds to test it to discover its value to the best of his ability. If he has any knowledge of the physical character of minerals he is guided by the indications shown by the asped or

lustre, the color, forms, structure, hardness, etc. The last named is one of the best guides, as scales of hardness have been devised by eminent mineralogists which faithfully followed give the classification of the mineral. The degree of hardness in minerals is conventionally assumed to vary from 1 to 10 (1 being the lowest) as in the following scale, devised by a German mineralogist, Moks, and now generally adopted: 1, Foliated Tale; 2, rock salt. a transparent cleavable variety; 3, calcareous spar, a transparent variety; 4, fluor spar; 5, a patite; 6, feldspar; 7, rock crystal; 8, popaz; 9, corundum; 10, Plse diamond. Other tests of these mineral ores are those made by the blow pipe flame, or by the simpler, but cruder, process of "panning." This was the process that was always adopted by the pioneer miners in the "boom" days of '49 in California. consists in crushing the rock to powder, then washing it in a pan with a rocking, winnowing motion, which carries off the lighter mud thus formed and collects at the bottom of the pan the heavier gold. The gold dust thus obtained is amalgamated with a little quick silver and then weighed. The original piece of rock from which it was obtained having been also previously weighed, the value to the ton is thrs This, of course, is approximately determined a very inaccurate way of valuing the ore, as only the free gold is thus obtained, whereas the ore in reality may be exceedingly rich and yet not show gold by the process. The only sure way is to have it properly assayed by a competent assayer, who, provided with all the most improved instruments and chemical preparations, is able to determine the accurate value to the smallest fraction.

The lecturer concluded with a short explanation of the working of a mine and the description of mining machinery used in the extraction and treatment of those ores.

MINERAL WEALTH OF CUBA.

In mineral wealth, Cuba is capable of taking high rank. Gold and silver have not been found in paying quantities. Copper was mined at Cobre by the natives before Columbus discovered the island, and there is strong proof that native copper was carried across to Florida, and used by the Florida Indians hundreds of The mound builders of that State buried with their dead copper ornaments and utensils hammered from native copper, which always has an admixture of more or less foreign matter. As no copper ore is found in Florida, nor in the United States for a long distance from there, and as that found in the United States or Mexico does not correspond chemically with that buried with the mound builders, it occurred to Prof. R. H. Sanders, of the Academy of Natural Sciences of Natural Science in Philadelphia, that it was possible that these mound builders had water communication with Cuba, and got their copper from here. He therefore communicated with the writer, and procured a sample of native Cuban copper, which proved, upon analysis, be the identical kind used in the copper ornaments mentioned. In the early part of the present century some English capitalists pur chased these mines, which are nine miles from The books of this consulate show Santiago. that from 1828 to 1840 an average of from \$2,000,000 to \$3,000,000 worth of copper ore was shipped annually to the United States from these mines. How much was shipped elsewhere, I have not the means of knowing.

For advertising machinery and camp supplies no better medium exists in Canada than The Canadian Miner. It reaches the managers and directors of our mines.

THE PARK AMALGAMATOR.

An interesting description of the Park amalgamator is given in a recent issue of the Vancouver News and Advertiser:—

A number of prominent citizens and expert representatives of mining in Cariboo, Kootenay and Alberni, were present yesterday at a trial of the Park amalgamator in the School of Mines building, Alexander street.

It is the invention of a Cariboo miner, at present a resident of this city, who had for his object the perfection of a machine that would save all fr e gold in whatever form. The machine, if perfect, should have great capacity, also simplicity of operation, and the "cleaning up process" should be controlled to suit the convenience of the parties interested.

That Mr. Park, in his invention, has done so, there is not the slightest doubt, and anyone who sees it in operation, and understands its principles, will certainly have the same conviction. It is simply a wonderful machine, and evidently will fill a great want in the mining world.

The amalgamator may be described as being a perpendicular inlet, 72 inches high, 20 inches wide, and 2 inches deep, joined to a horizontal chamber 24 inches long, 20 inches wide, and 3 inches deep, continued to an outlet having an angle of 45 degrees. This outlet has the same relation in height to the inlet that quicksilver has to water, viz.: 13½ to 1. The horizontal chamber is filled with quicksilver, and all material is forced through it by water, gravity causing a current. Six shafts, alternately right and left, revolve in this chamber and in the outlet. Deflecting plates descend to the shafts and force all matter to pass down and up through the quicksilver.

It is quite evident that, no matter how extremely fine and light the gold may be, it cannot possibly escape; it might be almost in solution, and yet be captured. This amalgamator ought to certainly supersede plates used with stamp mills, by reason of a greater percentage in saving gold and avoiding the extreme care and watchfulness so necessary to plate amalgamation. It should also be well adapted for saving the fine gold from the Fraser and other rivers, and there should be no reason why it should not form part of a cheap system for working the low-grade refractory ores, after a preparatory roast.

The inventor and the gentlemen associated with him are heartily congratulated upon the successful production of an amalgamator suitable for either gold or silver, of so wide a range and which must necessarily prove a boon to all interested in mining, and who are not?

THE SLOCAN GRANITE BELT.

The following paper, written by Mr. R. C. Campbell-Johnston, manager of the Bondholder mine, was presented at the annual meeting of the B.C. Association of Mining Engineers held in Vancouver recently:

h

·e

il-

1e

m

re

I offer no apology for the following few notes on this district except for the scantiness of the information imparted, which is not from a want of desire to gather all the facts obtainable, but from the small amount of development relatively to some other parts of the Kootenay. As far as the country has been prospected there is a granite belt, bounded on one side by half of Slocan Lake and Slocan River, and on the other to the east, by Kootenay Lake; on the north by Eight-mile Creek, which flows into Slocan Lake; on the south by Kootenay River. I do not mean to say that this is the extent of the granite belt, nimely, 40 miles north and south by 25 miles east and west, as granite is apparent on the west side of Slocan Lake, but this latter has not been prospected to speak of, and go no information can be gathered.

In the prospector's head there is an antipathy

to searching a granite region. In 1892 when the slate and shale belt from Kaslo to New Denver was gone over, mostly everyone passed this granite region, and even if someone saw in the region a vein outcropping, he did not think it worth staking, as, for example, the Meteor and other claims that run into the hundreds of ounces of silver to the ton. Even now, among some mining engineers, some, who come here and take a casual look over two or three claims and from these judge the whole district, some unhesitatingly condemn the granite country as no good; some shake their heads and say they are doubtful about the veins, while others won't even come near it. As for "hoc grnus glorisum" the expert or practical miner who has no reputation to lose, as he never had one, and who does not believe in theory, (founded on experience), as the scope of his comprehension is capable of grasping the education, if it was imparted to him, this noble tribe shake their heads and advise purchasing some ground elsewhere, probably with no vein showing on it, because it is within a mile of some well known mine. All these little idosyncrasies have retarded the development of the district to some extent, but what has already been done in actual work has proved so satisfactory, and has shown such good results, that the public are beginning to think that there may be some claims of value after all in this granite zone.

Now, in describing this part as a granite belt. I use the term in its widest sense, including all varieties of rocks that carry two or more of the four constituents, mica, felspar, hornblende and quartz, without going into the details of slicing and putting them under the microscope, then traversing the four names of Granite is the above in various rotation. sufficient for us as we are after mineral, and must leave the discussion of eruptive and primary and other minute examinations for those with more leisure. What are the minerals and combinations of minerals that occur in this belt? Of course the veins are fissure, and carry, broadly speaking, dry ores, requiring lead or wet ores to flux them, if smelting is decided upon as the cheapest treatment.

Well, silver, as native in threads and nuggets and leaf, as argentite, as ruby silver, as alloyed with galena, antimony, copper and zinc, and in ne place metallic arsenic, is in all the ores. Next gold occurs as traces in all, but predominates over the other values in many cases. It occurs native and sometimes, a rather unusual occurrence, in crystalline form. Most frequently the gold goes with iron pyrites, and also with lead. On Ten Mile creek, zinc carries the highest value in silver, running up to 400 ounces of silver per ton, while solid bunches of galena, unless carrying antimony, are very low grade. Grey copper and copper pyrites are good indications of richness.

Now as to the conditions of the relations between the country rock and the variety of ore. So far proved from the development, where the country rock is composed mostly of hornblende, with large crystals of felspar, there zinc, high in silver, is most frequent. Where quartz and mica predominate with that familar iridescene gloss to quartz, gold is the value. Where hornblende and quartz are about equally mixed, gold and silver exist more or less in equal values. As examples of this, in the first case of the hornblende predominating, take the Bondholder, Enterprise and Nepawa mines. In the micaceous quartz, take the Crusader, Alpine, Black Prince, and all those on the eastern forks of Lemon creek. Lastly, in the case where the proportions are equal in quartz and hornblende take the Exchange, Evening Star No. 2, Old Glory and many more. As to the character of the veins: the most prevalent

strike in all the district is N. 35, which since has had splendid ore shown up by its owners. To class all the veins as small is wrong; and to say we have phenomenal ores, like those the newspapers tell us of in other localities, is also wrong. As proved in the district, the veins are sufficient to pay handsomely to mine them: not as rich per ton as the Sandon mines in the slate, but ton per ton five times as rich as many of the copper ores along the southern boundary

As to holding in depth and in value for example, the Bondholder mine is working 2,500 feet above the lowest Enterprise tunnel, both on the same vein, yet native silver and zinc are equally prevalent in both places. Take the Topaz and Kalispell, the Exchange Evening Star No. 8 and those claims low down on Springer creek. The values are identical. Take the Alpine or Crusader and those at the foot of the mountains, the values don't materially differ. However the loose expressions, "increase in value in depth," "widen in depth, "Mother lode," and other familiar hackneyed expressions will not go here; shipping mines in the district speak for themselves. On Springer Creek there are the Two Friends, Howard Fraction group, and Exchange; on Lemon Creek the Chapleau and Black Prince; on 10 Mile Creek the Enterprise, Bondholder, Nepawa and Topaz.

Now as to the treatment of ore. Wet concentration in most cases is impossible on account of sulpherated silver. Milling is not adaptable from the baseness of the ores and the great loss in slimes. The most feasable method, though in many cases it has been found difficult, seems dry concentration with a Clarkson-Stansfield centrifugal machine. Although it sounds peculiar, practice has shown it best to use one of the machines to classify the ore and the identical machine again to concentrate. The cost of mining, covering management and all expenses, is \$10 a foot, throughout in running a tunnel any distance, and \$15 a foot sinking down to 150 feet. This is just half the cost of mining in the diorite belt and one-fifth more than in the slate, and compares very favorably with general mining. Machine drills are an advantage but not a necessity.

The elevations in the district vary from the lake, 1,800 feet above sea level, to nearly 8,000 feet on Lemon Divide. Snow lies for six months at the higher levels, but when the workings have been previously commenced and are underground the snow is an advantage as it cheapens transportation. Skilled miners are plentiful. Timber limit is about 6,000 feet above sea level. Water is abundant.

Despite the antipathy of this granite belt and the prospectors' hesitancy to explore Cedar Creek and down to Kootenay River and also on the west of Slocan Lake and Slocan River, sufficient work has already been accomplished to prove the value of the locality and that mining is very profitable here. Being fissure veins there are many feeders that are often taken for the main vein, so that considerable cross-cut dead work has to be done, but mining here, when one watches the developed veins, is as certain as are the constant values in a contact. The veins are very persistent in their course.

EIGHTH AT PRESENT.

Among the 34 gold-producing countries in the world Canada is eighth. Last year the United States led the procession with a gold product of \$57,000,000. The seven next in order were: Australia, \$43,709,322; Transvaal, \$43,184,819; Russia, \$31,599,097; Mexico, \$6,989,000; India, \$6,002,508; China, \$5,167,500; Canada, \$3,750,000. In another year Canada probably will take a higher standing.—Industrial World,

The Canadian Miner.

ISSUED ONCE A WEEK

AND

Devoted to the interests of Miners, and all kinds of Mining; to the popularizing of Mining as a great National Industry; and to the protection of investors in Mining Companies.

PUBLISHED BY

The Canadian Miner Publishing Company

Canada Life Building,

King Street West, - - Toronto, Ont.

Letters and other Communications intended for insertion in THE MINER should be addressed to the Editor, and business letters to the Manager.

Subscriptions are payable in advance. The price for delivery in Canada, Newfoundland and the United States is \$2.00 per annum, and in Great Britain, 10s.

Subscriptions should be sent by registered letter, P. O., or Express Order.

VOL. I.

APRIL 17, 1897.

No. 14.

CANADIAN MINING MACHINERY.

AT a recent meeting of the Ontario Mining Institute, held in this city, a discussion of great interest to mining men took place with regard to stamp mills and mining machinery.

We have for many years been in the habit of getting our mining machinery from the United States, and it is only natural that we should do so, as on account of their immense mining operations and mechanical ingenuity they have been producing mining machinery of the very best character. Our operations have been on so limited a scale that even the largest manufacturers here were not warranted in devoting their serious attention to mining machinery; but there are now certain firms in Nova Scotia that have been manufacturing a good grade of stamp mills; and more recently enterprising firms in the Province of Quebec have been making, not only good mining machinery, excellent drills and compressors, but a first-class grade of smelters for copper and nickel. Here in Toronto machinery has been produced for pumping, hoisting, etc., and a good many of the adjuncts to the mine can be obtained right at home. More recently a Peterboro' firm has shown a considerable amount of enterprise, and holds out great inducements for the purchase of their stamp mills and mining machinery. In the far west, at New Westminster, hydraulic pipes for placer and hydraulic mining have been manufactured, which have previously had to be brought from abroad.

These facts are extremely gratifying, and show that mining is not only receiving attention at the hands of investors and mining prospectors, but the manufacturers must be satisfied that there is sufficient demand for mining machinery to warrant them going seriously into its manufacture. We may take it as a good sign that men of the shrewd character of these machinists should be inbued with the requirements in this direction as to spend their money for the necessary patterns, etc., from which the mining machinery is made.

The greatest feature of the discussion above referred to, in which Messrs. T. H. Hardman

and Wm. Hamilton Merritt, took the chief part is, to make it clear that it is not now necessary to go out of our own country for most classes of mining machinery which may be required for the the development and operation of Canadian

AN ENGLISH POINT OF VIEW.

A WEALTHY English capitalist in a recent letter to a correspondent in Toronto on the subject of investment of British money in Canadian mines gives some pretty straight advice to owners of mining prospects who are trying to sell in the old country. He says:-I could place three or four good properties here if the owners would only be content to take shares instead of cash at present. I find everyone wanting from \$1,000 to \$25,000 in cash for a mere prospect of 40 acres. They are only spoiling their chances. How much better it would be and how much more confidence one on this side should have in the venture if a man would say, I don't want more than £100 cash in a month and one-fifth of the share capital of any company formed to work the property. Take it that the capital was £50,000, he would get £10,000 in fully paid up shares, nonassessable, and if he agreed to pool them I could readily sell them at 7s. 6d., or 10s. if the mine went on well during the sinking of a couple of shafts. The £100 would pay him for his outlay on the property, including two or three good reports, assays, samples, plans, etc. Men won't put up capital here to develop prospects and pay over £100 in cash for them; their owners must either stand in and take the risks of the thing turning out well or keep their properties.

AMENDING THE MINING LAWS.

WHEN the House went into Committee-ofthe-Whole, on Saturday of last week, to discuss the bill to amend the Mining Laws, the distance of any new vein or lode from any known vein or deposit in order to entitle the prospector or discoverer to a free grant of forty acres was reduced from fifteen to ten miles; and on Mr. Conmee's suggestion that it would be in many instances impossible for a prospector or discoverer to make an affidavit that there had been no previous discovery of the vein, the clause was amended so that affidavit shall read that the applicant "has no knowledge of, and has never heard of any claim or prior discovery."

Mr. Gibson announced that he had decided to amend the clause against blanket claims by inserting the words, "For mining lands containing ores or minerals of the same class or kind." so as to permit of applications being made for mining lands containing one kind ore adjoining lands containing a different class. He also reduced the radius within which dual claims are prohibited from twenty-five to fifteen miles.

The sub-section relating to pending applications was amended so that proper protection is given to applications now pending where discoveries have been made in good faith under the existing regulations.

Mr. Haycock suggested that the Government

should accept the Patron policy, and allow any man or company to obtain mining lands upon the same terms as the Engledue syndicate in any quantities, even as small as one square mile, the Government reserving every alternate

Mr. Connee wanted the fifteen-mile limit reduced to five; he thought that one or more locations of forty acres was not sufficient for any per. son to take up as a mining proposition; he wanted assurance that timber could be obtained for mining operations; and objected to the Com. missioner of Crown Lands having power to withdraw a district in which valuable discoveries have been made from sale or lease, but no changes were made in these respects.

An important change was made on Whitney's suggestion with regard to the time of payment for mining lands. The clause provided that one-half of the purchase money be paid within thirty days, and the remaining half within sixty days. Mr. Whitney moved that this be altered to one-quarter within sixty days, and the remaining three-quarters within three months.

Mr. Gibson expressed great surprise at Mr. Whitney's amendment to strike out section 8, which provides that where a part or section of the Province is shown or reported to be rich in ores or minerals, the Lieut.-Governor in Council may withdraw such lands from sale or lease pending an exploration or prospecting by means of the diamond drill or otherwise, under the direction of the Commissioner of Crown Lands, who may fix a higher price per acre, or offer the same for sale by public auction.

The amendment was not concurred in, and the bill finally received its third reading.

THE RAT PORTAGE CONVENTION.

A MEETING of the Rat Portage Mining Ex change was held on Tuesday evening of last week to make arrangements for the holding of this convention on the 2nd, 3rd and 4th of June. The secretary reported that the Canadian Pacific Railway Co., had consented to grant tickets to those attending the convention at a single fare for the round trip, that the Great Northern would grant the same privileges as the C.P.R. Co., and he expected as a result of correspondence that the Grand Trunk and the steamboat lines would concede similar concessions. The manner of entertainment the visiting delegates that should be adopted by the Exchange came up, and various suggest tions offered as to the best means of bringing the resources and development to the notice of the visitors as well as making their stay a pleasur able one. It was resolved that a finance committee be appointed to see to the collection, of funds to provide for the necessary entertain ment of the delegates to the convention while in the district.

During the discussion on the various papers proposed to be read, and speeches made by visitors, it was suggested that it would be most advisable also to have papers and addresses by local men thoroughly acquainted with the district its condition trict, its conditions, and the process of mining development.

 I_n repor nup **v**h₀

iatro

Passe

Price by.la of \$: N tion office direct Prov or ot

vine N vinc atis that Poss and scale

denc catio give T tor

ag f con com

oo to some by or have considered the sound by or have considered to some beautiful to some sound by the sound

MINING COMPANIES' BILL.

 T_{RE} following are some of the features of the bew bill for the regulation of mining companies latroduced by the Hon. J. M. Gibson and just Passed by the Ontario Legislature:

Incorporated companies must include in their report to the Government a statement of the humber of shares sold or disposed of and the hate at which such shares were sold or dis-

Any director, officer or agent of the company ho disposes in any way of any shares at less Price than par, unless under the authority of a by law of the company, shall be liable to a fine \$200 and costs.

No extra Provincial mining, milling, reducor development company having its head the elsewhere than within the Province shall hectly or indirectly sell or dispose within the province of its stock, shares, stock securities other certificates until it has received a Pro-Vincial license.

No license will be issued to such extra Prohincial company until the company shall have htisfied the director of the Bureau of Mines hat it has been duly incorporated, and that it bossesses the real estate, property and assets, that it is carrying on its operations on a eale and in a manner to command the confiddence of the public. Power of summary revostion and annulment of license for cause is

The provisions for incorporation of companies construction of works on mining lands are

(1) Subject to the provisions of the Ontario panies act, the Lieutenant-Governor in ouncil may by letters patent under the great grant a charter to any number of persons less than five who shall petition therefor, Synatituting the said persons and others who become shareholders in the company therecreated a body corporate and politic for the Purpose of acquiring, holding, constructing, hovements in waterways and other means of munication and drainage works, and other provements upon, through or over or adjato or leading to or from mining lands.

(2) Every company incorporated under this tion shall have power for carrying out the eets of incorporation only:-

(a) To construct, maintain and keep in reroads, bridges, waterways, drainage works other improvements and means of comin ication through, over or adjacent to or leadto or from mining lands.

(b) To acquire by purchase, lease, concession, Cense, exchange or other legal title, and hold and other property necessary for the conthe did other property and from time to time sell and dispose of all such lands as may be hand to be unnecessary or unsuitable for the Pose of the company.

(c) To demand and receive from persons and porations for the use of such works such and tolls as may be fixed by the company, beet to approval by the Lieutenant-Governor

Council.

d

to

n

he

7i·

ar

of

ng

he

ır-

o.

of

in-

ilø

igi-

ost

b₹

li8

(d) To build, acquire, own, charter, navigate ded use steam and other vessels.

(e) To enter into any arrangement for shars Profits, union of interest, or co-operation about to carry on any business or transacthe which may be of benefit to any company porated under this section.

To do all such acts, matters and things shall be incidental or necessary to the due thainments of the above objects or any of

VISIT TO THE CRAIG MINE.

A HOLE 60 feet down into a vein of rich quartz, in the midst of a bleak black wilderness is what a party of gentlemen from Toronto went out to see. The Craig mine in Tudor Township, Hastings County, has just passed out of the hands of the Tudor Mining Co., into those of the Gold Hills Development Co. The party that left the Union depot in a special C.P.R. Pullman car on Monday evening included Messrs. A. R. Patteson, J. W. Curry, Hamilton Merritt, M.E., A. W. Ross, F. A. Hilton, J. B. Laing, John J. Foy, W. J. Douglas, Dr. Sprague, H. E. Carey, M.E., J. F. Edgar, D. K. Edgar, Wm. Douglas, T. A. Stimson, A. Henry, Dr. W. T. Stewart and a number of newspaper men. On arrival at Bannockburn station on the Central Ontario Railway, conveyances were in waiting to drive the party out to the mine seven miles away. It was raining in torrents, the road, where there was any, was in such bad shape that it took nearly two hours to arrive at their destination. The principal feature on the way was rock, slate planted edgeways uncompromising, furrowed and weather-beaten.

Active work has only been in progress for the past three months. When the Tudor Co. secured its option of the property on the 17th December last there was only a hole 8 or 10 ft. deep and some stripping for two or three hundred feet. Since that time a shaft has been sunk to a depth of 60 feet, the entrance well timbered, sleeping and eating accommodation for the staff, now consisting of 10 men, of which Mr. Ayre is resident manager, a blacksmith shop, assay house, store room and other offices erected. The ore is removed from the shaft in buckets by a hand windlass.

The gold-bearing vein has a surface showing at intervals throughout the full extent of the claim, almost due north and south. The shaft has been sunk almost in the centre of the property; at the surface it showed about 5 feet, increasing at a greater depth until a width of over 8 feet was reached, it is almost perpendicular, dipping slightly to the north-east, the quartz is well defined, showing clearly against the black slaty country rock in which it is confined. A mill test of fourteen thousand pounds of ore taken from this shaft gave a total yield per ton of \$17.09 made up as follows:-Bullion per ton of ore, \$11.81; gold in concentrates per ton of ore, 50 cents; gold in tailings per ton, \$4.78. The high loss in tailings was chiefly due to a coarse screen being used. gold taken from this mine has been used by Ryrie Bros. in the Queen's Jubilee Casket to be presented by the city of Toronto. It is essentially free-milling quartz, with not many sulphurets, only iron and copper being noticeable. Several specimens showing free gold were picked up from the bottom of the shaft as well as from the surface of the vein, some 350 feet south, which was loosened by the firing of a shot in sight of the party. "A mighty nicelooking vein," was the opinion expressed by Mr. Carey, a prominent mining expert of British Columbia.

At this point it is proposed to sink a second shaft to the depth of 100 feet, another some 200 feet to the north, and will commence drifting and blocking out the ore at once. The new company proposes to at once put in a steam hoisting apparatus, and erect a small Tremaine stamp mill for testing purposes. The work of development is now to proceed rapidly with three shifts of men.

Mr. Hamilton Merritt says in his report to the directors on the 26th ult. :- "My assay proves that the vein is uniformly auriferous, for in no case did I fail to obtain gold. And, in connection with the Kingston School of Min-

ing mill test, they prove that there are knots or bunches of ore which will pay handsomely. The average of my assays indicates that the whole body of the quartz exposed could be mined and milled profitably, provided operations were carried on on a large scale. I may say that taking into consideration the locality, which enjoys the advantages of labor at a reasonable price, and farm produce close at hand, I do not know of a more attractive prospecting mining proposition in Ontario. You are," he continues, "amply warranted in my opinion, in sinking and drifting on your vein to open ground, and if your further work reveals to you similar conditions to that which you now have, which you may reasonably expect, you will be justified in arranging for a large mill and for the necessary adjuncts for mining and mill-

If the property justifies the showing already made it may fairly be accepted that the Craig will become a good paying mine. There appears such quantities of ore in sight as to warrant the belief that when properly developed there will be a large yield of the precious metal.

The officers of the Gold Hills Co. are J. D. Edgar, president; Dr. Oronhyatekha, 1st Vicepresident: W. J. Douglas, 2nd Vice-president; J. B. Laing, Sec.-Treasurer, and F. A. Hilton, Solicitor.

The Craig mine was located in the early seventies and held by Peter Van Kleek, Jas. Maitland, Jas. Brown, Geo. Keith and D. H. Robertson, but little or nothing was done on the property until purchased by the Tudor

There is ample timber for all purposes and water for the mill can be obtained either close at hand from a small creek that runs through the property or in large quantities from the lake some half-a-mile distant.

Along the line of Central Ontario Railway, a number of mines were pointed out; the Delora at Marmora, referred to elsewhere; the Crescent at Malone; the old Richardson mine at Eldorado, so famous in its time, and which has yielded over \$200,000 worth of gold. It is now about to be reopened and under experienced management and increased knowledge of treating ore, greater results are looked for even than during the hey day of its former prosperity.

ON TO BANNOCKBURN.

On Wednesday of this week a number of Toronto gentlemen, at the invitation of the Bannockburn Gold Mining Co., visited the Bannockburn mine in North Hastings, and spent several hours inspecting the property. The main shaft is down some 62 feet, and some very fine specimens of ore, with large shewings of free gold, where brought home by some of the visitors. The work, under the superin-tendence of Mr. W. A. McNaughton, is proceeding in a very satisfactory manner; the shaft has been squared and well timbered, and all appliances for doing good work, including a steam hoisting apparatus, stamp mill, etc. The whole operation of gold mining was in progress, from blasting and removing the ore from the mine to the production of the gold, and proved most interesting to the party.

The vein, which shewed only about 18 inches at the surface, has increased with the depth till it is now about 4 feet 6 inches in width. It is described by Mr. A. Slaght, Inspector of Mines, in the fifth report of the Ontario Bureau of Mines, as follows:-"The vein, which consists of three main stringers in a band or fissure of micaceous and calca schists, has been exposed to an unbroken length of 700 feet. It is also accompanied by a granitic band which alternates with diorite, and forms a foot wall of the fissure, the hanging wall being more or less of

mica and calca schists. Between the stringers bands of schist rock are met, which cut out as the bands come together, and meet again as greater depth is attained. In sinking, several of the stringers are already united, and become auriferous as they join the western vein. The veins, of small width at surface, invariably increases as they go down, and form one vein of auriferous quartz along the entire length of 700 feet of working. From the surface to the deepest workings gold is found by panning, and is visible in the quartz, and numerous specimens were shown to me, some of which contained several dollars' worth of gold. A single specimen taken from the north pit contained \$15 worth, and some from the Lee pit were of much greater value. In the south pit specimens are found varying from \$1 to \$8. Numerous assays have shown the exceeding richness of the deposit."

Until quite recently the difficulties of extracting the gold from some of the refractory ores in this district, made mining often unsatisfactory; though rich in metal, it did not pay the expense of getting it out, and in consequence many rich mines were abandoned, which will now be opened up again and doubtless produce

good results.

The story of the discovery of Bannockburn mine is as follows: - "In '68 a farmer's wife, hunting for her cows, saw some bright stuff shining in a rock, and concluded it was gold. She broke some off as best she could with the back of an axe, and hid it away in the house, saying nothing to anybody; afterward, on a trip to Belleville, she took it there, and sold it for \$68. A Mr. Brown, who owned the stamp mill at Bannockburn, heard of it, hunted up the woman, and finally persuaded her, in consideration of the sum of \$1,000, to show him the spot, which was where the shaft is now being sunk. He immediately applied to the Crown for a deed for the property, which he secured. Afterward the farmer and his wife, thinking they had not had enough for their find, began grumbling about it, and Mr. Brown, in order to satisfy them, gave them an additional thousand dollars. Shortly after this, and just as he was about to develop the new vein, he died suddenly, and the property went to heirs, who did not take the same interest in the locality, and the mill was closed up and nothing further done at the mine for many years."

RATHMULLEN CONSOLIDATED MINING AND DEVELOPMENT CO., LIMITED.

ATTENTION is called to the advertisement of this Company which appears on the outside cover of this journal. The remarkable activity at present in progress throughout the entire province of British Columbia, induced by the enormous mineral wealth of the country, now being opened up, is attracting the attention of the civilized world, causing an immense influx of people and capital for investment in these

This Company has been incorporated by men who know the province of B. C. thoroughly, and who have been interested in the mines there for ten years, and who have brought the practical knowledge gained during that time to their assistance in bringing out this Company, and selecting the group of claims which it is the company's intention to operate at once.

The property owned absolutely by this Company consists of twelve mineral claims-aggregating 600 acres in extent-and through which at least six ledges, varying in width from 6 to 130 feet, have been traced for over a mile. It is situated in the Kettle River Mining division of Yale district, B.C., a section that is placed by experienced mining men very high among the mineral regions of the globe. Mr. C. E.

Huff, a prominent mining expert, of Spokane, reports most favorably of this company's property. He says: "I can say absolutely, that, in my opinion, no better properties exist in the province of British Columbia or claims that are more sure to repay the investment of heavy capital than the above group." And again: "I have not, during my 30 years experience in the mines of Western America, examined a property that I can more emphatically recommend as a safe investment than the property of the Rathmullen Consolidated Mining and Development Co., North Fork of Kettle River." Surrounding the Company's property is some of the greatest mineral deposits in Western America, which have been opened up and show bodies of ore of wonderful size and strength. In view of all these facts the Company choose their present property, as the point at which operations will be commenced, rejecting propositions from all over the country in its favor, and they believe they have in this property a supply of copper-gold ore that is practically inexhaustable. The first block of treasury shares is now on the market.

LOCAL NOTES.

MESSRS. WRIGHT & Co., brokers, have received word by wire that the Montezuma Gold Mining Co., has purchased the Mague mine, close to the Slocan Star, and the stock will be advanced to $7\frac{1}{2}$ on the 20th inst.

A FURTHER meeting of Toronto mining brokers was held in the offices of E. L. Sawyer & Co., Thursday afternoon, when it was decided to form a Brokers' Association, and a committee was appointed to see those who were not present and obtain their signatures to the rules and regulations which were endorsed by those present, who were not nearly so numerous as at the previous meeting. The admission fee is placed at \$10 and the annual subscription \$3.

A PROSPECTUS has been received of the New Victor Mining Co., owning three claims on the White Horse Creek, near Nelson, B.C. The principal officers of the company are Mr. G. I. Wilson, president of the Pacific Packing Co. of Vancouver, and Mr. D. W. Gillies, manager of the British Columbia Market Co. of Vancouver and Victoria. The capital is \$175,000 in 25 cent. shares, which are now being offered at 15 cents. They expect to be shipping in about a month.

THE Great Northern Mining, Exploration, and Development Corporation of Ontario have just issued a report of the further progress of its affairs, which appears to be very satisfactory. The company is devoting considerable attention to the Wahnapitae Lake district where they are securing some rich claims "on the development plan," the company getting a three-fourth interest in them. Samples assaying \$35 to the ton and appearing perfectly free milling. The Corporation is also considering the advisability of extending its operations to the Jackfish and Schreiber districts, the Seine River, Rainy Lake and Thunder Bay districts.

It seems to be a well settled fact that the first quartz mill ever built in the State of Montana was put up in Bannack in 1864. This mill was built of wooden stamps, on which pieces of wagon tires and other old iron plates were used for shoes. This mill was intended to work gold quartz ores entirely. The first silver mill was unquestionably the old Pioneer, now owned by the Hope company, near Philipsburg. The pans for this mill were shipped by wagon all the the wav from San Francisco, and in crossing the Rio Virgin, in southern Utah, the wagon and teams sunk in the quicksands. and the pans were buried there for several weeks, until they could be dug out and raised by derricks.—Western Mining World.

ONTARIO NEWS.

Rat Portage.

La Mascotte people have now 425 sacks of ore on the dock ready to come in.

The Hay Island Gold Mining Company has finished all its camp buildings, and Mr. Smaile informs me that actual mining operations will commerce during the coming week.

The Mikado mine are making great prepara tions for a vigorous season's work and are erecting a large building, one of the largest in the Lake of the Woods district. Their machinery will soon be installed and a stamp will stamp mill will be placed in position.

A large body of ore is now ready for treatment and form. ment and from indications it would appear that there is enough in sight for a 40 stamp

Mr. Livingstone, of the Grimsby Gold Min ing Company, has completed the purchase four new properties for his company in the Wabigoon country. Development work will commence at once upon them. The property now under operation by the company on Bagle Lake is turning out most gratifying results. Mr. Livingstone has just had an assay made from the shaft from the shaft at a depth of 25 feet. The ore tested gave \$18 per ton.

The Ontario Prospectors' Mining Company have started work on two locations near arine drew Bay, S 86 and S 87. The "Stella Mine shows up wonderful, three assays made from surface rock averaging \$171 to the ton. "Contact Mine" vein is 16 to 20 feet wide rhis gives an average gives an average assay value of \$14. company has not as yet placed any stock of the market, nor do not intend to until sufficient development cient development work has been done to show up the value of the properties. The above locations have been bought and paid for, and are now the audit are now the exclusive property of the company.

A Winnipeg syndicate are the fortunate owners of a number of 40-acre claims near pryden station which Dryden station, which promises to be such rich. Some 14 veins run parallel to eins other and about 60 other and about 60 yards apart. The right crosscut the rock formation almost at right angles, indication angles, indicating that they are true fissures. One vein is 160 feet wide on the surface, and another is 30 feet. another is 30 feet. The company have been quiety program. quiety prosecuting development work for some time and have a shaft down 60 feet in one vein and are are gradually increased in richness from the surface downwards. On another vein a with has been sunk to a depth of 30 feet, the equally good results. At the bottom of free 60 feet shaft there is an abundance of vein gold. The compared gold. The company will develop every not and it is not an abundance of vein and it is understood that the property is not to be put on the to be put on the market. There is a fine water fall on the water fall on the property which will furnish power for running bows. power for running heavy mining machinery.

Wiley & Co. are going to put in a 10 stamp in mill. Hammond & Co. talk of putting in stamps this season. They have 3 different camps at work at present. There are 20 teams hauling freight from Rophers. hauling freight from Bonheur station.

The Seine River and Rainy Lake Exploration Co. have purchased the Randolph or of 80 Scrabble mine. This Scrabble mine. This property consists of 80 acres, and the purchase arises and the purchase arises and the purchase arises are not not acres. acres, and the purchase price was \$30,000, or \$375 per acre \$375 per acre. This property is adjacent to the famous Ferguson mine and the best famous Ferguson mine and is one of the distant most famous. and most favorably known mines in the district. It has not be the total trict. It has not been developed as yet to any considerable arrest any considerable extent, but so far as test ing have been supb is and have been sunk it makes a splendid showing and as it is on the same and as it is on the same vein with what is now

known to be one of the richest mines in the country, the company now owning the mine are confident that in it they have a bonanza. The company are to send up a development crew at once.

of

h88

vill

ra-

are

est

eir

20

on.

at

esr

mp

[in

, of

the

will

rty

gle

ilts.

ade

ore

any

Αn,

ne

rom

and

[bis

on

uffi-

ho₩

o√e

and

Bny.

nate

168°

very each

eins

ight

and

et in

ore

haft

with

the

free

vein not

fine

nish

tamp

g in

rent

eams

ation Hard of 80

o, or the

best

et to

wing

no#

Something like 800 tons of supplies, machinery and mining material have since about the middle of February been taken into the Sawbill district. When one thinks that the whole 800 tons had to be moved an average of 35 miles by teams across the lakes where the snows of winter had drifted deeply, and over rough portages, some small idea may be gathered of the work entailed. It has taken nearly 50 teams and as many men to handle this quantity of stuff. A miner told your correspondent recently that more supplies had gone into the Sawbill district than into the combined camps on the Lake of the Woods during the same period. Of course this statement does not mean that there is more mining being done in the Sawbill country than on the Lake of the Woods, but it is simply that owing to the inaccessibility to the Sawbill country in the summer time, for anything but canoes, that an average of ten months' supplies have to be laid in before the opening of navigation; and if one wished to build a mill next season it has also to be taken in, otherwise its erection necessarily has to be postponed for a year, while in the Lake of the Woods country, owing to the splendid transportation facilities by steamer and tug boat, supplies can be got in at any time during the summer, and as most of the mines are quite close to Rat Portage it is no serious undertaking in winter.

Crown Timber Agent Margach returned last Friday from an extensive trip to the Seine and Upper Seine districts. Interviewed by a News reporter Mr. Margach said :- "The objective point of my trip, outside of the timber business, was the great Folger-Hammond dyke. The great, long ridge of ore, miles in length, and from a quarter to half-a-mile wide, has been named a 'dyke,' for dyke it is sure enough. There are 4 engines and boilers which will be used to operate the steam drills, which are to be used at the location. Tunnels are being run crosswise through the ore body, with a view of getting an estimate of the value of the ore right across the lode. The machinery of a 10 stamp, which will be used to test the ore as milled, is now on the ground, and is being rapidly placed in position. Two other companies, the Golden Fissure and the Wampum, are also working on the dyke." Mr. Margach also visited the Saw Bill and Hawk Bay mines, where work is being pushed with all possible speed "The Seine districts," said the Crown Timber Agent, "look like a mining camp that is booming." No less than 40 teams have been employed all winter transporting supplies and machinery from Bonheur station on the C.P.R. Mr. M. Dwyer, the Inspector of Government roads, it may be said in conclusion, is now travelling over the route between Bonheur and the Seine, with the object of mapping out a government road, for which a sum of money has been appropriated by the Ontario Government.

North Hastings.

A number of heavy options held by the Canadian Gold Fields Co. (Ltd.), who are operating at Deloro, 16 miles west of Tweed, fall due this month, and the date of payment is being watched with much interest. The payment of these options will undoubtedly settle the question as to the profitable treatment of the mispickel ore for which this district is now famous.

Mr. Joseph James' actinolite mills at Bridge-Water are running steadily, turning out a car-

load of actinolite every day. This product is being shipped to Chicago. Montreal, Buffalo, Toledo, Niagara Falls, Winnipeg, Toronto, and other cities for roofing purposes. Some of the best buildings in the United States are covered with this material, among others the new public library building in Chicago.

Another syndicate, it is stated, is taking over 10,000 acres hereabouts, and options are, besides, being taken on many properties.

It is announced that Messrs. C. W. Volney, the inventor of smokeless powder, and Theo. A. Baker, ME, of South Africa, have purchased 1,200 acres of land in Marmora township, 5 miles north of this place. The property is said to have free-milling ore veins, and the new owners are to soon start operations, with a view to erecting a stamp mill of sufficient capacity to be used as a customs mill.

THE SOVEREIGN GOLD MINING CO.

People are now beginning to believe in the mineral wealth of North Hastings, and among those who have contributed most largely to that belief is Mr. O. R. Sprague, organizer and manager of the Sovereign Gold Mining and Development Corporation, with headquarters in Toronto. For the past three or four years he has been persistently but unobstrusively prospecting in that vicinity, and secured control of a large number of promising properties amounting in all to some eleven thousand acres, including, he claims, some of the richest mineral land in Eastern Ontario. Three years ago, when Mr. Sprague told the people of Madoc that they had a gold mine right in the village, they laughed at him; to-day they have justified the truth of what he said, and proved that he knew what he was talking about. The Hastings County Review states they have several valuable mines in the village. Among his most treasured posessions, wrapped carefully in chamois leather, and carried in his waistcoat pocket, is a piece of ore broken from a chunk that assayed \$116,269 to the ton, another piece taken at a depth of 20 feet pales into insignificance with a paltry \$52,905.20 to the ton. These of course are wonderful ex ceptions, but they go to prove how rich in the precious metal are the rocks in that immediate vicinity, from which Mr. Sprague expects to reap a magnificent fortune. These are no visionary hopes but built on a strong basis of actual shewing and tests of the ore. Last week the Sovereign Gold Mining and Development Corporation received an offer from a Colorado mining man of \$20 per ton for all the ore on one of these properties in Hastings, but as it is believed that it will prove to be worth much more, the offer has not yet been accepted. The company intends to start work on this prospect in about 10 days; they will put up a hoist and have a 10 stamp mill in operation by the end of May. It is proposed to organize subsidiary companies for the development of the various mines. Options are being obtained on some 2,000 acres besides the 750 acres the company now owns. Prospectuses will be out next week and they think they have the best thing that has been offered to the public, most of the property being of approved value and not mere prospects.

On Missisauga River.

A peculiar circumstance, says a Globe correspondent, has come to light in connection with the Missisauga River Mining Company's placer mine on Missisauga River. Some men in charge of a drive of logs were obliged to camp for a considerable time at a rapid just below the deposit, and had a fire on the sand for cooking, and drying their clothes, etc. was kept constantly burning for several days and nights, and when about to leave, and the

dying embers were being scattered, their atten tion was attracted to the sand underneath, and on washing it two small nuggets about the size of wheat grains were discovered, which proved to be gold. It is supposed the action of the fire had melted the fine gold. It is expected work will begin in a few days now on the big copper vein in Rose, just near the Ophir mine. Dobel's find at Spanish River is proving a very promising one, and it is the intention to sink 50 or 100 feet as soon as possible. The Missisauga River Mining Company have secured a splendid vein four miles from Thessady. Surface specimens only yield a few dollars to the ton, but the vein is large, and the quartz looks very like the Ophir quartz, which is known to be very rich. Work is to begin at once.

Mines Centre.

A recent letter from Mines Centre contains the following interesting items of news from the mining district:—"In spite of the fact that the spring travel has not yet commenced, there are so many newcomers in the district that the hotels are full and it is almost impossible to get accommodation. The weather has not yet broken up, but it is only a matter of days when the ice will no longer bear."

On account of the death of Mr. Ferguson abroad, the Ferguson mine is partially shut down, but it is expected that this is only temporarily.

Work on the Golden Goblin is progressing favorably. Free gold continues to be found after every blast; a night shift of men have been put on, and work will be prosecuted vigorously day and night until the development work decided upon is complete.

Preston, who is getting in a two stamp mill, is making a determined effort to get all his plant in before the roads become impassable, nine teams arrived there in one day with parts of his plant, and more are expected. He is putting up a new style of mill, with two stamps, each weighing a thousand pounds and having a drop of 100 to the minute. It is claimed that they will have the same capacity as an ordinary five-stamp mill.

** In the Manitou.

The property known as HP 301, on Upper Manitou lake, discovered by Crawford, of Koochiching and others, and sold for \$15,000 cash, is now under development, and is showing up wonderfully well. At 60 feet free or visible gold has been struck in great quantities.

*** White River.

Reports from White River, some 300 miles east of Port Arthur, are very encouraging in their nature. Gold has been discovered in more than one instance, and it is also said that splendid samples of iron ore, going at 62 per cent., metallic iron have been brought in. If this thing keeps on every C.P.R. station along the line from Sudbury to Rat Portage will be turned into a mining camp. The list of stations and towns now recognized as mining or semimining camps includes White River, Jackfish, Schreiber, Nepigon, Ouimet, Port Arthur, Fort William, Finmark, Savanne, Bonheur, Ignance, Wabigoon, Rat Portage, and it may be added that the same will be the case between Sudbury and the Sault.

The Canadian Miner will help you to make money. A showing is made of the mining industries of the country every week, and the really important mining events recorded, rather then the unimportant, or rumors circulated for selfish purposes.

BRITISH COLUMBIA.

The last Gazette contained the names of 34 new mining companies representing \$31,275,000 of capital.

The influx of people into the mining regions of British Columbia that was anticipated with the advent of spring has already begun to show itself in the Kootenay districts. The reports from Kaslo state the hotels are taxed to their utmost to accommodate the daily increasing arrivals. At Nelson and Rossland the arrivals by train show a perceptible daily increase,

The new furnace at the Cinnibar mine, near Savonas, has just been completed, and is working satisfactorily, condensing about 25 tons per day. It is expected the first shipment of quicksilver, the initial one of this product in this whole province, will soon be made. A large body of ore is in sight, and everything connected with the mine is in good running order.

Rossland.

Iron Mask is shipping fine ore.

Ten men are working at the Gold Bar.

The Gopher tunnel at 275 feet gives a remarkable showing of ore.

Solid ore is now in evidence in the winze and in the east chute on the Josie.

It is reported that a large body of high grade ore has been struck in Red Mountain mine by the diamond drill.

The vein on the Crown Point has been tapped by a drift from Long Crosscut tunnel at a depth of 160 feet. This is considered an event of first importance in the camp, especially to the south belt.

John Taylor, manager of the Mysore mines, India's leading mining concern and one of the richest gold mining companies in the world, is sending a representative next week to British Columbia to inspect mining properties there on behalf of the Mysore company.

The Iron Horse Fraction has a very fine showing in the bottom of its shaft. The shaft is now down 60 feet, and the ore body has widened to a little more than 4 feet. There are two as pretty walls as were ever seen in the camp, and it is just 5 feet between them. It looks as though the ore would soon fill the entire fissure.

Work is progressing rapidly on the Golden Drip. The north drift has been run 131 feet, and the new tunnel recently started near the level of Sheep creek is 40 feet in. There have been run altogether 705 feet of tunnels, drifts and upraises. The north drift has been in ore most of the time, and now has a good showing in the face.

A special to the *Miner* says:—It is quite probable the Commander option will be taken up by the Gunnis-Neame syndicate, which is backed by Vivian Gray & Co., one of the leading firms of brokers in the city. The deal depends to a large extent on politics. If the situation in the Levant improves, it is almost a certainty the sale will be closed.

The latest assays from the Dundee mine of the Parker group, in the Salmon river district, are of the most encouraging character. The last one brought over was assayed yesterday, and two samples being taken, one went \$32 in gold, 17 ounces in silver, and 12 per cent. lead; the second \$35 in gold and six ounces in silver. The totals were \$49.82 for the first and \$38.85 for the second.

The Great Western shaft is now down 60 feet and is said to be looking better every day. The shaft is going down on the foot wall at an

incline of about 80 degrees. There is a fine body of clean ore on the foot wall and the whole shaft is in mixed ore. The assays show an average value of over \$16, the last general sample running \$19.20 in gold. There is more or less quartz through the ore and it is of a milling and concentrating character.

A great strike has been made in the Alberta. The ore was first encountered Sunday. When the shot was made in the face of the tunnel for that day a foot of ore was blown out and a solid face of ore was presented. The drill was in ore all day Monday and late in the afternoon of that day a shot blew out five feet, still having ore in the face and no hanging wall in sight. The ore is a fine looking pyrrhotite carrying a considerable percentage of copper.

The shipments of ore from Rossland, last week were only 865 tons, owing to blockades on both railways. The War Eagle shipped 400, Iron Mask 60, and the balance was from the Le Roi. All the ore bins are full again at the latter mine, and it has been compelled to close down again until it can get more cars, all the cars now in the yards having been filled with ore. The blockade on both the Red Mountain and Nelson and Fort Shepard railway is very bad. It is not expected to get the snow slides cleared away for some time.

Recent developments in the Gold Star have been of the most encouraging character. The shaft has now been put down 72 feet and in that distance the ore body was cut through entirely and the foot wall entered, the dip of the vein being greater than the incline of the shaft. A cross-cut was run at the 60-foot level towards the foot wall and the ore found to be about 23 feet wide. It is one of the finest looking ore bodies yet found in the camp. It is low grade, though every ounce of it carries some gold.

In the Evening Star a shaft was put down 30 feet on the vein and was in ore all the way down, and at the bottom. A drift was then started west on the vein and this has been run about 35 feet. There is a fairly good hanging wall, but no foot wall. The drift has had almost a solid face of ore from the start and is in ore now. The clean ore appears to be from 3 to 4 feet wide with heavily mineralized matter on both sides. The ore shows a good deal of arsenical iron and some ordinary pyrrhotite, all in a quartz matrix. The assays are very good. One made a few days ago showed \$115 in gold, but the average is about \$23.

The Monte Cristo has a magnificent showing of ore in the face of the No. 1 tunnel. This tunnel is now in over 600 feet and the face is directly under the shaft sunk near the middle of the claim last fall. This shaft was put down 50 feet and it is 200 feet from the bottom down to the level of No. 1 tunnel. The face of the tunnel is therefore 250 feet below the surface. Depth is being gained very rapidly now and in another 100 feet there will be secured a depth of about 850 feet. It is just 600 feet from the face of No. 1 tunnel to the east end line of the claim, so that there is plenty of room for more than one big ore chute.

An important strike is claimed in the Daly mine which may prove a record breaker. The Daly is on the gulch on the east slope of Record Mountain, and is owned by the Kootenay Safety Mining Co., which was recently incorporated. Work has been going on there, off and on, for over a year and a half, and the company has now a shaft down 65 feet, and a crosscut running west into the mountain of 75 feet. This latter has been running across a ledge of gabro, well mineralized with iron

pyrites, copper pyrites and some galena. Near the bottom of the shaft, where the crosscut begins, ore has been taken from the footwall that assayed \$75. In the crosscut at the beginning of March picked specimens averaged \$44.40 gold and copper. An assay of ore from the new strike made last night showed 72 per cent. lead and 90 oz. silver, or \$103.27 per ton.

(Rossland Miner.)

The ore in the face of the lower tunnel of the Flossie L. is very silicious and looks much like the Jumbo ore. No assays have yet been made.

The ore body in the west drift of the Le Roi is widening all the time and is as solid as ever. It is now over 10 feet wide. The ore in the shaft continues to be about the same width.

The face of the Kootenay and Columbia tunnel continues to be in solid ore. Progress is slow owing to the difficulty of breaking the ore down with ordinary blasts. The ore is very tough and the holes have a tendency to blow out.

The strike in the Commander is genuine. It was made in a short crosscut from a 100 foot drift run east from the shaft on the 100-foot level. The ore was encountered almost immediately after starting the crosscutt to the south. The drift appears to have been run just north of the ore body.

The Diadem Gold Mining company, composed of Toronto capitalists, with William Lount, Q.C., M.P., president, has sent a gang of men to commence operations on their claim, known as the Tailor Boys, which adjoins the Gold Bar in the South belt. Crawford, Anderson & Co., are the company's representatives in Rossland.

(Rosslander.)

The Fourteen Gold Mines Co., consolidated, has let a contract to sink a 100 foot shaft on the Edna mine.

A small smelter with a capacity of 5 tons daily has been erected at Seattle by the Canopy Smelting and Refining Co.

The Rossland and Trail Creek Mining Co. is making arrangements to let a contract for a 100 foot opening in the Southampton, one of the six mines owned by the company. This property adjoins the Deadwood.

A new strike has been made on Bonanza Creek, Alaska, that goes from 10 cents to \$207 to the pan. This surpasses the celebrated Klondike, when claims have been located which yielded as high as \$60 to the pan.

Harry White has resigned from the position of general manager of the Rossland and Trail Creek Co., in order to devote his entire time to the management of the affairs of the Fourteen Gold Mines Co. M. A. Green has succeeded Mr. White as manager of the Rossland and Trail Creek Mining Co.

E. J. Kelly, manager of the Deer Park mine near this city, is here and is about to resume work on the property. The shaft on the mine is now down for a distance of over 100 feet. It is the intention to sink this shaft to a depth of 300 feet. The vein is to be explored by drifts and cross cuts. The intention is to place the Deer Park mine in the list of ore shippers before the summer is over.

The contractor has completed the contract for putting in the machinery in the Red Eagle mine. It consists of a complete lighting, pumping and power drill plant of the most modern make. The mine has a vein of from 4 to 6 feet wide of ore of a high grade and has a bright future before it. As soon as the proper depth is reached levels will be run and then the Red Eagle will be added to the list of ore shippers and bullion producers. From the rapid

Se ing so br da

on su Be for at de

b; O b; e;

T OI B

p t e

manner in which the work is being pushed it will not be long ere this mine begins to ship ore

*** Kaslo.

The Kaslo-Montezuma Mining and Milling Company was organized on Monday last at Seattle, under the laws of the State of Washington.

C. F. Caldwell has on exhibition at his office some fine specimens of high-grade ore, which he brought down from the Carbonate on Wednesday afternoon.

W. H. Cain of Burke, Idaho, has transferred to T. G. Proctor all his interest in the wineral claims Bullion and Mayflower, situated on Goat creek, not far from Bear lake, for the sum of \$225.

O. G. Labaree has secured a bond on the Beaver and two other claims on Beaver creek four miles from the Kaslo and Slocan railway, at the price of \$45,000. There has been a good deal of work done on these properties, one tunnel having been run 245 feet.

It is rumored that a group of claims consisting of the Alpy, Impy, Ceala, Stockholm and Ewalo, situated at the head of Whitewater basin above the timber line, belonging to Matt Oledo, Matt Erickson and C. Bjerkness, had been bonded to the local representative of some eastern partie.

A. E. Cross of Calgary has purchased from E. A. McNaughton of this city his two thirds interest in the mineral claims, Kootenay Star, Treadwell and Democrat, located about one and one-half miles from Sproule's on the line of the Kaslo and Slocan Railway, and between Jackson and Spring creeks.

J. Couch Flanders, of Portland, Ore., has Purchased from J. W. Lewis and L. A. Lemon the two mineral claims Lotus and Duplex, owned by them on the north fork of Woodberry creek, three miles from Ainsworth and a mile from the shore of Kootenay lake. He pays \$3,000 for each claim, or \$6,000 in all.

M. Ediams, acting for Andrew Jardine of this city has sold to Ben Herman, of Spokane, the mineral claim Liberal, which adjoins the Dublin Queen, one of the Northern Belle group which has been taken over by the Jackson Mines Company, and which has the Hon. J.H. Turner, Attorney-General Eberts, George Alexander and Robert Jackson, amongst others, on its directorate.

F. J. Walker, of Rossland, has transferred to the Silver Bear Mining and Concentrating Company his mineral claim Silver Bear, situated about 16 miles from Kaslo, on the south fork of Kaslo creek, and about 500 feet west of the Lily May. Through his agent, J. A. Kirk, Mr. Walker is applying for a certificate of improvements for this claim. The consideration named in the agreement of sale is \$25,000.

A short document has been recorded in the office of the mining recorder, whereby Wilhelm Hansen and Kenneth L. Burnet give O. G. Labaree an option to purchase the Silver Bell fraction, recently located by them on the south fork of Kaslo creek, while engaged in the survey of the Silver Bear, upon the terms and conditions contained in an agreement executed on the 29th March and deposited in the Bank of British North A period in this city.

James C. Ryan, manager of the Antoine in the Slocan mining divisions, and representative in this district for several years of the Messrs. Green, of East Saginaw, Mich., has bought from Edward Jennessen a three-quarter interest in the Great Northern, located on the east side of White Grouse mountain. He pays \$800 cash, and the balance of \$7,000 at intervals until the Whole is paid on December 30, 1898. He will

begin work on the claim as soon as possible, and the prospects are said to be most promising.

The receipts of ore at the Kaslo station of the Kaslo & Slocan railway have again mounted upward during the past week, reaching a higher figure than on any previous week since the completion of the road. The Noble Five Consolidated Company has again been sending forward its output, and the Slocan Star continues to forward a portion of its ore to Omaha by this route. The smaller shippers have also been shipping after a brief respite. A small shipment from the Ibex also enters into this week's returns, although it came down previously. The following are the receipts for the week ending April 1st:

F	
Mines.	Pounds.
Payne Group	634,000
Ruth	360,000
Slocan Star	150,000
Noble Five Group	$131,\!635$
Reco	108,000
Whitewater	90,000
Rambler	60,000
Jackson Group.	30,000
Slocan Boy	27,800
Antoine	26,000
Monteznma	15,500
Ibex	15,000

These make a total of 1,647,935 pounds, or within a few pounds of 824 tons. The bulk of this ore goes to Pueblo, Colorado, and the remainder is divided between the smelting companies from Omaha, Nebraska, to the Puget Sound reduction works at Everett, Washington.

*** Around Vernon.

(Vernon News).

Another small claim, the Pussy Cat, also changed hands in the hundreds. No development work had been done on it.

Last week the Oro Fino mineral claim at Fairview changed hands. The owners were Sheehan, Buchan, Stephens and another, and the purchasers were the Cascade Mining Syndicate.

Mr. Dixon, manager of the Smuggler claim, is getting into very rich rock three feet by eight and one-half feet wide, showing free milling gold visible to the naked eye. It assays over \$800 to the ton.

The directors of the Camp Hewitt Mining Co. have let a contract to Messrs. Hewitt, Craig & Hardy to sink 10 feet and put in 20 feet of cross-cutting in the No. 1 shaft on the Gladstone claim. The work is to be completed within fifty days.

A force of men are at work on the Falcon claim and have now got the shaft down about 20 feet. Very rich specimens of rock are being obtained, and Mr. Latimer will probably put up a small one stamp mill on the property this spring, as the quartz is sufficiently rich in free gold to make it pay even when worked in such a small way.

The splendid gold bearing quartz referred to in our last two issues has been almost eclipsed by further specimens brought in on Tuesday from the Morning Glory Company's claim, the Sarah. The rock was taken from near the surface and has been honey-combed by the action of the air. In the little cells thus formed may be seen many pieces of free gold ranging in size from a pin point to a small pea, while similar particles appear in the pure white quartz, which forms the matrix of the mineral.

Messrs. Dier, Davidson and Russell are prosecuting development work vigorously on several of their claims. A tunnel is being run on the Tin Horn by three shifts of eight hours each. The ledge shows up splendidly Ten assays

give \$47.70 gold to the ton. The tunnel is in 100 feet and 65 feet from the surface. Work on the Fortune is mainly driving two tunnels on two different veins, showing up a large body of ore of a low grade. Eight men are working day and night. On the Fanny Morris they are running a tunnel in 60 feet. This is contract work at \$9.50 per foot. This tunnel will strike the ledge at 145½ feet, per measurement. A tunnel is also being run on the Mammoth, on which four men are employed. The tunnel is in 100 feet and will strike the ledge at a depth of 118 feet. Men are also employed on the Rob Roy, White Swan and Silver Bow. Messrs. Dier & Co., are also working 14 men at constructing a road to the Tin Horn and their mill site, a distance of about one and three-quarter miles—a road that is absolutely necessary before the milling machinery, to arrive shortly, can be placed on the ground.

_{}* Texada.

The general prospects on Texada Island are indeed looking bright, and a prosperous summer is anticipated.

The Texada Mining and Land Company's shaft is down 54 feet, and improving with every foot of depth.

The Van Anda claim is also showing up well, there being at least 50 tons more of ore ready for shipment to the smelter.

The Raven shaft is also deepening with the most encouraging prospects, and they have some ore also ready for shipment.

The Victoria (Raper) claim is also making most satisfactory progress, with the brightest of indications. A cross-cut tunnel is being run to connect with the large vein.

The report published a few days ago in the Free Press about a Victoria company striking a vein with free gold, is corroborated. It was stated that in one place a piece of gold was seen as large and about the same shape as a man's index finger. This claim is near the beach.

_{}* Nelson.

A strike has been made on the White, one of the Poorman group on Forty-Nine creek. The men engaged in stoping ran across several half inch seams which are wondrously rich and thoroughly impregnated with free gold.

A strike of much importance is reported on the Sunset claim on Anderson creek, almost within the city limits of Nelson. No assays have yet been obtained but the ore speaks for itself and will probably run many hundred dollars in gold, silver and copper. The mine was recently sold for \$1,500 by H. G. Neelands to Herbert Cuthbert, manager of the British Canadian Gold Fields.

Cariboo.

Several old Cariboo claims are being re-opened, under more favorable auspices. One of these, on the B. C. ledge, near Barkerville, on which a 100-foot shaft has been sunk, has been bonded to a French syndicate for \$70,000. Ore from another, at the head of Conklin's Gulch, three miles from the town, is being hauled by teams in quantities to keep the reduction works busy. In 1878, three tons of this ore averaged \$30 in gold.

Boundary Creek.

The pay streak on the D. A. has widened out to one foot. The tunnel is now in some 50 feet.

James Punch, ex-M.P.P., is now working on the Boundary Falls No. 2, owned by a Nova Scotia syndicate which he represents. He expects to begin development on the Spotted Horse in Greenwood camp, a claim owned by the same syndicate.

The Rob Roy in Central camp is being developed by the owner, Alexander Wallace, and the vein is looking well.

A large force of men will soon be put to work on the Combination claim in Providence camp. A whim is now being placed in position.

On the D. A., one of the properties of the Boundary Creek Mining and Milling Company, the pay streak now is 14 inches in width and averages over \$200 per ton.

Seven men are now at work on the Canadian in Skylark camp. This claim is owned by Jos. Sutherland, who is giving a Toronto Syndicate a specified interest for one-half the development work. Some very high grade ore has been found here, running as high as 360 ounces silver and \$40 in gold.

Work is shortly to be begun on the Rathmullen group of mines, in Summit camp, between the R. Bell and Volcanic mines. A large force of men will be employed and Carl S. Neilson, of Rossland, will have the management of the development. It is said that fine surface showings exist on these claims, but little work has been done on them as yet.

To day the tunnel in the Mother Lode in Deadwood camp reached the porphyry wall. This tunnel is 247 feet long, 205 feet of which are in ore. The width of the ore body is thus practically 200 feet from lime wall to porphyry. The walls stand nearly perpendicularly and there is every indication that the ore body extends to a great depth. The Boundary Mines company expects to sink a winze from the tunnel to a depth of from 100 to 200 feet. The work done here shows the Mother Lode to have the widest ore body yet actually cross-cut at depth in the Boundary district.

Ainsworth.

In the Pilot Knob group on Toad mountain, one and a half miles beyond the Silver King, Superintendent Hutchinson and a number of men are working on a 5-foot ledge assaying from \$98 to \$104.

On Sunday last the vein on the Star mine at Ainsworth, a part of the property of the Ainsworth Mining and Smelting company doubled in width. It is now 36 inches wide and an average assay gives a result of \$67.70.

The Hall Mines smelter is now treating, daily, from 15 to 20 tons of War Eagle ore, and during the past 8 or 10 days has treated about 20 carloads. Superintendent Johnson states that the ore works finely with that taken from the Silver King.

The Goldendale mine on Toad mountain, adjoining the Democrat and to the west of the Silver King, has struck it rich, and two assays give respectively \$21.19 and \$23.33 in gold and silver. The mine is the property of the Primrose Mining company, which also owns the old Dominion hard by.

Midway.

At Midway, during the last four days of March, 16 mining locations were registered from the Kettle River district. The snow is still deep on the ground.

Quartz Creek.

E. Charles, timber agent of the Nelson & Fort Sheppard railroad land grant, has returned from the Salmon river country, and he gives a glowing account of the new town of Quartz Creek and of the mines in that vicinity. He visited the Tennessee, and says the reported strike is correct. The ore looks much like the

War Eagle ore. Mr. Charles also visited the Black Cock, Ymir, Alabama and Elise, all of which have good ore and seem to be very promising mines.

Salmon River.

The Parker Group is situated on Bear Creek, about two miles from Quartz. The shaft is now down about 75 feet and is giving employment to eight men. The ore at this depth is of a very fine quality, and in all probability when once they get in machinery so that work can advance more rapidly it will prove a paying proposition. At present the ore is drawn up by hand and this proves to be a very slow process of working at that depth.

SULMAN BROMO-CYANOGEN PROCESS.

THERE seems now to be no doubt, says the special correspondent to the Toronto World, who has just returned from a visit to that district, that mispickel ores of Hastings county readily yield to treatment by the Sulman bromocyanogen process. This at least is the conclusion I have come to after enquiring into the operations going on at the Deloro gold mines. Six months ago, when I visited this property, the Canadian Gold Fields Co., Ltd., of London, Eng., the owners, were engaged in erecting their mills, installing their plant and otherwise, at a total expenditure of some half million dollars, preparing for active development work. But now-mark the difference-they are regularly turning out gold bricks. But what appears to place the question of the success of the Deloro enterprise beyond peradventure is the fact that the syndicate are just now adding big blocks of mineralized land to their already extensive holdings of property. Were they not absolutely assured of the succees of their project they would not be taking such steps. Only the other day they paid \$1,500 for a mispickel proposition held by Tom Farrell, and it is believed that they will, before the week is out, take up options they hold on a number of other properties in the neighborhood.

It is exceedingly difficult to obtain official information concerning the doings at the Deloro mines and mills. Messrs. A. J. G. Swinney and Pickard, the manager and chemical expert, respectively, of the syndicate, maintain the proverbial English mining man's reticence regarding their company's affairs, and refuse to admit outsiders to their shafts and mills, but from some of their employees I have managed to procure some interesting particulars of what is being done.

At the mines, a mile-and a-half from Marmora station, three shafts are down a considerable distance—one of them nearly 200 feet—upon the main vein. Two gangs of about 40 men each, or 80 in all, are working night and day above and below the ground, and turning out ore as fast as may be. In addition to these miners the company have 25 prospectors looking over the adjoining lands under option. The miners, it may be here stated, are not working for daily wages, but are sinking these shafts on the contract system at so much per foot.

The transportation of the ore from the dump to the mill, a mile-and a half distant, is likewise done by contract. Six teams are at present hauling from 50 to 55 tons per day to the crusher, and the daily tonnage is shortly to be increased to 75 tons, pending the construction of the proposed tramway from the mine to the mill. This and other teaming being done in connection with the other mines in the district are forming a welcome addition to the weekly revenue of many North Hastings farmers.

And now, to come to the mills themselves, a collection of several extensive buildings located within a stone's throw of the Marmora station

on the Central Ontario Railway. About 30 men are here employed, night and day, in operating two crushing and pulverizing plants. The mill, which is kept going all the time, crushes 26 tons every 24 hours, and the other, which is run at intervals, crushes at the rate of 2 tons per hour, or 48 in a day.

So far three lots of pulverized ore have been put through the leeching vats, that is to say, three complete mill runs have already been made, and as a result it is estimated that in everyday work 89 per cent. of the gold contained in the ore is saved.

The value of the ore seems to vary considerably, as will be seen by what follows. The first run gave, it is understood, nearly an ounce, or about \$16 to the ton; the second over an ounce and a half, or \$26 to the ton, while the third resulted in a saving of between three and four ounces, or upwards of \$60 to the ton. The ore used in the second and third tests must have been picked lots.

It may be added that from the third run, concluded on Saturday last, the syndicate secured a gold brick worth \$600.

These statements and the news that the company are buying up more property will prove encouraging reading for those interested in the mines in mid-east Ontario.

ALIENS EXCLUDED.

A SPECIAL to the Mail and Empire from Victoria, B.C., gives a report of a Committee of the Legislature which if carried into effect will revolutionize the mining laws of the province:—

That British Columbians have not forgotten the blow aimed at Canadians in the famous alien labor clause of the Corliss amendment, has been evidenced in a striking manner by the action taken during the past few days in the Mining Committee of the Provincial Legislature. This important body has for several weeks had under consideration an amendment in the mining law of the province.

Suggestions have been pouring in upon them from all quarters, and after sifting these the majority of the committee have signed the report recommending that hereafter "aliens which may be interpreted as specially referring to American citizens, shall be prohibited from taking up mining claims in this province.

Heretofore no restrictions have been placed on American enterprise, and even with the red flag of the Corliss amendment before them, the committee would not go the length of forbidding the ownership of claims by Americans.

Another important amendment adopted by the committee provides that persons making an "adverse" must prove that the first location has been improperly made, the original locator having heretofore been required to establish his position.

Still a third section of the majority report provides that anyone obtaining a Crown grant to mineral property is by it empowered to purchase from the Government all surface rights at \$5 per acre. These changes practically revolutionize the mining law of the country, and will provoke the hottest debate of the session when laid before the Legislature.

Friends of The Canadian Miner would do us a kindness to mention in writing to any of our advertisers that they saw the advertisement in our Journal. There are very many men, who from temperament, occupation or otherwise do not do so. There are advertisers who only measure the value of advertising by what they actually see, and cannot see further. This is not the true way to judge the value of advertising. The quiet mention of an advertising medium may do good to the medium.

he Wm. Hamilton Manufacturing Co.

MANUFACTURERS OF

Gold Mills, Wet and Dry Crushing Silver Mills

Leaching and Chlorinating Plants

Hoisting and Pumping Machinery

Smelting Furnaces, Etc., Etc.

(Under License from the E. P. ALLIS COMPANY, Milwaukee, Wis.)

BRANCH OFFICE:

30

ts.

en

ip n

r. hе

nd

hе st

n

se

m. vθ

hθ

of

ill

٧-

en

us

as

he he

8

al

nt

re. ,, ng

ed. e^{d}

d-

bÿ

1is

rt

nt

1r-

ıts

ly

ny

ny

011

of

nd

uθ

ANCOUVER, B.C.



PETERBOROUGH, ONT.

¶ontezuma,

"Purchase Mague, close to Slocan Star-stock advances to 7.c. April 20, Bonanza."—Montezuma Gold Mining Company.

The above telegram received April 14th by the Company's Brokers. uma is a good stock—it will make you money. The Montezuma now own three first class mines. The Retaliation, adjoining beer Park mine, and having the Deer Park veins; the Golden West, Salmon River, and Mague, in Slocan.

Buy now before, the rise. Only a few shares can be sold at present price.

8. WRIGHT & CO., 99 Bay St.

(LIMITED LIABILITY)

AUTHORIZED CAPITAL, \$1,000,000, IN \$1 SHARES.

(Absolutely Non-assessable.)

have been developing day and night since last October and our thendent, F. C. JOHNSON, an expert, now guarantees to us a mine, rich one at that.

are placing 50,000 shares of the Treasury Stock (marked CIAL"), on the market at 20 cents per share, upon which Company are guaranteeing a yearly dividend of 10 per Der annum on the allotted price of the stock.

though we expect to pay much larger dividends in the meantime out of Profits of their mines.

This stock must be sold before the 1st of May next. for a Prospectus, etc., to the Company at Berlin, Ont., or to

SSRS. WYATT & CO., Stock Brokers, Canada Life Building, TORONTO.

NING EXCHANGE HOTEL PORT ARTHUR, ONT.

ESTABLISHED 1869.

POST OFFICE BOX 212.

The best \$1 a day house in town. Keeps the best of stock on hand. reliable information of mining properties.

Employment procured for miners. Also have a number of good mining properties for sale.

Plans, maps and specimens can be seen.

- - Proprietor. W. J. SCHWIGLER,

A. A. NEWBERY.

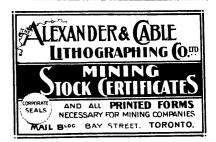
NEWBERY & GRIFFITH, DEALERS IN MINES,

JAMIESON BLOCK, SPOKANE, WASH.

We make a Specialty of all classes of work for Mining Companies . . .

Murray Printing Co.

GLOBE BUILDING



MICHIGAN MINING SCHOOL.

a Specialty of sof work for sompanies.

Printing Go.

Building Goods.

Bui

RAPID PROGRESS OF THE

Gold Quartz

Free Milling, Mining and Development Co., Ltd.

The Company has secured a group that promises to be the richest in the far-famed Manitou, which has been justly styled The Richest Gold Fields on Earth.

This group comprises four very rich mining claims, south of C. P. Railway and one mile from the nearest point on the C.P. Railway, near Wabigoon. The Company is prepared to develop as soon as the season opens up.

We are confident of a prosperous future for the stockholders in our great enterprise, and ask intending investors to note the progress of the GOLD QUARTZ as stage by stage it shall attain to the front line in the front ranks of the development companies of to-day.

Only a limited number of shares will be sold at the present price, 10 Cents, after which the price will be advanced.

Send for circulars and reliable information to the Company's Head Office, and address all communications to the

"Gold Quartz Free Milling, Mining and Development Company of Ontario, Ltd."

4 VICTORIA STREET, TORONTO.

LEGAL CARDS.

EDGAR, MALONE & BIRD,

Hon. J. D. Edgar, Q. C. E. T. Malone. J. F. Edgar. J. Edward Bird.

Barristers, Solicitors, Notaries, Etc. RAT PORTAGE, ONT.

Toronto Office:---TORONTO GEN. TRUSTS BUILDING.

HEARN & LAMONT

Barristers, Solicitors, Etc.

Mining and Company Laws a Specialty.

Offices, 47 Canada Life Building

'Phone 1040.

Toronto, Ont., Can.

FRANK R. POWELL Barrister, Solicitor, Etc.

YORK CHAMBERS, - TORONTO.

SPECIALTIES: Commercial and Mining Laws Prompt attention given to Government Departmental Work, Cable Address: "Powsol."

FOWARD MEEK,

...BARRISTER,...

SOLICITOR, NOTARY PUBLIC, ETC

SPECIALTIES: Incorporation of Companies and Corporation and Mining Laws.

MAIL BUILDING,

TORONTO, ONT., CANADA.

KERR, GLADMAN & KERR.

BARRISTERS, Solicitors, etc., 1341 Hunter Street, Peterborough. First door west of Post Office, Peterborough. MONEY TO LOAN Wm. Kerr, Q.C, F. D. Kerr, B.A., F. W. Gladman.

Stratton & Hall

BARRISTERS, Solicitors, etc., Peterborough Ont. OFFICE - Corner of Hunter and Water streets, over new Bank of Commerce Peterborough.

W. A. Stratton, LL.B.

DENNISTOUN, PECK & STEVENSON.

BARRISTERS, Solicitors and Notaries. OF FICE-417 Water Street, Peterborough, MONEY TO LOAN.

E. A. Peck. R. M. Dennistoun, A. Stevenson

A. P. POUSSETTE, Q.C.

BARRISTER, Solicitor, Etc., 379 Water Street, Peterborough.

O'CONNELL & O'CONNOR.

BARRISTERS, Solicitors, Etc. OFFICES at 1341 Hunter Street, one door west of Post Office, Peterborough. MONEY TO LOAN, L. V. O'Connor, B.A. Daniel O'Connell, B.A

ALLAN McLENNAN

Barrister, Solicitor, Etc. Notary Public, Etc.

RAT PORTAGE. - ONTARIO.

R. W. DeMOREST,

Untario Land Surveyor.

Civil and Mining Engineer, DRAUGHTSMAN, VALUATOR, ETC.

SUDBURY, ONT.

Surveys, Plans, Descriptions of Properties, etc., promptly executed. Timber limits and mining claims located. Mining properties examined and reported on and fully developed.

Room 6,7 & 8 Johnson-Washburn Block.

W. M. NEWTON,

Customs Broker,

es and Mining Stock Broker, Fire Insurance, Notary Public.

Assisted by Edwd Baillie, Expert Accountant 52 Columbia Ave., ROSSLAND, B.C.

SMITH CURTIS,

CONVEYANCER, Etc. MONEY TO LOAN ON IMPROVED REAL ESTATE. Low Rates. Easy Terms.

Office up-stairs in 2nd block east of Grand Union Hotel, ROSSLAND, B.C.

Cowper-Coles & Johnson, MINING BROKERS. **AGENTS** AND INSURANCE.

Agents Cassel Gold Extracting Co, Quebec Fire Assurance. Birkbeck Investment Security & Savings Co., of Toronto.

Columbia Ave., - Rossland.

WALPOLE ROLAND.

Civil and Mining Engineer.

REPORTS, SURVEYS, ESTIMATES. AND DEVELOPMENT.

REFERENCES:

Engineering and Mining Journal, New York, The Canadian Mining Review, Ottawa, and The Mining Journal, London, England.

CONSULTING ENGINEER.

OFFICE: LA SEINE RIVER, ONT Cable Address, "ROLAND," At Code.

ROBBINS & LONG.

ASSAYERS AND CHEMISTS.

PRICES FOR ASSAYING.

Copper only\$2.00	Zinc	\$3.00
Gold and Copper. 2.50	Sulphur	3.00
Gold only 1.50	Aluminum	3.00
Silver only 1.00	Antimony	5.00
Gold and Silver. 2.00	Arsenic	5.00
Lead, fire assay 1.00	Nickel	10.00
Lead, wet assay 2.50	Cobalt	10.00
Silica 2.50	Coal Analysis	10.00
Iron 2.50	•	00

Ten or more samples from same party in any one month, 30 per cent. off list prices. Five or more brought in at one time same discount, Special attention given to samples by mail.

OFFICE WITH THE REDDIN-JACKSON CO. ROSSLAND, B.C.

WM. E. DEVEREUX,

Civil Engineer, Provincial Land Surveyor and Notary Public.

Office over Weeks. Kennedy & Co.

COLUMBIA AVE., - ROSSLAND, B.C.

Cable Address, "Mining, Rossland."

MOYNAHAN BRADY ENGINEERS and

MINING OPERATORS.

Mines Opened-up and Developed. P. O. Box 174, ROSSLAND, B.C. J. J. Moynahan. James Brady, M.E.

WALTER C. ARCHER,

Mining Agent and Stock Broker. Quotations on all Stocks by Letter or Wire.

LALONDE & RODIER BLOCK, P. O. Box 246. ROSSLAND, B.C.

Hilliard House

LOUIS HILLIARD, PROPRIETOR.

This Hotel is known from the Atlantic to the Pacific as Rat Portage's most progressive house; one that has kept fully abreast of the times.

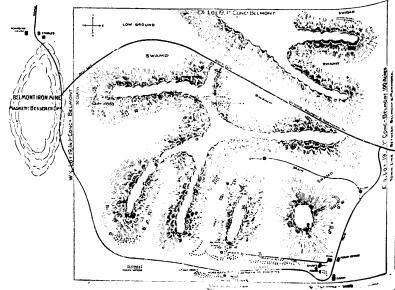
The Largest and best Equipped Hotel of the Lake of the Woods.

Largest stock of Foreign and Domestic Wines, Ales, Lagers, Mineral Waters. Best Brands of Whiskies, and the largest stock of Foreign and Domestic Cigars West of Toronto.

---MAIN STREET-

Rat Portage, Ont.

Plan showing the E 1-2 Lot 19, in 1st Con., Belmont Township, in County of Peterboro', Ontario, Canada, the property of the Ledyard Gold Mines Co., Ltd.



In 1893 Mr. H. P. Brummel, the Mining Engineer of the Geological Survey of the Dominion of Canada, made a thorough inspection of the mine and pronounced it entirely free trongeric, and a good paying ore; also a number of good sized veins which have all the appearance of true fissure veins.

T. D. LEDYARD

57 COLBORNE STREET,

Dealer in MINES and MINERAL LANDS. TORONTO, CANADA.

SPECIALTIES: High grade Bessemer I on Ores. LOW GRADE GOLD ORES.

Canada is rich in economic minerals. 110 miles east of Toronto is a large deposit of free iron ore suited to make the highest grades of tool steel, being rich in iron and very free impurities. Into this Belmont mine a Railway has been built which connects with The Can Pacific Railway and The Central Ontario Railway, giving easy access to Lake Ontario, of the ore can be shipped to any point on the great lakes. Adjoining the Belmont iron the property of the Ledyard Gold Mines Co., (Ltd.), in which are several veins of quartical training free gold and auriferous pyrites, on which considerable development work pone. These mines can bereached by all rail route, in about five hours from Toronto.

INGERSOLL ROCK DRILL CO.

Rock Drils For Tunnels, mines and quarries.

STRAIGHT LINE, DUPLEX AND COMPOUND

AIR COMPRESSORS

Stone Channelling Machines, Coal Mining Machines, and Complete Plants of Mining Tunnelling and Quarrying Machinery.

64 St. James Street,

Montreal.

MINING AND MILL MACHINERY.

Steam Engines, Rock Crushers, Boilers, Derricks, Steam Pumps, Water Wheels, Brass and Iron Castings of every description.

ALEX. FLECK, - - VULCAN IRON WORKS, - - OTTAWA.

FRASER & CHALMERS

CHICAGO, ILL., U.S.A.

....Manufacturers of....

MINING MACHINERY

Stamp Mills, Smelters, Engines, Boilers, Riedler Air Compressors and Pumps

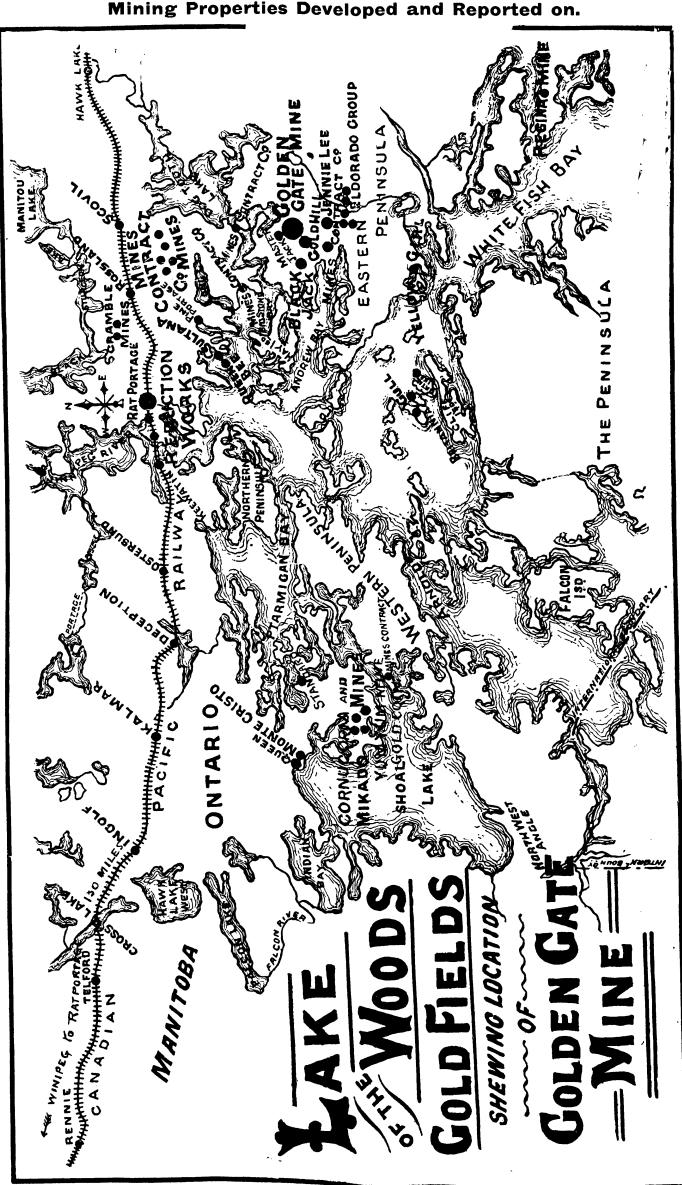
Otto Tramways a Specialty.

PERFORATED METALS, RIVETED STEEL PIPE

ETC., ETC.

Write for Prices and Particulars on all Class of Mining Plant.

ining Brokers, Etc. H. AHN & CO.; ROBT.



MONTREAL Choice Mining Properties for Sale in the Lake of the Woods, Seine River, Manitou and all known Rich Districts. Buildings, TORONTO---and 411 Board of Trade PORTACE --- 75 Canada Life Building, Offices: RAT

Information relating to Canadian Mines Furnished

HIGHEST AWARD TO Vinolia Soap

SOLD :::::

ALL OVER:::

THE WORLD:





FOR Sensitive Skins

Vinolia

GUARANTEED HARMLESS.

CENTS PER BOX **"你我我我我我我我我我我我我我我我我我我我我我我我**



A Plastic Emollient Cream

Vinolia

Shaving

Stick.

CAUSES NO BLOTCHES.

Does not leave the Skin Leathery and Shrunken.



Price,

MINOR SKIN AILMENTS. A SOLD ALL OVER THE WORLD.

Kathmullen

CONSOLIDATED MINING AND DEVELOPMENT Incorporated under the Imperial Act, 1862. COMPANY (Limited)

ROSSLAND, B.C.

Authorized Capital Stock \$2,500,000, in Shares of \$1 Each, par value. Vendors' Shares pooled up to August 15, 1891' 1,000,000 Shares in Treasury.

LIST OF OFFICERS AND DIRECTORS:

President and General Manager-W. C. McDOUGALL, Rossland, B.C. Vice-President-Dr. H. D. BURRITT, Rossland, B.C. Secretary-Treasurer-J. M. O'TOOLE, Rossland, B.C. W. D. McMILLAN, Rossland, B.C. A. W. FRASER, Rossland, B.C. W. J. WHITESIDE, Rossland, B.C. Superintendent of Company's Mines-C. S. NEILSON, Rossland, B.C. Consulting Engineer-HARRY GAGER, Rossland, B.C. Solicitors-ELLIOT & WHITESIDE, Bankers-BANK OF BRITISH NORTH AMERICA.

PROPERTIES.—The Company own outright, free of all claim and good title, a group of TWELVE claims, aggregating six hundreds, in the famous Kettle River mining division of Vale District D.C. acres, in the famous Kettle River mining division of Yale District, B.C., viz.:

Rathmullen, Glasgow, Trafalgar, Westward Ho, Lansing, Ben Hur, Malta, Rob Roy, Gibraltar, Helen Ray, Ione, Nannie

SCOPE.—The operations of the Company are not to be confined to the twelve which they now own. It has the fullest possible powers ugh its charter of a development company in the broadest sense. through its charter of a development company in the broadest sense.

Extracts from report of Mr. Harry Gager, mining engineer (whose full report appears in prospectus):

There are at least six well-defined veins running through this group, varying from six to one hundred and thirty feet in width, some which have been traced for over a mile. * * * The vein in the Glasgow was cross-cut from the footwall for a distance of one hundred and thirty feet without encountering the opposite wall of the ledge. * * * In my opinion it is only a matter of development when Rathmullen group will rank among the best, as it is at present among the greatest in extent, of British Columbia mining properties. February 17, 1897.

Extracts from report of C. E. Huff, M.E. (full report in prospectus):

I wish to say, in conclusion, that I have examined this group closely, and find the trend of the formation and ledges which show up of property to be in a direct line through the Rathmuller group from Property to be in a direct line through the Rathmuller group from Property to be in a direct line through the Rathmuller group from Property to be in a direct line through the Rathmuller group from Property to be in a direct line through the Rathmuller group from the Rathmuller group the property to be in a direct line through the Rathmullen group, from Brown's Camp to Summit Camp, and that my investigation brought me to the conclusion that at least brought me to the conclusion that at least

Six of These Twelve Claims will Make Mines.

While ore undoubtedly will be found on every claim within the group, I have not during my thirty years' experience in the mines of term America examined a property that I can more emphatically recommend as a second investment of the second Western America examined a property that I can more emphatically recommend as a safe investment than the property of the Rathmullen Consolidated Mining and Development Co., Ltd., North Fork of Kettle River, B.C.—Feb. 16, 1897.

The Company offers for a few days THE FIRST issue of TREASURY STOCK at 12½c. per share, fully paid and absolutely non-sable. Purchasers of this block will have the full benefit of the received in the state of the received at 12½c. assessable. Purchasers of this block will have the full benefit of the raise in price sure to take place in the Company's stock, as a limited number of shares only are to be sold at this figure. number of shares only are to be sold at this figure.

Stock will be issued in the order in which applications are received.

All applications for stock or information should be addressed to the Company's broker,

WM. C. FOX, Mining Broker,

Telephone 2765

21 Adelaide Street East, Toronto

THE CANADIAN MINER.

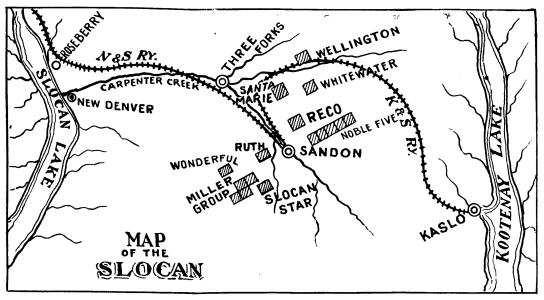
Vol. 1.

APRIL 17, 1897.

No. 14.

AUTHORIZED STOCK BULLETIN.

								ER)
"J Ureek	1,000,000	1 (JU	0 10				
ie Mack nbo. lley Creek.	500,000	1 (0 13	YaleZilor	1,000,000	1 00	
Mack	1,000,000	1 (0 60		1,000,000	1 00	Õ
Queen ie ie Mack	700,000	1 ($0.021 \\ 0.121$		1,000,000	1 00	0
: Wueen	1,000,000	1 (0 52		2,000,000 1,000,000	1 60	l ŏ
o O.	500,000	1 (0 04		2,000,000	1 00	l 0
COIT	1,000,000	1 (0 45		500,000	1 00	Ö
" (Cripple Cheels)		1 (or.	0 20		1,000,000	1 00	0
rospecting G. and M. Co	1,250,000	1 (70	0.10		1,000,000	1 00	1
estors Prospecting G. and M. Co	300,000	1 (0 10		1,000,000	1 00	0
estors Prospecting G. and M. Co	1,000,000	0.2	95	0.30^{2}		500,000	1 00	0
nestake.	1,000,000	1 (nn l	$0.03\frac{1}{2}$	lett - Designede	1,000,000	1 00	0
ther Bell h Ore nestake.	500,000	10		0 17	The Industrial Mining and Dev. Co.	240,000	0.30	0
ther Bell h Ore	1,000,000	1 (0 07		250,000	1 00	0
ther Roll		i		0 20	St. Paul	500,000	1 00	0
at Western Mutual nsard ther Bell	1,000,000	iè		0 10		1,000,000	1 00	0
Hope Lat Western Mat Western Mutual Maked Mutual	2.500,000	liè		0 15	Smuggler Spokane-Kaslo	1,000,000	1 00	0
at Western	1,000,000	i		$0.16\frac{1}{2}$	Smuggler	⁻ '900,000	1 00	0
110De	500,000	î (0.10	Slocan Star Smuggler	1,000,000	1 00	$\mid 0$
den Gate Min and Day Co	300,000	1 (00	1 50		1,000,000	0.50	$\frac{1}{2}$
Ten Cacho	500,000	1 (1 75	Cariboo	1,000,000	0 10	0
and Silver Mines Doy Co	1.000,000	1 (0.20	[C12]	500,000		1
a whartz	1,000,000	1 (0 10	Gilmon Rell	1,000,000	1 00	
i milis.	1,000,000	\$1 (0 10	O Pill		1 00	$\perp 5$
a EXploration Co	1,000,000	£			La Maria (Slocan)	1,000,000	1	1 2
a side	500,000	1.0	- 1	5 00	b Five	1,500,000	1 00	Ĭŏ
mania trude d Exploration Co	1,000,000	1 (0 15	s 1 Dod Monntain	1,500,000	1 00	0
ey 'mania trude d po	1,000,000	5 (0 20	l is a lima Cold Mining and Devi Cod	1,000,000	1 00	1 0
hequer ey 'mania	1,000,000	_		3 50	170 17 Loo	2,500,000	1 00	ĺ
ning Star. Shequer	1,000,000	1 (0 10) * 3	1,000,000	1 00	0
eka Con. ening Star.	500,000	1 (0 15		1,200,000	1 00	1 0
erprise lei Group (Preferred)		iè		0 10	Poor Man	2,500,000	1 00	0
T' Group (Profound)	1,500,000	10		0.75	Princess	500,000	1 00	0
Prise	1.000,000	1 (0 20	_ *	500,000	1 00	0
	500,000	1 (00 +	0 21	T 70	1,000,000	1 00	
	1,000,000	1 (0 08	This are saint	500,000		0
	1,000,000	1 (0 10	lo 1 - Dor	700,000	1 00	l ŏ
Mining Quality	1,000,000	1 (Out and Ivanhoe		1 00	l ŏ
Ste Nest Stern Mining Syndicate		25 (0 093	L O. Kamio (FOID BIRIDS	250,000	1 00	Ιŏ
lie Side Nest Stern Mining Syndicate	750,000			25 00	Old Imageidae	1.000,000	1 00	0
er Point.	1,000,000	id		0 15		1,000,000	1 00	0
er Park		1 (0 21		1,000,000	1 00	0
- 4 Foint	1,000,000	1 (0.48		1,500,000	1 00	0
Lack	\$1,000,000	\$1		0.09		1,000,000	1 00	0
acopia	£100,000	£	1	7 50		1,000,000	1 00	1
eueration Mines Day Co	2,500,000	1 (0 10		1,000,000		1 0
Torigated Sable Care 1	1,000,000	1 (1,000,000	1 00	lŏ
180lidet 1	500,000	1 (0 10	i se to Osioto		1 00	ŏ
umbia and Ontario. nmander Isolidated Sable Creek	750,000			0 20		1,000,000	1 00	0
^{ora} do umbia and Ontario. umander sodia	1,000,000	i		ŏ 10	l warle	750,000	1 00	0
		i		0 12	Minnehaha	1,000,000	1 00	0
Tuua	1,000,000	î		0 26	Mines Dev. Co	1,000,000	1 00	0
100 M. C. C	800,000	i		0.50	Lagrana Thora (10	2,500,000	1 00	0
a Mutual	2,500,000	1 (00	0 15	Lastina Group (Slocan)	\$1,000,000	$\begin{bmatrix} 1 & 00 \\ 1 & 00 \end{bmatrix}$	0
winia.	2,500,000	1 (00	0 10	laserri de	£250,000	£1	7
ie Con	1,009,000	1 (00	0.10	as Thomas	1,000,000	1 00	0
	1,000,000	1 (00	0 04		1,000,000	1 00	0
Canadian Cala maia	2,500,000	1 (00	0 15	T I I I I I I I I I I I I I I I I I I I	150,000	0 25	0
e dolder.	1,000,000	1 (00	0 14	triand Cold Mining and Dev. Com	1,000,000	1 00	0
11.66	3,000,000	1 (00	0 09	1 x +1 1 1 1 1 1 1 1 1 1 1 1 1 1 1 1 1 1	1,000,000	1 00	1 .
Three adholder.	500,000	1 (0.20	1 x T) 1	2,500,000		Ιó
ington Con nockburn Three	1,000,000	1 (0 10		1,000,000	5 00	7
ington a	1,000,000	1 (0 11	T. L. Hopold	1,000,000	10 00	2
ington Con.	\$1,000,000	\$1 (IT - * topox (London)	1,000,000	1 00	Ö
Perta .		a. 1	nn l	\$0 13	Kootenay-Cariboo Min. & Invest. Co		1 00	10
			-		A.T	2,500,000	\$1 00	\$0
_	Capital.	<i>P</i>	Value.	Market Price.				
rume of Stock.		Par	ន	Harket Price.		Capital.	Par Value.	Market
/Vitana · C (Yi)								
Name of Stock.	Authorized	٦.	3	Æ 5	Name of Stock.	Authorized	Par Zalue	1 2



Miller Creek Mining Company

	DIRECTORS.
A. J. ROSS,	Vice-President Exchange National Bank, C. H. THOMPSON, Vice-Pres. "Wonderful Group" Mining Co.
J. M. ARMSTRONG,	. Treasurer LeRoi Mining Co. H. C. BELL, Secretary "Wonderful Group" Mining Co.
W. C. JONES, .	Member of Congress. E. J. FIELD, . Manager "Wonderful Group" Mining Co.
	F. A. DAVIS, Superintendent Summit Mining Co.
	OFFICERS.
President,	C. H. THOMPSON. Treasurer, A. J. ROSS.
Vice-President	J. M. ARMSTRONG. Secretary.

J. M. ARMSTRONG. | Secretary, . H. C. BELL. CAPITALIZATION.

Capitalization at 1,000,000 Shares of \$1,00 Each, with 400,000 SHARES Appropriated for Treasury Stock.

Shares fully Paid-Up and Non-Assessable.

THE PROPERTY.

It owns in fee the three claims known as the "New Springfield," "Sampson," and "Wonderful Fraction," comprising in all about 130 acres of mineral land, directly adjoining the famous Wonderful Group Mining Company's property in Slocan Mining District, West Kootensy, B.C., only one and one half miles from the town of Sandon, in the very heart of the Slocan country, which stands without a rival in mining history; and so far every prospect which has been systematically developed has proven a mine. Among the most noted of which are the "Slocan Star" with its record of \$300,000 paid in dividends, and its shares with a par of 50 cents, are eagerly sought for at \$2.60. The "Reco" with its \$150,00 paid to shareholders, and its shares with a par of 50 Alamo" with their \$135,000 to shareholders; the "Goodenough," "Noble Five," "Payne Group," "Ruth," "Wonderful Group," "Reed and Robinson," the "Whitewater," "Wellington," and a host of others,

SITUATION.

SITUATION.

On the mountain lying south of Carpenier creek and close to the town of Sandon is the "Slocan Star." next west is the "Ruth," next west is the "Wonderful," and adjoining this on the west is the "Miller Creek" properties. The Wonderful has extracted a large amount of ore from surface workings by hydraulic mining, and in prosecuting this work their tail race down the steep mountain side has cut a large strong vein (see Field's R-port) which courses directly through the entire length of the Miller Creek property, and should it continue that far would give us over 3,000 feet of this heretofore unknown vein, and in that distance This vein, and that exposed by the work on Miller Creek, make this group of claims have great prospective value.

This vein, and that exposed by the work on Miller Creek, make this group of claims have great prospective value.

Title to the property is perfect and lies absolutely in the Company. It was passed upon by W. C. Jones, Attorney General will unquestionably be issued during the summer of 1897.

Adjoining as it does directly on to the Wonderful on the north and east, it ought to have the same veins and character of ore first five carloads of ore shipped by them (since which time they have shipped many additional cars of like ore).

SMELTER RETURNS.

SMELTER RETURNS.

DATE.	TO WHOM SHIPPED.	TONS.	NET PER TON.	NET PER CAR.
1896 July 28 August 4 4 8 10	Tacoma S. & R. CO. Puget Sound R. Co.	18.197 21.211 15.897 16.165 15.952	\$ 87 07 99 47 95 98 99 30 102 14	\$1,392 95 1,871 28 1,346 52 1,420 66 1,449 92

TRANSPORTATION.

The Canadian Pacific Railway track is within one-fourth of a mile of the Miller Creek Company's property; down hill. Easily reached by a gravity tram. Kaslo and Slocan Railway at Sandon, one and one-half miles distant. A good trail is now built to the property from the wagon road on Carpenter Creek, and can be easily and cheaply converted into a wagon road.

DEVELOPMENT.

DEVELOPMENT.

There is about one hundred feet of work done where Miller Creek crosses the vein and a few prospect holes.

Where Miller creek crosses the property it has made a deep gorge, and exposed the vein at the point described by Mr. Field; it is here the company propose doing the first work, and they will be enabled to drive both east and west on the vein and gain conwhich if supplied will enable the work to be done in one-half the time required by hand.

While the company does not claim to have a developed mine, they do believe they have a very valuable property and one of debt, and with the assurance that all money received from the sale of treasury stock will be honestly and judiciously expended in by investors, and those who buy this stock now and hold it until the property can be developed, will undoubtedly find themselves

Following is a letter from Richard Shea, Esq., superintendent of the Rambler-Cariboo property, giving his opinion of the

H. C. Bell, Esq., Sec'y Wonderful Group Mining Co.,

31-312 Hyde Block, Spokane, Wash.

Dear Sir: - Yours of February 12th at hand. You must excuse my delay in answering as I was away when it came.

I beg to report as follows on the New Springfield, Sampson and Wonderful Fraction: - There are two (2) ledges running across the Springfield, namely, the Queen Bess and Palmetto which I sold the other day.

My opinion of the property is that it is as good a prospect as there is in this country.

Hoping to hear from you soon, I remain, yours respectfully,

RICHARD SHEA Sunt. Rambler-Cariboo.

RICHARD SHEA, Supt. Rambler-Cariboo.

A limited number of Treasury Shares are now offered at 7½c. per share. Apply to COULTHARD & CO., Mining Brokers, 28 VICTORIA STREET, TORONTO.