

the Chinese Ferrang squaren of war-ships attacked and shelled the Japanese troops who were marching upon Port thur, the troops having taken a road near the coast. The Japanese fleet came to the assistance of the troops and a s not yet known detectives know

to the public. The detectives know to the public the confession which they

jomething from the confession which they will not yet divuige. This girl Ford is, as The World describ-ted yesterday, sexually perverted. Physi-ially she is a woman, but on the mental ide she has all the characteristics of a man, and this is organically manifested in the shape and size of her feet and hands, the set-up of her body and in her chest development. The medical uthorities which describe these cases of exual perversion show that the women who are thus characterised have an in-ordinate desire to masquerade in men's slothes, to do things that men do and in the way that men do them, to go who are thus characteristed have an in-ordinate desire to misquerade in men's flothes, to do things that men do and in the way that men do them, to go about horses, to be engaged in men's oc-rupations and to be manish under all possible circumstances. This girl Ford got on and off the street cars like a man and was aby-word to all the street car drivers and conductors in this re-spect. She smoked, she chewed, she drank; she swore, she bit, she shaved ine kept a razor, and carried it. She always possessed revolvers, she could handle them like a man and was an gx-pert shot. Like women similarly tharacterised she was soldier-mad and on a day when the volunteers and voild follow them all over the country, climb fences and run after the bands and member, as a boy chorister, and share member, as a boy chorister, and share the shalt of a woman she often hands men's clothes on beneath. The Priorisma Marder. Another characteristic of these people who are thus sexually perverted is their won a fer thus sexually perverted is their the westwood hoys had said some of the Westwood hoys had said some thing derogatory to one of the Misse clarks. All those present said they did not believe it. The girl was so insistent that the young man said. "I'll co and

bight to have been a man. Even when in the habit of a woman she often habit of a woman she was moth a set all provided by the she between the state would not keep away from Packdale, for more than one cause, as will be subsequently developed in this article, for many people in Parkdale believe that the young make a false statement and then she asid it was Frank usubs beren years ago.
 Mather characteristic of these persons and to fondle veils, bonnets and the like and since they rivel in blood. This woman is sexually perverted in the relation of a sent y little of the girl. The she was was for women's elothes to write with her blood-dipped fingers of the barks and thins woman is was not a good many find the sense of the woman's whole histor and the she was not, as a tailoress, a good mainar import.
 But all this does not go to show that she was not, as a tailoress, a good more of norder deal believe the servent, for the servent or was rectaed as core or more volumes was short on the night that she was not, as a tailoress a good metic work that she was not a good servent, for the kine instruction in the kine was not as a tailoress, a good and that she was not a state instruction in the servent or the shorts. The strange manish tricks and propensities and they show who has a tailores the show was not as a tailores to the woman's whole histor and they are nordinary woman, there was rectaed as core or more volumes was short on the night that showing in which the is second to remay was an inordinate derive the kine was nore they have have have that wowe dy the server that the showid

The end during the fight and ran anison
 The end of the field the version comparison of the version comparison comparison of the version comparison of the versio

bineens. All furs have been reduced to wholesale prices for the rest of this month, and, as experienced shoppers will' see, the reduction is a very considerable one, when it is remembered that all Dineens' furs are of the highest quality and undoubted style. Ladies will find special bargains in case multiplication of the special bargains in

Well Known to Frank Westwood. There is no getting about the fact that youg Westwood and his boy com-panions were well acquainted with and frequently came in contact with Clara Ford. There is reason to believe that she carried on her mannish propensities to their knowledge. One of them had her picture taken in men's clothes, They were about the barns playing-this four dying beside him. He had left his hom at 9.80 the previous evening, say-in their teens-she must have indalzed. They knew of her love for revolvers and her dexterity in handling them. One

defenders were demoralized the sight of the volunteer lying to the attack. The citizen so thur, the troops having taken a road hear the coast. The Japanese fleet came to the assistance of the troops and a desperate fight took place between the Chinese and Japanese warships, the re-sult of which is not known. The chinese battleship Chen-Yuen became useless during the fight and ran ashore in trying to avoid the torpedoes at the entrance to the harbor of Wei-Haji-Wei. London, Nov. 22.-The Globe prints a despatch from Hiroshima, stating that advices have been received there from China which it is intimated that it is the intention of the Chinese Govern-ment to offer an indemify of 100,000,000 taels and also defray the expenses of the war as one of the condition of peace.

the wirious ceremonies over the body of the late Car.
 the late Car.
 Preparing For the W-dding
 St. Petersburg, Nov. 22.—Arrangements have been made for the werding of the late crans.
 St. Petersburg, Nov. 22.—Arrangements have been made for the werding of the tite, and at every point of vantage the data two trunks were resciled by him procession will visit Kazan Cather to the real total. The wind ware been made to the corrony the form a data ware winds ware decided to the warike effect.
 No fear ared be caterony the fraction of the bat.
 Aringen Meiel.
 Aring of the arise the out in force on the wark the advance from the south to the wind the detectives ware to be lever that the trans detective ware the diffect of the ward coats made a secontry laid was the ware the advance from the south to the first state advance from the south to the first state advance from the south to the south as a more the out in force law, the sight mass and a scenter with bright glints of gold, as the real coatarments.
 Aring the advance form the south to the first was doubt the south as a made, secontrements, way, the sight mass and accountermotia and and the advanced to the ward the south as a first darma the one of the south as a for the ward coat the ward the south as a for the darma oreal the advanced to the ware the first state advance to the

ble be seen and a second after the roll of ity <u>A Magnificent Spectacle.</u> There was no point in the field that it, spectator. On all sides snap-shots of the war's alarms were to be gathered. A of the war's alarms were to be gathered. A ble ing for dear life up some steep wooded the ing for dear life up some steep wooded the trees. At another time the red-the trees at another time the red-the trees. At another time the red-the trees. At another time the red-the trees at anoth

Continued on Third Page.

CKER IN TORONTO? dine Young Man Commits Suicid HIS ALLEGED FRIEND SAYS THAT

A LLEGED FRIEND SAYS THAT HE IS NOT. N-w York Despatch Which Does Not Guide Come Up to the Truth-Meygret Knows Decker, and Says That That Gentleman Stole Meney From Him Also. From New York the following dis-From New York the following dis-

MILLER BROWN: We're running her wide open now, night and day.

Tiresomely Beautiful. Quinn's present array of neckwear is so bewildering in its multiplicity of de-signs and coloring that one may be for-given for saying that it is tiresomely beautiful to look upon. It is said that neck-stocks for gentle.men are sold at only one store, and that one is Quinn's, 115 King-street, west. Another desirable article that is sold exclusively at this noted place is the Crown suspender. Anybody who has worn this suspender would not take another maka as a gift.

ted place is tur-ted place is tur-would not take another make as a service of protector. The Carrison Dinner. The Carrison Dinner. The Annual Thanksgiving garrison din-ner was held at Webb's last evening by the officers who had taken part in this was His Worship Mayor Kennedy. Coll. Otter made a short speech, in which he expressed himself as highly pleased with the movements of the day and the gen-eral appearance of the troops. Songs and dancing were also indulged in "by those present. Ackes and pains are often the result of ingesting Trutt Frutt is an about the were y form. Take

Music at the Metropolitan. The Thanksgiving services at the Me-tropolitan Church included strong musi-cal programs in both the morning and evening. Mr. W. E. Fairclough, Mr. George Taylor and Miss Norma Reynolds were among those who contributed to good musical numbers.

First-Class Cooking Banges. Fifteen Collars. Wheeler & Main, 179 King East

Reception to Dr. Oronhyatekha Buffalo, Nov. '22.-The Independent order of Foresters this evening tendered reception to Dr. Oronhyatekha, of To

nal trip to the Pacific Coast.

THOMAS B, BEED SAXA THE PROPLE BELIEVE IN IT. Pungent and Telling Criticism of the

that the interests of the locality were suffering by reason of the inefficient rail-way service, that negotiations from fime to time with the Metropolitan Railway Company had failed, and that the only alternative now remaining was the open-ing of a new highway, parallel with Yonge-street, and calling upon the Town Council to take action in the matter. It was also moved by Mr. John Hoff-man and seconded by Mr. H. MacCarthy, that the ratepayers present expressed the hope that after the council had obtained all needed information and hefere sub-Democratic Party, in Which the Beasons of Its Downfall Are Pointed Out-Protectionist Facts Have De molished Flimsy Free Trade Theories

hope that alter the council before sub-all needed information, and before sub-mitting any bylaw for the assent of the monart councers, the Metropolitan Rail-

Mr. Thomas Moore moved and Mr. A.L.

mitting any bylaw for the assent of the property-owners, the Metropolitan Rall-way Company may have come to some arrangement which will do away with the necessity for the new road. After addresses from Messrs. Thomas Moore, A. L. Willson, R. Harper, Dr. Hodgkins, P. W. Ellis, J. Miller, Hill, Jackes and Dunbar, obh resolutions were arried unanimously and the meets ing concluded.

WILL MERT IN TORONTO.

National Fraterial Congress Will Visit Canada in 1895.

Buffalo, Nov. 22 .- The last day of the Convention of the National Fratern Convention of the National Fratern Congress was marked by a tribute courtesy to Canada and a Tomplime to the Canadian Queen City, Toronto k ing selected as the place for holding t next congress, which meets in Novemb 1895. A paper by Dr. Oronhyatekd on "Fraternal beneficiary societies

on "Fraternal beneficiary societies vs. old line insurance companies," was order-ed printed. The next congress will con-yene on the third Tuesday in Nov., 1805

The Turk is Consoriou

ith-Vienna, Nov. 22.—The Turkish authori-ties have seized on the Trontier most of the English, French; Russian, German and Greek newspapers of issues from Nov. 14 to 18 inclusive, containing accounts we of the Armenian atrocities. Very few of the papers of the dates mentioned got into Turkish territory. If we have wisdom for two years we done all that lay in our power. The sound y context to low a sound y is cannot commence.
While in the long run this may be wised.
This country is in favor of the doct.
This country is in fa

We are Canadian agents far De Venoge

We are Canadian agents far De Venoge & Co., Epermay, France, for their Vin d'Ete Champagne. tl is the purest and best light champagne ever sold in Can-ada. We are allowed to give hames, of some of the best connoisecurs in Toronto, who are using it regularly as to its quality. In buying it you are not paying fancy prices for the label. We sell it at \$16 per case quarts, and \$18 pints. Wm. Mara, 79 Yonge-street.

by facts and s for example, t. by McKinley bet the same consumer gets be by American de by American waich is an be same the process and company of Merry Makers. It promises to be a good show. The ad-mission has been placed at 10 and 20 cents, so all can attend. "Cool" will American glass worth 20 per cent. more and every inch of it made by American labor, I show something which is an ever-present answer to all the theories of the world.

And every luch of it made by American labor, I show something wnich is an ever-present answer to all the theories of the world. Tried to Br-ak the Safe. Bedford, Que., Nov. 22.-A daring at-tempt was made by three burglars to blow open the safe of the Eastern Town-ship Bank of Bedford this morning. They did not secure anything, as they only succeeded in blowing off the combina-tion lock and could not effect an en-trance into the vault. Tebes anglgamated Concert Committee the Queen's Own Rifles and East To Crickst Club are to be congratulation as Miss Nellie Gathony, the great as Miss Velle Gathony, the great camada's favorite elocutionist; Mrs. I whose return from New York will be towned organist, for their monster tainment in Massey Music Hall on C mes afternoon and evening.

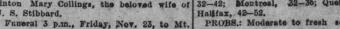
Fair and Mild.

Minimum and maximum temper Calgary, 20-36; Qu'Appelle, 14-28; ind. 28-38; T

PROBS.: Moderate to fresh south westerly winds; generally fair and n

STIBBARD - At Crescent-avenue, Eg-linton Mary Collings, the belowed wife of J. S. Stibbard. Barry Halfax, 42-52.

Fetherstophaugh & Co., patent solicito and experts, Bank Commerce Building, Toror DEATHS.



STIBBARD - At Crescent-avenue.

Personal. Mr. Charles Cluthe has returned from

Beaver Plug is the old reliable gentle-

a) reception to Dr. Oronhyatekh ronto, chief ranger of the or has been in attendance at the congress in this city.

TORONTO WORLD FRIDAY MORNING. NOVEMBER 23 1894 THE

success was owing to his determination not to defile himself with the meak/rom the King's table. His religion bore trans-portation. He was the same in the palace of Babylon as in the palace of Jerusa-lem. He withstood the first temptation and kept faithful. Weak-kneed Christians would have told him to lay aside his re-ligion accupies. A man in the States to me: "Well," Mr. Moody, "you wit says in the scriptures, 'When at tome. do as the Romans do.'" (Lauch

ow it says in the scriptures, 'When a ome, do as the Romans do.'" (Laugh 27.) Have you any of this kind in Car

ARTICLES FOR SALE

ts under this head a cent a word ATS AND FURNISHINGS-FOR VARIET ned with e ngs try Dixon's.

TICE TO THE MEMBERS OF THE Toronto Hunt Cinb, We have a lice Difference for the state of the sta Riding Boots, finest quality, e Hall, -187 to 139 King-LIVERY SLEIGHS FOR SALE AT J. Teevin's, 50 and 54 McGill-street. XON'S, 65 AND 67 KING WEST, SELL Hats, Waterproofs, Underwear, Hosierv, s, Shirts, Neckwear, etc., at exceptionally cash prices. Your patronage solicited.

DOLLARS REWARD-LOST PRO ly on Saturday, Nov. 17, at Rosed Ground, Gold fobseal, motto, "So m. Return to Mr. Jarvis23 Kingstr

EDUCATIONAL

ARKER'S SHORTHAND SCHOOL, 14 KING

ROOMS TO LET

CONVENIENCE AND SINGLE ROOM convenience. 18416 Mutual-street.

BUSINESS CHANCES

GOOD BUSINESS CHANCES-WILL Il contents of Paisley. House, Napanes, 57 man. Will also sell or rent Douglas Tamworth, furnished. For particulars E. Douglas, Napanes.

MUSICAL.

W. NEWTON, TEACHER OF BANJO Guitar and Mandolin, Private lesson ugh instruction, Clubs conducted reason on, Clubs Studio: Nordheimer's, 15 King-s . to 5 p.m. Evening lessons onl 6 Irwin-avenue, off Yonge-street

MARRIAGE LICENSES. S. MARA, ISSUER OF MARRIAD

BUSINESS CARDS. HN FLETCHER, CONTRACTOR-VALU idings, 30 years and. 55 Wellesley THE YOUR FURNITURE AND PLANC the Lester Storage the city. 369 Spadine OAKVILLE DAIRY-478 YONGE-STREET guaranteed pure farmers' milk supplie stall only. Fred Sole, proprietor.

FURNACES.

RONTO FURNACE AND OREMATOR Company, Limited, 8 and 10 Queen-stree Tel. 1907. Headquarters for all styles of ag, steam, hot water and hot alr. Repair

MESMERISM AND HYPNOTISM DROF. HALFPENNY, PHYSICAL DIRECprivate instructions in otism; guarantees to bek. 151 Yonge-street.

ART.

W. L. FORSTER, PUPIL OF MONI Bougereau. Portraits in Oil, Pastel, etc. 5, 81 King-street east.

K ENNY'S CELEBRATED HAIR RESTORER —The most effective purifying and beau-trying hair remedy in the world. Prepared and oid at 3704 College-atreet, Toronto, and for sale ying hair remed id at 87016 Colle

BILLIARDS.

HEMICAL IVORY BILLIARD AND POOL EMICAL IVORY BILLEASE Balls-Chemical ivory balls are superior in respects to elephant ivory. They are as clastic, and will not break, crack or ak. They are precisely the same weight as best quality of soft Zanzibar ivory; they are they changes of temperature; they are

THE TORONTO WORLD NO. 83 YONGE-STREET. TORONTO. A One Cent Morning Paper SUBSCRIPTIONS.

on, by the year on, by the month y included) by the y y included) by the m HAMILTON OFFICE.

Arcade, James-street north WHOLESALE NEWSDEALERS. F. W. Beebe, 391 Spadina-avenu George Messer, 707 Yonge-stree Mrs. Moriarty, 1426 Queen west.

energy that in a great flame passes off in the shape of heat is vastly greater than in the electric lamp. An electric lamp of a given capacity has a light effi-ciency 18.8 times that of a gas flame, chell girl, and she got a slash, but not a with the same amount of energy. Al- deep one, for her pains. Freda meanwhile

lowing for the loss of energy in the various transformations from 'the gas

aple one in its way of sadism, with HE WILL STAY TILL MONDAY the sexes reversed. It was a case of love so perverted that it went to mur-der, and after the crime she saw no reason for repentance or remorse. The murder VANGELIST MOODY WILL HOLD FOUR MORE MEETINGS.

nan was Freda Ward and loved her. That the latter was insane o the degree that she was fitted for rowd in Massey Hall Thanksgiving After an asylum everybody who knew her would have laughed to scorn. She was noon-Continued Conversions-Motorony-Dani 1 th Prop man's Test sane in all other things at least, but the Young Man's Model-Lecture

she loved Freda, loved her passionately, and dominated over her like an evil spirit. She demanded that the latter run away from Memphis to St. Louis and be married to her, but this Freda refused to do, although it is said that she loved Freda, loved her passionately,

ings he has yet held. The singing was refused to do, although it is said that

The latest project for developing cheap a bitter, isy day in January, two years illuminant, but to develop electricity as an isy out a bloody and dramatic one that for out to develop electricity as an isy out a bloody and dramatic one that is spirited chorus, "Marching on"; then the goad engine. The ward gill was picking her way to the steamboat to Gold Dust, her elder sister and two girls friends on the superior light efficiency of the incandescent electric lamp over the isy sidewalk in company with the gas flame. Even in the former the greater portion of the applied energy, is waste to date the superior light efficiency of the energy necessary to produce light alone a bloody many of the best men deves of the eity, but who did not seem to energy that in a great flame passes offin for the applied the tore, were supported in the made exceedingly cheap. But the energy that in a great flame passes offin for the ware supported to be way and the set were supported in the superior light efficiency in the reader size and two girls friends on the support of the energy is day and the steamboat to for the energy is day and the support of the energy is down and the support of the energy is down and the

Precious Saviour, may I live, Only for Thee! Spend the powers Thou dost give, Only for Thee! Be my spirit's deep desire, Only for Thee! May my intellect aspire, Only for Thee! All Who Call Are Saved.

with the same amount of energy. At lower produced through the gas used in a gas engine, it is found that for every candle power produced by consuming gas in a burner direct there aan be produced through the intermediary of the gas engine, dynamo and incandescent lamp 2.57 candle power from the same gas. In Germany and England the utiligation of gas in this way is now very exten. Sive While in America the apolication of which had been enacted, and nothing was

For the same gas.
In German and Engliad the utilisation of gas in this way is now very otten in the same gas.
In German and Engliad the utilisation of gas in this way is now very otten in the same gas.
In the same gas.
In yet common, it has been made in any been hands, and been enacted, and nothing was in the transformed and the spise listching under the window.
Some poole get in the data was will be the hands along the same same similar at any reported in nearly all cases. Carries the the cost of electric light at the the former the same same similar the same sinceres the same sincers the same sincers the same similar the

The reason why the introduction of this description has introduction of the been on the extensive scale that their economy would naturally promote appears to be that nobody has made a Boys' Hand-pegged Lace Boots, sizes 1 to 5, Ger Our Saturday price 600, regular \$1.25. "Professor, why is Pallas Athene con-sidered the goddess of wisdom?" "She was the only goddess who did not marry."-Fliogende Blatter. Youths' Hand-pegged Lace Boots, Gents' Boston Calf Hand-pegged Lace Boots, Boots, For Our Saturday price 80c, regular \$1.50. For Our Saturday price 8

GUINANE BROS Saturday **Chrysanthemum Show** Shoe Bargain Day.

Store will be open. To-PROMENADE CONCERT THIS EVENING. Morrow (Saturday) until 10 o'clock p.m. Admission 25c. - Children 15c

GRAND OPERA HOUSE. You'll find new tall Boots. Shoes and Slippers on the Bargain Tables to-morrow, at prices that have never been approached—even by us. Every department is over-

stocked and Saturday Shoe Bargain Day must make a clearance. clearance. We'll give you an oppor-

tunity of purchasing winter Next week-CITY CLUB BURLESQUE CO. Dan- footwear at, in many in- ACADEMY Matines

stances, less than the cost of manufacture.



we can get government contracts. (More laughter.) Perhaps they belonged to a lodge. They paid Daniel the highest compliment—there was nothing against See the Boots, see the Shoes see the Slippers-that's all could be said of D. L. Moody. Daniel had been Prime Minister, but he never put his we ask.

These Prices Need No Commen

Our Saturday price 70c, regular \$1.2

been Prime Minister, but he never put his nephew into office or friends in for fat jobs. (Laughter.) The speaker described Daniel's praying and the spies listching under the window. Some people get into bed and throw the clothes over their head when they pray. (Laughter.) "What are you laughing at; you do the same thing. We are all a pack of cowards. More than 10,000 peo-ple would become Christians in Toronto within 24 hours if they had not the fear of man before their eyes. Ladies' Polish Gost Lace Boots, slip sol

Ladies' White Kid Opera Slippers, high Our Saturday price 85c, regular \$1.25. Ladies' White Kid Sandal Slippers, high Our Saturday price \$1. regular \$1.50. Ladies' Polish Calf Lace Boots, J. D. King

& Co., special, Torour Saturday price \$1,25, regular \$2.50. Ladies' Dongola S-Strap Slippers,

Our Saturday price \$1, regular \$1.75. Ladies' Astrachan Dongola But Boots, creased vamps, patent leather and quarters, Kempson & Stevens,

-Our Saturday price \$1.90, regular \$3 Ladies' American Kid Buttoned Boots, atension soles, Grey Broa, Syracuse, Dur Saturday price \$2.25, regular \$4.

Ladies' Curiso Kid Buttoned Boots, ex sension soles, hand sewed, Edwin C. Burt

Our Saturday price \$2.50, regular \$5. Collector—Say, look here, I'm tired of calling here about this bill. The debto —Well, I'm mighty glad to hear it.-Ladies' Felt House Slippers 12c; German Felt Slippers 15c; Royal Cordinette Slip-pers 22c; First Quality Croquet Rubbers

are Ink.

Weekly

To-Night, To-Morrow Matinee and Night. THE FAMOUS ACTOR LOUIS ALDRICH IN MY PARTNER. Next Week-A SPECIAL DELIVERY. Tip. Misses Vicuna Kid, Button, Spring Heel, or Heel Misses' Dongola Strap Slippers, Dongola Tip, Spring Heel CORINNE WEEK NOVEMBER 19. Sherman & Morisey's "A Jay Oircus " A Novelty At Last. Evening-15c to 50c. Matinee-Best seats 25c callery 15c. Next-SAM T. JACK'S CREOLES

Dr. A. CONAN DOYLE

MANY CUSS WORDS

Will be indulged in by competitors when they read this LIST.

Regular price 75c. es' American Kid Button, Pa-

tent tip, opera toe Regular price \$1. adies' French Dongola Button, McKay Flexible, Dongola pointed

..\$ 35

hand

13

Ladies' 75c Black Overgaiters Ladies' Toilet Slippers, hand turn Ladies' Black and Colored Vesting

GEORGE MCPHERSON. Canada's Greatest Shoe Store. SS YONGE-STREET.



If there's any better than ours we want to get it for our customers.



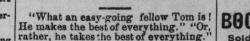
Corner of Czar.

12,000 PAIRS - OF -

BOOTS AND SHOES

-Boston Transcript.

BITS OF MERRIMENT. Tel. 3255.



447 Yongest.

CANADA LIFE BUILDING

A. C. NEFF. Chartered

BUTTER! BUTTER

4531 Yonge-street, opposite College-street

best place in town to buy b

Auditor, Assignee, Etc. Tel. 1040.

TAKE A NOTE OF IT-

I've moved my office to

AMUSEMENTS.

LAST OPPORTUNITY

Pavilion

Open until 10 p.m.

The English Novelist, in his READINGS AND REMINISCENCES. Massey Music Hall, Monday. IPan open to-day. Reserved seats 50c and 75c. Admission 50c. There's a Reason Why Harry Webb's bread delivery the largest in the city. Try a loaf and you will find It out.

Polish Goat Buttoned Boots, sli Telephone 3907.

Atlanta Constitution.

Sold during the past 12 month and trade still increasing. WHY?

Because our Goods give satisfac-tion, We don't advertise any BAITS, but we give the people Bargains every time, Gents' Overshoes Si. Ladles' \$1, Children's 75c. Gents' Rubbers 40c. Ladles' do. 30c, Children's 20c. Boys' and Girls' School Boots in great variety. Don't forget the address 36

Dominion Shoe Store. Jinkbots-You complain of the expense of a typewriter : why don't you have your wife do it? Henpeck—I can't dictate to my wife.—Syracuse Post. Corner King and George-sts.



the use of the Wilkinson Truss B. LINDMAN.

"You must go to bed, now, dear. You know the chickens all go to roost with the sun." "Yes; but then their mam-ma always goes with them."—Boston **Medical Men Endorse**

> THE CALEDONIA SALINE WATER

As the best sold in Canada to-day. Of

grocers, hotels and J. J. MCLAUGHLIN. 153 Sherbourne-St.

> LET. TO Sample Rooms on Scott and

-Wellington-sts. Offices on Adelaide-street E. also

Flaton Scott-street.

Rent to suit. Apply to JOHN FISKEN & Co., 357 23 Scott-street.

DIVIDENDS

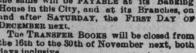
THE BANK OF TORONTO,

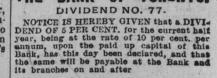
Saturday, the lit day of December Next THE TRANSFER BOOKS will be closed from the 16th to the 30th days of Novem-ber, both days included. By order of the Board.

(Signed/ Board. (Signed) D. COULSON, 55555 General Manager. General Manager. The Bank of Toronto, Toronto, 24th Oct., 1894

E. S. CLOUSTON. General Manager. Montreal, 16th Oct., 1894.

A tragedian recently playing "Rich-ard III." in a small Kentucky town was waited on after the show by an honest farmer, who said that "if the genel"m who wanted a horse was still in the same mind he would like to make a dicker with him."-Truth. Mesars. Stott & Jury, Chemists, Bow-manville write: "We would direct attem tion to Northrop & Lyman's Vegetable Dis-covery, which is giving perfect satisfaction to bur numerous customers. All the preparations manufactured by this well-the markets." Worms cause feverishness, moaning and restiasaness during sleep. Mother Grayes' General Manager, The Bank of Toronto, Toronto, 24th Oct., 1894 BANK OF MONTREAL. Monsein the current half-year, and that the same will be PAYABLE at its Braking Honse in this City, and at its Branches, on and after SartBAAY, the FIRST DAY OF DECEMBER next. By order of the Board, E. S. CLOUSTON,





He—Although you are engaged to me you don't treat me a bit better than you do Dick. She—How selfish you are I'm engaged to him, too.—New York Wibbles—There seemed to be a re-gular rain of ballots against old Gotrox on election day. Wabbles—Yes; his name was mud in spite of his dust.— Buffalo Courier.

Mr. Snapp-Is the gentleman in the next room a somnambulist? Landlady -Gracious goodness, no; for genera-tions back they ve all been Baptists.-

Chicago Inter-Ocean.

"I'd like to find out how I have of-fended Harry." Madge—Hasn't h call-ed this week? "Yes, but he only bid me good-night six times last ^snight."—Chi-cago Inter Ocean.

Passenger-Mercy on us! A robber has held up the train ! Robber-Don't be alarmed, gentlemen. Just throw the porter off and the train can proceed !-

"Have you ever loved another, Tom?" said Miss Gush to her in-tended. "Certainly," replied he. "Do you wish written restimonials from my previous sweethearts?"-Harper's Bazar.

"Yes," she said, "I'll give you your breakfast if you'll chop down that 'tree for me." "Madam." Meandering Mike replied meekly. "I don't want ter git out o' my class. I'm no Gladstone. Neither am I a George Washington."-

Washington Star.

the market." Worms cause feverishness, moaning and here restlessness during sleep. Mother Graves' rid Worm Exterminator is pleasant, sure and it. effectual. If your druggist has none in stock, get him to procure it for you.



	TH.	E TORONTO	WORL	D FRITA	Y MORNING, NOVEM	BER 1894		2
CITY OF TORONTO, County of York,		RD I (Contin				IContinued.	WARD 1Co	ontinued.
TO WITH		Division No. 2	2. 	1	Divi	sion No. 2.	Division 1	10. 2.
By virtue of a Warrant, as subjoined, issued by the Mayor of the said City of Toronto, and bearing date the Sixth of Sep- tember, one thousand eight hundred and ninety-four, for the collection of arrears of assessments or taxes due upon the un- dermentioned Lands in the said City, all such being patented Lands, I shall	Description of Property te be Sold for Ar- rears of Taxes.	Name of Person Assessed as Or or otherwise. Years in Arrea	Amount of Taxes Afreats Charges for Com	Charges for Ad tiging. Total	of of Description of Property to be Sold for Ar- to be Sold for Ar- rears of Taxes.	Tears in Arreas Amount of Taxes Arreara, Arreara, Arreas A	olion pescription of Property to be Sold for Ar- to be Sold for Ar- rears of Taxes. MAN State Taxes and to employ to be sold for Ar- rears of Taxes.	Amouth of Taxes Arrears Arrears for Comm sion.
	78 Block A, plan 549, 55 x\3, blocking, east end of Austin-dyonue Geo	1890 1891 1892 W Badgerow 1892 1890	2 95 07	2 00 _ 5	50 Lot No. 30, plan 702, 50 x 136, west side Cur- Sam S Mut zon-street A R Riches	1 1893 11 65 79 2 00 34 44	130 Lots Nos. 00 and 04, plan 360, 60 x 125, south side Gerrard-street	90 91 92 93 207 11 • 17 9 00 914 28
	 237 Lot No. 21, plan 557, or M 8, 25/x 120, east C side Brooklyn-avenue M 150 Lot No. 15, plan 557, or M 8, 25 x 120, east F side Brooklyn-avenue T 	1800	2 26 1 80	2 00 76	06 116 Lot No. 23, plan 702, 50 x 136, west side Cur- G H Smith zon-street	1893 12 48 81 2 00 35 21	136 Lot No. 2, plan 907, 20 x 96, south side Gerrard- F. A. Miller 189 street J. Y Smith 189	90 91 92 93 56 24 / 40 2 00 59 64
	or M 3, 25 x 120, east F side Brooklyn-ave U 19C Lot No. 16, plan 557, or M 8, 25 x 120, east F side Brooklyn-ave U	1900	2 56 1 81	2 00 76	 I16 Lot No. 24, plan 702, 50 x 136, west side Cur- G H Smith zon-street	th 1893 32 49 81 2 00 65 30	136 Lot No. 3, plan 907, 20 x 96, south side Gerrard- F. A. Millor 188 street	0 1 12 12 13 56 25 1 40 2 00 59 65
And upon the Following Day or Days until the Sale	 side Brooklyn-ave U Lot No. 17, plan 557, or M 3, 25 x 120, east z side Brooklyn-ave U 	1000	2 56 1 81	2 00 76	 ³⁷ Zon a too, west side Cir- G H Smith ³⁷ Zon a treet George Smith ³⁷ Il6 Lot No. 26, plan 702, 50 x 136, west side Cir- G H Smith ³⁷ Zon a treet	1893 32 49 51 2 00 80 50 1889 1891 1892	122 Lots Nos. 35 and 36, plan 7 360, 60 x 100 north side Gerrard-street Maria Allen 189	90 91 92 93 206 90 5 17 8 00 214 13
	190 Lot No. 18, plan 557, or M 8, 25 x 120, east E side Brooklyn-ave	1890 1891 Henderson 1892	2 40 1 81	2 00 76	116 Lot No. 27, plan 702, 50 x 136, west side Cur- G H Smith zon-street	1880 / 1891 1892	138 Lot No. 26, plan 907, 20 x 96, south side Gerrard- street	2 2 3 56 27 3 40 2 00 59 67
and the second sec	190 Lot No. 59, plan 557, or M 8, 25 x 120, west tide Brooklyn-avenue	1890 1891 1892 • A Rupert., 1893 1890	1 04 177	2 00 74	81 116 Lot No. 28, plan 702, 50 x 135, west side Cur- G H Smith, zon-street	1880 1891 1892 1893 32 49 81 2.00 35 30	138 Lot No. 27, plan 907, 20 x 96, south side Gerrard- street	2 2 3 66 z/ 1 40 2 00 59 67
DI I OBEIC AUCTION,		1891 1892 1893 36 1889 1890	73 92	2 00 39 0	 ⁷ ⁷ ¹¹⁶ Lot No. 29, pian 702, 50 x 136, west side Cur- G H Smith. zon-street George Smit 	1880 1891 h 1892 h 1893 32 49 81 2 00 35 30	264 Lot No. 21, plan 907, 20 x 96, south side Gerrard- street Alfred Wright 189:	2 1
to pay such arrears, together with all charges thereon, unless	 237 Lot No. 80, plan 557, or M 8, 25 x 120, west side G. Brooklyn-avenue W 189 Lot No. 96, plan 557, or M 8, 25 x 120, west side 	189C 1891	23 1 80		200 Lot No. 12, plan 702, 50 x 137, east side Cur- Sam S Mut zon-street A R Riches.	ton 1890 8 11 20 2 00 10 31	217 East part block C, plan 188 744, 235 x 100, south 189 side Gerrard-street, be-G. S. Macdonald 189 tween Logan and Carlaw J. L. Playter. 189 avenues	9 0 1 2 3 /06 34 19 91 2 00 418 29
City Treasurer's Office, City Treasurer. September 6th, 1894.	Brooklyn-ave	and it.	30 1 40	2 00 09 7	200 Lot No. 11, plan 702, 50 x 137, east side Cur- Sam S Mut zon-street A R Riches.	ton 1890 8 10 20 2 00 10 30	1884 1894 402 Lot No. 1, Plan 40 E, 35 James Pape 1893 x 55. south side Gerrard- W. Creeiman 1893	
LANDS IN ARREARS FOR TAXES.	Brooklyn-avenue JI 85 Lot No. 49, plan M 15, 20 x 110, north side Bir- tle-avenue A	1889 1890 1891 Kinnard 1892	35 33	2 40 15 6	323 Lot No. 38, plan 40 E, James Pape. 30 x 140, east side Car- W. Creelman law-avenue	1889 1890 1891 1891 1892 1893 72 65 1 81 2 00 76 46	street J. D. Spears, 1895	3 132 42 3 31 2 00 137 73 9 6
WARD NO. I.	95 Lot No. 26, plan M 15, 20 x 120, south side Bir- Di tle-avenue	1890	86 99 01 77	2 00 42 8 2 00 33 7	5 325 Lot No. 39, plan 40 E, James Pape 30 x 140, east side Car- W Creelman law-ayenue J. D. Speal	1880 1890 1891 1892 1892 1893 72 65 1 81 2 00 76 46	402 Lot No. 2, plan 40 E, 30 James Pape	2 80 10 2 00 2 00 84 10 9 1
Division No. 1	90 Vacant land, 248 4-12 x 199, south side Battye- street, now known as lots No. 9, 10, 11, 12, plan 62 E, and block /2,	1889 1850 1891 1892		1. 1. 1. 1. 1. 1. 1. 1. 1. 1. 1. 1. 1. 1. 1. 1. 1. 1	324 Lot No. vu, plan 40 E, James Pape 37 5-12 x 140, east side W Creelman Carlaw-avenueJ. D. Spear	1880 1890 1891 1892 * 1893 66 21 1 65 2 00 69 86	403 Lot No. 3, plan 40 E, 30 James Pape	2 5 79 10 4 97. 2 00 53 07
Description of Property Land Start Land Land Land Land Land Land Land Land	plan 756, in rear	1889 1891 1892	11 13 25	2 00 545 3 2 00 221 5	79 Lot No 22, plan 657, 60 x 130, north side Cypress- avenue	1889	403 Lot No. 4, plan 40 E, 30 James Pape	79 10 1 97 2 00 55-07
Annount Arears Charges	99 Lot No. 2, plan 740, 30 x 120, west side By- ron- ave., formerly Ross street	1869 1891 1892 M. Foley 1893 104	62 2 61	2 00 109 2	94 Lot No 14, plan 657, 67 11-12 x 130, south side Cypress-avenue, now two Julia Smith. houses thereon Mrs Armstro	1889 	404 Lot No. 5, plan 40 E, 30 James Pape x 100, S side Gerrard W Creelman street	79 10 1 ⁹ 97 2 00 85 07
avenue Arthur F. Lobb 1893 118 21 2 95 2 00 123 16	99 Lot No. 5, plan 740, 30 x 120, west side By- ron-ave., formerly Ross- street Mrs	1889 1891 1892	62 2 61	2 00 109 2	128 Lot No. 11, plan 657, 60 x 130, south side Cypress- avenue	1890 1 1891 1 1892 71 43 1 78 2 00 75 26	404 Lot No. 6, plan 40 E, 30 Jamos Pape 1891 x 95, south side Gerrard W. Creelman strdet	79 10 1 97 2 00 83 07
SC Lot 70 x 132 east side James Murray 1891 Carisw-ave, south of Wm Merritt 1892 Eastern-avenue Arthur F Lobb 148 22 3 70 2 00	 Lot No. 71, plan 740, 30 x 100, east side By- ron-ave., formerly Ross- Sus street	an Murliss 1890 aus Murliss 1893 98	32 2 40	2 00 102 7	128 Lot No. 12, plan 657, 60 x 130, south side Cy- press-avenue	1890 h., 1891 h., 1892 71 48 1 78 z 00 75 26	405 Lot No. 7, plan 40 E, 30 James Pape x 70, south side Gerrard- W. Creelman street	79 15 1 97 2 00 83 12
705, SO x 119, east side 1890	51 Lot No. 72, plan 740, 30 x 100, east side By- ron-ave., formerly Ross- Sus street	1890 1892 1893 1893 1889 1889	83 2 48	3 00 102 7	129 Lot No. 13, plan 657, 71.7-12 x 130, south side (Cypress-avenueChas. J. Smith 98 Lot No. 57, plan 740, 30	1390 h., 1891 1892 85 14 2 13 2 00 89 27	street	78 98 1 97 2 00 #2 95
37 Lots No. 9 and 10, plan 339, with house thereon, 1882 60 x 100, east side Car- 1882 1890 Isw-avenue, south of Jas Murray 1890 23 2 00 11 76	corner Paul-street Ren 56 Part lot No. 2, plan 550, 66 x 80, east side Broadview-avenue N E cor. First-ave	1890 1891 1892	È,	2 00 307 52	 x 140, south side Chat- ham-street		406 Lot No. 9, plan 40 E, 30 James Pape x 70, south side Gerrard- W. Creeiman streat	88 97 2 22 2 00 93 19
No. 158 Den. Kelligher 1892 23 95 60 2 00 26 55	2 Lot No. 4, plan 764, 60 8-12 x 186 10-12, east side Broadview-avenue, E A N E cor Sparkhall-ave Fra	Macdonald 1894		2,00 105 20	ham-street Felix Jobin 98 Lot No. 59, Dian 740, 30	1890	406 Lot No. 10, plan 40 E, James Pape 30 x 70, S side Gerarde W Creelman street	88 97 2 22 2 00 . 93 19
Eastern-ave., esst of John Jones 1892 Colina-street David Hunter, 1893 46 42 1 16 2 00 49 58	 2 Lot No. 5, plan 764, 61 x 185 10-12, east side Broadview-ave., north of E A Sparkhall-avenue F M 7 Part lot No. 1, plan 550, 	Macdonald 1890 Wade 1891 93	09 2 32	2 00 97 41	98 Lot No. 60, plan 740, 30	1893 14 64 36 2 00 17 00 1890 1892 14 64 30 2 00 17 00	407 Lot No. 11, plan 40 E, James Pape 1892 30 x 90, S side Gerrard- W Creelman 1892 street	- do 54 2 41 2 00 100 95
 35 Land 11 1-2 acres, south side Eastern - avanue, Geo Leslie sr. 1891 S W corner Leslie - Geo Leslie sr. 1892 street	33 x 60, 33 x 80, E side Broadview-ave., north of First-avenue Jas 3 Lot No. 5, pian 374,	1891 1892 F Celeman 1893 243 1889 1890	70 _6 09 *	2 00 251 79	98 Lot No. 7, pian 740, 50 x 120, north side Chat- ham-streetLouiss Jeffries	1889 1891	407 Los No. 12, plan 40 E, James Pape 1892 3C x 103, S side Gerrard W Creelman 1892 street J. D. Spears 408 Lot No. 13, plan 40 E, James Pape 1891 1891	96 55 2 41 100 96
S1 Lot No. 21, plan M 49, 1890 25 x 118, west side Hew- 1891 ard-arenue	25 x 92, west side Broadvisw-avenue, north of Close-street Pet 3 Lot No. 6, plan 374,	i 1891 1892 ar Ellis 1893 103 : 1880	98 2 60	2 00 108 58	98 Lot No. 6, plan 740, 30 x 120, north side Chat- ham-streetLouisa Jeffries 98 Lot A. plan 740, 40	1893 24 74 62 2 00 ¥1 30	30x 1.12, S. side Gerrarde W Creeiman 1891 30x 1.12, S. side Gerrarde W Creeiman 1892 street	46 54 4 41 2 00 LOQ 95
59 Lots No. 55, 56, 57, plan 496, 300 x 230, weat side Kippendavie E Coatsworth ir 1892	25 x 92. West side Broadview-avenue, north	1891 1892 1893 104 1 1890	10 2 60	2 00 108 70	x 120, north side Ghat- ham-streetLouisa Jeffries 118 Lot No. 27, plan 740, 25	1891 1892 1893 32 95 82 2 00 35 77	3C x 112 .8 side Gerrardy W Creelman 1892 street J. D. Spears 1893 109 Lot No. 15, pian 40 E, James Pape 1891	96 55 2.43 2 0Q . 10Q 96
28 Lot No. 82, plan 423, John Taylor 1890 1891	25 x 92, west side Broadview-avenue, north of Close-street Pet 5 Vacant strip, 110 x 1. West side Biong-st.	1891 1892 1893 104 1	0 2 60	2 00 108 70	x 140, south side Dan- forth-avenueS. D. Smith 131 Lot P, plan 795, 80 x 133 7-12, south side Dan- forth-avenueE. A. Macdonal	1890 1891	65 x 106, S side Garrards W Creelman	108 80 2 72 2 00 113 58
28 Lot No. 83. plan 423, 30 John Taylor 1890 x 129. east side Logan- Unknown 1891 ayenue	commencing 100 feet north from N W corner Natalie-street, thence north 110 feet John	¹ 1890 1891 1892 Poucher., 1893 170 7 1889	4 27	2 00 177 05	131 Lot O, plan 795, 80 x 133 7-12, south side Dan- E. Coatsworth forth-avenue	1893 148 74 5 71 2 00 104 45 1890 h 1891	30 x 110, S side Gerrardw W Creelman	109 09 \$ 72 2 00 113 81
10 Lot 25 x 120, west side McGee-street, north of Chas H Finch. Eastern-avenue Chas Jameson. 1893 35 40 88 2 00 38 28	Block R, 59 4-12 x 150 7 1-2-12, west side Bowden-street, cast ter- minus of Wolfrey-ave. EA)	1890 1891 1892 facdonald 1893 150 . 1889	98 3 77	2 00 156 75	201 Lots A to Z, 427 x 25, Jas. Armstrong north side Doel-avenue, John J Cock west of Jones avenue, John N. Gran rear of lots No. 12 to Armstrong J 37, plan M 15	t 1890	30 x 110, S side Gerrard W Creelman 1882 street	109 26 2 72 - 2 00 113 58
24 Lots No. 27 to 32, plan 1890 414 633, 147 6-12 x 110, 1891 south side Minto-street John Jones 1892 east of Colina-street ; David Hunter 1893 48 30 1 20 2 00 51 50	Lot No. 34, plan 40 E, Jam 45 x 108, west side Bos- W Cr ton-avenue J D S	ears 1892 43 4 1889	1 1 09	2 00 46 50	119 Lot No. 26, plan 791, 30 x 100, east side East- avenue	1889 1890	strost. S W cor Pape-ave J D Spears 1893 1805 1807 1809 1809 1809 1809 1809 1809 1809 1809 1809	601 15 04 2 09 518 76 10 18 85 2 00
26 Lot No. 188, plan 105, 1890 415 50 x 110, west side Mo- 1891 1891 Gee-st., north of East- 1892 1892 ern-avenue	Lot No. 35, plan 40 E, Jame 35 x 135, west side Bos- W Cr ton-avenue	1890 Pape 1891 seimap 1892 pears 1893 33 7 1889	7 84	2 00 36 61	101 Lot No. 10, plan 791, 30 x 100, cast side East- W. J. Cuthbert avenue	1892 66 70 1 67 2 00 70 67 2 1880 1891	44 Lot No. 39, plan M 105, G. H. Watson. 1890 20 x 100, west side Galt Sam. C. Smoke 1891 avenue C. Masten	17 84 44 2 00 - 20 28
28 Lot No. 72, plap 410,	Lot No. 36, plan 40 E, Jame 35 x 135, west side Bos- W Cr ton-avenue JD Sy	elman 1892	84	2 00 36 61	160 Lot No. 12, plan 9 E, Edward Blong 20 x 120 5-12, east side Thos. Strachan Fenwick-avenue	1890 1891 1892 1863 17 02 42 2 00 19 44	15 6-12 x 100, west side Sam. C. Smoke 1890 Galt-ave C Masten	10 55 26 2 00 2 81
1 Lot 25 6-12 x William Adams 416	Lot No. 37, plan 40 E, James 35 x 135, west side Bos- W Cre ton-avenue JD Sp	elman 1892	84	2 00 36 61	160 Lot No. 13, plan 9 E, Edward Blong 20 x 120 5-12, east side Thos, Strachan Fenwick-avenue	1890 * 1891 * 1892 * 1893 17 02 42 2 00 19 44	plan 761, 45 6-12 x 1891 142 8-12, east side Hamp- Henry O'Brien. 1892 ton-avenue	11 5G 1 C4 00 44 54
9 Lot No. 2, plan M 37,	Lot No. 33, plan 40 E, James 38 x 105, east side Bos- W Cre ton-avenue J D Sp	elman 1892	91' 2	2 00 39 58	113 Lot No. 3, plan 744, 60 x 130, north side First- avenue, east of Logan- avenue	1890 1891 1892	142 west side Hampton E.A.Macdonald. 1891 142 west side Hampton E.A.Macdonald. 1892 avenue Ephraim J Clark 1893 3 Lot No. 1, plan 761, 80 1890 x 142, west side Hamp- 1891 ton-svenue.	32 56 2 06 2 00 36 52
18 North 1-2 lot No. 30,	Lot No. 32, plan 40 E, James 30 x 105, east side Bos- W Cre ton-avenue J D Sp	elman 1892 ears 1893 28 94 1889	72 2	2 00 31 66	114 Lot No. 4, plan 744, 60 x 130, north side First- avenue, east of Logan- avenue	1889 1890 1891 1892 1893 103 10 2 57 2 00 107 67 19	ton-avenue, s.w. cor. 1892 Wilson-streetE. A. Macdonald 1893 2 Lot	99 87 2 49 2 00 104 26
1283 1883 1889 64 now No. 82, west 1891	Lot No. 31, plan 40 E, James 30 x 105, east side Bos- W Cre ton-avenue J D Sp	1890 Pape 1891 elman 1892	72 2	2 00 31 66			on north by house No. 83 Patrick Foley. 1893 1889 1890 10 Lot 4 x 86, west side 1891	148 54 3 71 2 00 154 25
side Saulter-street John Norton 1893 140 31 3 50 2 00 145 81 418 25 Lot No. 173, plan 105, 1890 50 x 110, east side 1891	Lot No. 30, plan 40 E, James 50 x 105, east side Bos- W Cre- ton-avenue J D Sp	1890 Pape 1891 Junan 1892	72 2	00 31 66	 13č Lot No. 5, plan 907, 20 x 96, south side Gerrard- street John J Sknith 137 Lot No. 6, plan 907, 20 	1693 56 25 1 40 2 00 59 65 11 1890	Hamilton-street, n.w. 1892 cor. Paul-street Rembier Paul. 1893 Lot No. 24, plan 676, 50 x 100 ast side Hastings exemus R Doursell 1893	26 34 66 2 00 29 00 .
Strange-street, north of Eastern-avenue Geo Leslie sr. 1893 70 34 1 76 2 00 74 10 1890 1890 1891 1	Lot No. 29, plan 40 E,James 50 x 105, east side Bcs- W Cres- con-avenue	1892	72 2	1	x 96, south side Gerrard- street	1891 1892 1893 56 24 1 40 2 00 59 64 11 1890	svenue	16 22 40 2 00 18 62 8 90 22 2 00 11 12
50 x 110, west	ot No. 22, plan 40 E, James	1889 1890 Pape 1891 Iman 1892	1-1-	ALC: NO	x 96, south side Gerrard- street	1891 1892 1893 56 25 1 40 2 03 59 65 1890	Lot No. 41, pinn 731, 28 7-12, x 83, wast side Howis-avenue Morty Rrsn 1895 Lot No. 38, pice 731, 40	48 73 2 00 32 21
64 x 115, east side Wa- verley-road Wwm Bartlett 1892 56 14 1 40 2 00 59 54 2 Lot 22 6-12 x 66, with boxes thereon and two 419 I	on-av 1 JD Spe	1893 28 94 1889 1890 1890	72 2	00 31 66	x 96, south side Gerrard- street	1292 1893 56 19 1 40 2 00 59 59 1890 1891	Lot No. 38, plan 731, 40 x 88, west side Howle- avenue	34 02 85 2 00 36 87
houses in rear, south 1890	O X 105, east side Bos- W Cree DR-AVEDUS 126 205 1 J D Spe	man 1892	78 2	09	x 96. south side Gevrard- atreet at at an an anter. Ed, A. Thomp'n	1892	x 125, north side Ivy- Sam. S. Mutton RVGDUGu m M m m my Ashley R. Riches 1890	4 05 20 8 00 . 8 25

	* 1		in an			1	• [
i i i		THE TOR	ONTO WORL	D: FRIDA	Y MOBNING. NOVEMBE				entioued
WARD 1Contin Division No. 2	ued.	WARD 1Co Division N			WARD 1C Division			WARD 1Co Division	
Register Folio. Rescription of Person famous of Person of Outperview.	Arrears. Arrears. Irges for Commis- sion. Lising. Adver- tising.	Register Follo.	mount of Fames 1	harges for Advertising.	olio seesed to person of Loberth to person to person of Person Rows Antiperson to person to other the person to person to pers	Years in Arrears, Amount of Taxes Arrears, Charges for Comm	ston. Charges for Adv	Total Tato Total Tears of Property to be Sold for Ar- rears of Taxes. Name Na	Amount of Tarses Arrears Arrear Arrear alon. Charges for Ad thing. Total
1890 1891 1891 1892 120, weet side Jones- 1892 1893 35		110 Lot No. 14, Block D, plan 826, 30 x 98, south John Jones 184 side Maplewood_avenueJos. A. Huntley 186	 4 0 0 1 15 14 38 	2 00 17 52	north side Queen-street, east of Kenilworth-ave. Walter Reid 1	890 891 892 893 84 97 2 12	2 00 - 8	9 09	890 991 992 10 44 1 58 2 00 1 79 32 890
843 Lot No. 23, plan 514, 30 1890 x 120, west side Jones- avenue	21 78 2 00 33 99	140 Lot No. 15, Block D, plan 826, 30 x 97, south John Jones side Maplewood-avenueJos. A. Huntley 180 180	19 10 13 15 14 38	2 00 17 52	77 Lot 40 x 120, house No. 694, now No. 696, north side Queen-street, Susan Bright west of Broadview-Estate of late avenue wm Bright	890 891 892 893 039 19 13 48 886	2 00 55	4 67 143 Lot No. 62 plan M 95, 14	391 592 50 44 2 41 2 00 100 85 390 6881 6881 6881 6881 6881 6892 75 07 1 58 2 00 78 54
243 Lot No. 22, plan 514, 30 1890 x 120, west side Jones- 1892 avenue	20 78 2 00 33 98	110 Lot No. 16, Block D, plan 826, 30 x 96, south John Jones 18 side Maplewood FranceJos. A. Huntley 18 10 Lot No. 12 Plack D	39	2 00 17 52	132 Lot 50 x 100, part lot B, plan 738, north side R H Bowes.c Queen-street, east of G E Grant Lessee T R track	890 891 892 893 448 57 11 21	2 00 46	Simpson/avenue	8901
184 Lot No. 34, plan 702, 50 Sam S Mutton. 1880 x 133, east side Jones- Ashley R. Riches 1891 avenue	73 3 42 2 00 142 15	 110 Lot No. 17, Biock D, plan 826, 30 x 95, south John Jones	19 19 10		132 Lot 22 x 100, part lot B, plau 738, north side R H Bowes Queen-street, east of G E Grant Lessee T R track Joel D Strawn	890 891 892 893 197 38 4 93	- 2 00 20	4 31 143 Lot No. 64, plan M 95, 14 25 x 115, south side 15 Simpson-avenue CJ Smith 18	890 6
84 Lot No. 35, plan 702, 50 1890 x 135, east side Jones- Sam. S. Mutton 1891 svenue	out ■ 22 200 93 23	side Maplawood-avenueJos. A. Huntley 183 115 Lot No. 45, plan 702, 34 184 185 x 180, south side Myrtle- avenue G. H Smith 185	39 91 92	2 00 11 02	north side Queen-street, 1 N E corner Brookmount- Foad Joseph Duggan 1	880 893 41 62 1 04 889 890	2 00 4	143 Lot No. 65, plan M 95, 25 x 115, south side Simpson-avenue C J Smith 16 4 66 143 Lot block C, plan M 95, 50 x 115, south side	991 992 75 06 1 88 2 00 78 94 990 991 992 150 18 3 75 2 00 155 93
103116-817086, s.e. 007. X. A. Backmann. 1893 14 1vy-avenue Unknown 1893 14 86 Lot block A, 120 6-12 r 1890 1891 400, west side Leslie- Sam. S. Mutton 1893 57		115 Lot No. 46, plan 702, 50 128 129 120, south side Myrtle- avenue	10	2 00 35 30	rear of lots 1, 2, 3, 1 north side Queen-street, west of Kenilworth-ave. Ida E Preston 1 14 East 1-2 lot No. 26, 25	891 892 893 32 35 80	2 00 3	5 15 142 Lot No. 66, plan M 95, 14 30 x 115, south side Simpson-avenue	392 150 18 3 75 2 00 155 93 390 391 392 87 71 2 19 2 00 91 90 392 87 71 2 19 2 00 91 90
86 Lot block B, 25 5 am'S Mutton, 1890 517 6 19. cost side Lets Sam'S Mutton, 1892	7 70 69 2 00 30 39	115 Lot No. 48, plan 702, 36 x 120, south side Myrtle- svenue		2 00 27 97	15 Lot No. 6, 50 x 123, 1	890 891	2 00 3	141 Lot No. 68, plan M 95, 14 25 x 114 9-12, south side 15	00
198 Lot No. 121, plan 15 E, 1890 20 x 110, west side Lo- gan-avenue, south of 1892 Wilson-street JL Lawrence 1883		 100 AC. 42, plan 102, 50 x 120, south side Myrtle-Sam. S. Mutton avenue Ashley R Riches 18: 197 Lot No. 43, plan 702, 50 x 120, south side Myrtle-Sam. S. Mutton avenue Ashley R. Riches 18: 		2 00 10 29 2 00 1 <u>8</u> 60	Dert-street John Saund a 1 15 Lot No. 2, 50 x 150, 1 north side Queen-street,	893 121 28 3 03 890 891 892		141 Lot No. 69, plan M 95, 18 25 x 114 9-12, south side 16	392 75 05 1 87 2 00 74 94 390 - <td< td=""></td<>
193 Lot No. 120, plan 15 E, 1890 20 x 110, west side Lo- 1891 ganavenue, south of 1892 Wilson-street	0 97 2 02 2 00 84 99	115 Lot No. 49, plan 702,50 18 x 120, south side Myrtle- 16 avenue	19 11 12	2 00 36 29	west of Kenilworth-ave J L Thompson. 1 145 Lot No. 54, plan M 95, 25 x 116 south side	893 84 65 2 11 890 891 892 75 07 .1 87		141 Lot No. 70, plan M 95, 14 25 x 114 9-12, south side Simpson-avenue	990 991 992 75 06 1 87 2 00 78 93 990 991
41 x 110, west side Lo- 1891 gan-avenue, south of 1892 Wilson-street		115 Lot No. 50, plan 702, 50 . 18 x 120, south side Myrtle- avenue	99 11 12 13 13 13 13 13 13 13 14 19 10 11 12 13 14 10 11 12 13 14 14 14 14 15 14 14 15 14 14 15 15 15 15 15 15 15 15 15 15 15 15 15	2 00 36 30	145 Lot No. 56, plan M 95, 1 25 x 116 south side	890 891		8 94 Simpson-avenue	392 75 06 1 87 2 00 78 93 390 391 392 75 05 1 87 2 00 78 92
gan-avenue, south of 1883 80 Wilson-street J L Lawrence 1883 80 198 Lot No. 123, plan 15 E, 1891 20 x 110, west side Lo- 1891 1892	97. £ 02 2 00 84 99	x 120, S side Myrtle- Sam S Mutton. avenue	1	2 00 10 30 2 00 11 33	Simpson-avenue	892 75 08 1 87 890 891 892 87 83 2 19		141 Lot No. 74, plan M 95, 16 25 x 114 7-12, south side 11 2 02 Simpson-avenue Jas F Coleman 16	890 191 192 98 89 x 47 2 00 103 36 193 193
Wilson-street J L Lawrence 198 Lot No. 124, plan 15 E, 1890 20 x 110, west side Lo-1891 1982	2 971 2 00 2 00 84 99	206 Lot No. 55, plan 702, 50 x 150, N side Myrtle- Sam S Mutton avenue Ashley R Riches 18:	0	2 00 11 33	Simpson-avenue	890 891 892 150 12 3 75 890 ! 891 '	I.	141 Lot No. 75, plan M 95, 14 25 x 114 7-12, south side 18 5 87 Simpson-avenue S Jas F Coleman 18 141 Lot No. 76, plan M 95, 16 141 Lot No. 76, plan M 95, 16 25 x 114 7-12, south side 18	390/ 391
1890 177 Lot No. 27, plan 865, 20 1891	the second second	216 Lot 75 x 100, north side 18: Mathda_street, east of Steiner-streetJames Kendrick 18: 208 Lot 133 x 210, with 208 Lot 133 x 210, with house thereon, north 18: 18: 18: 18: 18: 18: 18: 18: 18: 18:	22 33 151 04 3 77 90	2 00 156 81	Simpson-avenue CJ Smith	892 79 92 2 00 890 891 892 75 07 1 88		3 92 Simpson-avenue	890 191
177 Lot No. 16, plan. 865, 2C x 139 11-12, east side Logan-avenue James Woods. 1890 1890 1890 1890 1890 1890 1890	40 1 18 2 00 50 58	 side Natalle street n.w. Ele'n'r Kennedy 18 cor. Blong-street James Kennedy 18 99 Lot 16 x 63 6-12, house Peter Christie. No. 37, south side of F N Tennant 18 Napier-street	30 302 89 7 60		25 x 115, south side x Simpson-avenue CJ Smith 1 143 Lot No. 61, plan M 95, 1	890 891 892 75 07 1 88 890 891	2 00 7	8 95 139 Lot No. 88, plan M 35, 25 x 113 8-12, south side Simpson-avenue Jas F Coleman 16	390 191 192
175 Lot 50 x 132 east side 1999	27 1 93 2 00 81 20	99 Lot 16 x 63 6-12, house Peter Christie. No. 35, south side of F N Tennant. 18 Napler-street Cath. Walls 18 100 x 4 No. 91 block C. John Janes 18	19	1	25 x 115, south side Simpson-avenue CJ Smith 1 147 Lot No. 23 plan M 95	892 75 07 1 88 890 891 892 893 99 16 2 48		 ³ ⁹⁵ ¹²⁹ Lot No. 9, plan 764, 84 x 113, north side E A Macdonald 16 Sparkhall-avenue Frank M Wade 18 ³ 64 ¹²⁹ Lot No. 10, plan 764, 60 x 109, north side E A Macdonald 15 	891 53 57 1 34 2 00 56 91
Logan-avenue, s.e. cor. Gerrard-street G. S. Macdonald 1893 401 176 Lot No. 1, plan 707, 40 x 100, east side Logan- ave. N E corner Smith- Fred'k Wright 1892 1893 109	90 10 04 2,00 413 94	plan 826, 46 x 110, east Jos A Huntley. 10. side Pape-avenue, north O B Sheppard 18 of Maplewood-ave Robt H Bowes 18 183 Lot No. 5, plan 666,	12 161 53 4 04	2 00 167 57	147 Lot No. 22, plan M 95, 25 x 114, north side Simpson-avenue C J Smith 1	890 891 892 893 99 16 2 48	2 00 ,10	3 64 Sparkhall-avenue Frank M Wade 16 Sparkhall-avenue Frank M Wade 16 Sparkhall-avenue Frank M Wade 16	391 38 04 95 2_00 40 99 390
street	71 8 74 2 00 155 45	30 x 120, east side Pape- Joseph Kent 189 avenue				890 891 892 1 893 99 17 2 48 890 -	2 00 10	130 Lot No. 9, plan 761, 71 4-12 x 150, north side Sparkhall-avenue 14 14 150 3 65 Sparkhall-avenue 130 Lot No. 10, 130 Lot No. 10, 150 Lot No. 10, plan 761, 160	890 992 393 37 81 94 2 00 40 78
1890 1891 1891 1892	yı 3 74 2 00 155 45	207 Lot No. 13, plan 826, block A, 40 x 110, east side Pape-avenue, N E cor Hazelwood-ave Geo W Bacgerow 18		2 00 107 55	147 Lot No. 20, plan M 95, 25 x 114, north side Simpson-avenue C s Smith	891 892 893 99 17 2 48 890 891	2 00 10	71 4-12 x 150, north side Sparkhall-avenue E A Macdonald 14 10 Vacant strip, 644 1-12 14	389 389
176 Lot No. 26, plan 865, 20 x 139, east side Logan- avenue	34 2 20 2 00 92 54	207 Lot No. 3, plan 850, -36 x 120, east side Pape- avenue, N E corner Dag- mar-avenue	0 - 11 - 10		147 Lot No. 10, plan M 95, 1 25 x 113 6-12, N side side 1 Simpson-avenue	892 893 98,00 245 890 891 892	2 00 10	247 Lot M, plan 680, 54 x' 11	890 890 890
177 Lot No. 28, plan 865 1891 24 5-12 x 134, E side Logan-avenue 1892 104 Lot No. 3, plan 688 1882 104 Lot No. 3, plan 688 1892	39 2 71 2 00 113 10	plan 549, east side Pape- ave., commencing about 91 feet south of Aus- tin-avenue Mary L Clarton 18 18	00	2 00 225 39	25 x 113 5-12, N side Simpson-avenue	893 98 21 2 45 890 891 892 75 08 1 87	-	2 66 street	890 891
side Logan-avenue A. H. Runule 1889 104 Lot No. 4, plan 688,	44 2 16 2 00 90 60	185 Lot No. 5, plan 549, 18 45 x 120, east side Pape- 18 avenue W D Gregory 186 North part lot No. 29, 18	91 92 93 217 92 5 45 90	2 00 225 37	145 Lot No. 52, plan M 95, . 1	890 891 892 75 08 1 87	2 00 7	247 Lot O, plan 680, 62 x 11 146, north side Smith 8 94 street IB Johnston 12	890 891 892 130 44 3 26 2 00 135 70 889 4
1889 1890 1890 6ast side of Logan-ave- 1892	99 99 2 00 408 91	plan M 73, 13 x 100, east side Pape-avenue, north John Poucher. 18 of G T R Mrs A H Rundle 18 188 Lot No. 17, plan M 73, 18	91 93 147 01 117 90	2 00 50 18	Simpson-avenue CJ Smith 148 Lot No. 29, plan M 95,	890 891 892 75 08 1 87, 890 891	he lines	8 94 105 Lot No. 59, plan 682, 25 x 100, south side Vic- Thos Goderich 11 toria-avenue	891 892 \ 893 51 93 1 30 2 00 55 23 890
103 Lot No. 5, Block F, plan 1889	0 32 2 26 2 00 L 94 58	188 Lot No. 16, plan M 73, 18 188 Lot No. 16, plan M 73, 18			25 x 114, north side 1 Simpson-avenue	892 75 42 1 88 890 891 891 892 75 42 1 88		10 as = 100 south side	890 8917 892
block A, 41 x 120, east side Logan-avenue, n.e. H. H. Williams cor. Highland-avenuet A. H. Rundle 104 Lot No. 5, plan 688, 104 Lot No. 6, plan 688, 1889 190 ast H. H. Williams	86 3 17 2 00 132 03 37 2 25 2 00 94 62	avenue	30 07 91 92		148 Lot No. 31, plan M 95, 30 x 114, north side 1 Simpson-avenue C J Smith 1 149 Lot No. 27, plan M 95, 25 x 114, north side 1	890 891 892 75 42 / 1 88 890 891/ *	r	9 30 107 Lot No. 55, plan 682, 25 x 100, south side	890 801 802
 Biock A, 40 X 100,, A. H. Rundle 104 Lot No. 1, plan 688, 1889 Block A, 39 4-12 X 120, 1892 east side Logan-avenue, H. H. winnsus 1893 s.e. cor Kingsford-avenue A. H. Rundle 		40 5-12 x 110, west and 110	90	2 00 313 31 2 00 65 95	Simpson-avenue	892 75 42 1 88 890 891 892 90 35 2 25		9 30 Victoria-avenue	890; 891 892
1889 104 Lot No. 2, plan 688,	5 44 2 16 2 00 90 60	105 Lot No. 44, plan 718, 24 x 120. west side Pape- avenue W A Luke 18 18 18 18 18 18 18 18 18 18 18 18 18 1	90 92 93 93 88 33 2 21 90	2 00 92 54	149 Lot No. 32, plan M 95, , 1	890 891 97 45 2 43 890 891 48 91 1 22		1 88 108 Lot No. 57, plan 682, 25 x 100, south side Vie- toria-avenue John Hinkley	890 891 892 893 42 05 1 05 0 00 45 16
side Logan-avenue A. H. Rundle 103 Lot No. 3, plan 688, 1889 103 Lot No. 70 cast H H Williams, 1892	0 32 9 26 8 00 94 58	179 Lot No. 45, plan 718, 24 x 120, west side Pape avenue	91 92 93 106 00 2 65 99	2 00 110 65	26 x 115, N side Simpson-av C J Smith 1 149 Lot No. 25, plan M 95, 1 25 x 114, north side 1 Simpson-avenue	890 891 892 75 41 7 85	2 00 1	153 Lot No. 12, plan 616, 545 x 111, north side Vic- tor-areines, commencing about 269 4-12 feet east of Broadviewave JF Coleman	890 891 892 893 149 17 3 73 8 00 164 04
E42 Lot No. 6, plan 688, 1889 Block F, 41 x 120, east 1890		41 Lot No. 26, plan 40 E, James Pape 18 30 x 110, west side Pape W Creeiman 18 avenue J D Spears 18 18	93 181 93 4 54 89 90	2 00 188 47	25 x 115, north side Simpson-avenue CJSmith 1 149 Lot No. 34, plan M 95, 25 No. 34, porth side	890 891 48 91 4 22 896 891 48 91 1 22	in the second	12 154 Lot No. 1, plan 516, 1 1 60 x 111, north side Vic- 1 tor - avenue, east 0 of Broadriew-ave J F Coleman	890
1000 F, 4 X Venue, n.e. H. H. Williams 1892 oor. Withrow-avenue A. H. Rundle 1893 116 230 Lot No. 1, Blook F, plan 1891 688. 41 x 120, east side Logan-avenue H. H. Williams 1893 211	68 5 09 9 00 918 07	411 Lot No. 25, plan 40 E, James Pape 18 30 x 110, west side Pape- W Creeiman 18 avenue J D Spears 18	92 93 181 92 4 64 99		149 Lot No. 35. plan M 55, 25 x 115, north side Simpson-avenue CJ Smith	1890 1891 48 91 , 1 22		 Victor - avenue, east 1 of Broadview-ave J F Coleman 155 Lot No. 4, plan 1 156. 60 x 110, north 1 	892 893 200 80 5 02 2 00 207 94 890 891
230 Lot No. 2, Block F, plan 1890 1881 1882	5 33 3 91 2 00 162 24	412 Lot No. 24, plan 40 E, James Pape 18 30 x 110, west side Pape- W Creelman 18 avenue J D Spears 18 18	92		149 Lot No. 37, plan M 95, 25 x 115, north side	890 891 48 92 1 22 890 891 45 92 1 22		52 14 side Victor-avenue, east 1 of Broadview-aven, JF Coleman	892 893 200 79 5 02 2 00 207 81 890 891 892
123 Lot No. 22, plan 505, 60 1890 x 119, south side Langley 1891 avenue, west of How- Theo. Marteus 1892 land-avenue J. F. Coleman 1893 205		412 Lot No. 23, plan 40 E, James Pape 18 30 x 110, west side Pape- W Creelman 18 avenue J D Spears 18 18	,	2 00 _ 188 40	149 Lot No. 38. plan M 95, 25 x 125, north side Simpson-avenue C s Smith	1890 1891 - 122 1896	2 00 1	of Broadview-ave J F Coleman 1 246 Lot No. 33, plan 516, 60 x 110, south side Vic- tor - avenue, east of W H Mulkins 1 Broadview-avenue Chas Fjeming 1	891
75 Lot No. 6, plån 650, 35 x 103, south side Lang- ley-avonue, east of How- William Blair 1892 land-avenue J. Knox Leslie 1893 118	73 2 97 2 00 123 70	**************************************	91 92 93 181 77 4 54 89 90	2 00 188 31	150 Lot block B. plan M 95	891 892 77 30 1 93 890 891 891 892 150 39 3 76		at 23 246 Lot No. 31, plan 516, 1 60 x 110, south side Vic- tor - avenue, east of W H Mulkins 1 Broadylew-avenue J F Coleman 1	89C 891 882
110 Lot No. 19, Block D, plan 826, 30 x 93, south John Jones side Maplewood-avenueJos. A. Huntley 1889 1890 1891 1893 18	5 14 38 2 00 17 52	30 x 110, west side raps. J D Spears 18 avenue J D Spears 18	BE		Simpson-avenue C J Smith 148 Lot No. 26, plan M 95, 25 x 114, north side Simpson-avenue C J Smith	890 890 891 892 75 41 1 55			893 199 01 4 97 2 00 205 94 (890 881
1880	5 41/ 38 2 00 17 79	413 Lot No. 20, plan 40 E, James Pape 18 18 18 19 10 For 10 10 10 10 10 10 10 10 10 10 10 10 10	90 91 92	2 00 187 56	 151 Lot No. 40, plan M 95, ¹⁵⁰ x 116, north side Simpson-avenue 0 J Smith	890 891 892 90 70 2 26 890 891	2 00 2	 b) 4 96 b) 4 96 c) 4 96 <lic) 4="" 96<="" li=""> <lic) 4="" 96<="" li=""> <lic) 4="" 96<="" li=""> <li< td=""><td>892 893 199 01 4 97 2 00 205 and 290 892</td></li<></lic)></lic)></lic)>	892 893 199 01 4 97 2 00 205 and 290 892
1880	5 77 59 2 00 26 36	And Tot No. 19, plan 40 E. James Paped 18	85 90 91 92 93 183 28 4 58		25 x 116 3-12, north side	892 75 43 1 88 1890 1891 1892 75 43 1 88		 Broadview-avenue Chas Fleming 1 153 Lot No. 11. plan 834, 25 x 100, S side of Vic- tor-avenue, east of JF prownscome 1 Logan-avenue Ernest Brock- 1 	893 202 47 5 06 2 00 209 53 890 891 892 893 29 55 74 2 00 az ad
1889 1889 1890	5 77 <u>59</u> y uu 26 36	· · · · · · · · · · · · · · · · · · ·	92 -	2 00 88 77	151 Lot No. 43, plan M 95, 25 x 116 3-12, north side Simpson-avenue CJ Smith	1890 1891 1892 75 44 1 88		153 Lot No. 12, plan 834, 11 25 x 100, south side Vic- 11 tor-avenue, east of J F Brownscombe 11 Logan-avenue,	
plan 826, 30 x 101, south John Jones 1891 side Maplewood-avenueJos. A. Huntley 1893 15 1889	14 38 2 00 17 52	16 Lot No. 5, 50 x 150 18 north side Queen-street. 18			 151 Lot No. 44, plan M 95, 25 x 116 3-12, north side Simpson-avenue C J Smith 151 Lot No. 45, plan M 95, 25 x 116 3-12, north side C J Smith 	1890 1891 1892 75 44 1 88 1890	2 00	25 x 100, south side Vic- tor-avenue, east of JFLwnscomue 1 Logan-avenue Ernest Brooks 1 153 Lot No. 14, plan 834, 1 25 x 100, south side Vic- 25 x 100, south side Vic-	892 883 29\56 74 2 00 32 30 891 892
10 Lot No. 12, Block D, 1890 plan 826, 30 x 100, south John Jones 1891 side Maplewood-avenueJos. A. Huntley 1893 15 plan 826, 30 x 98, south John Jones 1890 plan 826, 30 x 98, south John Jones 1891	5 14 38 . 2 00 17 52	east of Kenilworth-ave. Walter Reid 18 16 Lot No. 6, 50 x 150, 18 north side Queen-street, 18	9L 91 92		Simpson-avenue	1892 75 44 1 88 1890		 tor-avenue, east of 3 brownsons. 1 Logan-avenue, Enest Brownsons. 1 153 Lot No. 15, plan 834, 1 27 10-12 r 100,S side Vic- 1 tor-avenue, east of J F Brownsoombe 1 Logan-avenue ensure for Ernest Brooks. 1 	893 29 56 74 2 00 82 30 8901 891 8921
a. L. side Maplewood-avanueJos. A. Hungley 1893	14 38 2 99 17 52	sagt of Kenliworth-ave, Welter Reldmen 18	93 84 97, 2 12	2 00 89 09					

SHE TORONTO WORLD: FRIDAY MORNING NOVEMBER 18	
瞬間に、(14 巻 12.500())(3))(1))3)300、7.1/3)りまた。3)1200時(はこれたちが1960~0000時1~11 巻きこれいたまた。500時(14 巻き入びについただくの1960年50日から	001
	5 M P
「「「「「「」」」、「「」」、「」」、「」」、「」」、「」」、「」」、「」」、	2012

.

all and a

WARD IContinued.	WARD NO. 3.	WARD 4Continued.	WARD 4Continued.
Division No. 2.	Division No. 2.	Division No. 3.	Division S.
Register Folts. Register Folts. Attend of Person or otherwise. Attend of These Attend of These Attend of These Attend of These Attend of These Attend	Hatfater Folo.	Regrister Follo. Regrister Follo. Attract of Press Attract of Press Fasts In Arrear	Angunt of Tursar Angunt of Tursar
1889 114 Lot W, Blan M 32, 54 1890 x 130, north side With- 1891 row-avenue W L Cheesworth 1893 151 23 3.78 2 00 157 01	17 Vacant lot, 45 x 180, west side Jarvis-street, Walter Gaynor 1891 north of Carlton-st, Isaac Silver 1892 83 12 2 05 2 00 57 18 Division No.S.	1890 64 Lot No. 80, plan 608, 1891 50 x 150, east side Al- 1892 bany-avenue Jas Hewlett; 1893 225 89 564 200 233 53	79 North parts lots Nos. 116 and 117, plan M 18, 50 x 100. west side Rath- Robt Moulding nelly stenue
1889 1890 1890 1890 1891 x 130, north side H G Charlesworth 1891 Withrow-avenue Chas W. Parker., 1893 133 50 3.34 2 00 138 84	33 Lot 17 1-12 I 68,	48 Lot No. 183, plan 608, 41 3-12 x 128, west side Unknown 1889 Brunswick-avenue Wm Pudifin 1893 78 89 1 97 2 00 (82 86 1889	74 Lot No. 141, plan M 18 50 x 140, west side Rath- nelly avenue an an unit Jas K Kerr 1893 299 04 7 45 1 2 00 205 59
L19 Lot X, plan M 32, 54 x 130, north side With- row-avenue W. L Cheesworth 1893 102 51 2 56 2 4 107 07	37 Lot 50 x 87, house No. 1890 34, north side Cotting- ham-street, east of Ave- Jas W Holmes. 1892 nue-road	84 Lot No. 136, plan M 6, Geo W Booth 50 x 157 6-12, east side Thomas Bryer Bedford-road Thos M Bryer 1892 1893 1893	74 Lot No. 142, plan M 18, 1890 50 x 140, west side Rath- 1892
1889 1890 1890 1890 1891 x 130, north side With- W R Cavell.a row-avenue	40 Lot No .8, plan 10 E, 50 3-12 x 120, north side Leonard Pears 1891 Davenport-road Jos French 1893 118 21 "7 2 95 , 2 00 123 16	54 Vacant strip, 255 x 7, west side Bedford-road Unknown	nelly avenue per per mar Jag K-Kerr, 1893 135 13 4 5 38 1 8 00 1 140 54 74 Lot No. 143, plan M 18, 1890
127 Lot No. 4, block E, plan 1890 668, 50 x 115, north side 1891 Withrow-avenue, east of H P Harrison 1892 Logan-avenue Thos Hislop 1893 100 95 2 52 2 00 105 48		86 Lot F, plan M 47, 25 x Est of Wiggins 1890 140, north side Cotting- & Averial 1892 ham-street	SO X 140, West side Rath Jag K Kerr 1893 135 12 3 35 2 00 140 50 74 Lot No. 144, Dian M 18, 1890 1892 1892 1892 1892 1892 1892 140 50
125 Lot P, plan M 32, 54 x 130, north side With- T Heintzman row-avenue ,	36 Vacant lot No. 29, plan 1890 10 E, 50 x 104, north Leonard Pears 1891 side Fears-avenue 1897 23 Vacant lot, part No. 25, plan 195, 2 2-12 John Wickson 25, plan 195, 2 2-12 John Wickson 1889 x 77, south side Wick- M Nasmith 1891 1891 1891 20 × 5 08 192 × 200	86 Lot E, plan M 47, 25 x Est of Wiggins 1890 140, north side Cotting- & Averial 1892 ham-street	bo X 140, west side Kath- pelly avenue an an analy Jag K Herrard 1893 144 15 1 5 60 1 2 00 1 148 75 55 Lot No. 2, plan 396, 75 X 160, west side Spa- dina rod. as an ar analy John Gemmell, 1893 190 53 (5 77 1 2 00 1 197 40
125 Lot Q, plan M 32, 54 1891 x 130, north side With- T Heintzman 1891 row-arenue	33 Vacant lot No. 25, 1889 plan 669, 50 x 178 7-12, Unknown 1891 porthe ide Woodlawn, Wm Clubins 1892	88 Lot M, plan M 47, 25 x F M Appleton 1890 140, north side Cotting- C E E Tyler, 1892 ham-street	1889 53 Lot No. 201, plan M 6, 1890 50 x 125, west side St. 1892
x 130, north side With- row-avenue W L Cheesworth 1892 68 28 3 70 2 00 71 98 20 Lot Z, plan M 32, 54 1889 x 130, north side With- row-avenue, N W corner 1891		88 Lot L, plan M 47, 25 x F M Appleton 1890 140, north side Cotting- C E E Tyler 1892 ham-street	George street., D M Rennie. 1893 \$32 88 10 83 1 2 90 1 845 70 56 Lof No. 133, Blan 698, 50 1890 x 127, east side Walmer. W O Tanner. 1893 176 57 11 5 41 1 5 99 11 182 95
Logan-avenue W L Cheesworth 1893 433 60 10 84 2 04 440 44 279 Lot No. 8, plan 722, 50 x 126 3.12, north side 1889	35 Vacant lot No. 54, plan 1890 669, 50 x 176, south side 1890 Woodlawn-avenue Angus Morrison 1892 55 08 38 Vacant lot No. 55, plan 1990	87 Lot 24 9 1-2-12 x / 130, house No. 187, south - side Cottingham-street., Jan I Dickey, 1890 . 91 25 . 2 28 . 2 00 . 95 53	1890
Withrow-avenue, east of Kate Clark 1891 Carlaw-avenue	669. 50 x 176, south Angus Morrison 1890 side Woodlawn-aveShadrack Fawkes 1893 129 76 5 24 29 Lot No. 59, plan 669, 50 x 176, south side Wood- J C Morrison 1890 1897 1898 1898 1899 1899 1997	1889 1897 58 Lot No. 52, plan 698, 50 x 126, north side Du- pont-street mary Harris 1893 102 50 2 56 2 00 107 06	WARD NO. 5.
Broadview-avenue J F Coleman 1893 193 23 4 83 2 8 00 200 06 159 Lot No. 21, plan 578, 54 1890 1891 x 130, north side With- row-avenue J F Coleman 1893 193 02 4 82 1 8 00 199 91	41 Lot No. 74, plan 669, 50 1889 x 175, N side Welker- svenue	1889 1890 58 Lot No. 53, plan 698, 50 x 125 3-12, north side Du- pont-street	Division. No. L
1889 1889 58 Lot No. 66, plan 756, 65 1890 x 160, north side Wil- 1891 son-streat 1892 son-streat 1893 124 92 12 00 1 2 00	Walker-avenue Angus Morrison 1891 178 52 : 8 50 # 00 188 12 42 Lot No. 81, plan 669, 56 * 1891 x 175 5-12, north side 1892	1889 1890 1891 125 5-12, north side Du- 1892	285 Lot No. 84, Bian 765, 36 x 100, east side Atlantic- avenue, formerly Exhi- bition-avenue Geo H Stinson 1893 29 64 1 74 2 00 5 23
1839 1839 88 Lot No. 65, plan 756, 50 1891 x 160, north side Wil- x 160, north side Wil- 1892 90 70 205-street	Walker-avenue MoConnell	pont-street, Mary Harris 1893 102 50 2 56 2 00 107 05 1889 1890	285 Lot No. 83, plan 765, 36 x 100, east side Atlantio svenue, formerly Exhi- bition-avenue
1889 1880 1890 1890 1891 x 160, north side Wil- x 160, north side Wil- x 160, north side Wil- x 160, north side Wil- 1892 1893 1893 1890 1890 1890 1890 1890 1890 1890 1890	South part lot No. 2, plan 669, 7 10-12 x 100, west side You and the street, Jas G Cooper 1890 1891 1890 1891 1890 66 44 1 56 H 00 70 10	58 Lot No. 55, plan 698, 50 1 1891 125 7-12, north side Du- 1892 pont-street Mary Harris 1892 102 50 2 56 1893 102 50 2 56 1893 102 50 2 56 1893 102 50 2 56	286 Lot No. 93, plan 765, 34 x 100, east side Atlan- tic arenue, formerly Ex- hfbition-avenue Miss C Hall- 1890 B 94 1 22 20 slz 11 19
88 Lot No. 62, plan 756, ou x 160, north side Wil- 1892	WARD No. 4.		290 Lot No. 1 and part 2, plan 880, 50 x 110, east side Crawford-street A X Post
son-street	Division No. 1. 22 Lot 15 x 95, house No. 32, north side Broadway- 1889 1890	47 7-12 x 138, north side Unknown 1892 Elgin-avenue R J Winch 1893 265 55 5 65 2 00 274 60	290 Lot No. 6, plan 892, 45 x 127, west side Graw- Ass Post
sch-street BA Macdonaid 1893 65 41 1 63 2 00 69 04 1889 1890 1891 x 160. north side Wil- 1892	place, formerly Kerr's 1891 107 37 2 69 7 2 00 112 06 22 Lot 15 x 95, house No. 1889 1890 1890 1890 1890 1891	1889 1889 1890 1890 1891 47 7-12 x 138, north side Unknown Elgin-avenue	290 Lot No. 5, plan 892, 45 x 127, west side Craw- Ass Post
son-street E & Macdonald 1893 65 41 1 63 2 00 69 04 1889 1890 1890 1891 x 160, north side Wil- x 160, north side Wil- 1892	Dialog, rolating with house 1892 107 18 2 68 2 00 411 86 22 Lot 33 x 99, with house 1889 1889 1889 1891 1891 1891 1891 1892 107 18 2 68 8 00 411 86 10 side Broadway-place, for- 1892 1892 107 18 2 68 8 00 411 86	1889	x 127, west side Craw- Ass Post
son-street E A Macdonald 1993 65 41 1 63 2 00 69 04 1889 150 Lot No. 5, plan 756, 60 1891 x 160, s h side Wol- rey-s E A Macdonald 1892 196 96 4 92 2 00 203 88	merly Kerralane James Kyless	68 Lot No. 16, plan M 6, 1890 1890	ford-street in the prome A A Postmene 1893 202 27 22 : 5 00 216 50 290 Lot No. 2, plan 892, 45 1890 1891 1892 x 127, west side Craw- Ass Postmene 1892 1892 1892 192 ford-street me to prove the postmene 1893 1892 192 192 192
Frey-s E A Macdonald 1893 196 96 4 92 2 00 203 88 150 Lot No. 57, plan 756, 50 1889 1891 1891 1892 <td>place, formerly Kerr's- lane 1892 229 33 5 73 200 237 06 23 Lot 12 4-12 29 house N/ 1890 1890<</td> <td>on-street</td> <td>291 North part lot No. 7, plan 892, 20 x 127, west Ass Post</td>	place, formerly Kerr's- lane 1892 229 33 5 73 200 237 06 23 Lot 12 4-12 29 house N/ 1890 1890<	on-street	291 North part lot No. 7, plan 892, 20 x 127, west Ass Post
1 1 2 00 224 02 1 1 1 1 1 1 1 1 2 00 224 02 1 1 1 1 1 1 1 1 2 00 224 02 1 1 1 1 1 1 1 1 2 00 224 02 1 1 1 1 1 1 1 1 1 1 1 1 2 00 224 02 1	place, formerly Kerr's 1892 104 45 2 61 2 00 109 06 lane	on-street	291 South half lot No. 1, plan 892, 20 x 127, west Ass Post
Y 100, south alds Wolf Wolf E A Macdonaid 1893 164 11 4 10 2 00 170 21 frey-avenue E A Macdonaid 1893 164 11 4 10 2 00 170 21 1890 1890 1890 1890 1891 1891 1891 x 160, south side Wolf E A Macgonaid 1893 164 11 4 10 2 00 170 21	1892 1892 104 45 2 61 2 00 00 06 1806	avenue	116 Lot 17 9-12 x 95, house 1887 No. 24, west side Givens E W Barton 1883 street
x 100, south side Wol- frey-avenue E A Maddonsid 1893 164 11 A 10 2 00 170 21 1889 1899 Lot No. 60, plan 756, 50 x 160, south side Wol- x 160, south side Wol- x 160, south side Wol-	No. 50, N side Broadway- place, formerly Kerr's lane	x 128, east side Kendall- avenue	street W Baryon 1889 . ps be : a se - a ou
1 trey-avenue	1888 32 Loš 11 5-12 x 99, house 1889 No. 52, N side Broadway- 1890 place, formerly Kerr's 1892 iane	49 Lot No. 64, plan 698, 50 x 128, east side Kendall- avenue Mary Harris 1893 108 78 2 79 2 00 113 50 57 West part lots Nos. 94,	285 J.ot. No. 100, plan 765, 36 x 100, west side Pa-, Miss C Hall 1890 cific-avenue
48 5-12 x 160, south side 1892 Wolfrey-avenue Geo Tennant, 1893 127 55 3 19 2 00 133 74 173 Lot No. 37, plan 379, 30 1890 1892 1892 1892 1892 1892 1892 1892 169 2 0° 71 38 101 street MoCann	32 Lot 11 5-12 x 99, house 1889 No. 54, N side Broadway- 1891 place, formerly Kerr's 1892 land,	south side Lowther-ave- 1891	avonue.t Miss C Hall - 1890 2 78 19 E 00 II E 22 286 Lot No. 54, plan 765, 32 z 80, east side Pacifice avonue.t Part Mass O Hall - 1890 2 78 19 E 00 II E 22
dell-street MoCann	33 Lot 14 x 40, house No. 1889 1890 1890 1891 1891	1 1 the second and the second s	286 Lot No. 53, plan 765, 32 x 80 east side Pacific- avenue
174 Lot No. 87, plan 791, 30 x 100, west side West- Chas A Tubby 1890 avenue	Jace June William Park 1893 146 99 3 67 2 00 152 66 2 Lot No. 16, section A,	61 Lot No. 78, plan M 18 Jas K Kerr 1890 50 x 140, north side John N Grant 189. West Macpherson-we- J P Clarke 1892	36 x 100, west side Pa- Miss O Hall - 1893 #2 12 : ' Pu : E 02/1: - 75 cific-avenue
WARD No. 2.	Division No. 2. 30 Lot 152 3-12 x '120, house No. 483, south side Bioor-street, S W corner	61 Lot No. 77, plan M 18, 50 x 140, north side W. John N Grant 1892 Macpherson-avenue J P Clarke 1893 120 00 5 00 2 00 125 00	Division No. 2.
Division No. 2. 15 Lot 35 x 101, house No. 1890 11, south side Amelia- 1892 street	Brunswick-svenue C Greens. 1890 311 36 7 9 2 00 321 15 26 South part lot No. 36, 1890 1891 1891 1891 1891 1892 1891 1892 189	61 Lot No. 76. plan M 18, 50 x 140, north side W. John N Grant,	1889
street Henry matter 1993 183 10 2 00 189 67 26 West part lot No. 41, Scot. Ontario & 1890 330 x 57, north side Manitoba L Co. 1891 Binscarth-road F.W. Matthews 1893 41 33 1 03 2 00 44 36	26 Lot No. 37, plan M 21, 1890 or 486, 60 5 1-2 12ths x 1891 144 east side Brunswick- 1892 avenue W.D McPherson 1893 460 39 11 51 2 00 473 90	62 Lot No. 111, plan M 18, 50 x 108, north side W. Jas K Kerr 1892 Macpherson-avenue A. C Thompson 1893 82 41 2 06 2 00 86 47	21 South part 108 No. 306, Est. Sher.Jarvis plan 574, 90 x:135, west J R. Marshall pide Bathurst-street arm W. G Chisholma 1893 531 51 13 29 2 00 546 80 1889
29 Lot No. 1, plan 629, 50 x 220, west side Centre- road	side Brunswick-sve Douglas, ies	62 Lot No. 112, plan M 18 Jas K Kerr 1889 50 x 108, north side W. A. C Thompson 1890 Macpherson-avenue Unknown 189' Asron King & 1892 Wm Churchill. 1893 _ 82 40 2 00 86 46	22 Lot No. 62, plan 574, 1890 53 3-12 x 125, west side Bathurst street Henry Godsen 1893 1889
29 Lot No. 2, plan 629, 50 x 220, west side Centre- road	27 South part lot No. 39, plan M 21, op 486, F C Brydges 1881 13 x 144, west side W McBean, les 1892 Brunswick-svenue J Douglas, les 1893 63 70 1 59 2 00 67 29 24 Lot No. 21, plan 467, 40	76 Lot No. 79, blan M 18, 240 x 53, south side W. James Barry Macpherson-avenue G. P MoKay 1892 1893 1894 1895 1895 1895 1896 1894 1894 1895 1896 1894 1895 1895 1895 1894 1895 1895 1895 1896 1897 1892 1897 1892 1896 1897 1892 1896 1897 1892 1897 1892 1897 1892 1897 1892 1897 1892 1897 1892 1893 1897 1892 1893 1896 1897 1892 1893 1896 1897 1892 1893 1895 1895 1896 1897 1892 1893 1895 1895 1896 1896 1897 1892 1893 1895 1895 1897 1892 1893 1895 1895 1896 1896 1897 1892 1893 1895 1896 1896 1896 1896 1896 1896 1896 1896 1897 1893 1896 1	22 Lot No. 63, plan 574 53 3-12 x 125, west side Bathurst street
29 Lot No. 5, plan 529, 50 1891 x 220, west side Centre- 1892 road road # 200, west side Centre- 1893 200 200 201 200 202 200 203 204 204 200 205 1893 206 1893 207 1893 208 200 200, west side Centre- 1893 200, west side Centre- 1893 201 204 202 204 203 204 204 204 205 1893 206 203 207 203 208 204 209 200 200 201 201 200 202 200 203 204 204 20 205 200 206 200 207 200 208 200 209 20	24 Lot No. 21, plan 467, 40 x 123, west side Huron- street, south of Harbord- street, a	76 Lot No. 80, plan M 18, 1691 50 x 74, south side W. James Barry 1892 Macpherson-avenue	1889 22 Lot No. 64, plan 574, 53 3-12 x 125, west side W H Merritt, Bathurat street, summ Goo A Greene 1893 223 61 7 2 59 7 2 99 231 20
x 220, west side Centre- road L M Livingston: 1893 204 29 5 10 ; 2 00 21] x9 51 Part lot No. 45, plan 104, 130 x 110, S side Cres- cent-road, Jas Henderson, 1891 115 22 2 58 2 00 120 10	29 Lot No. 17, plan 120, 25 Est S Heward 1891 * 107 4-12, south side W G Shaw 1892 * Dorstreet	50 x 130, south side W. Macpherson-avenue, Chas E Tyler., 1893 110 27 2 76 2 00 115 03 1890 1890 1890	23 Lot No. 65, plan 574 53 3-12 x 125, west side Bathurst-streets, and and Greene (2892) 285 40 (R 93) R 90 7 297 00
BC Lot No. 4, plan 626, or M 16, 50 x 150, west side Unknown	29 Lot No. 15, plan 120, 25 Est S Heward 1891 1882	76 Lot No. 81, plan M 18, James Barry 1892 50 x 90, south side W. James Barry 1893 Macpherson-avenue	Bathurst-street, west side Bathurst-street, vom- mencing about 159 0-12 feet north of Harbord
BO LOE NO. 5,0111 West side 16, 50 x 150, west side Gordon-avenue pro J Flynn	x 107 4-12, south side W G Shaw 1892 29 Lot No. 14, plan 120, 25 Est S Heward 1891 x 107 4-12, south side W G Shaw 1892 Lennox-street	West side madison are Jas Sharrin 1893 17 61 1 44 2 00 20 05	street, Shence morta 17 Thos H Modaul 1880. 1.1 B 64 -111 16 -1 B 00 SINE B 80
	29 Lot No. 13, plan 120, 25 Eat S Heward 1890 x 107 4-12, south wide W G Shaw 1891 Lennox-street J T Culverwell 1892 1893 136 86 3 42 2 00 142 28	56 Lot No. 101, plan M 18, 1889 40 x 145, east side Pop- Jas K Kerr 1899 1az Plains road, n. e. John N Grant. 1891 cor. Macpherson ave Mary H Birney 1893 58 51 1 46 2 00 61 97 1889 1889	62 Lots Nos, 6 and 7, plan 605, 52 x 100 south side Bloor-street, west of Jos Hodgson Grawford-street, men u Jas Hodgson 1890 1892 1893 1890 1890 1891 1890 1891 1892 1893 1890 1891 1890 1891 1890 1891 1890 1891 1893 1893 1893 1893 1893 1893 1895 1893 1895 1
23 westerly 33 feet of the 1890 east part of lot No. 13, 1891 plan 42, 33 x 100, north 1892 side Severn-street W L Smart 1893 25 05	44 Vacant strip, 132 x 3, east side Major-street, n.e. cor. Harbord-street R H. Bowes 1884 to 1884 to 1893 361 09 9 02 2 00 372 11	56 Lot No. 102, plan M 18, Jas K Kerr 169: 40 x 130, east side Pop- John N Grant 1892 46 45 1 10 2 00 49 61	A6 Lot No. 10, Dian 605, 30 x 100, south side Bloor- ptreet.n m m m m M H Merriti- 1893 176 25 X A0 T B 00 T 188 50 1899 1899 1899 1899
28 Lot No. 18 and part 17, plan 104, 1 acre, house No. 36, west side Thos Nightingale 1890 Woodland-ave, S W. cor Estate of 1891 Wootland-ave, S W. cor Estate of 1893 L North Drive on m a. Thos Nightingale 1893 547 10 . 2 27 . 2 29 . 557.77	28 Lot 100 x 50, with house F G Clements. 1890 thereon, in rear of No. F W Clements 1891 155. east side Robert- F W Clements 1892 155. east side Robert- F W Clements 1892 16 streeter m F F W D Hudson 1893 22 64 1 2 31 : 2 00 1 26 25	56 Lot No. 103, plan M 18, Jas K Kerr 185. 40 x 120, east side Pop- John N Grant 1892	46 Lots Nos. 9 and 8, plan 605. 59 x 100, south side John Hodson Blackabtashin m to m das Hodgaon Blackabtashin m to m das Hodgaon

*	THE TORONTO WORLD: FRIDAY, MORNING! NOVEMBER	1824	
WARD 5Continued. Division No. 2.	WARD 5Continued. WARD 5Con Division No. 2. Division No.	A Friday A Martin A M	WARD 5Continued. Division No. 3.
Register Folla. Register Folla. Serge of a serge of possible of the serged to a serge of the serged of the serge	Register Follo. Register Follo. Register Follo. Register Follo. Remain of Person Amount of Threa is Amount of Threa is Amount of Threa is the Sold of Serson Arears in Areasa Amount of Threa is the Sold of Commis- the Sold of Commis- the Sold of Commis- Areas is the Sold of Commis- the Sold of Commis- Areas is the Sold of Commis- the Sold of Commis- the Sold of Commis- Areas is the Sold of Commis- Areas is the Sold of Commis- the Sold of Commis- Areas is the Sold of Commis- the Sold of Commis- Areas is the Sold of Commis- the Sold of Commis- Areas is the Sold of Commis- the Sold of Commis- Areas is the Sold of Commis- the Sold of Commis- Areas is the Sold of Commis- Areas is the Sold of Commis- the Sold of Commis- Commis- Commis- Commis- Commis- Commis- Commis- Commis- Commis- Commis- C	Amount of Tarea In Arreach, Charges for Commis- sion, Charges for Advec- ting. Total	Amount of Portson Assessed as Orunes or otherwine. Charges for Commis- tion. Charges for Commis- rion.
93 Lot No. 6, plan D. 198, 1890 25 x 110, south side 1891 Bioor street	35 Lot No. 25, block O, 1890 1891 1891 3 side Hepbourne-street	72 12 1 80 2 00 75 92 S	1891 5, 26 9-12 x 120, L Yorke
94 Lot No. 1, plan D. 198 1890 25 x 110, south side 1891 Bloor-street, southwest 1891 sorner Shaw-street 1893 1893 191 43 4 78 2 00	96 Lot No. 25, block N, 1891 1891 6 Lot No. 7, plan 615, 25 1891 plan 329, 45 x 132, south F L Lee 1892 1892 1892 1893 side Hepbourne-street		t No. 46, plan 5, 26 9-12 x 130, L Yorke
510 Lot 124 3-12 x 110, south 1889 side Bloor-street, s. s. Est Harry Webb 1895 L cor Clinton-street,, Unknown 1893 572 82 14 32 2 00	514 Part lots No. 71 and 70, 1880 1890 plan 93, 73 5-12 x 125, R H R Munro 1891 1891 east side Markham- A R Bowell 1892 1893 street		t No. 45, plan 1891 5, 26 9-12 x 130, L Yorke 1892 side Pendrith-st Est L Yorke 1893 19 10 48 2 00 21 58 1893 19 10 48 2 00 21 58 1893 19 10 48 2 00 21 58
57 Lot No. 15, block D. 1891 plan 571, 50 x 128 6-12, west side Crawford-st. J D Farguhan., 1893 52 34 - 1 59 2 00 95 90 140 Lot No. 23 and south 10 114 114 1890	511 Part lot No. 68, 1890 1689 1890 0 511 Part lot No. 68, 1890 1891 asat side Markham A R Boswell 1891 street	and the second	* No. 44, plan 1891 i, 26 9-12 x 130, L Yorke 1892 ide Pendrith-st Est L Yorke 1893 1893 19 10 sa 200 21 54
140 Lot No. 23 and south 10 14111 1890 feet lot 22, block E, plan 1891 571, 60 x 116, east side 1892 Crawford-street	29 Lot 20 x 129, house No. 361, east side. Man- 1889 1889 1889 1892 27 99 70 2 00 30 66 Lot No. 8, block C, 1590 1892 No. 321	42 30 1 26 2 00 45 25	 No. 43, plan [189] 26 9-12 x 130, L Yorke
140 Lot No. 20, block D, 1891 1891 plan 571, 50 x 128 6-12, 1892 1892 L; west side Crawford-st W A Hunter 1893 68 17 1 70 2 00 7 71 87 L01 Lot 25 x 283, house No. 1990	30 Lot 20 x 121, house No. 1889 502, west side Man- John Joss 1889 ning-ave		t No. 42, plan 26 9-12 x 130, L Yorke
101 Lot 25 x 283, house No. 14, north side Church- Robt Dickson 1890 140 33 51 2 00 145 84 145 84 1889 1891	34 x 121, west side Man- ning-avenue 1892 128 Part lot 219, plan 574, 23 x 129, east side Man- 1891 1890 1890 1890 1891 1890 1891 1890 1892 1890 1891 1893 128 Part lot 219, plan 574, 23 x 129, east side Man- 1891 1890 1891 1892 1892	a serie a real	No. 41, plan 1891 , 26 9-12 x 130, L Yorke 1892 ide Pendrith-st Est L Yorke 1892 18 60 46 2 00 21 05 1893 18 60 46 2 00 21 05 1891 1892 18 60 46 2 00 21 05 1893 18 91 18 92 18 92 18 92 18 92 1894 1892 18 92 18 92 18 92 18 92 100 1891 1892 18 92 18 92 18 92 100 1891 1892 18 92 18 92 18 92
238 Lot No. 2 plan 1002, Est H Webb 1891 21 x 110, east side Clin. Richard West. 1892 50n-street pr. m. en George Sinclais 1893 59 31 - I 49 - 2 00 62 80 1889	ning-avenue		12 x 130, L Yorke
238 Lot Ne. 5, Diam 1002, Est H Webb 1893 21 x 110, east side Clin. Richard West. 1893 50n-street George Sinclain 1893 1889	ST Tot No. 1 block D	R 19 23 2 00 11 42 7 Lo 610	ide Pendrith-st Est L Yorke 1893 14 00 40 200 14 200 1889 1890 1890 1891 26 9-12 x 130. L Yorke
494 South part lot No. 19, plan 75, 100 x 130, E side Clinton-st., south of Eat H Webb Bloor-street Richard West, 1889 140 35 3 51 T 2 00 1 145 86 1889 1889 1892	104 Part lot No. '38, block x 130, sast side Clinton- 1892 5 104 Part lot No. '38, block x 130, sast side Clinton- 1892 5 104 Part lot No. '38, block isseet	18 20 48 2 00 20 65 7 Lo 14	ide Pendrith-st Est L Yorke 1893 18 60 60 2 50 2 50 12 50 1890 1890 1891 5-12 x 125, south side L Yorke
B39 Lot No. 4, plan 1002, Est H Webb 1891 21 x 110, cast side Clin- Richard West. 1892 ton-street	11mit of lot, thence S 1891 21 10-12 feet, west side 1892 Ossington-avenue Cath Walsh, 1893 61 18 1.53 2 00 64 71 107 Lot 15 x 125, house No. 109 1893 1893 1893 1893	7 Lo 500 41	drith-street Est L Yorke 1893 10 34 26 2 00 12 00 1899 t block A, plan 616, 1899 x 79, south side Pen- 1891 H-st, in rear of lots L Yorke 1892 103 14 5 58 2 00 107 73
1890 1890 1890 1891 21 x 110, east side Clin- Richard West. 1892 1893 66 83 1 57 all 2 00 31 70 55	avenue H T Sarge 1891 35 13 1 2 00 38 01 72 South part lot No. 16, 1890 block W, plan 622, 25 z 1890 107 Lot No. 76, plan D 302, 30 x 133, east side Os- 107 Lot No. 76, plan D 302, 108 Lot No. 76, plan D 302, 109 L	68 46 1 71 2 00 72 17 26	1889 1889 No. 18, plan 616, 1890 9-12 x 130, north side L Yorke
139 Lot No. 13 plan 1002, Est H Webb 21 x 110, east side Clin- Richard West. 50n-street	sington-ävenne, now houses No. 89 and 91 Unknown	123 85 3 10 2 00 128 95 26	1889 1890 1891 9-12 x 130, north side L Yorke
1889 1890 1890 1891 1891 21 z 110, east side Clin- Richard West. 21 z 110, east side Clin- Richard West. 1892 1893 75 02 1 20 4 2 00 79 92		21 55 53 2 00 24 08 Lot 26 Ps	1889 1890 1890 1891 9-12 x 130, north side L Yorke 1892 drith-st Est L Yorke 1892 20 98 52 2 00 23 50
1280 1890 140 Lot No. 15, plan 1002, Est H Webb 21 x 110, east side Clin. Richard West, 1892 1893 1893 1893 1893 1893 1893 1893 1893	40 Lot No. 8, block C, plan 450, 50 x 128 6-12, plan 450, 50 x 12	26	1889 1890 1891 3-12 x 130, north side L Yorke 1892 drith-st
1889 1889 1891 141 Lot No. 20, plan 1002, Est H Webb 1891	east side Shaw-street Mrs M A Booth 1893 ey ze A re 2 00 75 01 strenue, part lot No. Henry Godson 1892 40 Lot No. 3, block 0, 1889 6 20 15 2 00 8 35 56, plan 506 A W Godson 1892 40 Lot No. 3, block 0, 1889 6 20 15 2 00 8 35 509 Lot 16 = 132 house No. 1889	217 35 5 43 2 00 224 78 8 Lo 26 Per	1889 1890 1891 1891 1891 1892 drith-st 1891 1892 1893 20 98 52 20 23 30
1 Son-street See Sindlair	118 Lot No. 60, plan D 198, 1890 28 x 121, west side Katle McConnell 1893 1893 Shaw-street	57 52 1 43 1 2 00 60 95 8 Lo 26 Per	1889 1899 1891 1912 ± 150, north side L Yorke 1892 drith-st
141 Lot No. 21, plan 1002, Est H Webb 1891 21 x 110, east side Clin- Richard West. 1892 502-street	118 Lots No. 78, 79, 80 and 1880 part 81, plan D 189, 99 6-12 x 121, west side S McK McCabe, 1892 Shaw-street	26	No. 24, plan 616, 1890 12 x 130, north side L Yorke 1892 drith-st Est L Yorke 1893 20 98 52 2 00 22 50
1680	119 North part lot No. 83 E W S Shipman 1890 plan D 198, 17 10 1-2-12 x S McCobe 1891 121, W side Shaw-st Janna 100 120 Lot No. 2, block C, plan Samuel Hall 1891 120 Lot No. 2, block C, plan Samuel Hall 1892	26	No. 25. plan 616, -12 x 130, north side L Yorke drith-st
142 Lot No. 23, plan 1002, Est H Webb 1891 21 x 110, east side Clin. Richard West. 1892 ton-street	side Shaw-street John Hudson 165 90 4 15 2 00 172 05 1629 side Shaw-street John Hudson 165 90 4 15 2 00 172 05 1890 121 Lot No. 18, block C, plan 1891 1890 1891 1892 121 Lot No. 18, block C, plan 1891 1893 1893	34 14 80 2 04 36 99	No. 26. plan 616, -12 x 130, north side L Yorke 1892 drith-st Est L Yorke 1893 1889
B43 Lot No. 24, plan 1002, Est H Webb 1850 16 10-1-2-12ths x 110, Richard West 1891 18 10 - 1-2-12ths x 110, Richard West 1892 18 10 - 1-2-12ths x 110, Richard West 1892 18 10 - 1-2-12ths x 110, Richard West 1893 18 10 - 1-2-12ths x 100, Richard West 1893 18 10 - 10 - 10 - 10 - 10 - 10 - 10 - 10	430, 50 x 128 6-12, east 1092 192 18 4 98 2 00 206 16 1829 side Shaw-street Mary A Clements 1893 192 18 4 98 2 00 206 16 1829 122 North part lot No. 5, 1891 1891 1891 1891 1891 plan D 302, 54 x 120, A H Lightbourne 1892 296 11 7 40 2 00 305 51 W side Shaw-str H B Tilley 1893 296 11 7 40 2 00 305 51	17 09 / 42 2 00 19 51	1890 1890 12 x 130, north sido L Yorke
21 x 110, east side Clin- Richard West. ton-street	123 Lot 276 x 147, west side 1890 1891 1891 1891 Shaw-st., N W corner A H Lightbourne 1892 809 24 20 23 2 00 831 \$7 Arthur-street	26	No. 28, plan 616, -12 x 130, north side L Yorke 1892 drith-st Est L Yorke 1893 19 04 57. 2 00 21 51 -1893
132 Lot 110 x 154, west side Clinton-street, south of Dr W T Alkins Clinton-place	1890 78 Lot No 42 plan 861, 40	ST 48 1 33 9 00 56 81 26	No. 29, plan 616, 1890 12 x 130, north side L Yorke drith-st
24 Lot 19 x 92, house No. 180, west side Clinton- street, N W. cor. Evans- Alfred Allan 1803 avenue J W. Prostor 1803	126 North part lot No. 12, 1891 474 east side Manning- 1892	Par	No. 30, plan 616, 1691 1-12 x 130, north side L Yorke 1892 drith-st Est L Yorke 1893 19 Q4 47, 2 QQ 21 51 1889 1889
1889 1891 182, west side Clinton- Alfred Allan 182, west side Clinton- Alfred Allan 1892 1893 198 75 8 97 2 00 205 72	plan D 302, 109 x 118, W side Shaw-street D Anderson 1893 8892 439 26 10 98 x 00 452 24 mont-street J W Phillips 1893 141 Lot No. 5, block C, plan 571, 60 x 128 6-12, k side Shaw-street Mrs E Pirie 1893 165 72 4 14 2 00 171 86 171 86 1892	8 Lo 26	No. 31, plan 616, -12 x 130, north side L Yorke 1892 drith-st Est L Yorke 1893 19 04 47, 2 00 21 51 4889 4889
J31 Lot 12 x 90, west side Claremont-street, cominist mesching about 125 fest 1890 wouth from south side of 1892 Mansfield-ave, thency S 12 feet man man man Wm Kennedy 1893 \$2 24 1 07 2 00 45 91	141 Lot No. 4, block C, 1890 141 Lot No. 4, block C, 1891 plan 571, 50 x 128 6-12, 1892 E side Shawstreet Mrs E Pirie 1893 165 73 4 14 2 00	8 Lo 26 1 Per 31 69 59 2 UU 34 33	No. 32, plan 616, -12 x 130, north side L Yorke 1891 1892 rith-street
1590 1691 1891 1892 1893 1893 1893 1893 1893 72 ba A A A A A A A A A A A A A A A A A A	143 East 1-2 lot No. 14, 1890 143 East 1-2 lot No. 14, 1891 plan D 302, 160 x 118, 1892 W side Shaw-street D Anderson 1893 570 14 14 25 2 00 586 39 12 North part lot No. 3,	21 59 - 59 2-00 34 38	No. 35, plan 616, -12 x 130, north side L Yorke
105 Lot No. 41, block S, plan 329, 30 x 137, west John L Lee 1891 ide Concord-ave	144 East 1-2 lot No. 15, 1890 plan D 302, 145 x 118, 1892 W side Shaw-street D Anderson 1893 340 20 51 2 00 350 71 83 Lot No. 7, plan 814, 54 5-12 x 120, east side 149	8 Jos 1 13 2 00 1 7 51 Pen	No. 34. plan 616, 1881 -12 x 130, north side L Yorke 1892 drith-st Est L Yorke 1893 No. 35. plan 616, 1891 -12 x 130, north side L Yorke 1892 1893 1894
B02 Lot No. 7, block T, 1890 plan 329, 30 x 142, east 1891 side Dovercourt-road A W. Mason 1893 117 85 2 95 2 99 122 80.	144 East part lot No. 16 1890 and 17, plan D 302, 1891 76 6-12 x 118, west side 1892 Shaw-street D Anderson 1893 152 63 3 81 2 00 158 44 Ossington-ave., N E cor John L Kerr 1892 31 Lot No. 8, plan 814, 54 { x 120, east side Ossing- John L Kerr 1892	11 66 ¹ 29 2 00 13 99 Pean 11 66 ² 29 2 00 13 95 8 Lot 26 5	rith-st Est L Yorke 1893 18 86 47. 2 00 21 23 1889 1889 1889 1890 1890 1890 1890 1890 1890 1890 1890
105 South part lot No. 8, block S, plan 329, 22 x 154, east side Delaware- svenue, now house No. 223 At at 11 H Radford 1890 11 52 22 2 00 13 88	44 Wost 14 feet 10t No. 13, and east 44 6-12 feet 10t No. 13, No. 12 plan 565, R W Evans	97 53 2 44 2 00 101 97 Pen	Irich-st
32 Lot No. 47, plan D, 198, 25 by 121, east side F Johnston, jr. 1889 Givena-spreet an as ar an R Johnston, ar, 1893 55 34 1 38 2 00 58 72	side Olive-avenue F N GODEFL	60 96 1 52 2 00 ¹ 64 48 88 Lot	tot No. 52, plan or M 60, 16 x 124, house No. 569, east Preston-ave D Campbell 1890 A 72 11 A 90 7 5 55 15 x 120, north 10 ht No. 52, plan
1289 1890 190, 25 x 121, east side 196, 25 x 121, east side 21. Givens-street on a point E W. S Shipman 1893 21. Si x 22 x 2 x 2 x 2 x 2 x 2 x 2 x 2 x 2 x	4 8-12 x 102, plan 745 John Korr	12 82 3 _m 2 00 ⁻¹²⁵ 15 14 89 Lot	lot No. 89 and south et of lot No. 90, 696, W side Palm- James MacGee 1892 on-ste
the second se	92 Lots No. 12, 13, 14, J H Hyland 1890 1890 15 16, plan 872, 100 J A Huntley 189 7 West part lot No. 51, 1891 7 West part lot No. 51, 1890 1891 92 Lots No. 12, 13, 14, J H Hyland 1890 1890 15 16, plan 872, 100 J A Huntley 189 7 East part lot No. 51, 1883 16 16, plan 616, 19 9-12 x 130, L Yorke	4 21 10 2 00 6 31 ed 8 14 20 2 00 10 34 7 13	nerston-are., bound- horth by house No. 1892
All Lot No. 65, plan D 193, Mary Kirby 1890 191	street Unknown 1893 412 52 10 31 200 424 83 1889 1890 5 Lot No. 16, pian 361, 70 6 12 x 150 east side Unknown 1892 1892 1893 1893 1893 1893 1894 1895 1894 1895 1895 1895 1895 1895 1896 1896 1890 1897 1897 1895 1896 1890 1897 18	t To Lot	0, west side Faimer- -avenue James Rowney 1892 No. 14, block H, 622, 44 x 132, S Shanly-st Thos Creighton 1893 37 88 84 2 00 50 78
114 Lot No. 41, plan D 198, 1890 32 7-12 x 121, east side 1891 Givens-street	Christie-street	19 9 8 6 50 7 2 00 7 22 48	
20 Y 121, 6415 105 GIV S Mok Mokad 1892 53 97 1 35 2 00 67 52 ans-street	Christie-street	68 Lot	No. 13, plan 773, 58 1890 10, west side Shaw- 1892 1892 1892 1892 1892 1892 1893 1894 128, 200 54 TE
ans-streek at m per an set E W S Shipman 1893 75 47 1 89 . 2 00 79 36		in the second	

. 1

, î

1

	*	*				T	HE TOR	ONTO	WOH	RLD F	, RIDAY	MORNING.	NOVEMBE	r 23 1	894				1.	a 	7 1
1+	WARD NO. 5-	-Conțin	ued.			W	ARD 6-	and the second		d.		V	VARD 6		nued.			WARD 6C	T in	l	-
	otion N Description of Property to be Sold for Ar- rears of Taxes United as property to be sold for Ar- rears of Taxes	Amount of Tame In . S. 90	Charges for Commis-	Charges for Adres- thing.	Register Folls.	Description of Property to be Sold for Ar- rears of Taxes.	Name of Person Assessed as Owner- or otherwise.	sion No.	Amount of Three is	Charges for Commis-	Total.	Description of Prope to be Sold for Ar rears of Taxes.	Parasa Owner Man.	on No. 1.	Arrear A	Charges for Adve-	Total	oporto to the sold for Ar- rears of Taxes.	Amount of Tame In. Arroara	Chrirges for Counties shot. Charges for Adver-	1
	18 Lot No. 15, plan 861, 52 x 117, south side Van Horne-ave., S W cor L Security Co. Delaware-ave., S W cor L Security Co. 188 188 189 189 189 189 189 189	89 192 93 77 13 90 191 392 93 56 69	1 93	2 00 8 2 00 6	. 605	Lot No. 5, plan 772 71 2-12 x 205, east side Indian-road	A Thompson.	1890 1891 1892 1893 1893 1889 1892 1893	80 17 294 02	2 00 2 7 35 2		789 Water lots on I		1890	5 46 ^{···} 8 13 3 59 ^{··} 2 94	2 00 2 00	235 59	8C Lot No. 38, plan 324, 30 1 x 166, north side Col- A Ardagh 1 lege-street	990 197 1992 153 30 191 191 192 ⁴ 153 30	3 84 2 00 8 84 2 00	159 14
13 4 ·	80 Lot No. 11. plan 861. 40 180 'x 121, south side Van 180 Horne-ave.	91 992 993 42 18 990 991 992 993 177 41		2 00 4 2 00 18	- 1	Lot No. 134, plan 765, 30 x 100, east side Jeffer- son-avenue		1890	66 12 66 11	1 65 2		645	t 17, orth J Fisken	1889 . 1891	5 54 4	1 2 00	18 95	x 100, north side Col- lege-street J F McCres 14 606 Lot No. 14, plan 708, 50 x 100, north side Col- lege-street J F McCres 14 606 Lot No. 13, plan 708, 50 x 100, north side Col-			18 07 18 07
-	18 20 Lot No. 83, plan 744, 25 18 20 Lot No. 83, plan 744, 25 18 18 18 18 18 18 18 18 18 18	1900 1911 1922 1935 1937 1937 1937 1937 1937 1957	1 99	2 00	83 75 779	Vacant strip, 988 foot south side King-street Lot No. 7, plan 510, 3 x 132, north side Lucas street	John Beaty	1885 1869 1890 1891 1892 2	2542 96 (53 57 2 1 04 2	00 2608 53 00 44 92			on No. 2.			102 20	lege-street J F McCrea A 73 Lot No. 95, plan 729, 50 11 11 11 11 x 127, north side Cle- W H P Clem't 11 11 11 ment-avenue 11 11 11	390 391 392 393 89 74 ,	31 2 00 2 24 _ 2 00	<
	184 184 184 184 184 184 184 184	889 390 891 393 79 75 393 79 75 399 390	1 99	rp	629 83 74 620	Lot No. 47, plan 840, 2 x 121, north side Lucas street	5 R Nurmberge	1890 1891 1893 1895 1890 1891	41 65 30 58 30 58	76 2	00 33 34	23 Lot No. 1, 60 x 186 side Atkins-avenue, cor. Brock-ave 82 Lot 14 10-12 x 78 c north side Atkins-a	6-12.		5 31 15 1	2 00	622 44	551 Lot No. 23, plan 587, 20	190 191 192 6 20 i		-
	10 Lot No. 24, block B, 18 plan 778, 20 x 110, S 18 side Varmouth-cd. for-	NO. 6.		2 00 2	31 00 629	Lot No. 45, plan 840, 2 x 121, north side Lucas street	5	1890 1891	30 59 30 59	76 z	ou 33 35 00 33 35	now house No. 16 82 Lot 14 10-12 x 78 4 north side Atkins- now house No. 18 486 Lot 16 x 121 house	6-12, Alf Johnson ave., Richard Haye Unknown No.	1890 1892 1892 1890 1890	2 20 3 4 39, 6 1 75 7	0 200 L 200	14 60 27 00 34 54	x 120, north side Co- S G Smith 1 bourg-svenue Jas Carnegie 1 2 Lot 23 2-12 x 130, house No. 62, now No. 160, West side Dovercourt- road	189 193 18 86 1 199 199 199 169 38	47. 2 00	. 81 38
	Division 1 Soc Lot No. 146, plan 765, 36 x 100, west side Atlan- tic-arenue, formerly Ex- hibition-avenue Robert Moore, 181 185 185 185 185 185 185 185		64	2 00 2	28 38 774	East part Lot No. 3 pian 590, 18 x 127 5-12 south side Lennox-stree s.e. cor. Sunnyside ave Vacant lot, 61 3-12 190, north side Lorne crescent	t Mrs W Gayno Central Ban J. Williams	k. 1889 1893		1 35 2 1 26 2	00 ^{*\$} 57 61 00 53 97		664, side Cormack	1890 #891 1892	7 11 9	s ' 2 00	40 04	12 Lot No. 3, plan 427, 1 62 2-12 x 120, east side Dufferin-street Dufferin-street	591 592 593 131 58 590 591 592 592	3 29 2 00	134 82
*	697 Lot No. 140, plan 765, 36 x 100, west side Atlan- tic-avenue, formerly Ex- J Shuter 18 hibition-avenue Amelia Francis 18 697 hot No. 141, plan 765, 36 x 100, west side Atlan- tic-avenue, formerly Ex- J Shuter 18 hibition-avenue Amelia Francis 18 698 Lot No. 136, plan 765, 36 x 100, west side Atlan- 18	590 591 593 503 500 591 593 503 503 503 503 503 503 503 50	1 34	2 00 1 1	57 08 692 57 08 599	Lot No. 64, Block C Mowat-avenue Lot No. 76, Block C	 W Spaning H M East, P H Drayton. Unknown Wm Ryan, L Holster, Thes 	J 1899 J 1899 J 1899 J 1899 J 1889 J 1889		2 36 2 1 63 ¥	The stand of the	Alhambra-street 71 Lot No. 1, plan 35 2-12 x 109, west Alhambra-street 92 Lot No. 18, plan 472 x 126, north side 1	664, side A O Wheeler 3, 50 Bou-	1890 1891 1892 1893 7 1890 1891 1898	7 18 ' 9	5 2 00 5 2 00	40 11	sion of Gladstone-ave F P Lee 13 Lot No. 55, plan D 121, Farm L & S Co 50 x 176, east side Duf- ferin-street	890 891 992 993 60 90 890 891 893 893 63 19	1 78, 2 00 1 51, 2 00 	54 51
	tic-avenue, formerly EX ⁻ T. Sisman 18 hibition-avenue T. Sisman 18 20, plant 129, 54 x 104 east side Brockton-road, north of Noble-street W Abercombie 18 18	892 893 63 90 890 891 895 893 235 96 891	1 60 *** 5 89 ~;	2 00 F 1	67 50 37 43 85	Lot No. 75, Block C, plas 684, 50 x 125, wes side Mowat-avenue	F P Lee, W Moffatt	R 1892	97 44	2 44 2		stead-avenue 92 Lot No. 19, plan 47. x 126, north side 1 stead-avenue 440 Lot No. 3, plan M 440 Lot No. 3, plan M	O K Horning 3, 50 Bou- O K Horning 44,	1890 1891 1892 1893 1893 1890 1890	4 56 1 8 4 56 1 8	5 2 00 5 2 00	78 42	13 Lot No. 53, plan D 121, Farm L & S Co 1 50 x 176, east side Durf- B Cumberland ferin-street	890 993 63 19 993 63 19 991 991 992 993 74 60	1 55 2 00 1 87, 2 00	0 _ 66 77 0 _ 78 67
- 4	 506 Lot No. 87, plan 729, 50 x 127, south side Cle- ment-avenue x	892 193 74 28 193 82 24 193 82 24 174 28	2 06	2 00	86 30 718 80 63 631	Lot No. 74, Block C, plat 684 50 x 125, wes side Mowat-avenue Vacant lot, 35 x 143, J side Pearson-ave, wes of Sorauren-ave,, East part Lot No. 11	. Harry Brown N t . [Unknown	1889 1890 1891 1892	15 20 170 08	38 2 4 25 2	00 17 58 00 176 33	Bloor-street, s. w. Churchill-ave 441 Lot No. 2, plan M 62 x 120, south Bloor-street, house 1457	44, / side No. Dr J McCon'l. Unknown	• 1893 14 1889 1890 1891 • 892 • 1893 21 1890	7 94 ^{***} 3 74 		153 64 · 218 82	15 Lot No. 49, plan D 121, 50 x 176. sast side Duf- forix-street Robert Grant 1 14 Vacant lot, 132 x 165, west side Dufferin-street.	390 391 392 393, 74 82 890 991 892	1 87 . 2 00	78 54
-	Stop Lot No. 87, Block D, Dan 684, 50 x 175, east	190 1 193 82 23 189 190 190	2 06	2 00 8	86 29	Lot No. 8, plan 840, 22 x 120, east side Ronces valles-avenue	Mrs W Gayno	1890 1893 1890 1891 1892 1893	61 46 82 59	1 53 2 2 06 2	00 64 99 00 ^{-*} 86 65	of Indian-road, he thereon	pule W Guthrie Elij Andrews 444, est, Unknown ing- Toronto Lan & Inv Co plan side of B Laing d	- 1892 3 1889 1890 1891 - 1892 1 1890 1890 1891	7 13 9	2 2 00	40 05	south of Dundas-street W Collard 1 14 Vacant lot, 132 x 165, west side Dufferin-street, south of Dundas-street C S Collard 1 100 Vacant lot, 132 6.19 -	893 593 45 - 890 891 892 535 68 - 890 891	14 84 2 00 13 39 2 200	0 010 28
	Moffatt	890 891 892 127 79	and a la		32 98 41	Lot No. 9, plan 840, 2 x 120, east side Ronces valles-avenue	Mary Hickey. 6 Mary Hickey.	1890 1891 1892	82 59 82 59 ***	2 06 2	00 86 65 00 86 65	451 Lot part Not 4 A, 300, 50 x 130, south Bloor-street, west Brock-avenue	plan side of J B Laing J W McHarr, plan . side cor. J B Laing	1895 10: 1890 1891 1892 1893 15: 1890 1891 • #892	2 45 2 5 ^ 5 99 3 9	5 2 00 0 2 00	107 01	street, north of Dun- das-street	892 1063 66 * : 187 188 189 190 24 27 ; ⁻	26 59 7 2 00	1092 25
	avenue	889 391 892 195 175 21 190 391 892	4 40	2 00 10	82 61 42	2 Lot No. 6, plan 840 28 1-12 x 120, east sid Honcesvalles avenue, n e. cor. Lucas-street 2 Lot No. 7, plan 840, 2 x 120, east side Ronces valles-avenue	J Hoodless	1890 1891 1892	136 89	3 42 2 2 U5 2	A Company of	455 Part Lot No. 1, 1 D 121, 52 x 100, as side Bloor-street, S cor. Dufferin-street 455 Part Lot No. 2.	plan outh E. Robert Brown plan jouth east	1690 1891 1892 1893 30 1893 30 1890 1891 1892	2 86 13 07 1 25 7 5 0 11 6 2	2 00	567 93 310 78 258 36	 691 North half lot No. 4, 33 Enily Stowe x 67, went side Delaney- Est late W H crescent, formerly Maude C Kerr	893 68 83 ""	1 72 2 00	
	74 Lot No. 19, plan 696, 50 18 x 132 8-12, south side 18 Fermangh avenue Dunc McGibbon 74 Lot No. 18, plan 696, 50 18 74 Lot No. 18, plan 696, 50 18 74 Lot No. 18, plan 696, 50 18	190 391	2 47	2 00 10	03 34 46	Lot No. 8, Block E, plan 928, 50 x 120, west sid Sunnyside-ave 1 Lot No. 7, Block E, plan 928, 50 x 120, west sid Sunnyside-ave Lot No. 3, Block D, plan	9 Dan Erkwood n Dan Erkwood	1890 1891 1892	1.4.15	2 51 2 2 51 4	00 104 96 00 104 96	 461 Let No. 3, plan 857 x 100, south side Bi street west of Dor court-road 461 Lot No. 4, plan 857 x 100, south side Bi street, west of Dor court-road 	ver- G H Hackborn C H Lund	* 1893 14 1890 1891	3 36 3 0	2 00	148 44	 638 Lot 14 6-12 x 85, west side Delaney-crescent, formerly Maude street, now house No. 41 H Laforce 1 638 Lot 14 6-12 x 132, west side Delaney-crescent, formerly Maude street. 	390 , 12 85	. 33 8 99	14 17
I	74 Lot No. 17, plan 696, 50 18 x 132 8-12, south side 18 Fermänagh avenue 100 McGibbon 74 Lot No. 14, plan 696, 50 18 x 132 8-12, north side 18 Fermanagh avenue 100 McGibbon 18 132 8-12, north side 18 18 Fermanagh avenue 100 McGibbon 18 131 McGibbon 18 18	390	2 47 2 03	2 00 10 2 00 * 4	03 33 632 85 62 632	928. 50 x 120, west sid Sunnyside-avenue Lot No. 8, Block D, plan 928, 50 x 120, west sid Sunnyside-avenue Lot No. 11, Block D plan 928, 50 x 120, west side Sunnyside ave	e Chas H Jagga	1890 1891 ar 1892 ie 1893	91 56 78 86 41 80		00 82 83	 544 Vacant land, 1 is south side Bloorst; east of Symington nue	acre, reet, -ave- blan side f St. Unknown	1888 1889 1890 1893 214	42 6 3	2 00	221 78	now house No. 47 H Laforce 1 638 Lot 14 6-12 x 132, west side Deisney-crescent, formerly Maude street, now house No. 49 H Laforce 1	590 12 55 590 12 57 ; 589	22 E 00	1. 18 11
	74 Lot No. 10, plan for bide 18 x 132 8-12, north side 18 Fermanagh avenue Dunc McGibbon 74 Lot No. 16, plan 696, 50 18 x 132 8-12, north side 18 Fermanagh avenue Dunc McGibbon 18 18 74 Lot No. 16, plan 696, 50 18 18 18 Fermanagh avenue Dunc McGibbon	891 1993 81 60 1993 81 60 1990 1991 1992 81 60	2 03 - 2 03	2 00 4	85 63 632 632 85 63	Lot No. 12, Block D plan 928, 50 x 120, was side Sunnyside ave Lot No. 13, block D plan 928, 50 x 120, was side Sunnyside-ave Lot No. 104, plan 431, 7 x 202 west sid Spencer-avenue,	. Robt Rodge	1890 1893 1890	54 70		00 58 06	Clarens-avenue 133 Vacant lot, 25 x south side Bramp place	102, James King 102, John J Cook. 102, 102, 102, 102,	• 1893 6	3 18 0	2 00	68 29 . 5 25	 59 East part lot No. 9, plan 3679 1 x 132, south side B Westwood 1 Dundas-street W Pinkerton 1 61 Lot No. 7, plan 663, A C Macdonell 10 24 9-12 x 110, south side A D Macdonell 11 Dundas-street J D Macdonell 11 A S Macdonell 11 	990 991 992	16 - 2 00 3 65 - 2 00	_
	819 East part Lot No. 9, 18 plan 509, 24 x 132, nor. 18 side Fern-arenue, for- 18 merly Cherry-st P H Clinkinboomer 18 47 Lot No. 30, Block A, 18 plan 772, 50 x 120, west 18 side Glendale-avenue J C Muirhead 18	991 382 993 70 08 990 992 993 54 92 995	1 75	2 00 1 2 00 1	73 83 789	x 202 west slid Spencer-avenue, South part Lot No. 103 plan 431. 10 x 202, wes side Spencer-ave Lot No. 5. plan 549 70.8-12 x 150, nor. side Victoria-crescent	Unknown t C W Thompso . G L Hilman	1890 1891 1892 1889 1889	58 25	10 19 2 1 45 2 5 91 2	00 61 70	 133 Vacant lot, 25 x south side Bramp place	102, pton J Armstrong. 	- 1890	-	2 00	8 26 8 26 51 63	 61 Lot No. 4, plan 665, A C Macdoneil 12 24 9-12 x 110, south side A D Macdoneil 12 Dundas-street	190 191	3 65 2 00	
	89 Lot No. 57, plan 727, 40 x 132, north side Gar- John McHenry den-avenue	189 190 191	1 00		12 60 760	Lot No. 6, plan 782, 5 x 168, south side Victor ia-crescent	W E Cornell.	1889 1890 1891 1892	-17 10	42 2		608 Lot 26 x 123, house 72, now No. 78, west Beaconsfield-ave	o. 6, W. Abbot	fin .	8 06 · 1 70 5 30 3	2 00	71 76	A S Macdonell 14 61 Lot No. 6, plan 663 A C L'acdonell 14 24 9-12 x 110, south side A D Macdonell 14 Dundas-street J D Mecdonell 14 A S Macdonell 14 61 Lot No. 3, plan 663, A C Macdonell 14 24 9-12 x 110, south side A D Macdonell 14	25 148 70 190 191 192 193 148 70 190	3 65 ⁽³¹⁾ 2 00	
Ŧ	90 Lot No. 2, Block D, plan 18 928, 69 5-12 x 75, north 12 sido Garden-avenue, n.w. 18 cor. Sunnyside-ave Maggie Stw'rt 163 90 Lot No. 1, Block D, plan 12 928, 69 5-12, x 124, nor. 18 side Garden ave	890 191 192 192 193 48 86 190 191 392 93 66 26	1 22 mmmuv 1 65		52 08 768	x 178, south side Victor is-crescent	W _l E Cornell.	1889 1890 1891 1892	18 06 '	1	00 20 51 00 20 52	x 110 6-12, south Chesley-avenue	0, 20 side	1890 1891 1892	5 23 6	3 2 0¢ 5 2 00	27 86 27 85	Dundas-street J D Macd. ueil 14 A S Macdonell 14 24 9-12 x 110, south side A D Macdonell 14 Dundas-street J D Macdonell 14 A S Macdonell 15 A S Macdonell 16 A S Macdonell 16 24 9-12 x 110, south side A D Macdonell 18	92 93 145 70 90 91 92 93 146 70	3 65 ¹ 2 00	151 38
	90 Lot No. 36, block A, plan 772, 695-12 x 108, north side Garden-ave., n.w. cor. Gjendale-ave Alex Craig 185 772 Lot No. 10, plan 713, 50 x 132, north side Gar- W Forbes den avenue	90 91 92 93 65 83 87 88 90 91 92	1 64	2 00 6	59 47 768 768	Lot No. 9, plan 782, 56 x 183, south side Victor ia-orescent	W E Cornell.	1889 1890 1891 1892 1893	18 07	15 2 27 - 2	00 20 52 00 ^{°° 1} 13 24	 75 Lot No. 22, plan 324 x 150, south side lege-street, east of I ferin-street 75 Lot No. 21, plan 324 x 150, south side lege-street, east of I ferin-street 	Unknown P Shakespear 4, 30 Col- Duf- Unknown	1893 200 1890 1891 1892	5 90 6 1 7 16 5 18	2 00	214 07	Dundas-street J D Macdonell 18 A S Macdonell 18 62 Lot 22 x 183 (rear) house thereon, south side Dun- das-street Wm Woods 18 545 Lot 62 x 128, south side	92	8 82 2 00 '82 2 00	
	795 Lot No. 7, plan 649, 50 x 132, north side Gar- den-avenue den-avenue 307 Lot No. 11, plan 591, 50 x 132, north side Har- vard-avenue E N Williams 807 Let No. 12, plan 591, 10known 129 807 Let No. 12, plan 591, 10known	90 49 44 90 91 93 164 04 91	4 10	2 00 17	52 67 70 14 768	Lot No. 2, plan 782, 56 x 148, south side Victor ia-crescent	W E Cornell.	1889 1890 1891 1892	11 30	28 2 28 2	00 ⁻¹³ 58 00 1358	80 Lot No. 42, plan 32 x 166, north side lege-street, n. W. Gladstone-avenue 80 Lot No. 41, plan 324 - 166 north side	4, 30 Col- cor. A Ardagh A Leonard 4, 30 Col- A Ardagh	1890 - 1891 - 1892 - 339 - 1890 - 1891	05 8,47	2 00	349 52	Dundas-street, south- west corner Dufferin- street	89 92 93 . 37 90 y	1 67 2 00 95 2 00	
	Harvard avenue B. N. W. Humms. 100 18: 12 Lot No. 19, plan 591, 50 x 120, south side Har- vard-avenue	93 162 40 90 91 92 93 213 94 90 91 92	5 34	2 00 22	i 768 i 768 1 28 768	Lot No. 4, plan 782, 50 x 158 south side Victor- ia-crescent Lot No. 5, plan 782, 50 x 163, south side Victor- ia-crescent	W E Cornell.	1889 1890 1891 1892 	и п.	1 29 · 2 29 · 2	00 14 06 00 ⁻ 14 06	lege-street 80 Lot No. 40, plan 324 x 166, north side lege-street 80 Lot No. 39, plan 324 x 166, north side	4, 30 Col- A Ardagh A Leonard 4, 30 Col- A Ardagh	1892 153 1890 1891 1892 155	29 3 83		é		89 93 22 85 390 991 992 1993 6 59 (E 25 42
1	The indian-road ansi en m a Thompson 1893	24 02 , .	. 60 2	09 . 26	M4	1	in a cornell.		/		-1 04					•					

50 50

3	THE TORONTO WORLD FRIDAY	WARD NO 6-Continued, 1
WARD 6Contineud.	WARD 6Continued. Division No. 2.	WARD NO. 0 Continued. Division No. 2.
Adverter in the state of the st	Louis Commus La	Atreaded Atr
The store of the state of the s	Descriptions of Property to be Bol to be Sold for Ar- to be Sold for Ar- Sold for	Armount Arsonada in the trans in the trans in the trans or out of the trans in the trans or out of the trans or out of the trans or out of the trans
637 Lot 19.x 132, house No. 65, south side Florence- Thos G Baldwin streat	gueretta-st., now house	de Ritchie- John White 1892 70 69 76 7 33 45 678 Lot No. 10, plan 604, 50 1892
street S D Baldwin 1890 9° 35 23 2 00 11 of 9 Vacant lot 25 x 170, 1890 1891 W side Gladstone-ave., 1892 N of Dundas-street Henry Godson 1893 121 39 100 3 03 12 0 0 126 43	No. 57	1889 1889 1880 1880 1880 1891 1880 1891 1881 1891 1881 1891 1881 1891 1881 1891 1881 1891 1881 1891 1891 1891 1891 1891 1893 30 68 76 2 00 33 41 1893 30 68 76 2 00 33 41 1893 1893 27 82 69 2 00 310 1893 27 82 69 2 00 30 51
9 Vacant lot 25 x 170, W side Gladstone-ave., N of Dundas-street Henry Godson: 1893 121 38 3 03 2 00 126 43	27 Vacant lot 25 x 133 6-12, east side Margueretta- J H Horswell. 1891 et S lot Blorett Anthony Steeles 1893 t S lot Blorett Anthony Steeles 1893 120 11 3 15 2 00 131 26 66 South 1-2 10 Day 200 100	1890 1890 1890 340 Lot No. 37, block T, W D Wilson 1891
9 Vacant lot 25 x 170, W side Gladstone-ave., N of Dundas-street Henry Godson 1892 1893 121 38 3 03 2 00 126 41 1890	28 Vacant lot, 50 x, 133, John B Laing 1891 east alide Margueretta- John MCHarry. 1892 1893 256 60 6 41 2 00 265 01 92 Lot No. 13,	1899 TALE No. 78 block T. W.D. Wilsonson, 1891
9 Vacant 108 25 x 170, W side Gladstone-ave., 1 N of Dundas-street Henry Godson 1892 1 N of Dundas-street Henry Godson 1893 1890	28 Vacant lot, 50 x 133, John B Laing 1891 east side Margueretta- John McHarry. 0892 st., S of Bloor-st John McHarry. 1895 1890 256 60 6 41 2 00 265 01	50 x 126, 1890 outh side 1891 bt OK Horning 1893 72 55 1 81 2 00 76 36 340 Lot No. 39, block T, W D Wilson 1891 plan M 88, 36 x 120, E Marg E Dow 1892 side Albert-ave E Henderson 1890
9 Vacant lot 29 6-12 x 170, 1891 W side Gladstone-ave., 1892 N of Dundas-street Henry Godson 1893 143 23 3 58 2 00 148 83 97 Lot No. 36, plan D 121, 1890 50 x 176, west 1891 side North Gladstone- 1892 1892 145 23 3 58 2 00 148 83	28 Vacant lot 50 x 133 6-12 John B Laing. 1891	outh side t OK Horning 1893 48 10 1 20 2 00 . 51 30 side Albert-ave E Henderson 1893 27 82 00 2 00 1890
97 Lot No. 37, plan D 121, 1890 4	st., S of Bioor-st John McHarry. 1893 256 59 6 40 2 00 264 99 A 147, west holme-road	side Rus o H Scherthard 1892 92 81 2 32 2 00 97 13 plan M 88, 36 x 120, E Marg E Down. 1893 27 82 69 2 00 30 51 side Albert-ave E Henderson 1895 27 82 69 2 00 30 51
ATONUE		0. house No. ide St. 1890 1891 559 16 13 98 2 00 575 14 340 Lot. No. 42, block T, W D Wilson 1891 1891 ide St. north of 1891 559 16 13 98 2 00 575 14 340 Lot. No. 42, block T, W D Wilson 1891 1892 , house No. side Albert-ave E Henderson 1893 27 82 69 2 00 30 51 , house No. side St. north of 1891 1891 1891 1891 , house No. side Albert-ave E Henderson 1890 1891 , house No. side Albert-ave E Henderson 1891 , house No. side Albert-ave E Henderson 1891 , house No. side Albert-ave 1891 27 82 69 2 00 30 51
97 Lot No. 42, plan D 121, 50 x 176, west 8891 side North Gladstone- 1892 18 50 7 40 2 00 153 30	28 Vacant lot 50 x 133 6-12 John B Laing. 1890 34 Lot 25 x 160 28 Vacant lot 50 x 133 6-12 John B Laing. 1891 294, west esst side Margueretta- John McHarry. 1892 256 59 6 40 2 00 264 99 Clarens-ave	in min. in allice McGregor 1891 47 17 1 18 2 50
121 50 x 176, west side North Gladstone- serab Kinzinger 1892 206 63 5 16 2 00 213 7	28 Vacant lot 50 x 133 6-12 John B Laing. 1891 east side Margueretta- John McHarry. 1892 et. S of Biorrat John McHarry. 1893 256 59 6 40 2 00 264 99 side St. C	160, west 1891 larens-ave., 1892 18 44 1 46 2 00 61 90 340 Lot No. 45, block W D Wilson 1890
98 Lot No. 32, plan D, 1890 121. 50 x 175, west 1891 side North Gladstone- avenue and the start Kinzinger 1893 206 64 5 16 200 213 8	28 Vacant lot 50 x 133 6-12 John B Laing 1890 34 South part plan 588, 20 east side Margueretta- John McHarry. 1892 34 South part plan 588, 20 st., S of Bloor-st John McHarry. 1893 256 59 6 40 2 00 264 99 side St. C	larentsaver, W Blashford 1890 7 60 19 2 00 9 79 341 Lot No. 46. block T. W D Wilson 1891
T 184, east side A Cont Gibbon. 1891 Gladstone-ave., S E cor Gladstone-place	sast and Margueretta John McHarry. 1893 256 59 6 40 2 00 264 99 Clarens-ave., Dundas-stree	north of t
Gladstone-avenue, now mile 4 miles and 100 00 56 0.00 94 7	east side Margueretta- John McHarry, 1892	L Clarens- 1890
50, west side Gladstone- Unknown [590 avo, S W cor Peel-ave Wm Croft [590 1892 118 60 2 96 2 00 123 5 557 Lot No. 74, plan 590, 50 x 116, north side Geof- J J McCallum [890 frey-street Nor B Sanson [893 30 24 . 75 2 00 1 32 9	28 Vacant lot, 30 x 133, east side Margueretta- John McHarry. 1892 st., S of Bloor-st John McHarry. 1892 st., S of Bloor-st John McHarry. 1893 153 95 3 85 2 00 159 80 622 Lot 17 x 75 48, west side sins-avenue 28 Vacant lot, 30 x 133, east side Margueretta- John McHarry. 1893 153 95 3 85 2 00 159 80 151 Lot 17 x 90, 163, east side 28 Vacant lot, 50 x 133, John B Laing 1890 151 Lot 17 x 90, 163, east side	5 St. Clar- Frank Hayes 1890 4 04 10 2 00 6 14 1890
irey-street	st., S of Bloor-st John McHarry. 1893 256 59 6 40 2 00 264 99 625 Lot No. 71, 1890 120 133, John B Laing 1891 1202 1202 1202 1202 1202 1202 1202 12	plan 588, 50 1890 iside St. 1892 ie Jas Henderson 1893 56 30 1 40 2 00 59 70 Jan M 88, 35 x 120, E Marg E Dow 1893 28 18 71 2 00 30 89 ie E Henderson 1893 28 18 71 2 00 30 89
the set we want to be a set of the	ast. S of Bloor-st John McHarry. 1892 256 59 6 40 2 00 264 99 625 Lot No. 78, x 120, east 3 28 Vacant lot, 50 x 133, John B Laing 1890 1891 1892 ast side Margueretta- John McHarry. 1892 256 59 6 40 2 00 264 99 625 Lot No. 78, x 120, east 3 28 Vacant lot, 50 x 133, John B Laing 1891 1892 1892 1893 ast side Margueretta- John McHarry. 1892 256 59 6 40 2 00 264 99 624 North 1-2 h plan 583, 25 59 6 40 2 00 264 99 53 54 North 1-2 h	side St. John Holden 1890 13 78 34 2 00 16 12 341 Lot No. 51, block T, W D Wilson 1892 plan M 88, 36 x 120, E Marg E Dow 1892 side Albert-ave E Henderson 1893 28 18 71 2 00 30 89
-515 Lot No. 204, plan 405, 50 x 133, west side Have- lock-street John Denison, 1890. 30 97 77 2 00 33 7		
546 Lot No. 23, plan D 262, 50 x 177, south side Hep- E D Woods bourne-street E G McMaster. 1890 21 26 53 2 00 23 7	9 30 Lot No. 27, plan 572, 25 x 133 6-12, west side Margueretta-street G D Hunter G D Hunter G D Hunter	215 x 124, Helen's- Mary A McGregor HS Mars
547 Lot No. 22, plan D 262, 50 x 133, north side Hep- E D Woods bourne-street E G McMaster. 1890 21 26 53 2 00 23 7 1889	BIOOT-STreet I H Radiord 1893 189 At A VA O OG 105 15	ot No. 70, 1892 x 120, east 1892 nn=avo
511 Lot No 72, plan John White 1890 790 20 x 110, T J Travers 1891 south side Herman 1892 avenue John Minto 1893 26 87	Bloor-street I H Radford 1893 188 76 4 72 2 00 195 48	1890
69 West part lot No. 73, 1889 plan 790, 11 8-12 x 110, 1891 south side Horman-John White 1892 syonue A M Taylor 1893	now house No. 302 Wm S Pearcy. 1892 55 93 1 40 9 00 69 33 40 Lot No. 7,	
142 Lot 15 x 68, house No. 2, north side Hickson- street, formerly Arthur- street	135 0-12, east side Mar- guersttast., north of College-street LBrennan 1890 39 65 99 2 00 42 64 Heiens-aven 40 Lot No. 8,	1890 1890 1890 1890 1890 1890 1890 1890
1581 14-5 acres west side Indian-road, north of Dich Dack avana, being	College-street L Brennan	1890 plan 706, 25 1891 7999 343 Lot No. 29, black N, 4891
Description Description <thdescription< th=""> <thdescription< th=""></thdescription<></thdescription<>	Superstrats., now house gueretta.st., now house 1890 24 58 62 200 27 20 40 Lot No. 10, x 100 100 1890	1890
side Indian-road, part of of lands 1892 side Indian-road, part of of lands 1892 assessment of 13 acres Richard West. 1893 1251 29 31 29 2 00 1284 1 35 Vacant lot, 159 2-12 x 1890 1890	gueretta-st., south of W T Stuart MD 1892 Bloor-street	1890
140, east side Morta Lansdowne-avenue Alice McGregor 1893 659 29 16 30 2 00 670 1 26 Vacant lot 69 x 140, east side North Lans 1890	59 133 6-12, west side Mar- gueretta.st., south of Bloor-street	t side St. Chas Norman 1693 43 34 1 08 2 00 46 42 plan a 65, 35 x 125, 2 & AC Thompson 1893 28 89 72 2 00 31 61 side Albert-ave W S& AC Thompson 1893 28 89 72 2 00 31 61
downe-avenue, N of Arch MoGregor 1895 287 33 7 18 2 0 296 College-street Arch MoGregor 1895 287 33 7 18 2 0 296 56 Vacant lot, 294 x 140. east side North Lanz- downe-avenue, N of College-street Arch McGregor 1893 1224 30 30 60 2 00 1256	gueretta-street Robert Worth. 1992 24 47 86 2 nm 37 33 plan 367, 12 46 Vacant lot, block A, 1890 plan 873, 195 x 62, S 1891 1892 13 36 9 33 9 00 97 69	8-12 x 120, 1890 1891 23 71 0- 2 00 26 30 1892 No. 52 Unknown 1890 1893 23 89 72 2 00 51 61 1893 1890 1893 1893 1893 1893 1893 1893 1893 1893
College-street	528 Lot 36 10-12 x 76, west side Mechanics- avenue	plan 438, 1892 20 20 20 20 20 20 20 20 20 20 20 20 20
37 Lot 66 9-12 x 140, east side North Lansdowne- John Teevin 1890 1891 sve, bounded north by Chas A Fitch 1893 1893 house No. 505 John Teevin 1893	533 Vacant lot, 25 x 115, south side Middleton- evenue 155 1893 134 \$2 0 37 2 00 140 19 Stonehouse- 561 Lot No. 25, 41 9-12 x 9 00 1890 134 \$2 0 37 2 00 140 19 561 Lot No. 25, 41 9-12 x 9	plan 438, 1889 9 22 20 20 11 45 plan 438, 1889 9 22 20 11 45 pres Unknown 1889 9 22 20 11 45
1890 1890 38 Lot No. 60. plan 588. 34 8-12 x 124. west side Henry Bracken. North Lansdowne-ave John Dunn 1895 187 00 4 67 2 00 193 78 Lot No. 59. plan.588.50 1890	The second	plan 438, 1889 9 27 20 200 11 47 side Albert-ave W S & A C Thompson 1895 1890 1890 1890 iside Albert-ave W S & A C Thompson 1895 1890 1890 iside Albert-ave W S & A C Thompson 1895 1890 1890 iside Albert-ave W S & A C Thompson 1895 1890 14 iside Albert-ave W S & A C Thompson 1895 1890 14 iside Albert-ave W S & A C Thompson 1895 1890 16 iside Albert-ave W S & A C Thompson 1895 1890 16 iside Albert-ave W S & A C Thompson 1895 1890 16 iside Albert-ave W S & A C Thompson 1895 1890 16 iside Albert-ave W S & A C Thompson 1895 1890 16 iside Albert-ave W S & A C Thompson 1895 1890 16 iside Albert-ave W S & A C Thompson 1895 1890 16 iside Albert-ave W S & A C Thompson 1895 1890 16 iside Albert-ave W S & A C Thompson 1895 1890 16 iside Albert-ave W S & A C Thompson 1895 1890 16 iside Albert-ave W S & A C Thompson 1895 1890 1890
38 Lot No. 59, plan, 588, 50 1890 x 124, west side North 1891 Lansdowne-ave., N of Henry Bracken. 1892 Dundas-street	46 ton-avonue	le Shirley- M Curran
x 124, west side North Lansdowne-ave, N of Henry Bracken. 1892 Dundas street John Dunn	46 640 Vacant lot, 25 x 65, east side Northern- place Alfred Preston 1890 1891 1592 25 31 62 200 27 93 565 Vacant lot, 25 x 65, place 25 x 65, south si 88 East part place 88 East part	16 Snirley- 1893 173 12 4 35 2 00 179 45 1 120, north side birtie- G J St Ledger. 1893 20 28 63
plan 583, 15 4-12 1 2 0 2 0 68 1 3 1 62 2 00 68 1 3 1 62 2 00 68 1 3 1 62 2 00 68 1 3 1 62 2 00 68 1 3 1 62 2 00 68 1 3 1 62 2 00 68 1 3 1 62 2 00 68 1 3 1 62 2 00 68 1 3 1 62 2 00 68 1 3 1 62 2 00 68 1 3 1 62 2 00 68 1 3 1 62 2 00 68 1 3 1 62 2 00 68 1 3 1 62 2 00 68 1 3 1 62 2 00 68 1 3 1 62 2 00 68 1 3 1 62 2 00 68 1 63 1 63 1 63 <	west side Northern- place WT Stone 1893 11 00 27 2 00 13 27 side Sylvan 45 443 South part lot No. 31, plan M 44, 34 x 96 2-12, New Store 1889 1889 1889 1889 1889 1890 1891 1891 1891 1891 13 27 13 27 13 27 13 27 13 27 13 27 13 27 13 27 13 27 13 27 14 3 27 14 3 27 14 3 27 13 27 13 27 13 27 13 27 13 27 13 27 14 3 27 14 3 27 14 3 27 14 3 27 14 3 27 15 37 15 37 15 37 16 37 16 37 16 37 16 37 14 37 16 37 16 37 13 27 16 37	avenue J G Moody lot No. 23, 1891 x 204, south 1892 avenue J G Moody 1893 527 98 13 17 2 00 543 15 346 Lot No. 5, plan 786, 1891 346 Lot No. 5, plan 786, 1891 1892 346 Lot No. 5, plan 786, 1892
downe-ave., N of Mary A McGregor 1893 202 15 5 05 2 00 209 157 North 1-2 lot No. 40, 1889 1891	east side Perthest. S Saldwin. 1892 37 76 94 200 40 70 462 Lot No. 14, x 128, son Thoroid-ave 446 Vacant strip 1 x 326 9-12. Unknown 1891 560 Lot 16 x 12	plan 661, 33 th side Graham & McLean 1890 nue
avenue Jennette Lamond 1893 128 47 3 21 2 00 133 554 Lot No. 32, plan 588, 50	68 west side Perth-st., S Tor L & I Co 160	
Lansdowne-ave Marion Farweit 2005 20 20 623 Vacant lot 30 x 140, east side North Lans- downe-ave W T Stone 1890 38 12 95 2 00 41	Perth-st., south of Bloor-street	1880 50 x 129, 1891/ Wyndham- 1892 1892 1892 1892 1892 1892 1892 1893 194 63 4 86 2 00 201 49
601 Lot 25 x 125, house No. 64, west side Lisgar- John A Worrell 1389 street	Perth-ave., south of Bloor-street Mat Wilby 1893 41 57 1 03 2 00 44 60 188 Lot No. 57,	plan 590, 50 side Walter- min
479 West part lot No. 64, EJ Radeliffe 1889 plan 324, 27 x 166, A G Clements & 1891 south side Lindsay- Samuel Hall 1892 avenue	43 64 Lot No. 11, plan 790, 20 1889 x 110, east side Ritchie- John White 1891 1891 1891 avenue	x 100, south W 3 Temantum 1002 30 18 75 2 00 - 32 93
184 Lot No. 63, plan 324, 30 1891 x 165, S side Lindsay- svenue	31 55 North 1-2 lot No. 21, plan 790, 10 x 110, east John White 1891 1997 19	1890 1890 1890 1890 1890 1890 1890 1890
984 Lot NO. 02, pinh bet, 03 1892 x 166, S side Lindsay- avenue	10 66 Lot No. 22, plan 790, 20 1890 1891 10 east slide Ritchie- John White	1889 1889 1890 1890 plan 604, 50 1891 50 x 50 x 50 x 1892
plan 524, 20 x 166, south plan 524, 20 x 166, south alde Lindsay-avenue A G Clements 1893 469 66 11 74 2 0 Q . 483	40 avenue a mer mer Mrs FJ Ferguson 1893 . 36 68 76 2 00 33 45 strong-ave	m side and C Donaldson 1893 61 52 1 53 2 99 65 05 Brown's-avenue James Hayes 1893 42 03 1 95 2 99 45 98

) _ t		A A A			
WARD 6Continued.	THE TOR		WARD NO. 6C		9 WARD NO. 6Continned.			
Division No. 3.	Division	No. 8.	Division No. 3	3.	Division No. 3.			
Regiator Follo. Regiator Follo. Regiator Forson Assessed as Person Assessed as Arrear Arroars in Arrears Annount of Taxees Annount of Taxees	And the second as Owned as Own	Years in Arrease, in Amount of Taxes is Arrease, for Commis sion. Charges for Adves	Register Follo.	Amount of Taxes In Arroara, Charges for Commis sion, Charges for Adves tising, Total,	Register Folio. Register Folio. Assessed as Owna or otherwise. Amouut of Taxes Amouut of Taxes for therwise. Amouut of Taxes Amouut of Taxes			
347 Lot No. 11, plan 786, 1890 50 x 107, east side Robt Brown 1892 Brown's-avenue James Hayes 1889 1890	45 08 345 Lot No. 282, plan M 13, 50 x 125, west side E Henderson 1 Campbell-ave Unknown	890 891 1892 893 40 12 1 00 2 00 . 43 12 1890	366 Lot No. 12, Block K, 1890 plan M 58, 36 x 120, 1891 west side Emerson-ave- nue	27 48 1 63 2 00 30 16	241 Lot No. 4, block T, plan M 88, 32 x 100, S W D Wilsonx 1891 1892 1892 24 30, 60 2 00 24 1 Lot No. 3, block T, plan M 88, 32 x 100, S W D Wilsonx 1893 241 Lot No. 3, block T, plan M 88, 32 x 100, S W D Wilsonx 1890 1891 1892 243 Lot No. 3, block T, plan M 88, 32 x 100, S W D Wilsonx 1892 244 30 80 2 00			
547 Lot No. 12, plan 786, 50 x 107, east side Robt Brown.s 1891 Brown's-avenue James Hayes 1893 / 42 03 1 05 2 00-	45 08 545 Lot No. 284, plan M 13, 50 x 125, west side Camp- E Henderson beil-avenue Unknown	892 893 28 32 1 70 2 00 7 31 02	306 Lot 15 x 75, house No. W A Grant 1881 264. west side Franklins A H Myers 1892 svenue	63 58 1 59 2 00 67 17	side Lappin-ave			
348 Lot No. 20, plan 786 Clara Hayes 1889 50 x 105, west side Robt Brown 1892 Brown's-avenue Clara Hayes 1893' 33 94 1 84 2 00	345 Lot No. 285, plan M 13, 1 50 x 125, west side Camp- E Henderson 1 36 78 bell-avenue 1	890 893 28 31 70 2 00 31 01	206 Lot 38 x 75, house No. W A Grant	79 99 2 00 2 00 83 99	plan M 88, 32 x 100, N side Lappin-ave , W, S& A C Thompson 1893 24 26 B0 2 00 jz 26 86 210 Lot No. 22, block N, 1891			
342 Lot No. 19, plan 786, Clara Hayes 1889 50 x 105, west side Robt Brown 1892 Brown's-avenue Clara Hayes 1893 33 94 84 2 00	345 Lot No. 286, plan M 13, 1 50 x 124, west side Camp- E Henderson 1 bell-avenue 1 36 78 345 Lot No. 287, plan M 13,	890 28 31 1, 70 2 00 7 31 01	674 Lot A, flan M 64, 50 x 115, west side Frank- lin-avenue, s.w. corner Edith-street W. Clark	8 51 21 2 00 10.72	plan M 88, 32 x 100, N side Lappin-ave W. S& A C Thompson 1893 24 20 00 2 00 26 80			
348 Lot No. 18, plan 786, Clara Hayes 1889 1891 1 1 50 x 105, west side Robt Brown 1892 33 94 84 2 00	36 78	892 34 68 1 87 2 00 37 55 1889	672 Lot No. 9, plan M 13, 44 x 125, north side Hugo- avenue	7 49 18 2 00 9 67	plan M 88, 32 x 100, N side Lappin-ave , W. S& A C Thompson 1893 24 25 [] 60 R 20 26 85 1890			
548 Lot No. 17, plan 786, Clara Hayes 1889 50 x 106, west side Robt Brown 1882 Brown's-arenue Clara Hayes 1892 33 94 84 200	side Dovercourt-road R McLennan 1	1891 1892 1893 126 99 3 17 2 00 132 16	672 Lot No. 10, plan M 13, 44 x 125, north side Hugo- avonue	7 49 18 2 00 9 67	plan M 88, 32 x 100, N side Lappin-ave W. S& A C Thompson 1893 24 25 60 2 00 41 26 85 1890			
348 Lot No. 16, plan 786, Clara Hayes 1889 1891 1891 1892 50 x 106, west side Robt Brown 1892 1892 Brown's-argenue	36 78 573 Lot No. 42, plan 622, Block G, 45 x 132, west side Dovercourt-road John Ker 1 56 78 573 South half lot No. 41, Block G, plan 622 22	889 . \$ 07 1 ; 10 2 00 ; 5 17	1 x 125 north side Hugo-	6 83 17 2 00 9 00	plan M 88, 45 x 100, N side Lappin-ave W. S& AC Thompson 1893 B9 54 BS E 00 1. 42 48 1890			
348 Lot No. 15, plan 786, Clara Hayes 1883 35 94 84 2 00 50 x 106, west side Robt Brown 1889 1881 1881 1881 50 x 106, west side Robt Brown 1882 1881 1881 1881 50 x 106, west side Robt Brown 1882 1881 1881 1881 1893 33 94 84 2 00 1883 1881 1881 1881 1881 1881 1881 1881 1881 1881 1881 1881 1883 1881 1883 1881 1881 1883 1881 1881 1883 1881 1883	132 west side Doverco't- road John Ker 1	1889 198 i.i 04 2.00 i 4.02	Hugo-avenue S H Janes 1890 577 Lot No. 22, Block D, 1889 plan 622, 45 x 138, east W Whiteman side Hamburg ave Thos Gedge	6 83 17 2 00 9 00 97 34 2 43 2 00 101 77	plan M 88, 32 x 100, N 1892 side Lappin-ave R W Caldwell 1893 21 94 54 2 00 = 24 48			
348 Lot No. 14, plan 786, Clara Hayes 1883 33 94 84 2 00 50 x 106, west side Robt Brown 1881 1881 1881 1881	 36 78 593 Lot No. 16, Block L, plan 622, 45 x 135, north side Dovercourt Park W Black 1 594 Lot No. 17, Block M, 	1892 1893 39 65 99 2 00 42 64	578 Lot No. 10, Block R plan 622, 45 x 138, east side Hamburg ave John Booth	6 28 15 2 00 8 53	209 Lot No. 23, block P, 1891 plan M 88, 32 x 100, N 1892 pt of 54 5 00 24 48			
Brown's-avenue Clara Hayes 1893 33 94 1 84 2 00 348 Lot No. 13, plan 786, Clara Hayes 1889 50 x 107, west alde Robt Brown 1892	side Dovercourt Park A F Hatch, 1 594 Lot No. 18, Block M, plan 622, 45 x 135, north R Kennedy 1	1889	578 South part lot No. 11, Block R, plan 622, 10 x 138, east side Hamburg- avenue	1 41 , 03 2 00 3 44	209 Lot No. 24, block P, plan M 88, 32 x 100, N side Lappin-ave plan R W Caldwell			
Brown's-avenue Clara Hayes 1893 33 93 1 84 2 00 548 Lot No. 21, plan 786, Clara Hayes 1889 71 9-12 x 104 8-12, west Robt Brown 1891 1891	36 77 side Dovercourt Park A F Hatch 1 280 Lot No. 13, Block M, 1	1890 1891	579 North part Lot No. 12, Block R, plan 622, 9 x 138, east side Hamburg- ave now next of house 1889	13 64 34 2 00 15 98	209 Lot No. 25, block P, 1890 plan M 88, 45 x 100, N side Lappin-ave			
side Brown's-ave	280 Lot No. 14, Block M, plan 622, 45 x 135, north	1890 1891 1892	No. 281	19 55 48 2 00 22 03	210 Lot No. 19, block N, 1890 plan M 88, 45 x 100, N 1892 side Lappin-are, N W cor McKenzie-are W S & A C Thompson 1893 77 45 1 93 2 00 al 81 35			
west side Brock-ave- J Dow 1891 nue Tor Invest Co 1892 2 14 06 200 662 Lot 16 8-12 x 113 8-12.	# 20 281 Lot No. 15. Block M. Unknown	1893 62 15 1 55 2 00 65 70 1890 1891	burg-avenue	89 96 2 24 2 00 94 20	210 Lot No. 20, block N, 1890 plan M 88, 32 x 100, N side Lappin-ave W S& A C Thompson 1893 24 26 60 2 00 1 26 8d			
	14 01 45 x 135, plan 622, north H R Taylor side Dovercourt Park Unknown	1892 1893 62 06 1 55 2 00 : 65 61	579 Lot No. 43, block 1889 O, plan 622, 45 x 138. west side Ham- John Dunlop burg-avenue Joseph Hudson.	89 96 2 24 2 00 94 20	206 Lot No. 12, block W, plan M 88, 36 x 127, N side Lappin-ave Thomas Gedge. 1890 1891 1892 20 45 1 51 2 00 -1 22 96 1890			
543 Part Lot No. 46, plan 923, 18 x 114, east side Brook-avenue		1890 1891 1892 1893 60 38 1 50 2 00 63 85	burg-avenue Joseph Hudson, 397 North part lot No. 37, 1890 block O, plan 622, 22 x 1890 189 138, house No. 184, west Unknown	The second states and	208 Lot No. 11, block W, plan M 88, 36 x 127, N side Lappin-ave, Thomas Gedge. 1890 1890 1890 1890			
570 East half Lot No. 3, Block D. plan 622, 20 x 122, north side Bloor- street W. H Avis 1889	13 40 605 Part Lot No. 37, south side Shanley-street, now house No. 846 Dovero'rt road	1889 ISI 04 200 385	side Hamburg-ave Geo Pugsley 399 Lot No. 9, block D , plan 622, 45 x 138, now 1890		208 Lot No. 9, block W, plan M 88, 36 x 127, N side Lappin-ave E Howell			
648 Part Lot No. 5, plan 392, 114 x 330, north M McIntyre side Bloor-street, west J L & Margaret N. Railway track E Dow	227 99 Part Lot No. 11, Block M. plan 622, 45 x 93, south side Dovercourt WF Lawrence	890 1891 1892	E side Hamburg-ave A Parsons		209 Lot No. 8, block W, plan M 88, 36 x 127, N side Lappin-ave			
#38 Part Lot No. 20, plan Jos Davidson 189 417, now lot No. 10, Sam Muttom 1890 1 plan 946, 50 x 145, north I H Radford 1892 side Bloor.street	Park A B Cuff 1 280 Lot No. 15, Block L, plan 622, 45 x 135, J J Spence	1893 48 69 1 21 * 2 00 , 51 90	Hamburg-ave	47 65 1 20 2 00 50 85	680 Lot No. 13, block X, plan M 88, 36 x 127, S side Lappin-ave, R C Davidson, 1893 12 96 39 2 04 15 22 680 Lot No. 12, block X,			
438 Part Lot No. 20, plan 417, now lot No. 11, plan 946, 50 x 145, h'se Jos Davidson 1889 No. 1578, morth side Bl'r I H Radford 1891	north side Dovercourt A J Stephens	1889 1891 28 10 70 2 00 70 80	Hamburg-ave Wm J Kirby 1893 655 Lot No. 18, block R, plan 622, 45 x 138, east	oy 17 1 72 2 00 72 89	plan M 88, 36 x 127, S side Lappin-ava, R C Davidson, 1890 12 96 32 2 2 0 15 25 681 Lot No. 31, block W, 1 1 1 1 1 1 plan M 88, 36 x 127, 1 1 1 1 1 1 1 1 1 1 1 1 1 1 1 1 1 1 1			
439 Part Lot No. 20, plan	294 Lot No. 1, plan 946, 50 Jos Davidson, x 100, west side Dundas- S S Mutton&Co J street, northwest corner I H Radford	8889 890 891 1892 893 180 31 4 80 7 2 00 186 80	side Hamburg-ave T Varens 1880 656 Lot No. 35, block C, Mary Kay 1889 plan 622, 45 x R Galbraith & 1890 138. west side Ham- W S Ziller 1892	and the second	N side Lappin-are, now houses No. 4 and 6 D Newman			
Al, 100 165 x 145, h'so Jos Davidson 1889 No. 1684, N side Bloor I H Radford 1891 street John N Grant 1892 60 82 1 52 2 00 439 Part Lot No. 20, plan Jos Davidson 1889 417, now 10t No. 13, Sam Mutton 1889 plan 946, 50 x 145, h'so I H Radford 1891		889	657 Lot No. 34, block C, Mary Kay 1889 plan 622, 45 x R Galbraith 1893 138, west side Ham- W S Ziller 1889	- Area and a second	plan M 88, 36 x 127, N side Lappin-ave - J H Bentley			
No. 1590, n. side Bloor-st John A Grant 1892 97 39 2 43 2 00	101 82 Bloor-street John N Grant., 1 294 Lot 39 x 100, house No. 1117, now 1141, west	893 150 08 ' 3 70 2 00 155 83	burg-ave Win Galbraith 1005 657 Lot No. 33, block C, Mary Kay 1889 plan 622, 45 x R Galbraith & 1890 179	94 00 Z 20 Z 00 50 00	381 Lot 25 x 107 3-12, 1891 house No. 428, west side 1892 1893 45 31 1 18 2.00 48 44 Margueretta-st as as as 1893 45 31 1 18 2.00 48 44 1889 1889 1889 1 1 18 2.00 48 34			
440 Part Lot No. 20, plan Jos Davidson 1889 417, now lot No. 14, Sam Mutton 1890 plan 946, 50 x 145, h'se I H Radford 1891 No. 1596, n. side Bloorst John N Grant 1892 95 08 2 37 2 Part Lot No. 8, 14 x 125 porth side Bloorstreet, H Winnett 1890	99 45 676 Lot No. 9, plan 776, 50 188.12 est side Dun-	891 52 61 1 31 2 00 55 92 890)	burg-ave	110 06 2 75 2 00 114 81 17 96 44 2 00 20 40	281 Vacant strip, 1 x 66, Unknown			
house No. 1306 JL & ME Dow 1892 30 68 1 77 2 00 432 Part Lot No. 8, 14 x 125 north side Bloor-street. 1890	33 45 34 Gas-street Dr W Lehmann, 1 676 Lot No. 8, plan 776, 50 x 172 5-12, east side Dun- das-street Dr W Lehmann, 1	890	654 South part lot No. 12, block R, plan 622, 36 x 138, east side Hamburg-	the second second second	662 Lot No. 38, plan M 36, 50 x 113 8-12, east side Margueretta-st			
unfinished house thereon H Winnett 1891 west of McKenzie-ave JL & M E Dow 1892 41 38 1 03 - d 432 Part Lot No. 8, 14 x 125	44 41 581 Lot F, plan 605, 30 x 120, west side Dufferin- street	889 . 8 45 1 06 2 00 1 7 51	279	A the second	374 North 1-2 lot No. 35, 1890 plan M 36, 20 x 1891 113 8-12, E side Mar- J Dow			
north side Bloor-street. Infinished house thereon H Winnett 1891 west of McKenzie-ave JL & ME Dow 1892 41 38 1 03 2 00	581 Lot 54, plan 604, 30 x 120, west side Dufferin- street	889 2 45 n6 2 00 7 51 890 891	Salem-ave G B Stevenson 1893 258 Lot No. 28, plan 622, D Stevenson 1890 block M 45 - 132 S. Mrs. J Stevenson 1892		No. 377			
432 Part Lot No. 8, 14 x 125 north side Bioor-street, west of McKenzie ave., H Winnett 1890 unfinis'd house thereon JL & M E Dow. 1892 41 38 1 00 z 00	A4 41 Side Duiterin-street D mitcheins =	1892 1893 124 42 : 3 11 2 00 129 53 1889 1890	side Hallam-st G B Stevenson. 1890 261 Lot No. 5, block S, 1891 plan 622 45 x 132, north 1892	A CARLER AND A CARLE	gueretta-st, now house J Dow			
\$32 Vacant lot part No. 8, 1890 56 x 125. north side 1890 Bloor street, west of Mc- H Winnett	125 17 125 17 125 17	891 892 893 126 58 5 18 2 00 131 73	side Hallam-st PA Small	and the second second second second	house No. 403, east side J Dow 1891 Margueretta-st Marg E Dow 1892 82 07 4. 80 2 00 84 82 376 Part lot No. 30, plan M 1890			
437 Part Lot No. 20, plan Jos Davidson 1889 417. now lot No. 9, plan Sam Mntton 1890 946, 50 x 145, house No. 1 H Radford 1891 1568. nor. side Bloor-st John N Grant. 1892 98 50 2 46 z 00	389 South half Lot No. 23, Block C, plan 622, A H Mallock 1 22 6-12 x 138, east side Joseph Mallock Dufferin-street Unknowa 1	891 892	132 south side Halam- Unknown.em. 1893 street		house No. 405, east side J Dow 1891 Margueretta-st Marg E Dow 1892 32 07 50 2 00 11 B4 87			
577 Lot No. 37, Block N, plan 622, 45 x 138, west side Bartlett-avenue	658 Lot 18 3-12 x 138, house No. 1311, east side Duf- ferin-street	890 18 64 : 46 2 00 21 10	590 Lot No. 29, block L, H Russell plan 622, 44 x 132, south Chas Booth 1890 side Hallam-st Allan	131 80 8 30 2 00 137 10	No. 435, east side Mar J Dow 1892 25 97 1 55 2 90 28 62 gueretta-st Marg B Dow 1892 25 97 1 55 2 90 28 62 1890 1891			
104 Seven scres, Dovercourt 1890 194 Seven scres, Dovercourt 1891	No. 1312, east side Duf- ferin-street JT Culverwell 1 659 Lot 19 x 120, house No.		plan 622, block R, house No. 186, now No. 236, 18 x 132, north side Hal- lam-st	1 43 03 2 00 8 46	No. 380, west side Mar- J Dow			
svenue Land Secur Co: 1883 2465 20 61 63 2 00	1024, west side Dufferin- street Wm O'Donnell 1 660 Lot 26 x 120, house No. 1026, west side Dufferin- street Wm O'Donnell 1		592 Lot No. 6, block R, plan 622, 62 x 132, north side Hallam-st J J Lappin 1889 1890	the second second second second second second	BIDO MAIS DOLOGOUS INT THE STATE			
103 Lot No. 35. Block R, plan 622 45 x 138, west side P McEachren 1892 Bartlett-avenue Trotter 1893 69 04 1 72 2 00 1883	72 76 390 Lot No. 11, Block O, plan 622, 45 x 138, east Dr Jas Spence side Dufferin-street Dr Jno Spence	890	353 Lot No. 4, plan 786, 1881 33 8-12 x 90, south side Robt Brown 1892 Jenet-svenue Allan MoLean. 1893 1890 1893		Margueretta-st W A Brunt 1893 45 82 2 18 2 00 48 40			
109 Lot No. 34, Block R, plan 622, 45 x 138, west side Bartistt-ave	81 83 392 Vacant iand, walf-acre, west side Dufferin-street, Francis Hand. 1 south of Wallace-ave Ed Hand, jr	890 881 88 60 1 56 9 00 95 16	238 Lot No. 29, block X, 1891 plan M 88, 36 x 127, S L Security Co 1892 side Lappin-ave C E Tilvey 1893 681 Lot No. 26, block W, 1890 36 x 127, plan M 88, N 1890	and the second	571 Part lot No. 34, plan M36, 15 x 113, now house J Dow			
B12 Lot No. 7, Block E, plan 1890 1891 622, 45 x 138, east side 1892 Bartlett-avenue D McGregor 1893 69 17 1 72 2 00	303 Lot No. 9, plan M 1,	890 891 893 98 99 2 45 2 00 102 58	sido Lappin-ave 5 H Bentiey 1835 682 Lot No. 23, block W, 7 plan M 88, 36 x 127, N		665 Lot No. 56, plan M 36, 50 x 106 10-12, W side Marguerettast			
413 Lot No. 8, Block E, plan 622 45 x 138, east side D McGregor Bartlett-avenue T A Wilson 1893 69 75 1 74 2 00	306 Lot No. 6, plan M 22, 50 x 150, east side Ed- J P Clark 1 win-avenue Christie Lime Co	889 53 27 83 2 00 36 10	side Lappin-ave., now houses No. 36 and 38 Davis Newman., 1890 243 Lot No. 19, block W L Security Co plan M 88, 36 x 127, N Davis Newman. 1892 Davis Newman. 1892		571 Part lot No. 34, plan M 26, 15 x 113, east side J Dow			
set Lot No. 42 plan 622.	No. 127, east side Ed- win-avenue E A Taylor 1	890 7 77 19 2 00 9 96	aide Lappin-ave 5 Janes Hurst 1953 244 Lot No. 21, block O, Dr P J Strathy, 1891 1891 245 Lot No. 21, block O, Dr P J Strathy, 1891	21.00 08 2,00, 29.98	571 South part lot No. 34. plan M 36, 20 x 113 8-12, east side Margueretta- Unknown			
Biops N. 43 x 100, wess Emma Taylor 1890 14.92 37 200 \$52 Lot No. 40, block N; plan 622, 45 x 138, west side Bartistravenue G W McFarlane 1890 3 43 08 2 00	17 29 675 Lot No. 72, plan M 1, 5 51 675 Lot No. 72, plan M 1, 5 51 675 Lot No. 72, plan M 1, 675 Lot No. 72, plan M 1, 675 Lot No. 72, plan M 1, 8 M 1, 9 M 1,	1890 92 97 2 32 2 00 97 29	side Lappin-ave Chas 2 Link 1893 1890 244 Lot No. 22, block O, Dr P J Strathy 1891 1892 1892	24 00 00 2 00 20 00	572 North part lot No. 57, Unknown plan M 36, 32 1-12 x J Dow 106, west side Marguer- 1 Newland etta-st			
Bartiett-avenue G W McFarlane 2000 7 5 45 7 5 5 2 5 5 2 5 5 5 5 5 5 5 5 5 5 5 5	228 Part Lot No. 5, plan M 22, 17 x 162, east side Edwin-avenue, now house J P Clark 1 No 41	1889 1892 28 81 72 2 00 31 53	side Lappin-ave Chas 5 hintern 1890 1890 1891 1892		368 Lot 15 x 113, hoase No. 1890 369, east side, Marguer- Alex Porter			
344 Lot No. 276, plan M, 13, 1890 1891 1892	364 Lot No. 31, Block Y, 36 x 105 6-12, east side	1890 1891 1892	plan M 88, 45 x 100, N H T Machellam 1893 side Lappin-ave R H White 1893 245 Lot No. 23, block O, Dr P J Strathy 1890 1892 - 100 N H T Machellam 1892	1	368 Lot 15 x 113, house No. 1890 399, east side Marguer 1892 etta-street			
beil-avenue Unknown	43 09 88 Jane Harvey 1 364 Lot No. 32. Block Y, 36	893 35 56 pe 2 00 41 52	plan M 86, 52 X 100, M Sam Corrigan 1893 side Lappin-ave	The strong of	679 Lot No. 33, plan 862, 50 Kerr & Jenkins 1890 1892 1892 1892 1892 1892 1892 1892 1892 1892 1892 1890 1892 1892 1892 1892 1892 1892 1892 1892 1892 1892 1892 1892 1892 1892 1892 1893 1995 199			
1892 1892 1892 1893 40 11 1 00 2 00	43 11 Emerson-avenue, plan M w A Gunn J 88	1893 58 57 50 2 00 41 5 3	side Lappin-ave 52 Constant 1890 238 Lot No. 28, block X, plan M 88, 36 x 127, S L Security Co. side Lappin-ave D J Moore 1893 1893 1893 1894		68C Vacant strip, 1 x 66, N side Mulicent-st E Henderson 1890 [1] [Md [] D1 - 2 00 [W] 2 41			
345 Lot No. 279, plan M 13, 1891 50 x 125, west side Camp- E Henderson 1892 bell-avenue Unknown 1893 40 1 UU 2 00	43 11 Emerson-avenue, plan M W A Guna 1 88 Jane Harvey J	1892 1893 48 54 1 21 2 00 51 75	238 Lot No. 26, block X, plan M 88, 36 x 127, S L Securitr Co. side Lappin-ave, F N Goodyear. 1893	M 68 92 200 89 60	666Lot 18 x 100, house No. 65 east side McKenzie- Ald J Ritchie 1890 avenue Est J Ritchie 1892 666 Lot 20 x 100. N Part			
345 Lot No. 280, plan M 13, 1891 5C x 125, west side Camp- E Henderson 1891 bell-avenue Unknown 1893 40 11 1 00 2 00	-43 11 Emerson avenue, s. w. W A Gunn 1 corner Wallace-ave W H Caldwell. 1	890 891 892 893 88 44 2 21 2 00 22 65	240 Lot No. 7, block T, 1891 plan M 88, 45 x 100, S W D Wilson 1892 side Lappin-ave Minnie Craig 1893	77 20 1 93 2 00 - 81 13	Kenzie-ave en et a me m' d' Hilburnanna zota			
345 Lot No. 281, plan M 13, 1890 50 x 125, west side Camp- E Henderson 1892 bell-avenue m 12 m 12 m 12		1890 1891 1892 1893 , 27 48 1 68 , 3 00 1 30 16	240 Lot No. 6, block T, plan M 88, 32 x 100, S W D Wilson 1892 side Lappin-ave et en Minnie Craig 1893	24 26 61' 2 00 27 87	353 Lot No. 46, block McQuagg & Menbery 1891 S, plan M 88, 36 x 120, Marg E Dowi 1891 , E side McKenzie-ave E Henderson 1893 1892 1893			
a fine in the second of the			and the second second		· · · · · · · · · · · · · · · · · · ·			

C LE

4- A-		ONTO WORLD FRI	A A A A A A A A A A A A A A A A A A A			•
WARD NO. 6Continued.	WARD NO. 6C	and the second s	WARD 6C	ontinued.	WARD 60	
Becidian Fola. Division No"3. Minno of Forson and as for the sound arges for Areas arges for Areas Treas in Arreas arges for Areas Treas for Areas	Division No security to be Bold for Ar- rears of Taxes. eury Marson Source Source Sour	Amount of Tares is 0. Arrenta Charges for Commis- sion. Charges for Afree thing.	Plotision of Property to be Sold for Ar- rears of Taxes. Xassessed as Owned as Owned Taxes of Artions A Description of Property to be Sold for Ar- rears of Taxes.	Amount of Taxes in Arrears. Charges for Commis- sion. Charges for Adver	volot assisted	Charges for Area Charges for Area Charges for Area
S has M 88 36 + 120 Marg E Dow 1892	113 Lot 25 x 125, house No. 37, now No. 119, E Samon & Watson 2890 side Perth-st Macdonald 1891 126 Lot No. 47, plan M 23, 1890	38 08 50 2 00 00 00	E side St. Clarens-ave R w Caldwein. 10	90	212 Lot No 18, plan 516. W Donough4 50 x 130, north side T E Washington Wallace-ave Unknown	1891 1892 1893 63 28 1 55 2 00 66 86
859 Lot No. 50, block McQuagg & Menbery 1891. 8 plan M 89 16 - 190 Mana P Dor 1891.	126 Lot No. 47, plan M 23, 1890 50 x 126, E side Perth- 1891 street		370 Lot No. 33, block P, 18 plan M 88, 36 x 120, 18 E side St. Clarens-ave R W Caldwell, 18 370 Lot No. 34, block P, 18	192	265 Lot No. 43, plan 516, 50 x 130, south side Wal- Unknown lace-ave	1892 1893 52 16 1 30 2 00 55 46 1890 1891
B59 Lot No. 52, block McQuagg & Menbery B890 S, plan M 88, 20 x 120, Marg E Dow 1891 E side McKenzie-ave E Henderson 1893 36 85 92 2 00 89 77	street dr	min po in the second second	370 Lot No. 34, block P, 18 plan M 88, 36 x 120, 18 E side St. Clarens-ave R W Caldwelk 18 370 Lot No. 35, block P, 18 plan M 88, 36 x 120, 18	90 91' 92'	 269 Vacant strip, 1 x 66, south side Wallace-ave, east of Emerson-ave James Armstrong 213 Lot No. 323, plan M 13, 37 8-12 x 137, N side Real Estate Co Wallace-avenue A McRoberts 	1890
plan M 88, 36 x 120, E sfle McKenzie- McQuagg & Menbery 1892 avenue in p = m. S Corrigan	b) at 126, p at 100 refer by 100 refer 1893 street		E side St. Clarens-ave R W Caldwell 18	90 °	215 Lot No. 324, plan M 13, 44 x 137, north side Real Estate Co Wallace-ayenue A McRoberts	1890 16 00 40 2 00 18 40
in Alanna in 3 h film und pontreamine Tons . on on	568 Lot 16 3-12 x 125, house No. 207, east side Perth- street, now No. 293 I Suckling 1890	18 84 45 2 00 20 79	370 Lot No. 17, block S, 18 plan M 88, 26 x 120, west side St. Clar- McQuagg & Menbery ens-avenue, Han Cochrane 183	90 91 92 93 28 85 72 2 00	 21: Lot No. 326, plan M 13, 44 x 137, north side Real Estate Co., Wallace-avenue A McRoberts 213 Lot No. 326, plan M 13, 44 x 137, north side Real Estate Co., Wallace-avenue A McRoberts 	
Hi side McKenzie-ave J Mosher 1983 67 18 1 67. B 00 70 85	 bio Lot 16 3-12 x 125, house No. 209, east side Perth-Henry Cope st., now house No. 295 John Nicholson. 1890 210 Lot No: 30, plan J Hixon & T 1890 	10 62 20 2 00 12 82	665 Lot No. 8, plan M 58, block K, 36 x 120, east T Elmhurst 18 side St. Clarens-ave Richard Hatch 18 665 Lot No. 9, plan M 58, 18	90 92 93 19.45 48 2.00	21 93 CITY OF TORONTO County of York,	C. COADY, Esq.,
1. side McKenzie-ave Jen Hamilton, 1899 1890 1890 1891 Dian M 88 36 x 120. E H.T Machell 1892	260 100 80 300 90 170 Symington. 1891 1891 sonth side Paton-J Jlickson 1892 1893 road Unknown 1893 210 Lot No. 31, plan 392, J Hixon & T 1890 87 7-12 x 470, Symington 1891	113 20 2 83 2 00 118 09	block K, 36 x 120, east T Elmhurst 18 side St. Clarens-ave Richard Hatch 18 676 Lot No. 34, plan 916, 50 x 115, west side Sla-	92 93 19 45 48 2 00	21 93 You are hereby authorized and directed to le Ward Lists hereanto annexed, the Arrears of T authorized by Statute in that behalf, and to proce Taxes and Costs, as the law directs. As witness my hand and the seal of the C	or the City of Toronto. vy upon the Lands described in the Six Several areas due thereon, and all costs and charges and in the Sale of said Lands for said Arrears of orporation of the City of Toronto, this 6th of
62 Lot No. 33, block O, plan M 88, 36 x 120, E Dr P J Strathy side McKanzie-ave	road	"111 75 "2.79" 2.00 116-52	clair-avenue	90 1. 7. 43 18 2. 99 i	September, A. D. 1894 9 61	WARBING KENNEDY, Mayor,
1890 1890 1891 plan M 88, 36 x 120, E H T Machell 1892 1892 side McKenzle-ave S A Lennox 1893 66 89 1 67 2 00 70 56	road Arch McGregor 1893	the state of the second state of the second state of the	18 271 Lot No. 23, Dian 916, 79 2-12 x 115, east side R Kidney Sinclair-avenue Amanda Rowntree 18	89 90 92 93 68 02 1 70 - 2 04	THE BABY'S BATH. 71 72 It is a Sacred Rite and Should be Care- fully Performed.	SIGNS OF FAULTY TASTE. Wearing Anything Out of Place is a Com fession of Bad Taste.
O, plan M 88, 36 x H T Machell 1891 120, east side McKen- Marg E Dow 1892 120, east side McKen- Marg E Dow 1892 110-ave E Henderson 1893 66 90 1.67 2 00 70 57	road Unknown 1893	162 92 - 0 02	272 Lot No. 22, plan 916, 50 - 115 east side R Kidney, 18	89 190 191	Tuny portornica, not gone undismifed	Wearing anything out of place is a sign of bad taste. The other morning a 14-year-old girl got on a public con- veyance in a big city. She wore a rose- colored silk dress, with white flowers
Li side McKenzie-ave In I Machening 1000 10 00 10 00	385 Lot No. 15, block B, 1891 plan 622, 45 x 120, E 1892 side Russett-ave James Clark 1893 204 Vacant land, 3 1-7. acres, 1890 539 3-12 x 250, block A, 1891 plan M 58, north side 1892		Sinclair-avenue Amanda Rowntree 10	990 991 992	board bench, as there is no necessity for the young mother or nurse breaking her back even for the fat cherub of the,	scattered over it. There was a shoul- der ruffle of embroidered chiffon and some white ribbon trimming. A big
1890	Royce-ave	917 75 22 94 2 00 942 69	272 Lot No. 20, plan 916, 50 x 115, east side Sinclair-avenue Amanda Rowntree 18	90 91	up much more than a crooked one. The tub can be of porcelain, tin, wood or mbber, but it should not be too deep	white gloves. The dress had had lots of wear, the chiffon was slimpsy and worn, the rib-
1890	205 Lot No 1, block K, 1893 plan M 58, 45 x 100, N 1892 side Royce-avenue Geo Davis 1893	36 07 90 2 00 38 97	272 Lot No. 19, plan 916, 50 x 115, east side Sinclair-avenue Amanda Rowntree 18	190 191 192 23 96 74 2 00 ***	and still be roomy enough to allow the small inmate to kick without banging 22 70 his tender feet against the sides. The water should be as nearly as possible	were the gloves. All this could be seen at a glance, but other things could also be seen—things that perhaps the girl in the tarday assume did not think
	683 Lot No. 3, block O, Dr R J Strathy. plan M 88, 32 x 100, S Dr H T Machell. side Royce-ave E Henderson 1890 1893	.16 52 . 41 2 00 18 93	414 Lot No. 7, block T, 12 plan 622, 45 x 138, E side Salem-ave Robert Wylie 18 416 Lot No. 45, block E, 14	390	54 61 blood, which is usually about 55 Fahrenheit. Thermometers, placed in a ring of cork, can be bought which foct in the water and prevent the	down the back, skin not over clean and hands ditto. They held, with the gloves, a sorry-looking purse that told its own
plan M 88, 36 x 120, W lide McKenzie-ave W S & A C Thompson 1893 67 28 1 68 2 00 3 70 96	207 Lot No. 3 block P plan M 88, 32 x 100, S side Royce-ave R W Caldwell 1893 1893 207 Lot No. 2 block P. 1894	24 35 60 2 00 26.95	416 Lot No. 45, block E, 12 pian 622, 45 x 138, W F T Andrews4 18 side Salem-ave F F Andrews 18 649 Lot No. 17, block T, plan 622, 45 x 138, E 18 side Salem-ave W Lowery 18	392 75 34 1 88 2 00 393 23 13 57 2 00 1	79 22 danger of a mistake in temperature. Care must be taken to place the bath tub out of the way of draughts. A screen placed around the tub is a	The simple fact was the girl had little to spend and that she was so fond of finery that she had put all her money in
152 Lot No. 13, block N. 1891 Dian M 88, 36 x 120, W 1892 side McKenzie-ave W. S&A C Thompson 1893 67 29 1 68 2 00 7 70 96	plan M 88, 32 x 100, S side Royce-ave R W Caldwell 1893	24 35 60 2 00 26 95	Pala side Batemara	350 892 993 42 94 1 07 1 2 00	/ always of the softest and finest and the soap plain and pure-castile is the best 	lin, with clean hat and belt ribbons, the costume might have been worn by a rich man's daughter of a summer morn ing Buit it is set to say that the rich
plan M 88, 30 x 120, W n side McKenzie-ave W S& A C Thompson 1593 67.28 168 2 00 - 70 96 1890	207 Lot No. 1, block P, 1890 plan M 88, 45 x 100, S 1892 side Royce-awe R W Caldwell 1893 205 Lot No. 7, block N, (: 1890 plan M 88, 45 x 100, S 1890 side Royce-awe W S& A C Thompson 1893 S W. cor McKenzie-ave Eliza Bulman 1893		985 South part lots No. 12 and 11, block M, plan W S Lawrence 14 622, 42 x 93, west side A B Cuff 14 Salem-ave David Murray. 18	890 891 893 29 22 1 73 2 00	 from the crown of his bald head to his rose petal feet till he looks like a pink cherub, and then wrapped in a warm turkish towel and rubbed briskly if his little constitution will allow of such treatment. An alcohol rub is a healthy 	dresses, would not have worn such a
Bide Mchenzie-ave	side Royce-ave. With a thomas. S W cor McKenzie-ave Eliza Bulman 1893 206 Lot Noz. 4, block N, plan M 88, 32'z W S & A C Thompson 100, S side Royce-ave A C Thompson 1893	I a star have a second s	676 South part lot No. 37, block S, plan 622, house No. 263, west side Sa- C W Boxall 16 lem-avenue	889 12 85 1 32 2 00	15 30 practice and makes the skin hard and the baby strong, but it is a luxury which every baby does not indulge in.	A Woman of the West. Visiting one of these ranches one day
Li pide McKenzie-ave R H White-and 1893 D(20 1 00 2 00 10 00 00 00 00 00 00 00 00 00 00 00	100, S side Royce-ave A C Thompson 206 Lot No. 3, block N, plan M 88, 32 x W S& A C Thompson 100, S side Royce-ave A C Thompson 1893 1893 1894 1894 1895 1995		275 Lot 22 6-12 x 132, house No. 65, now No. 63, S side Shanly-st	882 892 84 85 1 12 2 00	88 97 wrapper and a nap for baby, and the little tub, the sponges and all other ac- cessories of the baby's toilet should be washed out thoroughly and placed in	I found the woman of the house helping her husband rolling logs. She was rather abashed at being found engaged
Bits Mi Strate Mi Bits Mi Bits Mi Bits Bits <td>206 Lot No. 2, block N, 1890 plan M 88, 32 x W S & A C Thompson 1892 100. S side Royce-ave. A C Thompson 1893</td> <td></td> <td>595 Lot No. 27, block R, plan 622, 50 x 146, S side Van Horne-st., S R Cumming 1 W cor Bartlett-ave Sinclair & Weish 10 701 Lot No. 21, block T, plan 622, 48 x 139 4-12,</td> <td>a the second second</td> <td>47 52 Where Girls Are Depreciated. In some parts of Sicily the birth of a</td> <td>interest and enthusiasm with which she showed me about the place. "My husband," she said, proudly, "mace machanic in a large city and as</td>	206 Lot No. 2, block N, 1890 plan M 88, 32 x W S & A C Thompson 1892 100. S side Royce-ave. A C Thompson 1893		595 Lot No. 27, block R, plan 622, 50 x 146, S side Van Horne-st., S R Cumming 1 W cor Bartlett-ave Sinclair & Weish 10 701 Lot No. 21, block T, plan 622, 48 x 139 4-12,	a the second	47 52 Where Girls Are Depreciated. In some parts of Sicily the birth of a	interest and enthusiasm with which she showed me about the place. "My husband," she said, proudly, "mace machanic in a large city and as
1890 1891 1892 1891 1892 1893 1892 1893 1893 1893 1893 1893 1893 1893 1893	206 Lot No. 1, block N, 1890 plan M 88, 45 x W S & A C Thompson 1893 100, S side Royce-ave A C Thompson 1893	o4 16 65 - 2 00 37 01	south side van Horne- st street, now housen No. 175, 177, 179 M J Gowah 1	890 1 20 1 1 20	 g 43 g 43 g 43 g 43 ment. In fact, it is regarded as a sad event, and is made known to the world by a black flag, which is hung out of the window. The reason that such an event is looked upon as a misfortune is because the young woman has to be sup- 	the years went by we began to realize the absolute hopefulness of our dreams of owning a home. We had become
1890 1891 1892 1893 1892 1893 1893 1893 1893 1893 1893 1893 1893	207 Lot No. 6, Diock N, plan M 88, 32 x W S& A C Thompson 1892 100, S side Royce-ave Eliza Bulman 1893	24 29 61 2 00 26 90	plan 622, 45 x 142, S David Dunn	892 31 54 78 2 00	ported by her family until married and then she is supposed to come to the buildercoom with a dot. This of course.	After he had lost all courage the thought occurred to my husband that the government gave him the right to
1390 1852 Lot No. 15, block T, plan M 88, 36 x 120, W W D Wilson 4 1892 1892 1893 1892 1893 1893 67.28 168	207 Lot No. 5, block N, 1891 plan M 88, 32, x W S & A C Thompson 1892 100, S side Royce-ave Eliza Bulman 1893 363 North part lot No. 10, 1894	24 29 61 2 00 26 90	595 Lot No. 28, block Y, plan 622, 45 x 134 8-12, N side Van Horne-st Eliz Sturrock 1	889 7 94 19 2 00	Girls in Sicily are married between the ages of 14 and 16. They live in se-	thought and investigation he made the venture, and while the work has been hard, we have never re- gratted it. The country about us
LS2 Lot No. 16, block T, plan M 88, 36 x 120, W W D Wilson is side McKenzie-ave Eliza Mosher	 363 North part lot NO. 10, 10, 10, 10, 10, 10, 10, 10, 10, 10,	2 19-39 48 2 00 21 87	N side Van Hornest Unknown 1 596-Lot No. 24, block Y, plan 622, 45 × 137 5-12, N side Van Hornest Unknown 1	889 . 00 20 2 00 <u>.</u>	10 20 they are disposed of on a purely finan- cial basis.	has grown up and become settled to such an extent that we are able to have six months of schooling for the children out of the year. Then there are good roads now, and it is easy to get produce
E52 Lot No. 17, block T, plan M 88, 36 x 120, W W D Wilson side McKenzie-ave Eliza Mosher 1891 1892 1893 67, 25 1 68 2 00 70 96	a St. Clarens-av. A E Cook & E Sewest 1890 870 Lot No. 31. block P. 1899 1899 1899		N side Van Horne-st Unknown	889 8 55 21 2 00	10 76 We learn that the first book made of ground-wood paper has recently been placed in the Berlin testing office for examination. The book is said to be in	to market. We have our own team, so that we can get to town easily, and, do you know, we have just bought a town lot. so that after a little while we can
B51 Lot No. 20. block T, W D Wilson 2891 plan M 88, 36 x 120, W Marg E Dow 1892 1892 side McKenzie-ave E Henderson 1893 B1 51 1 53 2 00 3 65 04 side McKenzie-ave E Henderson 1893 153 2 00 3 65 04	plan M 88, 30 X 120, D R W Caldwell 1893 side St. Clarens-ave R W Caldwell 1893 571 Lot No. 15. block O, Dr C J Strathy, plan M 88, 36 X 120, Dr H T Machell 1893 west side St. Clarens- Marg E Dow 1893 avenue E Henderson 1893		as lot 4, plan 755, 77 x 93, west side West- W H Young.s. morland-ave James T Locke 574 Lot No. 21. block T.		154 86 1852, nearly half a century ago, the	build upon it and leave the ranch in care of a man during the winter while we live in town. Then we can give the children all the advantages of a good education. We begin to feel quite in-
Di Lot NO. 22. block T, W D Wilson 1892 B51 Lot No. 22. block T, W D Wilson 1893 B51 Lot No. 22. block T, W D Wilson 1893 B51 Lot No. 22. block T, W D Wilson	avenue Block O, Dr C J Strathy. 189 plan M 88, 35 x 120, Dr H T Machell B89 west side St. Clarens- Marg E Dow 189 avenue E Henderson 1893	0 -	574 Lot No. 30, block T,	1889 9 03 22 2 00 1	A Spare Length of Shafting. It is asserted that a spare length of	dependent now, and the thought that we will be comfortable in our old age, and can give our children some help toward a start in life, is very en- coverging."
551 Lot No. 23, block T, W D Wilson	571 Lot No. 15. block O, Dr C J Strathy. 189 plan M 83, 36 x 120, Dr H T Machell 189 west side St. Clarens- Marg E Dow 189 avenue E Henderson 189	0	424 Lot 32 x 88, parts No.	1889 83 35 83 2 00 1	The reaction of about 90,000 pounds, which is probably 25,000 pounds more than any steel shaft of British or German manu- facture.	To be sure, this brave woman had found the social privation hard to en- dure, and as she was a Sabbath-loving woman, said she sometimes felt that she
plan M 88, 36 x 120, W Marg E Dow 1893 61 52 1 53 2 00 65 05 1 side McKenzie-ave E Henderson 1893 61 52 1 53 2 00 65 05 1891 1892 61 52 1 53 2 00 65 05	370 Lot No. 10; block S, 189 plan M 88, 36 x 120, 189 west side St. Clar- McQuagg & Menbery 189 ens-avenue	0 1 3 28 17 70 2 00 30 87	419 Lot 20 x 138, house No. 40, west side Westmor- land-ave	1890 1891 1893 94 20 2 35 2 00	98 55 The most novel of telephone. The most novel of telephone inven- tions has a glass diaphragm resting on glass rods and communicating with ord-	was living a heathenish sort of life, so far away from the Christian influence of churches.—Home and Country. The Bloomer Question Abroad.
1890 151 Lot No. 25, block T, W D Wilson, 1891 plan M 58, 36 x 120, W Marg E Dow 1892 side McKenzie-ave E Henderson 1893 61 52 1 53 2 00 5 65 05	100	0 1 3 22 53 56 2 00 25 09	419 Lot 25 x 138, house No. 42, west side Westmor- land-ave at any Robert Brown	1891 1892 1893 110 48 2 76 2 00 1880	dinary wire. It is claimed that a whis- nered conversation has been carried on	English lady cyclists are less add vanced" in their ideas with regard to costume than their sisters in France. On the other side of the chandling
B50 Let No. 27, block T, W D Wilson	370 Lot No. 8, block S, 189 pian M 28 20 x 120 189 west side St. Clar- McQuagg & Menbery 189 ens-avenue Geo Gallagher 189 371 Eot No. 18, block O, Dr J Strathy. 189	0	side westmortandeste	1891 1893 124 28 8 10 2 00 1890 1891	It is announced that the German Gov- ernment has decided to paint their	Paris especially—knickerbockered wo- men on bicycles can be seen by the hun- dreds on Sunday afternoon. Probably if they could see the ridiculous appear- ance they present, with their baggy
McKenzie-ave., N W cor S H Janes 1891 McKenzie-ave., N W cor S H Janes 1891 Pston-road Arch McGregor 1893 1014 20 25 35 2 00 1041 55	pran M 88 36 x 120 W Dr H T Machen 189 side St. Clarens-ave Chas E Lynn 189 189 189 189 19 19 19 19 19 19 19 19 19 19 19 19 19	3 16 09 41 2 00 18 50	side Westmoriand-ave Unknown	1892 1893 124 54 8 11 2 00 " 1890 1891	129 65 being considered the least visible under the electric light.	would discard the "new costume" for- ever; but the fact remains that, while foreign women cyclists have universally
849 Vacant strip, 1 1 2890 1891 360 8-12, west side Mc. 1891 1891 1891 Kenzie-ave., N E corner Robt Brown 1893 9 40 23 2 00 11 68 682 Lot No. 322, plan M 13, 40 + 137. south side Mil- T R E Invt Co. 1890 1890 1890	 and Mark and State and Stat	3 28 84 72 2 00 31 50 00	side Westmorland-ave John Hewson 302 Lot No. 63, plan M 1,	1892 114 90 2 87 2 00 2890 1891 1892 0		adopted the Zouave style of lower gar- ment, most Englishwomen who go cy- cling prefer the older-fashioned and more graceful manner of raiment. It is worthy of remark also that the few
682 Lot No. 322, plan M 13, 40 x 137, south side Mil- T R E Invt Co. 1892 11 43 = 28 2 00 18 71 682 Lot No. 321, plan M 13, 44 x 137, south side Mil- T R E Invt Co. 1890 12 58 81 2 00 14 89	370 Lot No. 16, block S, 685 plan M 88, 35 x 120, 186 plan M 88, 36 x 120, 186	0 1 1	William-avenus			who don the knickers invariably carry a little bundle tied behind them which looks suspiciously like a spare skirt. Very likely the extra costume is for use in cases of emergency—such as when
fon-ave m </td <td>370 Lot No. 15, block S, 183 plan M 88, 36 x 120, 186 refer to the Star McOunger & Menbery 188</td> <td>90 11 92</td> <td>213 Lot No. 29, block T, W D Wilson</td> <td>1890 1891 1892</td> <td>·81 86</td> <td>a strict landlady refuses to acknow- ledge the right of the wearer of baggy attire to a seat in the dining-room un- less the knickers are hidden from sight.</td>	370 Lot No. 15, block S, 183 plan M 88, 36 x 120, 186 refer to the Star McOunger & Menbery 188	90 11 92	213 Lot No. 29, block T, W D Wilson	1890 1891 1892	·81 86	a strict landlady refuses to acknow- ledge the right of the wearer of baggy attire to a seat in the dining-room un- less the knickers are hidden from sight.
582 Lot No. 319, plan M 13, 50 x 137, S side Mil- T R E Invt Co. 1890 1892 14 29 85 2 00 16 64 583 Lot No. 310, plan M 13,	ens-avenue Han Cochrane 188 370 Lot No. 14, Block S, 188 plan M 83, 36 x 120, 188 Holmer & Menhery 188	3 20 60 72 2 00 61 5 90 91 92	 side Wallace-ave E Henderson 212 Lot No. 32, 'block T, W D Wilson plan M 88, 32 x 100, N Marg E Dow 	1890	80 29	-London Telegraph. To Serve With Turkey. After boiling half a dozen onions in three quarts of water for one hour, pour
583 Lot No. 310, plan M 13, A0 8-12 x 137, N side Mil- T R E Invt Co. ton-ave A McRoberts 1890 1892 11 62 29 2 00 13 91 683 Lot No. 311, plan M 13, 44 x 137, N side - Mil- T R E Invt Co. 1890 1890 10 55 21 8 00 14 90	ens-avenue wm Bryan 100 370 Lot No. 13, block S, 186 plan M 88, 36 x 120, 186 pl	n	212 Lot No. 33, block T, W D Wilson	1890 1891 1892 1893 27 60 69 2 00		off the liquor and cut the onions into small pieces. Season with salt and pepper, and pour a pint of cream sauce over them. Serve very hot. To make
L Son-Sve	ens-avenue Char 5 5 5 1 1 1 1 1 1 1 1 1 1 1 1 1 1 1 1	90	212 Lot No. 34, block T, W D Wilson plan M 88, 32 x 100, N Marg E Dow	1890 1891 1892 1893 27 61 69 2 00	Minnie ; but how did you aver happen to marry a man a head shorter than you	, the sauce, first put a pint of milk into a saucepan to bol. Rub to a cream two a tablespoonfuls of butter and one gener- ous spoonful of figur, and when the mill-
522 Lot No. 32 plan M 13, 522 Lot No. 32 plan M 13, 1889 1891	ens-avenue	90 91 92	212 Lot No. 35, block T, W D Wilson	1890 1891 1892 1893 42 40 1.06 2.00	tween a little man with a big salary an a big man with a little salary.—Sout 45 46 Anstralia Chronicle.	begins to boil stir this cream into it. Continue the stirring until the sauce is smooth. Season with salt and peppes and boil up at once.
50 x 120, # side Fernie - A maintaine - Joon 66 49 1 63 9 00 70 18		1	*			J.

1

<u>faces</u>

*** (

.

55

.

T

Conta I Desories Costa I Desories New Y New Y Costa I Desories New Y Costa I Desories New Y New Y New Y Costa I Desories New Y New

ł.

3

NE

1

L

TUT

Eve

-

4

.....

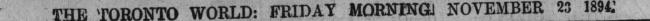
3.11

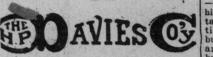
12

T

7

I







<text><text><text><text><text><text><text><text><text><text><text><text><text><text><text><text><text><text><text><text><text><text><text><text><text><text><text><text><text><text>



PASSENGER TRAFFIC.

XIAS in England

PASSENGER TRAFFIC.

W. A.

Geddes

CANADA'S DOUBLE TRACK ROUTE AND COMMERCIAL WEST

EASTIHIGHWAY

AUCTION SALES. A UCTION SALE of Valuable Free-

Under and by virtue of the power of sale contained in a certain mortgage, which will be produced at the time of sale, there will be offered for sale by public suction by John M. McFarlane & Co., auctioneers,



10 7 5 AT

