



CIHM/ICMH Microfiche Series.

CIHM/ICMH Collection de microfiches.



Canadian Institute for Historical Microreproductions / Institut canadien de microreproductions historiques



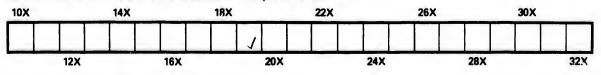
Technical and Bibliographic Notes/Notes techniques et bibliographiques

The Institute has attempted to obtain the best original copy available for filming. Features of this copy which may be bibliographically unique, which may alter any of the images in the reproduction, or which may significantly change the usual method of filming, are checked below. L'Institut a microfilmé le meilleur exemplaire qu'il lui a été possible de se procurer. Les détails de cet exemplaire qui sont peut-être uniques du point de vue bibliographique, qui peuvent modifier une image reproduite, ou qui peuvent exiger une modification dans la méthode normale de filmage sont indiqués ci-dessous.

Coloured covers/ Couverture de couleur		Coloured pages/ Pages de couleur	
Covers damaged/ Couverture endommagée		Pages damaged/ Pages endommagées	t t s
Covers restored and/or laminated/ Couverture restaurée et/ou pelliculée		Pages restored and/or laminated/ Pages restaurées et/ou pelliculées	f s
Cover title missing/ Le titre de couverture manque	\mathbb{X}	Pages discoloured, stained or foxed/ Pages décolorées, tachetées ou piquées	C
Coloured maps/ Cartes géographiques en couleur		Pages detached/ Pages détachées	I I
Coloured ink (i.e. other than blue or black)/ Encre de couleur (i.e. autre que bleue ou noire)	X	Showthrough/ Transparence	1
Coloured plates and/or illustrations/ Planches et/ou illustrations en couleur		Quality of print varies/ Qualité inégale de l'impression	r c
Bound with other material/ Relié avec d'autres documents		Includes supplementary material/ Comprend du matériel supplémentaire	r
Tight binding may cause shadows or distortion along interior margin/ La reliure serrée peut causer de l'ombre ou de la		Only edition available/ Seule édition disponible	
distortion le long de la marge intérieure Blank leaves added during restoration may appear within the text. Whenever possible, these have been omitted from filming/ Il se peut que certaines pages blanches ajoutées lors d'une restauration apparaissent dans le texte, mais, lorsque cela était possible, ces pages n'ont pas été filmées.		Pages wholly or partially obscured by errata slips, tissues, etc., have been refilmed to ensure the best possible image/ Les pages totalement ou partiellement obscurcies par un feuillet d'errata, une pelure, etc., ont été filmées à nouveau de façon à obtenir la meilleure image possible.	
Additional comments:/			

This item is filmed at the reduction ratio checked below/ Ce document est filmé au taux de réduction indiqué ci-dessous.

Commentaires supplémentaires:



The contract to the

The in possib of the filmin

Origin begin the la sion, other first p sion, or illu

The la shall o TINUE which

Maps, differe entire beginn right a requir metho blaire es détails ques du nt modifier kiger une le filmage

d/ luées

aire

by errata ned to

ent une pelure, façon à The copy filmed here has been reproduced thanks to the generosity of:

National Library of Canada

The images appearing here are the best quality possible considering the condition and legibility of the original copy and in keeping with the filming contract specifications.

Original copies in printed paper covers are filmed beginning with the front cover and ending on the last page with a printed or illustrated impression, or the back cover when appropriate. All other original copies are filmed beginning on the first page with a printed or illustrated impression, and ending on the last page with a printed or illustrated impression.

The last recorded frame on each microfiche shall contain the symbol → (meaning "CON-TINUED"), or the symbol ▼ (meaning "END"), whichever applies.

Maps, plates, charts, etc., may be filmed at different reduction ratios. Those too large to be entirely included in one exposure are filmed beginning in the upper left hand corner, left to right and top to bottom, as many frames as required. The following diagrams illustrate the method:

1	2	3

L'exemplaire filmé fut reproduit grâce à la générosité de:

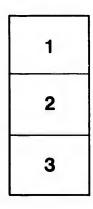
Bibliothèque nationale du Canada

Les images suivantes ont été reproduites avec le plus grand soin, compte tenu de la condition et de la netteté de l'exemplaire filmé, et en conformité avec les conditions du contrat de filmage.


Les exemplaires originaux dont la couverture en papier est imprimée sont filmés en commençant par le premier plat et en terminant soit par la dernière page qui comporte une empreinte d'impression ou d'illustration, soit par le second plat, selon le cas. Tous les autres exemplaires originaux sont filmés en commençant par la première page qui comporte une empreinte d'impression ou d'illustration et en terminant par la dernière page qui comporte une telle empreinte.

Un des symboles suivents apparaîtra sur la dernière image de chaque microfiche, selon le cas: le symbole → signifie "A SUIVRE", le symbole ▼ signifie "FIN".

Les cartes, planches, tableaux, etc., peuvent être filmés à des taux de réduction différents. Lorsque le document est trop grand pour être reproduit en un seul cliché, il est filmé à partir de l'angle supérieur gauche, de gauche à droite, et de haut en bas, en prenant le nombre d'images nécessaire. Les diagrammes suivants illustrent la méthode.



1	2	3
4	5	6




1169.

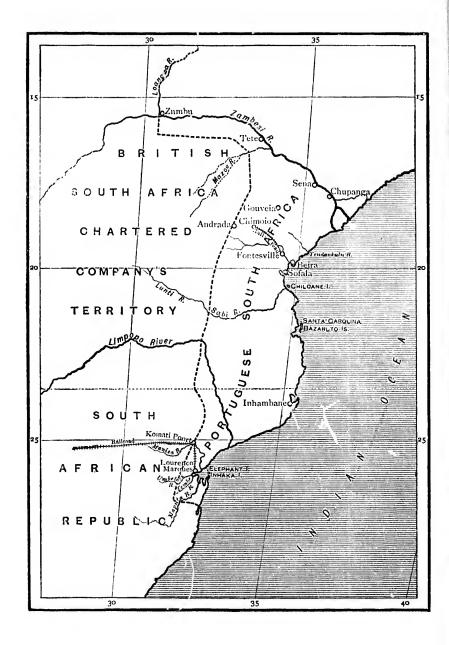
THE PORTUGUESE IN SOUTH AFRICA

Works about Africa and Africans.

- Two Campaigns: Madagascar and Ashantee, 1895-6. By BENNET BURLEIGH, War Correspondent to the Daily Telegraph. 50 Illustrations. Demy 8vo, 16s.
- The Africander: A Plain Tale of Colonial Life. By E. CLAIRMONTE. Illustrated. Crown 8vo, cloth, 6s.
- Dream Life and Real Life. By RALPH IRON (Olive Schreiner). Third Edition. Being Vol. XXXII. of The Pseudonym Library. Paper, 18 6d; cloth, 28.
- Three Great African Chiefs (Khâmé, Sebelé, and Bathoeng). By the Rev. E. LLOVD (Lond. Mis. Soc.). 2nd Edition, revised and enlarged and brought up to date. 4 Portraits. Crown 8vo, cloth, 35. 6d.
- Dreams. By OLIVE SCHREINER ("Ralph Iron"). 7th Edit. Demy 12mo, cloth, 25. 6d.
- Kafir Stories. By W. C. Scullv. Being Vol. X. of The Autonym Library. Paper, 15. 6d.; cloth, 25.
- Tales of the Transvaal. By LUSCOMBE SEARELLE. Illustrated by P. Franzeny, and after Photographs. 8vo, cloth, as. 6d.
- Madagascar and the Malagasy. By JAMES SIBREE. Illustrated. With Map. Demy 8vo, cloth, 215.
- Mr Magnus. By F. REGINALD STATHAM. Crown 8vo, cl, 6s.
- South Africa. By GEORGE MCCALL THEAL, LL.D. Being Vol. XXXVIII. of *The Story of the Nations*. Large crown 8vo, cloth, 53.
- The Story of the Expansion of South Africa. By the Hon. A. WILMOT, Member of the Legislative Council, Cape of Good Hope. Second and Enlarged Edition. With Map, cloth, 55.
- Monomotapa (Rhodesia). Its Monuments and its History from the most Ancient Times to the Present Century. By the Hon. A. WILMOT. With Preface by H. RIDER HAGGARD. With Maps and Plates.

LONDON: T. FISHER UNWIN.





Bl

FOR

THE PORTUGUESE IN SOUTH AFRICA

WITH A DESCRIPTION OF THE NATIVE RACES BETWEEN THE RIVER ZAMBESI AND THE CAPE OF GOOD HOPE DURING THE SIXTEENTH CENTURY

ΒY

GEORGE M'CALL THEAL, LL.D.

OF THE QUEEN'S UNIVERSITY, KINGSTON, CANADA

2

7

4-

40

C

0

LINA

4

FOREIGN MEMBER OF THE ACADEMY OF ARTS AND SCIENCES, UTRECIIT, HOLLAND CORRESPONDING MEMBER OF THE ROYAL HISTORICAL SOCIETY, LONDON, ENGLAND HONORARY MEMBER OF THE LITERARY ASSOCIATION, LEIDEN OF THE COMMISSION FOR PREPARING A HISTORY OF THE WALLOON CHURCHES, AND OF THE HISTORICAL SOCIETY OF UTRECHT

> FORMERLY KEEPER OF THE ARCHIVES OF THE CAPE COLONY AND AT PRESENT COLONIAL HISTORIOGRAPHER

WITH MAPS

LONDON T. FISHER UNWIN

PATERNOSTEK SQUARE

[All rights reserved.]

PREFACE

A VERY few years ago, when I prepared my large History, the expression "South Africa" meant Africa south of the Limpopo. Mainly through the ability of one man—the Right Honourable Cecil John Rhodes that expression to-day means Africa south of the Zambesi. The event which I took as an initial point the arrival of Van Riebeek in Table Valley in April 1652—has thus come to be incorrect for that purpose, the true starting-point now being the arrival of Da Nhaya in Sofala in September 1505. I have therefore written this volume, in order to rectify the beginning of my work.

As Bantu tribes that we ot encountered by the Dutch, and that differed in several respects from those south of the Limpopo, came into contact with the Portuguese, it was necessary to enlarge and recast the chapters in my other volumes descriptive of the South African natives. I need not give my authorities for what I have now written concerning these people, for I think I can say with truth that no one else has ever made such a study of this subject as I have. The Portuguese in South Africa are not entitled to the same amount of space in a history as the Dutch, for they did nothing to colonise the country. I think that in this little volume I have given them their just proportion. In another respect also I have treated them differently, for I expended many years of time in research among Dutch archives, and I have obtained the greater part of my information upon the Portuguese by the comparatively triffing labour of reading and comparing their printed histories. I should not have been justified, however, in issuing this volume if I had not been able to consult the important documents which the Right Honourable C. J. Rhodes caused to be copied at Lisbon for his own use.

With this explanation I commit the volume to the good will of those who are interested in South African affairs.

GEO. M. THEAL.

CAPETOWN, January, 1896.

CHAPTER I.

PAGE

1

.....

EARLIEST INHABITANTS OF SOUTH AFRICA: BUSHMEN AND HOTTENTOTS

> Proof of the antiquity of man in South Africa afforded by the position in which stone implements are sometimes found—Physical features of the country—Condition of the earliest inhabitants— Later arrivals—Geographical position of the different races—Skull measurements of the Bantu, Hottentots, and Bushmen—Earliest observations upon the three races.

> Bushmen : Language — Habitations — Food — Weapons — Stone implements — Clothing — Ornaments—Method of producing fire—Disposition— Want of government—Superstitions—Powers of mimicry — Artistic ability — Sense of locality— Ordinary mode of life—Practical incapability of improvement.

> Hottentots : Difference in appearance from Bushmen—Language—Division into tribes—Weakness of government—Domestic animals—Food—Clothing—Ornaments—Habitations—Weapons—Knowledge of iron—Use of horn, bone, and stone implements—Possession of copper—Earthenware manufactures—Superstitions—Disposition—Destruction of infirm persons—Marriage customs—Position of

titled to utch, for ink that just proed them time in obtained rtuguese ing and ot have if I had cuments d to be

to the African

EAL.

women – Mode of initiation into manhood—Powers of imagination—Evening amusements—Favourite game—Scale of happiness—Capability of improvement.

CHAPTER II.

DESCRIPTION OF THE BANTU TRIBES OF SOUTH AFRICA

Necessary classification in groups—Inferiority of those west of the Kalahari-Appearance of those of the interior and the eastern coast-Disposition-Hardihood-Cause of rapid increase-Language-Tribal divisions-Tribal names-Mode of government-Order of succession to chieftainship-Laws -Tribunals of justice-Trials on charges of dealing in witchcraft-Privileges of members of ruling families-Religion-Mode of interment of chiefs-Belief in tdemons - Witchfinders - Seers - Rainmakers-Herbalists-Belief in 'charms-Mode of reckening time-Traditional knowledge-Folklore -Rites of circumcision-Marriage customs-Food -Land tenure-Kraals-Huts-Domestic cattle-Descent of property-Weapons-Clothing-Manufactures-Ordinary mode of life-Cattle-lifting-Comparison between the interior and the coast tribes-Want of veracity-Powers of deception-Practice of slavery-Comparison with Europeans.

CHAPTER III.

ASIATIC	SEI	TLEMENTS	AND	POR	TUGUI	ESE	CONQ	UESTS	IN
SOL	JTH	AFRICA							

Relies of the occupation of part of South Africa in ancient times by a race of gold miners—Occupa-

х

35

75

PAGE

xi

PAGE

tion by Arabs of the East African coast as far down as Sofala-Exploration of the western coast of Africa by the Portuguese-Discovery of the Cape of Good Lope by Bartholomeu Dias-Information upon the trade route between India and East Africa obtained by a Portuguese traveller-First voyage of Vasco da Gama from Portugal to India-Voyage of Cabral-Discovery of the island of St Helena-Second voyage of Vasco da Gama-Discovery of Delagoa Bay-Submission of the ruler of Kilwa to the Portuguese-Causes of the superiority of the Portuguese over the Arabs - Discovery of Table Bay-Naming of Table Mountain-Famous cruise of Ruy Lourenço Ravasco-First shipwreck on the South African coast-Occupation of Kilwa by the Portuguese-Sack of Mombasa-Occupation of Sofala by the Portuguese-Revolt of the Arabs at Kilwa-Destruction of Kilwa-Occurrences at Sofala-Establishment of a refreshment station at Mozambique-Sack of Oja and Brava—Appearance of a strong Egyptian fleet in the Arabian sea—Defeat of a Portuguese squadron and death of the commander Lourenço d'Almeida -Destruction of the Egyptian fleet by the viceroy Francisco d'Almeida-Selection of Goa as the capital of Portuguese India-Monopoly of the eastern trade by the Portuguese-Slaughter of Francisco d'Almeida and sixty-four other Portuguese by Hottentots in Table Valley—Portuguese names of places on the South African coast.

CHAPTER IV.

TRANSACTIONS OF THE PORTUGUESE SOUTH OF THE ZAMBESI FROM THE DEATH OF FRANCISCO D'ALMEIDA TO THE FAILURE OF FRANCISCO BARRETO'S EXPEDITION 117

Commerce of Sofala-Condition of the Mohame-

rs te ePAGE

35

of

se

1-

'S

g

g

-

f

e

d

dans at Sofala-Description of the Kalanga tribe of Bantu-Explanation of the title Monomotapa-Cause of errors in early maps of South-Eastern Africa-Knowledge of the ruins now termed Zimbabwe-Collection of gold by the Makalanga-Exploration of the lower course of the Limpopo river and of Delagoa Bay by Lourenço Marques and Antonio Caldeira-Change of names of places-Commerce between Mozambique and the bay of Lourenço Marques-Commerce with Inhambane-Establishment of forts and trading stations at Sena and Tete on the southern bank of the Zambesi-Rapid degeneration of the Portuguese in South-Eastern Africa-Separation of the East African coast from the viceroyalty of India-Appointment of Francisco Barreto as captain general of the East African coast-Establishment of Mozambique as the centre of the Portuguese government in Eastern Africa--Belief of the Portuguese in the richness of the South African gold-fields-Resolution of the king to take possession of the gold-fields-Enthusiasm in Lisbon on this becoming known-Account of the force sent out until its arrival at Sena-Barbarous treatment of the Mohamedans at Sena-Disastrous expedition of Francisco Barreto in the Zambesi valley-Death of Francisco Barreto --Assumption of the government by Vasco Fernandes Homem-Division of the Kalanga people into four independent tribes-Expedition of Vasco Fernandes Homem to Manika-Arrangements with the Tshikanga and Kiteve chiefs concerning trade.

CHAPTER V.

	E OF	JUR	E FAI	OM TI	FRICA FI	STERN A	TH-EAS	IN SOUT	EVENT
	THE	OF	ANCE	PPEA	TO THE	EDITION	S EXP	RRETO'S	I
153		•			SEAS	CASTERN	THE I	TCH IN	1
	tire-	-Re	frica-	outh A	ves of Se	n to nati	Missio	First I	

xii

PAGE

ment of the missionaries from the Tonga country-Re-establishment of the mission-Baptism of the monomotapa-Murder of the father Gonçalo da Silveira-Arrival of friars of the Dominican order -Occupation of various stations by the Dominicans -Establishment of hospitals by the order of St John of God-Small impression made on the Bantu by missionary teaching-Loss of the galleon S. João -Terrible sufferings of the shipwrecked people-Death of Dona Leonor de Sepulveda-Loss of the ship S. Thomé-Devotion to duty of the friar Nicolau do Rosario-Wreck of the ship Santo Alberto in Algoa Bay-Friendly conduct of a Hottentot chief-Overland journey of the shipwrecked people to Delagoa Bay-Account of the native tribes along the south-eastern coast of Africa -Condition of the Portuguese factories at the close of the sixteenth century-Trading stations in the Kalanga country-Devastations by savage hordes north of the Zambesi-Destruction of Tete and Sena by the Mazimba-Murder of the friar Nicolau do Rosario-Defeat of a Portuguese army under Pedro de Sousa-Conclusion of peace with the Mazimba-Condition of Portugal at the close of the sixteenth century-Effect of the introduction of slaves-General corruption in the eastern governments-Construction of Fort S. Sebastião at Mozambique.

CHAPTER VI.

APPEARANCE OF THE FRENCH, ENGLISH, AND DUTCH IN THE EASTERN SEAS

191

First voyages of the French to India—Circumnavigation of the globe by Sir Francis Drake— Travels of Ralph Fitch in India—Voyage of Thomas Candish—First Visit of Englishmen to XIII PAGE

153

PAGE

)f

n

d

0

l

f

South Africa-Efforts of the Dutch to find a new route to the East-Journey of Jan Huyghen van Linschoten-First voyage of Dutch ships past the Cape of Good Hope-Renaming of several places on the South African coast-Creation of the Netherlands East India Company-Destruction by the Dutch of the Portuguese power in the Indian islands-Unsuccessful siege of Mozambique by Steven van der Hagan-Unsuccessful siege of Fort S. Sebastião by Paulus van Caerden-Destruction of the town of Mozambique by Van Caerden-Use made of Table Bay by Dutch fleets-Creation of the English East India Company-Use made of Table Bay by English fleets—Proceedings of the commodores Fitzherbert and Shillinge in Table Valley-Efforts to unite the English and Dutch East India Companies-Murder of Europeans by Hottentots in Table Valley-Visit of the Hottentot Cory to England-Landing of English criminals in Table Valley.

CHAPTER VII.

PRINCIPAL EVENTS IN PORTUGUESE SOUTH AFRICA FROM THE EARLY YEARS OF THE SEVENTEENTH TO THE MIDDLE OF THE NINETEENTH CENTURY . . .

Pompous instructions issued by the king-Want of means to carry them into execution-Method of conducting the administration-Expedition in search of silver mines-Hostility of the monomotapa Kapranzine-Civil war in the Kalanga tribe-Assistance given by the Portuguese to the chief Manuza-Terms of the agreement entered into by Manuza-Murder of the friars João da Trindade and Luiz do Espirito Santo-Final defeat of Kapranzine-Establishment by the Dominicans of missions at many new centres-Baptism of the 229

xiv

PACE

PAGE

ew

an

he

on

er-

he

an

by

rt

on

se

he

le

0-

ia

ts

to

le

M

Е

.

lt d

n

f

229

Kiteve chief-Baptism of the monomotapa Pedro-Conversion of the monomotapa Domingos-Strange life of the chief Miguel-Decay of the Dominicans in Eastern Africa-Census of Christians at the beginning of the nineteenth century-Impossibility of colonising the coast region—Quality of Portuguese troops-Commencement of the East African slave trade with Brazil-Changes in the commercial system—Description of the prazos of the crown— Contraction of the Portuguese possessions on the coast-Interminable wars among the Bantu-Destruction of the Kalanga tribe-Description of Sena in 1830-Conquest of the country south of the Zambesi river by the Abagaza-Description of Inhambane in 1834-Destruction of the inhabitants of that post-Description of Sofala in 1836-Annihilation of the Portuguese force there-Occupation of the islands Chiloane and Santa Carolina-Description of Sena in 1855-Separation of the East African government from that of Goa-Introduction of municipal institutions and of a provincial council - Scanty knowledge of the interior of the continent possessed by the Portuguese --- Various journeys of exploration and transits from coast to coast.

CHAPTER VIII.

REVIVAL OF ACTIVITY IN PORTUGUESE SOUTH AFRICA DURING THE LAST HALF OF THE NINETEENTH CENTURY

269

Cause of the importance of Delagoa Bay—Inspection of the bay by a Dutch vessel in 1688—Occupation of the western shore of the bay by the Dutch— Inspection of the bay in 1757—Occupation of the southern and eastern shores of the bay by an Austrian expedition in 1776—Expulsion of the XV

Austrians by the Portuguese-Construction of a fort on the Espirito Santo by the Portuguese in 1787—Occurrences at the fort until 1822—Visit of the English surveying expedition under Captain Owen-Destruction of the Portuguese fort by the Abagaza-Annexation of Inhaka and Elephant islands to Natal-Dealings with the chief Umzila -Treaty of 1869 between Portugal and the South African Republic - Arbitration concerning the claims of Great Britain and Portugal to the southern and eastern shores of Delagoa Bay--Decision in favour of Portugal-Construction of a railway inland from Lourenço Marques-Present condition of Lourenco Marques-Importance of the harbour of Beira-Claim of Portugal to the whole interior of the continent-Negotiations between the British and Portuguese governments-Occupation of the interior plateau by the British South Africa Company—Arrangements with the chief Umtasa -Occurrences at Umtasa's kraal-Collision between British and Portuguese forces-Treaty of 1891 between Great Britain and Portugal-Construction of a railway to connect Beira with the interior-Account of the Chartered Mozambique Company -Method of administration by this Company-Description of Inhambane-Insurrection of Nyande and Bonga-Description of Tete-Recent Disturbances-Present condition of the country.

xvi

PAGE

CHAPTER I.

PAGE

of a e in it of tain the ant ziia, uth the \mathbf{ern} in vay ion our of ish

he ica

isa en

. 305

. 317

EARLIEST INHABITANTS OF SOUTH AFRICA: BUSHMEN AND HOTTENTOTS.

CHAPTER I.—Contents.

Proof of the antiquity of man in South Africa afforded by the position in which stone implements are sometimes found — Physical features of the country—Condition of the earliest inhabitants —Later arrivals —Geographical position of the different races—Skull measurements of the Bantu, Hottentots, and Bushmen—Earliest observations upon the three races.

Bushmen: Language — Habitations — Food — Weapons — Stone implements—Clothing—Ornaments—Method of producing fire—Disposition—Want of government—Superstitions—Powers of mimicry— Artistic ability—Sense of locality—Ordinary mode of life—Practical incapability of improvement.

Hottentots: Difference in appearance from Bushmen-Language-Division into tribes-Weakness of government-Domestic animals-Food — Clothing — Ornaments — Habitations — Weapons-Knowledge of iron-Use of horn, bone, and stone implements-Possession of copper — Earthenware manufactures-Superstitions — Disposition — Destruction of infirm persons-Marriage customs — Position of women-Mode of initiation into manhood — Powers of imagination-Evening amusements — Favourite game — Scale of happiness-Capability of improvement.

CHAPTER I.

EARLIEST INHABITANTS OF SOUTH AFRICA: BUSHMEN AND HOTTENTOTS.

In the present condition of geological knowledge it is impossible to determine whether South Africa has been the home of human beings as long as Europe has been, but it is certain that men have roamed over its surface from an exceedingly remote period. Stone implements shaped by human hands have been found in situations where they must have lain undisturbed for a very long time if reckoned by years. None of these implements-whether arrowheads, scrapers, knives, axes, or digging weights—were ground or polished, as chipping and drilling comprised all the labour that was bestowed upon them. They were the products of the skill of man in the lowest stage of his existence. Workshops where they were manufactured have been found in various places, and to some of these the raw material, or unchipped stone, must have been brought from a considerable distance. The artisans may have lived there permanently, or, what is more probable, some superstition may have been connected with the localities. At these factories a quantity of stone from which flakes have been struck, some raw material, a very few finished articles, and a great many broken

by the position ysical features -Later arrivals measurements prvations upon

apons — Stone cing fire—Disof mimicry life—Practical

-Languagestic animalsapons-Knowits-Possession - Disposition - Position of imaginationf happiness-

THE PORTUGUESE

ones usually lie wholly or partially hidden by drift sand or mould, and it is generally by accident that they are discovered.

The most ancient in plements were as skilfully made as those in use by o. section of the inhabitants-the Bushmen-when Europeans first visited the country, showing that at least in the mechanical arts there had been no advance during many centuries. This is not surprising if the physical condition of South Africa be considered. The land rises from the ocean level in terraces or steps, until a vast interior plain is reached. Deep gorges have been worn by the action of water, in some places internal forces have caused elevations, in other places depressions, and everywhere along the margins of the terraces distortions may be seen. There are no navigable rivers, and the coast is bold and unbroken. The steep fronts of the terraces, which from the lower side appear to be mountain ranges, and the absence of running water in dry seasons over large surfaces tended likewise to prevent intercourse, not only with the outer world, but between the different parts of the country. The rude people were left to themselves, without that stimulus to improvement which contact with strangers gives. There was no necessity to exert the mind to provide clothing or habitations, for the climate is mild, and even on the elevated interior plain, though the nights in winter are sharp and cold, snow never lies long on the ground. Like the wild animals, man on occasions of severe weather could retire from exposed situations to sheltered and warmer localities.

At length, however, another class of human beings

IN SOUTH AFRICA.

5

appeared on the western and southern coasts. Where they came from no one can say, nor how they reached South Africa. Completely isolated, few in number, in many respects differing greatly from Bushmen while in others closely resembling those people, their presence here is as yet an unsolved mystery. That their occupation is only mcdern is, however, tolerably certain: that is the time that has elapsed since their arrival is but short compared with the long period that Bushmen have been living in the country. The probability seems to be that a party of intruding males of some light-brown or yellow race took to themselves women of Bushman blood, and thus gave origin to the people whom Europeans term Hottentots. There are difficulties to be encountered by this supposition, as, for instance, the possession of oxen and sheep by the Hottentots; but, upon the whole, it offers a more likely solution of the mystery than any other conjecture yet made.

At a period still later than the coming of the Hottentots, a gradual pressure of the Bantu tribes of Central Africa into the southern part of the continent began to take place. When they crossed the Zambesi cannot be determined, but probably it was earlier than the commencement of the Christian era by some hundreds of years. They did not extend beyond the Limpopo, however, until a much later date. The traditions of all the tribes south of that river, none of which can be more than a few centuries old, point to a distant northern origin, and in some instances particulars are given which prove the traditions to be in that respect correct.

Towards the close of the fifteenth century of our era

by drift that they

ully made ants-the e country. there had his is not Africa be n level in s reached. action of ve caused verywhere is may be e coast is e terraces, mountain ry seasons ent intertween the ople were improve-There was othing or en on the vinter are e ground. of severe tions to

n beings

THE PORTUGUESE

when Europeans first had communication with natives of South Africa, the belt of land comprising the lowest and the second terrace along the western coast from about Cape Cross southward to the Cape of Good Hope, and thence eastward to the Bashee river, was occupied — though thinly — by Hottentot tribes. The same people were to be found about the lower courses of the Vaal and Modder rivers and along the banks of the Orange from the junction of the Vaal to the sea. They were not known either on the eastern side of the continent or elsewhere in the interior.

The Bantu at that time occupied the choicest parts of the country north of a straight line from Cape Cross to Port Natal, and extended south of that line into the territory now known as Basutoland and also along the eastern coast as far as the Bashee river. They were not to be found in the remaining portion of South Africa.

Bushmen roamed over the entire country south of the Zambesi from sea to sea, and were the only inhabitants of the rugged mountains and arid plains between the Hottentot and Bantu borders. As they could hold their own fairly well against the Hottentots, they were more numerous along the western and southern coasts than along the eastern, where the Bantu had better means of exterminating them.

The skull measurements show great differences in the three races, though the number—especially of Hottentot skulls—carefully examined by competent men is as yet too small for an average to be laid down with absolute precision.

What is termed the horizontal cephalic index, that is the proportion of the breadth of a skull to its length,

IN SOUTH AFRICA.

is given by Professor Flower, conservator of the museum of the royal college of surgeons of England, from thirteen Bantu specimens as 73 to 100. The highest in this series is 76.8, and the lowest 68.4. Dr Gustaf Fritsch, from thirteen specimens, gives the average as 72 to 100. The highest in this series is 78, and the lowest 64.3. M. Paul Broca, the French authority, gives the average of his measurements as 72. Thus the Bantu are dolichocephali, that is people whose skulls average in breadth less than three-fourths of their length. The average horizontal cephalic index of white people is 78.7.

Of Hottentots, only four that are certainly genuine specimens are given in Professor Flower's volume. The average horizontal cephalic index of these is 72.7, the highest being 75, and the lowest 70.3. Dr Fritsch had also only four skulls which were certainly those of Hottentots. The average horizontal cephalic index of these he found to be 72.6, the highest being 77, and the lowest 65.9. M. Broca gives this index from his measurements as 72. The Hottentots are thus certainly true dolichocephali.

Of genuine Bushman skulls, Professor Flower gives the measurements of five. The average horizontal cephalic index is 76.6, the highest being 78.4, and the lowest 75.7. Dr George Rolleston, professor of anatomy in the university of Oxford, in an appendix to Oates' *Matabeleland*, gives the measurements of six Bushman skulls in the museum of the university. The average horizontal cephalic index he found to be 75.7, the highest being 81, and the lowest 70. Dr Fritsch measured five Bushman skulls, and found the

ith natives the lowest coast from dood Hope, s occupied The same rses of the nks of the sea. They of the con-

est parts of pe Cross to the into the o along the ey were not the Africa. The only arid plains As they Hottentots, estern and the Bantu

erences in pecially of competent to be laid

ndex, that its length,

THE PORTUGUESE

average horizontal cephalic index 74.2, the highest being 78.5, and the lowest 69.5. M. Broca found the average of his measurements as low as 72, but it is doubtful whether his specimens were not Hottentot skulls. It would appear that the Bushmen are on the border line separating the dolichocephalic from the mesaticephalic races, the breadth of skulls of the latter averaging between three-fourths and four-fifths of the length.

The cranial capacity, or size of the brain of each, is given by Professor Flower as: Bantu 1485, Hottentot 1407, and Bushman 1288 cubic contimetres. The average brain of a European is 1497 cubic centimetres Dr Rolleston found the average cranial in size. capacity of his six Bushman specimens as low as 1195 cubic centimetres, and all other recorded measurements place these people among the extreme microcephalic or small-skulled races. The Hottentots in this classification are mesocephali, a name applied to races whose average cranial capacity is between 1350 and 1450 cubic centimetres, and the Bantu, like Europeans, are megacephali or large-skulled.

The alveolar index, index of prognathism, or the slope of a line from the top of the forehead to the point in the upper jaw between the insertion of the front teeth, is an important characteristic. According to the angle which this line makes with the horizontal plane of the skull, races are classified as orthognathous, mesognathous, or prognathous. In this classification the Bushman comes nearest the European, his face being much more vertical than that of either of the others. Between the Hottentots and the Bantu there is scarcely any difference.

IN SOUTH AFRICA.

A very marked feature of the Bushman skull is the smallness of the lower jaw and the want of prominence of the chin. In this respect he is among the least advanced of all races. The lower jaw of the Hottentot is much better formed, but is not by any means as massive as that of a member of the Bantu family or a European. The skulls of these South African races also differ from each other and from those of Europeans in many particulars which are only intelligible to professional anatomists. This subject can be studied in special works, and it is not necessary therefore to enter more deeply into it here.

The greatest differences between the three divisions of people who lived in South Africa in ancient times are now believed to be in the constitution of their minds, but early observers did not detect these. The variations which they noticed were chiefly the following:

Bushmen: frame dwarfish,¹ colour yellowish brown, face fox-like in outline, eyes small and deeply sunk, head dotted over with little knots of twisted hair not much larger than peppercorns, ears without lobes, stomach protuberant, back exceedingly hollow, limbs slender; weapons bow and poisoned arrow; pursuits those of a hunter; government none but parental; habitations caverns or mats spread over branches of trees; domestic animal the dog; demcanour that of perfect independence; language abounding in clicks and in deep guttural sounds.

ighest being the average is doubtful t skulls. It border line esaticephalic r averaging length.

n of each, is 5, Hottentot etres. The centimetres age cranial as low as ed measureeme microottentots in applied to tween 1350 Bantu, like d.

or the slope ie point in ront teeth, the angle ane of the ognathous, Bushman iuch more Between rcely any

¹Occasionally among the Masarwa, or Bushmen of the Betshuana country, individuals over five feet and a half in height are found, but these are to a certainty mixed breeds. They show Bantu blood in their darker colour as well as in their general form and size.

THE PORTUGUESE

Hottentots: frame slight but sometimes tall, better formed than Bushmen, but back hollow, head scantily covered with little tufts of short crisped hair, cheeks hollow, nose flat, eyes far apart and often set obliquely, hands and feet small, colour yellow to olive; weapons assagai, knobkerie, bow and poisoned arrow, shield; pursuits pastoral and to a very limited extent metallurgic; government feeble; habitations slender frames of wood covered with skins or reed mats; domestic animals ox, sheep, and dog; demeanour inconstant, marked by levity; language abounding in clicks.

Bantu: frame of those on the coast generally robust and as well formed as that of Europeans, of those in the interior somewhat weaker, head covered closely with crispy hair, cheeks full, nose usually flat but occasionally prominent, hands and feet large, colour brown to deep black; weapons assagai, knobkerie, shield, and among the northern tribes battle-axe and bow and arrow; pursuits agricultural, pastoral, and metallurgic; government firmly constituted, with perfect system of laws; habitations strong framework of wood covered with thatch; domestic animals ox, goat, sheep, dog, barnyard poultry; demeanour ceremonious, grave, respectful to superiors in rank; language musical, words abounding in vowels and inflected to produce harmony in sound.

THE BUSHMEN, TERMED BY THE HOTTENTOTS SANA, BY THE BANTU ABATWA.

The pigmy hunters, who were the oldest inhabitants of South Africa, received from the first European colonists the name of Bushmen, on account of their

IN SOUTH AFRICA.

es tall, better head scantily d hair, cheeks set obliquely, live; weapons arrow, shield; extent metallender frames ats; domestic ar inconstant, clicks.

terally robust f those in the closely with coccasionally rown to deep , and among and arrow; gic; governem of laws; overed with , dog, barne, respectful ls abounding in sound.

OTS SANA,

inhabitants European nt of their preference for places abounding in bushes, where they had a wonderful faculty of concealing themselves.

Their language has not been examined very carefully, except by the late Dr Bleek and by Miss L. Lloyd whose researches have only partly been published. It is known, however, to be very low in order as a means of expressing any but the simplest ideas, and to be divided into a great number of dialects, some of which vary as widely as English from German. Many of its apparent roots are polysyllabic, but there is a doubt whether some of these are not really composites. It is so irregular in its construction that the plural of nouns is often formed by reduplication, as if we should say " dog dog " instead of " dogs," and sometimes a plural idea is expressed by a word which has nothing in common with the one which expresses the singular. Yet there is an instance of a dual form in the first personal pronoun. In none of the dialects has any word for a numeral higher than three been discovered. Dr Bleek and Miss Lloyd found that the language could be represented in writing, though to the ear it sounds like a continuous clattering combined with hoarse sounds proceeding from the depths of the throat.

The Bushmen inhabited the mountains and deserts, and carried on incessant war with the Hottentot and Bantu tribes. A cave with its opening protected by a few branches of trees, or the centre of a small circle of bushes round which skins of wild animals were stretched, was the best dwelling that they aspired to possess. Failing either of these, they scooped a hole in the ground, placed a few sticks or stones round it, and spread a mat or a skin above to serve as a roof.

THE PORTUGUESE

A little grass at the bottom of the hole formed a bed, and though it was not much larger than the nest of an ostrich, a whole family could manage to lie down in it.

The ordinary food of these people consisted of roots berries, wild plants, locusts, larvæ of ants-now commonly called Bushman rice by European colonistsreptiles, birds, and mammalia of all kinds. No chance of plundering the pastoral tribes of domestic cattle was allowed to escape them. They were capable of remaining a long time without food, and could then gorge immense quantities of meat without any ill effects. They were careless of the future, and were happy if the wants of the moment were supplied. Thus, when a large animal was killed, no trouble was taken to preserve a portion of its flesh, but the time was spent in alternate gorging and sleeping until not a particle of carrion was left. When a drove of domestic cattle was stolen, several were slaughtered at once and their carcasses shared with birds of prey, while if their recapture was considered possible, every animal was killed. Such wanton destruction caused them to be detested by all other dwellers in the land.

Their weapons were bows and arrows. The bows were nothing more than pieces of saplings or branches of trees about four feet in length, scraped down a little, and strung with a thong of raw hide or a cord formed by twisting together the sinews of animals. The arrows were from twenty to thirty inches in length, made of reeds pointed generally with bone, but sometimes with sharp stone flakes, and with triangular iron heads whenever these were taken from Hottentot enemics. The arrowhead and the lashing by which it

IN SOUTH AFRICA.

e formed a bed, the nest of an lie down in it. isisted of roots its-now coman colonists— No chance of tic cattle was ble of remainld then gorge ny ill effects. were happy if . Thus, when was taken to ime was spent not a particle lomestic cattle nce and their vhile if their r animal was them to be

3. The bows s or branches down a little, a cord formed imals. The es in length, ne, but somelangular iron n Hottentot by which it was secured to the reed were coated with a deadly poison, so that the slightest wound caused death. The arrows were carried in a quiver made of the bark of a species of euphorbia, which is still called by Europeans in South Africa the kokerboom or quiver tree. They were formidable solely on account of the poison, as they could not be projected with accuracy to any great distance, and had but little force. In after years the colonists considered their clothing ample protection at fifty yards distance. The Bushmen made pits for entrapping game, and also poisoned pools of water, so that any animal that drank perished.

They used stone flakes for various purposes, but took no trouble to polish them or give them a neat appearance. Their knives, scrapers, and awls for piercing skins were commonly made of horn or bone. There was a stone implement, however, which was in general use. It was a little spherical boulder, from three to six inches in diameter, such as may be picked up in abundance all over the country, through the centre of which the Bushman drilled a hole large enough to receive a digging-stick, to which it gave weight. With the tools at his disposal, this must have required much time and patience, so that in his eyes a stone when drilled undoubtedly had a very high value. On it he depended for food in seasons of drought, when all the game had fled from his part of the country. Drilled stones from an inch to three inches in diameter have occasionally been found in tracts of country once inhabited by Bushmen, but from which those savages have long since disappeared. None so small as these have been noticed in use in recent times. It is

THE PORTUGUESE

conjectured that they were intended as toys for children.

There is no record of a European having ever seen a Bushman manufacturing stone implements, and no one appears to have made inquiry into the matter until it was too late to derive any information from the people themselves. When they were first met, they had such implements in use, and wherever they lived such implements are still to be found, hence it is assumed that they made them.

But a few weapons of stone much larger than those ordinarily used by Bushmen have been picked up in South Africa in situations where it is supposed they cannot have been left by individuals of the stronger Hottentot race, though not in places indicating that they were of great age, and these have given rise to an opinion that the country may once have been occupied by more robust savages. Traditional stories have been gathered from Bushmen themselves, in which they speak of an older race. But weapons made by Hottentots for their own use could have been taken from them and removed to a great distance by their puny enemies, and the traditions probably refer to the supplanting of one horde by another in a particular locality. There is no other evidence that the Bushmen were not the earliest inhabitants of South Africa, and this seems altogether too slight a foundation to build a theory upon.

People in a low condition of society do not use clothing for purposes of modesty, but to protect themselves against inclement weather. And as the Bushmen were hardly affected by any degree of either heat

IN SOUTH AFRICA.

as toys for

1

ng ever seen a s, and no one natter until it m the people hey had such y lived such it is assumed

er than those picked up in upposed they the stronger dicating that ven rise to an been occupied ries have been which they ns made by e been taken ance by their y refer to the a particular the Bushmen h Africa, and on to build a

do not use protect themas the Bushf either heat or cold that is experienced in this country, whether on the plains in midsummer or on the mountains in midwinter, the raiment of the males was usually of the scantiest, and in the chase was thrown entirely aside. At the best it consisted merely of the skin of an animal wrapped round the person. Adult females wore a little apron, and fastened a skin over their shoulders in such a way that an infant could be carried on their backs. Both sexes used belts, which in times of scarcity they tightened to assuage the pangs of hunger, and whenever they had the means they rubbed their bodies with grease and clay or soot, which made them even more ugly than they were by nature.

When the men expected to meet an enemy, they fastened their arrows in an erect position round their heads, in order to appear as formidable as possible. But they never exposed themselves unnecessarily to danger, and tried always to attack from an ambush or a place that would give them the advantage of striking the first blow before their adversaries were aware of their presence. A poisoned arrow, shot from a little scrub in which a Bushman was lying concealed, often ended the career of an unwary Hottentot traveller.

The Bushmen wore few ornaments, not because they were careless about decorating their persons, but because it was very difficult to obtain anything for the purpose. They were without metal, and in the vast interior, as they knew nothing of commerce, they could not obtain sea-shells. Yet some of them contrived to make necklaces, which were worn by the men and women, not by the children. They cut little circular disks of tortoise and ostrich egg shells, drilled holes in them, and

strung them on thongs. It requires some reflection to realise the amount of patient labour expended upon a single ornament of this kind, manufactured with stone implements. In other cases they made grooves round the teeth of animals, and then strung a number together.

A consideration of how much value such a simple implement as a tinder-box would have had to these people may aid in enabling a European to comprehend the life that they led. They knew how to procure fire by twirling a piece of wood round rapidly in the socket of another piece, but the preparation of the apparatus took much time, and a considerable amount of labour was needed to produce a flame. Under these circumstances, it was a task of the women to preserve a fire when once made, and as they moved their habitations to a large animal when it was killed, instead of trying to carry the meat away, this was often a very difficult matter. Sometimes it necessitated carrying a burning stick fifteen or twenty miles, or when it was nearly consumed, kindling a fire for the sole purpose of getting another brand to go on with. No small amount of labour would therefore have been saved by the possession of a flint and a piece of steel.

These wild people lived in small societies, often consisting of only a couple of families. They were vindictive, passionate, and cruel in the extreme. Human life, even that of their nearest kindred, was sacrificed on very slight provocation. They did not understand what quarter in battle meant, and as they never spared an enemy who was in their power, when themselves surrounded so that all hope of escape was gone, they

17

reflection to nded upon a l with stone rooves round a number

ch a simple ad to these comprehend procure fire n the socket ne apparatus nt of labour iese circumeserve a fire habitations ad of trying very difficult g a burning was nearly se of getting amount of the posses-

s, often coney were vinne. Human as sacrificed understand never spared themselves s gone, they fought till their last man fell. Their manner of living was such as to develop only qualities essential to hunters. In keenness of vision and fleetness of foot they were surpassed by no people on earth, they could travel immense distances without taking rest, and yet their frames were so feeble as to be incapable of labour.

They possessed an intense love of liberty and of their wild wandering way of life. Hereditary chieftainship was not recognised by them. It sometimes happened that the bravest or most expert of a party became a leader in predatory excursions, but his authority did not extend to the exercise of judicial control. Each man was independent of every other. Even parental authority was commonly disregarded by a youth as soon as he could provide for his own wants.

They were firm believers in charms and witchcraft, and were always in dread of violating some custom as for instance avoiding casting a shadow upon dying game—which they believed would cause disaster. A Bushman would not make a hole in the sandy bed of a river in order to obtain water, without first offering a little piece of meat, or some larvæ of ants, or an arrow if he had nothing else, to propitiate the spirit of the stream. And so with every act of his life, something had to be done or avoided to avert evil.

Their reasoning power was very low. They understood the habits of wild animals better than anything else, yet they believed the different species of game could converse with each other, and that there were animals and human beings who could exchange their forms at will, for instance that there were girls who could change themselves into lions and baboons that

could put on the appearance of men. 'The moon, according to the ideas of some of them, was a living thing, according to the notions of others it was a piece of hide which a man threw into the sky. In the same way the stars were once human beings, or they were pieces of food hurled into the air. As well might one attempt to get reasons for their fancies from European children five or six years of age as from Bushmen : the reflective faculties of one were as fully developed as of the other.

Dr Bleek and Miss Lloyd obtained from several individuals prayers to the moon and to stars. But everything connected with their religion—that is their dread of something outside of and more powerful than themselves—was vague and uncertain. They could give no explanation whatever about it, and indeed they did not all hold the same opinions on the subject.

s

0

W

0

b

a

n

S

S

d

 \mathbf{t}

n

d

It is difficult to conceive of a human being in a more degraded condition than that of a Bushman. In some respects, however, he showed considerable ability, and there was certainly an enormous gulf between him and the highest of the brute creation. He possessed extraordinary powers of mimicry. Enclosed in a framework covered with the skin of an ostrich, he was in the habit of stalking game, and, by carefully keeping his prey to windward, was able to approach within shooting distance, when the poison of his arrow completed the task. He could imitate the peculiarities of individuals of other races with whom he came in contact, and was fond of creating mirth by exhibiting them in the drollest manner.

He was also an artist. On the walls of caves and the sheltered sides of great rocks he drew rude pictures in

6.7

moon, accordliving thing, a piece of hide the same way y were pieces it one attempt pean children the reflective s of the other. from several) stars. But -that is their powerful than They could , and indeed n the subject. eing in a more an. In some le ability, and ween him and ssessed extrah a framework e was in the y keeping his ithin shooting completed the of individuals ntact, and was them in the

1

caves and the le pictures in profile of the animals with which he was acquainted. The tints were made with different kinds of ochre having considerable capability of withstanding the decay of time, and they were mixed with grease, so that they penetrated the rock more or less deeply according to its porousness. There are caves on the margins of rivers containing paintings which have been exposed to the action of water during occasional floods for at least a hundred years, and the colours are yet unfaded where the rock has not crumbled away.

In point of artistic merit, however, the paintings were seldom superior to the drawings on slates of European children eight or nine years of age, though there were occasional instances of game being delineated not only in a fairly correct but in a graceful manner, showing that some of the workmen possessed more skill than others. In none of them was any knowledge of perspective or of shading displayed. Two colours were sometimes used, as, for instance, the head or legs of an animal might be white, and the remainder of the body brown, but each colour was evenly laid on as far as it went. In short, the paintings might have been mistaken for the work of children, but for the impressions of the hands often accompanying them, and the scenes being chiefly those of the chase.

In some places, where the face of the rock was very dark, the Bushman drew an outline of a figure, and then chipped away the surface within it. The labour required for such a task, without metallic implements, must have been great, and the workman was undoubtedly possessed of much patience. He was a sculptor in the elementary stage of the art.

These wild people possessed too a faculty—it might almost be termed an additional sense—of which Europeans are destitute. They could make their way in a straight line to any place where they had been before. Even a child of nine or ten years of age, removed from its parents to a distance of over a hundred miles and without opportunity of observing the features of the country traversed, could months later return unerringly. They could give no explanation of the means by which they accomplished a task seemingly so difficult. Many of the inferior animals, however, have this faculty, as notably the dove, so that it is not surprising to find the lowest type of man in possession of it.

The life led by these savages was in truth a wretched one, judged from a European standard. They had no contact with people beyond their own little communities, except in war, for they were without a conception of commerce. If a pestilence had swept them all from the face of the earth, nothing more would have been left to mark where they had once been than the drilled stones, rudely shaped arrowheads, rock paintings, and crude sculpthes. Their pleasures were hardly superior to those of dumb animals. They had a musical instrument like a bow, with a piece of quill attached to the string, but the sounds produced from it could hardly be termed harmonious. Their dancing was a mere quivering of the body and stamping of the The games that they practised were chiefly-if feet. not entirely—imitation hunts, in which some or all of them represented animals. In this pastime they displayed much cleverness, whether they acted as men or as lions in pursuit of antelopes. But it was not often

t

ulty—it might of which Eurotheir way in a ad been before. , removed from lred miles and features of the aurn unerringly. means by which difficult. Many this faculty, as sing to find the

ruth a wretched They had no vn little comwithout a conhad swept them hore would have been than the ads, rock paintres were hardly

They had a piece of quill produced from it Their dancing stamping of the were chiefly—if some or all of astime they disicted as men or t was not often that they engaged in play, for the effort to sustain existence was with them severe and almost constant.

At early dawn the Bushman rose from his mat or bed of grass in a cavern on the side of a hill, and scanned the valley or plain below in search of game. If any living thing was within range of his far-seeing eye, he grasped his bow and quiver of arrows, and with his dog set off in pursuit. His wife—he had but one, for he was a strict monogamist—and his children followed, carrying fire and collecting bulbs and anything else that was edible on the way. At nightfall, if they were fortunate, they collected about the body of an antelope, and there they remained till nothing that could be consumed was left. And so from day to day and year to year life passed on, without anything of an intellectual nature to ennoble it.

It can now be asserted in positive language that these people were incapable of adopting European civilisation. During the first half of the present century agents of various missionary societies made strenuous efforts for their improvement, many persons who were not missionaries tried during long years to induce them to abandon their savage habits, and there were even experiments in providing parties of them with domestic cattle, in order to encourage a pastoral life, but all were without success. To this day there has not been a single instance of a Bushman of pure blood having permanently adopted the habits of a white man. They could not even exist in presence of a high civilisation, but dwindled away rapidly, and have now nearly died out altogether. It would seem that for them progress was possible in no other way than

by exceedingly slow development and mixture of blood in successive stages with races always a little more advanced.

THE HOTTENTOTS, TERMED BY THE BANTU AMALAWU.

The Hottentots termed themselves Khoikhoi, men of men, as they prided themselves upon their superiority over the other race with which they were best acquainted, and in fact they were considerably more advanced towards civilisation than the Bushmen, though a stranger at first sight might not have seen much difference in personal appearance between the two. A little observation, however, would have shown that the Bushmen were not only much smaller and uglier, but that their faces were broader, their eyes not nearly as full and bright, their lobeless ears rounder in shape, and their chins much less prominent. Their wild expression also was not observed in the Hottentot face.

The investigations of the late Dr Bleek have shown that the languages of these two classes of people were not only different in the words, but that they varied in construction. That spoken by the Hottentots was free of deep guttural sounds, and though it was accompanied by much clapping of the tongue, the clicks were not so numerous as in Bushman speech. Some words were composites, but most were monosyllables, as were all the roots. The liquid consonant l was wanting. There were many dialects, but these did not vary more than the forms of English spoken in different counties. It was inflected by means of affixes only, which placed it

 $22 \cdot$

a little more

U AMALAWU.

wikhoi, men of eir superiority ey were best siderably more the Bushmen, not have seen between the d have shown h smaller and their eyes not e ears rounder ninent. Their the Hottentot

k have shown of people were they varied in ntots was free s accompanied ks were not so e words were s, as were all nting. There iry more than counties. It nich placed it in contrast with the Bantu language, as this was inflected chiefly by prefixes. It had three numbers, singular, dual, and plural. Its system of notation was decimal, and was perfect at least up to a hundred.

No difficulty has been experienced by European missionaries during the present century in reducing this language to writing, and some religious literature has been printed in it. Words to express ideas unknown before were formed from well-known roots according to its grammatical structure, and were at once understood by every one. This is sufficient to show that it was of a high order. It is now, however, rapidly dying out, as the descendants of the people who once used it have long since learned to converse in Dutch, and by force of circumstances nearly all have forgotten their ancestral speech.

The Hottentots were divided into a number of tribes, each of which was usually composed of several clans loosely joined together. The tribes were frequently at war with each other. Every clan had its own chief, whose authority, however, was very limited, as his subjects were impatient of control. The succession was from father to son, and in the absence of a son to brother or nephew. The several heads of clans recognised the supremacy in rank of one of their number, who was accounted the paramount chief of the tribe, but unless he happened to be a man of more force of character than the others, he exercised no real power over them. The petty rulers were commonly jealous of each other, so that they could only unite in cases of extreme danger to all. The government was thus particularly frail, and a very slight shock was sufficient

to break any combination of the people into fragments.

The principal property of the Hottentots consisted of horned cattle and sheep. They had great skill in training oxen to obey certain calls, as well as to carry burdens, and bulls were taught not only to assist in guarding the herds from robbers and beasts of prey, but to aid in war by charging the enemy on the field of The milk of their cows was the chief article of battle. their diet. They did not kill horned cattle for food, except on occasions of feasting, but they ate all that died a natural death. The ox of the Hottentot was an inferior animal to that of Europe. He was a gaunt, bony creature, with immense horns and long legs, but he was hardy and well adapted to supply the wants of his owner. He served instead of a horse for riding purposes, being guided by a riem or thong of raw hide attached to a piece of wood passed through the cartilage of his nose. The sheep were covered with hair instead of wool, were of various colours, and had long lapping ears and tails six or seven pounds in weight. The milk as well as the flesh was used for food. Children were taught to suck the ewes, and often derived their whole sustenance from this source. The only other domestic animal was the dog. He was an ugly creature, his body being shaped like that of a jackal, and the hair on his spine being turned in the wrong direction; but he was a faithful, serviceable animal of his kind.

In addition to milk and the meat of oxen and sheep, of which they rejected no part except the gall, the food of the Hottentots consisted of the flesh of game obtained in the chase, locusts, and various kinds of

 $\mathbf{24}$

e into frag-

ots consisted reat skill in as to carry to assist in s of prey, but the field of ief article of ttle for food, ate all that entot was an a gaunt, bony s, but he was wants of his r riding purof raw hide n the cartilage h hair instead long lapping weight. The d. Children derived their e only other an ugly creaa jackal, and ong direction; f his kind. en and sheep,

gall, the food sh of game ous kinds of wild plants and fruits. Agriculture, even in its simplest forms, was not practised by them. They knew how to make an intoxicating drink of honey, of which large quantities were to be had in the season of flowers, and this they used to excess while it lasted. Another powerful intoxicant with which they were acquainted was dacha, a species of wild hemp, and whenever this was procurable they smoked it with a pipe made of the horn of an antelope. That its effects were pernicious was admitted by themselves, still they could not refrain from making use of it.

Their women were better clothed than those of the Bushmen, but the men were usually satisfied with very little covering, and had no sense of shame in appearing altogether naked. The dress of both sexes was made of skins, commonly prepared with the hair on. When removed from the animal, the skin was cleansed of any fleshy matter adhering to it, was then stretched and dried, and was afterwards rubbed with grease till it became soft and pliable. The ordinary costume of a man was merely a piece of jackal skin suspended in front, and a little slip of prepared hide behind. In cold weather he wrapped himself in a kaross or mantle of furs sewed together with sinews. The women wore at all times a headdress of fur, an apron, and a wrapper or a girdle of leather strings suspended from the waist. In cold weather, or when carrying infants on their backs, they added a scanty kaross. Children wore no clothing whatever. Round their legs the females sewed strips of raw hide, like rings, which, when dry, rattled against each other and made a noise when they moved.

Both sexes ornamented their heads with copper trinkets, and hung round their necks strings of shells, leopards' teeth, or any other glittering objects they could obtain. Ivory armlets were worn by the men. From earliest infancy their bodies were smeared with grease and rubbed over with clay, soot, or powdered buchu, and to this partly may be attributed the stench of their persons. The coat of grease and clay was not intended for ornament alone. It protected them from the weather and from the vermin that infested their huts and clothing.

Their dwellings were oval or circular frames of light undressed wood, sometimes covered with skins, but usually with mats made of rushes. They were not more than five feet in height, and had but one small opening through which the inmates crawled. In cold weather a fire was made in a cavity in the centre. The huts of a kraal were arranged in the form of a circle, the space enclosed being used as a fold for cattle. They could be taken to pieces, placed on pack-oxen, removed to a distance, and set up again, with very little labour and no waste.

The weapons used by the Hottentots in war and the chase were bows and arrows, sticks with clubbed heads, and assagais. They usually covered the head of the arrow with poison, so that a wound from one, however slight, was mortal.

The assagai could be hurled with precision to a distance of thirty yards. The knobkerie, or clubbed stick, was almost as formidable a weapon. It was rather stouter than an ordinary walking cane, and had a round head two or three inches in diameter. Boys were

 $\mathbf{26}$

with copper gs of shells, abjects they by the men. neared with or powdered the stench clay was not them from affested their

mes of light skins, but ey were not at one small ed. In cold the centre. e form of a ld for cattle. n pack-oxen, h, with very

war and the abbed heads, head of the one, however

on to a disubbed stick, was rather had a round Boys were trained to throw this with so accurate an aim as to hit a bird on the wing at twenty or thirty yards distance. It was projected in such a manner as to bring the heavy knob into contact with the object aimed at, and antelopes as large as goats were killed with it. The bow was a weapon of little force, and the arrows would have been harmless to large game if they had not been poisoned.

The Hottentots were acquainted with the art of smelting iron, but were too indolent to turn their knovledge to much account. Only a few assagai and arrowheads were made of that metal. Horn and bone were ready at hand, were easily worked, and were commonly used to point weapons. Stone was also employed by some of the tribes for this purpose, but not to any great extent, though the weights for digging sticks were the same with them as with the Bushmen. Masses of almost solid copper were obtained in Namaqualand, and this metal was spread over the neighbouring country by means of barter and war, but was never used for any other purpose than that of making ornaments for the person.

It is thus noticeable that in South Africa there were no intermediate stages between the use of unpolished stone implements and implements of iron, as there were in Europe, where polished stone and bronze intervened. Whether the Hottentots acquired from another race a knowledge of the manner of smelting iron, or whether they made the discovery themselves, is doubtful. The same difficulty arises here as with their possession of oxen and sheep. If, as has been supposed by some writers—notably by Dr Bleek on the ground

of affinity of language,—one branch of their ancestors was of North African origin, they could have obtained their domestic cattle and have learned how to smelt iron from the Bantu tribes through whose territories they passed; but as they occupied no other part of South Africa than the margin of a lengthy coast and the interior banks of a single river, if this theory is correct they must have moved downward close to the sea, and then, instead of expanding inland as they increased in number, they must gradually have taken possession of the shore for a distance of over fifteen hundred miles. This is certainly possible, but as they cared so little for the sea that they never made even a rough cance it does not seem very probable.

These people manufactured earthenware pots for cooking purposes, which, though in general clumsily shaped and coarse in appearance, were capable of withstanding intense heat. Milk was kept in skin bags or in large bowls made by hollowing out blocks of wood. Ostrich egg shells and ox horns were used for carrying water and other domestic purposes.

Some small and weak clans of Hottentots who had lost their cattle in war or by disease lived along the shore, and depended for existence upon the produce of the sea. They had neither boats nor hooks, but they managed to catch fish by throwing spears from rocks standing out in deep water and by making stone walls across gullies in order to enclose considerable spaces which were nearly dry at low tide. Shell-fish also formed a portion of their food, and occasionally a dead whale would drift ashore and furnish them with a feast. Shell and ash heaps made by these people are found in

 $\mathbf{28}$

ir ancestors ve obtained ow to smelt e territories ther part of y coast and is theory is close to the nd as they have taken over fifteen but as they made even ble.

re pots for ral clumsily able of withskin bags or cks of wood. for carrying

tots who had ed along the e produce of oks, but they s from rocks g stone walls erable spaces hell-fish also onally a dead with a feast. are found in many places along the coast from Cape Cross to the Kei river. They contain ordinary implements, in rare instances human skeletons, and generally bones of animals obtained in the chase, always broken in order that the marrow might be extracted. In this respect they resemble the kitchen middens of Europe, but nothing indicative of great antiquity has yet been found in any of them. On the contrary, they all appear to be quite modern, that is their age seems to be only of hundreds, not of thousands of years.

Hottentots were found living in the manner here indicated when Europeans first came to the country, and on the coast of Namaqualand there were some existing in a similar state after the middle of the present century. As far as food, clothing, and lodging were concerned, they were in no better condition than Bushmen, but there was always the hope before them of acquiring cattle by a successful raid, in which case they would at once revert to the ordinary mode of living of their race.

All the shell-heaps found on the South African coast, however, were not made by impoverished Hottentots. A few—possibly a good many—were made by Bushmen, as is proved by the paintings on rocks overhanging the deposits. There must also have been mixed breeds along the coast in olden times, as there are to-day in the territory about the lower Vaal river, and some of the remains may be due to them. These mixed Leeds arose from the union of Hottentot men with captured Bushwomen, for though the races were constantly at war, young females were generally spared by the less savage of the two.

 $\mathbf{29}$

The Hottentots were a superstitious people, who placed great faith in the efficacy of charms to ward off evil. They believed that certain occurrences foreboded good or ill luck, that a mantis alighting on a hut brought prosperity with it, and many other absurdities of a like nature. They lived in dread of ghosts and evil spirits. They invoked blessings from the moon, to whose praise they sang and danced when it appeared as new. They also invoked blessings from dead ancestors, to whose shades sacrifices were offered by priests on important occasions, and they implored protection and favour from a mythical hero named Heitsi-eibib, whose worship consisted in throwing a bit of wood or an additional stone upon a cairn. Cairns of considerable size raised in this manner are to be found at the present day within territory occupied by Bantu tribes. showing, like many other indications, that the Hottentots once occupied a larger area than when Europeans became acquainted with them. They made offerings also to a powerful evil spirit, with a view of averting his wrath. Their system of religion could not be explained by themselves, what they understood being little more than that the customs connected with it had come down to them from their ancestors. They had not the faintest expectation of their own resurrection or conception of a heaven and a hell.

A more improvident, unstable, thoughtless people never existed. Those among them who had cattle were without care or grief, and usually spent the greater part of the day in sleeping. They delighted, however, in dancing to music, which they produced from reeds. Active in this exercise and in hunting, in all other

h

eople, who to ward off foreboded on a hut absurdities ghosts and the moon, it appeared dead ances-1 by priests 1 protection Heitsi-eibib, of wood or of consideround at the Bantu tribes, the Hottenn Europeans de offerings v of averting not be exrstood being l with it had They had resurrection

1

tless people d cattle were the greater red, however, from reeds. in all other respects they were extremely indolent. Their filthiness of person, clothing, and habitation was disgusting. They enjoyed eating food that would have turned the stomach of the least delicate of Europeans, for the sense of smelling with them—as with all people of a low type—was extremely dull.

They were in the habit of abandoning aged and helpless persons as well as sickly and deformed children, whom they allowed to perish of hunger. But they regarded this as mercy, not as cruelty. Better that a helpless wretch or a cripple should give up life at once than linger on in misery. For the same reason, when a woman giving suck died, the child was buried with its parent.

The Hottentots were polygamous in the sense that their customs admitted of a wealthy man having more wives than one, but the practice was by no means general. There were many kraals in which there was not a single case of polygamy. It was customary with some, perhaps with all, to take wives not from their own but from another clan. The marriage customs required that cattle should be given by the bridegroom to the nearest relatives of the bride, but temporary unions were common, and indeed a system almost as bad as that of free love prevailed, for chastity on both sides was very lightly regarded.

The women were more nearly the equals of the men, and were permitted to exercise much greater freedom of speech in domestic disputes, than among most savages. They were mistresses within the huts. The stores of milk were under their control, not under that of their husbands, as was the case with the Bantu tribes. The

men tended the cattle, but their daughters milked the cows.

Among some-not all-of the Hottentot clans there was a custom which, though described by many early observers, has within the present century without sufficient investigation been regarded by most writers as so utterly incredible that they have not noticed it. Yet it is practised at the present day by people who are certainly not of Hottentot blood, but who must have derived their language as well as many of their customs from Hottentot conquerors in times long gone It stands to them in the same relation that by. circumcision does to many Bantu clans, that is among them a youth cannot enter the society of men or take to himself a wife until he has become a monorch (µώνορχις). A custom so extraordinary shows what force habit and superstition have among savages.

With all their degrading habits, the Hottentots possessed large powers of imagination. They speculated upon objects in nature in a way that no Bantu ever did, and their ideas on these subjects, though seemingly absurd, at least bore evidence of a disposition to think. They were excellent story-tellers. Seated round fires of an evening, they told tales of the doings of men and of animals—usually the baboon or the jackal—which produced boundless mirth. These stories generally contained coarse and obscene expressions, or what Europeans would regard as such, but their sense of delicacy in these matters was naturally low.

tł

 \mathbf{cl}

w

Ca

he

ar

tv

W

ap

The evening with them, as probably with all barbarians, was the time for enjoyment. What could be more cheerful than the dance in the bright moon-

s milked the

bt clans there y many early tury without most writers not noticed it. by people who ut who must many of their nes long gone relation that lans, that is ociety of men has become a ordinary shows nong savages.

he Hottentots They specuno Bantu ever ough seemingly sition to think. ted round fires ngs of men and jackal—which s generally conor what Euronse of delicacy

ably with all . What could e bright moonlight or listening to a merry tale by a fire under a starry sky? Then the young men tried their strength in wrestling matches, or in lifting one another from the ground, while the young women looked on and applauded the successful competitors. Then, too, they played games which, though apparently suited to the capacities of little children only, afforded them much amusement. The commonest of these games was adopted by the Bantu on the eastern border when they conquered the Hottentots there, and is performed by adults among them to-day, though the people with whom it originated have long since forgotten it.

It was played by two persons or any number exceeding two. The players sat on the ground, and each had a pebble so small that it could easily be concealed in a folded hand. If there were many players they formed themselves into sides or parties, but when they were few in number one played against the rest. This one concealed the pebble in either of his hands, and then threw both arms out against his opponent, at the same time calling that he met or that he evaded. His opponent threw his arms out in the same manner, so that his right hand was opposite the first player's left, and his left opposite the first player's right. The clenched hands were then opened, and if the pebbles were found to meet, the first player won if he had called out that he met, or lost if he had called out that he evaded. When there were many players, one after another was beaten until only two were left. These two then played against each other, when the one who was beaten was laughed at and the winner was applauded. In playing, the arms were thrown out

34. THE PORTUGUESE IN SOUTH AFRICA.

very quickly, and the words were rapidly uttered, so that a stranger to the game might have fancied there was neither order nor rule observed. Young men and boys often spent whole nights in this childish amusement, which had the same hold upon them as dice upon some Europeans.

Probably, if intellectual enjoyment be excluded, the Hottentots were among the happiest people in existence. They generally lived until old age without serious illness. They did not allow possible future troubles to disturb them, and a sufficiency of food was all that was needed to make them as merry and light-hearted as children at play.

They were capable of adopting the habits of Europeans, though the process required to be so gradual that the training of two centuries and a half has been very far from sufficient to complete it. They have learned to cultivate the ground, to use the same food as white people, to wear European clothing, and to act as rough handicraftsmen, but there is no instance of one of them having ever attained a position that required either much intellectual power or much mechanical skill. Since they came in contact with Europeaces and African slaves, however, their blood has been so mixed that very few pure Hottentots are in existence now, and every successive generation sees the number become smaller.

۱.

uttered, so ncied there og men and lish amuses dice upon

ſ

coluded, the in existence. out serious troubles to all that was t-hearted as

its of Euroso gradual alf has been They have same food as ind to act as tance of one hat required hanical skill. and African mixed that ce now, and aber become

CHAPTER II.

DESCRIPTION OF THE BANTU TRIBES OF SOUTH AFRICA.

CHAPTER II.—Contents.

Necessary classification in groups—Inferiority of those west of the Kalahari—Appearance of those of the interior and the eastern coast —Disposition—Hardihood—Cause of rapid increase—Language— Tribal divisions—Tribal names—Mode of government—Order of succession to chieftainship—Laws—Tribunals of justice—Trials on charges of dealing in witchcraft—Privileges of members of ruling families— Religion—Mode of interment of chiefs—Belief in demons—Witchfinders—Seers—Rainmakers—Herbalists—Belief in charms—Mode of reckening time—Traditiona knowledge—Folklore—Rites of circumcision—Marriage customs—Food—Land tenure—Kraals—Huts— Decuestic cattle—Descent of property—Weapons—Clothing—Manufactures—Ordinary mode of life—Cattle-lifting—Comparison between the interior and the coast tribes—Want of veracity—Powers of deception—Practice of slavery—Comparison with Europeans.

CHAPTER II.

DESCRIPTION OF THE BANTU TRIBES OF SOUTH AFRICA.

The third variety of human beings found by white men at the close of the fifteenth century in occupation of a great part of South Africa is now usually termed the Bantu, in accordance with a proposal of the late Dr Bleek. These people had no word except tribal names to distinguish themselves from other races, ntu^{1} in their language meaning a human being or person of any colour or country; but ethnologists felt the want of a specific designation for them, and adopted this as a convenient one. In the division of mankind thus named are included all those Africans who use a language which is inflected principally by means of prefixes, and which in the construction of sentences follows certain rules depending upon harmony of sound.²

² This definition is of course only a general one, and must be subject to exceptions, because races cannot be grouped by means of

be west of the e eastern coast me-Language--Order of sucvials on charges aling familiesemous-Witcharms-Mode of kites of circum-Kraals-Hutslothing-Manuparison between ity-Powers of peans.

¹ In the dialect of the Tembu, Pondo, Zulu, and other coast tribes: um-ntu a person, plural aba-ntu people; diminutive umntwana a child, plural aba-ntwana children; abstract derivative ubuntu the qualities of human beings, diminutive ubu-ntwana the qualities of children. In the Herero dialect: omu-ndu a person, plural ovandu people. In the dialect of the Basuto: mo-tho a person, plural ba-tho persons. The pronunciation, however, is nearly the same, the h in batho being sounded only as an aspirate, and the o as oo, baat-hoo.

Tribes occupying for many generations the greater portion of a country of such extent as Africe south of the Zambesi, and not having much intercourse with each other, naturally developed differences, and there were circumstances connected with the Bantu which increased the tendency towards variation. First there was the *hlonipa* custom, by which women were obliged constantly to invent new words, so that each dialect underwent gradual dissimilar changes. Next, and more important still, was an influx of Asiatics at some remote time, who mixed their blood with that of the people on the eastern side of the country, and brought about great improvements in their mental condition.

In a general description, such as this, it will be sufficient to classify the tribes in three groups, though it should be remembered that there are many trifling differences between the various branches of each of these. In the first group can be placed the tribes along the eastern coast south of the Sabi river, and those which in recent times have made their way from that part of the country into the highlands of the interior. The best known of these are the Amaxosa, the Abatembu, the Amampondo, the Amabaca, the Abambo (now broken into numerous fragments), the Amazulu, the Amaswazi, the Amatonga, the Magwamba, the Ma-

language alone. Thus the people called Berg Damaras, who live in the tract of country along the western coast north of Walfish Bay, are certainly Bantu by blood, though they speak a Hottentot dialect, and resomble Bushmen in their habits. They must have been subdued in remote times, and forced to adopt the language of their conquerors. This may also have been the case with tribes in other parts of the continent.

the greater cc. south of sourse with , and there antu which First there were obliged each dialect ct, and more cs at some that of the and brought ondition.

, it will be oups, though nany trifling of each of tribes along those which that part of terior. The Abatembu, pambo (now mazulu, the pa, the Ma-

as, who live in Valfish Bay, are tot dialect, and een subdued in eir conquerors. er parts of the tshangana, and the Matabele. This group can be termed the coast tribes, though some members of it are now far from the sea.

The second group can include the tribes that a century ago occupied the great interior plain and came down to the ocean between the Zambesi and Sabi rivers. It will include the Batlapin, the Batlaro, the Barolong, the Bahurutsi, the Bangwaketsi, the Bakwena, the Bamangwato, all the sections of the Makalanga, and the whole of the Basuto, north and south. This group can be termed the interior tribes.

The third will comprise all the Bantu living between the Kalahari and the Atlantic ocean, such as the Ovaherero, the Ovampo, and others. These have no mixture of Asiatic blood. They are blacker in colour, coarser in appearance, and duller in intellect than the others, if an average is taken. The dialects spoken by them are also more primitive. This group can be dismissed with a very few words, because it has only recently come into contact with Europeans, and has taken no part in South African history. The feuds between its different members, if they could be accurately traced, would be of no interest, and no lessons could be drawn from them. It will be sufficient therefore to say of these western tribes that their language, laws, mode of living, and customs generally were similar to those of their kindred of the interior and the eastern coast, but were in many respects lower in order.

The individuals who composed the first and second named groups varied in colour from deep bronze to black. Some had features of the lowest negro type:

thick projecting lips, broad flat noses, and narrow foreheads; while others had prominent and in rare instances even aquiline noses, well developed foreheads, and lips but little thicker than those of Europeans. Among the eastern tribes these extremes could sometimes be noticed in the same family, but the great majority of the people were of a type higher than a mean between the two. They were of mixed blood, and the branches of the ancestral stock differed considerably, as one was African and the other Asiatic.

Those who occupied the land along the south-eastern coast were in general large without being or pulent, strong, muscular, erect in bearing, and with all their limbs in perfect symmetry. Many of them were haughty in demeanour, and possessed a large amount of vanity. The men were usually handsomer than the women, owing to the girls being often stunted in growth and hardened in limb by carrying burdens on their heads and toiling in gardens at an early age.

Though at times they presented the appearance of a peaceable, good-natured, indolent people, they were subject to outbursts of great excitement, when the most savage passions had free play. The man who spent a great part of his life gossiping in idleness, not knowing what it was to toil for bread, was hardly recognisable when, plumed and adorned with military trappings, he had worked himself into frenzy with the war dance. The period of excitement was, however, short. In the same way their outbursts of grief were violent, but were soon succeeded by cheerfulness.

They were subject to few diseases, and were capable

41

of undergoing without harm privations and sufferings which the hardiest Europears would have sunk under. Occasionally there were seasons of famine caused by prolonged drought, when whole tribes were reduced to eat wild roots, bulbs, mimosa gum, and whatever else unaided nature provided. At such times they became emaciated, but as long as they could procure even the most wretched food they did not actually die, as white people would have done under similar circumstances. Nor aid pestilence follow want of sustenance to the same extent as with us.

They were probably the most prolific peoine on the face of the earth. All the females were married at an early age, very few women were childless, and in most of the tribes provision was even made by custom for widows to add to the families of their deceased husbands.

The language spoken by the Bantu was of a high order, subject to strict grammatical rules, and adequate for the expression of any ideas whatever. Its construction, however, was very different from that of the languages of Europe. It was broken up into many dialects, so that individuals from the western coast, from the interior, and from the eastern coast could not understand each other, though the great majority of the words used by all were formed from the same roots. In the south-eastern dialects the English sound of the letter r was wanting, while in some of the others the sound of our l was never heard. In all there were combinations of consonants which it was very difficult for strangers of mature years to master.

There were clicks in only a few dialects of the

narrow in rare ed forethose of extremes nily, but a type were of ral stock the other

h-eastern all their em were amount ner than unted in urdens on age. arance of

hey were when the nan who idleness, us hardly military with the however, rief were ss.

e capable

language spoken by the Bantu family. These were derived in the south from Hottentot, and elsewhere probably from Bushman sources. They were introduced by females who were spared when the hordes to which they belonged were conquered, as is evident not only from tradition, but from the words in which they occur being chiefly those pertaining to the occupations of women. There is this peculiarity in the language, that some of the dialects on the opposite sides of the continent bear a closer resemblance to each other than to those between them. The tribes seem to have been scattered and mixed together again by violent convulsions in some long-forgotten time.

The Bantu tribes were composed of a number of clans, each under its own chief, but all acknowledging the supreme authority of one particular individual. Sometimes the heads of the clans were the minor members of the family of the paramount chief, in which case the tribe was a compact body, every individual in it having a common interest with every other; but it often happened that clans broken in war were adopted as vassals by a powerful ruler, and in these cases the cohesion of the different sections was much less firm.

Most of those living along the south-eastern coast derived their titles from the name of their first great chief or founder, thus the Amahlubi were the people of Hlubi, the Abatembu the people of Tembu. A few were called after some peculiarity of the people, but in such cases the titles were originally nicknames given by strangers and afterwards adopted by the

 $\mathbf{42}$

tribe itself. Both of these forms were found among the people of the interior, but with them a more common custom was to use the plural of the name of the animal which the tribe held in fear or reverence. Thus the Bakwena were the people of the crocodile, the Bataung the people of the lion, the Baphuti the people of the little blue antelope. Each tribe of the interior had its own *siboko*, or object of veneration, which it "danced to," but did not actually worship. The members of the tribe would on no account harm the animal thus venerated, and took great trouble to avoid even coming in contact with it, though they had no respect for the animals held in regard by others. The people who lived along the south-eastern coast had no *siboko*.

In times of peace the government of the supreme chief was in ordinary matters hardly felt beyond his own kraal. Each clan possessed all the machinery of administration, and in general it was only in cases of appeal or serious quarrels that the tribal head used his authority. In war he issued commands to all, and on important occasions he summoned the minor chiefs to aid him with advice. The members of the ruling family, even to the most distant branches, were of aristocratic rank, and enjoyed many privileges. Their persons were inviolable, and an indignity offered to one of them was considered a crime of the gravest Even the customs of the people were set nature. aside in favour of the chiefs of highest rank. Α common man of the coast tribes, for instance, could not marry a blood relative, no matter how distant, but a great chief could, though connections nearer than

ese were lsewhere re introe hordes s evident in which to the liarity in a opposite blance to he tribes together forgotten

umber of owledging ndividual. he minor chief, in dy, every ith every proken in ruler, and tions was

tern coast first great the people 1. A few eople, but ticknames 1 by the

fourth or fifth cousins were very rare. Such a marriage by a commoner would have been regarded with horror, but was overlooked in the chief's case, in order to obtain a woman of suitable birth to be the mother of the heir in the great line.

With regard to the common people, the theory of the law was that they were the property of the rulers, consequently an offence against any of their persons was atoned for by a fine to the chief. Murder and assaults were punished in this manner. Thus in theory the government was despotic, but in practice it had many checks. The first was the existence of a body of councillors about the person of each chief, whose advice he was compelled to listen to. A second was a custom that fugitives were to be protected by strangers with whom they took refuge, so that an arbitrary or unpopular ruler was in constant danger of losing his followers.

The law of succession to the government favoured the formation of new tribes. The first wives of a chief were usually the daughters of some of his father's principal retainers; but as he grew older and increased in power his alliance was courted by great families, and thus it generally happened that his consort of highest rank was taken when he was of advanced age. Usually she was the daughter of a neighbouring ruler, and was selected for him by the great council of the tribe, who provided the cattle required by her relatives. She was termed the great wife, and her eldest son was the principal heir. Another of his wives was invested at an earlier period of his life, by the advice of his councillors and friends, with the title of wife of the right hand, and to her eldest son some of his father's retainers

narriage horror, order to other of

neory of e rulers, persons der and n theory e it had body of e advice a custom ers with npopular vers. favoured f a chief father's ncreased ilies, and highest Usually and was ibe, who She was was the

ested at

is coun-

he right

retainers

were given, with whom he formed a new clan. The government of this was entrusted to him as soon as he was full grown, so that while his brother was still a child he had opportunities of increasing his power. If he was the abler ruler of the two, a quarrel between them arose almost to a certainty as soon as the great heir reached manhood and was also invested with a separate command. If peace was maintained, upon the death of his father the son of the right hand acknowledged his brother as superior in rank, but neither paid him tribute nor admitted his right to interfere in the internal government of the new clan.

In some of the tribes three sons of every chief divided their father's adherents among them. In the latter case the third heir was termed the representative of the ancients or the son of the left hand. This disintegrating process was to some extent checked by frequent feuds and wars, but whenever there was comparative peace it was in active operation.

The Bantu had a system of common law and perfectly organised tribunals of justice. Their laws came down from a time to which even tradition did not reach, and those which related to ordinary matters were so well known to every member of the community that trials were mere investigations into statements and proofs of occ urrences. When complicated cases arose, precedents were sought for, antiquaries were referred to, and celebrated jurists even in other tribes were consulted. If all these means of ascertaining the law failed, and the chief before whom the case was being tried was not a man of generally recognised ability, it often happened that no judgment was given, for fear of

establishing a faulty precedent. From the decisions of the minor chiefs there was a right of appeal to the head of the tribe.

The law held every one accused of crime guilty, unless he could prove himself inncrent. It made the head of a family responsible for the conduct of all its branches, the kraal collectively in the same manner for each resident in it, and the clan for each of its subdivisions. Thus if the skin of a stolen ox was found in a kraal, or if the footmarks of the animal were traced to it, the whole of the residents were liable to be fined. There was no such thing as a man's professing ignorance of his neighbour's doings: the law required him to know all about them, or it made him suffer for neglecting a duty which it held he owed to the community. Every individual was not only in theory but in practice a policeman.

A lawsuit among these people was commonly attended by all the men of the kraal where it took place. Nothing was more congenial than to sit and listen to the efforts of the querists to elicit the truth, or for the ablest among them to assist in the investigation. The trial took place in the open air. The person charged with crime or the defendant in a civil suit underwent a rigorous examination, and anything like warning him against criminating himself was held to be perversion of justice.

The accuser or plaintiff or a friend prosecuted, and a friend of the individual on trial conducted the defence; the councillors, who acted as assessors, put any questions they chose; and the mass of spectators observed the utmost silence and decorum. At the con-

ons of to the

guilty, de the all its ner for ts subfound traced e fined. norance him to neglectmunity. practice

nmonly it took sit and ruth, or igation. person vil suit ng like held to

ed, and ted the ors, put ectators he conclusion of the trial, the councillors expressed their opinions, and the chief then pronounced judgment.

There were only two modes of punishment, fines and death, except in cases where an individual was charged with having dealt in witchcraft, when torture, often of a horrible kind, was practised. In this class of trials every one was actuated by fear, and was in a state of strong excitement, so that the formalities required on other occasions were dispensed with. The whole clan was assembled and seated in a circle, the witchfinder, who was fantastically painted and attired, went through certain incantations; and when all were worked into a state of frenzy he pointed to some individual as the one who had by bewitchment caused death or sickness among the people, murrain among cattle, blight in crops, or some other disaster. The result to the person so pointed out was confiscation of property and torture, often causing death. The number of persons who perished on charges of dealing in witchcraft was very great. The victims were usually old women, men of property, persons of eccentric habits, or individuals obnoxicus to the chief. Any person in advance of his fellows was specially liable to suspicion.

No one except the chief was exempt, however, from being charged with dealing in witchcraft. The cruelties practised upon the unfortunate individuals believed to be guilty were often horrible, but a single instance, which occurred in July 1892, will be sufficient to exemplify them. A wife of the Pondo chief Sigcawu being ill, a witchfinder was directed to point out the person who caused the malady. He declared that Mamatiwane, sister of the Pondomisi chief Umhlonhlo

and widow of Sigcawu's father, was the guilty person, and that she had a lizard and a mole as her servants in the evil work. By order of Sigcawu, a number of young men then seized Mamatiwane, stripped her naked, fastened her wrists and ankles to pegs driven in the ground, and covered her with ants irritated by pouring water over them. She suffered this torture for a long time without confessing, so they loosed her, saying that her medicines were too strong for the ants. They then lashed her arms to a pole placed along her shoulders, and taking her by the feet and the ends of the pole, they held her over a fire. Under this torture she confessed that she was guilty, but as she could not produce the lizard and the mole, she was roasted again three times within two days. No European could have survived such a burning; but she was ultimately rescued by an agent of the Cape government, and recovered. This woman had taken care of Sigcawu after the death of his own mother, yet on the mere word of a witchfinder she was thus horribly tortured. And instances of this kind were common occurrences in the olden times.

The Bantu were seen in the most favourable light at the ordinary lawsuits before the chiefs and councillors, and in the most unfavourable light at trials for the discovery of wizards and witches. In the one case men were found conducting themselves with the strictest gravity and propriety, in the other case the same people were seen as a panic-stricken horde, deaf to all reason, and ready to perform most atrocious acts of cruelty, even upon persons who just previously were their companions.

49

The sentences pronounced in ordinary cases were often such as would have seemed unjust to Europeans, but that was because our standard of comparative crime is not the same as theirs, and because with us there is supposed to be no difference of punishment according to the rank of the criminal. With them the ruling families in all their branches had the privilege of doing many things with impunity that commoners were severely punished for. Bribery was not unknown, but in courts as open as theirs, and where there was the utmost freedom of enquiry, it could not be practised to any great extent. When a case was talked out, every one present was usually acquainted with its minutest details.

The religion of the Bantu was based upon the supposition of the existence of spirits that could interfere with the affairs of this world. These spirits were those of their ancestors and their deceased chiefs, the greatest of whom had control over lightning. When the spirits became hungry they sent a plague or disaster until sacrifices were offered and their hunger was appeased. The head of a family of commoners on such an occasion killed an animal, and all ate of the meat, as the hungry spirit was supposed to be satisfied with the smell. In case of the chief or the community at large being affected, the sacrifice was performed with much ceremony by the tribal priest, an individual of great influence, who had as another duty to prepare charms or administer medicine that would make the warriors who conducted themselves properly invulnerable in battle.

An instance may be given to illustrate the operation

person, ants in ber of d her ven in pourfor a saying They ng her s of the ire she ot prol again ld have imately and reu after vord of And in the

light at ncillors, for the he case th the ase the de, deaf bus acts ly were

of this religion. Upon the death of Gwanya, a chief of great celebrity in the Pondomisi tribe, he was buried in a deep pool of the Tina river. The body was fastened to a log of wood, which was sunk in the water and then covered with stones. The sixth in the direct line of descent from this chief, Umhlonhlo by name, to save himself from destruction by an enemy became a British subject at his own request, but in October 1880 treacherously murdered three English officials, and went into rebellion, which resulted in his being obliged afterwards to take shelter in Basutoland. In 1891 one of Umhlonhlo's sons ventured into the district where his father had lived, and there committed an assault, for which he was arrested and sent before a colonial It was a time of intense heat and court to be tried. severe drought, which the tribe declared were caused by the spirit of Gwanya, who in this manner was expressing displeasure at the treatment accorded to his descendant. As a peace-offering therefore, cattle were killed on the banks of the pool containing his grave, and the flesh was thrown into the water, together with new dishes full of beer. The prisoner was sentenced to pay a fine, which was at once collected by the people for him. A few days later rain fell in copious showers, which of course confirmed the belief of the tribe that what was right had been done, and that the spirit of Gwanya was appeased.

When a person was killed by lightning no lamentation was made, as it would have been considered rebellion to mourn for one whom the great chief had sent for. The Bantu had no idea of reward or punishment in a world to come for acts committed in this life, and no

one troubled himself with thinking of his own immortality.

Deep in their minds was the germ of a belief in the transmigration of souls. A species of snake was regarded with great reverence, because they supposed that the spirits of their ancestors sometimes visited them in that form. A man would leave his hut in possession of such a snake if it entered, and every one would shudder at the thought of hurting it. This belief was more highly developed among the coast tribes than among those of the interior, but traces of it were to be found everywhere among the Bantu.

When common people died, their corpses were dragged a short distance from the kraal, and there left to be devoured by beasts of prey; but chiefs and great men were interred with much ceremony. Usually a grave was dug, in which the body was placed in a sitting posture, and by it were deposited the weapons of war and ornaments used in life. When the grave was closed, such expressions as these were used : "Remember us from the place where you are; you have gone to a high abode; cause us to prosper."

The tribe adjoining the Hottentot border on the south-east had a dim belief in the existence of a powerful being, whom they termed Qamata, and to whom they sometimes prayed, though they never offered sacrifices to him. In a time of great danger one of them would exclaim : "O Qamata, help me," and when the danger was over he would attribute his deliverance to the same being. But of Qamata nothing more was known than that he was high and mighty, and that though at times he helped individuals, in general he did

chief uried fastwater direct ne, to me a ctober s, and bliged 1 one where ssault, olonial at and caused r was to his e were grave, r with tenced people owers, be that irit of

nentabellion nt for. t in a ind no

not interfere with the destinies of men. They were not given to enquiry or speculation upon matters of this kind. Recent investigations have shown that the belief in Qamata did not extend far among the Bantu tribes, and it is now supposed to have been acquired from the Hottentots. Not that the Hottentots venerated a deity under that name, but that a knowledge of some other object of worship than their own ancestral shades having been obtained through Hottentot females whom they took to themselves, this name was given to the unknown divinity.

Nearer than the spirits of deceased chiefs or of their own ancestors was a whole host of hobgoblins, watersprites, and maley lent demons, who met the Bantu turn which way they would. There was no beautiful fairyland for them, for all the beings who haunted the mountains, the plains, and the rivers were ministers of evil. The most feared of these was a bird that made love to women and incited those who returned its affection to cause the death of those who did not, and a little mischievous imp who was also amorously inclined. Many instances could be gathered from the records of magistrates' courts in recent years of demented women having admitted their acquaintance with these fabulous creatures, as well as of whole communities living in terror of them.

No days or seasons were considered more sacred than others, though there were times marked by particular events when it was considered unlucky to undertake any enterprise, and even movements in war were delayed on such occasions. Each ruling family had its own priest. When a community was broken in war and

compelled to become a vassal clan of some other tribe, it retained its priest until by time or circumstances a thorough incorporation took place. That was a process, however, not usually completed until several generations had passed away. As a factor in the government of a Bantu tribe, religion, in consequence of these circumstances, was more powerful than in any European state. The fear of offending the spirits of the deceased chiefs, and so bringing evil upon themselves, kept the clans loyal to their head. He was the representative, the descendant in the great line, of those whose wrath they appeased by sacrifices. A tribe all of whose clans were governed by offshoots of the family of the paramount chief was thus immensely stronger in war than one of equal size made up of clans thrown together by chance. In the one case the religious head was the same as the political, in the other they were separated.

The belief in witchcraft was deep-seated and universal. The theory was that certain evil-disposed persons obtained power from the demons to bewitch others, and so to cause sickness, death, or disaster of some kind. They were believed often to use snakes, baboons, and other animals as their messengers. They could only be discovered by individuals who went through a very severe novitiate, and to whom the necessary knowledge was imparted by people who lived under water. Undoubtedly some of the witchfinders were impostors; but many of them were really monomaniacs, and had the firmest conviction in their ability to do what they professed.

Occasionally a person believed that he had received revelations from the spirit world. If his statements

the eity her des om the neir terntu iful the s of ade its d a hed. of nen

ous

in

han

lar

ake

yed

wn

nd

not

his

lief

bes,

were credited, his power at once became equal to that of the highest chief, and his commands were implicitly obeyed. Crafty chiefs sometimes made use of such deranged beings for the purpose of exciting the people to war, or of inducing them to approve of measures which would otherwise have been unpopular.

There were individuals who professed to be able to make rain. There were also persons who were skilful in the use of herbs as remedies for diseases, and who were well acquainted with different kinds of poison. It often happened that the three offices of witchfinder, rainmaker, and herbalist were combined in the same person, but this was not always the case, and the occupations were distinct. When practising, these individuals attired themselves fantastically, being painted with various colours, and having the tails of wild animals suspended around them.

Charms were largely depended upon to preserve the wearers against accident or to produce good luck. They were merely bits of wood or bone, which were hung about the neck, and were regarded just as lucky pennies and fortunate days are by some silly Europeans. But the belief was firm in charms and medicines which gave to an assagai the property of hitting the mark, to an individual the property of winning favour, and such like. The issue of warlike operations was divined by revolting cruelties practised on animals. The tribes of the interior were more superstitious than those of the coast, as they were guided in half their actions by the position in which some pieces of bone of the character of dice fell when they were cast on the ground.

Some events, which to us appear natural, were regarded

by them very differently. A girl, for instance, would fancy that the spirit of a stream was calling her away from her companion, would plunge into the water, and be in danger of drowning. An alarm would be raised, when the people who were attracted by the noise, instead of making an effort to save her, would rush away frantically in search of cattle, which they would drive hastily into the river, hoping that the spirit would be satisfied with an ox and release the girl. Cases similar to this still occur frequently, even among those who have been in contact with civilisation for many years. A man, before crossing a river, would pick up a stone and throw it upon a heap to propitiate the spirit of the stream.

The Bantu knew of no other periods in reckoning time than the day and the lunar month, and could describe events only as happening before or after some remarkable occurrence, such as the death of a chief, a season of famine, or an unusually heavy flood. The rising of the Pleiades shortly after sunset was regarded as indicating the planting season. To this constellation, as well as to several of the prominent stars and planets, they gave expressive names. They formed no theories concerning the nature of the heavenly bodies and their motions, and were not given to thinking of such things. In later times, if questioned by a European, they might venture to remark that the sky was smoke which had risen from fires, but in such cases it would be evident that the effort to find a solution to a query of this kind was new to them.

They had no knowledge of letters or of any signs by which ideas could be expressed. There were old men

that citly such cople sures

le to silful who ison. nder, same occuindiinted ani-

e the luck. were ucky eans. hich k, to such l by es of the the the

rded

who professed to be acquainted with the deeds of the past, and who imparted their knowledge to the young, but their accounts of distant times seldom corresponded in details. They touched very lightly upon defeats sustained by their own tribe, but dilated upon all its victories. Thus their narratives often conveyed incorrect impressions, and little was beyond question except the genealogies of the great chiefs, which were carefully preserved for ten or twelve generations.

Their folklore was neither of a moral character, nor did it convey any useful lessons. The actors in it were animals which spoke as human beings, persons who were bewitched and compelled to appear as beasts, individuals with magical powers, fantastic creatures, imps, cannibals, young chiefs, girls, etc., etc. There was nothing that partook of the nature of true poetry or that led to elevation of thought in any of these stories. To European minds there is very little that is even amusing in them, but they gave a large amount of pleasure to those among whom they passed current. Many of the proverbs in common use, on the contrary, conveyed excellent lessons of prudence and wisdom.

When about fifteen or sixteen years of age boys were circumcised. The rite was purely civil. By it a youth was enabled to emerge from the society of women and children, and was admitted to the privileges of manhood. Its performance was attended with many ceremonies, some of a harmless, others to European ideas of a criminal nature. At a certain period in every year, unless it was a time of calamity or the chief had a son not yet ready, all the youths of a clan who were old enough were circumcised. Thereafter for a couple

56

of months or longer they lived by themselves, and were distinguished by wearing a peculiar head-dress and a girdle of long grass about the loins, besides having their bodies covered with white clay. During this period they had license to steal freely from their relatives, provided they could do so without being caught in the act. After returning to their homes, they were brought before the old men of the tribe, who lectured them upon the duties and responsibilities which they had taken upon themselves. Presents of cattle and weapons were afterwards made by their friends to give them a start in life, and they could then indulge in immorality without let or hindrance from their elders.

In case a scion of the ruling house was growing up, the performance of the rite of circumcision was generally allowed to stand over for a year or two, so that he might have a large number of companions. These were all supposed to be bound to him by a very strong tie. In after, years they were to be his councillors and attendants, and in case of danger were to form his bodyguard. In modern times no instance has been known of any one who was circumcised at the same time as a chief afterwards proving unfaithful to him, but numerous instances have come under the notice of Europeans where such persons have sacrificed their lives for him.

With some—if not all—of the interior tribes at the time of circumcision the youths were formed into guilds with passwords. The members of these guilds were bound never to give evidence against each other. The rites of initiation were kept as secret as possible, but certain horrible customs connected with them

of the coripon ipon eyed stion were nor

were who asts, ires, here etry hese at is bunt ent. ary, vere uth and

anereeas ery had ere

ple

were known. One of these was the infusion of courage, intelligence, and other qualities. Whenever an enemy who had acted bravely was killed, his liver, which was considered the seat of intelligence, the skin of his forehead, which was considered the seat of perseverance, and other members, each of which was supposed to be the seat of some desirable quality, were cut from his body and baked to cinders. The askes were preserved in the horn of a bull, and during the circumcision ceremonies were mixed with other ingratients into a kind of paste and administered by the trabal prices to the youths, the idea being that the qualities which they represented were communicated to those who swallowed them. This custom, together with that of using other parts of the remains of their enemies for bewitching purposes, led them to mutilate the bodies of all who fell into their hands in war, a · practice which infuriated those whose friends were thus treated, and often provoked retaliation of a terrible kind.

Females who arrived at the age of puberty were introduced into the state of womanhood by peculiar ceremonies, which tended to extinguish virtuous feelings within them. Originally, however, among the coast tribes the very worst of the observances on these occasions was a test of discipline. The object of the education of the males was to make them capable of self-restraint. They were required to control themselves so that no trace of their emotions should appear on their faces, they were not to wince when undergoing the most severe punishment. In olden times a further test was applied, which has now degenerated into the

most abominable licentiousness. It will be sufficient to say that the young women who attended the revels on these occasions were allowed to select temporary companions of the other sex, and if they declined to do so, the chief distributed them at his pleasure. As the first edition of this chapter was being prepared, a chief, who was regarded as being more advanced towards civilisation than most of his people, came into legal collision with the European authorities for distributing a large number of girls in this manner in a district within the Cape Colony.

But degrading as this rite was emong the coast tribes, among some of those of the interior it was even more vile. All that the most degraved imagination could devise to rouse the lowest passions of the young females was practised. A description is impossible.

The Bantu were polygamists, and women occupied a lower position than men in their society. Marriage was an arrangement, without any religious ceremony, by which in return for a girl cattle were transferred to her relatives by the husband or his friends. It did not make of a woman a slave who could be sold from hand to hand, nor did it give her husband power to maim her. In its best aspect this method of marriage was a protection to a woman against ill usage. If her husband maimed her, or treated her with undue severity, she could return to her father or guardian, who was allowed in such cases to retain both the woman and the cattle. In its worst aspect it permitted a parent or guardian to give a girl in marriage to the man who offered most for her, without the slightest reference to her inclina-

n of never l, his gence, d the which iality, The uring other ed by it the icated gether their itilate var, a were of a were culiar

feel-

g the

these

of the

ble of

them-

ppear

going

arther

o the

tions. A woman was a drudge, upon whom the cultivation of the ground and other severe labour fell, she could inherit nothing, and she was liable to castigation from her husband, without protection from the law. Wealth was estimated by the number of wives and cattle that a man possessed, and the one was always made use of to increase the other. The husband was head or lord of the establishment, and the wives were required to provide all the food except meat and milk. Each had a hut of her own, which she and her children occupied, and the husband used his caprice as to which of them he associated with at any time.

Yet the women were quite as cheerful as the men, and knew as well as Europeans how to make their influence felt. In times of peace, after working in her garden a great part of the day, towards evening a woman collected a bundle of sticks, and with it on her head and a child on her back, trudged homeward. Having made a fire, she then proceeded to grind some soaked millet upon a quern, humming a monotonous tune as she worked the stone. When sufficient was ground, it was made into a roll, and placed in the hot ashes to bake. Meantime curdled milk was drawn by the head of the household from the skin bags in which it was kept, and the bags were refilled with milk just taken from the cows. The men made a hearty meal of the milk and the bread, with sometimes the flesh of game and different vegetable products, and after they had finished the women and children partook of what was left. Then the men gathered round the fire and chatted together, and the young

people sat and listened to the stories told by some old woman till the time for sleep arrived. Different games were also played occasionally, but as the only artificial light was that of burning wood, they were usually carried on in the daytime.

Chastity in married life was exceedingly rare among the coast tribes. By custom every wife of a polygamist had a lover, and no woman sank in the esteem of her companions on this becoming publicly known. The law allowed the husband a fine from the male offender, and permitted him to chastise the woman, provided he did not maim her; but in the opinion of the females the offence was venial and was not attended with disgrace. Favoured guests had female companions-who were, however, generally widowsallotted to them. Still, chastity had a value in the estimation of the men, as was proved by the care with which the harems of a few of the most powerful chiefs were guarded. It might be thought that the framework of society would fall to pieces if domestic life were more immoral than this, but in point of fact a kraal on the coast was a scene of purity when compared with one in some parts of the interior.

There it was a common occurrence for a chief to secure the services and adherence of a young man by the loan of one of his inferior wives either temporarily or permanently. In either case the children belonged to the chief, who was regarded by the law as their father. Another revolting custom among them was that of polyandrous marriages. A man who had not the requisite number of cattle to procure a wife, and whose father was too poor to help him, obtained

the fell, e to from er of was band wives and l her price any men,

their n her ng a n her ward. some bnous was e hot rawn gs in milk earty the sthe and dren hered oung

assistance from a wealthy individual on condition of having joint marital rights.

In some of the tribes women used for many purposes different words from those used by every one around them. This arose from a custom which prohibited females from pronouncing the names of any of their husband's male relatives in the ascending line, or any words whatever in which the principal syllables of such names occurred. The violation of this custom was considered as showing a want of proper respect for connections by marriage. Women avoided meeting their husband's male relatives in the ascending line, whenever it was possible to do so, and never sat down in their presence.

The Bantu were agriculturists. A species of millet, now called by the European colonists kaffir-corn, was the grain exclusively grown. They raised large quantities of this, which they used either boiled or bruised into a paste from which bread was made. They were acquainted with the art of brewing, and in good seasons turned much of their millet into beer. Among the coast tribes a supply of grain sufficient to last until the next season was preserved from the attacks of weevil by burying it in air-tight pits excavated beneath the cattle-folds. When kept for a long time in these granaries, the grain lost the power of germinating, and acquired a rank taste and smell, but it was in that condition none the less agreeable to the Bantu palate. The interior tribes preserved their grain either in earthenware crocks or in enormous baskets, which were perfectly watertight, and which could be exposed to the air without damage to their contents. Pumpkins,

a species of gourd, a cane containing saccharine matter in large quantities, and a sort of ground nut were the other products of their gardens.

As food they had also milk and occasionally flesh. Milk was kept in skin bags, where it fermented and acquired a sharp acid taste. As it was drawn off, new milk was added, for it was only in the fermented state that it was used. The art of making butter and cheese was unknown. Two meals were eaten every day: a slight breakfast in the morning, and a substantial repast at sunset. Anyone passing by at that time, friend or stranger, provided only that he was not inferior in rank, sat down without invitation or ceremony, and shared in the meal. So great was the hospitality of the people to equals and superiors that food could almost have been termed common property. Boys before being circumcised were permitted to eat any kind of meat, even wild cats and other carnivora, but after that ceremony was performed the flesh of all unclean animals was rejected. In the south-east they did not use fish as food, though with some of the tribes elsewhere it was an ordinary article of diet.

The Bantu had an admirable system of land tenure. The chief apportioned to each head of a family sufficient ground for a garden according to his needs, and it remained in that individual's possession as long as it was cultivated. He could even remove for years, with the consent of the chief, and resume occupation upon his return. He could not lend, much less alienate it. But if he ceased to make use of it, or went away for a long time without the chief's permission, he lost his right. Under the same conditions he had possession of

n of

ooses ound oited their any such was st for seting line, down

nillet, ı, was uantiruised were easons g the til the weevil h the these g, and that balate. er in were sed to pkins,

the ground upon which his huts stood, and of a yard about them. All other ground was common pasture, but the chief had power to direct that portions of it should be used in particular seasons only. No taxes of any kind were paid for land, air, or water.

Kraals were usually built in situations commanding an extensive view of the surrounding country, and always on ground with good natural drainage. The brow of a hill, with a clear flowing stream at its base and fertile garden ground beyond, was the site most favoured. Sanitary arrangements, even of the simplest kind, were unknown and uncared for, as the sense of smell was much duller with these people than with Europeans, and an impure atmosphere did not affect their health. Their superstition too required them to remove their residences whenever a man of importance died, so that kraals seldom remained many years on the same site.

The huts of the tribes along the coast were shaped like beehives, and were formed of strong frames, thatched with reeds or grass. They were proof against rain or wind. The largest were about twenty-five feet in diameter, and seven or eight feet in height at the centre. They were entered by a low, narrow aperture, which was the only opening in the structure. A hard and smooth floor was made of antheaps, moistened with water and then kneaded with a round stone. When this had set, it was painted with a mixture of cowdung and water, which was the material used ever afterwards for keeping it in good order. In the centre of the floor a fireplace was made, by raising a band an inch or two in height and three or four feet in diameter, and slightly

hollowing the enclosed space. Many women bestowed a great deal of attention upon their fire-circles, often enclosing them with three bands, a large one in the centre and a smaller one on each side of it, differently coloured, and resembling a coil of large rope lying between concentric coils of less thickness. Against the wall of the hut were ranged various utensils in common use, the space around the fire-circle being reserved for sleeping on. Here in the evening mats were spread, upon which the inmates lay down to rest, each one's feet being towards the centre. Above their heads the roof was glossy with soot, and vermin swarmed on every side. It was only in cold or stormy weather that huts were occupied during the day, for the people spent the greater portion of their waking hours in the open air.

The habitations of the people of the interior were much better than those of the people of the coast. With them the hut had perpendicular walls, and consisted of a central circular room, with three or four small apartments outside, each being a segment of a circle. It was surrounded with an enclosed courtyard, but was destitute of chimney or window. On the coast no effort was made to secure privacy.

Horned cattle constituted the principal wealth of the Bantu, and formed a convenient medium of exchange throughout the country. Great care was taken of them, and much skill was exhibited in their training. They were taught to obey signals, as, for instance, to run home upon a certain call or whistle being given. Every man of note had his racing oxen, and prided himself upon their good qualities as much as an English

K

yard ture, of it es of

ding and The base most plest se of with affect am to tance n the

aped ames, ainst feet t the ture, hard with Vhen dung vards floor two chtly

squire did upon his blood horses. Ox racing was connected with all kinds of festivities. The care of cattle was considered the most honourable employment, and fell entirely to the men. They milked the cows, took charge of the dairy, and would not permit a woman so much as to touch a milksack. The other domestic animals were goats, large tailed sheep in the north, dogs, and barnyard poultry.

The descent of property was regulated in the same manner as the succession to the chieftainship. But the distribution of wealth was more equal than in any European society, for each married man had a plot of garden ground, and younger brothers had a recognised elaim upon the heirs of their father for assistance in setting them up in life.

The Bantu of the south-eastern coast belt were warlike in disposition and brave in the field. Their weapons of offence were wooden clubs with heavy heads and assagais or javelins, and they carried shields made of ox-hide, which varied in size and pattern among the tribes. The assagai was a slender wooden shaft or rod, with a long, thin, iron head, having both edges sharp, attached to it. Poising this first in his uplifted hand, and imparting to it a quivering motion, the warrior hurled it forth with great force and accuracy of aim. The club was used at close quarters, and could also be thrown to a considerable distance. Boys were trained from an early age to the use of both these weapons.

The dress of these people was composed of skins of animals formed into a square mantle the size of a large blanket, which they wrapped about their persons. The skin of the leopard was reserved for

chiefs and their principal councillors, but any other could be used by common people. Married women wore a leather petticoat at all times. In warm weather men and little children usually went quite naked. They were fond of decorating their persons with ornaments, such as necklaces of shells and teeth of animals, arm-rings of copper and ivory, head plumes, etc. They rubbed themselves from head to foot with fat and red clay, which made them look like polished bronze. Their clothing was greased and coloured in the same manner.

Their manufactures were not of a very high order. Foremost among them must be reckoned metallic wares, which included implements of war and husbandry and ornaments for the person. In many parts of the country iron ore was abundant, and this they smelted in a simple manner. Forming a furnace of clay or a boulder with a hollow surface, out of which a groove was made to allow the liquid metal to escape, and into which a hole was pierced for the purpose of introducing a current of air, they piled up a heap of charcoal and virgin ore, which they afterwards covered in such a way as to prevent the escape of heat. The bellows by which air was introduced were made of skins, the monthpiece being the horn of a large antelope. The molten iron, escaping from the crude yet effective furnace, ran into clay moulds prepared to receive it, which were as nearly as possible of the same dimensions as the implements they wished to make. These were never of great size, the largest being the picks or heavy hoes required for gardening.

The smith, using a boulder for an anvil and a

ontle .nd ook so stic rth,

ame the any ot of nised ce in

war-Their leads made g the rod, harp, hand, hrrior aim. so be ained s. skins ze of their l for

hummer of stone, next proceeded to shape the lump of metal into an assagai head, an axe, a mek, or whatever was wanted. The occupation of the worker in iron was hereditary in certain families, and was carried on with a good deal of mystery, the common belief being that it was necessary to employ charms unknown to those not initiated. But the arts of the founder and the blacksmith had not advanced beyond the elementary stage. Instead of an opening for inserting a handle in the hoe, it terminated in a spike which was driven into a hole burnt through the knob of a heavy shaft of wood. The assagai was everywhere in use, and in addition the interior tribes made crescent-shaped battle-axes, which were fastened to handles in the same manner as the hoes. On these implements of war they bestowed all their skill, and really produced neatly finished articles. They worked the metal cold, and were unable to weld two pieces together.

In the manufacture of wooden articles, such as spoons, bowls, fighting-sticks, head-rests, etc., they were tolerably expert. Each article was made of a single block of wood, requiring much time and patience to complete 1^t, and upon a was frequently carved some simple pattern.

Skins for clothing were prepared by rubbing them for a length of time with grease, by which means they were made nearly as soft and pliable as cloth. The interior tribes excelled in the art of dressing skins, and were able to make beautiful fur robes, which they stitched with sinews by the help of an awl.

In their department the women were equally skilful. Earthenware vessels containing from half a pint to fifty gallons were constructed by them, some of which were almost as perfect in form as if they had been turned on a wheel. Though they were frequently not more than an eighth of an inch in thickness, they were so finely tempered that the most intense heat did not damage them. These vessels were used for beer-pots, grain-jars, and cooking utensils.

Baskets for holding corn, rush mats, and grass bags were made by the women. The bags were so carefully and strongly woven that they were used to hold water or any other liquid.

Of the use of stone for building purposes, the coast tribes knew nothing, and the interior tribes very little. None of them ever dressed a block, but the cattle-folds, which along the coast were constructed of branches of trees, in parts of the interior were made of round stones roughly laid together to form a wall. The quern, or handmill for grinding corn, which was in common use, consisted of untrimmed stones, one flat or hollow and the other round or oval.

When not engaged in the trifling industries that have been mentioned, the men were habitual idlers. A great portion of their time was passed in visiting and gossip, of which they were exceedingly fond. They spent days together engaged in small test, and were perfect masters of that kind of argun.eat which consists in parrying a question by putting another. Though not pilferers, they were inveterate cattle thieves. According to their ideas, cattle stealing

, or rker was mon irins the ond for pike knob here nade d to hese and rked ieces 1 as

unp

were ingle :e to some

them teans doth. ssing obes, f an

except from people of their own clan was not so much a crime as a civil offence, and no disgrace was attached to it, though if it was proved against a man the law compelled him to make ample restitution. But anyone detected in the act of lifting cattle might be killed with impunity by the owner, and a chief could punish with death any of his subjects whose conduct as a robber from other clans had a tendency to involve his own people in war.

The interior tribes were the more advanced in skill in such handicrafts as were common to them all. Their government also was less despotie, for matters of public importance were commonly submitted to a general assembly of the leading men. The males aided the females in agriculture, though the hardest and most constant labour was by them also left to the women. But with these exceptions, all comparisons between the tribes must be favourable to those of the coast. The Bantu of the interior were smaller in stature and less handsome in appearance than the splendidly formed men who lived on the terraces facing the sea. In all that is comprised in the word manliness they were vastly lower.

Truth is not a virtue of barbarian life. In general if a man could extricate himself from a difficulty, escape punishment, or gain any other advantage by telling a falsehood, and did not do so, he was regarded as a fool. Many of the chiefs of the coast tribes, however, prided themselves on adhering faithfully to their promises; but the word of an interior chief was seldom worth anything.

The deceptive power of all these people was great.

But there was one member which the coast native could not entirely control, and while with a countenance otherwise devoid of expression he related the grossest falsehood or the most tragic event, his lively eye often betrayed the passions he was feeling. When falsehood was brought home to him unanswerably, he cast his glances to the ground or around him, but did not meet the eye of the man he had been attempting to deceive. The native of the interior, on the contrary, had no conception whatever of shame attached to falsehood, and his comparatively listless eye was seldom allowed to betray him.

The native of the coast was brave in the field: his inland kinsman was in general an arrant coward. The one was modest when speaking of his exploits, the other was an intolerable boaster. The difference between them in this respect was very great, and was shown in many ways, but a single illustration from an occurrence of the present generation will give an idea of it. Faku, son of Gungushe, chief of the Pondos, by no means the best specimen of a coast native, once wished to show his regard for a white man who was residing with him. He collected a large herd of cattle, which he presented with this expression: "You have no food to eat, and we desire to show our good will towards you, take this basket of corn from the children of Gungushe." An inland chief about the same time presented a half-starved old goat to his guest, with the expression "Behold an ox!"

There was a very important difference in their marriage customs. A man of the coast tribes would

was nan ion. ight hief lose nev skill all. ters o a ales dest t to sons the in in the cing nlieral ilty, by ded bes,

ully

hief

eat.

SO

not marry a girl whose relationship by blood to himself could be traced, no matter how distantly connected they might be. So scrupulous was he in this respect that he would not even marry a girl who belonged to another tribe, if she had the same family name as himself, though the relationship could not be traced. He regarded himself as the protector of those females whom we would term his cousins and second cousins. but for whom he had only the same name as for the daughters of his own parents, the endearing name of sister. In his opinion union with one of them would have been incestuous, something horrible, something unutterably disgraceful, The native of the interior almost as a rule married the daughter of his father's brother, in order, as he said, to keep property from being lost to his family. This custom more than anything else created a disgust and contempt for them by the people of the coast, who termed such intermarriages the union of dogs, and attributed to them the insanity and idiocy which were prevalent among the inland tribes.

Among the coast tribes the institution of slavery did not exist, but there could be no more heartless slaveowners in the world than some of the people of the interior. Their bondsmen were the descendants of those who had been scattered by war, and who had lost everything but life. Of all human beings probably they were the most miserable.

This was the condition of the Bantu at the beginning of the sixteenth century, when Europeans became acquainted with a section of the race, and it is the condition of the great majority of them to-day, except

f

d

t

0

-

e

S

3, e

f

d

g

r

n '-

y

y

d

đ.

e

t

V

30

3

where their customs have been modified by the authority of white people. The opinion of those who have most to do with them now-four hundred years after their first contact with Caucasian civilisation-is that an occasional individual is capable of rising to a high standard, but that the great mass shows little aptitude for European culture. In mission schools children of early age are found to keep pace with those of white parents. In some respects, indeed, they are the higher of the two. Deprived of all extraneous aid, a Bantu child is able to devise means for supporting life at a much earlier age than a European child. But while the European youth is still developing his powers, the Bantu youth in most instances is found unable to make further progress. His intellect has become sluggish, and he exhibits a decided repugnance, if not an incapacity, to learn anything more. The growth of his mind, which at first promised so much, has ceased just at that stage when the mind of the European begins to display the greatest vigour.

Numerous individuals, however, have emerged from the mass, and have shown abilities of no mean order. A score of ministers of religion might now be named equal to the average European in the kind of intellect required in their calling. Masters of primary schools, clerks, and interpreters, fairly well qualified for their duties, are by no means rare. One individual of this race has translated Bunyan's *Pilgrim's Progress* into the dialect of the Xosa tribe, and the translation is as faithful and expressive as any that have been made in the languages of Europe. Plaintive tunes, such as the converts at mission stations love to sing, have been

4 THE PORTUGUESE IN SOUTH AFRICA.

composed by another for a considerable number of hymns and songs in the same dialect. Still another edits a newspaper, and shows that he has an intelligent grasp of political questions.

As mechanics they do not succeed so well, though an individual here and there shows an aptitude for working with iron. No one among them has invented or improved a useful implement since white men first became acquainted with them. And the strong desire of much the greater number is to live as closely like their ancestors as the altered circumstances of the country will permit, to make use of a few of the white man's simplest conveniences and of his protection against their enemies, but to avoid his habits and shut out his ideas. Compared with Europeans, their adults are commonly children in imagination and in simplicity of belief, though not unfrequently one may have the mental faculties of a full-grown man.


CHAPTER III.

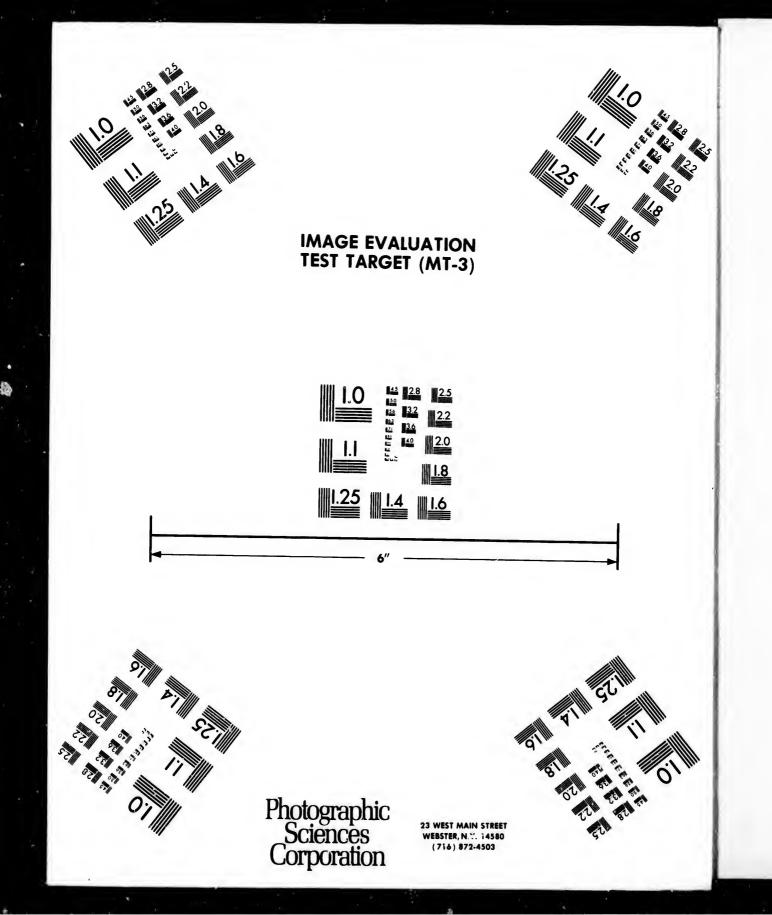
of er nt


an kor st re ke he te

ut

ty he ASIATIC SETTLEMENTS AND PORTUGUESE CONQUESTS IN SOUTH AFRICA.







CHAPTER III.—Contents.

Relics of the occupation of part of South Africa in ancient times by a race of gold miners-Occupation by Arabs of the East African coast as far down as Sofala-Exploration of the western coast of Africa by the Portuguese-Discovery of the Cape of Good Hope by Bartholomeu Dias-Information upon the trade route between India and East Africa obtained by a Portuguese traveller-First voyage of Vasco da Gama from Portugal to India-Voyage of Cabral-Discovery of the island of St Helena-Second voyage of Vasco da Gama-Discovery of Delagoa Bav-Submission of the ruler of Kilwa to the Portuguese -Causes of the superiority of the Portuguese over the Arabs-Discovery of Table Bay-Naming of Table Mountain-Famous cruise of Ruy Lourenço Ravasco-First shipwreck on the South African coast -Occupation of Kilwa by the Portuguese-Sack of Mombasa-Occupation of Sofala by the Portuguese-Revolt of the Arabs at Kilwa-Destruction of Kilwa-Occurrences at Sofala-Establishment of a refreshment station at Mozambique-Sack of Oja and Brava-Appearance of a strong Egyptian fleet in the Arabian sea-Defeat of a Portuguese squadron and death of the commander Lourenço d'Almeida -- Destruction of the Egyptian fleet by the viceroy Francisco d'Almeida-Selection of Goa as the capital of Portuguese India-Monopoly of the eastern trade by the Portuguese-Slaughter of Francisco d'Almeida and sixty-four other Portuguese by Hottentots in Table Valley-Portuguese names of places on the South African coast.

CHAPTER III.

ASIATIC SETTLEMENTS AND PORTUGUESE CONQUESTS

y a

ast by

ieu ast

da

the ery

ese

lis-

of ast

at

ent

fa

iço

oy

ese ter

ots

an

IN SOUTH AFRICA.

At some unknown period in the past people more civilised than the Bantu, but still very far from reaching the level of modern Europeans, made their appearance on the central tableland of Africa south of the They were almost certainly Asiatics, and Zambesi. they must have come down in vessels to some part of the coast, and then gone inland, for no traces of them have been found in the north. They constructed buildings of dressed stone without cement or mortar, some of considerable size, the ruins of which remain to the present day, and they were gold miners on a very extensive scale. They carved rude figures of birds and other animals in a soapstone which when quarried was almost as soft as moistened clay, but which hardened upon exposure to the air. Their abandoned minesoften of considerable size-are found throughout a vast extent of territory, so that they must not only have been numerous, but must have occupied the country a very long time. Their civilisation was not of a high order, however, as their buildings, though circular in form, were not perfectly round, nor were any of the walls absolutely perpendicular. They knew how to cut

stone, to sink deep pits, to run underground galleries and remove gold-bearing quartz, but they were not sufficiently refined to appreciate mathematical correctness of form.

In all probability these people mixed their blood with that of the African natives, and lost their separate existence in course of time by the amalgamation becoming complete. Written records and tradition alike are silent concerning them.

About the middle of the eighth century of our era an Arab tribe that had been defeated in a civil war fled southward and settled on the coast below the gulf of Aden. Their race was at that time in its highest vigour, and the fugitives, whose leader claimed to be a direct descendant of Mohamed, were full of energy and enterprise. They opened up a trade with all the countries bordering on the Arabian sea and Persian gulf, and within a couple of centuries extended their settlements down the African coast as far as Sofala. Each of these settlements was governed by a sheikh or chief of its own, but on the mainland the native tribes were not as a rule interfered with. The strangers appeared as traders, and only needed sufficient ground to live upon, which the Bantu made no objection to their taking. Thereafter each party was subject to its own rulers and its own laws, just as two native clans would be whose kraals were intermingled. On the islands, however, the Arabs became supreme.

They built mosques and stone houses with flat roofs, planted groves of palm trees, and made large and beautiful gardens. They introduced the cultivation of rice and various kinds of fruit unknown before in

Africa. Because the Bantu did not profess the Mohamedan faith, they termed those people Kaffirs, that is Infidels, an epithet which was adopted in later years by Europeans, and is still in use.

Soon after their settlement on the African coast they began to deteriorate in blood, through taking native women into their harems, and, although they were constantly receiving accessions of strength from the lands bordering on the Red sea, as time went on their decline became ever more rapid. At the commencement of the sixteenth century many of those who called themselves Arabs were undistinguishable in colour and in features from the ordinary Bantu, and a pure Asiatic who was not a recent immigrant was rarely met with except in the islands. The majority were of every shade between black and light brown. It followed, too, that while those in whom the Asiatic blood was predominant were strict Mohamedans, the others were almost indifferent in matters concerning religion.

They still lived, however, chiefly from commerce. Taking advantage of the monsoons, they sailed to and fro between Africa and India in their clumsy vessels, and visited all the ports on the northern coast. Their trade indeed was small compared with that which passed from India either up the Persian gulf and thence by caravans to the shore of the Mediterranean, or up the Red sea and then overland to Cairo, where the produce of the East was obtained by the Venetians to be distributed throughout Europe; but it was regularly carried on, and was not subject to much fluctuation. There was thus a well-established route across the Arabian sea before a European ship was seen in its waters.

ies 10t ct-

od ate m-

ıre

an

led

of est and the an eir la. or pes ers nd to its

ns

he

fs,

nd

of

in

In the early years of the fifteenth century the Christian nations were little acquainted with distant countries, America and Australia were entirely unknown, Eastern Asia was very imperfectly laid down on the maps, and the greater part of Africa had never been explored. This continent might have terminated north of the equator, for anything that the most learned men in Europe knew to the contrary. The Portuguese were at this time the most adventurous seamen of the world, and they were the first to attempt to discover an ocean highway round Africa to the East. Under direction of a justly celebrated prince of their royal family, Henrique by name-known to us as Henry the Navigator-fleets were fitted out which gradually crept down the western coast until the shores of Senegambia were reached. In 1434 Cape Bojador was passed for the first time, in 1441 Cape Blanco was seen by Europeans, and in 1445 Cape Verde was rounded by Diniz Dias.

Then, until after the death of Prince Henrique—13th of November 1460—discovery practically ceased. The lucrative slave trade occupied the minds of the sea captains, and ships freighted with negroes taken captive in raids, or purchased from conquering chiefs, frequently entered the harbours of Portugal. The commerce in human flesh was regarded as highly meritorious, because it brought heathens to a knowledge of Christianity. But never has a mistake or a crime led to more disastrous results, for to the introduction of negroes as labourers in the southern provinces of Portugal the decline of the kingdom in power and importance is mainly due.

The exploring expeditions which Prince Henrique never ceased to encourage, but which the greed of those

ıris-

un-

wn,

the

een

orth

nen

vere

rld,

ean

a of

que

eets

ern

In

441

ape

3th

The

sea

ive

tly

in

use

Bat

ous

in

he

ue

bse

81

who were in his service had turned into slave hunting voyages, were resumed after his death. In 1461 the coast of the present republic of Liberia was reached, and in 1471 the equator was crossed. King João II, who ascended the throne in 1481, was as resolute as his grand-uncle the Navigator in endeavouring to discover an ocean road to India. In 1484 he sent out a fleet under Diogo Cam, which reached the mouth of the Congo, and in the following year the same officer made a greater advance than any previous explorer could boast of, for he pushed on southward as far as Cape Cross, where the marble pillar which he set up to mark the extent of his voyage remained standing more than four hundred years.

In August 1486 two vessels of fifty tons each and a storeship still smaller, fitted out by the king's order, sailed from Portugal towards the south. The chief in authority was named Bartholomeu Dias, João Infante was captain of the second vessel, and Pedro Dias, a brother of the commander, was captain of the storeship. The last, which was unfit for a long voyage, was left with nine men to take care of her at a place on the western coast not far from the equator. The other two kept on their course, and passed the farthest point reached by Diogo Cam. Sailing along a barren shore covered the greater part of the time with a thick haze, Dias came to an inlet or small gulf with a group of islets at its entrance. There he cast anchor, and for the first time Christian men trod the soil of Africa south of the tropic.

The inlet was the one known ever since as Angra Pequena or Little Bay. A more desolate country than

 \mathbf{F}

that on which the weary seamen landed could hardly be, and there was no sign of human life as far as they wandered. Refreshment there was none, except the eggs and flesh of sea-fowl that made their nests on the islets. It was no place in which to tarry long. Before he left, Dias set up a marble cross some six or seven feet in height, as a token that he had taken possession of the country for his king. For more than three hundred years that cross stood there above the dreary waste, just as the brave Portuguese explorer planted it. The place where it stood so long is called Pedestal Point.

From Angra Pequena Dias tried to keep the land in sight as he sailed southward, but for the first five days the wind was contrary, which caused him to tack about without making much headway. Owing to this circumstance he named an opening in the coast, Angra das Voltas. There is no gulf in the position indicated, but the latitude given (29° S.) is not to be depended upon, and the expedition may have been far from the point at the mouth of the Orange river called by modern geographers Cape Voltas, in remembrance of that event.

The wind now veered round and the sea became rough, so that Dias stood away from the land under shortened sail, and when after thirteen days the breeze moderated and he steered eastward, the coast was not to be found. Then he turned to the north and reached a bay which he named Angra dos Vaqueiros, owing to the numerous herds of cattle which he saw grazing on its shores. The position of this bay cannot be fixed with certainty, and it may have been any of the curves in the coast between Cape Agulhas and the Knysna. The natives gazed with astonishment upon the strange

apparition coming over the sea, and then fled inland with their cattle. It was not found possible to have any intercourse with the wild people.

Sailing eastward again, Dias reached an islet upon which he erected another cross, and where he obtained a supply of fresh water. The islet is in Algoa Bay as now termed-the Bahia da Lagoa of the Portuguese after the middle of the sixteenth century,-and still bears in the French form of St Croix the name Ilheo da Santa Cruz, which he gave it. By some of his people, however, it was called Penedo das Fontes-the Rock of the Fountains-because two springs of water were found on it, and by this name it is often mentioned in ancient books. It may serve to show how defective the instrument for determining latitudes was in those days to state that while the position of this islet was placed by Dias in 33³° S., by a later navigator it was stated to be in $32\frac{1}{2}^{\circ}$. Here the seamen protested against going farther. They complained that their supply of food was running short, and the storeship was far behind, so that there was danger of perishing from hunger. They thought they had surely done sufficient in one voyage, for they were fourteen hundred miles beyond the terminus of the preceding expedition, and none had ever taken such tidings to Portugal as they would carry back. Further, from the trending of the coast it was evident there must be some great headland behind them, and therefore they were of opinion it would be better to turn about and look for it.

Dias, after bearing these statements, took the principal officers and seamen on shore, where they joined in the rites of religion, after which he asked their advice

rdly they the the fore even n of dred aste, The t. d in lays bout umdas but pon, oint lern ent. ame hder eeze not hed to to on g vith s in The nge

as to what was the best course to pursue for the service of the king. They replied with one voice, to return home, whereupon he caused them to sign a document to that effect. He then begged of them to continue only two or three days' sail farther, and promised that if they should find nothing within that time to encourage them to proceed on an easterly course, he would put about. The crews consented, but in the time agreed upon they advanced only to the mouth of a river to which the commander gave the name Infante, owing to João Infante, captain of the S. Panteleão, being the first to leap ashore. The river was probably either the Kowie or the Fish, as known to us. Its mouth was stated to be twenty-five leagues from Penedo das Fontes, and to be in latitude $32\frac{2}{3}$ ° S., which would have required a course almost due north from the islet, instead of a little to the northward of east.

But now, notwithstanding their error as to their correct position, there should have been no doubt in any mind that they had reached the end of the southern seaboard, which in a distance of five hundred miles does not vary ninety miles in latitude. The coast before them trended away to the north-east in a bold, clear line, free of the haze that almost always hung over the western shore. And down it, only a short distance from the land, flowed a swift ocean current many degrees warmer than the water on either side, and revealing itself even to a careless eye by its deeper That current could only come from a heated blue. sea in the north, and so they might have known that the eastern side of Africa had surely been reached.

Whether the explorers observed these signs the Portuguese writers who recorded their deeds do not inform us, but from the river Infante the expedition turned back. At Santa Cruz Dias landed again, and bade farewell to the cross which he had set up there with as much sorrow as if he were parting with a son banished for life. In returning, the great headland was discovered, to which the commander gave the name Cabo Tormentoso — the Stormy Cape — afterwards changed by the king to Cabo de Boa Esperança-Cape of Good Hope—owing to the fair prospect which he could now entertain of India being at last reached by this route. After nine months' absence the storeship was rejoined, when only three men were found on board of her, and of these, one died of joy upon seeing his countrymen again. The other six had been murdered by negroes with whom they were trading.

During the remainder of the reign of João no ships were sent out to follow up the discovery of the southern point of the continent, but - court attendant named Pedro de Covilhão was di - ed to proceed overland to India by the way of Egypt, and endeavour to learn something about the countries bordering on the Arabian sea. He was conversant with the Arabic language, and was able to travel over a vast extent of territory with which his countrymen were previously unacquainted. Covilhão visited Calicut, Cannanor, and Goa on the Malabar coast, from Goa he crossed over to Sofala, and touched at Mozambique, Kilwa, Mombasa, and Melinda on the way to Aden. Then, after sending information of his discoveries to Portugal, he proceeded

urn t to only t if age put reed r to ving the the was ites, ired l of heir bubt the lred past old. over

ince

any

and

per

ited

bwn

een

vice

to Abyssinia, and died there many years later.¹ There now remained untraversed little more than a thousand miles between the farthest point of Dias and the most southern point of Covilhão, and it was almost certain that there was an uninterrupted ocean way between the two.

King João died in 1495, and was succeeded by his cousin Manuel, duke of Beja, who possessed a full measure of that fondness for prosecuting maritime discoveries which for three-quarters of a century had distinguished the princes of Portugal.

Soon after the accession of Manuel the subject of making another attempt to reach India by sea was mooted at court, but met with strong opposition. There were those who urged that too much public treasure had already been thrown away in fitting out discovery ships, that no adequate return had yet been made, and that even if a route to India should be opened, it would only bring powerful rivals into the field to dispute or at least to share its possession. Those of the nobles, however, who were anxious to please the king favoured the design, and at length it was resolved to send out another expedition.

For this purpose four vessels, the largest of which was about one hundred and twenty-five tons burden, were made ready, Bartholomeu Dias giving all the assistance which his experience enabled him to afford. Vasco

¹ In an account of Covilhão's journeys written after his death by his confessor, it is stated that he went from Goa to Ormuz and thence to Toro and Cairo, but farther on it is affirmed that he had also been in Sofala. It is not easy to reconcile this route with that given by the early Portuguese historiaus, but all agree that he visited Sofala and transmitted a report to the king before he went to Abyssinia.

ere

ınd

the

ost

/ay

his ull

me

ıad

of

vas

lon. olic

out

een be

the

ion.

ase was

ich

len,

ist-

sco

his

te to

n in the

and

.

da Gama, a man of proved ability, was placed in chief command. Under him in the *S. Gabriel* were Pedro d'Alanquer, who had been with the preceding expedition, and as journalist Diogo Dias, a brother of Bartholomeu; in the *S. Rafael*, Paulo da Gama; in the *Berrio*, Nicolao Coelho; and in the storeship Gonçalo Nunes. The crews comprised one hundred and seventy men, all told. The king showed a very warm interest in the undertaking, and when the preparations for sea were completed, he bade farewell to the principal officers with unusual ceremony and marks of regard.

On the 8th of July 1497, not quite five years after Columbus sailed from Palos to discover a new continent in the west, Vasco da Gama put to sea from the Tagus. In his company was a fleet bound to the coast of Guinea, in which Bartholomeu Dias was a captain. After fifteen days they reached St Jago, where they procured some refreshment. Dias then pursued his course to S. Jorge da Mina, and Da Gama sailed southward until he reached a curve in the African coast about one hundred and twenty English miles north of the Cape of Good Hope, to which he gave the name St Helena Bay. Here he landed to seek water and measure the altitude of the sun at noon, in order to ascertain the latitude. In those days the instrument for measuring vertical angles could not be used at sea, as it required to be mounted on a tripod.

While Da Gama was busy measuring the sun's altitude, two natives were observed, who appeared to be gathering herbs, and as he was desirous of learning something about the country, he caused them to be quietly surrounded, when one was made captive. His

language was unintelligible, and as he was greatly terrified, two boys, one of whom was a negro, were brought from the ships and placed in his company. These offered him food, and shortly succeeded in removing his fear. Da Gama understood from signs which he made that there was a kraal of his people at the foot of a mountain at no great distance. Some trinkets were given to him, and he was then allowed to return to his friends, signs being made that he should bring them to receive like presents.

Next day about forty natives with their families made their appearance. They were well received, and when they left, a soldier named Fernão Veloso accompanied them, with a view of obtaining a better knowledge of the country. The crews of the vessels were then employed in collecting fuel, and in catching crayfish, which were found in great abundance. Some fish were also secured with the hook, and a whale was harpooned, which in its struggles nearly caused the loss of a boat's crew.

Veloso kept with the natives till they reached their first resting place, when, being disgusted with some food which they offered him, and probably concluding that they were cannibals, he suddenly began to retrace his steps. The natives hereupon returned with him, and he, not knowing whether their intentions were friendly or hostile, but fearing the latter, made all possible speed towards the beach, at the same time calling loudly for help.

The Portuguese had gone on board, when Veloso was seen coming hastily over a hill, whereupon some men went ashore to bring him off, Da Gama accompanying

them. Springing from the boat to the relief of their countryman, whom they believed to be in danger, the Europeans attacked the natives, and a skirmish took place in which Da Gama and three others were wounded with assagais.¹ The commander then embarked with his men, and directed the ships' artillery against the savages on shore.

Such was the first intercourse between Europeans and Hottentots.

On the 17th of November 1497 Da Gama set sail from St Helena Bay, and three days later doubled the Cape of Good Hope without difficulty. Turning eastward, he anchored next within a bend of the coast which he named Agoada de S. Braz, the present Mossel There he found a great number of natives Bay. similar in appearance to those he had first seen, but who showed so little symptom of alarm that they crowded on the beach and scrambled for anything that was thrown to them. From these people some sheep were obtained in barter, the trade being carried on by means of signs, but they would not part with any horned cattle. The Portuguese listened with pleasure to the tunes which they played with reeds, and took as much notice as was possible of their manner of At this place the voyagers remained three living. days, and then, having taken on board the fresh meat obtained, they again set sail.

A storm on the 6th of December greatly terrified

atly /ere iny. in gns e at me ved he lies ınd m-)were ing me vas the eir me ng ice m, ere all ne

as

en

ng

¹ This word, now commonly used by all Europeans in South Africa, has been adopted from the Portuguese. Latin *hasta*, Portuguese azagaya, a javelin or dart. Those used by the Hottentots in this encounter were pointed with norm.

the seamen, but did no damage to the ships. Keeping within sight of the shore, the striking contrast between the tree-clad mountains and grassy hills on the eastern side and the sterile wastes on the western side of the continent must have been noticed by all on board. To the beautiful land that they passed by on the 25th Da Gama gave the name Natal, in memory of the day when Christian men first saw it.

On the 6th of January 1498 the fleet reached the mouth of a river to which the name Rio dos Reys, or River of the Kings, was given, the day being the festival of the wise men or kings of the Roman calendar. It is uncertain what river this was, for the early Portuguese maps are very incorrect and the description of it in the narratives of the voyage is vague, but most probably it was the Limpopo. Here the Portuguese landed, and found a friendly people, who brought copper, ivory, and provisions for sale. From the Hottentots previously met they differed greatly in appearance and in speech. One Martim Affonso visited a kraal, and was very well treated by the residents. About two hundred men, dressed in skin mantles, returned with him, and shortly afterwards their chief followed to see the ships and the strangers. During the five days that the expedition remained at this place, nothing occurred to disturb the friendly intercourse between the Portuguese and the Bantu.

Sailing again, Da Gama next put into a river which he named Rio dos Bons Sinaes, or River of the Good Tokens, because he found there clothing of Indian manufacture, vessels with mat sails, and a man who could converse in broken Arabic. Both banks of the

river were thickly peopled, and among the inhabitants were many who appeared to have Arab blood in them. The river is the one now called the Kilimané or Quilimane, which bounds the delta of the Zambesi on the north. The people acted in a friendly manner towards the Portuguese. One of the ships, which was somewhat damaged, was here repaired, but the crews suffered much from sickness, and many cases ended fatally. Da Gama had with him ten men sentenced to death in Portugal, but whose lives had been spared on condition that they could be set ashore anywhere, and when the fleet sailed two of them were left behind to learn something of the country and its people.

On the 1st of March the fleet reached Mozambique, where were found trading vessels and a town of Arabs and blacks governed by an Arab named Zakoeja. At first the Portuguese were well received, and one of them, who could speak Arabic, gathered a great deal of information concerning the Indian trade, of Sofala away to the south, and of the gold that was to be obtained in commerce there. Without any difficulty Da Gama engaged two pilots to take him to Calicut. But when the Arabs became acquainted with the fact that the strangers were Christians and the hereditary enemies of their race, all friendliness disappeared. The pilots, who were on board, made their escape, quarrels arose, some skirmishing took place, and though a nominal peace was made with Zakoeja, a bitter feeling remained. An Arab who wished to go to Mecca, however, went on board, and under his guidance on the 7th of April the fleet sailed.

The next place visited was Mombasa, an important

bing veen tern the ard. 25th day the s, or the dar. arly tion lost lese ghtthe in nso the kin leir ing his erver he an ho

he

town containing some good stone houses. There the crews were refreshed, and peace was maintained, though the strangers were regarded with jealousy. Hostages were offered by Da Gama as assurances of his friendship, and under this pretence two of the convicts were delivered to the authorities of the place.

The day after leaving Mombasa an Arab vessel was captured, out of which some men were taken, who piloted the fleet to Melinda. There everything went on well, vessels with Nestorian Christians on board were found, and an Indian pilot was engaged.

It is not necessary to follow Da Gama to Calicut, nor to relate what transpired at that place. When returning to Portugal he touched at Magadoxo, and as the Arabs there showed themselves hostile, he bombarded the town and destroyed the shipping. At Melinda he was well received, as before. His brother's ship, the S. Rafael, was here condemned as unseaworthy, and was destroyed, her crew being divided between the others. Taking on board an envoy from the ruler of Melinda to the king of Portugal, Da Gama sailed again, and touching at Mozambique and Agoada de S. Braz on the passage, without anything of importance occurring, he reached Lisbon in August 1499. Of the hundred and seventy men who left that port with him, only fifty-five saw their homes again.

The ocean highway to the rich lands of the East had now at last been traversed from end to end, and great was the satisfaction of King Manuel, his courtiers, and his people. It was indeed something to rejoice over, though at this distance of time the exploit of Da Gama does not seem more meritorious than that of Dias.

 \mathbf{the}

ıgh

ges

nd-

ere

vas

7ho

ent

ard

ut,

re-

as

m-

 \mathbf{At}

r's

ıy,

he

of

in,

on

ıg,

ed

ly

ad

at

nd

er,

na

s.

The earlier navigator had uncertainty always before him, yet he traced fully fourteen hundred miles of previously unknown coast, and he doubled the southern cape. From his farthest point to the Kilimané river, Da Gama sailed over twelve hundred miles of unexplored sea, but he could be tolerably certain that there were no impediments in his way, he was going towards a land that was known, and he had more and larger ships. From the Kilimané his voyage was as easy and as free from uncertainty as if he had been in the Mediterranean. But he reached the object sought for so long, and so he became a hero in the eyes of his countrymen. Honours were heaped upon him, and his name was made to occupy a large and proud place in the history of Portugal, while Dias was left almost unnoticed and entirely unrewarded.

Preparations were commenced almost at once for sending out another fleet, and in March of the year 1500 thirteen ships sailed under Pedro Alvares Cabral as captain-general. In one of them was Nicolao Coelho, who had been with Da Gama, and in another was Bartholomeu Dias, who was instructed by the king to make an inspection of Sofala. The sailors and soldiers were twelve hundred in number, and there were no fewer than seventeen ecclesiastics on board, eight of whom were Franciscan monks who were to remain in India and endeavour to make converts to Christianity.

After discovering the coast of Brazil and encountering a great storm in which four ships were lost—one being that of which Bartholomeu Dias was captain,— Cabral doubled the Cape, and did not anchor until he reached Mozambique. Before his arrival there he cap-

tured an Arab vessel from Sofala with a quantity of gold on board, but upon learning that his prize belonged to a near relative of the ruler of Melinda, he released her, in consideration of the friendship shown by that individual to Da Gama.

At Mozambique Cabral was well treated, and there he obtained a pilot who took the fleet to Kilwa, or Quiloa as the Portuguese wrote the word. This town was the oldest Arab settlement on that part of the coast, and was then governed by a man named Ibrahim, whose ancestors had acquired great wealth by trading for gold at Sofala. On this account he was regarded as the first in rank and most powerful of all the potentates for a considerable distance north and south, the sheikh of Mozambique, with others, being among his dependents.

Ibrahim received the Portuguese in friendship, and supplied them with provisions; but when after a time Cabral requested him to adopt the Christian faith and to give up a portion of the gold trade at Sofala, his conduct changed. He collected his forces, fortified his town, and showed such a feeling of hostility that he was regarded thereafter as an enemy. Cabral, however, did not attack him, and left without any blood being shed.

The fleet next touched at Melinda, where the Portuguese were very well received. The Arab chiefs on the coast were frequently at war with each other, and there was a strong feeling of jealousy among them, otherwise the strangers could not have accomplished what they did. The ruler of Melinda at this time was at war with the sheikh of Mombasa, and was anxious

95

to secure the alliance of the Christians against men of his own faith. A declaration of close friendship was made between them, but no actual aid was given by Cabral. Two convicts were set ashore here, with instructions to try to find their way to Prester John a mythical personage who had long been sought for, and large rewards were promised to them if they succeeded. Two Indian pilots were then engaged, and the fleet sailed for Calicut.

When returning from India Cabral touched at Mozambique to refit his ships, and from that place sent one of his captains named Sancho de Toar in a small vessel to execute the task that the king had confided to Bartholomeu Dias. De Toar explored the coast to Sofala, and then kept on his course to Lisbon, where he arrived about the same time as the captain-general.

In 1501 a fleet of four ships, under command of João da Nova, sailed from Portugal to India, but nothing of any importance connected with South Africa occurred in this voyage, except that when returning home Da Nova discovered the island of St Helena.

Vasco da Gama sailed from Portugal on the 30th of January 1502 on his second voyage, with twenty ships. When off Cabo das Correntes one of these, which was commanded by Antonio do Campo, got separated from the others, and in a disabled condition drifted southwestward until she was able to put into a deep and capacious bay. Three large rivers flowing from different directions,—known now as the Maputa, the Espirito Santo, and the Maniça,—discharge their waters in this inlet, and as it was incorrectly understood that the central one of these, or rather the central of the tribu-

y of aged ased that

iere

or own the im, ling l as centhe his

and

ime and his his he ver, ing 'oriefs iefs ier, eni,

hed

vas

bus

taries now called the Tembe, the Umbelosi, and the Matola, which have as their estuary the Espirito Santo, had its source in a great lake far in the interior, the Umbelosi and Espirito Santo were named Rio da Lagoa and the bay was termed Bahia da Lagoa, or Alagoa as the word was often written in the olden times when it had the same meaning that lago (lake) has now. After being treated in a friendly manuer by the natives, Do Campo kidnapped several men and took them away with him. He was detained so long on this part of the coast that by the time he reached Melinda the northeast monsoon was setting in,--it often commences there as early as the middle of September and continues until the middle of April,-so that he could not proceed to India, and was obliged to remain for the season at that friendly port.

When Da Gama reached the latitude of Sofala off the East African coast he sent the greater part of his fleet to Mozambique to refit and to put together a caravel which was brought in pieces from Portugal, and with four of the smallest ships he proceeded himself to visit the port of gold.¹ He was aware, from the descriptions

¹ This is the principal occasion on which I have related anything concerning the early voyages to the East that is not corroborated by Barros. The particulars of the visit of Da Gama to Sofala and the loss of the of his vessels on the bar are drawn from Osorius. Barros merely states that Da Gama with four small vessels went there by order of the king, and that he purchased some gold from the Mohamedan residents. His account is very brief; "Na qual té o parcel de Sofala teve alguns temporaes, que lhe desapparelháram algumas náos; e chegado áquelle parcel na paragem della, mandou a Vicente Sodré seu tio que se fosse a Moçambique com todalas náos grossas, em quanto elle hia dar huma vista a Sofala com quatro navies

of Pedro de Covilhão and Sancho de Toar, of the shoals that extend along this coast for many miles out to sea, and which, on account of the shallowness of the water on them at low tides, make navigation dangerous for any but small vessels. He knew also that the town was situated on the northern bank of a river, not far from its mouth; but beyond that his only information was what had been gathered from Arabs at Mozambique and elsewhere.

He found the entrance to the estuary more than half a league wide, but across it was a shifting bar of sand, and inside were so many shoals that a vessel under sail was always in danger. The land to a great distance was low and swampy, and the banks of the estuary were fringed with belts of mangrove.

Farther in the interior the stream was of no great size, but it was always bringing down material to add to the deposits of sand and mud above the bar. Such was the port of Sofala, famous throughout the eastern world for the gold which passed through it, but a hotbed of fever and dysentery. Its sole redeeming feature was a high rise of tide, often nearly twenty feet at full moon, so that when the wind was fair it was accessible for any vessels then used in the Indian sea.

The Arabs who occupied the town gave the strangers a friendly reception, for they were behind no people in hospitality, provided their rights and their customs were respected. The information that was needed concerning the trade was obtained, and everything went

d the Santo, or, the Lagoa goa as nen it After es, Do away of the norththere inues occeed on at

la off of his ravel with visit tions

ything ted by ad the Barros tre by n the *l té o káram andou n áos uavies*

pequenos, por lho ElRey mandar em seu Regimento. Na qual ida elle Almirante não fez mais que algum resgate de ouro com os Mouros, que estavam no povação."

well, except that when leaving one of the vessels ran aground on the bar and was so much damaged that it became necessary to abandon her.

After a brief stay at Mozambique, Da Gama conthe 12th of July 1502 he tinued his voyage. anchored in the grand narbour between the mainland and the island on which Kilwa was built, and demanded from Ibrahim submission to the crown of Portugal and a hostage of rank as security for good faith, on account of the enmity displayed towards His force was too great to be resisted, so Cabral. the Arab professed to submit, and sent one Mohamed Enkoni on board as a hostage. This man was the second highest in rank in the place, but it was soon discovered that Ibrahim was jealous of him and would have been pleased if the Portuguese had put him to death. He was therefore released when the first instalment of the tribute, which was fixed at a certain sum yearly, was paid. In this manner the Portuguese dominion on the eastern coast of Africa began.

The force which the Christians brought into the Indian sea appears so small as to be altogether inadequate for the destruction of the Arab power; but the men were accustomed to war, their arms were superior to those of their opponents, and they were full of religious zeal, believing that the Almighty was with them in warfare against infidels. Deeds that to us look like piracy and murder were to them heroic and glorious acts. Thus when Da Gama after leaving the African coast met a great ship owned by the sultan of Egypt with pilgrims on board, he regarded it as praiseworthy not only to plunder the vessel, but

to put to death every man on board, over three hundred in number.

The Arabs, too, were divided into little parties always quarrelling with each other, most of them were of mixed blood and without much enterprise, and their ships were not armed for battle. A Portuguese vessel could discharge cannon at them, and was herself perfectly safe if she could keep their boats from boarding her. They left the coast of India richly laden, and with no other instrument than a compass crossed over before the monsoon, offering prizes which the adventurous Portuguese regarded as rewards given by the Most High.

In 1503 three fleets, each of three ships, were sent out, respectively under Francisco d'Albuquerque, Affonso d'Albuquerque, and Antonio de Saldanha. The last named was instructed to cruise for some time off the entrance to the Red sea, and destroy all the Arab commerce that he could before proceeding to India. When near the Cape of Good Hope Saldanha's ship got separated from the other two, and as the commander did not know where he was, he entered a deep bay and cast anchor. Before him rose a great mass of rock, nearly three thousand six hundred feet in height, with its top making a level line more than a mile and a half in length on the sky. This grand mountain was flanked at either end with less lofty peaks, supported by buttresses projecting towards the shore. The recess was a capacious valley, down the centre of which flowed a stream of clear sweet water.

The valley seemed to be without people, but after a while some Hottentots made their appearance, from

ran at it

conhe 2 land and n of good ards l, so med the soon ould n to first tain uese the in-

but

vere

vere

was t to

roic

ving

the

ded

but

whom a cow and two sheep were purchased. The natives were suspicious of the strangers, however, for on another occasion some two hundred of them suddenly attacked a party of Portuguese who had gone on shore, and Saldanha himself received a slight wound. Before this affray the commander, who was in the full vigour of early life and filled with that love of adventure which distinguished his countrymen in those days of their glory, had climbed to the top of the great flat rock, to which he gave the name Table Mountain, the ravine in its face pointing out the place of ascent then, as it does to-day. From its summit he could see the Cape of Good Hope, and so, having found out where he was, he pursued his voyage with the first fair wind. The bay in which he anchored was thenceforth called after him Agoada de Saldanha-the Watering Place of Saldanha-until a century later it received its present name of Table Bay.

The commander was still behind when a ship of his fleet, under the captain Ruy Lourenço Ravasco, an utterly fearless adventurer, reached the latitude of Zanzibar, and in a cruise off that island captured and destroyed a great number of Arab vessels. Ravasco even ventured to attack the coast, and won a battle in which among others the heir to the government of the island was killed. The ruler then begged for peace, and agreed to pay tribute yearly to the king of Portugal. Ravasco next relieved the friendly town of Melinda from a Mombasan army which was besieging it, and afterwards attacked Brava and compelled it to become tributary to Portugal.

While his captain was performing these exploits,

101

Saldanha himself was not idle. He too destroyed a great quantity of Arab shipping, but he made peace with Mombasa without subverting the independence of its ruler. He then proceeded to India.

A fleet of thirteen ships was sent out in 1504 under command of Lopo Soares d'Albergaria. The only event of any importance connecting this fleet with South Africa was that one of the ships, commanded by Pedro de Mendoza, when returning home ran ashore at night some distance west of the Watering Place of S. Braz, and was lost. The wreck was seen the following day by the people of another vessel, but no help could be given, and the crew were left to perish.

In 1505 a fleet of twenty-two ships was sent out under Francisco d'Almeida, who had the title and authority of viceroy of India. D'Almeida anchored before Kilwa, and sent a friendly message to Ibrahim as a vassal of Portugal. But the Arab ruler, who was in arrear with his tribute, declined to meet the viceroy, and the evidences of his hostility were so plain that preparations were made to take possession of the town by force. Upon the Portuguese landing, however, the place was found almost abandoned, for Ibrahim with the most devoted of his people had fled to the mainland, and had taken the greater part of their treasure with them. But slight resistance therefore was made, and the town was occupied with no loss on the part of the invaders. Mohamed Ankoni was appointed governor by D'Almeida, and it was arranged that he should rule his people in his own way, without interference as long as he acted in a friendly and loyal manner and paid the tribute punctually. A fort was built—the

The for enly lore, fore gour ture s of flat , the hen, the here vind. ılled e of sent his his , an e of and asco le in the eace, g of own ging it to

loits,

first occupied by the Portuguese on the East African coast,—and as soon as it was completed D'Almeida sailed, leaving Pedro Ferreira Fogaza with a garrison of one hundred and fifty men and two small vessels of war behind.

The viceroy next appeared before Mombasa, 13th of August 1505. The ruler of that place was summoned to declare himself a vassal of Portugal, but instead of doing so, he prepared for defence, and set the Christians at defiance. Thereupon a strong force was landed, and after a desperate resistance by the Arabs, who contested every inch of ground and hurled weapons upon the invaders from their flat-roofed houses until the last one was stormed, the town was taken. Fifteen hundred of its defenders perished. Mombasa was plundered and given to the flames, but as no force was left to occupy it, the Arabs resumed possession of the ruins as soon as the Christians retired.

Then, after calling at Melinda and greeting its friendly ruler, the viceroy proceeded to India.

Rumours concerning the gold of Sofala were at this time fascinating the minds of men in Portugal. Those rumours greatly exaggerated the quantity of the precious metal actually obtainable, and in them all the difficulties of acquiring it were lost sight of. It was believed that nothing needed to be done except to replace the Arabs with Christian traders, when enormous wealth would flow into the national treasury.

Accordingly a fleet of six ships was fitted out to take possession of Sofala and to establish a fort and factory there. This fleet, in which the first European occupiers of any part of Africa south of the Zambesi

embarked, was under command of Pedro da Nhaya, and sailed from Lisbon on the 18th of May 1505. On the passage out the ships got scattered, and two of them, commanded by Francisco da Nhaya and Manuel Fernandes, reached their destination some time before the others, so they anchored off the port and waited for their companions.

One of the missing ships, of which João de Queiros was master, put into Delagoa Bay in distress. De Queiros with twenty of his officers and men landed on an island to endeavour to obtain some provisions, and as the natives immediately fled, they followed, making signs of peace. But they had not proceeded far when the natives turned and attacked them, and only four or five badly wounded men managed to escape. Thus was avenged the treacherous act of Antonio do Campo three years before. The ship was left without officers capable of directing her, but fortunately one of her consorts put into the bay and supplied that want.

Before reaching Sofala these vessels picked up a boat containing five half-famished men, who had a tale of terrible suffering to tell. They were part of the crew of a ship that had been lost at Cape St Sebastian, and their boat had been built of materials saved from the wreck. As many men as she could contain had then embarked in her in hope of reaching Kilwa, and the others—sixty in number—had at the same time left the scene of the disaster to try to march overland to some port in the north. Of those in the boat all had perished but themselves.

At length the four laggards of Da Nhaya's fleet reached Sofala, and the commander made his final

rican leida rison ssels

h of oned d of ians and ested the one d of and eupy n as

its

this hose prethe was to norto and besi

arrangements. Leaving the two largest ships outside on the 4th of September 1505 with the others he crossed the bar into the inner harbour, and with a strong body of men landed at some distance from the Arab town. This consisted of a large building containing many spacious chambers occupied by the ruler of the place, several small flat-roofed houses, and about a thousand beehive-shaped huts close behind. The sheikh was a venerable-looking Arab, of brown complexion, over seventy years of age, and quite blind. His name was Yusuf.

The people of Sofala had heard of the occurrences at Kilwa and Mombasa, and were divided in opinion as to how they should act. Mengo Musaf, a son-in-law of Yusuf, was at the head of a party that wanted to resist the Christians by force, but another party was filled with fear, and the old chief thought it wiser to rely upon the climate rather than upon arms.

The Portuguese were therefore received in an apparently friendly manner by Yusuf, who was reclining on a couch in a room hung with silk tapestry. Most of the so-called Arabs who clustered round were darkskinned men, naked to the waist, with calico girdles and silk or calico turbans, and were armed with ivoryhandled sabres; but a few of higher rank were lighter in colour, and were better clothed. Da Nhaya spoke to the chief of the advantages to be gained by the establishment of a Portuguese trading station, and by his coming under the protection of the king of Portugal, taking care to draw his attention to the fact that his town had often been pillaged by Bantu clans in the neighbourhood. Yusuf professed to agree with what

ide

he

h a

the

:011-

ıler

out

Гhe

)m-

nd.

at to

of

sist

led

ely

ar-

on

of

·k-

les

v-

er

to b-

is

al,

is

he

at

was said, and gave his consent to the erection of a factory. He stated that he was a friend of Europeans, and as a proof twenty Portuguese whom he had rescued from starvation were brought forward by his order and restored to the society of their countrymen. They were the survivors of the sixty who had left the wrecked ship at Cape St Sebastian, and who had gone through almost incredible suffering in their overland journey.

Da Nhaya immediately engaged a number of Bantu who were at Sofala, and on the 21st set about building a fort on a sand-flat on the northern bank of the river near its mouth. A moat was dug, and the earth taken out was formed into a wall, which was supported by stakes and beams of mangrove wood. A tower at each corner completed the defensive works. Inside a store and dwelling-houses were built, and the merchandise, munitions of war, and necessary provisions were then landed. When all was completed, which was within three months after his arrival, Da Nhaya sent the three largest ships to India, and kept the three smallest to cruise along the coast and support the garrison.

There was living at Sofala at this time a man named Yakote, an Abyssinian by birth, who had been made a captive when he was only ten years of age, and who had embraced the Mohamedan faith from necessity rather than choice. He was now possessed of much influence, and was regarded with jealousy by Mengo Musaf, Yusuf's son-in-law. Early in January 1506 he informed Da Nhaya that the Arabs had come to a determination to wait no longer for fever to do its work, but to drive away the Christians at once ; and as

they were afraid to make war themselves, they had persuaded a Bantu clan to attack the fort.

This information proved correct, for shortly afterwards a horde of savage warriors appeared, and tried to take the place by storm. They filled up the moat on one side, and then attempted to scale the wall, all the time pouring in a shower of arrows and assagais. Fever had laid most of the Portuguese low, and at this time there were only thirty-five men capable of bearing arms, but Yakote came to their aid with a hundred of his people, and they had two powerful dogs, to which animals next to divine providence they afterwards mainly attributed their preservation. The storming party was beaten off with heavy loss. During three days, however, the blacks continued their attacks occasionally, but then, suddenly imagining that the Arabs had incited them to this contest purposely to destroy them, they turned upon Sofala, plundered the town, and marched homeward with their booty.

Da Nhaya now sallied out with some of his men, and proceeded to the residence of Yusuf, where in a skirmish he received a slight wound in the throat. Immediately afterwards the blind chief's head was struck off by a soldier, and the Arabs then fled in dismay. On the following morning they attacked the fort, but were beaten off, and as they began to contend among themselves concerning a leader, nothing more was to be feared from them. One of Yusuf's sons, Soleiman by name, offered to become a Portuguese vassal, and as he was a friend of Yakote, who warmly recommended him, Da Nhaya appointed him ruler of the Arab com-

munity. He proved faithful to his engagement, and thereafter did good service for the Europeans.

On the 19th of November 1505 two ships sailed from Lisbon, commanded by Cyde Barbudo and Pedro Quaresma, who had orders from King Manuel to endeavour to ascertain the fate of Pedro de Mendoza and his crew, to search along the South African coast for traces of the missing ship in which Francisco d'Albuquerque had left India, and to take supplies to Sofala. They put into the Watering Place of Saldanha, where they obtained refreshment, and then continued their course until they arrived off the part of the coast where Mendoza's ship was wrecked. The weather was fine, so they cast anchor, and sent two convicts on shore to make a search. The convicts were away seven days. Then they returned, and reported that they had seen traces of the wreck, which had been set on fire by the natives to get the iron, but they had learned nothing of They had encountered a band of the lost crew. Hottentots, who had robbed them of their clothing, but had not otherwise harmed them.

The missing ship of Francisco d'Albuquerque was not seen, nor was she ever afterwards heard of. Upon arriving at Sofala, Barbudo and Quaresma found the remnant of the garrison in the last stage of distress. Pedro da Nhaya and the greater number of his people had died of fever, and Manuel Fernandes, who had taken command of the few sick men who were left, was dependent for existence upon the friendship of Yakote and the good faith of Soleiman. As many men as could be spared were therefore landed, supplies of food and munitions of war were conveyed to the fort,

had

fterd to noat wall, gais. this ring d of hich ards ning hree acks the sely ered their and mish nedik off On were hemo be h by s he

nded

com-

and Pedro Quaresma with his ship remained for further security.

In July 1506 Barbudo proceeded from Sofala to Kilwa. There he found that Mohamed Ankoni had been murdered by a nephew of Ibrahim, and that the Arabs were besieging the Portuguese fort. Fogaza, the commander, managed to convey intelligence to him that the garrison could hold out for a good while, so, as he could render no assistance, he hastened to India, and reported the condition of affairs to the viceroy.

D'Almeida immediately sent a sufficiently strong force under Nuno Vas Pereira to suppress the revolt at Kilwa and to relieve Sofala. Upon the arrival of this officer at the first-named place, he found the Arabs divided into parties quarrelling with each other, so he had no difficulty in restoring Portuguese supremacy and in setting up a puppet ruler over the Mohamedan community. Luis Mendes de Vasconcellos was placed in command of the fort. Kilwa, not being in the territory treated of in this history, need not be referred to again. It will be sufficient to say here that its civil wars broke out afresh, that the town-once the best built and most wealthy on the coast-was completely destroyed, and that the Portuguese, after severe losses from fever, abandoned it in 1512 as being no longer of importance for either military or commercial purposes.

In September 1507, shortly after Pereira's arrival at Sofala, a fleet of four ships commanded by Vasco Gomes d'Abreu appeared there. D'Abreu was commissioned by the king to cruise against the Arabs on the East African coast, and also to act as commander-in-chief of

Sofala. At Cape Verde on the passage out he had lost cne of the five ships with which he left Portugal. As soon as he made his commission known, Pereira transferred the government to him and left for Mozambique.

D'Abreu provisioned the fort, placed a strong garrison in it, put everything in order, and then sailed with his four ships on a cruise. Not one of them was ever heard of again. When all hope of the safety of the fleet was lost, Ruy de Brito Patalim took command at Sofala until the pleasure of the king could be ascertained. In 1509 Duarte Teixera arrived as factor, or chief trader, and thereafter vessels were sent yearly from India with coarse calico, beads, and other articles for sale. Antonio de Saldanha, who was appointed captain of Sofala by the king when it was known that D'Abreu had perished at sea, arrived in September 1509, and remained there three years. In 1512 he was relieved by Simão de Miranda de Azevedo, to whom Christovão de Tavora succeeded in 1515.

Sofala, however well adapted for a trading station, was of no use as a port of refreshment for ships passing to or from India. Sometimes fleets were detained on the African coast for months together, waiting for the change of the monsoon, and often ships de naged in storms were abandoned or destroyed because there was no place where they could be repaired. The king therefore, acting on information supplied to him by the most experienced seamen, selected Mozambique as a suitable place for a naval station, and sent out a strong force to occupy it. Mozambique is a low flat coral island lying in the centre of a deep bay, and has an excellent harbour easy of access. The locality is

irther

la to i had at the a, the him so, as a, and

trong olt at f this Arabs so he macy ıedan laced 1 the erred civil best etely OSSES onger ercial

al at omes oned East ef of

110

subject to violent hurricanes, but their devastating effects are only experienced at distant intervals, often of many years.

In September 1507 the expedition, which was commanded by Duarte de Mello, arrived, and at once set about the construction of a fortress on the site now occupied by the governor's residence. This was completed in March 1508, and though it was of no great strength, it answered its purpose for more than half a century. As soon as it was finished, a church, dedicated to S. Gabriel, and a commodious hospital were built. The position was an excellent one, but it had the great disadvantage of being so unhealthy that after a few years it was said to be the principal graveyard of the Europeans in the East.

In 1506 the Arabs suffered some crushing defeats from the Portuguese on the eastern coast of Africa. There was a feud between Oja and Melinda, and Tristão da Cunha, who was on his way to India with a fleet of fourteen ships, to please the friend of Portugal took Oja by storm, plundered it, and burnt it. The people of Brava, who were in arrear with their tribute, fortified their town anew, and bade the Christians Da Cunha attacked them, and after a defiance. desperate resistance, in which forty-two Portuguese were killed and over sixty wounded, Brava was taken. The spoil was immense. The plunder of the houses had not ceased when the town was set on fire, and several of the Christians perished in the flames. At that time the rules of war permitted a general massacre after a town was taken by storm, but did not allow the mutilation of female prisoners. In this instance the

commander was unable to restrain his men from acts of the most barbarous cruelty, and they even cut off the hands of the Arab women to get the silver arm-rings which those unfortunate females wore. The pious journalist who recorded the events of the conquest, and who regarded the butchery of defenceless Mohamedans as meritorious, did not doubt that the loss of a boatload of goods and the drowning of a number of soldiers was a manifestation of God's wrath upon the evil doers for their excesses in mutilating the females.

Fortunately for the Portuguese, the great Mohamedan powers of the day-Turkey, Egypt, and Persia-were at variance with each other, and were therefore unable to give effectual assistance to the Arab communities on the shores of Africa and Hindostan. The sultan of Egypt, however, made an effort to recover the trade through his dominions which the Christians were destroying. He fitted out a great war fleet, which he placed under command of an able naval officer, the emir Husein, who sailed down the Red sea, and thence to the Indian coast. The viceroy instructed his son Lourenço d'Almeida, who was in command of a Portuguese squadron, to prevent the junction of Husein's fleet with the fleet belonging to the Mohamedan ruler of Diu, but this could not be done.

Lourenço d'Almeida then attacked the combined force, which proved too strong for him, and his squadron was defeated and captured. The young commander—he was not twenty-one years of age—was killed in the battle. At the commencement of the action one of his legs was badly hurt by a cannon ball, but he caused it to be hastily bandaged, and then took

ting ften

was

site was f no han arch, pital it it that ave-

eats

rica. and th a ugal The bute, ians r a uese ken. uses and At acre the the

a seat by the main mast of his ship and continued to issue orders until he was struck in the breast by another ball, when he fell back dead.

For a short time the Egyptian flag was supreme, but the viceroy collected all his ships of war, and with a much stronger force than his gallant son had commanded, he sailed against his foe. On the 2nd of February 1509 a great naval battle was fought off Diu, which ended in the complete destruction of the Mohamedan fleet. Thereafter the supremacy of the Portuguese in the Indian ocean was assured, for until the appearance of other Europeans there they never again had an enemy so powerful at sea to contend with, though in 1538 the sultan of Turkey sent a strong fleet against them.

Affonso d'Albuquerque, who succeeded D'Almeida as viceroy, in 1510 made Goa the capital of Portuguese India, in which the eastern coast of Africa was included. And now for nearly a century the commerce of the East was as much a monopoly of the monarchs of Portuga¹ as it had previously been of the Arabs. It was carried on by the state, and private individuals were not permitted to take part in it. Lisbon became the centre from which spices and silks, cotton cloths and ivory, with many other articles of value were distributed over Europe, and into the treasury there was poured all the gold collected in South-Eastern Africa.

In returning homeward with the fleet which left India towards the close of the year 1509, the retired viceroy D'Almeida put into the Watering Place of Saldanha for the purpose of refreshing his people.

When the ships came to anchor some natives appeared on the beach, and a party of Portuguese was sent ashore to endeavour to barter cattle from them. The traffic was successful, bits of iron and pieces of calico being employed in trade, and it was carried on in such a friendly manner that several of the Portuguese did not fear to accompany the natives to a kraal at no great distance. But unfortunately a quarrel arose between the parties, and two of the white men were severely beaten. As soon as this was known by the officers of the fleet there was a clamour for vengeance, in order to insure respect for Europeans thereafter, and D'Almeida was persuaded to attempt to punish the savages.

At daybreak next morning, 1st of March 1510, he landed with one hundred and fifty of his people, armed with swords and lances. They marched to the kraal and seized the cattle in the fold, which they were driving away when the Hottentots, supposed to be about one hundred and seventy in number, attacked them. The weapons of the Portuguese were found to be useless against the fleet-footed natives, who poured upon the invaders a shower of missiles. A panic followed. Most fled towards the boats as the only means of safety; a few, who were too proud to retreat before savages, attempted in vain to defend themselves. D'Almeida committed the ensign to Jorge de Mello, with orders to save it if possible, and immediately afterwards was struck down with knobbed sticks and stabbed in the throat with an assagai. Not far from him fell Antonio do Campo, the first European that entered Delagoa Bay. Sixty-five of the best men in the fleet, including tweive

e, but ith a comnd of Diu, the f the until never with, trong

da as guese was nerce chs of s. It duals came cloths were there stern

left stired se of sople.

captains and several of noble blood, perished on that disastrous day, and hardly any of those who reached the boats escaped without wounds.

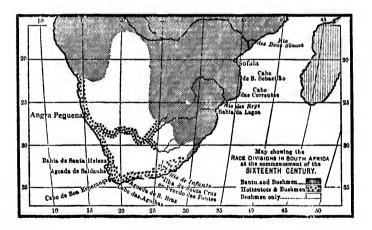
Jorge de Mello succeeded D'Almeida in the command of the fleet. When the natives retired he landed and buried the slain, whom he found stripped of clothing, and as soon as this duty was performed he set sail.

In 1512 Christovão de Brito, when returning homeward, put into the Watering Place of Saldanha to visit the grave of his brother, who had fallen with D'Almeida. An officer who had witnessed the disaster was with him, and pointed out the place where the bodies were buried. De Brito raised a mound of earth and stones over it, and placed a wooden cross at the top, the only monument that it was in his power to erect. It would be interesting to know the exact site, but the description of the locality given by the Portuguese writers is so defective that it cannot be identified. It was probably somewhere between the sloping ground at the foot of the Devil's peak and the sandy beach near the mouth of Salt River.

By this time all the preliment capes and many of the bays on the coast had been named by Portuguese captains, but these cannot all be identified now. There were then no means known for determining longitudes, and the instrument commonly used for measuring vertical angles required to be firmly fixed on shore, so that the latitudes given by seamen who did not land to take observations were usually very incorrect. On this account it cannot be stated with certainty, for instance, whether the river Infante was the present Kowie or the Fish, for its inland course as laid down

115

on the maps was purely imaginary. And so with many other names. Still a considerable number can be determined with exactitude, and remain in use to the present day, though generally in an English form. Such are the following: Cape Cross, Angra Pequena, St Helena Bay, Cape St Martin, Table Mountain, Cape of Good Hope, False Bay, Cape Agulhas, St Sebastian's Bay, Cape St Francis, Cape Recife, Natal, St Lucia Bay, Cabo das Correntes, and Cape St Sebastian. Besides these, a good many corrupted Portuguese words are found on most modern maps of South Africa, but they do not always represent names given by the Portuguese to the places indicated.



hat hed

and and ing,

me-

isit

ida. vith vere ones only vuld rips is prothe the v of

ing ore, and On


ese

ere

les,

for ent

wn



CHAPTER IV.

TRANSACTIONS OF THE PORTUGUESE SOUTH OF THE ZAMBESI FROM THE DEATH OF FRANCISCO D'ALMEIDA TO THE FAILURE OF FRANCISCO BARRETO'S EXPELVITION.

CHAPTER IV.—Contents.

Commerce of Sofala-Condition of the Mohamedans at Sofala-Description of the Kalanga tribe of Bantu-Explanation of the title Monomotapa-Cause of errors in early maps of South-Eastern Africa -Knowledge of the ruins now termed Zimbabwe-Collection of gold by the Makalanga-Exploration of the lower course of the Limpopo river and of Delagoa Bay by Lourenço Marques and Antonio Caldeira -Change of names of places-Commerce between Mozambique and the bay of Lourenço Marques-Commerce with Inhambane-Establishment of forts and trading stations at Sena and Tete on the southern bank of the Zambesi-Rapid degeneration of the Portuguese in South-Eastern Africa-Separation of the East African coast from the viceroyalty of India-Appointment of Francisco Barreto as captaingeneral of the East African coast-Establishment of Mozambique as the centre of the Portuguese government in Eastern Africa-Belief of the Portuguese in the richness of the South African goldfields-Resolution of the king to take possession of the gold-fields-Enthusiasm in Lisbon on this becoming known-Account of the force sent out until its arrival at Sena-Barbarous treatment of the Mohamedans at Sena-Disastrous expedition of Francisco Barreto in the Zambesi valley-Death of Francisco Barreto-Assumption of the government by Vasco Fernandes Homem-Division of the Kalanga people into four independent tribes-Expedition of Vasco Fernandes Homem to Manika-Arrangements with the Tshikanga and Kiteve chiefs concerning trade.

CHAPTER IV.

TRANSACTIONS OF THE PORTUGUESE SOUTH OF THE ZAMBESI FROM THE DEATH OF FRANCISCO D'ALMEIDA TO THE FAILURE OF FRANCISCO BARRETO'S EXPEDI-TION.

For a long time the only place occupied by the Portuguese south of the Zambesi was the fort and trading station at Sofala. They had no inducement to make a settlement anywhere on the coasts of the present British and German possessions, because nothing was to be obtained in commerce there, and the Hottentots, after the slaughter of D'Almeida and his people, were regarded as the most ferocious of savages, with whom it was well to have as little intercourse as possible. The wealth of India was theirs to gather, and on it all their thoughts were bent. They had no surplus population with which to form colonies in South Africa, and so it was only accident, or stress of weather, or want of water, that brought their ships to any of the curves in the coast below Delagoa Bay after the refreshment station at Mozambique was established.

Sofala was a very unhealthy post, for the country about it was low and swampy and the air was hot and close,

ılatitle frica gold popo leira and lish hern uththe tainique ca oldds the the o in the nga ndes teve

so that fever carried off a large proportion of the garrison every year; but the profits in trade were To it were brought all the ivory collected great. over a vast territory west, south, and north, all the gold gathered by the Bantu in the same region, a few slaves made prisoners in intertribal wars, and all the pearls found in the oyster beds at the Bazaruto islands and along the coast north of Cape St Sebastian. The Arabs did the retail trading still, they went inland and bartered the ivory and gold and slaves for Indian calico and glass beads and other wares, they directed the pearl fishing and searched the coast for ambergris, which was much more plentiful then than now, but their Portuguese lords required everything that had value to be brought to the king's warehouse, for the factor there was the only wholesale merchant in the land. He it was who fixed the price of everything, under instructions from his government, and it was so fixed as to leave an enormous profit on his side. Sometimes the Asiatic blood would show its pride and give trouble for a season, but it was so diluted as to be very weak, and the Portuguese power in comparison was enormously strong.

The fort was governed by an officer appointed by the king, but who usually received his instructions from the viceroy of India. His direct authority, however, extended only over the Christians. The Mohamedans who lived in the houses and huts close by paid tribute, and were permitted to take only a subordinate part in trade, but in most matters they were ruled according to their own laws by an individual whose appointment was confirmed by the Portuguese authorities. When

the

were

cted

the

few

the

inds

The

land

dian

cted

gris,

but

had

the

the

ing,

S SO

side.

ride

d as

om-

the

rom

ver,

lans

ute.

t in

ling

ient

hen

121

they did anything to offend the Europeans, however, they were summarily tried and punished by the captain of the fort. The Bantu were absolutely independent, and the Portuguese, in order to keep on friendly terms with them, found it necessary to make yearly presents to the chiefs, as with their good will that of their followers also was secured. These presents usually consisted of beads, bangles, squares of coarse calico, and other inexpensive articles, so that the value of the whole was triffing. In return, the chiefs sent a tusk or two of ivory, which wrs often worth as much as what they received.

The predominant people in the country between the rivers Sabi and Zambesi were at that time the Mokaranga as termed by the Portuguese, or Makalanga as pronounced by themselves, a word which means the people of the sun. This tribe occupied territory extending far to the west, but just how far it is impossible to say. Along the southern bank of the Zambesi and scattered here and there on the sea coast were clans who were not Makalanga by blood, and who were independent of each other. South of the Sabi river lived a tribe named the Batonga, whose outposts extended beyond the cape das Correntes.

There are people of this name in various parts of South Africa still, but it does not follow that they are descended from the Batonga of the sixteenth century. The country has often been swept by war since that time, and of the ancient communities many have been absolutely destroyed, while others have been dispersed and reorganised quite differently. There is not a single tribe in South Africa to-day

that bears the same title, has the same relative power, and occupies the same ground, as its anoestors three hundred years ago. The people we call Mashona are indeed descended from the Makalanga of the early Portuguese days, and they preserve their old name and part of their old country, but the contrast between their condition and that of the tribe in the period of its greatness is striking. Internal dissension, subjection, and merciless treatment from conquerors have destroyed most of what was good in their forefathers.

This tribe-the Makalanga-was the one with which the Portuguese had most to do. Its paramount chief was called by them the monomotapa, which word, their writers state, meant emperor, but in reality it was only one of the hereditary titles originally given by the official praisers) the great chief, and meant either master of the mountain or master of the mines. The Portuguese were not very careful in the orthography of Bantu names, and in those early days they had not discovered the rules which govern the construction of the language, so that probably monomotapa does not represent the exact sound as spoken by the natives, though most likely it approximates closely to it. About the first part of the word there is no uncertainty. In one of the existing dialects mong means master or chief, in another omuhona has the same meaning. The plural of mong is beng, and one of the Portuguese writers gives the word as benomotana, evidently from having heard it used by natives in a plural form. Another Portuguese writer, in relating the exploits of a chief named Munhamonge, says that word meant master of the world, and his statement is perfectly correct.

Thus monomotapa meant chief of something, but what that something was is not so certain.

wer,

hree

are arly

and

veen d of

ojecnave

hief

heir

was the

ther

The

iphy

ņot n of

not

ives, it.

inty.

er or The

iters

ving

ther

chief

r of

rect.

s. hich

It seems on analysing it to be chief of the mountain, and there are other reasons for believing that to be its correct signification. The great place, or residence of the monomotapa, was close to the mountain Fura, which he would never permit a Portuguese to ascend, probably from some superstition connected with it, though they believed it was because he did not wish them to have a view over as much of his country as could be seen from its top. The natives, when going to the great place, most likely used the expression going to the mountain, for the Portuguese soon began to employ the words \dot{a} serva in that sense, without specially defining what mountain was meant. In our own times one of the titles given by the official praisers to the Basuto chief Moshesh was chief of the mountain, owing to his possession of Thaba Bosigo, and the Kalanga chief probably had his title of monomotapa from his possession of Fura.

But there is another possible explanation of the word, which would give it a much more romantic origin. It may have meant chief of the mines, for the termination, slightly altered in form, in one of the Bantu dialects signifies a large hole in the ground. In this case the title may have come down from a very remote period, and may have originated with the ancient gold-workers who mixed their blood with the ancestors of the Kalanga people. This is just possible, but it is so unlike'y that it is almost safe to translate the word monomotapa, manamotapa, or manomotupa,—as different Portuguese writers spelt it,—chief of the mountain. In

any case it signified the paramount or great chief of the Kalanga tribe, and was applied to all who in succession held that office.

Some interest is attached to this word *Monomotapa*, inasmuch as it was placed on maps of the day as if it was the name of a territory, not the title of a ruler, and soon it was applied to the entire region from the Zambesi to the mouth of the Fish river. Geographers, who knew nothing of the country, wrote the word upon their charts, and one copied another until the belief became general that a people far advanced in civilisation, and governed by a mighty emperor, occupied the whole of South-Eastern Africa.

Then towns were marked on the chart, and rivers were traced upon it, and men of the highest standing in science lent their names to the fraud, believing it to be true, until a standard map of the middle of the seventeenth century was as misleading as it was possible to make it. Readers of Portuguese histories must have known this, but no one rectified the error, because no one could substitute what was really correct.

And even in recent years educated men have asked what has become of the mysterious empire of Monomotapa, a question that can be so easily answered by reading the books of De Barros, De Couto, and Dos Santos, and analysing the Kalanga words which they repeat. Such an empire never existed. The foundation upon which imagination constructed it was nothing more than a Bantu tribe. The error arose mainly from the use of the words emperor, king, and prince to represent African chiefs, a mistake, however, which was not confined to the Portuguese, for it pervades a good

ief of ucces-

otapa, s if it ruler, m the phers, l upon belief ivilisaed the

rivers ling in to be of the ossible st have use no

asked onomored by id Dos h they ndation nothing y from nce to ich was a good deal of English literature of the nineteenth century, where it has done infinitely more to mislead readers than those expressions ever did in times gone by.

The Kalanga tribe was larger and occupied a much greater extent of territory than any now existing in South Africa. It was held together by the same means as the others, that is principally by the religious awe with which the paramount chief was regarded, as representing in his person the mighty spirits that were feared and worshipped. There was always the danger of a disputed succession, however, when it might not be certain which of two or more individuals was nearest to the line of descent and therefore the one to whom fealty was due. How long the tribe had existed before the Portuguese became acquainted with it, and whether it had attained its greatness by growth or by conquest, cannot be ascertained, but very shortly afterwards it was broken into several independent communities.

The tribe belonged to that section of the Bantu family which in general occupies the interior of the country. It was divided into a great number of clans, each under its own chief, and though all of these acknowledged the monomotapa as their superior in rank, the distant clans, even with the religious bond of union in full force, were very loosely connected with the central government. There was one peculiar custom however, that prevented them from forgetting it: a custom that most likely had a foreign origin. Every year at a certain stage of the crops a command was sent throughout the country that when the next new moon appeared all the fires were to be put out, and they could only be lit again

from the spreading of one kindled by the Monomotapa himself.

The chiefs of the principal branches married their near relatives, even their nieces, and when they died these women were obliged to accompany them to the spirit world. The custom of slaughtering great numbers of people at the death of a powerful chief, in order to provide him with a suitable retinue, was not altogether unknown among the tribes south of the Sabi, but was rarely practised there, though north of that river it was generally carried out. It showed that the religion common to all was more developed in the north, and there were other circumstances that proved this as well. Thus there was a yearly sacrifice to the shades of the dead, performed with much ceremony at the burial places of the chiefs, instead of an occasional sacrifice in time of trouble, as was the practice in the south.

The form of trial by ordeal in criminal cases was common among the Makalanga, where the accused were required to prove their innocence by licking hot iron or swallowing poison, the supposition being that if they were free of guilt they would suffer no harm. This also indicates an advance beyond the southern tribes.

Another proof of a slightly higher degree of progress was shown in their manufacture of a coarse kind of cloth. In the south the fibre of bark was used to make cords to fasten the reeds of mats together, but the Makalanga converted the same material into clothing, though of a very rough kind.

With these exceptions, their customs, mode of living, and religious observances, as described by the early

127

Portuguese writers, were the same as those mentioned in the second chapter of this book.

Of the various Bantu tribes south of the Zambesi they appeared to have a larger proportion of Asiatic blood in their veins than any of the others, which will account for their mental and mechanical superiority. Almost at first sight the Europeans observed that they were in every respect more intelligent than the blacker tribes along the Mozambique coast. But they were neither so robust nor so courageous as many of their neighbours. Like their near kindred the Basuto and Bapedi of today, they were capable of making a vigorous defence in mountain strongholds, but were disinclined to carry on aggressive warfare, and could not stand against an equal number of men of a coast tribe in the open field. Their language was regarded by the Christians as being pleasanter than Arabic to the ear. The residence of each important chief was called his zimbabwe, which the Portuguese writers say meant the place where the court was held, though the buildings were merely thatched huts with wattled walls covered with clay. The word was equivalent to "the great place" as now used, though the roots from which it was derived are not absolutely certain.

The ruins now called Zimbabwe were known to the Makalanga, who had no traditions, however, of their origin. Some Arabs, too, had seen them in their trading journeys inland, and there was a report among these people that above a gateway certain characters evidently of the nature of writing—were traced, but which could not be deciphered. They believed the ruins to be the place where the workmen of either

tapa

their died the bers er to əther was ; was igion , and well. f the urial rifice the was were on or they This es. gress hd of make t the hing,

ving, early

Solomon the king or the queen of Sheba lived, and they knew that gold was found not far off. But their accounts were either incorrectly given, or incorrectly written down by the Portuguese, for the largest building was described by them as square, and the tower and numerous small buildings were mentioned separately.

When the Portuguese in 1505 first came in close contact with the Makalanga, the tribe had been engaged in civil war for twelve or thirteen years, and was in a very unsettled condition. A monomotapa, Mokomba by name, had made a favourite of the chief Tshikanga, one of his distant relatives, who was hereditary head of the powerful clan which occupied the district of Manika. Some other chiefs became jealous of the privileges conferred upon this man, and took advantage of his absence on one occasion to instil in the monomotapa's mind that he was a sorcerer and was compussing the death of his benefactor. Thereupon the monomotapa sent him some poison to drink, but instead of obeying, he made an offer of a large number of cattle for his life. The offer was declined, and then in despair he collected his followers, made a quick march to the great place, surprised Mokomba, and killed him.

Tshikanga then assumed the government of the tribe. He endeavoured to exterminate the family of his predecessor, and actually put twenty-one of Mokomba's children to death. Only one young man escaped. After four years' exile, this one, whose name is variously given as Kesarinuto or Kesarimyo, returned and collected a force which defeated the usurping monomotapa's army. Tshikanga then took the field

himself, adherents gathered on both sides, and a battle was fought which continued for three days and a half. On the fourth day Tshikanga was killed, when his army dispersed, and Kesarimyo became monomotapa.

But Tolwa, Tshikanga's son, would not submit, and with his ancestral clan kept possession of the Manika district, and carried on the war. To this circumstance the Portuguese attributed the small quantity of gold that was brought to Sofala for sale. In course of time the war was reduced to a permanent feud, Tolwa's clan became an independent tribe, and Manika was lost to the monomotapa for ever.¹

Throughout the greater part of the territory occorpied by the Makalanga gold was found, and particularly in the district of Manika. No other mode of obtaining it was known—at least as far as the Portuguese and the Arabs could ascertain—than by washing ground either in the rivers or in certain localities after heavy rains. Extracting quartz from reefs and crushing it was not heard of by the traders, and if practised at all could only have been carried on in remote localities and to a very limited extent. The gold, unless it was in nuggets of some size, was not wrought by the finders, as they were without sufficient skill to make any except the roughest ornaments of it. For a very long time, however, its value in trade had been known. It was

, and their rectly ilding r and ely. close been s, and otapa, e chief eredid the ealous l took stil in er and Theredrink, large clined, lade a komba,

of the family one of g man name turned urping field

¹The particulars of Tshikanga's revolt are not given by Barros, but are contained in a long report from Diogo de Alcaçova to the king, dated 20th of November 1506. Alcaçova went to Sofala with the expedition under Pedro da Nhaya, and obtained his information there.

kept in quills, and served as a convenient medium of exchange until the Arabs got possession of it.

Copper and iron were also to be had from the Makalanga. The iron was regarded as of superior quality, so much so that a quantity was once sent to India to make firelocks of. Though the smelting furnaces were of the crudest description, this metal was obtainable in the greatest abundance, just as it is to-day among the Bapedi farther south.

Before the middle of the sixteenth century the Portuguese had effected their principal conquests in the East, and the valour which distinguished them when they first appeared in the Indian sea was rapidly giving place to a boundless greed for wealth. They were extending their commerce into regions unfrequented by traders before, but unfortunately corruption was becoming rife in all their forts and factories. On the eastern coast of Africa they were particularly active.

In 1544 the factory of Quilimane was founded on the northern bank of the river of Good Tokens, about fifteen miles from the sea. In the same year the captain of Mozambique sent two men named Lourenço Marques and Antonio Caldeira on an exploring voyage to the southward in a pangaio, that is a vessel of which the woodwork was sewed together, such as the Arabs commonly used. They inspected the lower course of the Limpopo river, and ascertained that copper in considerable quantities was to be obtained there from the natives. Then they sailed to the Espirito Santo, and examined that stream. On the banks of the Umbelosi, which flows into the Espirito Santo, they

saw a great number of elephants, and purchased tusks of ivory from the natives at the rate of a few glass beads for each.

In the neighbourhood of the Maputa river, which they next visited, elephants were also seen, and ivory was plentiful. The chief of the tribe that occupied the country between this river and the sea was very friendly to his European visitors. Though quite black, he was a fine looking old man, with a white beard, and as Marques and Caldeira fancied his features bore some resemblance to those of the governor Garcia de Sá, they gave him that official's name. We shall meet him again in the course of this narrative, and shall find that his friendship for white people was not a mere passing whim.

The inspection of the country around the bay of the Lake was followed by a change of names. The Umbelosi river was thereafter termed by the Portuguese Rio de Lourenço Marques, though geographers of other nations continued to term it the river da Lagoa, until the restoration in recent years of its Bantu name. The bay—previously Bahia da Lagoa—now took the name among the Portuguese of Bahia de Lourenço Marques, though to all other Europeans it remained known as Delagoa Bay, and it is still so called. The old name was transferred to the curve in the coast now called Algoa Bay, but the exact date of the transfer, by what individual it was made, and the cause that prompted it, cannot be ascertained.¹

¹ In the Esmeraldo de Situ Orbis, of Duarte Pacheco, written before the death of King Manuel, a bay named Alagoa is mentioned, which

dium

the berior sent elting metal it is

y the n the when pidly They infreorruptories. ularly

ed on about ar the arenço oyage which Arabs course per in from Santo, f the , they

From this time forward a small vessel was sent every year from Mozambique to the bay of Lourenço Marques to obtain ivory. During their stay the traders usually resided on the island of Inbaka, on the eastern side of the bay, where some rough huts were built for their accommodation, and as soon as all the tusks that had been collected by the natives were purchased, they returned to Mozambique. No permanent factory or fort was built at this place until a much later date.

At Inhambane, or Nyimbana as termed by the natives, which is about two hundred and thirty miles farther up the coast, a similar trade was carried on. This is one of the best ports on the Indian seaboard for all but very large ships. There is good anchorage in the bay or estuary, but the Portuguese were accustomed to sail ten or twelve miles up the river, which has always for that distance a deep channel, though there are many sandbanks bordering it. Where the village of Inhambane now stands, on the right bank of the stream, they built a hut for a temporary trading station, and bartered beads and trinkets and coarse calico for ivory. This place has always been regarded as the healthiest station in the Portuguese possessions in Eastern Africa, but the country around it is not very productive.

is said to have been so called on account of a lake which was there in a marsh. It is described as having a small island in it, covered with seals and seabirds, but its position is given as fifteen leagues east of the Watering Place of S. Braz, that is the locality of the Knysna inlet. This designation for that particular sheet of water was probably lost soon afterwards, as no other trace of it is to be found, and it does not appear to have had any connection with the naming of the present Algoa Bay.

At this time also two permanent trading stations were established on the southern bank of the Zambesi river, at each of which a small fort was built and garrisoned by a few soldiers for the protection of the factor. The first of these, named Sena, was about one hundred and forty miles from the mouth of the river, but the site was low and unhealthy. The second, Tete, was over three hundred miles from the sea, and was on much higher ground, though it could be reached by small vessels from Mozambique. At both Sena and Tete gold and ivory, which might not have been taken to Sofala, were obtained from the natives.¹

The Portuguese, whether soldiers or traders, were in South Africa so circumstanced that they degenerated rapidly. A European female was very rarely seen, and nearly every white man consorted with native women. Fever, when it did not kill them outright, deprived them of energy, and there was nothing to stimulate them to exertion. Cut off from all society but that of barbarians, often until towards the close of the sixteenth century without the ministrations of the church, sunk in sloth, and suffering from excessive heat and deadly

sent renço the n the were ll the were perntil a

the

miles d on. rd for ge in comed 1 has there age of ream, 1, and ivory. thiest astern active.

there covcred ues east Knysna robably it does present

¹ The exact date of the foundation of Tete and Sena is unknown, though it is likely that records of the event are in existence in Mozambique. Bordalo sought in vain for papers on the subject in the archives at Lisbon. In De Couto's great work the first mention of these places represents them in 1569 as established posts, and in the life of Gonçalo da Silveira they appear in 1560 as factories well known in the Indian trade. In 1531 Viçente Pegado, captain of Sofala, made regulations for holding fairs on the southern bank of the Zambesi, so that Tete and Sena were not then in existence. In all probability they originated in the fairs, but it does not do to make sure where there is no positive proof.

malaria, no lives led by Europeans anywhere could be more miserable than theirs.

The natives termed them Bazunga, — singular, Mozunga, — and were generally well disposed towards them. Individual white men often gained the confidence of chiefs, and exercised great influence over them. Instances were not wanting of such persons abandoning their former associates, and going to reside permanently either on tracts of land presented to them, where they became petty rulers, or at native kraals, where they held authority of some kind under the chiefs. Thereafter they were regarded as renegades, though their mode of living was little worse than that of Jany of their countrymen at the forts and trading stations.

For upwards of half a century nothing of any consequence occurred, except what has been related. A list of the successive captains of Sofala might be made, but it would be of no interest to anyone now. And of the changes that took place in the native tribes, which might be of some importance to know, the writers of the time made no mention.

In 1569 King Sebastião cut off two great tracts of territory from the viceroyalty of India. Complaints were unceasing that in places distant from Goa it was almost impossible to carry on business properly, owing to the length of time required to obtain orders and instructions. Under the new system, all the settlements and trading stations from Pegu to China were placed under a governor independent of the viceroy, and the whole East African coast from the cape das Correntes to the cape Guardafui was similarly placed under another.

135

The officer selected by the king to be the head of the East African stations was Francisco Barreto, who had been governor general of India from 1555 to 1558. He had the title of governor and captain general, and was instructed to make Mozambique his headquarters. The object of the king in selecting for this post a man who had once held higher rank was that Barreto should have the command and guidance of an expedition then regarded as of the first importance.

Ever since the establishment of the trading station at Sofala a quantity of gold had been obtained yearly in commerce, but that quantity was so small as to be disappointing. Compared with the wealth which flowed into Spain from Mexico and Peru it was almost as nothing. Yet the belief was general in Portugal that the mines of South Africa were as rich as those of America, and that if possession of them was taken, boundless wealth would be obtained.

Were not these the mines from which the queen of Sheba got the gold which she presented to King Solomon? said the Fortuguese enthusiasts. Was not Masapa the ancient Ophir? Why even then the Kalanga Kaffirs called the mountain close to the residence of their great chief Fura, and the Arabs called it Aufur, what was that but a corruption of Ophir? There, at Abasia, close to Masapa and to the mountain Fura, was a mine so rich that there were seldom years in which nuggets worth four thousand cruzados (£550) were not taken from it. Then there were the mines of Manika and far distant Butua, worked only by Bantu, who neither knew how to dig nor had the necessary tools. Only by washing river sand and soil in pools

l be

ular, ards nfidhem. ning ently they they they they their y of

any ated. t be now. ative , the

ts of

aints was wing and ettlewere eroy, e das laced

after heavy rains, these barbarians obtained all the gold that was purchased at Sofala and the smaller stations: what would not be got if civilised Europeans owned the territory? For it was to be borne in mind that the Bantu were extremely indolent, that when any one of them obtained sufficient gold to supply his immediate wants, he troubled himself about washing the soil no longer.

All this and more of the same nature was exciting the minds of the people of Portugal, and was reflected in the glowing pages of their writers. And now the young and enthusiastic king Sebastiãc had resolved that the mines should be his, and selected the experienced administrator Francisco Barreto to lead the expedition which was to take possession of them.

Barreto was instructed to enrol a thousand soldiers, and was supplied with a hundred thousand cruzados $(\pounds 13,750)$ in ready money, with a promise of an equal sum in gold and a reinforcement of five hundred men every year until the conquest should be completed. All Lisbon was in a state of excitement when this became known, and so great was the enthusiasm with which the project was regarded that from every side cadets of the best families pressed forward and offered their services. The recruiting offices —ere so crowded that only the very best men were selected, and those who were rejected would have sufficed for another expedition.

Three ships were engaged to take the troops to Mozambique. One of these—the *Rainha*—was a famous Indiaman, and the largest in the king's service. In addition to the crew, six hundred soldiers, of whom more than half were of noble blood, and two hundred were

court attendants, embarked with Barreto in this ship. The other vessels were of two hundred and fifty tons burden, and in each of them two hundred soldiers embarked. One was commanded by Vasco Fernandes Homem, the other by Lourenço Carvalho.

The viceroy at Goa was instructed to forward supplies of food to Mozambique, and to procure horses and other animals at Ormuz for the use of the expedition. A hundred negroes were sent out to take care of the animals when they arrived.

Towards the close of April 1569 the expedition, that was supposed to have a brilliant career before it, sailed from the Tagus. Almost immediately the first trouble was encountered, in the form of a gale which separated the ships, and caused so much damage to the one under Lourenço Carvalho that she was obliged to return to Lisbon, where she was condemned. The *Rainha* put into the bay of All Saints, on the coast of Brazil, and was detained there some months effecting repairs. The other ship arrived safely at Mozambique in August.

Pedro Barreto, who was then captain of Mozambique, no sooner heard of the new order of things than in a fit of jealousy he threw up his appointment and embarked for Europe. Consequently when the *Rainha* arrived some time later, everything was found in confusion, and the supplies of provisions were short.

The governor appointed Lourenço Godinho provisional captain of Mozambique, and then proceeded up the coast as far as Melinda, purchasing food at the various stations and collecting the tribute due to the king. Upon his return, he found a ship, commanded by

the aller eans nind any his hing

ting

cted the lved the lead n. iers, ados qual men All ame the the ices. the cted

i to ious In nore vere

Manuel de Mesquita, which had been sent from Portugal to survey the coast onward from the Cape of Good Hope, and to convey men and material of war for his assist-Some ships which the viceroy had sent from ance. India with munitions of war, stores of different kinds, horses, and other animals for the use of the expedition had also arrived. With these, however, Barreto received information that Chaul was being besieged by a very strong force, so he called a council of his officers and put the question to them whether it would not be more advantageous to the king's service to defer the African conquest for a time, and proceed to the relief of that fortress. The council was of opinion that they should first force the enemy to raise the siege of Chaul, and then return and take possession of the gold mines, so preparations for that purpose were at once commenced.

Before Barreto could sail for Chaul, Antonio de Noronha, the newly appointed viceroy of India, arrived at Mozambique with a strong force. His appearance put a different aspect upon affairs, and in a general council, which was attended by all the officers and more than twenty Dominican friars, it was unanimously resolved that the African expedition should at once be proceeded with. With one exception, the members of the council were of opinion that Sofala should be made the base of operations, the friar Francisco de Monclaros alone holding that the route should be up the Zambesi to a certain point, and then straight to the mountain where the paramount chief of the Kalanga tribe resided.

Barreto accepted the decision of the majority of the council, and commenced to send his stores to Sofala in

coasting vessels, but after a time his mind misgave him. He had been specially commanded by the king to consult the father De Monclaros, who was a prelate of the Dominican order and a man held in very high esteem. After another conversation with this friar, the governor suddenly abandoned the Sofala route, and in November 1569 sent his whole force—which had been strengthened by the viceroy De Noronha—to Sena by way of the Kilimane and Zambesi rivers.

On the right bank of the Zambesi, close to the fort at Sena, a camp was formed. There a thousand European soldiers were mustered, with many slaves, and a contingent of Arab mixed breeds who knew the country and could act as interpreters. Their supplies of provisions were ample. They had horses to draw the artillery and mount a respectable company, a number of asses to carry skin water-bags, and some camels for heavy transport. As far as war material was concerned, the expedition was as well equipped as it could be. But this first campaign of Europeans against Bantu in Southern Africa was opened under exceptional difficulties, for the locality was the sickly Zambesi valley, and the time was the hottest of the year.

The first trouble encountered arose from bad water. The river, owing to heavy falls of rain, was so muddy and airty that its water could not be used without first letting it settle, and the only vessels available for this purpose were a few calabashes. Sickness broke out, and men and horses began to die, owing, as was supposed, to the impurities which they drank. Barreto caused a well to be dug in front of the camp, and stones were brought for building the wall, when a man named

igal ope, istrom nds, tion ived very and nore ican that ould and s, so ced. o de rived rance neral more busly ce be ers of made Monb the o the langa

f the

ala in

Manhoesa, an Arab mixed breed, came to him privately and told him that there was a plot to put poison in it.

The Mohamedan settlement in which Manhoesa lived was only a cannon shot from the camp. The people who resided in it were traders and dependents of the Portuguese at Sena, but were governed by their own sheikh. Most of them could speak the Portuguese language sufficiently well to be understood, and after the expedition arrived professed to entertain friendship for the members of it, though at heart it was impossible for the two races at that time to be really well disposed towards each other. Apart from the wide gulf which religion caused, the Christians had come to destroy the commerce with the Bantu by which these mongrel Arabs lived, how could there the, be friendship between them?

Barreto believed Manhoesa's statement, and caused the well to be filled up. The horses were now dying off at an alarming rate, and upon the bodies being opened, the appearance of the lungs convinced the Portuguese that they had been poisoned. The grooms were arrested, and as they declared that they were innocent, the general commanded them to be put to the torture. Under this ordeal some of them admitted that they had been bribed by the sheikh of the Arab village to kill the horses, and that he had supplied them with poison for the purpose.

Upon this evidence the captain general caused the village to be surrounded, and directed his soldiers to rush in and put all but the principal men to the sword. There was even a search for Mohamedans along the lower course of the river, and a wealthy individual who

lived at a distance in the other direction was also arrested. The prisoners were tried, and were sentenced to death. They were exhorted to embrace Christianity, in order to save their souls, but all rejected the proposal except one, who was baptized with the name Lourenço, and was accompanied to the scaffold by a priest carrying a crucifix. This one was hanged, some were blown from the mouths of cannons, and the others were put to death with exquisite torture. Only Manhoesa was left living of all the men that were captured.

From Sena Barreto sent one of the Portuguese residents to the monomotapa to propose an alliance. A messenger went in advance to ascertain whether he would be received in a manner becoming the representative of the king of Portugal, because in that capacity he would not be at liberty to lay aside his arms, to prostrate himself upon the ground, and to kneel when addressing the chief, as was the ordinary custom when natives or strangers presented themselves. Some Mohamedans were at the great place when the messenger arrived, and they tried to induce the monomotapa not to see the envoy except in the usual manner. They informed him that the Portuguese were powerful sorcerers, who, if permitted to have their own way, might bewitch and even kill him by their glances and their words. The chief therefore hesitated for some days, but in the end he promised that the envoy might present himself in the Portuguese manner, and would be received with friendship.

Barreto's agent then proceeded to the monomotapa's kraal. He had several attendants with him, and before him went servants carrying a chair and a carpet. The

itely ı it. lived elgos f the own uese after lship sible osed hich y the ngrel lship used lying

the ooms were at to itted Arab plied

being

the rs to vord. the who

carpet was spread on the ground in front of the place where the monomotapa was reclining with his councillors and great men half surrounding him, the chair was placed upon it, and the Portuguese official, richly dressed and armed, took his seat in it, his attendants, also armed, standing on each side and at his back. The European subordinate and the greatest of all the South African chiefs were there in conference, and the European, by virtue of his blood, assumed and was conceded the higher position of the two.

After some complimentary remarks from each, the envoy, through his interpreter, introduced the subject of his mission, which he said was to obtain the grant of a right of way to the gold mines of Manika and Butua, and to form an alliance against the chief Mongasi-(variously written by the Portuguese Omigos, Mongas, and Monge),-the hereditary enemy of the Makalanga. The real object of Barreto's expedition, the seizure of the gold mines in the Kalanga country itself, was kept concealed. The monomotapa, as a matter of course, was charmed with the proposal of assistance against his enemy. The tribe of which Mongasi was the head occupied the right bank of the Zambesi from above Tete nearly down to Sena, but did not reach quite to the river through all that distance. Its territory was small compared with that over which the Kalanga clans were spread, but its men were brave and fond of war, and to the Portuguese it was not certain which of the two was really the more powerful, Mongasi or the monomotapa himself. The condition of things indeed was somewhat similar to that in the same country three centuries later, except that Mongasi and his fighting

men were in power far below Lobengule and the Matabele bands.

ace

cil-

vas

sed

lso

The

uth

Iro-

ded

the

t of

t of

tua,

si—

igas,

nga.

e of

kept

urse,

ainst

head

bove

te to

was

anga

hd of

ch of

r the

deed

three

nting

The monomotapa was therefore ready to agree to everything that the envoy proposed. He promised to put a great army in the field against Mongasi, and he said that a way through his territory to the mines beyond would be open to the Portuguese at all times.

Upon the return of the envoy, Barreto proceeded up the river from Sena. He had lost by fever at that place a great many of those who had come from Portugal with such high hope less than a year before, among them his own son, and of the men with him some were barely able to walk. When he reached the point where he was to turn towards the mountain of the monomotapa, he found himself obliged to form a camp on an island in the river, and to leave there his sick and all the superfluous baggage and stores, for there was no possibility of proceeding farther with a heavily encumbered column. An officer named Ruy de Mello was placed in charge of this camp.

With his force now reduced to five hundred and sixty infantry, twenty-three horsemen, and a few gunners with five or six pieces of artillery, Barreto turned away from the river. His baggage was borne by camels and asses. The column marched onward for ten days, the men and animals suffering greatly at times from want of water. The soldiers lived chiefly on beef, which they grilled on embers or by holding it on rods before a fire, but often they were so exhausted with the heat and fatigue that they were unable to eat anything at all. Their spirits, however, revived when on the eleventh day

they came in sight of Mongasi's army, which was so large that the hillsides and valleys looked black with men.

Barreto immediately arranged his soldiers in a strong position resting on a hill, and awaited an attack, but none was made that day. All night the troops were under arms, getting what sleep they could without moving from their places, but that was little, for the natives at no great distance were shouting continuously and making a great noise with their war drums. At dawn the sergeant-major, Pedro de Castro, was sent out with eighty picked men to try and draw the enemy on. This manœuvre succeeded. The natives rushed forward in a dense mass, led by an old female witchfinder with a calabash full of charms, which she threw into the air in the belief that they would cause the Portuguese to become blind and palsied. So implicitly did the warriors of Mongasi rely upon these charms, that they carried riems to bind the Europeans who should not be killed. Barreto ordered one of his best shots to try to pick the old sorceress off, and she fell dead under his The natives, who believed that she was immortal, fire. were checked for an instant, but presently brandishing their weapons with great shouts, they came charging on.

Then, with a cry of Sant Iago from the Portuguese, a storm of balls from cannons and arquebuses and unwieldy firelocks was poured into the dense mass, which was shattered and broken. Barreto now in his turn charged, when the enemy took to flight, but in the pursuit several Portuguese were wounded with arrows. Fearing that his men might get scattered, the general caused the recall to be sounded almost at once, so that

145

) large ien. strong k. but were ithout or the uously s. At ent out my on. orward er with the air uese to id the at they not be try to der his mortal, dishing harging

uguese, es and mass, v in his t in the arrows. general so that within a few minutes from its commencement the action was over.

The horsemen were then sent out to inspect the country in front. They returned presently with intelligence that there was a large kraal close by, so the general resolved to occupy it as soon as the men were a little rested and had broken their fast. About ten o'clock the expedition reached the kraal, which was nearly surrounded by patches of forest, but possession was hardly taken when the natives in great numbers were seen approaching. There was just time to tear out some stakes and bushes from the cattle fold and form a kind of breastwork at the sides of the field guns, when Mongasi's army, arranged in the form of a crescent with its horns extended to surround the position, was upon the little European band. It was received as before with a heavy fire, which was kept back until the leading rank was within a few feet, and which struck down the files far towards the rear. The smoke which rolled over the Europeans and hid them from sight was regarded by the Bantu with superstitious fear, it seemed to them as if their opponents were under supernatural protection, and so they fled once more. They were followed some distance, and a great many were killed, but the Portuguese also suffered severely in the pursuit, for when Barreto's force came together again it was found that more than sixty men were wounded and two were dead. Of the enemy it was believed that over six thousand had perished since dawn that morning, though very probably this estimate was much in excess of the actual number.

The progress of the expedition was now delayed by

K

the necessity of establishing a hospital. Fortunately the site of the captured kraal was a good one, and water was plentiful close by. But at daylight on the sixth day after their arrival the natives attacked them again. On this occasion the Europeans were protected with palisades, which the Bantu were unable to pass, though they continued their efforts to force an entrance until an hour after noon. Their losses under these circumstances must have been very heavy, and they were so disheartened that they accepted their defeat as decisive and sent a messenger to beg for peace.

Barreto's position at this time was one of great difficulty. He was encumbered with sick and wounded men, the objective point of his expedition was far away, his supply of ammunition was small, and his slaughter cattle were reduced to a very limited number. Yet he spoke to Mongasi's messenger in a haughty tone, and replied that he would think over the matter : the chief might send again after a couple of days, and he would then decide.

In less than a week from this time a council of war was held, when there was but one opinion, that the only hope of safety was in retreating without delay. The expedition therefore turned back towards the Zambesi, and so great were the sufferings of the men for want of food on the way that they searched for roots and wild plants to keep them alive. At length the bank of the river was reached, and a canoe was obtained, with which a letter was sent to Ruy de Mello, who was in command of the camp on the island. That officer immediately despatched six boat loads of millet and

other provisions, and thus the exhausted soldiers and camp attendants were saved.

While Barreto was in the field the monomotapa had given no assistance, but as soon as Mongasi's power was broken by the Portuguese, the Makalanga fell upon their prostrate enemy, and completed his destruction. The jurisdiction over eleven little kraals in the immediate neighbourhood of Tete was then ceded by the Kalanga chief to the captain of that fort, and this was the sole recompense for all the lives that had been lost and the treasure that had been expended in the attempt to get possession of the gold mines of the interior.

Barreto saw but one slight chance of recovery from his disasters. It was believed that silver was found somewhere on the northern bank of the Zambesi above Tete,-the exact locality was uncertain,-and as the native tribes in that direction were too weak to offer much resistance, he resolved to go in search of the place. Accordingly he crossed the river, and for several days marched upward. At first there was no difficulty in obtaining food, as the natives brought abundance for sale. A week after he set out, however, he reached people who were less friendly, but he easily overcame the opposition which they offered, and burned a couple of kraals. A despatch now reached him from Mozambique, in which he was informed that his presence there was urgently needed, as the captain Antonio Percira Brandão, whom he had left in command of that station during his absence, was acting treacherously towards him. He therefore appointed Vasco Fernandes Homem temporary leader of the

cely and the hem cted pass, ance hese they efeat for

great inded away, ighter let he e, and chief would

of war it the delay. s the en for roots h the ained, io was officer t and

expedition, and proceeded in haste to the head quarters of his government.

Homem marched some distance farther, and then, finding that as he advanced the natives abandoned their kraals and fled, he built a fort of wood and earth, in which he stationed a garrison of two hundred men under the captain Antonio Cordoso d'Almeida, and with the remainder of the force he returned to Sena.

The natives now went back to their kraals, but kept away from the fort. After a time provisions began to fail, so D'Almeida sent out a raiding party that secured a quantity of millet and a few cattle. Some of the natives after this asked for peace, and terms were agreed upon, but when a band of soldiers left the fort to explore the country, it was attacked, and only a few men got back again. The place was then surrounded, and the siege was maintained until the provisions were exhausted, when the Portuguese tried to cut their way out, but were all killed.

After putting matters right at Mozambique, and appointing Fernando de Monroy provisional captain of that station, Barreto returned to Sena with re-inforcements of men and supplies. The evil tidings that awaited him there greatly affected him, though for six or seven days he busied himself in making arrangements for a renewal of the campaign. Then, after an angry meeting with Father De Monclaros, in which he told the friar that God would bring him to account for all the lives lost through his counsel as to the route, the captain general took to his bed, and without any sign of disease died in great distress of mind. In India and in his native country he was regarded as

a man of high ability, but South Africa destroyed his reputation, as it has destroyed that of many others since. He was buried beside his son, Ruy Nunes Barreto, in the little church¹ of S. Marçal at Sena, but the remains of both were subsequently removed to Portugal.

Upon opening the sealed instructions issued by the king to provide for such an occurrence, it was found that Vasco Fernandes Homem was named as his successor, with full power and authority as governor and captain general over all the coast from Cape Guardafui to Cape das Correntes. By the advice of Father De Monclaros, Homem gave up the project in hand, and with all the men and stores of every kind proceeded to Mozambique.

Shortly after he reached that place, an officer named Francisco Pinto Pimentel arrived there from India on his way home. This officer expressed the utmost astonishment at his having abandoned an enterprise which the king had resolved should be carried out, and for which reinforcements were constantly being sent from Portugal. The advice of Father De Monclaros, he said, would not serve as an excuse, because the friar was not supposed to be acquainted with military matters.

¹ I use the word church, though there was no proper building for the purpose of public worship in Sena in 1570. The Portuguese word *ermida* was then used to signify not only a hermitage, but a little temporary structure with a shrine, where people went to say their prayers. *Igreja*, proper'y a church, was often used in the same sense. In a structure of this kind Barreto was buried. When a place was provided with a resident clergyman, a proper building was erected, but this of course took time.

ters

heir rth, men vith

cept a to ured the were fort only then the the

and otain orcethat r six ungeer an which count the thout . In ed as

Homem then resolved to resume the effort to get possession of the gold mines, and to make his base of operations the point that had been recommended by the council of officers in 1569. A fleet of coasting vessels was therefore collected, in which he transported his men and materials of war to Sofala.

Previous to this time the Kalanga tribe had split into four sections, independent of each other. The way in which the Tshikanga section, occupying the district of Manika, broke asunder from the main body has already been related. A further separation took place in the following manner. Two sons of the paramount chief during their father's lifetime were entrusted with the government of clans, and upon his death refused to acknowledge as their superior their half brother who claimed to be the great heir, but about whese legitimate right there must have been some uncertainty, or otherwise he must have been a weakling. One of the seceders, Sedanda by name, governed the clan living on the coast between the Sabi and Sofala rivers, and the other, named Kiteve, was the head of the clan living along the Sofala and occupying the territory as far north as the Tendankulu river. The great heir retained the title of monomotapa and the government of the remainder of the Kalanga people, but the sections here named were for ever lost to him and his successors. Thereafter war was frequent between the newly formed tribes, and when Homem arrived at Sofala he found the Kiteve and Tshikanga chiefs at variance with each other.

Having mustered his force, which consisted of five hundred fighting men, the Portuguese captain general

sent presents to the Kiteve chief, and requested a free passage to the Tshikanga territory, but met with a refusal. The Bantu rulers always objected to intercourse between white people and the tribes beyond their own, because they feared to lose their toll on the commerce which passed through their territories, and they were also apprehensive of strangers forming an alliance with their enemies.

Homem made no scruple in marching forward without the chief's permission, and when the Kiteves attempted to oppose him with arms, a discharge of his artillery and arquebuses immediately scattered them. They had not the mettle of the gallant warriors of Mongasi. Without attempting to make a second stand, the whole tribe fled into a rugged tract of country, taking their cattle with them, and leaving no grain that the invaders could find. Homem marched on to their zimbabwe, which consisted of thatched huts, to which he set fire. Two days later he reached the Tshikanga territory. There he was met by men bringing a present from the chief, who was delighted at the overthrow of his enemy, and who gave him a warm welcome.

The Portuguese force went on to the great place, where a camp was formed, the utmost good feeling being shown on both sides. After a short rest Homem and some of his principal men visited the mines, but were greatly disappointed. They had expected to find the precious metal in such abundance that they could take away loads of it, instead of which a number of naked blacks carrying baskets of earth from a deep cavity were seen, with some others washing the earth

get base by ting rted

plit The dishas lace unt vith ised ther 1CEe nty, e of lan ers. clan y as heir ient the and een l at s at

five eral

152 THE PORTUGUESE IN SOUTH AFRICA.

in wooden troughs and after long and patient toil extracting a few grains of gold. They at once concluded that it could be of no advantage for them to hold the country. An agreement was therefore made with the Tshikanga chief that he should do everything in his power to facilitate commerce with his people, and for that purpose should allow Portuguese traders or their agents to enter his country at any time, in return for which the captain of the fort at Sofala was to factor him a yearly present of two hundred squares of cotton cleib

The expedition went no farther. As soon as his people were refreshed, Homem set out again for the coast, without attempting to penetrate to the territory of the monomotapa. On the way messengers from the Kiteve chief met him, and begged for peace, so an agreement was made with them similar in terms to the one concluded with the owner of Manika. The value of the two hundred squares of cloth which each of the chiefs was to receive yearly was estimated at £5 12s. 6d. of our money.

There was no other return for the large expenditure that had been incurred. Homem retired to Mozambique with his force considerably reduced by fever, and the survivors in a state of despondency. Nothing more disastrous had yet happened to the Portuguese in the East than these unsuccessful attempts to get possession of the South African gold fields.

CHAPTER V.

toil cona to ade ing ple, ders , in was ares

his

ast, the

eve

ient

one e of

the 6d.

que the nore the sion EVENTS IN SOUTH-EASTERN AFRICA FROM THE FAILURE OF BARRETO'S EXPEDITION TO THE APPEARANCE OF THE DUTCH IN THE EASTERN SEAS.

CHAPTER V.—Contents.

First mission to natives of South Africa-Retirement of the missionaries from the Tonga country - Re-establishment of the mission-Baptism of the monomotapa - Murder of the father Goncalo da Silveira-Arrival of friars of the Dominican order-Occupation of various stations by the Dominicans-Establishment of hospitals by the order of St John of God-Small impression made on the Bantu by missionary teaching-Loss of the galleon S. João-Terrible sufferings of the shipwrecked people-Death of Dona Leonor de Sepulveda -Loss of the ship S. Thome-Devotion to duty of the frisr Nicolau do Rosario-Wreck of the ship Santo Alberto in Algoa Bay-Friendly conduct of a Hottentot chief-Overland journey of the shipwrecked people to Delagoa Bay-Account of the native tribes along the southeastern coast of Africa-Condition of the Portuguese factories at the close of the sixteenth century-Trading stations in the Kalanga country-Devastations by savage hordes north of the Zambesi-Destruction of Tete and Sena by the Mazimba-Murder of the frisr Nicolau do Rosario - Defeat of a Portuguese army under Pedro de Sousa-Conclusion of peace with the Mazimba-Condition of Portugal at the close of the sixteenth century-Effect of the introduction of slaves-General corruption in the eastern governments-Construction of Fort S. Sebastião at Mozambique.

CHAPTER V.

EVENTS IN SOUTH-EASTERN AFRICA FROM THE FAILURE OF BARRETO'S EXPEDITION TO THE APPEARANCE OF THE DUTCH IN THE EASTERN SEAS.

THE Portuguese occupation of South-Eastern Africa during the sixteenth century might be arranged under three headings: the period of conquest, the period of expansion of commerce, and the period of missionary enterprise, as these events were successively the leading features for a time. The state carried on wars after the close of the first of these periods, and we shall yet see a few individuals of the nation engaged in a conflict as venturesome as any of former days, but the famous exploits of the fleets and armies were ended when the century was still young. The commerce, too, of the Portuguese nation had passed its zenith before that fatal day in August 1578 when their young and gallant king Sebastião was killed in battle with the Moors. And now a time of intense religious zeal had set in, and the enterprise of missionaries surpassed that of either soldiers or traders.

It is true that the conversion of the heathen to Christianity was from the very beginning of the Portuguese conquests kept in view by the authorities of the Roman catholic church, but India offered a larger and more

ssionsionlo da ion of als by ntu by ferings -Loss lau do riendly recked southat the alanga nbesihe friar dro de ortugal ction of ruction

promising field to the Franciscans, Dominicans, and other long-established orders, and there were no men to spare for the enlightenment of the barbarous tribes between the Zambesi and the bay of Lourenço Marques. Even the garrison of Sofala was very irregularly provided with a chaplain, and Sena and Tete were left altogether without one.

At this time, however, the Society of Jesus, the greatest and most zealous of all the missionary orders of the Roman catholic church, was rapidly rising in importance. In 1541 its first agents—the celebrated Francisco Xavier, the father Micer Paulo, and the lay brother Francisco de Monsilhas—proceeded to India, and very shortly they were followed by many others.

In the Jesuit college at Coimbra in 1543 a young man of noble parentage, named Gonçalvo da Silveira, a native of Almeirim on the Tagus, sought admission for the purpose of completing his education. Shortly afterwards he entered the order, and in 1556 was sent to Goa. There he became conspicuous for his zeal and general ability, and it was mainly owing to his exertions that the magnificent church of S. Thomé was built in the capital of Portuguese India.

On one of the voyages of the little vessel that went yearly from Mozambique to Inhambane to purchase ivory, a son of the Tonga chief was induced to visit the principal settlement of the Europeans in Eastern Africa. It was the custom to treat such persons with much attention, in order to secure their friendship, and the young chief was greatly pleased with the favours that he received. In course of time he professed his belief in Christianity, and was baptized with all the pomp that

and nen ibes ues. proleft

the eders g in rated a lay ndia, rs. oung ra, a on for after-Goa. meral that n the

went chase it the frica. much d the hat he ief in p that was possible in the church of S. Gabriel, the captain of Mozambique being one of his godfathers. When the vessel made her next voyage he returned to Inhambane, and induced his father to send a request to the Portuguese authorities that he might be supplied with missionaries. This request was forwarded to Goa, which since 1538 had been provided with a bishop, in whose spiritual jurisdiction Mozambique was included until January 1612, when by a bull of Pope Paul V it was created a separate see.

The matter was referred to the Provincial of the Jesuits at Goa, with the result that the fathers Gonçalvo da Silveira and André Fernandes, with the lay brother Costa, were directed to proceed to South-Eastern Africa, and attempt to convert the natives there to Christianity. Da Silveira was the head of the party, and was intrusted by the viceroy with friendly messages and presents for the Tonga chief and the monomotapa. On the 13th of January 1560 the missionaries sailed from Chaul.

They reached Mozambique safely, and just as the yearly vessel was about to leave for Inhambane. Two interpreters were secured, who went on with them. They had hardly landed at Inhambane when Silveira had a severe attack of fever, which compelled him to remain with the trading party for a time, but he sent his companions on to the Tonga chief's great place, which was near the mouth of a river about thirty leagues to the northward. As soon as he was able to travel he followed.

Upon their arrival, the mission party—the first in South Africa—witnessed a striking instance of the nature of the heathenism they had come to destroy.

A son of the chief had just died, and the witchfinder had pointed out an individual as guilty of having caused his death by treading in his footprints, whereupon the man accused was tortured and killed. They found, too, people in the last stages of sickness abandoned by every one, even their nearest relatives, who feared that death—the invisible destroyer—might seize them as well as the decrepit, if they were close at hand when he came.

Having delivered the complimentary message of the viceroy and his present, the missionaries were very well treated. Huts were given to them to live in, and they were supplied with abundance of food. They commenced therefore without delay to exhort the people to become Christians. There is a custom of the Bantu. with which they were of course unacquainted, not to dispute with honoured guests, but to profess agreement with whatever is stated. This is regarded by those people as politeness, and it is carried to such an absurd extent that it is often difficult to obtain correct information from them. Thus if one asks a man, is it far to such a place ? politeness requires him to reply it is far, though it may be close by. The questioner, by using the word far, is supposed to be under the impression that it is at a distance, and it would be rudeness to correct him. They express their thanks for whatever is told to them, whether the intelligence is pleasing or not, and whether they believe it or not. Then, too, no one of them ever denies the existence of a Supreme Being, but admits it without hesitation as soon as he is told of it, though he may not once have thought of the subject before,

nder ving here-Fhey banwho seize hand f the

well they comole to antu. ot to ment those bsurd ormafar to is far, using ession ess to atever ing or 00, no preme as he ght of The missionaries must have been deceived by these habits of the people, for they were convinced that their words had taken deep root, and within a very short time they baptized the whole of the residents of the kraal. The chief received the name Constantino, his principal wife Catherina, and his sons and councillors the names of leading Portuguese nobles. It is not easy to analyse the thoughts of those uncultured barbarians, but certainly what they understood by this ceremony must have been something very different from what the missionaries understood by it.

After a sojourn of only seven weeks at the Tonga chief's kraal, Silveira returned to Inhambane, leaving behind him the other members of the mission and what he believed to be an infant Christian community. From Inhambane he proceeded to Mozambique in the trading vessel, preparatory to visiting the monomotapa.

Soon after his departure, however, Father Fernandes and the lay brother Costa came to learn that the converts were altogether indisposed to lay aside their old customs. They would not abandon polygamy, and were greatly offended with the preaching of the missionaries against it. They had a custom also—which still exists—that when a man died leaving childless wives, his brothers should take those women and raise up a family for him, and this the missionaries denounced to their great annoyance. At length matters reached a climax. There was a drought in the country, and the chief Constantino, who was the rainmaker of the tribe, went through the ordinary ceremonies to obtain a downpour. For doing this Father Fernandes openly and fearlessly rebuked him before his people, with the

result that an order was issued for no one to have any further communication with the white men. From that moment they were utterly isolated. People would talk at them, but not to them, they heard themselves spoken of as sorcerers and their prayer-books termed bewitching matter, but none would listen to them, or answer questions, or sell them food.

Under these circumstances the only thing to be done was to retire. They made their way as best they could to Inhambane, and thence to Mozambique, where they took passage to India. And thus, in less than two years from its commencement, the first mission to natives in South Africa was broken up. It was resumed a few years later by other members of the Society of Jesus, but no permanent conquests for Christianity were made by it.

On the 18th of September 1560 Gonçalo da Silveira left Mozambique for the Kalanga country. He was accompanied by six Portuguese, one of whom, Antonio Dias by name, was a competent interpreter. The vessel in which he was a passenger touched at the mouth of the Kilimane, and then proceeded to the southern branch of the Zambesi, up which she sailed to Sena. The Portuguese and Indian Christians at this place were without a resident clergyman, so the missionary stayed some weeks to minister to them. Here an additional interpreter was engaged, and was sent in advance to the monomotapa to ask permission for the party to visit the great place. Upon his return with a favourable reply, they embarked in boats going up the river, for they wished to touch at Tete on the Here also, as there was no resident clergyway.

any From yould elves rmed m, or

done could they two n to was f the s for

lveira was tonio The t the o the led to t this o the them. l was ission return going n the lergyman, Father Silveira ministered to the Christian residents.

Tete was the real point of departure for the Kalanga chief's kraal. Native carriers were engaged here, and the party then proceeded onward, all on foot, but forming quite a little caravan. The road was long, and food became so scarce that they were glad to get any kind of edible wild plants, but on the 26th of December they reached their destination in safety.

At the kraal of the great chief there was living at this time a Portuguese adventurer named Antonio Coiado, one of a class of men met with then as now, who, while retaining affection for the country of their birth, were perfectly at home among barbarians. Coiado had ingratiated himself with the monomotapa, and was a councillor of rank and principal military authority in the tribe. He was deputed by the chief to wait upon the guests, to bid them welcome as messengers from the viceroy of India, and to offer their leader a present of gold dust, cattle, and female slaves, as a token of friendship. Silveira declined the present, but in such a way as not to give offence, and shortly afterwards the great chief admitted him to an interview.

He was received with all possible honour as an ambassador from the viceroy of India, who, from accounts of the Portuguese that had previously visited the great place, was believed to be a potentate of enormous wealth and power. The message of friendship and the present which he brought gave great satisfaction. Food and huts for himself and his retinue were offered and accepted with thanks, but the African

chief was surprised when the missionary so anlike all other white men he had met, courteously declined to receive the gold and female companions pressed upon him.

The same mistake was made here as at the Tonga kraal, the missionary addressed the people, they professed to believe what he said, and forthwith he baptized them. Within one month from the date of his arrival all this happened. The monomotapa received the name Sebastião, and his principal wife Maria. Some three hundred of his councillors, attendants, and followers were baptized at the same time.

The chief evidently thought his visitors would not make a long stay, and he was very willing to entertain them for a few weeks and please them to the best of his ability, but shortly after his baptism he began to get weary of their presence. Some Mohamedan refugees from Mozambique, who were staying with him, took advantage of his growing coldness towards the white people to persuade him that Silveira was a mighty sorcerer. They reminded him of the loss of the presents which the Arob sheikh of Sofala had made to his predecessors before the arrival of Da Nhaya, and they told him exaggerated tales of the ill treatment which the blacks on the Mozambique coast had sustained from the Portuguese. In the end they so worked upon his credulity and his fear that he sent an order to Silveira to leave the country.

But this the missionary refused to do, though he must have realised that by remaining there his life would be in danger, for he gave some articles that he

163

regarded as sacred to Coiado, with an injunction to preserve them from injury. In the belief that he was making converts he was willing to face death, and presently he baptized fifty individuals who expressed a desire to become Christians. This was regarded by the monomotapa as a defiance of his authority, and in his wrath he issued orders to a party of men who strangled Silveira and the whole of the newly baptized, 16th of March 1561. The dead body of the missionary was cast into a river.

A drought of some duration occurred not long afterwards, and was followed by a great plague of locusts. Coiado and other Portuguese now persuaded the chief that these evils were consequences of the murder of Silveira, so he caused the Mohamedans who had poisoned his mind towards the missionary to be put to death.

The Jesuits were not the men to be disheartened by the ill success of their first effort to convert the barbarians of South-Eastern Africa. They did not attempt to re-occupy the Kalanga country for many years after this date, because the Dominicans established missions there, but farther north and south they were very active. From their college in the old fort at Mozambique they went forth, and in course of time visited every kraal from the Sabi river to St Lucia Bay. They did not build stone churches, which would have been of little service among clan when seldom occupied any locality longer than a few years, but structures that could easily be removed, like the huts of the people among whom they were labouring. That they endured hardships and privations of every kind,

ike ned pon

nga hey he of apa wife lors, ame

not tain st of n to edan with ards as a f the e to and nent sus-V 80 nt an n he

life

t he

hunger, thirst, exposure to heat, fatigue, and fever, need hardly be said: it was the initial part of their duty, as they understood it, to suffer without complaint. But the condition of the southern Bantu tribes was such that anything like improvement was well nigh impossible. Wars and raids were constant, for an individual to abandon the faith and customs of his forefathers was regarded as treason to his chief, and sensuality had attractions too strong to be set aside.

Some friars of the Dominican order entered the country south of the Zambesi with Barreto's expedition. They found the Europeans and mixed breeds at the factories without the ministrations of chaplains, and sadly ignorant in matters spiritual. In the little building at Sena which the inhabitants had put up to be used as a place for prayer, the friars were shocked to see a picture of the Roman matron Lucretia, which had been hung over the shrine in the belief that it was a portrait of St Catherine, and they of served with much surprise that no one made any distinction between fast and feast days.

The failure of Barreto's attempt to get possession of the gold mines threw missionary enterprise, as well as everything else, back for a time in the country along the Zambesi. But the Dominican order, which was doing a large work in India, now resolved to add South Africa to its field of labour. In 1577 two of its members—Jercuymo do Couto and Pedro Usus Maris — came from Goa to Morambique, and founded a convent, in which six or seven of the brethren afterwards usually resided. This was the centre from which their missions were gradually established along

the East African coast. South of the Zambesi the stations of Sofala, Sena, and Tete were occupied.

The friars turned their attention first to the nominal Christians, and succeeded in effecting some improvement in the condition of that class of the inhabitants, most of whom, however, continued to live in a way that ministers of religion could not approve of. They next applied themselves to the conversion of the Bantu, but did not meet with the success which they hoped for, though they baptized a good many individuals. It was hardly possible for them to make converts except among those who lived about the forts as dependents of the white people, and who were certainly not the best specimens of their race. The work of the Dominicans was thereafter so bound up with the political history of the country that we shall presently meet with them again.

These two orders—the Jesuits and the Dominicans continued their labours in Southern Africa throughout the seventeenth and during the first half of the eighteenth century. Towards the close of this period they had the assistance of other workers. In 1540 St John of God, a Spaniard, established in Granada an order for attending upon the sick. In 1682 this order took upon itself the care of the hospital at Mozambique, and half a century later founded several establishments of its own along the Zambesi. It provided the best medical attendance and the most careful nursing for the sick, combined with religious instruction and consolation.

But notwithstanding all these efforts, and instances —as we shall hereafter see—of individuals being raised

ed as out ch osnal ers ity

the ion. the and ildo be ked hich it it rved

s.ion well long was add of its Maris ed a afterfrom along

from barbarism to a level with Europeans, little or no impression was made on the great mass of the people. With the decay of the missionary orders they were left without pastors to look after them even before 1773, when by a papal brief the Jesuits were suppressed. and then it was proved that the most advanced of the Bantu were not able to stand alone. In the terribly destructive wars which swept over the country, a great many professing Christians must have perished, and those that remained alive fell back to the belief of their remote ancestors. In the middle of the present century a traveller came to a kraal on one of the streams that flow into the Zambesi, and was informed by the occupants that they were Christians. But excepting a few perverted ceremonies which they observed, there was nothing to show that they differed in any way from others of their race, and they were absolutely ignorant of the doctrines of Christianity. Within a hundred years from the time when European teachers left them, they had lost all knowledge of what their ancestors had acquired during nearly two centuries of training.

Of the southern Bantu tribes a good deal of knowledge was obtained during the sixteenth century by persons whose vessels were lost on the coast, some of whom underwent almost incredible suffering before their restoration to the society of civilised men. The most notable shipwrecks south of Sofala were those of the *S. João*, the *S. Thomé*, and the *S. Alberto*, and in all the records of naval disasters none will be found to surpass the first of these in the hardships endured by the unfortunate people.

The S. Jodo was a great galleon laden with a very valuable cargo, which left India early in 1552 to return to Portugal. She had nearly five hundred souls on board, exclusive of her crew, and, as was usual at that time, an officer of high rank who was going home was in command. The master of the ship directed the working, and the pilot pointed out the course, but the captain-in this instance Manuel de Sousa de Sepulveda -gave instructions in such matters as what ports they were to put into and when they were to sail, and he preserved discipline and exercised general control. The captain De Sepulveda was accompanied by his wife, Dona Leonor, a young and amiable lady of noble blood, two little sons, and a large train of attendants and slaves, male and female.

On the 12th of March, when only seventy-five miles from the Cape of Good Hope, the galleon encountered a furious gale, and soon a very heavy sea was running, as is usually the case when the wind and the Agulhas current oppose each other. All sail was taken in, and as the ship would not lie to, she was put before the wind under bare poles. The upper pintles of the rudder now broke, so that she would not steer, but broached to, and rolled her masts overboard. For many days the gale continued, and those on board every moment expected death. At last the wind moderated, the sea became calmer, and a spare yard was set up as a jury mast. The intention of the captain was to try to reach Sofala or Mozambique.

Before long, however, another gale came on, the rudder, which had been repaired, was lost altogether, and great waves broke over the galleon, that lay in the

no ple. rere 773, sed. the ibly reat and f of sent the med But they ered were nity. pean what uries now-

y by ne of efore The se of nd in nd to d by

trough of the sea like a helpless log of wood. She was drifting towards the coast, from which there were no means of keeping her. On the 18th of June she was close to the land somewhere near the mouth of the Umtamvuna river, when an anchor, which was let go, held her from striking.

The officers now resolved to get all the people and as much food as possible to land, to save the cargo, and break from the ship materials for building a large boat, which could be sent to Mozambique for aid. Only two little skiffs were left on board the galleon. These were got out, and during three days some people and provisions were conveyed to the shore in them. But on the third day they were swamped and lost, when the people in the wreck, in utter despair, cut the cable, and let her drift till she struck. In less than an hour the *S. João* broke into fragments. Over a hundred men and women were lost in the surf, and many of those who reached the land alive were badly bruised.

All hope of getting timber and tools to build a boat was now lost, and only a small quantity of food was secured. As soon therefore as the bruised people were sufficiently recovered to travel, the whole party set out to try to walk along the shore to the river of Lourenço Marques. To that place a small vessel was sent every year from Mozambique to barter ivory, and the only faint chance of preserving their lives that remained to the shipwrecked people was to reach the river and find the trading party. They had seen some Kaffirs on the hills before they set out on that terrible journey, and had heard those barbarians shouting to each other,

but had not been able to get near or to communicate with them.

Was

no

was the

go,

d as

and boat.

two

vere

pro-

t on the

ıble.

lour dred

any adly

boat

was

were

out

enço

very only

ined

and

s on

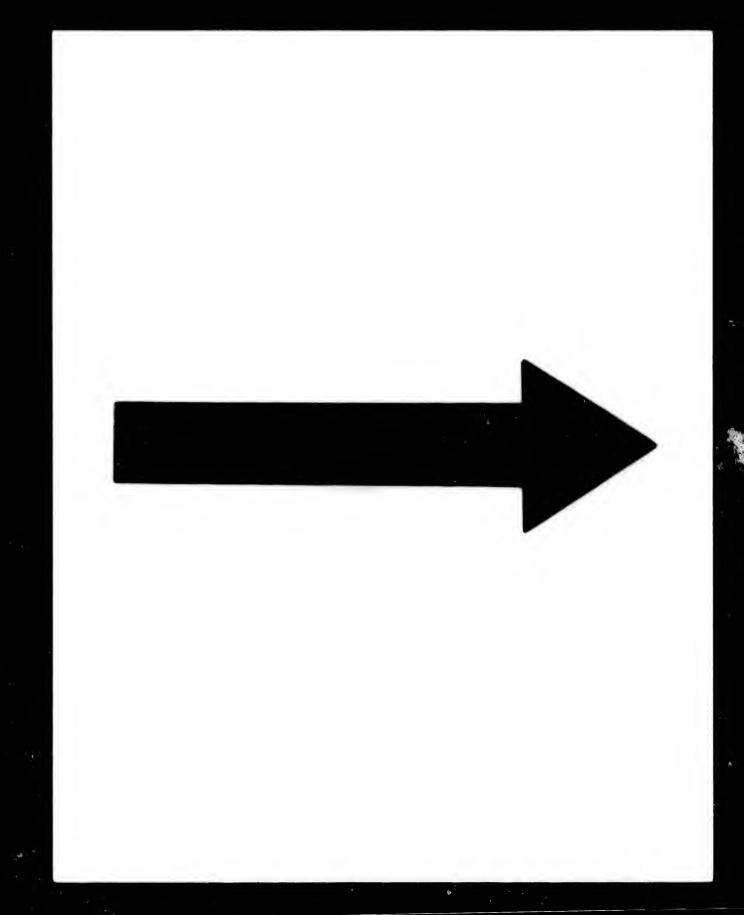
ney,

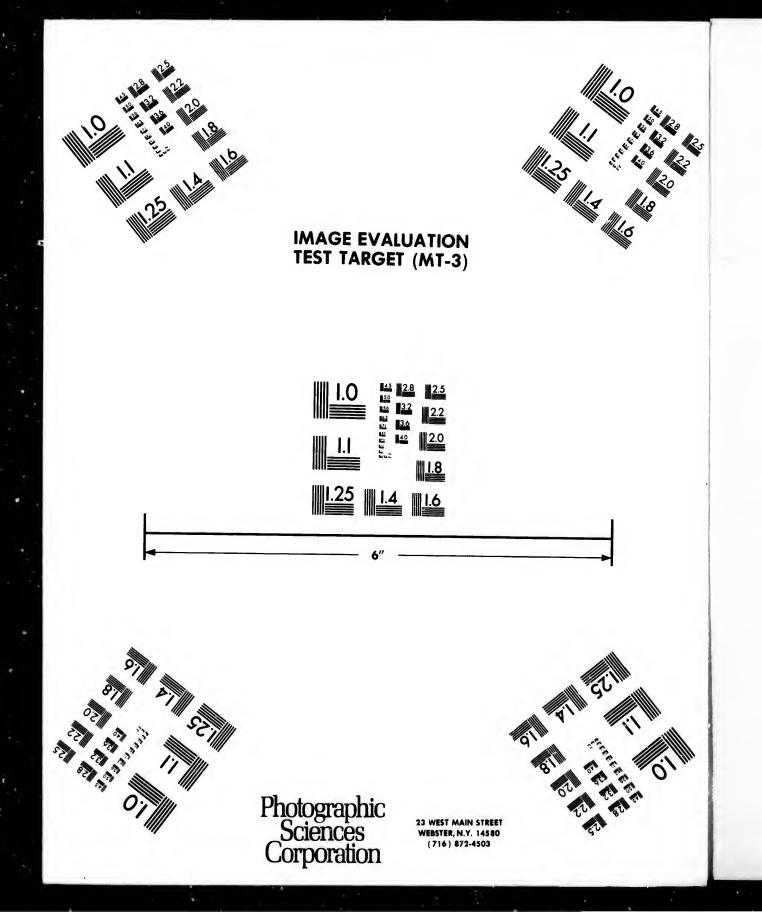
ther,


It was the 6th of July when they left the scene of the wreck. At the end of the month they were only ninety miles from it, for they had been obliged to make many detours in order to cross the rivers. Their sufferings from thirst were at times greater than from cold, hunger, and weariness combined. Of all the party Dona Leonor was the most cheerful, bidding the others take heart, and talking of the better days that were to come. They eked out their little supply of food with oysters and mussels, and sometimes they found quite an abundance of fish in pools among the rocks at low tide.

And now every day two or three fell behind exhausted, and perished. To add to their troubles, bands of Kaffirs hovered about them, and on several occasions they were attacked, though as they had a few firelocks and some ammunition, they were easily able to drive their assailants back. At the end of three months those who were in advance reached the territory of the old chief of Inhaka, whom Lourenço Marques and Antonio Caldeira had named Garcia de Sá, and whose principal kraal was on the bank of the Umfusi river, which flows into Delagoa Bay. This chief received them in a friendly manner, supplied them with food and lodging, and sent his men out to search for those who were straggling on behind. In return, he asked for assistance against a neighbouring tribe with which he was at war. De Sepulveda sent an officer and twenty men to help him, with whose aid he won a victory.

Garcia de Sá wished the white people to remain with him, and he warned them against the chief Ofumo, who







lived in front, but as soon as they were well rested and had recovered their strength, they resolved to push on. They had crossed the Maputa river when some natives who had bartered ivory with the Portuguese traders informed them that the vessel had sailed for Mozambique a few days previously. The intelligence caused the captain Manuel de Sousa de Sepulveda to become demented, and his brave wife, Dona Leonor, who had borne all the troubles of the journey so cheerfully, was plunged by this new misfortune into the greatest distress.

They should now have turned back and remained with the friendly Inhaka chief until the following year, but for some unassigned reason—possibly because they may have hoped that the vessel would put into the river Manisa-they pushed on. They were reduced to one hundred and fifty souls, all told, when they crossed the Lourenço Marques, and entered the territory of the chief Ofuma, of whom Garcia de Sá had warned them. The chief professed to regard them with favour, and promised to supply them with food, but said they must entrust him with the care of their arms while they were in his country, as that was one of his laws. Dona Leonor objected to this, but the males of the party complied with the chief's demand, in the belief that by doing so they would secure his friendship. As soon as they were in a defenceless condition he caused them to be robbed of everything that they had, even of their clothing, and drove the whole party away, absolutely naked, from his kraals.

Dona Leonor, who had fought like a tigress when the savages were tearing her garments from her, sat down

on the ground with her two little boys, her demented husband, and a few faithful slaves beside her. One of the children was the first to die. They scraped a hole in the ground and buried the body, and soon afterwards the other child and the sorely afflicted mother also died. The two corpses were in the same manner committed to the earth, and then the party separated. De Sepulveda was never seen again. Three of the slave women wandered away until they came in contact with people who had dealings with the Portuguese ivory traders at Inhambane, and by them they were helped to reach that station. There they found eleven other slaves and eight Portuguese of their party, and as the boat that was sent yearly from Mozambique arrived about the same time, the twenty-two survivors of all those that had sailed in the S. João were saved.

They reached Mozambique on the 25th of May 1553. Diogo de Mesquita, who was then captain of the settlement, sent a little vessel to search along the coast, but no trace of any of the lost people could be found.

In January 1589 the ship S. Thomé sailed from Cochim for Portugal. No vessel so richly laden had left the Indian seas for many years, but so widespread was corruption among the officials of all classes that she was very insufficiently furnished with tackling, though an ample supply was charged for in the accounts against the royal treasury. The captain, Paulo de Lima, had his wife with him, and there was a lady passenger on board, Dona Joanna de Mendoza, a widow, who was taking her only child, a little girl eight years of age home to be educated in a convent. The officers were desirous of reaching the island of St Helena before any

ested push some guese l for gence la to conor, heero the

ained year, they o the ed to ossed of the them. and they while laws. party at by on as them their utely

n the down

172

of the other vessels which left Cochim at the same time, and so they pressed on sail, even in a heavy sea which was encountered off the coast of Natal. The result was that the ship sprang a leak, and was seen to be going down. There was a boat of unusual size on deck, and this was provisioned and got into the water. Then a scramble took place, each man striving to fight his way to the boat, until she was pushed off from the ship's side and drifted to a distance. It was found that a hundred and ten individuals were in her. Her gunwales were almost level with the water, so a number of men were thrown out to lighten her.

The captain's wife and the widow De Mendoza found themselves in the boat, they scarcely knew how, but the agony of the widow was intense, for her child was in the sinking ship, and rescue was impossible. There was a Dominican friar, Nicolau do Rosario by name, on board the *S. Themé*, and those in the boat shouted to him to jump overboard and swim to them, when they would pick him up, but he would not leave the ship until he had attended to the spiritual needs of those who were about to die. When that was done, he sprang into the sea, swam to the boat, and was taken in, just as the *S. Thomé* went down.

The boat reached the coast of the territory now called Tongaland, which was then occupied by the Makomata tribe. The weather being fine and the wind fair, there was no difficulty in running up to Elephant Island on the eastern side of the bay of Lourenço Marques, where were found the huts used by the traders when they came to the bay to obtain ivory. The island was without inhabitants at the time. Here the

boat was destroyed by fire, and the unfortunate people were attacked by fever, of which many of them died. The whole party would have perished if some natives on the mainland had not seen the smoke from a fire and gone across the bay to ascertain who made it.

The Inhaka chief was then communicated with, and he sent canoes to take the Portuguese to his kraal, where he treated them very kindly. Most of them went from Delagoa Bay overland to Sofala, but some, among whom were the two ladies, remained nearly a year at the chief's kraal, waiting for the coming of the trading vessel from Mozambique. At length they heard that she was in the Maputa river, so they proceeded to that locality in canoes furnished by the chief, and found the trader Jeronymo Leitão with his companions bartering ivory. Their troubles were now over, for they had been accustomed to discomfort so long that the accommodation afforded by the pangaio appeared to them luxurious.

The Santo Alberto, on her homeward passage from India, sprang a leak and became waterlogged, in which condition on the 24th of March 1594 she went ashore on the African coast near Penedo das Fontes, or the island of St Croix, in Algoa Bay. Of those on board one hundred and twenty-five Portuguese and one hundred and sixty slaves got safely to land, and twenty-eight Portuguese and thirty-four slaves were drowned. Fortunately abundance of stores of all kinds, arms, ammunition, metal plates, and other articles were saved from the wreck.

On the same day some sixty natives made their appearance, and called to the shipwrecked people in a friendly tone. Their chief, a merry-faced man, quite

y sea The en to ze on water. fight m the l that Her so a found r, but d was

There

ie, on

ed to

they

ship

those

prang

ust as

same

now y the wind phant renço raders The e the

light in colour, stepped forward fearlessly, and presented two large-tailed sheep like those of Ormuz. This chief's name, as given by the Portuguese, was Luspance. He and his followers were covered with fur karosses.

Among the slaves that accompanied the Europeans from India were many Africans, and one of them must have belonged to some tribe living on the Hottentot border, for he could make himself understood by Luspance, and he also spoke the language of the Bantu of Mozambique. Another slave spoke the last-named language and also Portuguese, so that through two intermediary interpreters the Europeans could make their wants known to the Hottentot chief. And throughout one of the most remarkable journeys ever made in South Africa slaves of the party could always converse with the natives, a circumstance which tended greatly towards the safety of all.

The shipwrecked people resolved to proceed to the bay of Lourenço Marques, but instead of keeping along the shore as those of the *S. João* had done, they thought it better to turn inland in order to cross the rivers more easily. On the 3rd of April they commenced their journey. Luspance provided them with guides until they should reach the kraals of the next chief, and he sold them two cows and two sheep to take with them. They were well provided with arms and ammunition, and with suitable merchandise to purchase food. Everything was properly packed for carrying, and the party was arranged in the same manner as a trading caravan. There were two ladies with them, for whose use two light hammocks were taken, so that they could be carried by slaves when they were too fatigued to walk.

In this way the shipwrecked people travelled through several divisions of the present Cape Colony and the territories now termed Transkei, Tembuland, Griqualand East, Natal, Zululand, and Tongaland, until they came to Delagoa Bay. Not only had they sufficient food all the time, but they had one hundred and nine head of cattle when their long march was over. In three months they travelled over a thousand miles, though in a straight line the southern shore of Delagoa Bay is only seven hundred and fifty miles from the Rock of the Fountains, for the distance was greatly increased by detours. On the way they lost nine Europeans and ninety-five slaves, most of the latter from desertion. This wonderful success was due to its being the best time of the year for travelling, to their being too strong and too well armed to provoke attack, to their being provided with means to purchase food, and to their having slaves who could make themselves understood by the Bantu along the route.

At Delagoa Bay they found the trading vessel from Mozambique. She was not large enough to contain them all, but her Arab crew consented for payment to walk overland to Sofala, and with them went the slaves and twenty-eight Portuguese. Most of the Europeans of this party perished on the way. Eighty-eight Portuguese, including the two ladies, embarked in the trading vessel, and reached Mozambique in safety.

In all the region traversed by the crews of these three ships there was not a single tribe of the same name as any now existing. The people were of the same race, spoke dialects of the same language, had the same customs, but were differently grouped together.

nted nief's He eans

nust entot l by antued two nake And ever ways nded

the long ught nore heir intil l he hem. tion, ood. the ding hose buld ralk.

On the banks of the lower Limpopo lived the fierce and cruel Barumo tribe, one of whose clans had broken away from the paramount chief and settled on the northern bank of the river Lourenço Marques. It was by this clan that the unfortunate people of the S. João were so shamefully ill treated. There was a tribe called the Manisa along the river which yet bears that name, on the northern side of Delagoa Bay, and several of its clans lived farther westward. South-east of Delagoa Bay was the friendly Inhaka tribe. Joining them on the south were the Makomata, under a chief called Viragune by the Portuguese, whose kraals were scattered over the country from the coast ninety miles inland. Then came the Makalapapa, who lived on the northern side of St Lucia lagoon. South of them was a tribe termed the Vambe by the Portuguese, which was to a certainty the Abambo of Hlubi, Zizi, and other traditions, from whom Natal is still called Embo by the Bantu.

All the paramount chiefs of these tribes were termed kings by the Portuguese, and the territories in which they lived were described as kingdoms. In the same way the heads of kraals were designated nobles. Phraseology of this kind, so liable to lead readers into error, ended, however, with the so-called Vambe kingdom, as farther south there were no tribes of any importance, no chiefs with more than three or four kraals under their control, and to these a high-sounding title could not be given. The Pondo, Pondomisi Tembu, and Xosa tribes of our day were either not yet in existence as separate communities, or were little insignificant clans too feeble to attract notice.

Shortly before the close of the sixteenth century the Portuguese reached the summit of their power in Africa south of the Zambesi, but even then their actual possessions were very limited, though their influence was felt over an area of great extent. An account of the country at that time was given by the Dominican friar João dos Santos, who lived at Sofala from December 1586 to August 1590 and again for a few months before April 1595, and who spent the time from August 1590 to July 1591 at Sena and Tete.

Sofala was the principal military and trading station. The number of white people living there was very small, and consisted merely of the officers and some of the soldiers of the garrison, the factor who conducted the trade, two or three private individuals who were favourites of the native chief, another friar of the Dominican order,-João Madeira by name,-and himself. Garcia de Mello was then in command of the fort, which was the structure elected by Pedro da Nhaya, but repaired and strengthened in 1558, when Dona Catherina was regent for the child king Sebastião. There were two churches, the principal one-dedicated to Nossa Senhora do Rosario—just built. Dos Santos himself went with a party to the Pungwe river to cut the timber needed in its construction. The white people were leading very immoral lives, and the number of persons of mixed blood was considerable. These regarded themselves as Christians, but they were almost ignorant of the first principles of the faith, and so indifferent that it was very difficult to instruct them. There were some Indians also, who had been sent to Africa in the Portuguese service, and there were some

fierce oken the as by were d the e, on of its lagoa m on alled scatmiles n the ı was which , and Embo

erined which same obles. s into ambe f any four nding omisi ot yet little

Bantu converts. These nationalities combined numbered from three to four thousand souls, and beyond them direct jurisdiction by the Portuguese did not extend.

The condition of the Mohamedans has been described elsewhere. The Kiteve tribe was absolutely independent, and presents were frequently made to the chief to secure his favour.

Sofala was very seldom visited by a Portuguese ship. The coasting trade was carried on in vessels built by the so-called Arabs, and manned by black crews, who claimed to be Mohamedans, but really knew and cared very little about religion. These vessels brought goods from Mozambique, the centre of the East African trade, and took back whatever was procured in barter.

Dos Santos found that the Bantu were not disposed to embrace Christianity. They worshipped the spirits of their ancestors, and regarded their chief as a dcity, further they had a confused belief in a great God whom they termed Molungo, but to whom they never prayed, and in a devil, whom they termed Musuka. These latter ideas they might have derived from the Arabs, still they had not shown a greater inclination towards Mohamedanism than towards Christianity. The friars, however, must have expected too much from these people, for the number who professed to be converted to the white man's faith was really large. Within four years they baptized seventeen hundred individuals at Sofala, and the great majority of these must have been Bantu.

Tete, at the head of the navigation of the Zambesi, one hundred and eighty miles from Sena, was the settlement next in importance to Sofala. It was built on

179

ground five hundred feet above the level of the sea, but it was not a healthy place. It contained a stone fort, a church-dedicated to Sant Iago,-and a warehouse. The Portuguese residents, all told, numbered forty, but there were some six hundred Christians, chiefly Bantu converts, with a few Indians and mixed breeds. The captain of Tete still had authority over those eleven little Bantu clans that had been conquered by the monomotapa and then placed under his government. They brought all their cases of importance to the fort to be tried, and were in every respect submissive. Thus the captain of Tete was credited with having a native force of two thousand men under his command. This was the only place in Africa south of the Zambesi where the Portuguese actually exercised direct authority over any Bantu beyond the precincts of their factories.

Tete was the station from which the inland trade was carried on. From it goods were conveyed by native carriers to three places in the Kalanga territory, namely Masapa, Luanze, and Bukoto, at each which a Portuguese resided, who had charge of the local barter. Masapa was on the river Mansovo—now Mazoe,—about one hundred and fifty miles by road from Tete. Luanze was one hundred and five miles almost due south of Tete, between two little rivers which united below it and then flowed into the Mansovo. Bukoto was thirty miles from Masapa, thirty-nine miles from Luanze, and one hundred and twenty miles from Tete. It also was situated between two forks of a river.

The trader at Masapa was a diplomatic agent with the monomotapa, and had the title of Capitão das Portas. Through him passed the annual presents made by the

umond not

deitely the

ship. It by , who cared goods trade,

sposed spirits dcity, whom rayed, These Arabs. wards friars, eople, to the years Sofala, antu. mbesi. settleilt on

Portuguese to the great chief in return for the privilege of carrying on commerce with his people, when messengers were not sent specially for them to one of the forts. Masapa was close to the mountain called Fura, from the top of which there was believed to be a very extensive view over the Kalanga country, but no Portuguese was allowed to go up it, because, as they understood, the monomotapa did not wish his territory to be narrowly inspected.

Bukoto was a mere retail trading station, with nothing particular to note about it.

The trader at Luanze held a commission from the captain general, giving him authority over any white men who might appear in the country, and he was regarded also as a sub-chief of the monomotapa, who appointed him captain over a few natives.

At Sena there was a small fort, a church, and a warehouse from which itinerant traders among the Bantu were supplied. Including the garrison, this place had about fifty Portuguese residents. There were also some Indians, mixed breeds, and native converts, so that the Christians altogether numbered over eight hundred souls. The clans around were all Makalanga, and the Portuguese had no control whatever over them.

The monomotapa at this time, who bore also the title Mambo, was well disposed towards the Portuguese. He gave the Dominicans leave to establish missions in his country, and they had already put up three little buildings for places of prayer, at Masapa, Luanze, and Bukoto. They had not as yet, however, men to occupy these places permanently, but the friar who resided at Tete occasionally visited them. The white people never

vilege essenof the Fura, very Portuinderto be

othing

m the white e was a, who

Bantu ce had o some so that undred and the

he title se. He in his e buildze, and occupy ided at le never made a request from Mambo without accompanying it with a present—usually a piece of coarse dyed calico for himself and for his principal wife, whose name was Mazarira. This was the custom of the country, for no native could obtain an audience unless he presented an ox or a goat.

The form of oath used by the Makalanga was Ke Mambo, just as all Bantu still swear by their chief. This monomotapa had a great number of wives, and his children were distinguished from other natives by the term Manambo.

Dos Santos, in describing the country, speaks of a kingdom called Biri, which adjoined Manika, and of another kingdom called Sakumbe, which lay along the Zambesi west of Tete, but these were nothing more than the territories of chiefs of no great importance, though independent of the monomotapa. He mentions that while he was living at Sofala the Sedanda chief committed suicide, on account of his being afflicted with leprosy.

West of the country occupied by the Makalanga Bushmen were very numerous, consequently the territory there was vaguely termed Batua or Butua (Batwa), the Bantu name of those wild people. Little or nothing was really known of that part of Africa, however, for neither white man nor Arab had ever penetrated it. One circumstance shows that Bushmen were not its only inhabitants. When Dos Santos was living at Sofala some Portuguese cloth was brought from Angola by Bantu travellers to Manika, where a white man purchased it as a curiosity, and afterwards showed it to the friar. At that time the head waters of the

Zambesi were quite unknown, though the Portuguese were fairly well acquainted with the principal features of the interior of the continent farther north, through accounts obtained from natives. Owing to this circumstance their maps of Central Africa were tolerably correct, while those of South Africa were utterly misleading.

During more than twenty years the country north of the Zambesi had been a scene of widespread pillage and devastation. A vast horde of savages had made its appearance from somewhere in the interior of the continent, no one knew exactly where, and had spread like locusts over the territory along the coast. A small party of them crossed the Zambesi, and appeared near Tete, but Jeronymo de Andrade, captain of that fort, had no difficulty in driving them back, as the savages were so amazed at the effects of the fire from a few arquebuses that they fled without resistance. A little later the same captain drove away another party that had attacked a chief friendly to the Portuguese, and with the assistance of a band of Batonga warriors, slaughtered a large number of them.

The country as far north as Melinda was laid waste by the invading horde. At that place a large band made its appearance, but was almost exterminated by a force of thirty Portuguese and three thousand Bantu warriors that Mattheus Mendes de Vasconcellos, head of the trading station, got together to aid the Arab ruler.

In 1592 two sections of these savages were found on the northern bank of the lower Zambesi. One was called by the Portuguese the Mumbos, the other was the far-dreaded Mazimba. Dos Santos says the Mazimba

were cannibals, and there is no reason to doubt his assertion, for traditions concerning them are still current all over Southern Africa, in which they are represented as inhuman monsters, and their name is used generally to imply eaters of human flesh. The men were much stronger and more robust than Makalanga. They carried immense shields made of oxhide, and were variously armed with assagais, battle-axes, and bows and arrows.

One of the chiefs of the Mumbos, named Kizura, attacked a clan friendly to the Portuguese, and plundered the people. Thereupon Pedro Fernandes de Chaves, captain of Tete, called out his warriors, marched against Kizura, and killed him.

Just after this event, in 1592, a band of Mazimba crossed the Zambesi, and fell upon a kraal near Sena. André de Santiago, captain of the fort, with all the men he could muster proceeded to chastise the Mazimba, but found them so strong that he was obliged to entrench himself hastily on the northern bank of the river, and send to Tete for help. De Chaves with a hundred Portuguese and mixed breeds and his eleven vassal chiefs with their followers went at once to aid the Sena force. The Dominican friar Nicolau do Rosario, whose name has been mentioned before in connection with the wreck of the S. Thomé, accompanied the party as a chaplain. The Portuguese and mixed breeds were some distance in advance of the Bantu contingent, when they were surprised by the Mazimba, and everyone except the friar was killed. He, badly wounded, was taken prisoner, and was then fastened to a tree and made a target of till death came to his relief. The eleven Bantu chiefs, on ascertaining what had happened, immediately returned to Tete.

uguese eatures nrough ircumlerably y mis-

orth of ge and ade its e conspread small d near at fort, savages a few A little ty that se, and arriors,

d waste band d by a Bantu head of ruler. und on he was was the azimba

On the following day the Mazimba appeared before André de Santiago's entrenchment. Their chief was dressed in the murdered friar's robes, and they displayed in triumph the head of De Chaves and the limbs of the Portuguese who fell with him. De Santiago, who believed he could not maintain his position long, tried to get across the river to Sena, but was killed in the attempt with nearly all his followers. The two captains, the priest of Tete, and one hundred and thirty white men and mixed breeds had now perished. The Portuguese power on the Zambesi was for the time destroyed.

Pedro de Sousa, who was then captain general at Mozambique, made an attempt to restore the supremacy of the Europeans. With two hundred Portuguese, five hundred friendly blacks, and some artillery, he appeared at Sena in 1593, and, after forming a camp there, crossed the river to attack the Mazimba. But these savages had profited by the lessons learned from the white man, and had constructed a kind of fort, which, though rude, was strong enough to defy the assaults of the Portuguese. De Sousa tried to open an entrance into it with his cannon, but failed. Then he endeavoured to take it by storm, but when his men were crowded together close to it, the Mazimba hurled their barbed assagais and threw boiling water and burning fat upon them, till they fell back discomfited.

The eaptain general was two months beyond the Zambesi without effecting anything. Intelligence now reached him that the camp at Sena was in danger, so he set out to return to it. On the way the Mazimba attacked him, and, after killing many of his men, took

efore

was

dis-

the

De

his

ena,

his

and

eds

the

l at

acy

five

red

ere,

iese

 \mathbf{the}

ich,

of

nce

ea-

ere

leir

ing

the

ice

er,

ba

ok

his artillery and the greater part of his baggage. He and the remnant of his army escaped to Sena with difficulty.

There he was gladdened by receiving a message from the victorious chief, with an offer of peace upon condition that the Portuguese should not again interfere in matters that only concerned Bantu tribes. The Mazimba, he was informed, had no desire to quarrel with the white people, and had acted in self defence throughout the war. The captain general was only too pleased to accept the proposal. He returned to Mozambique, and the stations at Sena and Tete were again occupied as before the disturbances.

As the monopoly of the commerce of the East which Portugal had now enjoyed for a century was about to be wrested from her, a brief account of the condition of the country at this time is necessary. The dynasty of Avis had passed away. João III, son of Manuel the Fortunate, died in 1557, leaving as his heir his grandson Sebastião, a boy three years of age. Dona Catherina, widow of the deceased king, became regent, but five years later retired to her native Spain, which she had always loved better than Portugal. The cardinal Dom Henrique, younger brother of João III, then became regent until 1568, when Sebastião, though still a mere child, being under fifteen years of age, assumed the government as an almost absolute monarch. The boy king was chivalrous and brave, but obstinate and rash to the last degree, and during his short reign the kingdom rapidly declined in military strength. InAugust 1578, in an ill planned and worse conducted

expedition against the Moors of Northern Africa, which he commanded in person, he fell in battle, and his whole army—the entire force of the country—perished. His successor was the cardinal Dom Henrique, an imbecile old man, who died in January 1580, and with him the house of Avis became extinct.

The succession to the throne was disputed, but in April 1581 Filippe II of Spain added Portugal to his dominions, nominally as an independent kingdom with all its governmental machinery intact as before, really as a subordinate country, whose resources he drew upon for his wars in the Netherlands. To outward appearance Portugal might seem to occupy a more impregnable position after such a close union with her powerful neighbour, but it was not so in reality. The enemies of Spain now became her enemies also, her factories and fleets were exposed to attack, and she received no assistance in defending them.

The little kingdom had been drained of men, and was completely exhausted. It must be remembered that she never was in as favourable a condition for conducting enterprises requiring large numbers of sailors and soldiers as the Netherlands were at a later date. She had no great reservoir of thews and muscles to draw from as Holland had in the German states. Spain was behind her, as the German states were behind the Netherlands, but Spain found employment for all her sons in Mexico and Peru. Portugal had to depend upon her own people. She was colonising Brazil and Madeira too, and occupying forts and factories on the western coast of Africa as well as on the shores of the eastern seas. Of the hosts of men—

the very best of her blood—that went to India and Africa, few ever returned. They perished of fevers or other diseases, or they lost their lives in wars and shipwrecks, or they made homes for themselves far from their native land.

To procure labourers to till the soil of her southern provinces slaves were introduced from Africa. In the year 1441 Antão Gonçalves and Nuno Tristão brought the first home with them, and then the doom of the kingdom was sealed. No Europeans have ever treated negroes so mildly as the Portuguese, or been so ready to mix with them on equal terms. But even in Estremadura, Alemtejo, and the Algarve it was impossible for the industrious European and the indolent African to labour side by side, and so all of the most enterprising of the peasant class moved away. The slaves, on embracing Christianity, had various privileges conferred upon them, and their blood became mixed with that of the least energetic of the peasantry, until a new and degenerate stock was formed. To find the true descendants of the Portuguese heroes of the sixteenth century, one must not look among the lower classes of the southern and larger part of the country now.

Further, corruption of the grossest kind was prevalent in the administration everywhere. The great offices, including the captaincies of the factories and forts, were purchased from the favourites of the king. Such offices were held for three years, and the men who obtained them did their utmost to make fortunes within that period. They were like the monomotapa of the Kalanga tribe, no one could approach them to

hich his shed. , an with

it in b his with eally upon pearnable verful emies tories ed no

, and bered n for rs of later iscles tates. were ment l had hising and as on

obtain anything without a bribe in his hand, every commercial transaction paid them a toll. They had not yet sunk in the deep sloth that characterised them at a later date, but they lived in a style of luxury undreamed of in the early days. Oftentimes the people in their governments were in insurrection against them, as was the case at Sena in 1601, when the inhabitants rose in revolt against the magistrate Lourenço de Brito.

In India many of the fortresses had fallen into partial decay, and commerce was declining. With a strange fatality, instead of keeping up the strength of places which were of real value, the principal military expenditure during recent years had been upon a new fort of the first class at Mozambique. It was evident that sooner or later other Europeans would try to make their way to the East, and the Portuguese seemed to think that if they were impregnable at their refreshment station, they would be able to block the road. They did not consider that another station could be formed to outrival theirs, nor did they realise that by a bolder course of navigation, such as some of their own sea captains had already adopted, Mozambique would be left far out of the Indian route.

The captain of this island still had authority over the other factories on the African coast, but, as before Barreto's time, he had again become subordinate to the viceroy of India. The new fortress, named S. Sebastião, was commenced in 1558, but was not completed until towards the close of the century. It was erected on the eastern extremity of the island, to

189

command the anchorage and ships passing to and from it. The stronghold was quadrangular in shape, of great height, and on its ramparts from eighty to a hundred guns could be mounted. The want of fresh water was its principal defect, but this was remedied in course of time by the construction of enormous eisterns within the walls, which contained an ample supply to last from one rainy season to another.


This was the condition of matters in Portugal, in India, and on the East African coast, when other and hostile flags appeared beyond the Cape of Good Hope, and the gigantic commercial monopoly was menaced with destruction.

very had hem xury ople hem, ants de

into

;h a ngth pal been que. eans the regable ther hey i as ted, lian ver ore to S.

m-It to



CHAPTER VI.

APPEARANCE OF THE FRENCH, ENGLISH, AND DUTCH IN THE EASTERN SEAS.

CHAPTER VI.—Contents.

First voyages of the French to India-Circumnavigation of the globe by Sir Francis Drake-Travels of Ralph Fitch in India-Voyage of Thomas Candish-First visit of Englishmen to South Africa-Efforts of the Dutch to find a new route to the East-Journey of Jan Huyghen van Liuschoten-First voyage of Dutch ships past the Cape of Good Hope-Renaming of several places on the South African coast-Creation of the Netherlands East India Company-Destruction by the Dutch of the Portuguese power in the Indian islands-Unsuccessful siege of Mozambique by Steven van der Hagen-Unsuccessful siege of Fort S. Sebastião by Paulus van Caerden-Destruction of the town of Mozambique by Van Caerden-Use made of Table Bay by Dutch fleets-Creation of the English East India Company-Use made of Table Bay by English fleets-Proceedings of the commodores Fitzherbert and Shillinge in Table Valley-Efforts to unite the English and Dutch East India Companies-Murder of Europeans by Hottentots in Table Valley-Visit of the Hottentot Cory to England --Landing of English criminals in Table Valley.

CHAPTER VI.

APPEARANCE OF THE FRENCH, ENGLISH, AND DUTCH IN THE EASTERN SEAS.

THE French were the first to follow the Portuguese to The earliest known ship under their flag that India. passed round the Cape of Good Hope was one fitted out at Dieppe, which reached Diu in July 1527. She had a crew of forty Frenchmen, but was commanded by a Portuguese named Estevão Dias Brigas d'Alcuna, who had fled from his native country on account of misdeeds committed there, and had taken service with the strangers. The captain of Diu regarded this ship with great hostility, and as he was unable to seize her openly, he practised deceit to get her crew into his power. Professing friendship, he gave D'Alcuna permission to trade in the Portuguese territory, but took advantage of the first opportunity to arrest him and his crew. They were handed over as captives to a neighbouring Mohamedan ruler, and all who did not embrace Islam came to an evil end.

A little later three French ships, fitted out by merchants of Rouen, reached India, but avoided the Portuguese settlements, and nothing was known at Goa of their proceedings except what was told by a

he globe oyage of -Efforts Huyghen of Good coaston by the successful successful on of the Bay by Use made nmodores nite the peans by England

sailor who was left behind at Madagascar and was afterwards found there. This expedition was almost as unsuccessful as the preceding one. The ships were greatly damaged in violent storms, and with difficulty got back to Europe.

From that time until 1601 there is no trace of a French vessel having passed the Cape of Good Hope. Then two ships were sent out by a Bretagne company, and reached the Maldives safely, but were subsequently lost, and their commander was unable to return home until ten years had gone by.

In 1617 the first successful expedition to India under the French flag sailed from a port in Normandy, and from that date onward ships of this nation were frequently seen in the eastern seas. But the French made no attempt to form a settlement in South Africa, and their only connection with this country was that towards the middle of the seventeenth century a vessel was sent occessionally from Rochelle to collect a cargo of sealskins and oil at the islands in and near the present Saldanha Bay.

The English were the next to appear in Indian waters. A few individuals of this nation may have served in Portuguese ships, and among the missionaries, especially of the Society of Jesus, who went out to convert the heathen, it is not unlikely that there were several. One at least, Thomas Stephens by name, was rector of the Jesuit college at Salsette. A letter written by him from Goa in 1579, and printed in the second volume of Hakluyt's work, is the earliest account extant of an English voyager to that part of the world. It contains no information of importance,

195

The famous sea captain Francis Drake, of Tavistock in Devon, sailed from Plymouth on the 13th of December 1577, with the intention of exploring the Pacific ocean. His fleet consisted of five vessels, carrying in all one hundred and sixty-four men. His own ship, named the *Pelican*, was of one hundred and twenty tons burden. The others were the Elizabeth, eighty tons, the Marigold, thirty tons, a pinnace of twelve tons, and a storeship of fifty tons burden. The last named was set on fire as soon as her cargo was transferred to the others, the pinnace was abandoned, the Marigold was lost in a storm, the *Elizabeth*, after reaching the Pacific, turned back through the straits of Magellan, and the Pelican alone continued the voyage. She was the first English ship that sailed round the world. Captain Drake reached England again on the 3rd of November 1580, and soon afterwards was made a knight by Queen Elizabeth on board his ship. The *Pelican* did not touch at any part of the South African coast, but there is the following paragraph in the account of the voyage :----

"We ran hard aboard the Cape, finding the report of the Portuguese to be most false, who affirm that it is the most dangerous cape of the world, never without intolerable storms and present danger to travellers who come near the same. This cape is a most stately thing, and the fairest cape we saw in the whole circumference of the earth, and we passed by it on the 18th of June."

In 1583 four English traders in precious stones, acting partly on their own account and partly as agents for merchants in London, made their way by the Tigris and the Persian gulf to Ormuz, where at that time people of various nationalities were engaged

l was almost s were ficulty

e of a Hope. npany, uently home

under ly, and were French Africa, as that vessel cargo ar the

Indian y have onaries, out to e were ne, was letter in the iccount world.

in commerce. John Newbery, the leader of the party, had been there before. The others were named Ralph Fitch, William Leades, and James Story. Shortly after their arrival at Ormuz they were arrested by the Portuguese authorities on the double charge of being heretics and spies of the prior Dom Antonio, who was a claimant to the throne of Portugal, and under these pretences they were sent prisoners to Goa. There they managed to clear themselves of the first of the charges, Story entered a convent, and the others, on finding bail not to leave the city, were set at liberty in December 1584, mainly through the instrumentality of the Jesuit father Stephens and Jan Huyghen van Linschoten, of whom more will be related in the following pages. Four months afterwards, being in fear of ill-treatment, they managed to make their escape from Goa. After a time they separated, and Fitch went on a tour through India, visiting many places before his return to England in 1591. An account of his travels is extant in Hakluyt's collection. but there is not much information in it, and it had no effect upon subsequent events.

Thomas Candish sailed from Plymouth on the 21st of July 1586, with three ships—the *Desire*, of one hundred and twenty tons, the *Content*, of sixty tons, and the *Hugh Gallant*, of forty tons—carrying in all one hundred and twenty-three souls. After sailing round the globe, he arrived again in Plymouth on the 9th of September 1588, having passed the Cape of Good Hope on the 16th of May.

The first English ships that put into a harbour on the South African coast were the *Penelope*, *Merchant*

Royal, and Edward Bonaventure, which sailed from Plymouth for India on the 10th of April 1591, under command of Admiral George Raymond. This fleet put into the Watering Place of Saldanha at the end of July. The crews, who were suffering from scurvy, were at once sent on shore, where they obtained fresh food by shooting wild fowl and gathering mussels and other shell-fish along the rocky beach. Some natives had been seen when the ships sailed in, but they appeared terrified, and at once moved inland. Admiral Raymond visited Robben Island, where he found seals and penguins in great numbers. One day some hunters caught a native, whom they treated kindly, making him many presents and endeavouring to show him by signs that they were in want of cattle. They then let him go, and eight days afterwards he returned with thirty or forty others, bringing forty oxen and as many sheep. Trade was at once commenced, the price of an ox being two knives, that of a sheep one knife. So many men had died of scurvy that it was considered advisable to send the *Mcrchant Royal* back to England weak handed. The *Penelope*, with one hundred and one men, and the Edward Bonaventure, with ninety-seven men, sailed for India on the 8th of September. On the 12th a gale was encountered, and that night those in the Edward Bonaventure, whereof was captain James Lancasterwho was afterwards famous as an advocate of Arctic exploration, and whose name was given by Bylot and Baffin to the sound which terminated their discoveries in 1616—saw a great sea break over the admiral's ship, which put out her lights. After that she was never seen or heard of again.

party, Ralph hortly by the being o was these e they arges, nding ty in tality n van n the ng in their l, and many . An ction. ad no 21st

f one s, and ll one round 9th of Hope

ur on rchant

It was not by Englishmen, however, though they visited India at this early period, but by the Dutch, that the Portuguese power in the East was overthrown. That power was like a great bubble, but it required pricking to make it burst, and our countrymen did not often come in contact with it. Sir Francis Drake indeed, who was utterly fearless, went wherever he chose, and opened fire upon all who attempted to interfere with him, but his successors, whose object was profit in trade, were naturally more cautious. The Indies were large, and so they avoided the Portuguese fortresses, and did what business they could with native rulers and people.

The merchants of the Netherlands had been accustomed to obtain at Lisbon the supplies of Indian products which they required for home consumption and for the large European trade which they carried on, but after 1580, when Portugal came under the dominion of Filippe II of Spain, they were shut out of that market. They then determined to open up direct communication with the East, and for that purpose made several gallant but fruitless efforts to find a passage along the northern shores of Europe and Asia. When the first of these had failed, and while the result of the second was still unknown, some merchants of Amsterdam fitted out a fleet of four vessels, which in the year 1595 sailed to India by way of the Cape of Good Hope. Before this date, however, a few Netherlanders had visited the eastern seas in the Portuguese service, and among them was one in particular whose writings had great influence at that period and for more than half a century afterwards.

Jan Huyghen van Linschoten was born at Haarlem, in the province of Holland. He received a good general education, but from an early age he gave himself up with ardour to the special study of geography and history, and eagerly read such books of travel as were within his reach. In 1579 he obtained permission from his parents, who were then residing at Enkhuizen, to proceed to Seville, where his two elder brothers were pushing their fortunes. He was at Seville when the cardinal king Henrique of Portugal died, leaving the succession to the throne in dispute. The duke of Alva with a strong Spanish army won it for his master, and shortly afterwards Linschoten removed to Lisbon, where he was a clerk in a merchant's office when Filippe made his triumphal entry and when Alva died.

Two years later he entered the service of a Dominican friar, by name Vicente da Fonseca, who had been appointed by Filippe primate of India, the see of Goa having been raised to an archbishopric in 1557. In April 1583, with his employer he sailed from Lisbon, and after touching at Mozambique arrived at Goa in September of the same year. He remained in India until January 1589. When returning to Europe in the ship Santa Cruz from Cochim, he passed through a quantity of wreckage from the ill-fated S. Thomé, which had sailed from the same port five days before he left, and he visited several islands in the Atlantic, at one of which-Terceira-he was detained a long time. He reached Lisbon again in January 1592, and eight months later rejoined his family at Enkhuizen, after an absence of nearly thirteen years. From this

they Dutch, arown. quired id not Drake ver he interet was The uguese native

accus-Indian mption carried er the out of direct urpose find a d Asia. e result ants of hieh in ape of Netheruguese whose nd for

date his name is inseparably connected with those of the gallant spirits who braved the perils of the polar seas in the effort to find a north-eastern passage to China.

Early in 1595 the first of Linschoten's books was published, in which an account is given of the sailing directions followed by the Portuguese in their navigation of the eastern waters. This was followed in 1596 by a description of the Indies, and by several geographical treatises drawn from Portuguese sources, all illustrated with maps and plates. These were collected in a single large volume, and the work was at once received as a text-book, a position which its merits entitled it to occupy.

The most defective portion of the whole is that referring to South Africa: and for this reason, that it was then impossible to get any correct information about the interior of the continent below the Zambesi. Linschoten himself saw no more of it than a fleeting glimpse of False Cape afforded on his outward passage, and his description was of necessity based upon the faulty maps of the geographers of his time, so that it was full of errors. But his account of India and of the way to reach its several ports was so correct that it could serve the purpose of a guide-book, and his treatise on the mode of navigation by the Portuguese was thus used by the commander of the first Dutch fleet that appeared in the eastern seas.

The four vessels which left Texel on the 2nd of April 1595 were under the general direction of an officer named Cornelis Houtman. In the afternoon of the 2nd of August the Cape of Good Hope was seen, and next day, after passing Agulhas, the fleet kept

close to the land, the little *Duifke* sailing in front and looking for a harbour. On the 4th the bay called by the Portuguese Agoada de S. Braz was discovered, and as the *Duifke* found good holding ground in nine or ten fathoms of water, the *Mauritius*, *Hollandia*, and *Amsterdam* entered and dropped their anchors.

Here the fleet remained until the 11th, when sail was again set for the East. During the interval a supply of fresh water was taken in, and some oxen and sheep were purchased from natives for knives, old tools, and pieces of iron. The Europeans were surprised to find the sheep covered with hair instead of wool, and with enormous tails of pure fat. No women or habitations were seen. The appearance of the Hottentots, their clothing, their assagais, their method of making a fire by twirling a piece of wood rapidly round in the socket of another piece, their filthiness in eating, and the clicking of their language, are all correctly described; but it was surmised that they were cannibals, because they were observed to eat the half raw intestines of animals, and a fable commonly believed in Europe was repeated concerning their mutilation in a peculiar manner of the bodies of conquered enemies. The intercourse with the few natives seen was friendly, though at times each suspected the other of evil intentions.

A chart of the inlet was made,¹ from which it is seen to be the one now called Mossel Bay. A little

ose of polar China. s was sailing navired in everal ources, were k was ch its that hat it nation mbesi. eeting

ssage, 1 the

hat it

nd of

t that

d his

guese

Dutch

nd of

f an

bn of

seen,

kept

¹ It is attached to the original journals, now in the archives of the Netherlands. I made a copy of it on tracing linen for the Cape government, as it differs considerably from the chart in the printed condensed journal of the voyage.

island in it was covered with seals and penguins, some of each of which were killed and eaten. The variation of the compass was observed to be so triffing that the needle might be said to point to the north.

From the Watering Place of S. Braz Houtman continued his voyage to India, but it is not necessary to relate occurrences there. After his return to Europe several companies were formed in different towns of the Netherlands, with the object of trading to the East and wresting from the Portuguese that wealth which they were then too feeble to guard.

In the *Leeuw*, one of the ships sent out in 1598, and which put into the Watering Place of Saldanha for refreshment, the famous English seaman John Davis was chief pilot. He wrote an account of the voyage, in which he states that the Hottentots in Table Valley fell by surprise upon the men who were ashore bartering cattle, and killed thirteen of them. In his narrative Davis says that at Cape Agulhas the magnetic needle was without variation, but in his sailing directions, written after another voyage to India, he says: "At False Cape there is no variation that I can find by observing south from it. The variation of Cape Agulhas is thirty minutes from north to west. And at the Cape of Good Hope the compass is varied from north to east five and twenty minutes."

No fresh discoveries on the African coast were made by any of the fleets sent out at this time, but to some of the bays new names were given.

In December 1599 four ships fitted out by an association at Amsterdam calling itself the New Brabant Company sailed from Texel for the Indies, under

command of Pieter Both. Two of them returned early in 1601, leaving the *Vercenigde Landen* and the *Hof van Holland* under charge of Paulus van Caerden to follow as soon as they could obtain cargoes.

On the 8th of July 1601 Van Caerden put into the Watering Place of S. Braz on the South African coast, for the purpose of repairing one of his ships which was in a leaky condition. The commander, with twenty soldiers, went a short distance inland to endeavour to find people from whom he could obtain some cattle, but though he came across a party of eight natives he did not succeed in getting any oxen or sheep. A supply of fresh water was taken in, but no refreshment except mussels could be procured, on account of which Van Caerden gave the inlet the name Mossel Bay, which it has ever since retained.

On the 14th, the *Hof van Holland* having been repaired, the two ships sailed, but two days later, as they were making no progress against a head wind, they put into another bay. Here natives were found, from whom the voyagers obtained for pieces of iron as many horned cattle and sheep as they could consume fresh or had salt to preserve. For this reason the commander gave it the name Flesh Bay.

On the 21st sail was set, but the *Hof van Holland* being found leaky again, on the 23rd another bay was entered, where her damages were repaired. On account of a westerly gale the ships were detained here until the 30th, when they sailed, but finding the wind contrary outside, they returned to anchor. No natives were seen, but the commander visited a river near by,

, some riation at the

utman cessary Europe wns of to the wealth

98, and ha for Davis voyage, Valley barterurrative needle ections, s: "At find by gulhas to east

e made to some

by an Brabant under

where he encountered a party from whom he obtained five sheep in exchange for bits of iron. In the river were numerous hippopotami. Abundance of fine fish having been secured here, the commander gave the inlet the name Fish Bay.

On the 2nd of August the ships sailed, and on the 27th passed the Cape of Good Hope, to the great joy of all on board, who had begun to fear that they would be obliged to seek a port on the eastern side to winter in.

On the 5th of May 1601 a fleet of three vessels, named the *Ram*, the *Schaap*, and the *Lam*, sailed for the Indies from Vere in Zeeland, under command of Joris van Spilbergen. On the 15th of November the fleet put into St Helena Bay, where no inhabitants were scen, though many fires were observed inland. The only refreshment procurable was fish, which were caught in great quantities.

On the 20th Spilbergen sailed from St Helena Bay, and beating against a head wind, on the evening of the 28th he anchored off an island, to which he gave the name Elizabeth. Four years later Sir Edward Michelburne termed it Cony Island, which name, under the Dutch form of Dassen, it still bears. Seals in great numbers, sea-birds of different kinds, and conies were found. At this place he remained only twenty-four On the 2nd of December he cast anchor close to hours. another island, which he named Cornelia. It was the Robben island of the present day. Here were found seals and penguins in great numbers, but no conies. The next day at noon Spilbergen reached the Watering Place of Saldanha, the anchorage in front

btained le river ne fish ve the

on the eat joy t they side to

vessels, led for and of ber the bitants inland. h were

a Bay, ing of e gave dward under great s were y-four ose to as the found conies. the front of Table Mountain, and gave it the name Table Bay, which it still bears.

The sick were conveyed to land, where a hospital was established. A few natives were met, to whom presents of beads were made, and who were understood to make signs that they would bring cattle for sale, but they went away and did not return. Abundance of fish was obtained with a seine at the mouth of a stream which Spilbergen named the Jacqueline, now Salt River; but, as meat was wanted, the smallest of the vessels was sent to Elizabeth Island, where a great number of penguins and conies were killed and salted in.

The fleet remained in Table Bay until the 23rd of December. When passing Cornelia Island, a couple of conies were set on shore, and seven or eight sheep, which had been left there by some previous voyagers, were shot, and their carcases taken on board. Off the Cape of Good Hope the two French ships which were afterwards wrecked at the Maldive islands were seen.

Spilbergen kept along the coast, noticing the formation of the land and the numerous streams falling into the sea, but was sorely hindered in his progress by the Agulhas current, which he found setting so strong to the south-westward that at times he could make no way against it even with the breeze in his favour. On the 17th of January 1602, owing to this cause, he stood off from the coast, and did not see it again.

The fleets sent out by the different small companies which had been formed in the chief towns of the Free Netherlands gained surprising successes over the

Portuguese in India, but as they did not work in concert no permanent conquests could be made. For this reason, as well as to prevent rivalry and to conduct the Indian trade in a manner the most beneficial to the people of the whole republic, the states-general resolved to unite all the small trading associations in one great Company with many privileges and large powers. The charter, or terms upon which the Company came into existence, was dated at the Hague on the 20th of March 1602, and contained forty-six clauses, the principal of which were as follow:—

All inhabitants of the United Netherlands had the right given to them to subscribe to the capital in as small or as large sums as they might choose, with this proviso, that if more money should be tendered than was needed, those applying for shares of over two thousand five hundred pounds sterling should receive lcss, so that the applicants for smaller shares might have allotted to them the full amounts asked for.

The chambers, or offices for the transaction of business, were to participate in the following proportion: that of Amsterdam one-half, that of Middelburg in Zeeland one-quarter, those of Delft and Rotterdam, otherwise called of the Maas, together one-eighth, and those of Hoorn and Enkhuizen, otherwise called those of the North Quarter or sometimes those of North Holland and West Friesland, together the remaining eighth.

The general directory was to consist of seventeen persons, eight of whom were to represent the chamber of Amsterdam, four that of Middelburg, two those of

the Maas, two those of the North Quarter, and the seventeenth was to be chosen alternately by all of these except the chamber of Amsterdam. The place of meeting of the general directory was fixed at Amsterdam for six successive years, then at Middelburg for two years, then at Amsterdam again for six years, and so on.

The directors of each chamber were named in the charter, being the individuals who were the directors of the companies previously established in those towns, and it was provided that no others should be appointed until these should be reduced by death or resignation: in the chamber of Amsterdam to twenty persons, in that of Zeeland to twelve, and in those of Delft, Rotterdam, Hoorn, and Enkhuizen each to seven. After that, whenever a vacancy should occur, the remaining directors were to nominate three qualified individuals, of whom the states of the province in which the chamber was situated were to select one.

To qualify an individual to be a director in the chambers of the North Quarter it was necessary to own shares to the value of $\pounds 250$ sterling, and double that amount to be a director in any of the other chambers. The directors were to be bound by oath to be faithful in the administration of the duties entrusted to them, and not to favour a majority of the shareholders at the expense of a minority. Directors were prohibited from selling anything whatever to the Company without previously obtaining the sanction of the states provincial or the authorities of the city in which the chamber that they represented was situated.

All inhabitants of the United Provinces other than

ork in e. For and to most ic, the trading many terms ce, was 02, and which

venteen hamber hose of

this Company were prohibited from trading beyond the Straits of Magellan, or to the eastward of the Cape of Good Hope, during the period of twenty-one years, for which the charter was granted, under penalty of forfeiture of ship and cargo. Within these limits the East India Company was empowered to enter into treaties and make contracts in the name of the statesgeneral, to build fortresses, to appoint governors, military commanders, judges, and other necessary officers, who were all, however, to take oaths of fidelity to the states-general or high authorities of the Netherlands, who were not to be prevented from making complaints to the states-general, and whose appointments were to be reported to the states-general for confirmation.

For these privileges the Company was to pay £12,500 sterling, which amount the states-general subscribed towards the capital, for the profit and at the risk of the general government of the provinces. The capital was nominally furnished in the following proportions: Amsterdam one-half, Zeeland one-fourth, the Maas one-eighth, and the North Quarter one-eighth; but in reality it was contributed as under:—

Amsterdam			•	£307,202	10	0
Zeeland			•	106,304	10	0
The Maas {	Delft		•	38,880	3	4
	Rotterda	m	•	14,546	16	8
The North	Quarter	∫I	Ioorn	22,369	3	4
Ine Rorbh		J	Enkhuizen	47,380	3	4
Total working capital				£536,683	6	8
The share of the states-general				12,500	0	0
Total nominal capital				£549,183	6	8

nd the cape of ars, for lty of its the er into statesvernors, cessary ths of of the l from whose general

12,500 scribed risk of capital rtions: Maas but in

The capital was divided into shares of $\pounds 250$ sterling each. The shares, often subdivided into fractions, were negotiable like any other property, and rose or fell in value according to the position of the Company at any time.

The advantage which the State derived from the establishment of this great association was apparent. The sums received in payment of import dues would have been contributed to an equal extent by individual traders. The amounts paid for the renewal of the charter-in 1647 the Company paid £133,333 6s. 8d. for its renewal for twenty-five years, and still larger sums were paid subsequently-might have been derived from trading licenses. The Company frequently aided the Republic with loans of large amount when the State was in temporary need, but loans could then have been raised in the modern method whenever necessary. Apart from these services, however, there was one supreme advantage gained by the creation of the East India Company which could not have been obtained from individual traders. A powerful navy was called into existence, great armed fleets working in unison and subject to the same control were always ready to assist the State. What must otherwise have been an element of weakness, a vast number of merchant ships scattered over the ocean and ready to fall a prey to an enemy's cruisers, was turned into a bulwark of strength.

In course of time several modifications took place in the constitution of the Company, and the different provinces as well as various cities were granted the privilege of having representatives in one or other of the chambers. Thus the provinces Gelderland, Utrecht,

and Friesland, and the cities Dordrecht, Haarlem, Leiden, and Gouda had each a representative in the chamber of Amsterdam; Groningen had a representative in the chamber of Zeeland; Overyssel one in the chamber of Delft, etc. The object of this was to make the Company represent the whole Republic.

Notwithstanding such regulations, however, the city of Amsterdam soon came to exercise an immoderate influence in the direction. In 1672 it was estimated that shares equal to three-fourths of the whole capital were owned there, and of the twenty-five directors of the local chamber, eighteen were chosen by the burgomasters of the city. Fortunately, the charter secured to the other chambers a stated proportion of patronage and trade.

Such was the constitution of the Company which set itself the task of destroying the Portuguese power in the East and securing for itself the lucrative spice trade. It had no difficulty in obtaining as many men as were needed, for the German states-not then as now united in one great empire-formed an almost inexhaustible reservoir to draw soldiers from, and the Dutch fisheries furnished an adequate supply of excellent seamen. It sent out strong and well armed fleets, capable of meeting any force the enemy had to oppose them, and of driving him from the open seas. The first of these fleets consisted of three large ships, commanded by Sebald de Weert, which sailed on the 31st of March 1602, and it was followed on the 17th of June of the same year by eleven large ships and a yacht, under command of Wybrand van Waerwyk.

The Company soon wrested from the Portuguese their

Iaarlem, in the entative ie chamnake the

the city noderate stimated e capital ectors of e burgosecured patronage

which set ver in the ice trade. as were w united haustible fisheries men. It pable of hem, and of these inded by of March ne of the ht, under

uese their

choicest possessions in the East, besides acquiring other valuable territory from native owners. Its dividends to the shareholders were enormous, owing largely to the spoil captured by its fleets. In one year they rose to seventyfive per cent of the paid-up capital, and for upwards of a century they averaged above twenty per cent.

But the Dutch, though they were soon in almost undisputed possession of the valuable Spice islands, were never able to eject the Portuguese from the comparatively worthless coast of South-Eastern Africa. That coast would only have been an encumbrance to them, if they had secured it, for its commerce was never worth the cost of its maintenance until the highlands of the interior were occupied by Europeans, and the terrible mortality caused by its malaria would have been a serious misfortune to them. It was out of their ocean highway too, for they steered across south of Madagascar, instead of keeping along the African shore. But they were drawn on by rumours of the gold which was to be had, and so they tried to make themselves masters of Mozambique, and with that island of all the Portuguese possessions subordinate to it.

On the 18th of December 1603 Steven van der Hagen left Holland for India with a strong armed fleet, consisting of the Vereenigde Provincien, Amsterdam, Dordrecht, Hoorn, and West Fricsland, each of three hundred and fifty tons burden, the Gelderland and Zeclandia, each of two hundred and fifty tons, the Hof van Holland, of one hundred and eighty tons, the Delft and Enkhuizen, each of one hundred and fifty tons, the Medenblik, of one hundred and twenty-five tons, and a despatch boat named the Duifken, of thirty tons burden.

In those days such a fleet was regarded as, and actually was, a very formidable force, for though there were no ships in it of the size of the great galleons of Spain and Portugal, each one was much less unwieldy, and had its artillery better placed. There were twelve hundred men on board, and the equipment cost no less than $\pounds 184,947$ 6s. 8d.

Van der Hagen arrived before Mozambique on the 17th of June 1604. Fort S. Sebastião contained at the time only a very small garrison, but it was considered too strong to be attacked, and the Dutch therefore proceeded to blockade the island. There was a carrack at anchor under the guns of the fort, waiting for some others from Lisbon to sail in company to Goa. The boats of the Dutch fleet cut her out, in spite of the heavy fire of the fort upon them. She had on board a quantity of ivory collected on the East African coast, but nothing else of much value.

On the 30th of June a small vessel from one of the factories, laden with rice and ivory, came running up to the island, and was too near to escape when she discovered her danger. She was turned into a tender, and named the *Mozambique*. Then, for five weeks, the blockade continued, without any noteworthy incident. On the 5th of August five pangaiosarrived, laden with rice and maize, and were of course seized. Three days later Van der Hagen landed on the island with one hundred and fifty men, but found no sign of hunger among the people, and saw that the prospect of their surrender was remote. He did no other damage than setting fire to a single house, and as night drew on he returned on board.

He was now anxious to proceed to India, so on the

ctually ere no in and id had undred s than

on the l at the sidered ore prorack at or some a. The of the board a n coast,

of the ag up to she disder, and ks, the ncident. with rice ys later hundred ong the nder was fire to a n board. o on the 12th of August he set fire to the captured carrack, and sailed, leaving the *Delft, Enkhuizen*, and *Duifken*, to wait for the ships expected from Lisbon. These vessels rejoined him, but without having made any prizes, before he attacked the Portuguese at Amboina and Tidor, and got possession of the Spice islands. In this manner the first siege of Mozambique was conducted, and failed.

The next attempt was in 1607. On the 29th of March of that year a Dutch fleet of eight large ships, carrying one thousand and sixty men, commanded by Paulus van Caerden, appeared before the island. The fortress was in a better condition for defence than when it was blockaded by Van der Hagen, as it had recently received from Goa an ample supply of munitions of war and a reinforcement of a hundred and fifty soldiers. Estevão de Ataide was in command.

Van Caerden, in the *Banda*, led the way right under the guns of the fortress to the anchorage, where two carracks and the Sofala packet were lying. A heavy fire was opened on both sides, but, though the ships were slightly damaged, as the ramparts of S. Sebastião were of great height and the Portuguese guns could not be depressed so as to command the Dutch position thoroughly, no one except the master of the *Ceylon* was wounded on that or the next day. The three Portuguese vessels were made prizes, after their crews had escaped to the shore.

On the 1st of April Van Caerden landed with seven hundred men and seven cannons, in order to lay siege to Fort S. Sebastião. He took possession of the town, and made the Dominican convent his headquarters, lodging

his people in the best houses. On the 6th his first battery was completed. All but the able-bodied blacks being considered an encumbrance by both combatants, the Dutch commander caused those who were living in the town to be transported to the mainland, and Ataide required those who were in the fort to leave it.

At this time a great galleon approached the island so close that the ships in the harbour could be counted from her deck, but put about the moment the Dutch flag was distinguished. Van Caerden sent four of his ships in pursuit, and she was soon overtaken. Her captain, Francisco de Sodre Pereira, a man worthy of a leading place in the history of naval heroes, made a gallant stand for the honour of his flag. The galleon was poorly armed, but he fought till his ammunition was all expended, and even then would not consent to surrender, though the ship was so riddled with cannon balls that she was in danger of going down. He preferred, he said to those around him, to sink with his colours flying. The purser, however, lowered the ensign without orders, and a moment afterwards the Dutch, who had closed in, took possession. The prize proved to be the Bom Jesus, from Lisbon, which had got separated from a fleet on the way to Goa, under command of the newly appointed viceroy, the count De Feira.

During the night of the 17th some of the garrison made a sortie, with the object of attempting to destroy the Dutch works, but were driven back after doing no more damage than wounding one man. And now fever and dysentery attacked Van Caerden's people. From his three completed batteries and his ships a fire was kept up on the fort, without any effect whatever, and

 $\mathbf{214}$

during the night of the 29th in a sortie five of his men were killed and many were wounded. A few days later, therefore, he resolved to raise the siege, and on the 6th of May he removed his cannon.

War in those days was carried on in a merciless manner. The Dutch admiral sent to the fort to ask if the Portuguese would ransom the town, and received for reply that they would do nothing of the kind. They were too proud to redeem a portion of their property by purchase from their enemies. Van Caerden then burned all the boats, canoes, and houses, cut down all the cocoa-nut trees, sent a party of men to the mainland, who destroyed everything of value that they could reach there, and finally, just before embarking, he set fire to the Dominican convent and the church of S. Gabriel.

On the morning of the 16th of May, before daylight, the Dutch fleet set sail. As the ships were passing Fort S. Sebastião, every gun that could be got to bear was brought into use on both sides, when the Zierickzee had her tiller shot away, and ran aground. Her crew and the most valuable effects on board were rescued, however, by the boats of the rest of the fleet, though many men were wounded by the fire from the fort. The wreck was given to the flames when it was abandoned.

In the second attempt to get possession of Mozambique the Dutch lost forty men, either killed by the enemy or carried off by fever, and they took many sick and wounded away. But there can be little question that defeat was more advantageous to them than victory would have been, for if their design had succeeded a

is first l blacks batants, lving in Ataide

land so counted • Dutch of his ı. Her hy of a made a galleon unition sent to cannon He previth his e ensign Dutch. proved separnand of arrison destroy bing no w fever From re was er, and

very heavy tax upon their resources and their energy would have been entailed thereafter. They did not realise this fact, however, and fifty-five years later another unsuccessful attempt was made to acquire the coveted East African possessions. Their ships continued to keep the factories on the coast in alarm and to capture Portuguese vessels trading along it, though, after the experience gained, they avoided attacking Fort S. Sebastião.

In the eastern seas they were by this time the dominant power, and were fast building up a commerce greater by far than the Portuguese had ever carried on. They distributed their spices and silks over Europe, whereas their predecessors were satisfied with making Lisbon a market, to which purchasers of other nations might come for whatever they needed.

On the 21st of November 1609 Pieter Both was appointed first governor-general of Netherlands India. He left Texel with the next fleet, which sailed in the following January. In a great storm off the Cape his ship got separated from the others, so he put into Table Bay to repair some damages to the mainmast and to refresh his men. In July 1610 Captain Nicholas Downton called at the same port in an English vessel, and found Governor-General Both's ship lying at anchor and also two homeward bound Dutch ships taking in train oil which had been collected at Robben Island.

In May 1611 the Dutch skipper Isaac le Maire, after whom the straits of Le Maire are named, called at Table Bay. When he sailed, he left behind his son Jacob and a party of seamen, who resided in Table Valley for several months. Their object was to kill

seals on Robben Island, and to harpoon whales, which were then very abundant in South African waters in the winter season. They also tried to open up a trade for skins of animals with the Hottentots.

In 1616 the assembly of seventeen resolved that its outward bound flets should always put into Table Bay to refresh the crews, and from that time onward Dutch ships touched there almost every season. A kind of post office was established by marking the dates of arrivals and departures on stones, and burying letters in places indicated. But no attempt was made to explore the country, and no port south of the Zambesi except Table Bay was frequented by Netherlanders, so that in the middle of the century nothing more concerning it was known than the Portuguese had placed on record.

In England an East India Company was also established, whose first fleet, consisting of the Dragon, of six hundred tons, the *Hector*, of three hundred tons, the Ascension, of two hundred and sixty tons, and the Susan, of two hundred and forty tons burden, sailed from Torbay on the 22nd of April 1601. The admiral was James Lancaster, the same who had commanded the Edward Bonaventure ten years earlier. The chief pilot was John Davis, who had only returned from the Indies nine months before. On the 9th of September the fleet came to anchor in Table Bay, by which time the crews of all except the admiral's ship were so terribly afflicted with scurvy that they were unable to drop their anchors. The admiral had kept his men in a tolerable state of health by supplying them with a small quantity of limejuice daily. After

energy lid not s later ire the s conm and though, tacking

me the nmerce ried on. Europe, making nations

th was India. in the us ship ole Bay refresh ownton l found nd also rain oil

Maire, illed at is son Table to kill

his ship was anchored he was obliged to get out his boats and go to the assistance of the others. Sails were then taken on shore to serve as tents, and the sick were landed as soon as possible. Trade was commenced with the natives, and in the course of a few days forty-two oxen and a thousand sheep were obtained for pieces of iron hoop. The fleet remained in Table Bay nearly seven weeks, during which time most of the sick men recovered.

On the 5th of December 1604 the *Tiger*—a ship of two hundred and forty tons—and a pinnace called the *Tiger's Whelp* set sail from Cowes for the Indies. The expedition was under command of Sir Edward Michelburne, and next to him in rank was Captain John Davis. It was the last voyage that this famous seaman was destined to make, for he was killed in an encounter with Japanese pirates on the 27th of December 1605. The journal of the voyage contains the following paragraph:—

"The 3rd of April 1605 we sailed by a little island which Captain John Davis took to be one that stands some five or six leagues from Saldanha. Whereupon our general, Sir Edward Michelburne, desirous to see the island, took his skiff, accompanied by no more than the master's mate, the purser, myself, and four men that did row the boat, and so putting off from the ship we came on land. While we were on shore they in the ship had a storm, which drove them out of sight of the island ; and we were two days and two nights before we could recover our ship. Upon the said island is abundance of great conies and seals, whereupon we called it Cony Island."

On the 8th of April they anchored in Table Bay, where they remained until the 3rd of the following month refreshing themselves.

From this date onward the fleets of the English East

India Company made Table Bay a port of call and refreshment, and usually procured in barter from the natives as many cattle as they needed. In 1614 the board of directors sent a ship with as many spare men as she could carry, a quantity of provisions, and some naval stores to Table Bay to wait for the homeward bound fleet, and, while delayed, to carry on a whale and seal fishery as a means of partly meeting the expense. The plan was found to answer fairly well, and it was continued for several years. The relieving vessels left England between October and February, in order to be at the Cape in May, when the homeward bound fleets usually arrived from India. If men were much needed, the victualler—which was commonly an old vessel-was then abandoned, otherwise an ordinary crew was left in her to capture whales, or she proceeded to some port in the East, according to circumstances.

The advantage of a place of refreshment in South Africa was obvious, and as early as 1613 enterprising individuals in the service of the East India Company drew the attention of the directors to the advisability of forming a settlement in Table Valley. Still earlier it was rumoured that the king of Spain and Portugal had such a design in contemplation, with the object of cutting off thereby the intercourse of all other nations with the Indian seas, so that the strategical value of the Cape was already recognised. The directors discussed the matter on several occasions, but their views in those days were very limited, and the scheme seemed too large for them to attempt alone.

In their fleets were officers of a much more enter-

out his ls were k were menced w days btained Table nost of

e or six Edward mpanied und four ship we p had a we were . Upon ereupon

e Bay, lowing

h East

prising spirit, as they were without responsibility in regard to the cost of any new undertaking. In 1620 some of these proclaimed King James I sovereign of the territory extending from Table Bay to the dominions of the nearest Christian prince. The records of this event are interesting, as they not only give the particulars of the proclamation and the reasons that led to it, but show that there must often have been a good deal of bustle in Table Valley in those days.

On the 24th of June 1620 four ships bound to Surat, under command of Andrew Shillinge, put into Table Bay, and were joined when entering by two others bound to Bantam, under command of Humphrey Fitzherbert. The Dutch had at this time the greater part of the commerce of the East in their hands, and nine large ships under their flag were found at anchor. The English vessel Lion was also there. Commodore Fitzherbert made the acquaintance of some of the Dutch officers, and was informed by them that they had inspected the country around, as their Company intended to form a settlement in Table Valley the following year. Thereupon he consulted with Commodore Shillinge, who agreed with him that it was advisable to try to frustrate the project of the Hollanders. On the 25th the Dutch fleet sailed for Bantam, and the Lion left at the same time, but the Schiedam, from Delft, arrived and cast anchor.

On the 1st of July the principal English officers, twenty-one in number,—among them the Arctic navigator William Baffin,—met in council, and resolved to proclaim the sovereignty of King James I over the whole country. They placed on record their reasons

221

ility in n 1620 reign of minions of this particuid to it, od deal

o Surat, o Table others mphrey greater nds, and anchor. nmodore of the at they ompany lley the Commois advisllanders. am, and chiedam,

officers, c navigolved to over the reasons for this decision, which were, that they were of opinion a few men only would be needed to keep possession of Table Valley, that a plantation would be of great service for the refreshment of the fleets, that the soil was fruitful and the climate pleasant, that the natives would become willing subjects in time and they hoped would also become servants of God, that the whale fishery would be a source of profit, but, above all, that they regarded it as more fitting for the Dutch when ashore there to be subjects of the king of England than for Englishmen to be subject to them or any one else. "Rule Britannia" was a very strong sentiment, evidently, with that party of adventurous seamen.

On the 3rd of July a proclamation of sovereignty was read in presence of as many men of the six ships as could go ashore for the purpose of taking part in the ceremony. Skipper Jan Cornelis Kunst, of the *Schiedam*, and some of his officers were also present, and raised no objection. On the Lion's rump, or King James's mount as Fitzherbert and Shillinge named it, the flag of St George was hoisted, and was saluted, the spot being afterwards marked by a mound of stones. A small flag was then given to the natives to preserve and exhibit to visitors, which it was believed they would do most carefully.

After going through this ceremony with the object of frustrating the designs of the Dutch, the English officers buried a packet of despatches beside a stone slab in the valley, on which were engraved the letters $O^{v}C$, they being in perfect ignorance of the fact that those symbols denoted prior possession taken for the Dutch East India Company. On the 25th of July the

Surat fleet sailed, and on the next day Fitzherbert's two ships followed, leaving at anchor in the bay only the English ship *Bear*, which had arrived on the 10th.

The proceeding of Fitzherbert and Shillinge, which was entirely unauthorised, was not confirmed by the directors of the East India Company or by the government of England, and nothing whatever came of it. At that time the ocean commerce of England was small, and as she had just entered upon the work of colonising North America, she was not prepared to attempt to form a settlement in South Africa also. Her king and the directors of her India Company had no higher ambition than to enter into a close alliance with the Dutch Company, and to secure by this means a stated proportion of the trade of the East. In the Netherlands also a large and influential party was in favour of either forming a federated company, or of a binding union of some kind, so as to put it out of the power of the Spaniards and Portuguese to harm them. From 1613 onward this matter was frequently discussed on both sides of the Channel, and delegates went backward and forward, but it was almost impossible to arrange terms.

The Dutch had many fortresses which they had either built or taken from the Portuguese in Java and the Spice islands, and the English had none, so that the conditions of the two parties were unequal. In 1617, however, the kings of France and Denmark sent ships to the eastern seas, and there was a possibility that one or other of them might unite with Holland or England. Accordingly each party was more willing

than before to make concessions, and on the 2nd of June 1619 a close alliance was entered into. The English Company was to bear half the cost of offensive and defensive operations in the Indian seas, and was to have one-third of the trade of the Moluccas, Banda, and Amboina, the remaining eastern commerce to be free for each party to make the most of.

The rivalry, however,—bordering closely on animosity —between the servants of the two Companies in distant lands prevented any agreement made in Europe being carried out, and though in 1623 another treaty of alliance was entered into, in the following year it was dissolved. Thereafter the great success of the Dutch in the East placed them beyond the desire of becoming partners with competitors.

While these negotiations were in progress, a proposal was made from Holland that a refreshment station should be established in South Africa for the joint use of the fleets of the two nations, and the English directors received it favourably. They undertook to cause a search for a proper place to be made by the next ship sent to the Cape with relief for the returning fleet, and left the Dutch at liberty to make a similar search in any convenient way. In 1622 a portion of the coast was inspected for this purpose by Captain Johnson, in the Rose, but his opinion of Table Bay and the other places which he visited was such that he would not recommend any of them. The tenor of his report mattered little, however, for with the failure of the close alliance between the two Companies, the design of establishing a refreshment station in South Africa was abandoned by both.

t's two y only on the

, which by the governe of it. nd was work of red to a also. ny had lliance means In the was in or of a t of the them. scussed s went sible to

y had va and so that al. In tk sent sibility and or willing

Perhaps the ill opinion of Table Bay formed by Captain Johnson may have arisen from an occurrence that took place on its shore during the previous voyage of the *Rose.* That ship arrived in the bay on the 28th of January 1620, and on the following day eight of her crew went ashore with a seine to catch fish near the mouth of Sait River. They never returned, but the bodies of four were afterwards found and buried, and it was believed that the Hottentots had either carried the other four away as prisoners or had murdered them and concealed the corpses.

This was not the only occurrence of the kind, for in March 1632 twenty-three men belonging to a Dutch ship that pat into Table Bay lost their lives in conflict with the natives. The cause of these quarrels is not known with certainty, but at the time it was believed they were brought on by the Europeans attempting to rob the Hottentots of cattle.

An experiment was once made with a view of trying to secure a firm friend among the Hottentots, and impressing those people with respect for the wonders of civilisation. A savage named Cory was taken from the Cape to England, where he was made a great deal of, and received many rich and valuable presents. Sir Thomas Smythe, the governor of the East India Company, was particularly kind to him, and gave him among other things a complete suit of brass armour. He returned to South Africa with Captain Nicholas Downton in the ship *New Year's Gift*, and in June 1614 landed in Table Valley with all his treasures. But Captain Downton, who thought that he was overflowing with gratitude, saw him no more. Cory

returned to his former habits of living, and instead of acting as was anticipated, taught his countrymen to despise bits of copper in exchange for their cattle, so that for a long time afterwards it was impossible for ships that called to obtain a supply of fresh meat.

It has been seen what use the Portuguese made of convicts when they were exploring unknown countries, or when there were duties of a particularly hazardous or unpleasant nature to be performed. The English employed criminals in the same manner. In January 1615 the governor of the East India Company obtained permission from the king to transport some men under sentence of death to countries occupied by savages, where, it was supposed, they would be the means of procuring supplies of provisions, making discoveries, and creating trade. The records in existence-unless there are documents in some unknown place-furnish too scanty material for a complete account of the manner in which this design was carried out. Only the following can be ascertained with certainty. A few days after the consent of the king was given, the sheriffs of London sent seventeen men from Newgate on board ships bound to the Indies, and these were voluntarily accompanied by three others, who appear to have been convicted criminals, but not under sentence of death. The proceeding was regarded as "a very charitable deed and a means to bring them to God by giving them time for repentance, to crave pardon for their sins, and reconcile themselves unto His favour." In June the fleet arrived in Table Bay, and nine of the condemned men were set ashore with their own free will.

ned by urrence voyage ne 28th t of her hear the but the d, and it ried the d them

l, for in Dutch conflict s is not believed oting to

f trying ts, and vonders en from eat deal ts. Sir India tve him armour. Vicholas in June easures. ts over-Cory

In one of the ships of this fleet Sir Thomas Roe, English envoy to the Great Mogul, was a passenger. A pillar bearing an inscription of his embassy was set up in Table Valley, and thirty or forty pounds weight of stone which he believed to contain quicksilver and vermilion were taken away to be assayed in England, but of particulars that would be much more interesting now no information whatever is to be had from the records of his journey.

Again, in June 1616, three condemned men were set ashore in Table Valley, and a letter signed by them is extant, in which they acknowledge the clemency of King James in granting them their forfeited lives, and promise to do his Majesty good and acceptable service.

There may have been other instances of the kind, of which no record is in existence now. How the criminals lived, what effect their residence had upon the native clans, and how they died, must be left to conjecture. The fate of only a very few of them is known. These made their way back to England, and were there executed for fresh offences.

No further effort was made by the English at this time to form a connection with the natives of South Africa, though their ships continued to call at Table Bay for the purpose of taking in water and getting such other refreshment as was obtainable. They did not attempt to explore the country or to correct the charts of its coasts, nor did they frequent any of its ports except Table Bay, and very rarely Mossel Bay, until a much later date. A few remarks in ships' fournals, and a few pages of observations and opinions

227


in a book of travels such as that of Sir Thomas Herbert, from none of which can any reliable information be obtained that is not also to be drawn from earlie.² Portuguese writers, are all the contributions to a knowledge of South Africa made by Englishmen during the early years of the seventeenth century.

nas Roe, assenger. v was set s weight liver and England, teresting from the

were set them is ency of ed lives, ceptable

the kind, Iow the ad upon e left to them is and, and

a at this of South at Table getting They did rect the ny of its usel Bay, n ships' opinions



CHAPTER VII.

PRINCIPAL EVENTS IN PORTUGUESE SOUTH AFRICA FROM THE EARLY YEARS OF THE SEVENTEENTH TO THE MIDDLE OF THE NINETEENTH CENTUR.

CHAPTER VII.—Contents.

Pompous instructions issued by the king-Want of means to carry them into execution-Method of conducting the administration-Expedition in search of silver minea-Hostility of the monomotapa Kapranzine-Civil war in the Kalanga tribe-Assistance given by the Portuguese to the chief Manuza-Terms of the agreement entered into by Manuza-Murder of the friars Jeão da Trindade and Luiz do Espirito Santo-Final defeat of Kapranzine-Establishment by the Dominicans of missions at many new centres-Baptism of the Kiteve chief-Baptism of the monomotapa Pedro-Conversion of the monomotapa Domingos-Strange life of the chief Miguel-Decay of the Dominicans in Eastern Africa-Census of Christians at the beginning of the nineteenth century-Impossibility of colonising the coast region -Quality of Portuguese troops-Commencement of the East African slave trade with Brazil-Changes in the commercial system-Description of the prazos of the crown-Contraction of the Portuguese possessions on the coast-Interminable wars among the Bantu-Destruction of the Kalanga tribe-Description of Sena in 1830-Conquest of the country south of the Zambesi river by the Abagaza-Description of Inhambane in 1834-Destruction of the inhabitants of that post-Description of Sofala in 1836-Annihilation of the Portuguese force there-Occupation of the islands Chiloane and Santa Carolina-Description of Sena in 1855-Separation of the East African government from that of Goa-Introduction of municipal institutions and of a provincial council-Scanty knowledge of the interior of the continent possessed by the Portuguese-Various journeys of exploration and transits from coast to coast.

CHAPTER VII.

PRINCIPAL EVENTS IN PORTUGUESE SOUTH AFRICA FROM THE EARLY YEARS OF THE SEVENTEENTH TO THE MIDDLE OF THE NINETEENTH CENTURY.

THE power of the Portuguese in the East was irrecoverably broken, and their possessions were falling one after another into stronger hands, but the individual who was most affected by the change could not, or did not, realise the extent of his loss. That individual was Filippe, the third of Spain, the second of Portugal, who among his numerous titles still retained that of Lord of the Conquest, Navigation, and Commerce of Ethiopia, Arabia, Persia, and India. Perhaps he did not even know of all the disasters that had overtaken his subjects, for he heard nothing except through the ears of the duke of Lerma, and that all-powerful favourite was not the man to point out that his empire was crumbling away, or to suggest any efficient means of preserving what still remained of it.

Accordingly in the royal orders to the viceroys of India, which commenced with the phrase "I, the king," instructions were given in as lofty language as if Filippe was still really lord of the East and in receipt of an ample revenue. With regard to the coast of Africa, Mombasa was to be strongly garrisoned, three

as to carry stration nomotapa ven by the tered into Luiz do nt by the he Kiteve the monoay of the beginning ast region st African -Descripese possesestruction uest of the cription of at postuese force Carolinaan governons and of continent ation and

hundred soldiers were to be stationed at Mozambique, Sofala was to be properly fortified and supplied with troops, Tete and Sena were to be made secure, and a fleet of armed vessels was to be kept cruising up and down, so as to make the whole line impregnable. But where were the men and the ships and the money to come from ? That was left for the viceroy to say, and as the viceroy was of necessity dumb on these matters, of the orders here enumerated, all that could be carried into effect was that twenty-five men were sent to Mozambique.

The ordinary expenses of the different stations were supposed to be met in a way that made good government impossible. The captains contracted to defray them, and in addition to pay a small sum yearly into the royal revenue, in return for which they had a monopoly of the commerce of a prescribed area, every article of trade, however, being subject to import and export duties. The captains of Mozambique paid in this way about £2500 sterling a year for the trade of the territory south of the Zambesi, and undertook to keep up all the establishments.¹ These officers were

¹ The following are the principal clauses of the contract entered into between the government at Lisbon and Ruy de Mello de Sampaio, captain of Mozambique, dated 17th of March 1614. The three years were to commence on the day that he took formal possession of the fortress. He was to pay annually 40,000 serafins of 300 reis each. All the expenses of the forts constructed for the defence of the trade, including the pay of the troops necessary for that purpose, were to be defrayed by him. The ordinary expenses of the fortress of Mozambique and of the hospital at that place were to be defrayed by him, but were to be deducted from the 40,000 serafins, and the balance was to be sent to Goa. He was not to be present, personally or by representa-

said to be appointed on account of meritorious services, but in fact purchased their posts from the king's favourites. Reversions were secured in advance, often several in succession, and there were even instances of individuals obtaining the reversion of captaincies for their unnamed nominees. The term was three years. Under this system the sole object of the head of a station was to make all the money possible, and to lay out nothing that could by any means be spared. Improvement or progress for Sofala, or Tete, or Sena was out of the question.

Affairs were in this wretched condition when the attention of the Portuguese government was directed to South-Eastern Africa by some specimens of ore which were sent to Europe by Sebastião de Macedo and Estevão de Ataide, successively governors of Mozambique, and which were found upon being assayed to contain sixty-six per cent of silver. The exact locality where this ore was obtained was unknown, but it was believed to be in the so-called kingdom of Chicova, the same tract of land along the northern bank of the Zambesi which Francisco Barreto had in vain tried to make himself master of.

The time seemed opportune for securing this imagin-

tive, when the duty of one per cent was being levied on his merchandise. All the usual presents to the chiefs of the interior were to be sent by him, at the proper times, at his own cost. He was to take over his predecessor's stock of goods. He was to have the sole right to trade upon the banks of the rivers Zambesi and Sofala (the whole country southward being included). He was authorised to seize and appropriate any merchandise taken into the country without his permission.

l with and a up and But ney to y, and atters, ld be wcre s were overndefray

y into

had a

every

rt and

aid in

ade of

ook to

were

red into ampaio, e years i of the is each. e trade, re to be dozamim, but was to esenta-

ary source of wealth. The Kalanga tribe was engaged in civil war, and one of the two individuals who claimed to be the legitimate monomotapa, having been defeated, fled to the neighbourhood of Tete and offered the Portuguese the mines in the Chicova territory if they would assist him against his rival, a chief whom the Europeans called the usurper Natuziane. Under any circumstances, nothing in the territory north of the Zambesi was a Kalanga ruler's to dispose of, but this was not taken into consideration, except that as a reasonable consequence it was believed the one assisted would be willing to cede the gold mines in his own country also.

On the 21st of March 1608 royal instructions upon this subject were issued to Francisco Aleixo de Menezes, archbishop of Goa, who was then acting as governorgeneral of what was left of Portuguese India. Five hundred soldiers were to be sent to the aid of the petitioning chief, and to take possession of the mines. Four forts, which Estevão de Ataide had pointed out as necessary, were to be built and garrisoned, namely one on the bank of the Zambesi at the rapids which impeded the navigation of boats about ninety miles above Tete, one at Masapa, one at Bukoto, and one at Luanze. No ground except the actual mines was to be taken from the natives, nor was the government of the chiefs over their people to be in any way interfered with. The monomotapa was to be conciliated, and induced by means of presents to give his consent to the occupation of the mines in his country. The general in command of the expedition was to be at the same time captain of Mozambique,

 $\mathbf{234}$

so as to have a suitable base for his operations and a depôt for his supplies.

These instructions could not be carried out in their entirety. The archbishop did what he could, however, and sent a hundred men under command of Nuno Alvares Pereira to East Africa, with whose aid the fugitive chief was able to drive away his opponent and get possession of the great place. Before anything further was effected, Pereira was superseded by Estevão de Ataide, who had been appointed general of the expedition by the new viceroy Ruy Lourenço de Tavora, with promises of high titles and honours if he succeeded in the undertaking. Early in 1610 two hundred soldiers were sent out from Portugal, but Ataide, instead of carrying out the king's instructions, took up his quarters at Tete, and busied himself solely with trading speculations for his own benefit. In 1612 he was recalled, and underwent a trial for mismanagement of his trust, which resulted in confiscation of his property.

Diogo Simões Madeira now became general of the expedition. This officer had already acquired great influence with the monomotapa, who had ceded to him personally a large tract of land. It seemed as if everything would at last end favourably for the Portuguese. The monomotapa professed to be their friend, and gave them permission to build forts wherever they chose. New trading stations—fairs they were termed—were established at places named Chipiriviri, Dambarare, and Ongwe. The chief placed two of his children under the care of Dominican friars, he was believed to be seriously inclined towards

gaged aimed feated, d the f they m the er any of the of, but that as ie one ines in s upon fenezes, vernor-. Five of the mines. ted out namely s which y miles and one nes was

 $\mathbf{ernment}$

ny way

be con-

to give

in his

pedition

ambique,

a profession of Christianity, already a number of his adherents had been baptized, and his satisfaction was warmly expressed when he was provided with a bodyguard of ten European soldiers. Intelligence of these good prospects reached the ears of the friar João dos Santos, who was then in India, and he begged his Provincial to send him back to Africa, where, from his experience, he might be useful in the conversion of the monomotapa. The Provincial consented, and the king, on the matter being reported to him, agreed to defray the expense from the royal revenue.

All these prospects, however, were darkened by the fraud and folly of the commander Madeira, who sent to Lisbon a small quantity of silver which he falsely stated came from the mine at Chicova, at the same time representing that his means were not adequate to continue the enterprise, and asking for a supply of money and men. Assistance was given him, but as the silver was not followed by more, an investigation took place, and the fraud was discovered. Madeira was deprived of his command and was ordered to be tried, but instead of appearing before the court, he fled from European society and took refuge among the Makalanga.

In 1619 Nuno Alvares Pereira, who had succeeded as captain of Mozambique and general of the Zambesi expedition, visited the Chicova district, and searched fruitlessly for a silver mine or any traces of one. The cxpense of these protracted operations had been very heavy, and the royal treasury was ill able to afford it. In 1622 therefore orders were sent out that the project was to be abandoned, and all the men employed in it were withdrawn.

From this date onward until our own times the Portuguese power in South Africa was almost as unsubstantial as a shadow, and that it existed at all was due to the perpetual feuds of the Bantu clans, in which the aid of a few Europeans was usually sufficient to turn the scale of victory in favour of any chief whose cause they espoused.

Some Jesuit missionaries had been sent from India by the archbishop De Menezes when the first expedition under Nuno Alvares Pereira was despatched to the Kalanga country, but the Dominicans, who occupied that field, objected to their rivalry. By order of the king, dated 23rd of January 1610, the Provincial of the Jesuits therefore recalled the missionaries of that order, and sent them to districts much farther north.

Kapranzine, the successor of the monomotapa who had been aided by the Portuguese, showed himself unfriendly to the Europeans. One of his uncles, whose name is given by different writers as Manuza and Mavura, was possessed of much more intellect, and had incurred his extreme jealousy. This man, under the instruction of the Dominican friar Manoel Sardinha, made a profession of Christianity, and was baptized with as much pomp as possible by the vicar general of the order, the friar Luiz de Espirito Santo, who was then resident at Tete. He received the name Filippe, and from that time was made much of by the Portuguese.

Shortly after this event Jeronymo de Barros, an agent of Nuno Alvares Pereira, who was then governor of Mozambique, arrived at the great place, bringing with him the annual present which was made to the

f his was oodythese o dos l his from ersion , and greed

0.

y the) sent alsely same quate upply but as gation ra was tried, from langa. ceeded ambesi arched The h very ord it. e proployed

monomotapa in return for the privilege of trading in his territory. Whether Kapranzine was dissatisfied with this present or not is uncertain, at any rate immediately after receiving it he sent messengers through the country with orders that upon a certain day all the Portuguese and their friends were to be put to death. André Ferreira, the capitão das Portas, who was at the great place when this order was issued, was informed of it by some faithful servants, and that night with De Barros and the Bantu who were threatened he managed to get away to Masapa, where a small wooden fort was hastily constructed.¹ Messengers were immediately sent to the other trading stations, and in a very short time all the Christians and their adherents-including the chief Manuza or Filippe-were collected either at Masapa or at Luanze, where another rude fort was built.

The monomotapa despatched a great force against these places, but as the defenders fought desperately for their lives, the assailants were beaten back. Several Europeans fell, however, and among them De Barros. Meantime the Portuguese at Tete and Sena, having received intelligence of what was transpiring, raised an army of Batonga, and marched to Luanze to assist their countrymen. The defenders of the fort were relieved, and by advice of the friars in the camp a very decisive step was taken. Manuza was proclaimed monomotapa,

¹ In some Portuguese books it is asserted that in compliance with the order of the king Estevão de Ataide built a fort at Masapa and stationed a garrison there. This can hardly have been the case, as if it were so, the fort would still have been in existence, though the garrison would have been withdrawn when the search for the silver mines was abandoned.

the banner of the cross was raised, and under its protection the army, with Manuel Gomes Serrão as commander-in-chief, marched against Kapranzine. The two forces met, and Kapranzine was defeated.

The baffled monomotapa retired deeper into the country, and raised a still larger army, with which he returned and twice attacked the Christian camp, but on each occasion was beaten back. Then Manuza took possession of the zimbabwe, or great place, and was acknowledged as paramount chief by most of the surrounding clans. On the 24th of May 1629 a document was drawn up, in which the new head of the Kalanga tribe took upon himself the responsibility for Kapranzine's misdeeds, and atoned for them by declaring himself a vassal of Portugal, and ceding a slip of territory to Tete. He further gave permission to the friars to go wherever they chose in his country, and build churches at any places that suited them. He undertook to receive white men without obliging them to go through the ordinary ceremonies, declared that commerce was free, and that traders should be protected, renounced all claim to the yearly presents made to his predecessors, engaged to drive Mohamedans out of his country, and threw open his mines of every kind for exploitation by Portuguese. The whole army was assembled, and the document having been read, Manuza was asked by Serrão if he agreed to these conditions. Naturally he replied that he did. The friar Luiz do Espirito Santo then drew the letters of his name, to which he affixed a cross with his own hand. The Portuguese who were present, nineteen in number, also signed the paper.

ng in isfied nmeough ll the leath. at the rmed th De naged rt was liately short luding her at ı built. gainst ely for several Barros. having sed an t their lieved. ecisive hatapa,

apa and case, as ugh the he silver

Manuza, feeling himself tolerably secure, after this neglected to watch Kapranzine closely, and the result was a sudden surprise, in which several Portuguese and a great number of Bantu were killed, and the friars Luiz do Espirito Santo and João da Trindade were made prisoners. The latter was badly wounded, but the barbarians subjected him to torture, and finally before he was quite dead threw him over a precipice where he was dashed to pieces. Luiz do Espirito Santo, who was a native of Mozambique, was taken into Kapranzine's presence, and was ordered to make the usual obeisance. This he refused to do, as he said that to such homage God alone was entitled. He was then bound to the trunk of a tree, and stabbed with assagais till life was extinct. All the Bantu who were made prisoners were likewise put to death.

Kapranzine appeared now to be master of the situation. But the friar Manoel Sardinha, a man of great force of character, raised an army of twenty thousand warriors from the tribes along the Zambesi who were at feud with the Makalanga, and who were willing therefore to espouse the cause of Manuza. The friar who was the chronicler of these occurrences relates that while this army was marching towards the Kalanga great place, Filippe—as Manuza was called—looked up and saw a resplendent cross in the sky.¹ Thereupon he sent for the father Manoel Sardinha, who was not with him at the time, but who also saw the cross on joining him. It was similar to that which appeared before the emperor Constantine, except that there were no words beneath it.

¹ See Historia de S. Domingos, por Fr. Lucas de Santa Catherina,

 $\mathbf{240}$

er this result uguese and the rindade ounded, finally recipice o Santo, en into ake the aid that ras then assagais re made

e situaof great housand ho were willing The friar relates Kalanga ooked up hereupon was not cross on appeared at there

atherina.

It may have been that some fleecy white clouds drifting across the deep blue African sky appeared to the heated imaginations of the friar and the Kalanga chief to assume the form of a cross, for it is not likely that a deliberate untruth was placed on record by the Dominican missionary who reported this event. Be that as it may, the apparition is said to have given such courage to the whole body of warriors, all of whom saw it, that they marched on with confidence and won a great victory in the battle that followed, no fewer than thirty-five thousand of the enemy being slain. It will not do to be certain about the number of the killed, but the defeat of Kapranzine and his flight are assured facts.

The hostile monomotapa, however, was not utterly overthrown. He still had the support of a very able chief named Makamoasha and many others of less note, and he gave a great deal of trouble before the war was ended. Let it be remembered that no force representing the Portuguese government was in the field. It was a contest between two members of the ruling family of the Kalanga tribe for the paramount chieftainship, and the weaker of the two was aided by a little band of Portuguese missionaries and other residents in the country. But these few white men and half-castes were able to turn the scale in favour of the chief whose cause they adopted, because they could obtain the service of warriors of other and braver tribes who would follow them out of a desire to wash their assagais in Kalanga blood, and because they could procure firelocks and gunpowder. In the final battle, which ended in complete victory for

Manuza, as many as two hundred men on his side were armed with Portuguese weapons.

The Dominican friars regarded the contest as a holy war, for it was certain that if Kapranzine was successful their work in the Kalanga country would cease. The part taken by Manoel Sardinha has been related. Another friar, Damião do Espirito Santo, was equally active in raising men, and it was by a force of six thousand robust warriors brought into the field by him that Filippe—or Manuza—was at length firmly secured in the position of monomotapa. The Portuguese laymen and the mixed breeds served their own interests when aiding him, because by that means alone was it possible for them to continue there as traders.

This account of the Kalanga civil war may be taken as representative of all the contests in which the Portuguese south of the Zambesi engaged thereafter until recent times. The government at Lisbon had little or nothing to do with matters affecting the natives, for it was powerless to supply either money or soldiers to enable it to have a really controlling voice in the affairs of the country.

Manuza remained attached to the Europeans as long as he lived. A commencement was made with the erection of a church at his great place in recognition of the help which he had received from the Almighty against his opponent, and he himself laid the foundation stone in presence of a great assembly of people. The friar Aleixo dos Martyres took up his residence there, and nine others of the same order came from Goa and were stationed in different parts of the country. The vicar general, Manoel da Cruz, removed from Tete to Matuka

242

s side

a holy uccesscease. related. equally of six by him secured laymen cs when possible

e taken ich the ereafter oon had ing the money ntrolling

as long the erecon of the against on stone The friar here, and and were The vicar Matuka in the district of Manika, in order to be nearer the others. The trading stations at Masapa, Luanze, Dambarare, and Chipiriviti were also occupied, as were Tete, Sena, and Sofala, as well as Umba and Chipangura in Manika. At Luanze a handsome church was built, but at the other new stations it was only possible to construct wicker-work buildings and cover them with clay.

The Dominicans were naturally greatly affected by the prostration of the power and wealth of Portugal, but they had a reserve force which supported them The most intelligent individuals in the for a time. kingdom, looking with despair upon the apathy and feebleness that had taken hold of the great mass of their countrymen, sought refuge in convents, where a life of activity and usefulness was still open to them. General poverty alone prevented these institutions being more generally resorted to. At a little later date considerable numbers of Asiatics and Africans were admitted into the Dominican order, under the mistaken idea that they would be able to exert more influence in their respective countries than Europeans could, and then a failure of energy set in; but during the first half of the seventeenth century most of the missionaries south of the Zambesi were white men.

There were complaints against some of them that they were practically traders, but as a whole they worked zealously for the conversion of the Bantu, though at times they suffered even from want of food. Their observations upon the people among whom they were living are highly interesting. They state, for instance, that the Makalanga did not object to a pro-

fession of Christianity, but could not be induced to follow its precepts, especially in the matter of not taking more wives than one. The slight regard in which chastity of females was held surprised them, and they were particularly astonished that the men seemed so indifferent to the misconduct of their wives that they often openly countenanced it. They noticed too that in war the men did not scruple to shield themselves behind their women, just as the Basuto often did in our own times in their conflicts with the Orange Free State. Seeing these things, they set their hopes chiefly upon the children, whom they took great pains to instruct.

In 1644 there was a war between the Kiteve chief and another named Sakandemo, in which the Portuguese took part on the side of the first named. The result was the defeat of Sakandemo, the baptism of the Kiteve chief with the name Sebastião, and his promise to regard himself as a vassal of Portugal. But conversions of this kind, however gratifying to the vanity of the Europeans, were of no real value, and such promises of vassalage were not carried into practice.

The monomotapa Manuza remained a professing Christian until his death, but his successor adhered to the old Bantu faith. He was, however, induced to declare himself a convert to the white man's creed by some Jesuit missionaries who visited the country in neglect of the arrangement with the Dominicans, and was baptized in 1643 with the name Pedro. He was promised a body-guard of thirty Portuguese soldiers, but his death very shortly afterwards gave a decent

pretence for not carrying out the arrangement. His heir was apparently a determined opponent of the religion of the white people, and in consequence the Dominicans were in much distress, as their work seemed likely to be thrown back seriously. Great was the pleasure therefore which they felt when the new chief, under the teaching of the friar Aleixo do Rosario, announced his conversion, and requested to be baptized. His example was followed by a multitude of the subchiefs and others. On the 4th of August 1652 these were all received into the church, the monomotapa taking the name Domingos, his great wife Luiza, and his great son Miguel.

The intelligence of this event created a joyful sensation in Europe. At Rome the master-general of the order caused special services to be held, and had an account of the baptism engraved on a bronze plate in the Latin language. At the Dominican convent in Lisbon there is a grand thanksgiving service, which was attended in state by the king João IV and all the court, for Portugal was again independent of Spain, and in August 1641 the duke of Braganza had ascended the throne.

The young chief Miguel gave the most complete proof that his conversion was really sincere. He entered the Dominican order, and applied himself most assiduously to study, so that, according to the chronicler, he was by his example the most powerful preacher in the country. In 1670 the general of the order sent him the diploma of Master in Theology, equivalent to Doctor of Divinity. And this man, born a barbarian, heir to the most important chieftainship

aced to of not gard in them, ne men r wives noticed shield to often Orange r hopes at pains

ve chief Portud. The otism of and his al. But to the lue, and led into

rofessing adhered duced to creed by untry in cans, and He was soldiers, a decent

in Southern Africa, absolutely renounced his worldly position, and died as vicar of the convent of Santa Barbara in Goa. Fiction surely has no stranger story than his. At a later date two sons of the monomotapa Pedro entered the same order, and proceeded to Goa, where one of them, known as the friar Constantino do Rosario, remained until his return to his native country at an advanced age with the captain João Fernan des d'Almeida in 1702.

Not long after the conversion of the monomotapa Domingent troubles sprang up in the mission field. In their time of prosperity the friars did not display the great qualities which characterised them during the period of trial. Some of them fell into habits of indolence, and others into a spirit of indifference. Clearly the introduction of foreign blood and the condition of the mother country were producing their natural effects. The bishop of Mozambique,¹ who was ecclesiastical administrator of the whole eastern coast and adjoining territories, threatened to introduce some other order. and actually proceeded to Goa with that object. There, however, he was induced by the Provincial of the Dominicans to desist from his purpose, on condition that a commissary and visitor should be sent at once to the country south of the Zambesi, and that some active missionaries should accompany him.

¹ His official title was not bishop of Mozambique, but bishop of some ancient and long destroyed see, and ecclesiastical administrator of Mozambique, *i.e.* of the whole sphere of Portuguese influence in Eastern Africa. To avoid confusion, I have used in the text the title ordinarily given to him.

worldly f Santa ger story omotapa to Goa, stantino s native in João

omotapa eld. In play the ring the of indol-Clearly dition of l effects. esiastical adjoining er order, There. l of the condition t at once nat some

bishop of ministrator nfluence in at the title Friar Francisco da Trindade was appointed commissary, and brought five associates with him. One of these, the father João de Santo Thomás, he stationed at Sofala, another, the father Damaso de Santa Rosa, he stationed with the monomotapa, the third, the father Diogo de Santa Rosa, he directed to renew the work that had been abandoned at Masapa, the fourth, the father Joseph de Santo Thomás, he directed to do the same at Ongwe, and the fifth, the father Miguel dos Archanjos, he sent to the Kiteve country to establish a mission.

The commissary Francisco da Trindade was a man of great activity, and during the time that he had the oversight of the mission everything went on well. He resided principally at Tete, and made himself master of the Bantu dialect spoken there, in which he prepared a catechism and another religious book termed a confessionario. He then proceeded to Sena, studied the dialect used by the clans in that part of the country, and translated his catechism into it.¹ It was by him that the young chief, who afterwards became the friar Constantino do Rosario, was baptized and trained.

This period of activity, however, did not last long. There were energetic men of the Dominican order in South Africa after that date, but the spirit of languor in which Portugal and her foreign possessions were steeped embraced the great body of the friars also. Henceforth there is nothing in the history of their missions that is

¹ I have been unable as yet to obtain copies of these books, which would be of the greatest value for philological and historical purposes. Any one who can procure them for the Grey Library in Capetown would be entitled to the gratitude of South African students.

worth relating. The interminable wars among the clans in course of time destroyed the stations—in 1692, for instance, Ongwe and Dambarare were swept out of existence,—and during the eighteenth century they dwindled away until only Inhambane, Sofala, Sena, and Tete were left. Even these were regarded, not as mission centres, but as parishes where services were maintained for the benefit of resident Christians.

In 1759 the marquis of Pombal, prime minister of Portugal and a bitter enemy of the Jesuits, caused all the property of that order in Eastern Africa to be confiscated, and the missionaries themselves were expelled from the country. Their quarters at Mozambique were changed into a residence for the governor-general. Their usefulness as evangelists among the heathen was no longer recognised, and on the 21st of July 1773 a papal brief was issued which suppressed the once renowned Society. Two years later—in 1775—the Dominicans were ordered to Goa, and were replaced by secular clergy, eight of whom were considered sufficient for the whole coast. Of these eight only three were white men, the others being Asiatic mixed breeds, with a great deal of conceit but very little ability.

And so, between wars and want of competent teachers, Christianity declined in Portuguese South Africa, and among the Bantu quite died out. At the beginning of the nineteenth century there were only twelve hundred and seventy-seven professing Christians in the whole region, and they comprised the white people and mixed breeds of both sexes and all ages. This was after an intercourse between the Caucasian and black races extending over three hundred years.

But it would not be correct to attribute such an utter failure to improve the country or its people either wholly to an incapacity of the Bantu to assimilate European thought, or entirely to a want of energy on the part of the Portuguese. Without colonisation on a sufficiently large scale to make the higher the ruling race, no part of Africa can be brought permanently within the domains of civilisation, and for settlement by Caucasians the portion of the continent north of Delagoa Bay was then not adapted. On the lower terraces facing the sea and on the banks of the Zambesi fever is endemic, and white children rarely grow up. On the highlands of the interior and in some localities on the third terrace upward from the ocean the climate is healthy, but under the conditions which existed before the middle of the nineteenth century it was not possible to plant colonies there. White people could only make their way gradually onward from the south, and even now, though there is a railroad through the fever and tsetse fly belt down to the nearest coast, the southern route is preferred by nearly every one.

Portugal with her limited means could not do what the wealthiest and most populous country of Europe must have failed to accomplish if an attempt had been made. She only tried the experiment once, and then on a very small scale. In 1677 a few artisans and agricultural labourers, with eight reclaimed women (convertidas), were sent out to Mozambique and the stations on the Zambesi. A few years previously there had been such dissension among the white people at Tete and Sena, owing to jealousies concerning the trade with the natives, that they had fought with each other

ng the n 1692, out of y they na, and not as s were

ster of sed all be conconcepelled a were general. en was 1773 a e once 5—the ced by fficient e were s, with

achers, ca, and ning of undred whole mixed iter an races

as enemies. There was now peace, but no opening existed for the newcomers except in such pursuits as the former residents had followed. Nowhere in the world could an individual unfit for any other employment than that of an agricultural labourer have been more out of place than in Portuguese South Africa, and as for mechanics, half a dozen masons and carpenters would have been too many for all the building that was to be done.

The few white people in the country after the commencement of the seventeenth century could hardly be termed colonists in the proper sense of the word. They led a precarious life among the natives, and those on the seaboard were exposed to be plundered by the enemies of Portugal. In 1633 they were in the last stage of despair through being harassed by Dutch flyboats, when a few soldiers and some munitions of war were sent to their aid. But Portuguese soldiers now were very different men from those of the time of the conquest of the Indies. The Europeans among them were taken out of prisons or were the scourings of the towns, from whom nothing good or creditable could be expected. A few mixed breeds from the southern provinces were the best of the whole fighting Very rarely, so rarely indeed that the word force. never could hardly be questioned, a hardy and intelligent peasant from Entre Minho e Douro, Tras os Montes, or Beira found his way into the military force abroad. Asiatics and Eurasians were there in plenty, and barbarous half-naked Africans formed much the larger proportion of the rank and file. Within a century and a half a Portuguese army on foreign

service sank from being a highly-disciplined, brave, and intelligent body of men to a disorderly rabble of ill armed semi savages.

And we have now arrived at a time when in dealing with the Portuguese in Southern Africa one is never certain whether he is relating the deeds of Caucasians, of Asiatics, of Africans, or of mixed breeds. An individual with the name of a European grandee was as likely as not to be a half-caste from Goa. That would not be a matter of much importance if the deeds performed were worthy of being related, but the history of any Bantu tribe is as eventful and as instructive as the history of the Portuguese south of the Zambesi from the middle of the seventeenth to the middle of the nineteenth century. It is a tale of decrepitude and decay.

In 1645 the slave trade between Mozambique and Brazil was commenced. At that time the greater part of the western coast of Africa was dominated by the Dutch, and the South American planters were compelled to look elsewhere for a supply of labour. Until after the middle of the eighteenth century, however, the slaves exported from the country south of the Zambesi were few in number. It was not that the tribes there were averse to the sale of their captives on philanthropic grounds, for nowhere in the world were the vanquished and the feeble more harshly treated than by the interior Bantu tribes, as witness the Bakalahari of to-day, and as many as were needed for their own use were purchased by the residents of the various stations; but the slave markets farther north were more conveniently situated for the export

opening rsuits as he world loyment en more and as rpenters that was

ter the d hardly ie word. ad those d by the the last utch flys of war ers now ne of the ng them rings of reditable rom the fighting he word intelli-Montes. abroad. ty, and ich the Vithin a foreign

trade, and the negroes of the Mozambique coast, duller in intellect than the Batonga and the Makalanga though equally strong in frame, were regarded as preferable for plantation work. But during the latter half of the eighteenth and the early years of the present century, when the gold-washing and agricultural industries were destroyed by the wars that laid waste the country, a large proportion of the slaves that had previously been kept for their own service by the Portuguese residents were sold for exportation to Brazil.

The system of carrying on commerce was frequently changed. At first a royal monopoly, administered by officers appointed by the crown, it next became, as has been already related, a monopoly contracted for by the governors. In 1674 an order was issued by the king depriving the governors of the trade in ivory, which was placed under control of a special junta or body of commissioners. In 1680 the junta was abolished, and trade in general was thrown open to all Portuguese subjects, upon payment of customs duties. But in the condition of the Portuguese people at that time, this was equivalent to a complete cessation of commerce except by officials in the country, and therefore in 1696 an attempt was made to form a strong mercantile company, and a monopoly of buying and selling was granted to it by the government. This also failed, and in 1701 the junta was restored. In 1710 another attempt was made to throw trade open, but the sale of wrappers, or pieces of calico about two yards in length, from which the principal profit was derived, was reserved for the government, and therefore

as a matter of course the project fell through. What commerce existed was carried on under control of the junta until 1739, when that body was found guilty of peculation, and was replaced in its duties and powers by a similar commission sitting at Goa.

All this time the governors had been engaged in traffic under the control of the junta, and when free trade was permitted, every one else had to compete with them. On the 1st of April 1757, however, a royal order was issued that the governors should receive salaries for their services and should carry on trade no longer, and another order of the 7th of May 1761 made commerce free to every subject of the crown. But orders such as these could not be adequately enforced in Southern Africa. Corruption was general everywhere, all who had power were bent upon the accumulation of wealth by any means, and the only result of the new regulations was that the governors employed agents to traffic for them while they themselves lived in indolence and debauchery. They never moved from their houses during the heat of the day, and when they went out in the evenings it was in a palanquin with silken awnings. Indoors they feasted on the richest viands, and their harems were like those of the Arab sheikhs whom they had supplanted.

Matters connected with commerce remained in this state until the 17th of October 1853, when trade was thrown open to the people of all nations.

The government was always striving to raise a revenue from the country, but never succeeded \cdot in obtaining any considerable amount. Among the plans adopted during the eighteenth century was that of

e) :

duller alanga ed as latter resent altural waste at had by the on to uently

red by as has for by by the ivory, inta or a was pen to ustoms ople at tion of therestrong g and is also n 1710 en, but it two it was erefore

giving out to individuals great tracts of territory, to which the crown had a shadowy claim arising from concessions by native chiefs, but over which it was not able to exercise real authority. A man-he might be a European or a Goanese or a half-breed of any kindwho had either acquired an extensive influence with the natives, or who had a large number of slaves, or who was sufficiently wealthy to employ a strong armed force, had a tract of land termed a prazo da corôa assigned to him on payment of a small sum yearly. Several of the prazos were of the size of English counties, and at one time there were as many as fifty-four of them loosely attached to Tete, and thirty-one similarly connected with Sena. At the most prosperous period these eighty-five prazos brought in to the royal revenue about £500 sterling a year. There were a few also in the neighbourhood of Sofala and Inhambane.

They were granted for three lives, with the condition that they were to descend to the eldest daughter of the first and second proprietor, who was to marry a Portuguese born in Europe. The proprietor had considerable judicial power conferred upon him, and was free to make money in any way that he could. Sometimes a man who enjoyed the confidence of the natives would amass great wealth and live in a kind of barbaric splendour on his prazo, but he was always exposed to the chances of war, for he received no protection from the nominal government. Properly speaking, such a man was as much a native chief as a Portuguese subject. He could even carry on hostilities with a neighbour without any notice being taken of it, while for the payment of a few pounds yearly he retained all his former

rights in case he should at any time find it necessary to return to the country of his birth.

Prazos were often held by women, and one of the most considerable was granted to the Dominican order. On some of them large buildings were erected, with lofty rooms and thick walls to keep out the heat, and their proprietors were noted for the most profuse hospitality to the strangers and travellers who occasionally visited them. Their tables were spread with vegetables and fruit of almost all varieties, grown in their gardens, with the flesh of domestic and wild animals, the costliest wines of Europe, and imported delicacies of every description. They were served by numerous slaves, and lived altogether in luxurious ease, the condition perhaps most respected by the natives around them. But such people were not colonists, nor did they set an example of morality that was worthy of being followed by their dependents.

In course of time one after another of the prazos south of the Zambesi were destroyed in the tribal wars of the country, until at length, when nearly all were overrun and in possession of hostile clans, on the 22nd of December 1854 a decree was issued abolishing the system. The decree was not enforced, however, by the local authorities, except that the method of inheritance was no longer observed, and prazos held by individuals who arrogated to themselves the rights of feudal lords, and who regarded their people as mere serfs, continued in existence.

During the eighteenth century the Portuguese lost their possessions on the coast north of Cape Delgado. When their decline was apparent to all the people of

ry, to from is not t be a indwith ves, or armed corôa yearly. counfour of nilarly period evenue also in

ndition of the Portuderable free to imes a would splento the om the a man subject. ghbour ne payformer

the East, the Arabs took courage, and in 1670 attacked Mozambique, but failed in the attempt to get possession of S. Sebastião. The next strongest fort on the coast was at Mombasa, and in 1700 it was wrested from its feeble garrison. In 1725 it was recovered, but four years later the blacks rose in insurrection against Alvaro Caetano de Mello e Castro, the last of the Portuguese governors, and drove him away. A little later the Arabs acquired the stronghold. Feeling its helplessness, the government at Lisbon then withdrew its representatives from Zanzibar and Pate, to prevent their forcible expulsion, and thereafter confined its claims to Pemba and the coast below Cape Delgado.

During the eighteenth century and the first half of the nineteenth almost interminable wars were carried on among the Bantu. In some of them the Portuguese took part, but in general they were passive onlookers, for they avoided interference whenever there was no certain object to be gained by espousing the cause of a combatant. The details of these wars would be valueless, even if they could be related with the utmost accuracy, which is not possible, as there are no accounts extant from the Bantu chans. A mere enumeration of the principal events connected with them is therefore all that need be given.

In 1696 Sofala was attacked by a powerful clan, which was repulsed, but which kept a large portion of the back country closed against Europeans during the next thirty-three years.

In 1701 Sena and Tete narrowly escaped destruction in a war which the Portuguese affirmed was provoked by the military commandant José da Fonseca Coutinho.

In 1708 the captain Antonio Simões Leitão was killed in battle with the energy, but his successor, Rafael Alvares da Silva, managed to arrange terms of peace.

In 1722, in return for assistance against an enemy, the chief Masisa signed a cession of a tract of land sixty-five miles in length along the coast opposite the Bazaruto islands. In the same way in 1760 the chief Beve ceded a large tract of land near Tete, which was subsequently partitioned out as prazos.

A defeat of the Portuguese on the mainland near Mozambique in 1753, in which about half of the whole military force they could muster at the time perished, prevented them from taking any part in the civil wars among the Makalanga which disturbed the whole country almost immediately afterwards, and which resulted in 1759 in the tribe being broken into fragments. One of the chiefs retained the title of monomotapa and the old zimbabwe, but he and his successors were men of very little importance, and the reputation of the Makalanga was gone for ever. Henceforth each of the clans regarded itself as an independent tribe, and took a name different from the others. Jealousies and feuds prevailed among them, and left them at length belpless before ferocious invaders.

In 1774 the Kiteve country was overrun by a horde from the interior, and the only Portuguese trading station in it except Sofala was destroyed.

Little wars succeeded each other until 183⁴, when the tribes in the lower Zambesi valley were in general commotion, and Sena was for a time in great danger. This place was very little larger now than in the days of Francisco Barreto. It contained ten houses built in

tacked session ie coast from its ut four against of the A little eling its vithdrew prevent ined its zado. t half of e carried rturuese nlookers, was no cause of be valueutmost accounts ration of therefore

ful clan, ortion of nring the

struction provoked Coutinho.

the European style, one church, and a small fort. A number of native huts stood close by. There were not more than twenty white inhabitants, including three military officers and a priest, and in 1830 these had been obliged to abandon the place temporarily on account of a famine. There were sixty blacks called soldiers, but they were very little in advance of the barbarians around them. Sena escaped destruction, more through the forbearance of the Bantu than through any resistance the inhabitants were capable of making.

And now came the most terrible of all the invasions the country had ever witnessed. Two tribes that had fled from Zululand settled near each other on the Sabi river, where they quarrelled, and fought until one—the Angoni—pushed its way northward to the shore of Lake Nyassa, to become a scourge to the tribes residing there. The other—the Abagaza—under the far famed chief Manikusa, remained behind to devastate the land from Delagoa Bay to the Zambesi river, and to subject all who were spared to continual plunder.

The captain of Inhambane was so rash as to attempt to assist a friendly clan against Manikusa. Inhambane, which had been permanently occupied since 1730, had then about twenty-five Portuguese residents, all told, and the garrison of the little fort S. João da Boa Vista consisted of about a hundred negroes. The village contained a church, dedicated to Nossa Senhora da Conocicão, and a few houses built in the European style, though none of great size, as the station was inferior in importance to those on the Zambesi. The result of the interference with Manikusa by the captain

of Inhambane was the plunder of the village and the slaughter of the captain himself and all the inhabitants except ten individuals who managed to escape, 3rd of November 1834.

Sofala had sunk to be a place of very little note. Its fort had fallen into decay, and its best houses were built of mud. Still it had a captain and a garrison of negroes. In 1836 it was attacked, when the fort managed to hold out, but all else was plundered and destroyed. The military commandant, José Marques da Costa, then collected the friendly natives in the neighbourhood, and with them and his negroes ventured to give the enemy battle, with the result that every individual of his force perished. Sofala was occupied again, but never recovered its former position, insignificant even as that was.

From that date until quite recently the havoe created among the Bantu between the Zambesi and the Limpopo by the Abagaza on the south, the Makololo on the north-west, and the Matabele on the west, was very great. Many of the ancient clans were quite exterminated, and of those that remain in existence few occupy the same ground that their ancestors did. In the years 1852 and 1853 especially they were scattered and destroyed with no more compunction than if they had been vermin.

There is a little island called Chiloane (Tshilwané), off the coast about forty miles south of Sofala. It is nearly divided into two by a sluggish creek, and is not at all an attractive place, but it has a fairly good harbour, and it is secure against ravages by Bantu from the mainland. Some of the half breeds and

ort. A ere not g three ese had rily on s called of the truction, through naking. nvasions that had on the tht until d to the e to the a-under ehind to Zambesi continual

attempt hambane, 1730, had all told, Boa Vista e village nhora da European ation was sesi. The ne captain

others who lived among the natives in the neighbourhood of the ancient gold port removed to this island, and since 1862 a military force has been stationed there to protect them. A lighthouse has also been built on Tshingani Point on the island, though the commerce of the place is very small.

In 1.855 some of the refugees from the mainland went to reside on the island Santa Carolina, one of the Bazaruto group, and a small garrison was stationed there as an evidence that the Portuguese were the owners.

Sena was then partly in ruins, but a few good houses were still standing, and were occupied by Europeans who sent out native traders to procure ivory in barter. The place was surrounded by a hedge of trees of recent growth, intended as a protection against sudden forays by enemies. The church was destroyed, and the fort, built chiefly of sun-dried bricks, was out of repair. Some time previously a body of natives from the south had overrun this part of the country, and after killing lifty-four of the Portuguese and half breeds, had driven the remaining inhabitants of the village to the islands in the Zambesi. An arrangement was then made that the traders should pay to the chief of the conquering horde a certain quantity of merchandise yearly, and on this condition they were allowed to return.

By a royal decree dated 19th of April 1752 the eastern coast of Africa was separated from the government at Goa, as it had been for a few years after 1569, and Francisco de Mello e Castro was appointed governor and captain general, with a salary of £666 13s. 4d. a

year. He was to reside at Mozambique, and all the other officials from Cape Delgado to the bay of Lourenço Marques were placed under his authority. These officers continued to be directly appointed by the king until October 1838, when the governor general was permitted to nominate the heads of the different stations for the royal approval.

In 1763 municipal government was introduced into the little settlements. A delegate of the captain general went round, and with as much ceremony as possible inaugurated the new system. At Mozambique, Quilimane, and Zumbo, north of the Zambesi, and at Tete, Sena, Sofala, and Inhambane, south of that river, a magistrate, a prosecutor who was also treasurer, a secretary, and three aldermen were elected. But in most of these places municipal institutions were mere names. There was not a sufficient number of people competent to fill the offices, much less an adequate body of electors. There was no revenue, nor any means of raising one. The only purpose served was to make a show on paper, for no object of utility could be gained by such parodies of European town governments.

The same might be said of a much more recent measure, the formation in 1856 of a junta, or council, for the province of Mozambique, consisting of thirteen members, in which Tete was allotted two representatives, and Sena, Sofala, Inhambane, and Lourenço Marques each one. At the same time the term of office of the heads of the stations was extended from three to five years, in order to obtain the advantage of experience.

The old trading and mission stations in the interior were now so completely lost that no one could even

ighbours island, tationed so been ugh the

nainland , one of stationed were the

ew good pied by procure ed by a is a proie church sun-dried viously a this part ir of the remaining Zambesi. ers should a certain condition

1752 the le governfter 1569, l governor 13s. 4d. a

point out their sites, and all vestiges of the influence once exercised by the Portuguese in that part of the country had disappeared. Their knowledge of the central regions of the continent, however, had been somewhat enlarged since the days of Barreto and Homem.

It is impossible to ascertain exactly how far westward missionaries penetrated during the sixteenth, seventeenth, and eighteenth centuries, because they had no means of determining longitudes, and no descriptions of their travels are extant from which their routes can be traced. As they could not erect substantial buildings, there are no ruins to mark the limits of their wanderings, and the old names of the places where they laboured are known no more. About seventy miles north-east of Buluwayo, in some ruins called by the present natives Umtungala ka Mamba, which date from a time far earlier than the appearance of the Portuguese in South Africa, a seal has recently been found bearing the name Bernabe de Ataide encircling the symbol IHS, but it is quite as likely to have been carried there as an ornament or charm by some native as to have been lost there by the missionary who once owned it.

It is possible, however, that missionaries penetrated as far westward as Buluwayo. White traders may also have gone up the Zambesi farther than Zumbo and Dambarare, though it is not very likely that they did. Their custom was to remain at a central station, and to send out native agents to collect gold dust and ivory. In no case can it be said that the Portuguese ever conquered, or ruled over, or owned any

territory beyond the present boundary of their sphere of influence. The vassalage of the monomotapa was only on paper, and even in that form ceased after a few years, owing to wars and revolutions, which were followed by the withdrawal of the Europeans.

From very early days there was a desire on the part of the government at Lisbon to form a connection between the eastern coast and Angola by means of a caravan path, but it was impossible to open such a road. The tribes in the way were constantly at war, they spoke different dialects, and each one was ready to strip a traveller who should attempt to pass through its territory. Trifling articles of merchandise, which probably changed hands many times in transit, passed over at long intervals from coast to coast, but no individual, white or black, is known to have accomplished the journey before the present century, nor was any reliable information obtained concerning the upper course of the Zambesi or the territory south of it.

In May 1796 a man named Manuel Caetano Pereira left Tete for a journey inland, and upon his return reported that he had reached the residence of the chief Cazembe, in about longitude 29° east of Greenwich, but his account was not relied upon. He accompanied the expedition of 1798, and was found to have no knowledge of value.


On the 3rd of July 1798 a properly equipped expedition, commanded by Dr Francisco José de Lacerda e Almeida, a man of scientific attainments and great general ability, left Tete with the object of trying to reach the western coast. After encountering all the


nfluence t of the of the ad been eto and


ir westxteenth, se they no dech their ect subie limits e places About e ruins Mamba, bearance recently uide enikely to charm by the

netrated rs may Zumbo hat they station, Id dust e Portuned any

1







difficulties of African travel where the tribes are uncontrolled, the expedition arrived at the kraal of Cazembe, but there the leader, worn out with fever, fatigue, and annoyance, died on the 18th of October. The chaplain Francisco João Pinto then took command. He did not attempt to proceed farther, and after remaining with Cazembe until July 1799, set out to return to Tete, which place he reached on the 22nd of November of the same year. The results of this expedition were meagre, though some knowledge of the country to the north-west was obtained.

The honour of accomplishing the journey across Africa for the first time is due to two native traders named Pedro João Baptista and Amaro José, who were in the employment of Lieutenant-Colonel Francisco Honorato da Costa, director of the fair of Mucarv in the district of Pungo Andongo. These men were entrusted with a letter to the captain of Tete, and left Muropue in Angola on the 22nd of May 1806. One of them, Pedro João Baptista, was sufficiently well educated to be able to keep a kind of journal, but they had no instruments of any kind with them, nor were they competent to make observations. On the 2nd of February 1811, four years and eight months after setting out, they delivered the letter at Tete, and in May of the same year left on their return journey. They reached Loanda again safely, and thus accomplished the feat of crossing the continent in both directions. Some knowledge of the interior far north of the Zambesi was gathered from these intrepid travellers, but no information whatever concerning. the country or the people to the south.

On the 1st of June 1831 a large expedition left Tete to follow up Dr Lacerda's exploration to the west coast. Major José Maria Correia Monteiro was in command, Captain Antonio Candido Pedroso Gamitto was next in authority and also journalist, and there were no fewer than four hundred and twenty blacks in different capacities. But the difficulties encountered were so great that from the kraal of Cazembe the expedition turned back, after despatching a letter to the governor of Angola by some trustworthy black traders of the party. The letter was dated 10th of March 1832, and was delivered on the 25th of April 1839. Thus it was not by Europeans, but by blacks, that this transit of the continent was effected.

On the next occasion it was performed by three Arab traders from Zanzibar, who, finding themselves far in the interior in want of merchandise, pushed on to the nearest coast, and reached Benguela on the 3rd of May 1852. The governor of Angola offered a million reis (£208 6s. 8d.) and the honorary title of captain to any one who would return to Zanzibar with the traders, and describe the route between the two coasts. A resident of Angola named Antonio Francisco Ferreira da Silva Porto accepted the offer, but after travelling a hundred and seven days he could go no farther, and therefore turned back. He sent some of his people on, however, who reached Mozambique safely on the 12th of November 1854.

It was reserved for the reverend Dr David Livingstone to be the first white man to cross Africa from coast to coast, and to be also the first to give reliable information upon the interior of the country south of

bes are craal of h fever, October. ok comher, and 799, set d on the esults of nowledge

y across e traders who were Francisco Mucarv nen were Fete, and 606. One htly well rnal, but them, nor On the nths after e, and in journey. s accomin both far north intrepid oncerning.

the upper course of the Zambesi. This famous explorer proceeded northward from the Cape of Good Hope along the healthy highlands of the interior to Linyanti, the residence of the paramount ruler of the Makololo tribe, about midway between the two oceans. There he resided long enough to acquire the confidence of the chief Sebetuane,¹ and, after the death of that renowned warrior, of his son Sekeletu. In order to open a trade route to the sea, the value of which these chiefs were capable of appreciating, Sekeletu provided Dr Livingstone with an ample escort, and sent a quantity of ivory with the caravan for sale on the coast.

Having Linyanti in the centre as a base of supply, more than half the difficulty of crossing the continent was done away with. To that point a waggon road was open from the south, and everything needed for the journey was collected there with little difficulty. On the 11th of November 1853 the caravan left the Makololo kraal, and on the 31st of May 1854 arrived

¹ Sebetuane was born on the northern bank of the Caledon river, in the territory now termed British Basutoland. In 1821 the tribes between the Caledon and the Vaal were attacked by others who were fleeing from the Zulu spear, and in one great body, known as the Mantati horde, they crossed the Vaal and made their way westward, destroying everything in their line of march. On the 26th of June 1823 they were defeated near Lithako by a body of Griqua horsemen, and they then broke into sections and dispersed in different directions-Sebetuane, at the head of one strong party, cut his way northward, and settled at Linyanti, on the river Chobe, a tributary of the Zambesi. Here he was a terrible scourge to the clans far and near. His son Sekeletu, who succeeded him, died of leprosy, and then the Makololo, as the tribe formed by Sebetuane was termed, broke up. See vol. iii of my History of South Africa.

safely at Loanda in Angola. After resting there nearly four months, on the 20th of September Dr Livingstone set out to return, but the journey back to Linyanti could not be accomplished in less than a year.


It was evident that the route to the west coast was too difficult to be of much use, and the explorer therefore resolved to try to open up a water way by the Zambesi to Quilimane. Leaving Linyanti on the 3rd of November 1855, equipped and attended as before, he followed the great river down to the sea, discovering on the way the magnificent Victoria fall. After touching at Tete, where he left most of his companions to await his return from England, he arrived at Quilimane on the 20th of May 1856. Thence he proceeded to Europe, and four years later returned to Linyanti by the same route.

Since that time the continent has frequently been crossed, and soon the various details of its features were known, and full information was obtained concerning the tribes that occupy it.

nous exof Good terior to er of the o oceans. e confiddeath of In order of which Sekeletu scort, and r sale on

of supply, continent gon road needed for difficulty. n left the 54 arrived

aledon river, 21 the tribes ers who were nown as the ay westward, of June 1823 presemen, and t directionsy northward, itary of the ar and near. and then the d, broke up.



CHAPTER VIII.

REVIVAL OF ACTIVITY IN PORTUGUESE SOUTH AFRICA DURING THE LAST HALF OF THE NINETEENTH CENTURY.

CHAPTER VIII.—Contents.

Cause of the importance of Delagoa Bay-Inspection of the bay by a Dutch vessel in 1688-Occupation of the western shore of the bay by the Dutch-Inspection of the bay in 1757-Occupation of the southern and castern shores of the bay by an Austrian expedition in 1776-Expulsion of the Austrians by the Portuguese-Construction of a fort on the Espirito Santo by the Portuguese in 1787-Occurrences at the fort until 1822-Visit of the English surveying expedition under Captain Owen - Destruction of the Portuguese fort by the Abagaza - Annexation of Inhaka and Elephant islands to Natal-Dealings with the chief Umzila-Treaty of 1869 between Portugal and the South African Republic - Arbitration concerning the claims of Great Britain and Portugal to the southern and eastern shores of Delagoa Bay-Decision in favour of Portugal-Construction of a railway inland from Lourenço Marques-Present condition of Lourenço Margues-Importance of the harbour of Beira-Claim of Portugal to the whole interior of the continent-Negotiations between the British and Portuguese governments-Occupation of the interior plateau by the British South Africa Company -- Arrangements with the chief Umtasa-Occurrences at Umtasa's kraal-Collision between British and Portuguese forces-Treaty of 1891 between Great Britain and Portugal-Construction of a railway to connect Beira with the interior -- Account of the Chartered Mozambique Company -- Method of administration by this Company - Description of Inhambane-Insurrection of Nyande and Bonga-Description of Tetc-Recent disturbances-Present condition of the country.

CHAPTER VIII.

REVIVAL OF ACTIVITY IN PORTUGUESE SOUTH AFRICA DURING THE LAST HALF OF THE NINETEENTH CENTURY.

AFTER 1838, when the emigrant farmers from the Cape Colony began to settle on the highlands of the interior between the Vaal and Limpopo rivers, the southern part of the territory claimed by the Portuguese along the eastern coast acquired a value it never had before. The excellent harbour at the mouth of the Espirito Santo in Delagoa Bay was the nearest port to the newly occupied territory, and efforts were repeatedly made to open a road to it.¹ These did not succeed for many years, owing to the prevalence of fever near the coast and to the intermediate belt of land being infested with the tsetse fly, but the position of the bay made it certain that in time all the difficulties of establishing communication through it between the South African Republic and the outer world would be overcome.

In early years the Portuguese had been accustomed

the bay by of the bay uon of the xpedition in nstruction of -Occurrences g expedition fort by the to Natal-Portugal and he claims of rn shores of ruction of a of Lourenço Portugal to n the British r plateau by th the chief ween British Britain and with the iny --- Method nhambane---Cete-Recent

¹ For a full account of these efforts, see Vols. IV and V of my *History of South Africa*.

to send a vessel occasionally from Mozambique to purchase ivory from the natives on the shores of Delagoa Bay, but in 1692 this traffic was abandoned. No jurisdiction had ever been exercised there by anyone except the chiefs of the different tribes, who had always been quite independent of foreign control.

In 1688 the Dutch galiot Noord was sent by the authorities in Capetown to inspect the bay, and found an English vessel there, whose people had set up a tent on shore and were trading freely with the natives. The Portuguese pangaio, manned by blacks, with three European officers, arrived from Mozambique while the Noord was at anchor, but no remonstrance whatever was made against the English and Dutch acting as they pleased. The officers of the galiot busied themselves with surveying the bay, and laying down on a chart its channels and shoals, with all their bearings and distances. The Portuguese took their goods ashore, and occupied a simply constructed lodge or hut, to which the natives came with ivory, gum, and provisions This had always been the method of carrying for sale. on the traffic.

Some time afterwards the Dutch East India Company, incited by a report of the existence of valuable gold mines in the neighbourhood, resolved to take possession of the place, and fitted out an expedition in Holland for that purpose. In March 1721 this expedition arrived, and finding no representative of Portugal, nor even any trace of visits previously made by Portuguese except an aged runaway slave and some ruins of a temporary trading station on one of the islands, proceeded to select a site for a fort and a factory.

The place chosen was on the northern bank of the Espirito Santo, where recently the town of Lourenço Marques has been built. The Dutch were thus the first Europeans to attempt to establish themselves permanently on the shores of Delagoa Bay, and their fort was the first structure of the kind erected there. The position was retained by them, without the slightest interference or remonstrance from the Portuguese, until December 1730, when it was abandoned, owing to its unhealthiness and the lack of material for profitable trade.¹

A quarter of a century later, that is in 1755, a small party of men was sent from Mozambique to establish a trading station. They took up their residence on the southern bank of the Espirito Santo, and carried G_{4} traffic with the natives for ivory. They remained, however, a very short time.

In June 1757 the Dutch ship *Naarstigheid* put into the bay dismasted and so leaky that it was with difficulty she could be kept afloat. Her crew remained there over two years before they were relieved, without seein hearing of any Portuguese. The country around was thoroughly explored, and several men, while endeavouring to make their way to the Cape of Good Hope, travelled beyond Port Natal. At their farthest point they found some half breeds, children of two Englishmen who had been saved from a wrecked ship. They also learned that a Dutch vessel had recently visited Port Natal. At that time the

mbique to shores of abandoned. re by anys, who had trol.

ent by the and found t up a tent he natives. with three while the whatever acting as sied themdown on a ir bearings ods ashore, or hut, to provisions of carrying

ndia Comf valuable d to take pedition in this expeof Portumade by and some ne of the a factory.

¹ A full account of the occupation by the Dutch of the fort on the western shore of Delagoa Bay is given in the second volume of my *History of South Africa*. The station was a dependency of the Cape Colony.

most powerful chief in the neighbourhood of the bay was a man named Mangova, who was the ruler of the tribe living along the Tembe river, and who had the hereditary title of Kapela, just as the chief of the Makalanga had the hereditary title of Monomotapa. The tribe that occupied the island Inhaka and the peninsula south of it was then in a state of vassalage to him.

In 1776 an Austrian expedition, fitted out with the sanction of the empress Maria Theresa by an association termed the Asiatic Company of Trieste, arrived in the bay with the object of establishing trading stations on its shores. The expedition was commanded by an Englishman, Lieutenant Colonel William Bolts, who selected sites for posts on the island of Inhaka and near the mouth of the Maputa river. At the last-named place a small fort was constructed, and thirteen guns were mounted on it. No Portuguese were there at the time, but nearly two years afterwards, when the viceroy at Goa came to learn of the existence of the Austrian establishments, he sent a protest against their continuance, on the ground that the shores of the bay were Portuguese territory.

The government at Lisbon followed up this protest by an order to the viceroy to endeavour to assert his right by arms, and in consequence the frigate S. Anne was sent from Goa with as strong a force as could be got together to expel the Austrians. Meantime the people at the bay were stricken with fever, and in a quarrel with the natives some of the principal officers were killed and the station on the island of Inhaka was destroyed.

On the 30th of March 1781 the S. Anne reached her

destination. There were two unarmed vessels under the Austrian flag in the bay when she arrived, both of which were seized and sent to Goa. The few feverstricken people at the fort on the Maputa river were incapable of offering resistance. The Portuguese commandant, Joachim Vicente Godinho de Mira, made them prisoners, and destroyed the little building. This matter caused some correspondence between the Austrian and Portuguese governments, but the former did not attach much importance to it, and ultimately, without any close examination, the sovereignty of the latter over the territory enclosing the bay was recognised.

Towards the close of the same year, 1781, some men were sent from Mozambique to construct a station, but were prevented from doing so by the natives. In 1787, however, another party from Mozambique constructed a fort on the site which the Dutch had occupied on the northern bank of the Espirito Santo, and opened a trading establishment. Then, for the first time, the Portuguese occupation was more than transient.

In 1794 civil war broke out in the kapela's tribe, and José Correia Monteiro de Mattos, commandant of the little fort, by taking part with one of the combatants, obtained a nominal deed of cession of the whole country to the king of Portugal. The document was dated 10th of November 1794, but no steps were taken to enforce authority of any kind.

In October 1796 two French frigates entered the bay and destroyed the fort, which was then occupied by an unusually strong garrison of eighty men. The Portuguese retired into the back country, where they

f the bay er of the b had the ef of the nomotapa. and the vassalage

with the n associaarrived in g stations ded by an Bolts, who a and near ast-named teen guns here at the he viceroy Austrian r continubay were

is protest assert his e S. Anne ald be got he people a quarrel ere killed estroyed. ached her 2.0

lived in the greatest discomfort until May 1797, when a vessel arrived from Mozambique and took them away.

The place remained without occupants until the 7th of June 1799 when the captain Luis José, arrived with a detachment of troops from Mozambique. There was war at the time among the Bantu on the northern side of the Espirito Santo, so he entrenched himself on the other bank, where he remained about a year, when with comparative safety he was able to remove to the site that the Dutch had occupied.

On the 5th of April 1805 José Antonio Caldas, who was then captain of the fort, obtained from a native chief a deed of cession to Portugal of a considerable tract of land north of the Espirito Santo, which that chief had wrested from its previous owner. But the weakness of the garrison and the circumstances of the time were such that no real cession was intended, and the relation of the two parties to each other remained as it was before.

The trade of the place, which was almost entirely limited to the barter of ivory, was so small that the profits were insufficient to cover the cost of the garrison, trifling as that was. The English and the Americans for many years had carried on a whale fishery there, without troubling themselves to ask permission from the government that elaimed sovereignty over the inlet, but when some Portuguese tried the same industry, it failed in their hands. The system under which the American and English seamen were employed was that of payment according to results, and that was probably the cause of their success, though

)7, when ok them

the 7th ved with here was hern side elf on the hen with the site

ldas, who a native nsiderable nich that But the ces of the nded, and remained

t entirely that the t of the and the a whale ask pervereignty tried the ne system men were sults, and s, though they asserted that it was disregard of the value of time which prevented the Portuguese from maintaining their own against active competitors in this or any other enterprise. In November 1824 an exclusive monopoly of the commerce of this bay was granted to a Company, that did nothing, however, to increase the volume of trade, and in January 1835 its privilege was withdrawn.

Towards the close of 1822 an English exploring and surveying expedition, under Captain Owen, of the royal navy, entered Delagoa Bay. It was provided with credentials from the government at Lisbon to the Portuguese officials on the coast, in which they were required to render all the assistance in their power, as the object was purely scientific. But when Captain Owen requested protection for his boats' people while they were surveying the rivers, he was informed by the commandant of the fort that the natives were not subject to the Portuguese government, and that he must depend upon his own resources. That was the true condition of matters at the time. Accordingly the English officers acted thereafter as if Portuguese sovereignty did not extend beyond the range of the guns of the fort, and when Mazeta, the chief of the tribe along the Tembe river, offered to cede his country to Great Britain, Captain Owen accepted the cession. A document to that effect was drawn up and formally signed and witnessed on the 8th of March 1823. That the chief did not realise what he was doing is, however, certain, and this deed of cession was of no greater value, honestly considered, than the one covering the same ground made to the Portuguese in November 1794.

On the 23rd of August 1823, Makasane, chief of the

tribe occupying the territory between the Maputa river and the sea, that is the same tract of land that had once belonged to the friendly ruler Garcia de Sá, affixed his mark to a document by which he placed himself and his country under the protection of Great Britain. Captain Owen's object in obtaining this declaration was to secure for England the two islands Inhaka and Elephant, which were regarded as more healthy stations than any on the mainland, and behind which there was good anchorage for ships. But no force was left for Makasane's protection, and beyond the existence of the formal document there was nothing to show that Great Britain had obtained a foothold there.

Some of the old names of the rivers were changed by this expedition into English ones. Thus the Manisa became the King George's, but the old designation of that stream near its mouth survives until to-day, and the new one is now seldom used, while the upper course is always known as the Komati. The Da Lagoa or Lourenço Marques became the Dundas, but recently the Bantu name Umbelosi has driven all the others out. The estuary called the Espirito Santo was changed into the English river, and is still frequently so termed.

After the departure of the English expedition the commandant of the Portuguese fort obtained from the chiefs who had affixed their marks to the documents a counter declaration, to the effect that they were subjects of the king of Portugal, as their fathers from time immemorial had been. The exact value of all these documents and declarations was very shortly

tested. The captain Lupe de Cardenas with a junior officer and thirty-nine blacks called soldiers made a show of hoisting the Portuguese flag on the banks of the Tembe river, whereupon Mazeta, the chief who was asserted to be a subject of Portugal as his ancestors had always been, attacked the party, killed Cardenas and twenty-six of his men, and obliged the ensign and the remaining thirteen negroes to surrender and submit to his mercy. There is no reason to believe that it would have fared differently with an English officer under similar circumstances.

In this precarious manner the fort or trading station continued to be held until 1833, without authority of any kind over the neighbouring Bantu clans being exercised. It was just the other way, for the tenure under which the Portuguese occupied the ground on which they lived was one of sufferance on condition of friendly behaviour towards the strongest of their neighbours. They were there at the mercy of the barbarians.

For some years the country around Delagoa Bay had been devastated by war of an exceptionally ferocious character. The ruling section of the tribe now known as the Abagaza had broken away from the terrible destroyer Tshaka, and was spreading havoc among the less highly disciplined people of the north. Many of the clans were exterminated, and others were reduced to the most abject condition, all their property being seized, and their serviceable children of both sexes being taken away to swell the ranks of their conquerors. On the 22nd of October 1833 a strong body of warriors of the Gaza tribe appeared before the fort on the Espirito Santo. They were provided with no other weapons

puta river that had a de Sá, he placed of Great ning this to islands as more ad behind But no d beyond s nothing foothold

anged by Manisa nation of -day, and er course Lagoa or recently ne others nto was equently

tion the from the cuments ey were ers from e of all shortly

than short-handled stabbing assagais, so they could not effect an entrance, but during the night of the 27th the captain Dionysio Antonio Ribeiro, seeing an opportunity to escape, evacuated the place, and with his men retired to the island Shefina, which lies close to the coast. On the following day the Abagaza destroyed the fort, and then pursued the Portuguese to the island and captured them all. The prisoners were brought back to their ruined habitation, and were there put to death.

Again, however, as soon as the disturbances passed over, some men were sent from Mozambique, and the fort was rebuilt. In 1852 the independence of the farmers who had settled on the interior highlands was acknowledged by Great Britain, and the importance of the bay was realised in England, where the documents obtained by Captain Owen in 1823 were not forgotten, though no action beyond a little correspondence between the authorities at London and Lisbon had ever been taken upon them. Matters were left in abeyance, however, until the 5th of November 1861, when Captain Bickford, commanding her Majesty's ship Narcissus, planted the British flag on the islands Inhaka and Elephant, which he proclaimed British territory, and together with the adjoining roadstead he declared to be annexed to the colony of Natal. This action was protested against by the Portuguese, and a lengthy correspondence between the two governments ensued.

Captain Bickford had hardly set sail when a man, who was destined to occupy a prominent position thereafter in South-Eastern Africa made his appearance at the Portuguese fort on the Espirito Santo. His name was Umzila. He was a son of the recently deceased chief

Manikusa, and having incurred the jealousy of his father he had been obliged to flee and for some time had been living as a refugee in the South African Republic.¹ Upon the death of Manikusa, his son Maweva succeeded as chief of the Abagaza, but a strong party favoured Umzila, who was much the abler man of the two.

On the 1st of December 1861 Umzila applied to Onofre Lourenço de Andrada, captain of the fort on the Espirito Santo, for assistance against his brother. Manikusa, his father, had been a terrible scourge to the Portuguese, and Maweva, his brother, bade fair to be equally hostile. He, on the contrary, offered to recognise the sovereignty of the king of Portugal, and to cede all the land up to the Manisa river, in return for military assistance. The captain Andrada was not in a position to give much help. His whole force could not have stood five minutes in the open field against the weakest of Maweva's regiments, but he recognised that a crisis had come, and that if Umzila was unsuccessful, the Portuguese possession of any part of the coast south of the Zambesi river would be at an end. What Umzila needed also was not so much men as arms and ammunition, and he could spare a few antiquated firelocks and a quantity of gunpowder.

An arrangement was therefore entered into, and on the 2nd of December 1861 the cession of the territory —though it was not yet in the giver's possession—was formally made. All the assistance that was possible

¹ For an account of Umzila's residence in the South African Republic see Volume V of my *History of South Africa*.

could not 27th the portunity en retired oast. On fort, and captured to their es passed , and the e of the inds was rtance of ocuments forgotten, pondence had ever abeyance, Captain Narcissus. aka and ory, and red to be was prony corred.

nan, who hereafter e at the nme was red chief

was then afforded to Umzila. The war between the brothers lasted many months, but at length in two battles, fought on the banks of the Manisa on the 17th and the 20th of August 1862 Maweva's adherents were completely crushed. Umzila then became undisputed chief of the Gaza tribe, and until his death ruled over nearly all the Bantu in that large expanse of territory marked in the maps as Gazaland, extending from the Zambesi river on the north to the Manisa on the south, and from the fringe of the great interior plain down to the shore of the Indian sea. Throughout his life he remembered the assistance that had been given to him by the Portuguese, but did not always refrain from hostile actions towards them, and certainly never regarded himself as their subject. To control a tribe as powerful as his, the means to compel obedience to authority must be ever present, no matter what flag is supposed to wave over the territory, and the Portuguese at that time had no force in South-Eastern Africa that could command respect.

They were, however, beginning to improve their position, which had already passed its lowest point of depression. A favourable turn in their affairs was taking place in the lower Zambesi valley, as will presently be related, and on the Espirito Santo a much stronger and better fort than the one previously existing was constructed in 1864, which was strengthened three years afterwards by the addition of four small batteries. A few houses were built on the adjoining ground, and thereafter the site came to be generally called Lourenço Marques.

On the 29th of July 1869 a commercial treaty was

concluded between the governments of Portugal and of the South African Republic, as the state established by the emigrant farmers from the Cape Colony was called, and in it a boundary line was fixed from the parallel of $26^{\circ} 30'$ south latitude along the highest ridge of the Lebombo mountains to the centre of the lower poort of Komati, where the river of that name passes through the range, thence in a straight line about north by east to Pokioenskop on the northern bank of the Olifants river where it passes through the mountains, thence in a direction about north-west by north to the nearest point of the mountains of Chacundo on the Umvubu river, and thence in a straight line to the junction of the Pafuri and Limpopo rivers.

Such a treaty could not be regarded with indifference by the British government, whose interests in South Africa were likely to be seriously affected by it. Accordingly the claim to the southern and eastern shore of Delagoa Bay, based on the documents obtained by Captain Owen, attracted greater attention, but naturally the Portuguese government refused to acknowledge it. Arbitration was then decided upon, and on the 25th of September 1872 a protocol was signed at Lisbon, by which the contending parties agreed to submit their respective claims to the decision of the president of the French Republic.

The case for Portugal was well worked out, though many mere suppositions were made to appear as incontrovertible facts, and numerous papers were put in which could easily have been proved to be of no weight whatever. Their records and ancient histories were searched, and everything that favoured their claim was

ween the in two the 17th ents were ndisputed ruled over territory from the the south. down to is life he en to him rain from nly never a tribe as edience to nat flag is Portuguese frica that

ove their t point of s was takpresently n stronger sting was ned three batteries. ound, and Lourenço

reaty was

brought forward, while all that opposed it was carefully held back. Among their documents was a treaty between Great Britain and Portugal, in which the territories of the latter on the East African coast were declared to extend from Cape Delgado to the bay of Lourenço Marques, which they reasonably interpreted as including that bay. Real effective occupation of any part of the country beyond the precincts of their fort they could not prove, nor could they show the exercise of substantial control over any of the native clans living in the vicinity. But their discovery of the bay, their commercial dealings with the tribes on its shores, the cessions on paper made to them, and what more has been related in this chapter, they fully proved.

The English case was less carefully prepared. It could not have been brought to appear as good as that of the Portuguese, but by a careful search in the archives of the Cape Colony, it might have been considerably strengthened. An attempt was made to show that the bay of Lourenco Marques mentioned in the treaty put in by the Portuguese really meant the estuary of the Tembe, Umbelosi, and Matola, that is the Espirito Santo or English River. Some of the documents relied upon by the other side were explained away, but the fact that the territory in dispute had for centuries been within the sphere of influence of the Portuguese—though at irregular intervals and to a very limited extent only-could not be disturbed. If the Portuguese claim to the southern and eastern shores of the bay was weak, the English claim was weaker still.

 $\mathbf{284}$

On the 24th of July 1875 Matshal Macmahon, president of the French Republic, issued his award, which gave to Portugal the territory as far south as the parallel of latitude of 26° 30′ from the ocean to the Lebombo mountains. That included the territory of Tembe, defined as bounded on the north by the Espirito Santo or English River and the Lourenço Marques, Dundas, or Umbelosi River, on the west by the Lebombo mountains and on the south and the east by the river Maputa and the shore of Delagoa Bay. In it was also comprised the territory of Maputa, between the Maputa river and the sea, including the Inhaka peninsula and the islands Inhaka and Elephant.

Various schemes for the construction of a railway between Lourenço Marques and the capital of the South African Republic had been projected before the publication of the award which secured the seaboard to Portugal, but all had fallen through. On the 11th of December 1875, less than five months after that event, a treaty was entered into between the governments of the two countries, which provided for the free interchange of the products of the soil and industry of the republic and the Portuguese possessions, for the importation free of customs duties through the port of Lourenço Marques of a great many articles destined for the republic and for the importation of all other articles thus destined upon payment of duty at the rate of three to six per cent of their value, as also for the construction of a railway from the harbour inland. Owing to political events in South Africa this treaty could not be carried into effect for some years, but it was revived and ratified again on the 7th of October 1882.

carefully a treaty hich the bast were he bay of interpreted pation of a of their show the he native ery of the bes on its and what

pared. It d as that h in the been conde to show ed in the neant the la, that is ne of the explained te had for nce of the to a very d. If the n shores of as weaker

On the 14th of December 1883 the Portuguese government granted a concession for the construction of a railway about fifty-two miles in length, from Lourenço Marques to . . Poort, on the western boundary. The subsidy offered was ample, still it was only in March 1887 that a Company was formed in London to carry out the work. In November 1888 the line was opened to a point which was believed to be on the Portuguese boundary, though soon afterwards it was ascertained to be some distance short, and then, as it could not be completed within the stipulated time, the government took advantage of the opportunity and on the 24th of June 1889 confiscated the railway. This led to interference by Great Britain and the United States on behalf of the shareholders, but after much negotiation the Portuguese authorities retained the line, and the amount of compensation to be awarded to the Company was referred for decision to three Swiss lawyers.

Meantime on the republican side a railway was being constructed from the Portuguese border at Komati Poort towards the heart of the country. In July 1895 this was completed and joined to the great southern line through the Orange Free State and the Cape Colony, so that there is now complete communication between Capetown and Lourenço Marques. A large proportion of the commerce of the South African Republic finds its way to Delagoa Bay, and with the vast development of the gold fields within that republic during recent years, the traffic is as much as the line can carry.

Lourenço Marques has thus become a place of considerable importance. A town of some size has sprung up, and is rapidly growing, though the death rate is

exceedingly high. It is believed, however, that with the drainage of a great marsh adjoining it the place will become less unhealthy. The means of landing and shipping goods with facility are being provided, and a lighthouse at the entrance to the harbour has been built. The residents of the town are of various nationalities, a large proportion being English and Germans. There is no commerce of any consequence with the surrounding territory, which is, as of old, in possession of Bantu clans, the existence of Lourenço Marques as a town being due solely and entirely to the transit of merchandise and passengers between the shipping and the railway to the interior. Yet it is to-day much the most important place in the Portuguese possessions in South-Eastern Africa.

Next to it comes Beira, a town unknown ten years ago, and which sprang into being as the ocean terminus of a road from a settlement—not Portuguese—in the interior. Beira is at the mouth of the Pungwe river, not far north of Sofala. It has an excellent harbour, capacious, with good depth of water, and easy of access. The Arabs had once a small settlement there, but the Portuguese never occupied the place in olden times, and when the Asiatics retired, it fell into such utter decay that for more than three centuries it was completely forgotten.

Owing to negotiations with Germany and France relative to the partitioning of the continent, in 1887 Portugal advanced a claim to the whole territory between Angola and Mozambique down to the South African Republic, but Great Britain immediately announced that her sovereignty would not be recog-

ortuguese ruction of Lourenço ooundary. in March 1 to carry as opened ortuguese rtained to ld not be vernment e 24th of l to inter-States on egotiation , and the Company rs. was being t Komati July 1895 thern line Colony, so between portion of finds its opment of ent years,

ce of conas sprung h rate is

nised in places not occupied by a sufficient force to maintain order. There were no Portuguese at all at that time on the highlands north of the Limpopo, nor had a single individual of that nation, as far as is known, even visited the clans there within the preceding century. The Matabele chief Moselekatse had conquered the greater part of the country in 1838 and subsequent years, had slaughtered most of its inhabitants, and ruled over the others with a ferocity unknown except among African tribes. The border of the Matabele raids on one side was the border of the Gaza raids on the other, and Lobengula, son and successor of Moselekatse, was the recognised lord of the interior plateau from the Limpopo to the Zambesi, acknowledging or pretending to acknowledge no superior. Gungunhana, son of Umzila and grandson of Manikusa, was the real lord of nearly all the territory between the edge of the interior plateau and the sea, and though the Portuguese claimed him as a subject, he was to all intents and purposes independent of control.

This condition of things was indisputable, yet the intense jealousy of many Portuguese was aroused when early in 1888 an agreement was made by a British commissioner with Lobengula, in which that chief bound himself to refrain from entering into correspondence or concluding a treaty with any other state or power, and the territory governed by him was declared to be within the British sphere of influence. That they had never occupied the country, and never could occupy it, was not taken into consideration, it was the background of a line of coast which their navigators had first discovered, and along which they had military and trading

it force to e at all at npopo, nor far as is he precede had con-1838 and its inhabiy unknown the Mata-Gaza raids iccessor of he interior cknowledgr. Gunguisa, was the the edge of the Portuall intents

le, yet the pused when y a British that chief correspondte or power, elared to be at they had d occupy it, background ad first disand trading stations, and that was sufficient in their opinion to justify their claim to it.

Negotiations were opened between the governments of Great Britain and Portugal, but while they were proceeding subjects of both countries were busy securing rights from native rulers. Two Portuguese—Colonel Joaquim Carlos Paiva de Andrada and Lieutenant Cordon—with some black troops visited various petty chiefs, and induced them to accept flags and in some instances to allow a few of the so-called soldiers to be stationed at their kraals. At the same time several energetic Englishmen obtained from the Matabele chief various concessions, which were united in the hands of one strong Company, to which on the 29th of October 1889 a royal charter was granted.

In August 1890 an agreement was entered into by the governments of Great Britain and Portugal, in which the eastern limits of the British South Africa Chartered Company's territory were defined, but it was not ratified by the cortes, though it served as a basis for a temporary understanding between all the parties whose interests or whose passions were involved. At this time a strong body of men, fitted out by the Chartered Company, was on the way from the Cape Colony to the northern territory, and on the 11th of September 1890 reached the site of the present town of Salisbury, where the British flag was formally hoisted and the country taken in possession in the name of the Queen.

On the way up the pioneer expedition had constructed forts at Tuli, Victoria, and Charter. From Charter the Company's administrator, Mr Archibald Colquhoun, with Mr Frederick Courteney Selous and a small escort,

travelled eastward to the kraal of Umtasa, the principal chief of the Manika country. With this chief, on the 14th of September, an arrangement was made, by which he placed himself under the protection of the British South Africa Company, to whom he granted a concession of mineral and other rights in his country. He declared that he was not, and never had been, under subjection or vassalage to the Portuguese government, but that a trading station had with his consent been established by the Mozambique Company in 1888 at a place called Andrada in the Masikesi district, some twenty miles to the south-east, and he knew that an agent of this Company-João de Rezende by name-was residing there. A policeman and a native interpreter were left with Umtasa to represent the British South Africa Company, and Mr Colquhoun then rejoined the pioneers at Salisbury.

Mr Selous rode over to Masikesi to visit the Portuguese station, and on the way met two officers with a party of black attendants, who were bearers of a protest against the arrangement just made with Umtasa, and who claimed a vast extent of territory to the westward as being in the dominions of their sovereign. In that territory not a single Portuguese was then resident, and there were not ten individuals of that nation in the whole of Manika.

That they had a special claim upon the allegiance of Umtasa, resting chiefly upon the position in which he stood to a man named Gouveia, was afterwards brought forward. This Gouveia, or Manuel Antonio de Sousa as he was called by the Portuguese, was a native of Goa who had settled in Africa shortly

after the middle of the century. He was a man of considerable force of character, and had performed services of great importance for the crown. Having obtained a prazo, he armed and trained his dependents upon it, and then acted like a powerful feudal lord in mediæval times in Europe, being in matters affecting his retainers and in disputes with his neighbours almost, if not quite, independent, though in everything else acknowledging the supremacy of the Portuguese government.

He went to the aid of the people of Sena, drove away their Gaza oppressors, and released them from the ignominy of paying tribute. He recovered much of the territory that had formerly been prazos and that had been overrun by the subjects of Manikusa. Services so eminent were warmly acknowledged by the governor general at Mozambique and by the authorities in Lisbon, and Gouveia was appointed capitão mor of a great district and had the honorary title of colonel conferred upon him. For twenty years the body of men that he commanded, consisting entirely of his black dependents, was almost the only military force employed by the Portuguese in South-Eastern Africa at a distance from their stations. Under these circumstances war could not be conducted as if the combatants were European soldiers, and Gouveia's reputation among his neighbours was rather that of a daring and successful freebooter than of an official of a civilised government.

In 1873 the chief of the largest clan in Manika died, and there was a quarrel concerning the succession. One of the claimants was Umtasa, but he was defeated

principal ief, on the by which he British a concesntry. He en, under vernment, isent been 1888 at a rict, some w that an ame—was nterpreter tish South joined the

he Porturs with a a protest ntasa, and westward In that resident, at nation

allegiance in which fterwards Antonio uese, was a shortly

in battle and driven away. This was just such an opportunity as Gouveia was wont to take advantage of, so he went to the aid of Umtasa, whom he succeeded in establishing firmly in the chieftainship as a vassal of his own. At the same time, however, Umtasa necessarily became a dependent of Umzila, who was paramount over all the Bantu in that region. Thus he had two overlords, which meant that two individuals more powerful than himself claimed and exercised the right of levying tribute from him and his people at any time. And as both of these overlords were regarded as Portuguese subjects, it followed that he also was in the same position.

In addition to this he had been invested with the office of chief by the commandant of Sena, and had received the appointment of sergeant-major of Manika. Further, in February 1888 Colonel De Andrada had hoisted the Portuguese flag at his kraal, and had left the flag in his keeping. On all these grounds, the Portuguese authorities claimed Umtasa as a subject and the district occupied by his people as part of the dominions of their crown.

The British South Africa Company's officers, on the other hand, declined to take any notice of the Portuguese claim, because it was evident Umtasa himself did not recognise it, and because those who made it had no means of maintaining order or protecting life and property, the essential duties of sovereignty. They did not admit that Gouveia's followers constituted a force such as a civilised government had a right to employ.

In October a report reached Salisbury that Colonel

293

De Andrada and Gouveia with a band of followers were on the way from the east towards Umtasa's kraal. Mr Colquhoun at once sent a few policemen to support the chief, and soon afterwards increased the number to thirty and directed Captain Patrick William Forbes to take command. Captain Forbes arrived at Umtasa's kraal on the 5th of November, and formed a temporary camp at a short distance from it. He then sent a messenger to Masikesi, where Colonel De Andrada and Gouveia then were, with a protest against their proceeding farther with an armed force.

Colonel De Andrada had no wish to precipitate matters. He was a highly educated and amiable man, who had resided ten or twelve years in South Africa, where he had held various offices under the government, besides being the occupant of a prazo at the mouth of the Zambesi. He knew perfectly well that any force which he and Gouveia could bring into the field would be unable to meet the British South Africa Company's police in battle. Besides he was a director of the Mozambique Company, and his interests were all on the side of peace. But he was also a Portuguese colonel of artillery, and his pride and patriotism revolted against being turned away from a place that he had more than once visited before, and that he regarded as Portuguese territory. His ostensible mission was to open a road to the interior from the head navigable water of the Pungwe and to arrange matters in connection with the exploitation of some mines, in the interests of his Company. He resolved therefore to proceed on his journey. On the 8th of November Gouveia arrived at Umtasa's

such an advantage succeeded a vassal Umtasa who was on. Thus adividuals reised the people at ords were that he

with the and had Manika. Irada had had left unds, the a subject part of

rs, on the ortuguese f did not t had no life and y. They stituted a right to

t Colonel

kraal, and was foliowed shortly afterwards by Colonel De Andrada and João de Rezende, when their whole following amounted to between two and three hundred men, including palanquin-bearers, carriers, and personal attendants.

Captain Forbes now resolved upon decisive action. On the 14th of November with twelve troopers of his police he entered Umtasa's kraal, and arrested Gouveia and the two Portuguese gentlemen, who had just retired from an interview with the chief. The natives looked on with approbation, and were ready to assist if that had been necessary. Gouveia's men were encamped under some trees several hundred yards away, where they were surprised by the remainder of the British police, and were disarmed before they could make any arrangement for resistance. De Rezende was permitted to return to Masikesi, but Colonel De Andrada and Gouveia were sent as prisoners to Salisbury, and left that place under escort for Capetown. At Tuli, on the way, they met Dr Jameson going up to assume the administration of the British Chartered Company's territory, and by him were released from further restraint. From Capetown Gouveia proceeded to Mozambique by steamer, and Colonel De Andrada took passage to Portugal to lay the matter before his government.

After the arrest of their leader and the seizure of their arms, Gouveia's men fled homeward, and to prevent the Mozambique Company's trading station at Andrada in Masikesi from being plundered, Captain Forbes placed a temporary guard there. He then proceeded to visit various native chiefs living between

 $\mathbf{294}$

the Busi and Pungwe rivers, with whom he entered into friendly arrangements, his object being to secure a road to the coast at Beira, a place which the Mozambique Company had recently made use of as a harbour.

There was great excitement in Portugal when intelligence of the events at Umtasa's kraal reached that country. Bands of students pressed forward as volunteers to defend the honour of their flag, and were sent with all haste to Beira. It seemed as if the ancient spirit of the people of the little kingdom had revived, and that they were ready to proceed to the last extremity in an attempt to get nominal possession of a territory that could be of no use whatever to them. The government, however, was not so far carried away with the prevailing excitement as to cease negotiations for a friendly settlement with the British authorities.

Upon the arrival of the first party of volunteers at Beira, they were sent forward with some negroes from Angola, under command of Major Cardas Xavier, to occupy Andrada. They arrived at that station on the 5th of May 1891. Not far distant was a camp of the British South Africa Company's police, fifty-three in number, commanded by Captain Heyman. On the 11th of May a Portuguese force, consisting of about a hundred Europeans and three or four hundred Angola blacks, was sent out to make a reconnaissance, and at two in the afternoon fell in with the English pickets, who retired upon the camp. The Portuguese followed, and an action was brought on, which resulted in their total defeat, with a heavy loss in killed and wounded. There were no casualties on the British side. Umtasa and his followers watched the engagement from the top

y Colonel eir whole hundred personal

ve action. ers of his l Gouveia l just ree natives to assist en were ed yards emainder ore they ce. De cesi, but prisoners cort for Jameson British were re-Gouveia lonel De matter

seizure and to station Captain Ie then between

of a hill out of range of the shot, and expressed great satisfaction with the result, though probably they would have done the same if the position of the combatants had been reversed.

The whole Portuguese force now fled precipitately to the seacoast, abandoning Andrada, which the British Chartered Company's men occupied on the following day. They found there some stores, of which they took possession as lawful spoil of war, but the most valuable part of the booty consisted of eleven machine guns that had been left behind.

Meantime the negotiations between the two governments in Europe had been brought nearly to a close, and when intelligence of the collision arrived, they were quickly completed. On the 11th of June 1891 a treaty was signed at Lisbon, in which the boundary between the British and Portuguese possessions south of the Zambesi was declared to be a line starting from a point opposite the mouth of the river Aroangwa or Loangwa, running directly southward as far as the sixteenth parallel of south latitude, following that parallel to its intersection with the thirty-first degree of longitude east of Greenwich, thence running eastward direct to the point where the river Mazoe is intersected by the thirty-third degree of longitude east of Greenwich, following that degree southward to its intersection by the parallel of south latitude of 18° 30', thence following the upper part of the eastern slope of the Manica plateau southward to the centre of the main channel of the Sabi, following that channel to its confluence with the Lunte, and thence striking direct to the north-eastern point of the frontier of

the South African Republic. It was agreed that in tracing the frontier along the slope of the plateau, no territory west of longitude 32° 30' east of Greenwich should be comprised in the Portuguese sphere, and no territory east of longitude 33° east of Greenwich should be comprised in the British sphere, except that the line should, if necessary, be deflected so as to leave Umtasa's kraal in the British sphere and Masikesi in the Portuguese sphere.

The treaty provided further that in the event of either of the powers proposing to part with any territory south of the Zambesi assigned to its sphere of influence, the other should have a preferential right to the territory in question, or any portion of it, upon terms similar to those proposed.

It provided for the transit of goods across the Portuguese territory during the following twenty-five years upon payment of a duty not exceeding three per cent of their value, for the free navigation of the Zambesi, for the construction of lines of telegraph, and for facilitating transit of persons and goods of every description over the waterways of the various rivers and over the landways which supply means of communication where the rivers are not navigable.

A very important clause provided for the immediate survey and speedy construction of a railroad between the British sphere of influence and the navigable water of the Pungwe river, and for encouraging commerce by that route.

And now, for the first time, the Portuguese territory in South Africa was properly defined on all sides, and was secured from invasion by tribes beyond its border.

ssed great ably they n of the

ecipitately he British following nich they the most machine

o governo a close, ved, they une 1891 boundary ons south ting from angwa or r as the ing that st degree ing east-Mazoe is ongitude hward to itude of eastern e centre channel striking ntier of

It contained as great an area as its owners could by any possibility make beneficial use of, and as many natives as they had sufficient power to control. It would not have been to their advantage if the boundary had been laid down farther westward. They could not colonise any of the land beyond it, and without colonisation on a large scale, an addition of territory would have implied nothing more than additional expense and additional responsibility. Now, with ample scope for their commercial enterprise, with an assured revenue, and with two flourishing seaports-Lourenco Marques and Beira—in their possession, their prospects were brighter than ever before. This they owed to the settlement of other European nations on the highlands away from the coast, and their pride, which was wounded by seeing the vast interior of the continent in other hands, might be soothed by the reflection.

In accordance with the terms of the treaty, the construction of a railroad has been commenced, and one hundred and eighteen miles have already been opened for traffic. The inland terminus is at present at Chimoio, about forty miles east of Andrada in Masikesi. The other terminus is at Fontesville, on the Pungwe river, some fifty or sixty miles by the course of the stream above Beira, the ocean port. The line was constructed with capital furnished by the British South Africa and Mozambique companies, the former having a slightly larger number of shares than the latter. The gauge is only two feet and a half. From Beira goods are sent up the river in small steamers and lighters to Fontesville, and are then transferred to the railway,

s could by as many ntrol. It boundarv could not t colonisaory would l expense aple scope n assured -Lourenco prospects owed to s on the ide, which or of the ed by the

y, the cond, and one en opened present at Masikesi. The Pungwe rse of the e was contish South er having a tter. The a goods are ighters to e railway, which passes through the belt of country infested by the tsetse-fly, so that transport by ox-waggons from the terminus at Chimoio to Salisbury and places beyond is comparatively easy.

Beira is built on a tongue of sand extending into the river. The site is the healthiest on that part of the coast, and for this reason the railroad must ultimately commence there, instead of at Fontesville, which is a fever-stricken locality. The new town has advanced with rapid strides, and is already a place of considerable importance.

The whole of Portuguese South Africa between the Zambesi and Sabi rivers, except the district of which Tete is the centre, is now ruled by the Mozambique Company. This Company was formed in 1888 as a mining corporation, the acquisition of the gold-fields of Manika being the inducement to the shareholders to subscribe the capital. On the 11th of February 1891, however, the Company obtained a royal charter, which conferred upon it large administrative powers. The charter was followed on the 30th of July by a royal decree, and on the 28th of December of the same year by the publication of statutes, which documents combined form the present constitution. The Company has a monopoly of all mineral and commercial rights, which it may lease in detail to associations or individuals, it is under an obligation to introduce a limited number of colonists, and it has taxing and governing powers subject to the supreme authorities at Lisbon.

The chief official of the Mozambique Company in the territory between the Zambesi and Sabi rivers has the title of governor, and resides at Beira. The country

 $\mathbf{299}$

is divided into districts, over each of which a commissioner, subordinate to the governor, presides. The officers who administer justice are appointed by the supreme government, and are not subject to the Chartered Company, but to the governor-general at There are courts at Beira, Sena, Mozambique. Andrada, Sofala, Chiloane, Gouveia, and Chupanga. Sena and Sofala have not recovered their old importance, small as that was, and are now insignificant places compared with Beira. Andrada and Chiloane have been described. Gouveia and Chupanga, recently the centres of prazos, can hardly yet be dignified with The last-named-Chupangathe name of hamlets. on the southern bank of the Zambesi, is well known to English readers as the burial place of Mrs Livingstone, wife of the celebrated explorer, and of Mr Kilpatrick, a member of the surveying expedition under Captain It is one of the most beautiful localities in Owen. a land that abounds with charming scenery, but the deadly fever must for ever prevent it from becoming a place of note.

The old system of giving out great tracts of country as prazos has been abolished, unless the whole territory be regarded as one great prazo in possession of the Chartered Mozambique Company. By that Company unoccupied ground is now allotted for agricultural purposes on quit-rent tenure, but no area larger than five thousand English acres can be held by any individual or association. Occupation of ground and mining are open to people of all nationalities, upon condition of their submission to the laws of the country.

The tract of land between the Limpopo and Manisa

1 a commissides. The ted by the ect to the -general at eira, Sena, Chupanga. old importnsignificant d Chiloane ga, recently gnified with Chupangall known to Livingstone, Kilpatrick, der Captain localities in ry, but the becoming a

s of country ble territory sion of the at Company agricultural larger than y individual mining are condition of

and Manisa

rivers, from the border of the South African Republic to the sea, is held by another Company under a concession from the crown, dated 16th of November 1893, but nothing has yet been done to develop its resources.

Inhambane, the port of the territory between the Limpopo and the Sabi, has made some progress of late years, though as it is dependent upon trade with the natives only, it is far less important than Lourenço Marques or Beira. The village consists of a church and a few houses and shops.

There remains the territory of which Tete is the seat of government, between the Zambesi and the Anglo-Portuguese border west of the Mozambique Company's district. Early in the present century the greater number of the prazos there were almost denuded of people, so many were sent away as slaves to Brazil. Washing for gold ceased, and the larger part of the territory reverted to the condition in which it was when white people first saw it. The village of Tete sank to be a mere depôt of the ivory trade.

Thus long before 1853 Portuguese influence had been declining, and in that year it was completely lost by the insurrection of a Goanese half breed named Nyande, who was the holder of an extensive prazo. This man armed and trained some four hundred black dependents, and then built a strong stockade at the confluence of the Luenya with the Zambesi, from which he exacted tribute upon all commerce passing up and down. Two of the neighbouring chiefs were induced by the authorities of Tete to attack him, but were repulsed, and their people were exterminated as a warning to others.

Nyande then sent a division of his force, under his son Bonga, or as called by the Portuguese Antonio Viçente da Cruz, against Tete, when the village was plundered and most of the buildings burned. The church and a few houses were spared, and the fort, into which the inhabitants retired, was not taken. In the following year, 1854, two hundred men were sent from Lisbon to suppress the revolt, but after suffering from hunger, fever, and other forms of misery, they were defeated by Bonga, and those who remained alive were obliged to retreat.

In 1855 an amnesty was offered to Nyande, but he declined to accept it, and continued his career of robbery. The unfortunate inhabitants of Tete were reduced to great distress, but nothing could be done to relieve them, and no shadow of Portuguese authority remained beyond the range of the guns of the fort.

A few years later Nyande died, and was succeeded by his son Bonga. Efforts were made to conciliate the new chief, who ...as appointed sergeant-major of Masangano, but he would not desist from plundering far and near, nor submit to control of any kind. Early in 1867 he massacred a number of people, and then a force eight hundred strong was raised at Mozambique and sent against him. On the 6th of August this force, when close to the stockade, was attacked by the robber captain, and was defeated with great slaughter.

In 1869 Portugal made another effort to recover her authority. A hundred artillerymen and four hundred fusileers, well equipped with war material, were sent from Lisbon, and were joined by three hundred and

under his Antonio llage was ned. The the fort, aken. In were sent r suffering sery, they ined alive

rande, but career of Tete were d be done ese authorins of the

succeeded nciliate the or of Madering far nd. Early , and then lozambique , this force, the robber er.

recover her 1r hundred were sent 1ndred and fifty soldiers from Goa and as many Africans as could be enlisted and armed along the Zambesi. But the campaign was so badly conducted that the men were suffering from want of food before they reached the scene of action, and the military movements were carried on with the utmost vacillation and want of skill. Bonga's stockade was bombarded with artillery for three days without a breach being effected, and the army was so distributed that the best section of it was surprised and annihilated. The failure of the expedition was complete, and those who escaped slaughter were few.

From that time until 1888 Bonga's power—the power of an audacious and merciless ruffian—was supreme. Then Gouveia took the matter in hand, and not the least of the services which he performed for his government was the capture of the stockade and the dispersion of the robber band. Arrangements with various chiefs along the river followed, and the Portuguese influence was again restored.

Tete has been rebuilt, and now contains the church which was spared when the village was plundered by Bonga and from twenty to thirty stone houses of European pattern, roofed with red tiles. It is protected by a small garrison of black troops with white officers, who occupy a quadrangular fort overlooking the river. The European residents, officials included, do not number more than twenty-five or thirty, for the commerce of the place is small. A native town of ordinary huts stands close behind the European quarter. The government of Tete, as of all the Portuguese stations in South Africa except those under the administration of the Chartered Company, is military in form, and sub-

ordinate to Mozambique. The Jesuits have recently established a mission here and also at a station a few miles distant. There are extensive coal fields in the neighbourhood, and it is possible that, owing to them, the village may some day become a thriving place.

Throughout the whole territory from the Zambesi to Lourenço Marques difficulties in controlling the Bantu clans have been experienced of late years, but Portugal has opened her eyes to the fact that it is necessary to employ other and better forces than convicts and uncivilised negroes, and she has succeeded in establishing her authority fairly well. In a war with a chief named Makombi in 1892 Gouveia lost his life, but his opponents were vanquished. More recently the great chief Gungunhana assumed an attitude which compelled the government to bring him to account by force of arms. With his defeat and capture as these pages are being written, it may be anticipated that the peace of the country has been secured, at least for some time to come.


Lines of steamships now connect the various harbours with Europe by way of the Red sea, and with the British settlements of Natal and the Cape Colony. The commerce of the territory has made rapid progress. Unfortunately a large proportion of it is in the hands of Indian traders, a class of people who do not contribute to the strength of a country, nor improve it in any way. But in all other respects the prospects of Portuguese South Africa seem brighter to-day than at any previous time since Pedro da Nhaya built the first fort on the river bank of Sofala.

 $\mathbf{304}$

e recently ation a few lds in the g to them, olace. . Zambesi to the Bantu t Portugal necessary nvicts and ı establishith a chief life, but his y the great n compelled by force of hese pages t the peace r some time

us harbours d with the olony. The d progress. the hands do not conprove it in prospects of day than at ilt the first

SOURCES OF INFORMATION



SOURCES OF INFORMATION.

THE books consulted by me when writing this history were the following:---

de Barros, João : da Asia, dos feitos que os Portuguezes fizeram no descubrimento e conquista dos mares e terras do Oriente. João de Barros while he lived as well as after his death had the reputation of being a faithful historian, and his account of the deeds of his countrymen in the East bears evidence of great industry and care. He was born in 1496, and died on the 20th of October 1570. He held important offices under the crown of Portugal. From 1522 to 1525 he was captain of S. Jorge da Mina on the western coast of Africa, from 1525 to 1528 he was treasurer of the Indian department, and in 1532 he received the appointment of factor of the India house, which gave him the direction of all the Eastern trade. At this period of his life he spent his days in business, and his nights with his books. De Parros had access to the journals, letters, and reports of the early discoverers and officers of all classes in India and Africa, and from these sources his information was derived. He was the author of a good many other books, none of which, however, have the permanent value of his great work here referred to. This is divided into four parts, each covering a decade, the first of which was published in 1552, the second in 1553, the third in 1563, and the fourth in 1613, long after the author's death. The edition which I have used was published at Lisbon in nine crown octavo volumes in 1778, and I have drawn very largely from it.

Pacheco, Duarte : Esmeraldo de situ Orbis. This narrative of the Portuguese discoveries in Africa, with a geographical description of them, was written during the reign of King Manuel, and was

first printed by the government in 1892. There were two manuscripts in existence: one in the public library at Lisbon and the other at Evora. For my knowledge of the work I am indebted to the Right Honourable Cecil J. Rhodes, prime minister of the Cape Colony, who had it translated into English, type-written, and bound in two volumes, for his own use, and who was kind enough to lend it to me. I have not taken much from it.

A series of documents in the archives at Lisbon, relating to Eastern Africa, which commence on the 30th of September 1508 and end on the 9th of May 1752. These documents include the letters and instructions of the king to the viceroys concerning African affairs. They were copied, translated into English, typewritten, and bound in chronological order for and at the expense of the Right Honourable Cecil J. Rhodes, prime minister of the 'Cape Colony, to whom I am indebted for their use. The advantage of having a scries of papers like these to refer to cannot be over estimated, as from them not only is information to be obtained which is not given by the Portuguese historians, but they fix dates, and furnish the means of testing the accuracy of the early narratives.

Osorius, Hieronymus: De Rebus Emmanuelis Regis Lusitanice. This work has always been regarded as one of authority Its author, who was bishop of Silves, was a man of education, with a fondness for research and a graceful style of writing. He lived from 1506 to 1580, and his work, which covers a period of twenty-six years, the most glorious in the history of Portugal, was first published at Lisbon in 1571. I have not taken much from it, but I have carefully compared it with the chronicles of Barros, which for my purpose are more complete.

Correa, Gaspar: Lendas da India. I have not a copy of this work in the original, and for my knowledge of it am indebted to the volume published in London by the Hakluyt Society in 1869, entitled The three Voyages of Vasco da Gama and his Viceroyalty, from the Lendas da India of Gaspar Correa, translated from the Portuguese, with Notes and an Introduction, by the Hon. Henry E. J. Stanley. As far as South Africa is concerned, Correa's account is certainly less trustworthy than the narratives of Barros and Osorius. His is legend, theirs are founded on documents written by the explorers. I have therefore taken nothing

were two at Lisbon vork I am les, prime to English, n use, and aken much

relating to ember 1508 nclude the concerning glish, typethe expense ister of the use. The to refer to information a historians, he accuracy

s Lusitaniae. hority Its tion, with a . He lived a period of of Portugal, taken much thronicles of

copy of this indebted to Society in nd his Vicenslated from Hon. Henry ed, Correa's arratives of ed on docuken nothing from this book, though I think it would be useful to anyone preparing a history of Portuguese India.

de Couto, Diogo : da Asia, dos feitos que os Portuguezes fizeram na conquista e descubrimento das terras e mares do Oriente. The author of this work was born in Lisbon in 1542, and was receiving a good education when the death of his father threw him at the early age of fourteen years upon his own resources. He went to India as a soldier, and spent ten years there in that capacity, when he returned to his native country. He was soon back in India, however, and busy in the study which fitted him for the great work that he afterwards took in hand. Only three decades of De Barros' history were then published, and De Couto's ambition was to bring that magnificent chronicle down to his own time. His writings attracted the notice of the king Filippe I of Portugal, who did this good deed, which historians should place to his credit, that he appointed Diogo de Couto Chronicler of the State of India and Principal Custodian of the Archives there. The first of De Couto's decades covers the same ground as the fourth of De Barros, but there are eight others, so that between these two writers we have a chronicle covering a hundred and twenty years. Unfortunately a small portion of De Couto's manuscript was destroyed by fire when the work was being printed, and it could not be recovered. The author died on the 10th of December 1616, after witnessing the commencement of the disasters that happened to his country. The edition of De Couto's work used by me is in fifteen volumes, and was published at Lisbon in 1778-88. I have drawn very largely from it.

dos Santos, Fr. João: Ethiopia Oriental, e varia historia de cousas notaveis do Oriente. A quarto volume in two parts, together five hundred and forty-six pages in double columns, printed in the Dominican convent at Evora in 1609. This book is one of the chief sources of information upon the Portuguese and the Bantu tribes in Eastern Africa during the last years of the sixteenth century. Its author was one of a large party of Dominican friars, who went from Portugal to India at the same time. He left Lisbon on the 13th of April 1586 in the S. Thomé, one of a fleet of five ships, and reached Mozambique on the 13th of August. Here some of the friars received instructions from the vicar general to proceed to different stations in

Eastern Africa. Fr. João dos Santos was sent to Sofala, Fr. Jeronymo Lopes to Sena, and Fr. João Frausto to Tete. Dos Santos arrived at Sofala on the 5th of December 1586, where he was warmly welcomed by the captain Garcia de Mello and by the friar João Madeira, of the same order, who had been some time resident there. He remained at this place until June 1590, when an order was received from the vicar general that he and his companion were to proceed to Mozambique. No vessels were at Sofala at the time, nor were any expected, so the two friars set out on foot to travel to Sena, where they thought there might be a boat going up the coast. They reached Sena on the 22nd of August 1590. The captain, Gonçalo de Beja, received them in a friendly manner, and lodged them in his own house. There was at that time only one clergyman on the Zambesi, who spent most of his time at Tete, so, as they found no boat would be leaving for Mozambique until the change of the monsoon, they arranged that the father Madeira should remain at Sena and the father Dos Sante should go to Tete for six or eight months. Not until July 1591 were they able to leave the Zambesi for Mozambique. During the next six years Dos Santos was stationed at Quirimba, Mozambique, and once more-for several months in 1594 and 1595-at Sofala. On the 22nd of August 1597 by order of the vicar general he left Mozambique to proceed to India. In him we have therefore an eye-witness of the condition of affairs at the Portuguese stations south of the Zambesi at their very best period. He was proud of them as outposts of his fatherland, and he was disposed rather to overrate than to underrate the exploits of his countrymen. Yet the picture which he gives of the forts and trading stations seems anything but grand at the present day. In the sixteenth volume of Pinkerton's General Collection of the best and most interesting Voyages and Travels in all Parts of the World, London, 1808 to 1814, there is an abstract in the English language of Dos Santos' book, but it is so defective that it cannot be used for historical purposes.

Some of the particulars which I have given of the early transactions of the English in South Africa I obtained from manuscripts in the records of the India Office, London. The accounts of the first English voyages to the East 1 took from The Principal Navigations, Voyages, Traffics, and Discoveries of the English Nation, made by Sea or over Land, to the South and South-east parts

of the World, by Richard Hakluyt, preacher, two quarto volumes, London, 1599; and Purchas his Pilgrimes, five large volumes, London, 1625. Hakluyt's work was the means of his obtaining the curatorship of the historical and geographical documents of the English East India Company. After his death these papers were entrusted to Purchas, by whom many of them were condonsed and published in his work above named. The original manuscripts have perished. The dates are according to the old style.

Eerste Schipvaert der Hollanders naer Oost Indien, met vier Schepen onder 't beleydt van Cornelis Houtman uyt Texel ghegaen, Anno 1595. Contained in the collection of voyages known as Begin ende Voortgangh van de Vereenighde Nederlantsche Geoctroyeerde Oost Indische Compagnie, printed in 1646, and also published separately in quarto at Amsterdam in 1648, with numerous subsequent editions. The original journals kept in the different ships of this fleet are still in existence, from which it is seen that the printed work is only a compendium. At the Hague I made verbatim copies for the Cape government of those portions of the original manuscripts referring to South Africa, and I found that one or two curious errors had been made by the compiler of the printed journal. As an instance, the midshipman Frank van der Does, in the ship Hollandia, when describing the Hottentots states : "Haer haer opt hooft stadt oft affgeschroijt waer vande zonne, ende sien daer wyt eenich gelyck een dieff die door het langhe hanghen verdroocht is." This is given in the printed journal: "Het hayr op hare hoofden is als 't hayr van een mensche die een tijdt langh ghehanghen heeft," an alteration which turns a graphic sentence into nonsense.

Begin ende Voortgangh van de Vereenighde Nederlantsche Geoctroyeerde Oost Indische Compagnie, vervatende de voornaemste Reysen by de Inwoonderen derselver Provincien derwaerts gedaen. In two thick volumes. Printed in 1646. This work contains the journals in a condensed form of the fleets under Cornelis Houtman, Pieter Both, Joris van Spilbergen, and others, as also the first charter of the East India Company.

Journael van de Voyagie gedaen met drie Schepen, genaemt den Ram, Schaep, ende het Lam, gevaren uyt Zeelandt, van der Stadt Camp-Vere, naer d' Oost Indien, onder 't beleyt van den Heer Admirael Joris vin Spilbergen, gedaen in de jaren 1601, 1602 1603

Sofala, Fr. Tete, Dos where he llo and by been some June 1590, hat he and essels were o friars set e might be the 22nd d them in a There was spent most be leaving y arranged the father Not until ozanıbique. Quirimba, 1594 and der of the a. In him f affairs at r very best erland, and he exploits f the forts resent day. ction of the Parts of the he English t it cannot

arly transcom manue accounts e Principal he English h-east parts

en 1604. Contained in the collection of voyages known as Begin ende Voortgangh van de Vereenighde Nederlantsche Geoctroyeerde Oost Indische Compagnie, printed in 1646, and also published separately in quarto at Amsterdam in 1648, with numerous editions thereafter. An account of the naming of Table Bay is to be found in this work.

Loffelycke Voyagie op Oost Indien met 8 Scheepen uyt Tessel gevaren in 't Jaer 1606 onder het beleyt van den Admirael Paulus van Caerden, haer wech genomen hebbende tusschen Madagascar ende Abissina deur. A pamphlet of forty-eight pages, published at Amsterdam in 1646.

Beschrijvinghe van de tweede Voyagie ghedaen met 12 Schepen naer d' Oost Indien onder den Heer Admirael Steven van der Hagen, waer inne verhaelt wert het veroveren der Portugeser Forten op Amboyna ende Tydor. A pamphlet of ninety-one pages, printed at Amsterdam in 1616.

de Jonge, J. K. J.: De Opkomst van het Nederlansch Gezag in Oost Indie. Verzameling van onuitgegeven Stukken uit het oudkoloniaal Archief. Uitgegeven en bewerkt door Jhr. Mr J. K. J. de The Hague and Amsterdam. The first part of this Jonae. valuable history was published in 1862, the second part in 1864, and the third part in 1865. These three volumes embrace the general history of Dutch intercourse with the East Indies from 1595 to 1610. They contain accounts of the several early trading associations, of the voyages and successes of the fleets sent out, of the events which led to the establishment by the states-general of the great Chartered East India Company, and of the progress of the Company until the appointment of Peter Both as first governor-general. Rather more than half of the work is composed of copies of original documents of interest. The fourth part, published in 1869, is devoted to Java, and with it a particular account of the Eastern possessions is commenced. The history was carried on as far as the tenth volume, which was published in 1878, but the work was unfinished at the time of the author's death in 1880.

de Bucquoi, Jakob : Aanmerkelyke Ontmoetingen in de Zestien Jaarige Reize naar de Indien. A small quarto volume published at Haarlem in 1744. This book gives an account of the formation of the Dutch fort and trading station at Delagoa Bay, with some particulars of that event not found in the Cape archives. De Bucquoi was attached to the party sent to form the station,

n as Begin eoctroyeerde published numerous ble Bay is

nyt Tessel ael Paulus gascar ende blished at

chepen naer lagen, waer 9 Amboyna at Amster-

ch Gezag in het oudko-J. K. J. de urt of this rt in 1864. nbrace the udies from rly trading ent out, of tes-general ie progress th as first k is com-The fourth it a particed. The which was time of the

de Zestien published the forma-Bay, with e archives. he station, in the capacity of surveyor and chartmaker. His narrative is highly interesting.

Francken, Jacob: Rampspoedige Reize van het O. I. Schip de Naarstigheid, in de terugreize van Batavia over Bengale naar Holland. Haarlem, 1761. This is an illustrated quarto pamphlet of one hundred and twelve pages, written by the sick-comforter of the Naarstigheid, a vessel which lay in Delagoa Bay for more than two years in a shattered condition. Francken gives an interesting account of the surrounding country and of the natives at the bay, as well as of the people met by various parties that endeavoured to make their way overland to the Cape Colony, but were compelled to return.

Prior, James: Voyage along the Eastern Coast of Africa to Mozambique, Johanna, and Quiloa, in the Nisus frigate. An octavo volume of one hundred and fourteen pages, published at London in 1819.

Narrative of Voyages to explore the Shores of Africa, Arabia, and Madagascar, performed in H.M. ships Leven and Barracouta, under the direction of Captain W. F. W. Owen, R.N., by command of the Lords Commissioners of the Admiralty. Two octavo volumes, London, 1833. The expedition was engaged in surveying the East African coast from Delagoa Bay northward at intervals between October 1822 and September 1825. In these volumes there is a good deal of information concerning the Portuguese settlements.

Botelho, Sebastião Xavier: Memoria Estatistica sobre os Dominios Portuguezes na Africa Oriental. A crown octavo volume of four hundred pages, published at Lisbon in 1835. The author of this book was governor and captain general of Mozambique from the 20th of January 1825 to the 21st of August 1829, and therefore one might reasonably expect something authoritative from his pen. But the historical and geographical inaccuracies are so numerous as to prove that his power of observation was small and his capacity for research still less. The book is of very little value. The only chapter in it from which I derived any information at all that I could depend upon is the one containing an account of the prazos of Tete and Sena.

Ensaios sobre a Statistica das Possessões Portuguezas na Africa Occidental e Oriental, na Asia Occidental, na China, e na Oceania, escriptos de ordem do Governo de sua Magestade Fidelissima a Sen-

hora D. Maria II, por José Joaquim Lopes de Lima e Francisco Maria Bordalo. Three volumes were written before Sr. De Lima's death, and were published at Lisbon 1844 to 1846, but he did not reach as far as Eastern Africa. The work was then entrusted to Sr. Bordalo, who completed it in three more volumes. The first of Bordalo's volumes was published at Lisbon in 1859, and is devoted entirely to Eastern Africa. It has been most carefully written, and as its materials were drawn from original documents in the public records and from other trustworthy sources, it is thoroughly reliable. The author treated his subject in a judicial manner, though, as a patriotic Portuguese, he was unable to detect the true causes of his country's want of success in Eastern Africa. No English writer has ever dealt more severely than he with the general corruption of the seventeenth century, or with the decline and fall of missionary enterprise.

Livingstone, David, M.D.: A Popular Account of Missionary Travels and Researches in South Africa. An octavo volume of four hundred and thirty-six pages, published at London in 1861.

de Lacerda, D. José: Exame das Viagens do Doutor Livingstone. An octavo volume of six hundred and thirty-five pages, published at Lisbon in 1867.

Delagoa Bay. Correspondence respecting the claims of Her Majesty's Government. A bluebook of two hundred and fifty-one pages, printed at London in 1875, and presented to both Houses of Parliament by command of Her Majesty. This bluebook contains all the documents and maps put in on both sides when the question of the ownership of the southern and eastern shores of Delagoa Bay was referred for decision to the president of the French Republic. The Portuguese submitted their case in their own language, with a French translation in parallel columns, and the latter only appears in the English bluebook. Those who desire to consult the former can do so in the Portuguese yellowbooks entitled, Questao entre Portugal e a Gran-Bretanha sujeita á arbitragem do Presidente da Republica Franceza, published at Lisbon in 1874.

La Hollande et la Baie-Delagoa, par M. L. van Deventer, Ancien Consul Général des Pays-Bas. An octavo pamphlet of eighty pages, published at the Hague in 1883. There is a great deal of accurate information in this pamphlet, which was prepared after much research in the archives at the Hague and elsewhere.

Estudos sobre as Provincias Ultramarinas, por João de Andrade Corvo, Socio effectivo da Academia Real das Sciencias de Lisboa. Four octavo volumes published at Lisbon, 1883 to 1887. The second volume of this carefully written and reliable work treats solely of the Portuguese possessions on the eastern coast of Africa, and the first and third also contain useful matter upon the same country.

Manica : being a Report addressed to the Minister of the Marine and the Colonies of Portugal. By J. Paiva de Andrada, Colonel of Artillery. A crown octavo pamphlet of sixty-three pages, published at London in 1891.

Bent, J. Theodore, F.S.A., F.R.G.S.: The Ruined Cities of Mashonaland, being a record of excavation and exploration in 1891, London (second edition), 1893. A crown octavo volume of four hundred and twenty-seven pages.


Selous, Frederick Courtency: Travel and Adventure in South-East Africa, being the Narrative of the last eleven years spent by the Author on the Zambesi and its Tributaries, with an Account of the Colonisation of Mashunaland and the Progress of the Gold Industry in that Country. A royal octavo volume of five hundred and three pages, published at London in 1893.

Matabeland: the War, and our Position in South Africa. By Archibald R. Colquhoun, First Administrator of Mashonaland. A crown octavo volume of one hundred and sixty-seven pages, published in London in 1894.

Francisco re Sr. De 346, but he was then hree more l at Lisbon It has been rawn from ther trusttreated his Portuguese, y's want of dealt more eventeenth erprise. Missionary volume of n in 1861. Livingstone. , published

er Majesty's one pages, Houses of ebook cons when the rn shores of lent of the ase in their lumns, and Those who ese yellowha sujeita á d at Lisbon

ter, Ancien of eighty reat deal of pared after here.



INDEX.

Abambo tribe: mention of, 176

- d'Abreu, Vasco Gomes: in 1507 becomes commander at Sofala, 108
- Agoada de S. Braz: see Mossel Bay Algoa Bay: in 1486 is entered by the Portuguese explorer Bartholomeu Dias, 83; receives its present name, 131
- d'Almeida, Antonio Cordoso: with two hundred men perishes in the Zambesi valley, 148
- d'Almeida, Francisco: in 1505 becomes first viceroy of Portuguese India, 101; on the 2nd of February 1509 wins a great naval victory which establishes the Portuguese power in the Indian sea, 112; on the 1st of March 1510 is killed by Hottentots in Table Valley, 113
- d'Almeida, Lourenço : is killed in battle at sea, 111
- Andrada, station of: reference to, 290, 294, 300
- de Andrada, Colonel J. C. P.: mention of, 207, 293, 294; pamphlet of, 315
- Angra Pequana : in 1486 is visited and named by Bartholomeu Dias, 81
- Arab settlements on the eastern coast : account of, 79
- Arabs: deteriorate in Africa, 79; particulars concerning those of Sofala, 120; slaughter of those at Sena, 141

Asiatic occupation of part of South Africa in ancient times: reference to, 77

- Assagai : derivation of the word, 89
- de Ataide, Estevão: in 1607 successfully deno. ds Mozambique against the Dutch, 213; sends specimens of silver ore to Lisbon, 233; commands an expedition in South Africa, 235
- Austrian occupation of Delagoa Bay: account of, 274
- Baffin, William: in 1620 visits Table Bay, 220
- Bantu: arrival in South Africa, 5 belief in charms, 54 belief in witchcraft, 47, 53 capability of improvement, 73, 166
 - classification into groups, 38
 - clothing, 68
 - customs, 61, 69, 158, 244, 251
 - distinguishing characteristics, 10
 - division of tribes into clans, 42

domestic life, 60

- dwellings, 65
- education of boys, 56 extent of agricultural
- knowledge, 62 first intercourse of the south-eastern tribes with Europeans, 90

INDEX.

Bantu: folklore, 56 food, 63 form of government, 43 hospitable habits, 63 intellectual power, 73 land tenure, 63 language, 37, 41 laws and tribunals of justice. 44 manufactures, 68 mode of marriage, 59 names of tribes in 1594, 176 personal appearance, 39 personal ornaments, 68 plurality of wives, 59 practice of circumcision, 56 privileges of the ruling families, 43 prolific nature, 41 property in cattle, 65 religion, 51 skull measurements, 7 territory occupied by, 6 views with regard to cattle lifting, 70 weapons, 68 Baptista, Pedro João: crosses Africa for the first time, 264 Barreto, Francisco: in 1569 is appointed captain general of East Africa, 135; conducts a disastrous expedition in the Zambesi valley, 136 ; dies at Sena, 148 de Barros, book of, 307 Barumo tribe : reference to, 176 Batonga tribe: particulars concerning, 121 Beira: references to the town of, 287, 295, 299, 300 Bent, J. T. : book of, 313 Bom Jesus: capture of the ship, 214 Bonga: rebellion of, 303 Bordalo, F. M. : book of, 313 Botelho, S. X.: book of, 313 Both, Pieter : in 1609 is appointed first governor-general of Nether-

first governor-general of Netherlands India, 216; in 1610 visits Table Bay, 216 Boundary: of Portuguese South

Africa, 285, 296

Boundary : between the Bantu and Hottentot tribes at the close of the fifteenth century, 6 Brava: references to the town of, 100.110 British South Africa Chartered Company: formation of, 289 de Bucquoi, J. : book of, 312 Bukoto trading station : reference to, 180 Bushmen: are monogamists, 21 clothing, 15 constant wars with Hottentots and Bantu, 11 disposition, 16 distinguishing characteristics, 9 dwellings, 11 earliest inhabitants of South Africa, 4 food, 12 games, 20 habits, 21 language, 11 ornaments, 15 paintings, 18 sculpture, 19 skull measurement, 7 stone implements, 13 superstitions, 17 territory occupied by, 6 want of power of improvement, 21 weapons, 12

Cabral, Pedro Alvares: in 1500 commands the second fleet that reaches India from Portugal, 93

- van Caerden, Paulus: in 1601 visits the southern coast of Africa, and names Mossel, Flesh, and Fish bays, 203; in 1607 unsuccessfully attacks Mozambique, 213
- Cam, Diogo: explorations of, 81 do Campo, Autonio: in 1502 visits Delagoa Bay, 96; in 1510 is
 - killed by Hottentots in Table Valley, 113

the Bantu and ntot tribes at close of the ith century, 6 o the town of,

ica Chartered ion of, 289 ik of, 312 ion : reference

gamists, 21 15 wars with Hotand Bantu,

on, 16 shiug characs, 9 3, 11

inhabitants of Africa, 4

0 1 1, 11 ts, 15 5, 18 , 19 asurement, 7 olements, 13 ons, 17 occupied by, 6 power of im-

ient, 21

12

res: in 1500 cond fleet that a Portugal, 93 : in 1601 visits : of Africa, and esh, and Fish unsuccessfully uc, 213 ations of, 81 in 1502 visits ; in 1510 is thots in Table

- Candish, Thomas: in 1586 to 1588 commands the second English fleet which sails round the world, 196
- Cape of Good Hope: in 1436 is discovered by the Portuguese explorer Bartholomeu Dias, who names it the Stormy Cape, 85; but the king, João II, changes that designation to Cape of Good Hope, 85.
- de Cardenas, Lupc: is killed at Delagoa Bay, 279
- de Chaves, Pedro Fernandes, captain of Tete : reference to, 183
- Chiloane, island of : references to, 259, 300
- Chipangura, mission station: reference to, 243
- Chipiriviri, trading station : references to, 235, 243.
- Chupanga, station of : reference to, 300
- Clothing : Bantu, 68

Bushmen, 15

- Hottentot, 25 Coiado, Antonio : account of, 161
- Colquhoun, A. : book of, 315
- Commercial systems in Portuguese South Africa : description of, 252 Constantino, Tonga chief : refer-
- ence to, 159 Copper: is used by the Makalanga,
- 130
- Correa, Gaspar: book of, 308
- Corvo, J. de A. : book of, 315
- Cory, a Hottentot: account of, 224
- de Couto, Diogo : book of, 309
- de Covilhão, Pedro: towards the close of the fifteenth century visits Sofala, 85
- Crayfish : are found in great abundance in inlets around the southwestern coast of Africa, 88
- Dambarare, trading station : references to, 235, 243, 248, 262
- Dassen Island; in 1605 is visited and named by Sir Edward Michelburne, 218

- Davis, John: in 1598 visits Table Bay in a Dutch ship, 202; again in 1601 in the first fleet fitted out by the English East India Company, 217; and again in 1605 as second in command of Sir Edward Michelburne's expedition, 218; in December 1605 he is killed in an engagement with Japanese pirates, 218
- Decline of the Portuguese: causes of, 185
- Delagoa Bay: references to, 95, 103, 131, 173, 175, 271-273
- van Deventer, M. L.: pamphlet of, 314
- Dias, Bartholomen : in August 1486 sails from Portugal in command of an exploring expedition, 81; visits and names the inlet Angra Pequeria, 81; passes round the southern point of the African continent without sceing it, 82; names the island Santa Cruz-or as now called St. Croix -in Algoa Bay, where he lands, 83; reaches the mouth of a river which he names the Infante, 84; at this place turns homeward, 86; when returning discovers a cape which he names Cabo Tormentoso, but which is afterwards called by the king Cabo de Boa Esperança or Cape of Good Hope, 85; in 1497 assists in fitting out the next expedition sent from Portugal to search for an ocean route to India, 86; which he accompanies as far as St. Jago, 87; in 1500 perishes in a great storm at sea, 93
- Dominican missions in South Africa : account of, 163, 180, 238 et seq. 245, 248
- 238 et seq. 245, 248 Domingos, Kalanga chief: reference to, 245
- Drake, Sir Francis: in 1577 to 1580 is the first Englishman to sail round the world, 195; sees and describes the Cape of Good Hope, 195

INDEX.

- English : first voyage to the East of the, 195
- English convicts: in 1615 and 1616 are landed and left in Table Valley, 225
- English East India Company : in 1601 sends out its first fleet, 217 : from 1614 to 1619 entertains various projects with regard to a station of refreshment at the Cape of Good Hope, 219

do Espirito Santa, Luiz, Dominican friar: references to, 239, 240

- Fernandes, André, Jesuit missionary : particulars concerning, 157 Filippe, Kalanga chief: reference to, 237
- First shipwreck on the South African coast: particulars concerning, 101, 107
- Fish Bay: in 1601 is visited and named by Paulus van Caerden, 203
- Fitch, Ralph: from 1583 to 1591 travels in India, 196
- Flesh Bay: in 1601 is visited and named by Paulus van Caerden, 203.
- Forbes, Captain P. W. : references to. 294
- Francken, J. : book of, 313
- French : first voyages to the East of the, 193
- Fura ; references to the mountain, 123, 135, 180.

da Gama, Vasco: in 1497 commands an expedition sent from Portugal to follow up the discoveries of Dias and search for an ocean road to India, 87; visits and names St Helena Bay, 87; where he is wounded in a quarrel with Hottentots, 89; has friendly intercourse with Hottentots at Mossel Bay, 89; on the 25th of December 1497 passes by a beautiful country which he names Natal, 90;

touches at the mouth of a riverprobably the Limpopo, 90; where he has friendly intercourse with people of the Bantu race, 90; touches at the Quilimane river, 91; reaches Mozambique, 93; reaches Mombasa, 91; and Calicut, 92 ; in 1499 returns to Portugal, 92; in 1502 sails for the second time to India, 95; and on the way visits Sofala, 96

Garcia de Sá, Bantu chief : references to, 131, 169

- Gaza tribe : references to, 258, 259, 279
- Goa: in 1510 becomes the capital of Portuguese India, 112
- Gold mining : particulars concerning, 129, 135, 151
- Gouveia, Portuguese official : references to, 290, 294, 303
- Gouveia, station of : reference to, 300
- Gungunhana, Gaza chief: references to, 288, 304

Habitations : Bantu, 65 Bushmen, 11

Hottentot, 26

van der Hagen, Steven: in 1604 unsuccessfully attacks Mozam-

bique, 212 Homem, Vasco Fernandes: is second in command in the disastrous expedition under Francisco Barreto, 137; upon the death of Barreto succeeds as captain general, 149

Hottentots: are polygamists, 31

arts and manufactures, 27

> capability of improvement, 34

clothing, 25 death of Europeans at the hands of, 113,

202, 224

disposition and habits, 30

distinguishing characteristics, 10

h of a riverbo, 90; where procurse with tu race, 90; limane river, mbique, 93; l; and Caliurns to Portusails for the a, 95; and on la, 96

a chief : refer-

es to, 258, 259,

nes the capital a, 112 culars concern-

official : refer-303 : reference to,

hief : references

, 65 nen, 11 ntot, 26 even: in 1604 tacks Mozam-

ndes: is second e disastrous exncisco Barreto, eath of Barreto n general, 149 ygamists, 31 I manufactures,

ity of improve-, 34 g, 25 f Europeans at hands of, 113, 224 ion and habits,

hishing charac-

ics, 10

INDEX. Hottentots : division into tribes and | Ki

clans, 23 domestic animals, 24 dwellings, 26 early dealings with, 100, 107, 173, 197, 201, 203, 218 first intercourse with Europeans, 87 food, 24 form of government,23 games, 33 language, 22 personal ornaments, 26 property, 24 religion, 30 skull measurements, 7 superstitions, 30 territory occupied by,6 unknown origin of, 5 weapons, 26 Houtman, Cornelis: in 1595 contmands the first Dutch fleet that proceeds to India, 200 Husein, Egyptian emir: reference to, 111

Ibrahim, sheikh of Kilwa: references to, 94, 98, 101

- Immigration of Europeans : solitary instance of, 249
- Inhaka tribe : reference to, 176
- Inhambane, port of : references to, 132, 156, 159, 171, 248, 258, 261, 301

Iron: is largely used by the Makalanga, 130

Jesuit Missions in South Africa: references to, 156, 237, 244, 248, 304

Johnson, Captain : in 1622 inspects the South African coast, 223

Kalanga tribe: particulars concerning, 121, 125, 128, 142, 150, 234, 239-243, 257

Kapranzine, Kalanga chief: reference to, 237

Kilwa, town of: references to, 94, 98, 101, 108

Kitchen middens: reference to, 28 Kiteve tribe: account of, 150,178 Kizura, Mumbe chief: reference to, 183

de Lacerda, D. J.: book of, 314

- de Lacerda e Almeida, Dr Francisco José : travels of, 263
- Lancaster, Captain James: in 1591 visits Table Bay, 197; and again in 1601, 217
- Language: Bantu, 37, 41 Bushman, 11 Hottentot, 22
- Leprosy : references to, 181, 266
- Livingstone, Rev. Dr: travels of, 265; book of, 314
- van Linschoten, Jan Huyghen: from 1583 to 1589 resides in India, 199; in 1595 and 1596 publishes various works, 200; including a description of South Africa, 200
- Linyanti, kraal of: reference to, 266
- Lobengula, Matabele chief: reference to, 288
- Lourenço Marques: in 1544 explores Delagoa Bay, 130
- Lourenço Marques, bay of: see Delagoa Bay
- Luanze, trading station : references to, 180, 238, 243
- Luspance, Hottentotchief: friendly conduct of, 174

Macmahon, Marshal: award of, 285

- Madeira, Diogo Simões: commands an expedition in South Africa, 235; acts fraudulently and is ruined, 236
- le Maire, Isaac: in 1611 visits Table Bay, 216
- le Maire, Jacob: in 1611 resides for some months in Table Valley, 216
- Makalapapa tribe: particulars concerning, 176
- Makololo tribe: references to, 259, 266, 274

Makomata tribe : reference to, 176

- Manika district : particulars concerning, 129 ; is visited by Vasco Fernandes Homem, 152
- Manikusa (or Sotshangana), Gaza chief: references to, 258, 281
- Manisa tribe: reference to, 176 Maps of South Africa: incorrectness of, 124
- Masapa, trading station : references to, 179, 238, 243, 247

Matabele tribe : reference to, 259 Matuka, mission station : reference to, 242

- Maweva, Gaza chief: reference .o, 281.2
- Mazimba tribe: description of, 183; war with, 183
- Melinda, town of: references to, 94, 96, 100, 102, 110, 137, 182
- Michelburne, Sir Edward : in 1605 visits and names Dassen Island, 218

Miguel, Kalanga chief: reference to, 245

- Moinbasa, town of: particulars concerning, 91, 101, 102, 256
- Mongasi: war with, 142 et seq.

Monomotapa: explanation of the word, 122

- Monomotapa, the: dealings with, 180
- Monteiro, Major José Maria Correia: travels of, 265
- Moselekatse, Matabele chief: reference to, 208
- Mossel Bay: in 1497 is visited by Vasco da Gama, 89; in 1595 is visited by the first Dutch fleet that doubles the Cape of Good Hope, 201; in 1601 is visited and named by Paulus van Caerden, 203
- Mozambique Company: particulars concerning, 299
- Mozambique: references to, 92, 94, 95, 109, 137, 156, 164, 165, 171, 178, 185, 213, 215, 232, 246, 248, 256, 257, 261, 299
- Mumbos, the: reference to, 182 Municipal government: introduction of, 261

- Natal: is named by Vasco da Gama on the 25th of December 1497, as he sails along the coast, 90
- Netherlands East India Company: in March 1602 is established with very great powers, 206; rapidly wrests from the Portuguese their choicest possessions in India, 210
- da Nhaya, Pedro: on the 4th of September 1505 lands at Sofala, 104; on the 21st of the same month commences to build there the first Portuguese fort south of the Zambesi, 105; dies at Sofala, 107.
- da Nova, João: in 1501 discovers and names the island of St. Helena 35
- Nyande: .nsurrection of, 301

Ofumo, Bantu chief : reference to, 169

- Oja, town of: reference to, 110.
- Ongwe, trading station : references to, 235, 247, 248
- Ornaments : Bantu, 68
 - Bushman, 15 Hottentot, 26
 - noticitut, 2
- Osorius: book of, 308
- Owen, Captain: transactions at Delagoa Bay of, 277; book of, 313
- Pacheco, Duarte : book of, 307
- Pedestal Point: cause of its being so named, 82
- Pedro, Kalanga chief: reference to, 244
- Penedo das Fontes: see St. Croix
- Penelope, the, English ship: in 1591 is lost off the South African coast, 197
- Percira, Francisco de Sodre : makes a gallant defence of his ship against the Dutch, 215
- Pereira, Nuno Alvarez: commands an expedition in South Africa, 235, 236
- Physical features of South Africa, 4

by Vasco da of December ong the ceast,

dia Company: is established powers, 206; m the Portust possessions

on the 4th of nds at Sofala, of the same to build there e fort south of dies at Sofala,

1501 discovers island of St.

n of, 301

: reference to,

nce to, 110. on : references

88 n, 15 ot, 26 8 ansactions at 277; book of,

ok of, 307 e of its being

ef: reference

ee St. Croix sh ship : in South African

Sodre : makes of his ship 215 z: commands outh Africa,

outh Africa, 4

Portuguese : are the first to explore the western coast of Africa, 80; and to reach India by sea, 93; in 1502 take possession of Kilwa, 98; after 1506 are supreme on the East African coast, 110; in the early years of the seventeenth century are driven from most of their Indian possessions by the Dutch East India Company, 210 Prazos da coroa: description of,

254 Prior, James: book of, 313

- de Queiros, João: in 1505 is killed at Delagoa Bay, 103
- Quilimane: in 1544 is founded, 130

Quiloa : see Kilwa

- Railway: from Delagoa Bay inland, 286; from Beira inland, 298
- Ravasco, Ruy Lourenço: famous cruise of, 100
- Raymond, Admiral: in 1591 commands the first Luglish fleet that puts into Table Bay, 197; is lost with his ship shortly after sailing from that port, 197
- Ribeiro, Dionysio Antonio: is killed at Delagoa Bay, 280
- Rock paintings : reference to, 18 Roe, Sir Thomas, English envoy to
- the Great Mogul: in 1615 visits Table Valley, 226 do Rosario, Nicolau, Dominican
- friar: references to, 172, 183 Ruins of ancient buildings: refer-
- ence to, 78
- de Saldanha, Antonio: in 1503 visits Table Bay, 99; is slightly wounded in a skirmish with Hottentots in Table Valley, 100; ascends Table Mountain and gives it the name it still bears, 100; in 1509 becomes captain of Sofala, 109

- de Sampaio, Ruy de Mello : terms of agreement with, 232
- Santa Carolina, island of : reference to, 260
- de Santiago, André, captain of Sena : reference to, 183
- S. Alberto: wreck of the, 173

INDEX.

- St. Croix, island of: in 1486 is visited and named by Bartholomeu Dias, 83.
- St. Helena Bay: in 1497 is visited and named by the Portuguese explorer Vasco da Gama, 87
- St. Helena, island of: in 1501 is discovered and named by the Portuguese admiral João da Nova, 95
- S. João: wreck of the, 166
- St. Jun of God: order of, 165
- S. Thomé: wreck of the, 172
- dos Santos, João, Dominican friar : references to, 177, 236 ; book of, 309
- Sebastião, Kiteve chief: reference to, 162, 244
- Sebetuane, Makololo chief : reference to, 266
- Sekeletu, Makololo chief: reference to, 266
- Selous, F. C. : book of, 315
- Sena, town of : particulars concerning, 133, 139, 148, 160, 164, 165, 180, 183, 185, 184, 232, 238, 243, 247, 248, 249, 256, 257, 260, 261, 291, 300
- de Sepulveda, Dona Leonor: sad death of, 171
- Shillinge and Fitzherbert, commanders of English fleets: in 1620 proclaim English sovereignty over the country adjoining Table Bay, 220
- ing Table Bay, 220 da Silveira, Gonçalo, Jesuit misdonary : particulars concerning,
- Silver mines : fruitless search for, 147, 236
- Skull measurements of Bantu, Hottentots, and Bushmen, 6

Slavery : references to, 72, 251

- Sofala: is occupied by Arabs, 78; in 1520 is visited by Vasco da Gama, 96; in 1505 is occupied by the Portugnese, 105; after 1509 becomes the chief trading station on the coast, 109; particulars concerning, 119, 135, 138, 150, 165, 177, 232, 243, 247, 248, 257, 259, 261, 300
- de Sousa, Manuel Antonio : see Gouveia
- de Sousa, Pedro, captain general : is defeated by the Mazimba, 184
- van Spilbergen, Joris: in 1601 visits Table Bay and gives it its
- present name, 205 Stephens, Thomas, an Englishman: in 1579 is a resident of Goa, 194

Stone implements: references to, 3, 13, and 27

- Table Bay: in 1503 is visited by the Portuguese captain Antonio de Saldanha, 98; is thereafter called Agoada de Saldanha, 100; in 1601 receives its present name from Joris van Spilbergen, 205; after 1616 is the ordinary port of call for outward bound Dutch fleets, 217; is made a port of call for the early fleets of the English East India Company, 219
- Table Mountain : in 1503 is ascended and named by the Portuguese captain Antonio de Saldanha, 100
- Tete, town of: particulars concerning, 133, 147, 160, 165, 179, 181, 185, 232, 239, 243, 247, 248, 249, 256, °61, 263, 264, 301, 303

- de Toar, Sancho: explores the coast of Sofala, 95
- Treaty: with the South African Republic, 285; with Great Britain, 296
- da Trindade, Francisco, Dominican friar : reference to, 247
- da Trindade, João, Dominican friar: is put to death by the Makalanga, 240

Tshikanga : revolt of, 129

- Umba, mission station : reference to, 243
- Umtasa, Bantu chief: references to, 290, 292, 295
- Umzila, Gaza chief: references to, 281, 292
- Variation of the magnetic needle at the Cape of Good Hope: references to, 202
- Voltas, Cape, at the mouth of the Orange river : cause of its being so named, 82

Weapons: Bantu, 68 Bushmen, 12 Hottentot. 26

Whale fishery at Delagoa Bay: reference to, 276

Witchcraft: belief in, 47, 53, 158

Yusuf, sheikh of Sofala : references to, 104, 106

Zanzibar : references to, 100, 256 Zimbabwe : signification of the word, 127

PRINTED AT THE EDINBURGH PRESS, 9 AND 11 YOUNG STREET.

explores the

ł

outh African with Great

o, Dominican 247 Dominican eath by the

129

n : reference

: references

eferences to,

netic needle 1 Hope : re-

outh of the of its being

12 26 lagoa Bay:

47, 53, 158

: references

, 100, 256 ion of the

EET.

