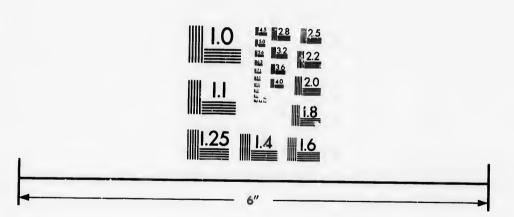


IMAGE EVALUATION TEST TARGET (MT-3)



Photographic Sciences Corporation

23 WEST MAIN STREET WEBSTER, N.Y. 14580 (716) 872-4503

STILL STATE OF THE STATE OF THE

CIHM/ICMH Microfiche Series.

CIHM/ICMH Collection de microfiches.



Canadian Institute for Historical Microreproductions / Institut canadien de microreproductions historiques



(C) 1986

#### Technical and Bibliographic Notes/Notes techniques et bibliographiques

	12X	16X		20X		24X		28X		32X
			1							
This i Ce do	item is filmed at th ocument est filmé : 14X	e reduction ra au taux de réd	itio checked	l below/	ssous. 22X		26X		30X	
	Additional comme Commentaires sup									
	Blank leaves adde appear within the have been omitted it se peut que cert lors d'une restaura mais, lorsque cela pas été filmées.	ed during restor text. Wheneved from filming taines pages be atlen apparais:	pration may er possible, / lanches ajos sent dans le	these utées texte,		slips, tiss ensure the Les page obscurcie etc., ent	sues, etc. ne best po s totalem es par un été filmé	artially ob, have been ssible imagent ou par feuillet d'es à nouve e image p	en refilme age/ rtielleme errata, u eau de fa	nt ne pelure,
	Tight binding may along interior mar Lare liure serrée p distorsion le long	gin/ eut causer de	l'ombre ou				tion availa lition disp			
	Bound with other Relié avec d'autre					includes Compre	supplement and du mat	entary ma tériel supp	terial/ olémentai	ire
V	Coloured plates as Planches et/ou ille						of print va négale de	aries/ l'impress	sion	
	Coloured ink (i.e. Encre de couleur	other than blu (i.e. autre que	ue or black). bleue ou no	/ oire)		Showth: Transpar				
	Coloured maps/ Cartes géographic	ques en coulet	J.F				etached/ étachées			
	Cover title missin Le titre de couver					Pages di Pages d	iscoloure écolorées	d, stained , tachetée	or foxed s ou piqu	/ Lėes
	Covers restored a Couverture restau							nd/or lami et/ou pell		
	Covers damaged/ Couverture endor						amaged/ ndommag	jáes		
	Coloured covers/ Couverture de co						d pages/ e couleur			
copy which repr	Institute has attentional copy available y which may be bit och may alter any or oduction, or which usual method of file	for filming. Fe pliographically f the images i may significa	eatures of ti unique, n the antly change		qu'i de d poir une mod	l lui a été cet exemp nt de ⊊ue image re dification	possible laire qui bibliograp produite,	le meilleu de se proc sont peut- phique, qu ou qui pe néthode no us.	curer. Les être unic il peuven euvent ex	s détails ques du it modifiei iger une

The to t

The post of the film

Original beg the sion other sion or ii

The shal TIN whi

Map diffe entibegi righ requ met The copy filmed here has been reproduced thenks to the generoalty of:

Douglas Library Queen's University

tails

de

odifier une

mage

rata

elure,

The images appearing here are the best quality possible considering the condition and legibility of the original copy and in keeping with the filming contract specifications.

Original copies in printed paper covers are filmed beginning with the front cover and ending on the last page with a printed or illustreted impression, or the back cover when appropriete. All other original copies are filmed beginning on the first page with a printed or illustrated impression, and ending on the last page with a printed or illustrated impression.

The last recorded frame on each microfiche shall contain the symbol → (meaning "CONTINUED"), or the symbol ▼ (meaning "END"), whichever applies.

Maps, plates, charts, etc., may be filmed at different reduction ratios. Those too large to be entirely included in one exposure are filmed beginning in the upper left hand corner, left to right and top to bottom, as many fremes as required. The following diagrams illustrate the method:

L'exempleire filmé fut reproduit grâce à le générosité de:

Dougias Library Queen's University

Les imeges suivantes ont été reproduites avec le plus grend soin, compte tenu de le condition et de la netteté de l'exempleire filmé, et en conformité evec les conditions du contrat de filmege.

Les exemplaires originaux dont la couverture en papier est imprimée sont filmés en commençant per le premier plat et en terminant solt par la dernière pege qui comporte une empreinte d'impression ou d'iliustration, soit par le second plat, selon le ces. Tous les autres exemplaires origineux sont filmés en commençant par la première pege qui comporte une empreinte d'impression ou d'iliustration et en terminant par la dernière page qui comporte une teile empreinte.

Un des symboles suivants apparaîtra sur la dernière image de chaque microfiche, seion le cas: le symbole → signifie "A SUIVRE", le symbole ▼ signifie "FIN".

Les cartes, planciles, tableaux, etc., peuvent être filmés à des taux de réduction différents. Lorsque le document est trop grend pour être reproduit en un seul cilché, il est filmé à partir de l'angle supérleur gauche, de gauche à droite, et de heut en bas, en prenant le nombre d'images nécesseire. Les diagrammes suivants illustrent la méthode.

1	2	3

1	
2	
3	

1	2	3		
4	5	6		

1883+

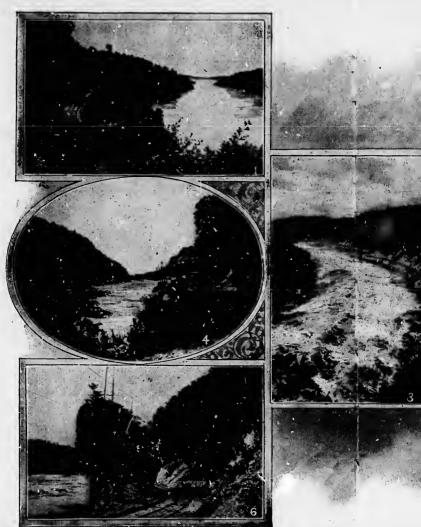
# MIAGARA GORGE R.R.CO.

Great. Gorge Route



GODFREY MORGAN, General Manager NIAGARA FALLS, N. Y.

SIES & CO., PRINTERS AND ENGRAVERS, SUFFALO, N.Y.



1-UPPER END OF THE GORGE, NIAGARA FALLS IN THE DISTANCE 2-E WHIRLPOOL RAPIDS. 4-THE LOWER END OF THE GORGE. 7-

# "Great Gorge Route."


THIC is the best known and most popular railroad in the country. It is double tracked the entire length, rock ballasted, and provided with every safety appliance known in modern railroad building. Never in the history of railway enterprise has a road sorung into such sudden prominence and public favor. Hundreds of thousands of tourists who annually travel over this line give glowing testimony to its popularity.

## What Has Been Accomplished.

The building of the Niagara Gorge Railroad, which had been a dream for years, but an undertaking looked upon as impossible, now stands as a monument to the ingenuity and marvelous engineering sk railroa magni deepes of mar forces

the E

the sh events Gorge the we



2-ENTERING THE GORGE. E. 5-THE WHIRLPOOL RAPI 7-THE DEMON OF THE GORGE. 3-BIRD'S-EYE VIEW OF RAPIDS, AS SEEN HE DISTANCE, 2-R END OF THE GORGE. E GIANT ROCK.

ing skill of the end of the nineteenth century. It is an electric railroad running at the foot of the frowning walls which line the magnificent Gorge from the Falls to Lewiston, penetrating its deepest mysteries, and exposing to view for the first time in the history of man many weird and strange rock formations, the work of pent-up forces of nature—one of the grandest attractions at Niagara Falls.

"See Rome and die," suggests more than simply looking at

the Eternal City.

Anthony Trollope said: "I am inclined to give the palm to the Falls of Niagara. There is the fall of water alone; but that fall is more graceful than Giotte's Tower, more noble than Apollo."

The period since the visit of that illustrious English author to the shores of Niagara, in 1868, has been marked by remarkable events, prominent among which was the building of the "Great Gorge Route," a feat in engineering which has astonished experts the world over.

been ssible,

n the k bal-

wn in

enter-

public

over

# ONE WHO SIMPLY VIEWS THE FALLS SEES ONLY A PART OF THE WONDERS AND BEAUTIES OF NIAGARA.

With the view of the Falls and Upper Rapids in mind, passengers may take the cars direct from Prospect Park. These will convey them a short distance on the top of the bank, passing all the railroad depots, and close to all the leading hotels of the city, also passing over the "hydraulic" canal, which supplies power for the "lower power houses." (The present output of this canal is 50,000 horse-power. When completed, it is estimated that it will have a total output of 125,000 horse-power.)



Then, at a gentle grade, the line starts down the side of the Gorge (see cut "Entering the Gorge," page 4), arriving at the lower level, twenty feet above the water, near the Railway Steel Arch and Cantilever Bridges (Rapids View Station), under which the line passes.

At this point the deep, sullen waters, which from the Falls above are thus far smooth and unbroken, enter the narrowest confines of the Gorge, and begin their descent toward the Whirlpool.



# The Whirlpool Rapids.

The waters which have been moving slowly in solemn smoothness, as though resting after their terrific leap, here rise like maddened horses and with irresistible force are suddenly lashed into fury indescribable.

"One always experiences a vivid emotion from the sight of the Rapids," writes William Dean Howells, "no matter how often one sees them. . . . I had schooled myself for great impressions, but I had not counted upon the Rapids taking me by the throat, as it were, and making my heart stop. I still think that the Rapids are the most striking part of the spectacle."

to s was thril

Mat

torre

inspi that the r

ends vorte once off ag

roundian Stand seen Gorg

of the inspir cliffs silent outlet plete Shade and sides that ization

passenvill conall the ity, also

s canal

that it

of the at the y Steel under

e Falls st conool.

moothmadto fury

of the en one essions, at, as it ids are

It was in these rapids that the famous English swimmer, Capt. Matthew Webb, on July 24th, 1883, in a brave but foolhardy attempt to swim them, lost his life. Here also the first Maid of the Mist was at times almost entirely submerged in making its memorable and thrilling ru. to Lake Ontario.

Continuing down the Gorge in full view of this mighty, raging torrent which is rushing madly onward, the wondering passenger is

presently brought into full view of the



## Grand Whirlpool.

The scene here presented is, above all others, the most aweinspiring. This great basin, which lies at the foot of frowning walls that line the magnificent Gorge, has been formed by the action of the relentless rush of waters which for ages past have been swept against its granite walls.

Here the river again rests awhile, circling around in sullen whirl. Huge floating logs are sometimes seen suddenly tossing their ends high in the air, to be sucked down only a moment later into the vortex of the maelstrom. It is a weird and uncanny place. All at once the waters find their exit, and springing into motion afresh, set

off again on their way to the sea.

Following the course of the river, the car now slowly rounds Horseshoe Curve, directly opposite to which, on the Canadian shore, are to be seen most remarkable rock formations. Standing out in bold relief, as if by the hand of a sculptor, may be seen the bust of a human form, known as the "Demon of the Gorge." (See cut, page 4.)

# From the Whirlpool.

The passenger sees for the first time the marvelous phenomena of the great Gorge from a view-point that is entirely new and aweinspiring. No distant glimpse from the top of the great frowning cliffs which now surround one can convey the true depth of the silent grandeur of this strange place. Passing through the narrow outlet from the Whirlpool, the passenger is given his first complete view of the most beautiful portion of the Niagara Gorge. Shadowed by the great frowning walls of rock on either side, 200 and 300 feet high, with the richest of verdure covering their sloping sides at the base, it offers a scene so wild, so beautiful and so new, that it seems almost beyond belief that it exists so close to civilization.

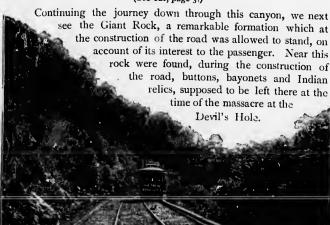


# Ongiara Park.

In the midst of this marvelous canyon is a beautiful wooded park, appropriately bearing the name "Ongiara," the original Indian name for "Niagara," where the passenger may rest, and from rustic surroundings drink in the marvelous scenic grandeur of the great Niagara Canyon.

#### Giant Rock.

(See cut, page 3.)



famed as the its, w I explor white 1678. on Se caverr curdli blood At the Iish I comps caded

They suspect about either the a and a cliff. Matth

Th

and w

7

# "GREAT GOR



#### THE MOST MAGNIFICENT SCE

## Bloody Run and the Devil's Hole.

The Devil's Hole is a weird spot, and was at one time a mighty cavern, famed in the legends of the red men as the abiding-place of the Evil Spirits, which gave it the name.


History tells us that the French explorer, La Salle, was the first white man to see this cavern, in 1678. Net quite a century later, on September 14, 1763, this same cavern was the scene of a bloodcurdling massacre soon after the bloody French and Indian war. At the top of the bank an English provision train, guarded by a company of regulars, was ambuscaded by a horde of Seneca Indians. They swooped down on the unsuspecting Englishmen, and out of about ninety men, all but three were either butchered or thrown over the awful brink - horses, wagons and all driven pell mell over the cliff. One drummer boy, named Matthews, escaped death by falling



rooded riginal t, and o ndeur

e next ich at ich at id, on ar this on of Indian at the

# GE ROUTE."



#### NIC ROUTE IN THE WORLD.

into a tree and being caught in the branches by the strap of his drum. One of the others to escape was the officer in charge of the train, named Steadman, who broke through the ambuscade, mounted on a fleet horse. The cavern contains many interesting features, the great Council Rock, the Mysterious Cave, and the bed of Bloody Run Creek, so named from its running red with the blood of the awful massacre in 1763.


Still onward and downward in the valley, the cars follow the river, passing here the famous Devil's Hole or Lower Rapids. High on the Canadian heights towers the splendid shaft of Brock's Monument, erected by Canada to that brave English officer. Opposite, on the American cliff, are the ruins of old Fort Gray, whose earthworks beheld, in 1812, the battle of Queenston Heights. Between them has been erected a new Suspension Bridge, a graceful and substantial structure, replacing the first Suspension Bridge that ever spanned the



Niaga

Fort C war of or mo The f lower from i ground of Que

as seen ment of Ameri perate Asahe 1812. manda



of his ge of cade,

esting

e bed

1 the

w the

High

Ionu-

te, on

works them

antial

d the

Niagara Gorge, but which was destroyed by a severe storm in 1863.

#### Old Fort Gray.

The line at this point passes under the dim remnants of old Fort Gray, which was established by the American army during the war of 1812. It was situated on the topmost brow of the high bluff or mountain, the land rising suddenly at this end of the Gorge. The fort was built of earthworks and commanded a view of the lower river, enabling sentinels to see the approach of the enemy from the north. Back of the Suspension Bridge was the camping ground of the New York State Militia, which took part in the battle of Queenston Heights.

#### Queenston Heights,

as seen across the river, and which is marked by the noble monument of Gen. Brock, was the scene of a noted battle in which the American forces fought against tremendous odds, and fought desperately. The Americans crossed the river under the guidance of Asahel Sage, a pilot and guide, early on the morning of October 13, 1812. The British attacked them and General Brock, their commandant, was killed.

# THE ONLY RAILROAD IN THE NIAGARA CANYON.

#### Lewiston,

the ancient and historic village, around which are clustering the stories of the early pioneers, the bloody Indian wars, the romance of novelists high in fame, of poetry and song, is now reached. The river has widened here into a broad, navigable stream, beautiful and calm. Grandly and majestically it sweeps on to the great Lake Ontario, seven miles below. Here the road terminates, and here the passenger may enjoy hours or days in study, in fishing or recreation, to suit his taste. The ancient village is filled vich pretty and interesting scenes; the old Frontier House, where that magic statesman, Daniel Webster, used to appear as attorney in court; the old burying grounds, where lie the soldier dead of the battle of Queenston Heights, the grave of Pilot Asahel Sage, and of countless heroes in history; the scene of Fenimore Cooper's novels, one of which was written in this old town; and other places that afford the visitor food for delightful study.



Unit nent inter Old light

effec **V**E

# The Niagara Belt Line.

The return trip from Lewiston to the Falls may be made in either of two ways. Many tourists prefer to return by the "Great Gorge Route," in order to get the view of the Rapids from below, as well as looking down stream. The visitor may, however, take a car at Lewiston that crosses the International Suspension Bridge and traverse the historic heights of Queenston, climbing the bluff to a point near Brock's monument and running thence close to the edge of the precipice to the upper steel arch bridge, which it crosses, back to the American shore again. Whichever route is taken, the traveler cannot see all the beauties of Niagara at a single venture. As aptly put by Mr. C. D. Arnold, the photographer of the World's Columbian Exposition and of the Pan-American Exposition of Buffalo: "It would take a lifetime to see the Niagara Gorge properly. One might take a hundred photographs a day and yet miss something that is peculiarly and characteristically interesting. There is no scenery in America to equal that of the Niagara Gorge."

#### Fort Niagara.

The Lewiston & Youngstown Frontier Ry. connects at Lewiston with the "Great Gorge Route," and opens to the tourist a new, picturesque and historical line of travel.

1

ng the omance. The ful and t Lake ere the reation, l inter-esman, purying eenston roes in ch was or food



THE WHIRLPOOL RAPIDS IN WINTER.

Fort Niagara is at present a regimental headquarters for the United States Regular Army, and there is no spot on the Continent around which gathers more of historical consequence and interest than this historical angle between lake and river.

Historical folders can be secured from the conductors of the Old Fort Route cars, which will add to the interest of this delightful trip.

SAKILIGHT TXHIBLTIONS

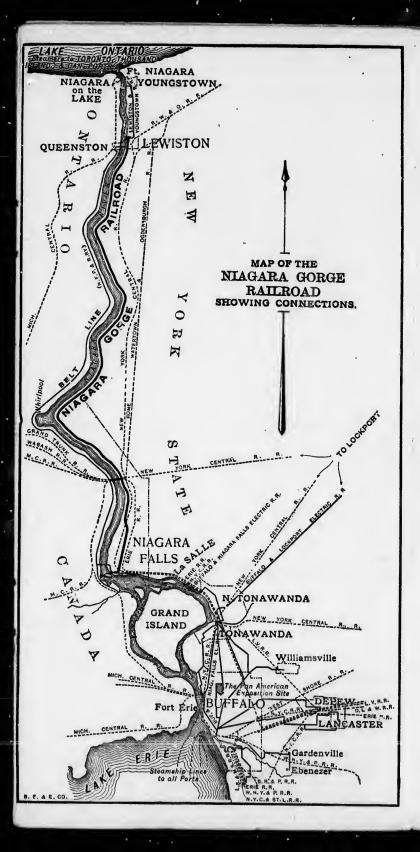
Eighty thousand candle power, in reflected arc lights, and a powerful searchlight, have been placed at the Whirlpool Rapids, for evening entertainment. By use of cleve: mechanism, continually changing colors are thrown on the foaming, seething waters. The effect baffles all description—it is MAGNIFICENT, MARVELOUS, SUPERB!



by the Rapids or may, national Queensnd runer steel eagain.
beauties
C. D.
position
uld take take a
hat is
scenery

nade in

ects at to the



Niaga

N Falls '

Lewis

In attracti applica

A over pr



La close co

Ri Islands, nections

Steamer Clevela

#### Connections.

Niagara Falls, N. Y.

Buffalo & Niagara Falls Electric Lailway. Erie Railroad.
Grand Trunk Ry.
Lehigh Valley Railroad.
Michigan Central R. R.
N. St. C. & T. Ry.
N. Y. C. & H. R. R. R.
Rome, Watertown & Ogdensburg R. R.
Wabash R. R.
West Shore R. R.

NOTE—Suspension Bridge is now called "10th St., Niagara Falls"—Rapids View Station of "Great Gorge Route."

Lewiston, N. Y.

LOCKPOR!

CASTER


Niagara Falls P. & R. Railway (Belt Line). Lewiston & Youngstown Frontier Railway. Niagara River Line (Steamers).

#### Information for Tourists.

Information relating to trains, routes, tickets, the various attractions at Niagara Falls, etc., will be cheerfully furnished upon application at our office, 38 West Falls Street.

## Stop-Over.

All lines routing through Niagara Falls or Buffalo allow stop-over privileges at Niagara Falls.



Lake Ontario Niagara River Line Steamers.—Making close connection with rail and steamers for all Canadian points.

Richelieu & Ontario Navigation Co.—For Thousand Islands, St. Lawrence River, Montreal and Quebec. Close connections are made with the Niagara River Line of Steamers.

Cleveland & Buffalo Transit Co.—"C. & B. Line" Steamers City of Buffalo and City of Erie leave Buffalo daily for Cleveland and Detroit at 9:00 P. M. during season of navigation.

Erie & Western Transportation Co.—"Anchor Line." To the summer resorts in the northern lake regions, calling at Erie, Cleveland, Detroit, Mackinac Island, Sault Ste. Marie to Duluth. Meals and berth included in price of ticket.

Erie & Buffalo Steamboat Co.—Steamer Pennsylvania leaves Buffalo daily for Erie, Pa.

Northern Steamship Co.—Semi-weekly service between Buffalo and Duluth, making regular landing at Cleveland, Detroit, Mackinac Island, Sault Ste. Marie, leaving Buffalo Tuesdays and Fridays, at 10:15 P. M., Central time, and arriving at Buffalo, Tuesdays and Fridays at 11:15 A. M., Central time.

#### Free Parks.

The State of New York on one side, and the Province of Ontario on the other, have reserved for public purposes the best situations adjacent to the Falls, admittance to which is free. It is a matter of public note that the exorbitant charges, in many ways which have prevailed, have been abolished.



ma

#### Private Car.

Parties wishing private car can secure same by making application in advance; the additional charge made for this privilege is exceedingly reasonable.

## Stop-Over Transfers.

Conductors will furnish free stop-over transfers to passengers wishing to stop off at any or all points of interest. Be sure you secure transfer checks from the conductor each time you stop off.

Schedule of Cars.

"Great Gorge Route" cars leave Prospect Park, Niagara Palls, every fifteen minutes during the season, passing through the main streets, past all the principal hotels and depots, for Lewiston. Running time between the two points, forty-five minutes. The road is operated all year around with the exception of two months from March 1st to April 30th.

## Baggage.

Baggage Regulations.—Personal baggage not exceeding. 150 pounds in weight will be checked on each full ticket, and 75 pounds on each half ticket, free of charge.

#### Rates of Fare.

For further information as to rates of fare, tickets, baggage regulations and descriptive folder, call on your nearest ticket agent, or address:

GODFREY MORGAN, General Manager, NIAGARA FALLS, N. Y.

R. M. MELVILLE, Canadian Pass. Agent, TORONTO, ONT.

Line." at Erie, Duluth.

sylvania

between Detroit, ays and o, Tues-



ilege is

ssengers are you ne you

Niagara ough the ewiston. s. The months

ceeding.

..\$0.75 alo 1.50 baggage et agent,

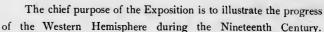
# International Navigation Co.



The Niagara Belt Line, described on page 11, may also be made by taking the steamers of the International Navigation Co. to Slater's Point, thence down the Canadian side and up the GREAT GORGE ROUTE. This is an interesting trip, showing the Niagara River from Buffalo to Lewiston.

Fare for the Round Trip .....\$1.75

# The Pan-American Exposition.





Extensive exhibits are contributed by the countries of South and Central America, Canada and the United States.

It is also the GREATEST ELECTRICAL EXPOSITION ever held.

The Exposition covers 350 acres.

Further information will be supplied by the Pan-American Bureau of Publicity, Buffalo, N. Y.

# NIAGARA CORGE R.R.CO.

Gresst Gorge Route



GODFREY MORGAN, General Manager, NIAGARA FALLS, N. Y.

0,4



