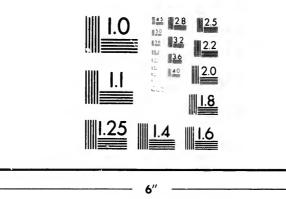
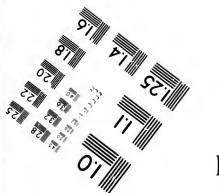


IMAGE EVALUATION TEST TARGET (MT-3)



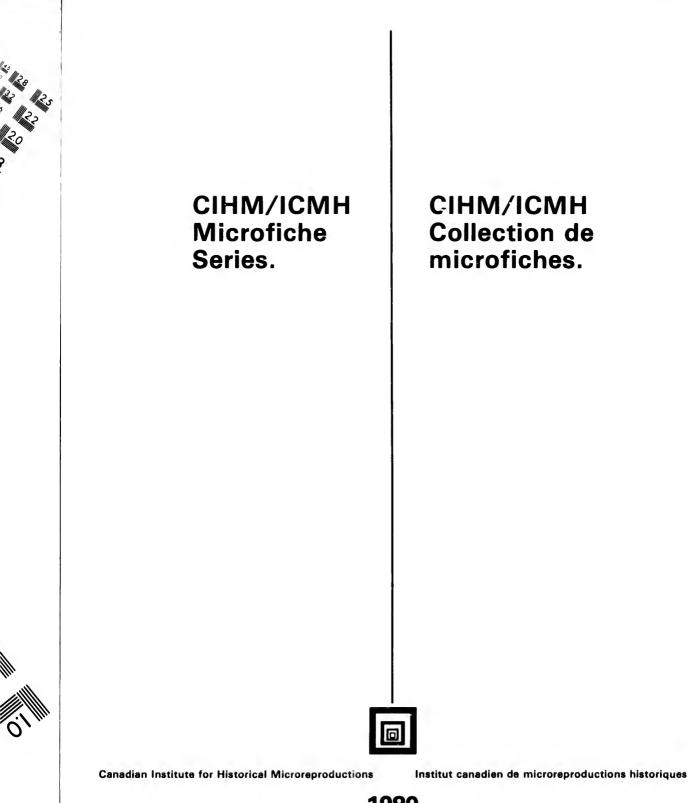


Photographic Sciences Corporation

23 WEST MAIN STREET WEBSTER, N.Y. 14580 (716) 872-4503 V

to be by





CIHM/ICMH **Collection de** microfiches.

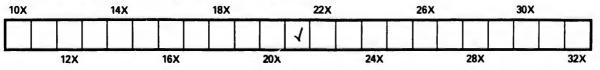


Technical and Bibliographic Notes/Notes techniques et bibliographiques

The Institute has attempted to obtain the best original copy available for filming. Features of this copy which may be bibliographically unique, which may alter any of the images in the reproduction, or which may significantly change the usual method of filming, are checked below. L'Institut a microfilmé le meilleur exemplaire qu'il lui a été possible de se procurer. Les détails da cet exemplaire qui sont peut-être uniques du point de vue bibliographique, qui peuvent modifier une image reproduite, ou qui peuvent exiger une modification dans la méthode normale de filmage sont indiqués ci-dessous.

V	Coloured covers/ Couverture de couleur	Coloured pages/ Pages de couleur
	Covers damaged/ Couverture endommagée	Pages damaged/ Pages endommagée:
	Covers restored and/or laminated/ Couverture restaurée et/ou pelliculée	Pages restored and/or laminated/ Pages restaurées et/ou pelliculées
	Cover title missing/ Le titre de couverture manque	Pages discoloured, stained or foxed/ Pages décolorées, tachetées ou piquées
	Coloured maps/ Cartes géographiques en couleur	Pages detached/ Pages détachées
	Coloured ink (i.e. other than blue or black)/ Encre de couleur (i.e. autre que bleue ou noire)	Showthrough, [,] Transparence
	Coloured plates and/or illustrations/ Planches et/ou illustrations en couleur	Quality of print varies/ Qualité inégale de l'impression
	Bound with other material/ Relié avec d'autres documents	Includes supplementary material/ Comprend du matériel supplémentaire
	Tight binding may cause shadows or distortion along interior margin/ La reliure serrée peut causer de l'ombre ou de la	Only edition available/ Seule édition disponible
	distortion le long de la marge intérieure Blank leaves added during restoration may appear within the text. Whenever possible, these have been omitted from filming/ Il se peut que certaines pages blanches ajoutées lors d'une restauration apparaissent dans le texte, mais, lorsque cela était possible, ces pages n'ont pas été filmées.	Pages wholly or partially obscured by errata slips, tissues, etc., have been refilmed to ensure the best possible image/ Les pages totalement ou partiellement obscurcies par un feuillet d'errata, une pelure, etc., ont été filmées à nouveau de façon à obtenir la meilleure image possible.
	Additional comments:/ Commentaires supplémentaires:	

This item is filmed at the reduction ratio checked below/ Ce document est filmé au taux de réduction indiqué ci-dessous.



t

T

P c f

C L t s c f s o

T S T V

N d e b ri n The copy filmed here has been reproduced thanks to the generosity of:

The Nova Scotia Legislative Library

The images appearing here are the best quality possible considering the condition and legibility of the original copy and in keeping with the filming contract specifications.

Original copies in printed paper covers are filmed beginning with the front cover and ending on the last page with a printed or illustrated impression, or the back cover when appropriate. All other original copies are filmed beginning on the first page with a printed or illustrated impression, and ending on the last page with a printed or illustrated impression.

The last recorded frame on each microfiche shall contain the symbol → (meaning "CON-TINUED"), or the symbol ▼ (meaning "END"), whichever applies.

Maps, plates, charts, etc., may be filmed at different reduction ratios. Those too large to be entirely included in one exposure are filmed beginning in the upper left hand corner, left to right and top to bottom, as many frames as required. The following diagrams illustrate the method:

2

1

L'exemplaire filmé fut reproduit grâce à la générosité de:

The Nova Scotia Legislative Library

Les images suivantes ont été reproduites avec le plus grand soin, compte tenu de la condition et de la netteté de l'exemplaire filmé, et en conformité avec les conditions du contrat de filmage.

Les exemplaires originaux dont la couverture en papier est imprimée sont filmés en commençant par le premier plat et en terminant soit par la dernière page qui comporte une empreinte d'impression ou d'illustration, soit par le second plat, selon le cas. Tous les autres exemplaires originaux sont filmés en commençant par la première page qui comporte une empreinte d'impression ou d'illustration et en terminant par la dernière page qui comporte une telle empreinte.

Un des symboles suivants apparaîtra sur la dernière image de chaque microfiche, selon le cas: le symbole → signifie "A SUIVRE", le symbole ▼ signifie "FIN".

Les cartes, planches, tableaux, etc., peuvent être filmés à des taux de réduction différents. Lorsque le document est trop grand pour étre reproduit en un seul cliché, il est filmé à partir de l'angle supérieur gauche, de gauche à droite, et de haut en bas, en prenant le nombre d'images nécessaire. Les diagrammes suivants illustrent la méthode.



1	2	3
4	5	6

3

rata)

ils u


lifier

ne

age

elure, à






THE

BY EDWIN GILPIN, A.M., F.G.S., INSPECTOR OF MINES.

BY PERMISSION OF THE COUNCIL EXCERPT MINUTES OF PROCEEDINGS OF THE NORTH OF ENGLAND, STATUTE OF MINING AND MECHANICAL ENGINEERS, VOL. XXX., 180.

Rewcastle-upop-Syns: ANDREW REID, PRINTING COURT BUILDINGS, AKENSIDE HILL.

[The right of Publication and of Translation is reserved.]



BY EDWIN GILPIN, A.M., F.G.S., INSPECTOR OF MINES.

THE writer ventures to lay before the Institute the following remarks on the gypsum found in the Maritime Provinces of Canada. gathered from his own notes as well as from the experience of others.

The beds of this mineral attain in these provinces, the Acadia of the early writers, dimensions which arrest the attention of the geologist and traveller. It contributes an important item to the little list of mineral exports, and with its associated limestones and marks, gives to large districts of Nova Scotia a fertility seldom surpassed in the northern part of the temper .te zone.

Rising in cliffs from fifty to one hundred and fifty feet in height, it looks down on the mud-laden tides of the Bay of Fundy, and the blue waters of the Gulf of St. Lawrence, or forms a striking feature on the beautiful Bras d'Or Lake, a little inland sea, "running away into lovely bays and lagoons, leaving slender tongues of land and picturesque islands, and bringing into the recesses of the land the flavour of salt and the fishes and molluses of the briny sea."

The traveller meets it surrounded by dense growths of spruce and hemlock shadowing some quiet pond in the woods, or standing like some ruined castle of marble on the side of a fertile river valley.

AGE OF THE GYPSUM.

So far as the writer is aware, the gypsum deposits of Nova Scotia are the largest and most extensive in the world, and the only ones occurring in measures of the Carboniferous age.

Dr. Dawson in his classical work on "Acadían Geology" has separated the Carboniferous of the Maritime Provinces into five divisions:—

- 1.—The upper, or Permo-Carboniferous Coal-Measures, not holding beds of workable coal.
- 2.—The true or productive Coal-Measures.

3.-The Millstone Grit.

4.—The marine limestone or gypsiferous formation.

 The lower, or false Coal-Measures, holding many characteristic coal fossils, but destitute of workable beds.

A

2

In Nova Scotia the gypsum and associated strata were long considered of Permian age from their resemblance to these rocks in other countries and their somewhat obscure relations to the succeeding measures; and it was only by a careful study of sections, and a comparison of fossils that the labours of Sir Charles Lyell, Dr. Dawson, and Mr. R. Brown, relegated them to their true position as forming part of the Carboniferous marine formation. Their stratigraphical position is now undoubted, and Davidson affirmed the fossils, especially the brachiopods, to be in many cases identical with those of the Mountain Limestone of England. De Koninck stated " that the fauna completely recalled that of the Carboniferous limestone of Visé in Belgium."

Yet, as Dr. Dawson remarks, it is true that the rocks themselves, the limestones, the red sandstones, the marls, and the gypsums, have much the aspect of Permian strata, and the fossils, although Carboniferous, have, especially in the upper beds, many forms common to the Carboniferous and Permian, suggesting that there may have been here what M. Barrande would have styled a "colony" of Permian forms in the Carboniferous age.

This formation in the Lower Provinces is made up of red and grey sandstones, arenaccous and argillaceous shales, conglomerates, linestones, gypsums, and marls; the various members predominating in different districts.

The formation extends in an irregular form from the Tobique river, in New Brunswick, through the northern and eastern parts of Nova Scotia to the Sydney coal-field of Cape Breton. The gypsiferous deposits of Newfoundland and the Magdalen Islands also belong to the same series of rocks, and are isolated patches of the northern and eastern edges of the great mass of Lower Carboniferous sediment which stretches under Prince Edward's Island and great part of the gulf of St. Lawrence, over an area of not less than 100,000 square miles.

ASSOCIATED STRATA.

The following section, measured by the writer, in Pietou county, shows in a general manner the succession of these strata:—

Red fissile shales			Ft. In. 15 O
Compact bluisb limestone			4 6
Gray marl, with nodules of limestone		•••	21 4
Gray laminated sandstone			60
Gypsum, with a few layers of arenaceous matter			17 3
Brown marl, with veinlets and crystals of gypsum	•••		30 6
Arenaecous limestone, fossiliferous			3 10
Gypsum		•••	8 0
Calcareous, fissile sandstones	•••		11 5

They follow no regular order, but it is frequently observed that the gypsum rests in the beds of marl, in other cases it rests on beds of dark limestone, alternating with beds of gypsum and anhydrite.

The limestones and shales are characterised chiefly by numerous brachiopods, especially Productus cora, Athyris subtilita, and Terebratula sufflata, with other marine invertebrates.*

The limestones present every shade of composition, varying from arenaceous and argillaceous to the almost chemically pure mineral, according to the varied modes and conditions of its deposition. The thickness of the beds varies from 6 inches to 50 feet; the greatest continuous section being about 300 feet. These limestones are very free from magnesia as a general rule. Out of twenty limestones from this formation in Pieton county, that the writer has analysed, but two contained notable percentages of this mineral, viz., 10 and 10.5 per cent. as carbonate of magnesia, the average percentage being 2.5. Dr. How, of King's College, Windsor, mentioned finding considerable traces of magnesia in a gypsum deposit of that locality, and in one instance a large percentage in a limestone contiguous to gypsum, but other limestones in this district are very free from magnesia. The writer finds uo mention of magnesian limestones occurring in any other Nova Scotia district, except a memorandum, perhaps not altogether reliable, of a bed one foot thick met in a chisel borehole made in Antigonish county some years ago. Three limestones associated with gypsum, near Mabou, in Cape Breton, gave but traces of magnesia on qualitative examination. Two limestones, however, presented by Mr. Fletcher, of the Canadian Geological Survey, from the vicinity of the gypsum beds of Judique, Cape Breton, gave 15 and 21 per cent, of magnesia carbonate. In other parts of the island, according to Mr. Fletcher, the limestones are non-magnesian.

The marls are, so far as the writer has had opportunities of observing them, made up of a siliceons or argillaceous base with limestone, gypsum, bituminous and carbonaceous matter in various proportions. They are frequently penetrated by veins and nodules of gypsum and limestone and in some cases hold the fossils characterising the formation.

f

9

ſ

r

r

vs

The sandstones are of the usual gray and reddish colours, generally much broken by slaty cleavage. The conglomerates are composed largely of the older rocks, and in some cases hold pebbles of the preceding beds of the same formation. In many places they show marks of metamorphism, and occasionally are united by ferruginous cements, which, through weathering, have formed deposits of bog ore.

* Dawson's "Acadian Geology."

THICKNESS OF THE LOWER CARBONIFEROUS MARINE LIMESTONES.

The thickness of this formation varies in the different districts. In Cumberland county, Sir W. Logan estimated the thickness of the upper part at 1,658 feet; adding the lower members, there would be a total thickness of about 2,500 feet.

In Pictou county no complete sections have been measured, and the passage to the Millstone Grit is obscure; the writer is inclined, however, to consider it as somewhat greater than in Cumberland county, and ventures to approximate it at 3,000 feet.

In the Eastern parts of Cape Breton the officers of the Geological Survey, have, as the result of a careful and systematic survey, been enabled to estimate its thickness at 4,637 feet. In these dimensions they have included the great beds of conglomerate lying at the base of the formation, part of which may belong to, or be an equivalent of, Dr. Dawson's lowest or fifth division.

In Western Newfoundland, Mr. A. Murray, the chief of the Geological Survey of that Island, estimates the thickness of the Lower Carboniferous marine formation at 2,150 feet, not including 1,300 feet of coarse conglomerate, corresponding to that found at the same horizon in Eastern Cape Breton.

HORIZON OF THE GYPSUM.

The gypsum occurs in this great volume of measures, so far as is at present known, at no fixed horizon. In the vicinity of Hillsboro, in New Brunswick, Mr. G. Matthews states that the gypsum occurs with regularly stratified bituminous limestones and marls directly overlaid by the Millstone Grit. In this district, he marks the occurrence of a series of limestones lower down in the measures, which do not appear to be gypsiferous. In Cumberland county it occurs about the middle of the series. In Pictou county it is found in the lower part of the formation, and frequently only a few yards from the Silurian strata, but does not form as prominent a feature as in many other districts.

The researches of Mr. Fletcher in Cape Breton have shown that in Sydney Harbour, it occurs a few feet below the Millstone Grit, and that on Boularderie Island, the base of the Boisdale and St. Anne's Hills, it occupies the same position, being "overlaid almost immediately by the gray sandstones of the Millstone Grit, containing characteristic fossils." About the Strait of Canso and near Baddeck, it occurs low down in the Carboniferous Limestone.

On the western shore of Cape Breton, at Mabou and Broad Cove it is found quite close to the coal beds, but this is evidently caused by faulting, and affords no key to its proper position in the limestone formation. A similar association occurs in the sections of the Little River coal-field of Richmond county.

In

ber

k-

he

er,

nd

cal

en

ey

he

r.

al

us

n-

'n

ιt

n

h

y

3

Э

)

£ .

In Newfoundland, Mr. Murray (Report of Progress, 1873, p. 15), places the leading exposures of gypsum in the lower part of the limestone formation, division B, and states that they are underlaid by over 1,000 feet of conglomerates corresponding to those already mentioned as occurring at the base of the Sydney Carboniferous. The associated strata are similar to those found in Cape Breton; the limestones being in many cases crowded with characteristic fossils. At a higher horizon, a short interval below measures which represent the Millstone Grit of Cape Breton, Mr. Murray found smaller deposits of gypsum associated with magnesian limestones, marls, and calcarcous or dolomitic sandstones.

VARIETIES OF THE GYPSUM.

The gypsum in this great series of deposits presents every variety of colour and state of aggregation, and a corresponding difference in its composition.

On the Tobique river, in New Brunswick, it may be characterised as an impure earthy gypsum of a red and greenish colour seamed with layers of pure white and crystalline gypsum, and holding nodules of limestone in the red coloured portions.

At Hillsboro it forms generally a pure white snowy alabaster; other portions are cream-coloured, or with a shade of blue, and are translucent. At the works of the Albert Manufacturing Company there is a quarry face composed of the last-mentioned varieties, 400 feet long and from 25 to 75 feet high. Selenite, though met in veins and small crystals, is rare. The anhydrite occurs here in beds underlying the gypsum, and is of unknown dimensions.

At Sussex, New Brunswick, sclenite occurs as single and grouped crystals containing symmetrically disseminated sand, and the process of formation seems to be still going on.

In the Windsor district, three ranges of gypsum are worked, the most northerly of which runs in an almost unbroken line to Maitland, 30 miles distant. From the quarry in the town of Windsor, considerably over a million of tons have been extracted, and the deposit shows no signs of exhaustion. Here the gypsum is white and blue with large quantities of selenite; in some quarries small beds of limestone and anhydrite are found in the gypsum. At some points in the district large deposits of

в

transparent scientie are found in the quarries, and on several occasions cargoes of it have been shipped for special purposes.

On the Shubenacadie river the gypsum occurs in beds 10 to 15 feet in thickness, generally with anhydrite at the base, and in some cases dark laminated limestones holding Conularia, Terebratula, etc.

In Pictou county the gypsum is white and red, holding much anhydrite. Like some of the Bras d'Or gypsum it is associated with deposits of spathic ore. In a paper read before the Halifax Institute of Natural Science, in March, 1879, on the "Marine limestones of Pictou county," the writer has noticed this point more fully.

In Antigonish a noted exposure consists of a beautiful white alabaster, 100 feet thick, with veins of fine-grained gypsum, and anhydrite and crystals of calespar.

At Plaster Cove, where an exposure is met, 80 feet thick, the mass is for the greater part an intimate mixture of gypsum and anhydrite in varying proportions. In some parts of the bed rounded grains of limestone are found.

On the Bras d'Or Lake it is essentially white, but tinted and spotted with red, blue, green, and other shades. The stratification of the gypsum is frequently undistinguishable from weathering, but in many cases it appears as a regular bed forming many thick and shaly layers in which crystals of scienite are frequently found, of a dark colour, scattered through the mass so as to give it a porphyroid appearance, or arranged in rude star-shaped forms. In some cases wedges of sandstone are found penetrating it, and layers of earthy matter, especially on the planes of bedding.

Mr. Fox, collector of customs in the Magdalen Islands, has kindly furnished the writer with much information relating to the gypsum of that locality. It appears to underlie large areas at several points, especially on Grindstone and Amherst Islands. The gypsum is white, red, and variegated, associated with the usual marks and limestones, and presents the same faces as that of the mainland.

The gypsum also occurs of varying degrees of hardness, from a crumbling mass to blocks which can be carved for indoor ornamentation. The gypsum is also found fibrous and granular in red and white colours, a striped gypsum, and occasionally as black gypsum. The following analysis of the latter is by Dr. How of Windsor :---

Gypsum						•••		•••	80.42
Anhydrite									2.84
Bituminous 1	matter							•••	1.23
Sand and cla	у								7.94
Carbonate of	lime and	d magn	esia, w	ith alur	nina ar	ad proto	oxide of	f iron	7.23
									99 ·99

G

7

The anhydrite occurs in fibrous, lamellar, granular, and impalpable masses of irregular form, and as orthorhombic crystals.

The following analyses show generally the composition of the gypsum and anhydrite found in these provinces, the state of aggregation being due rather to the forces and modes of its deposition than to any decided change in composition by mixture of foreign bodies :—

GYPSUM.	so,	CaO	H ₃ O	SiO,	Al ₃ O ₃ Fe ₃ O ₃	
Granular white		44.16	33.83	21.00		
Fibrous "		45.51	32.10	29.96	3.21	
Compact "		45.76	31.87	19.90	2.80	.60
Compact red	•••	46.50	31.99	21.26		•45
ANNYDRITE.		so,	CaO	H ₂ O	SiOs	Al,O, Fe,O,
Crystalline		55.80	40.68	2.91	.53	•25
Coarse		56.77	41.40	94	.26	•03
Fine		58.01	40.21	.62	•09	

MINERALS ASSOCIATED WITH THE GYPSUM.

Among the more common may be mentioned Glauber salt, common salt, calcspar, magnesia carbonate, and arragonite. The writer has also observed carbonate of iron, limonite, and in one instance a few crystals of silica, and at Cheverie inspissated bitumen. Sulphur also occurs in small quantity in the gypsum of Wentworth, near Windsor, as crystals associated with the mineral ulexite to be noticed below. Mr. H. Louis, in a paper on "Additions to the Mineralogy of Nova Scotia," read before the Nova Scotia Institute of Natural Science, mentioned finding crystals of sulphur in a quantity of soft grayish gypsum, near Truro. The quantity present, being small, was not considered of economic value.

Brine springs issue from many points in the Lower Carboniferous of Nova Scotia, and from some of them salt of good quality has been manufactured to a small extent. These springs are frequently in the vicinity of the gypsum deposits, but do not appear, as a rule, to be immediately connected with them. The presence of these springs suggests the possibility of beds of salt being found intercalated in these measures. Their detection would be a very valuable discovery in a country which is so largely engaged in fishing, but no explorations have ever been made for the purpose of settling the question. When the extensive denudations of the Nova Scotia marine limestones, and the changes of level incidental to the great thickness of succeeding measures are considered, it is to be

sions

feet dark

nhyosits ural the

iter, and

s is tryone

ted um it ich gh de ieg. ly at on e-

ıe

)-

e

a

Б

feared that ancient systems of drainage have dissolved out these deposits, if they ever existed. But the matter can be settled only by proper boring explorations, similar to those which disclosed the valuable salt beds of Goderich, Ontario.

The late Dr. How made, some years ago, an interesting discovery of compounds of borax in the gypsum and anhydrite of Windsor.

These minerals occur in crystals and nodules up to two inches in diameter and in some cases form a considerable percentage of the rock. The nodules are sometimes pearly white, compact, and hard; in other specimens they are made up of acicular tufts of prismatic crystals, colourless and transparent.

The following table shows the composition of these interesting minerals, and also of another discovered by the same gentleman. The latter appears to have been produced by alteration of the ulexite by selenite, as it occurs partly and completely replaced by the selenite, retaining the same nodular form :—

Component Parts.			atroboro Calcite. Ulexite (Dana).	Crypto- morphite.	Silicoboro Calcite. Howlite (Dana).	Went- worthite.	
Water			34.49	19.72	11.84	18.00	
Lime			14.20	15.20	28.69	31.14	
Sulphuric	c acid					31.51	
Silicic	,,	•••			15.25	4.98	
Boracic	"		44.10	5 9·10	42:22	14.37	
Soda			14.20	5.68			
			106.99	100.00	98.00	100.00	

The ulexite is a very pure form of the Pernvian boratetiza, which the writer believes is found only in these two countries. It has been largely exported from Peru into the United States for the manufacture of borax, and for glazing operations. Should hese Nova Scotia deposits be found to occur in quantities of economic importance, they would form a valuable article of export, and materially aid the output of the associated gypsum.

ORIGIN OF THE GYPSUM.

It is a comparatively easy task to account for the origin and mode of formation of most of the sedimentary non-metamorphosed rocks. But among the short list of those whose history is no quite understood must be placed Gypsum.

8

9

Several theories have been advanced to account for its presence in the geological sequence; none of these, however, are applicable to every condition of its occurrence.

Dr. T. S. Hunt, in the report of the Geological Survey of Canada, 1857-58, gives a detailed account of some interesting experiments made with a view of throwing light on the formation of Canadian Golomites. From these experiments, which may be considered an extension and modification of the researches of Haidinger and Mitscherlich in this connexion, he deduces the following views. First, that in lakes or sea basins not having an outlet, the mutual decomposition of bicarbonate of lime and sulphate of magnesia gives rise to carbonate of magnesia and sulphate of lime, which are successively deposited on concentration; explaining the constant association of magnesian rocks with stratified gypsum. Secondly, that in sea basins the action of waters containing bicarbonate of soda causes the separation of the lime as carbonate, and the formation of a very soluble bicarbonate of magnesia, also deposited on evaporation. This mixture when heated under pressure, readily forms the double carbonate constituting dolomite.

This theory offers a means of accounting for the origin of the gypsum of Ontario, thus described by Sir W. Logan, "Geology of Canada, 1863 :"-In the Onondaga, Upper Silurian, measures of Ontario, between the Niagara and Grand rivers, gypsum occurs as lenticular masses, varying in horizontal diameter, from a few yards to a quarter of a mile, and from three to seven feet in thickness. The strata above them are crushed and broken, while those beneath form a level floor. These deposits are associated with dolomites and marls, and at Goderich, Ontario, with beds of salt up to 60 feet in thickness. At various points in this formation there are springs yielding from three to four thousandths of free sulphurie acid; but Sir William Logan affirms the gypsum to have been contemporaneous with the strata, and to be unconnected with the acid springs of the present day: and also illustrates the origin of the magnesian portion of the Newfoundland Lower Carboniferous.

It does not, however, apply to the gypsiferous measures of the Lower Provinces. These deposits as already described, occur as regular beds, of enormous size, accompanied by measures abounding with the remains of a vigorous marine fauna, and essentially non-magnesian. To meet . these differences of condition, Dr. Dawson, in his "Acadian Geology," has proposed to account for their formation in the following manner :---

. That volconces in the Pre-Carboniferous rocks, surrounding the ocean

2 And

sits, oper salt

y of

s in ock. ther our-

ing The by re-

the ely ix, nd ole m.

of

ut

st

in which the marine limestones were forming, poured out rivers of sulphuric acid which, flowing into the sea, changed the limestone into gypsum: the lessened acidity of the waters, and the deposition of detritus in some cases, allowing part of the gypsum to be mixed with the limestones and marks, and at other points causing the total conversion of the limestone.

There are some objections to this view, among which may be mentioned the following :—The older rocks now present no traces of the origin or action of the acid, nor do the marks, sandstones, and shales associate with the gypsum, and it is evident that they must have occasionally also been subjected to its action. It may be questioned how long a stream of sulphuric acid would remain sufficiently undiluted to allow of an uninterrupted action producing such enormous masses of the mineral, and it is evident that over so vast an area the whole mass of water could not have been acidulated to any degree.

Dr. Dawson quotes the cases of several volcanoes of the present day giving rise to sulphuric acid and forming gypsum by acting on beds of limestone, but they appear trifling and local when compared with the extent of the effect now under consideration, and are moreover sub-aërial.

When the great extent of the Acadian gypsiferous formation is considered, it will almost appear that the two theories noticed above can have acted only in isolated cases. The anomalous character of these deposits and their associates opens a new field to the chemical geologist. The writer is not aware of any other theories that have been advanced to account for this abnormal local development of gypsum. There are, however, two agencies that may have assisted in their formation.

Springs containing carbonate of lime and sulphate of magnesia, and holding free carbonic acid would form sulphate of lime, which, when escaping at the sea bottom and partially relieved from pressure, would lose carbonic acid and deposit sulphate of lime. Similarly, springs holding sulphuretted hydrogen, passing into water holding carbonate of lime and free carbonic acid, will gradually form sulphate of lime in both fresh and salt water.

Some of the Iceland gypsum is apparently deposited in the latter manner, and the gypsums of Nova Scotia are in some instances connected with springs yielding small percentages of sulphuretted hydrogen. Such springs, when rising in comparatively undisturbed waters, would gradually form large masses of gypsum of great purity. When, however, currents prevailed, particles of the gypsum would be carried to one side and form gypseous marks, and become mixed with the limestones.

10

of

into

tus

me-

the

be

he

les

ve

)₩

to he

of

y of

le I.

s

1 3 This force is perhaps justly considered unequal to the effects now seen, but it must be remembered that it was synchronous with the slow growth of the limestone beds of that period, and great masses of limestone composed entirely of shells as at Windsor, Brookfield, Shubenacadie, and other places, and that the springs issaing on lines of pre-existing fractures would become shifted by the dynamic changes of pressure of accumulating strata, and gradually traverse considerable areas.

This apparently insignificant power may thus have produced effects similar to the fall of the leaf, which has preserved to our use masses of vegetable matter now compressed into beds sometimes 30 to 40 feet in thickness.

These deposits, however formed, were gradually buried by the succeeding sediments, and under heat and pressure probably became anhydrated. In the march of time, when the strata were again exposed to the weathering of the atmosphere, water, etc., the anhydrite once more became hydrated.

This would appear from erystals of anhydrite occurring with their edges converted into gypsum, and from the lenticular masses of anhydrite embedded in the gypsum. This is also confirmed by the action of anhydrite from a deep boring at Goderich, Ontario, which, when placed in fresh or salt water at ordinary temperatures, rapidly became hydrated. Silliman found that the gypsum of the East River of Picton, like that of South Virginia, contained one atom of water to two of sulphate of lime, and gave the following analysis :—

Sulphuri	c acid	 	 	 54 .7
Lime		 ••••	 	 39.4
Water		 • • • •	 	 5.9
				100.0

This compound may illustrate the transition stage. The writer believes the gypsum forming marine boiler incrustations sometimes presents a similar composition.

The veins and irregular masses of gypsum and selenite found in the associated limestones and marls, and in the triassic sandstones, and, occurring as films and plates in the coal seams, are probably a later deposit from aqueous solutions.

The broken and dislocated appearance of the strata immediately surrounding the gypsum was formerly considered a proof of their intrusive origin, and is now generally considered to be due to the expansion caused by absorption of water by the gypsum. This disturbance of the

strata may perhaps be more readily explained by the action of water which has dissolved or worn away portions of the gypsum, and allowed the shales, etc., to occupy the cavities thus formed. The gypsum frequently presents deep funnel-shaped holes, which contain water, and on examination yield bones of deer and other animals.

The hydration of the gypsum a short distance below the surface would be a comparatively slow operation, even now not completed at its outcrop, and the expansion would be spent more in binding the strata than in its fracture.

APPLICATION OF THE GYPSUM.

The uses to which gypsum is put are so much the same in every country that a detailed list would merely express the information already possessed by the members. The soft blue and white varieties are largely exported, to be ground for agricultural purposes. It is considered in the Southern States to be a valuable adjunct to the growth of cotton and tobacco. It is also much used as a top dressing, in the Northern States and the Provinces of Quebec and Ontario.

In Nova Scotia itself certain districts have been well served with this enricher in a remarkable manner. In the Bay of Fundy, which separates Nova Scotia and New Brunswick, the tides rise to a height of from 40 to 60 feet, and from the rapidity of their movements exert a powerfully erosive effect on every stratum exposed to their action.

Great part of the Lower Carboniferous marine limestone formation of Nova Scotia is penetrated by it, or drained by its tributaries; thus large quantities of the limestone, gypsum, and marl have been denuded and re-arranged in large meadows covering many thousand acres. These have been protected from inundation by large dykes, and present a soil of unsurpassed fertility. Constant additions are being made to these meadows by the unceasing denudation.

In addition to this, its dissemination, together with limestone and clay through the overlying soils, have rendered large districts in Cumberland, Pictou, Hants, and Antigonish, and parts of Cape Breton, capable of producing, when efficiently worked, more than average crops of the more common grains and roots.

The compact white gypsum and selenite is used for finishing walls, for cornices, etc. No more suitable place than Nova Scotia could be selected for the manufacture of those cements into which gypsum enters, as the mineral is cheap and of every grade of quality.

There are numerous gypsum mills scattered through Canada, and a rapidly increasing amount, which cannot be readily ascertained, is annually ground for domestic use. A large mill at Hillsboro, New Brunswick, has been working for a number of years on the deposits of that locality, already mentioned as being of the greatest purity.

The principles involved in the manufacture of gypsum are so well known, that the chief interest centres in the comparison of cost. At this establishment, a forty-five horse-power engine furnishes the power necessary for driving the stones, revolving pans, making barrels, etc. Four canddrons are used, each holding 18,000 lbs.; in the course of a day each boiler will yield three charges. At present this mill is working at only one-fifth of its capacity. From what information the writer has been able to acquire, the cost of the calcined gypsum is about 3s. per barrel of 300 lbs., barrel and paper lining included. This price would of course be materially reduced were the mill working up to its capacity.

The cost of quarrying the gypsum varies from 1s. 5d. to 2s. 6d. per ton ; the selling price on board varies from 3s. 6d. to 4s. 9d., including a short haulage, interest, etc.

The mineral is all held in fee simple, and pays no royalty to the government, and is so abundant, that, as yet, operations have been confined to the outcrops of the beds nearest to the available shipping points. This, of course, materially reduces its price, and the capital charges of the quarry owners.

The vessels employed in carrying the gypsum to the neighbouring ports of the United States, are of small burden : up to 400 tons. When shipping from the Bay of Fundy ports, they sail up with the flood tide, and lie in the soft mud at the wharve, when the tide falls; thus, alternately afloat and aground, they receive their cargoes.

The term "inexhaustible" is seldom applicable to the treasures of the earth, as they appear in any one district; but it may be justly enough applied to those deposits as developed in Nova Scotia. The extent of the trade, which, although considerable, falls far short of the facilities nature has offered for its prosecution, may be gathered from the following

STATISTICS.

The town of Windsor may be considered the head-quarters of the gypsum trade, as three-fifths of the total amount shipped is raised in the surrounding quarries. The total amount shipped from Windsor since 1833, is about 2,544,376 tons, of 2,240 lbs., valued at about 2,200,000 dollars.

um um

ace its ata

ery

dy

ely

he nd cs is es to ly d re d re of se

f

C

The following table will show the average volume of the total export of the province, during the last twenty-five years:—

Year.	Tons.	Value. Dollars.
1855	95,301	80,875
1860	105,431	85,936
1865	56,155	45,088
1870	98,050	75,650
1873	120,693	120,693

In 1877, year ending June 30, Canada exported 101,376 tons, valued at 96,175 dollars; of which Nova Scotia exported 96,440 tons, valued at 89,488 dollars. In 1878, Canada exported 100,134 tons; of which Nova Scotia exported 94,607 tons, valued at 85,049 dollars. In 1879, Nova Scotia exported 95,126 tons, valued at 74,923 dollars.

The total exports from Nova Scotia since 1854, are about 2,300,000 tons, valued at about 1,900,000 dollars.

Very little ground gypsum is exported from Nova Scotia, but about 5,000 tons, or 20,000 dollars worth, is annually exported from New Brunswick to the United States. The imports of raw and manufactured gypsum into the western parts of Canada, from the United States, u = of an annual value of about 10,000 dollars.

The United States do not impose any duty on raw gypsum, but the ground or calcined article is subjected to 20 per cent. duty, which is practically prohibitive. There is no duty on foreign gypsum coming into Canada except when ground, then the duty is 20 per cent.; or when calcined, in which case it pays 15 cents per hundred pounds.

From the Provincial census of 1861 it would appear that 75,387 tons were quarried for domestic use. The Dominion census of 1871, gives only the quantity exported, viz., 96,544 tons. It may, however, be assumed that the quantity used for domestic purposes has not decreased. This would make the total quantity quarried in Nova Scotia, in 1879, about 150,000 tons. Mr. Hunt gives the quantity raised in England, in 1878, at 74,908 tons, valued at $\pounds 22,472$.

The writer thinks that the foregoing, necessarily imperfect, account of an important Canadian mineral may prove of interest, and that, if of no other value, it may indicate where unlimited quantities of a valuable agricultural material can be procured, should at any time the progress of invention and discovery allow its introduction into England.

