IMAGE EVALUATION TEST TARGET (MT-3)



STATE OF THE STATE

Photographic Sciences Corporation

23 WEST MAIN STREET WEBSTER, N.Y. 14580 (716) 872-4503 STATE OF THE PERSON NAMED OF THE PERSON NAMED IN COMMENTS OF T

Constitution of the second

CIHM/ICMH Microfiche Series.

CIHM/ICMH Collection de microfiches.



Canadian Institute for Historical Microreproductions / Institut canadian de microreproductions historiques



(C) 1983

Technical and Bibliographic Notes/Notes techniques et bibliographiques

The to t

The post of t

Original beg the sion other first sion or ii

The shai TINI Whit

Map diffe entir begi right requ meti

	12X	16X		20X		24X		28X		32X
				1						
	locument est fi	at the reduction imé au taux de 14X					26X		30X	
	Additional co Commentaire	mments:/ s supplémentai	ras;							
	appear within have been on it se peut que lors d'une res	added during re the text. When litted from film certaines page tauration appar cela était possi s.	never possible, i ing/ s blanches ajou aissent dans la	it ées texte,		elips, tiese ensure the Les pages obscurcie etc., ont (obtenir la	best po totaleme s par un ité filmée	ssible ime ent ou pa feulliet d' es à nouv	nge/ rtielleme errata, u eau de fa	nt ne pelure
	along interior Lare liure serr	may cause sha margin/ ée peut causer ong de la marge	de l'ombre ou			Only editi Seule édit Pages wh	oily or pa	onible artially ob		
	Bound with other materisi/ Relié avec d'autres documents					includes supplementary material/ Comprend du matériel supplémentaire				
		es and/or iliustr u iliustrations e				Quality of Qualité in			ion	
		(i.e. other than our (i.e. autre q		ire)	V	Showthro Transpare				
	Coloured map Cartes géogra	s/ phiqu as a n cou	leur .			Pages det Pages dét				
	Cover title mi	ssing/ uverture manqu	•		V	Pages déc Pages déc				
		ed and/or lamin staurée et/ou p				Pages res Pages res				
	Covers damag Couverture en					Pages das Pages end		ies		
	Coloured cove Couverture de					Coloured Pages de				
copy which	which may be th may alter an oduction, or wi	ble for filming. bibliographica y of the images hich may signifi f filming, are cl	ily unique, in the icantly change		qu'il de c poin une mod	lui a été po et exempla t de vue bi image repr ification de indiqués c	ossible d ire qui so bliograph oduite, o ans la mé	ont peut-d nique, qui ou qui peu othode no	urer. Les itre uniqu peuvent ivent exig	ies du modifier jer une

The copy filmed here has been reproduced thanks to the generosity of:

Library Indian and Northern Affairs

The images appearing here are the best quality possible considering the condition and legibility of the original copy and in keeping with the filming contract specifications.

Original copies in printed paper covers are filmed beginning with the front cover and ending on the lest page with a printed or illustrated impression, or the back cover when appropriate. All other original copies are filmed beginning on the first page with a printed or illustrated impression, and ending on the lest page with a printed or illustrated impression.

The last recorded frame on each microfiche shall contain the symbol → (meaning "CONTINUED"), or the symbol ▼ (meaning "END"), whichever applies.

Maps, plates, charts, etc., may be filmed at different reduction ratios. Those too large to be entirely included in one exposure are filmed beginning in the upper left hand corner, left to right and top to bottom, as many frames as required. The following diagrams illustrate the method:

L'exemplaire filmé fut reproduit grâce à la générosité de:

Bibliothèque Affaires indiennes et du Nord

Les images suivantes ont été reproduites avec le plus grand soin, compte tenu de la condition et de la netteté de l'exemplaire filmé, et en conformité avec les conditions du contrat de filmage.

Les exemplaires originaux dont la couverture en papier est imprimée sont filmés en commençant par le premier piat et en terminant soit par la dernière page qui comporte une empreinte d'impression ou d'iliustration, soit par le second plat, selon le cas. Tous les autres exemplaires originaux sont filmés en commençant par la première page qui comporte une empreinte d'impression ou d'iliustration et en terminant par la dernière page qui comporte une telle empreinte.

Un des symboles suivants apparaître sur la dernière image de chaque microfiche, seion le cas: le symbole → signifie "A SUIVRE", le symbole ▼ signifie "FIN".

Les cartes, pianches, tableeux, etc., peuvent être filmés à des taux de réduction différents. Lorsque le document est trop grand pour être reproduit en un seul cliché, il est filmé à partir de l'angle supérieur gauche, de gauche à droite, et de haut en bas, en prenant le nombre d'images nécessaire. Les diagrammes suivants illustrent le méthode.

1	
2	
3	

1	2	3		
4	· 5	6		

nt ne peiure, çon à

y errata d to

ire

détails

es du modifier

er une

filmage

324

V

CHI

V O Y A G E S

Made in the Years 1788 and 1789,

FROM

CHINA TO THE N.W. COAST OF AMERICA,







R. Polland gody!

T. Stotbard. del.

Calliann (am) . Maguilla! Chiefs of Northa Sound.

Inblifed Sugles 1790 by ! Walter Ning Provabilly.

Callicum (and Magnilla). Chiefs of Nootka Sound!

a Collary July

L. Straberd, del.

Cheefs of Nootha Sounds.

MADE IN THE YEARS 1788 AND 1789,

FROM

CHINA TO THE N. W. COAST OF AMERICA:

WITH '

AN INTRODUCTORY NARRATIVE

AVOYAGE

Performed in 1786, from BENGAL, in the Ship NOOTKA. .

TO WHICH ARE ANNEXED,

OBSERVATIONS ON THE PROBABLE EXISTENCE

0 1

A NORTH WEST PASSAGE.

AND SOME ACCOUNT OF

THE TRADE BETWEEN THE NORTH WEST COAST OF AMERICA
AND CHINA; AND THE LATTER COUNTRY AND
GREAT BRITAIN.

By JOHN MEARES, Esq.

VOL. II.

LONDON.

PRINTED AT THE Logographic Drefts,
AND SOLD ST

J. WALTER, No. 169, Piccadilly, opposite Old Bond Street.

1791.

Chiefs of Nootka Sounds.

1 4.*-•

VOYAGES

TO THE

NORTH WEST COAST OF AMERICA,

IN THE YEARS 1788, AND 1789, &c.

CHAP. XXI.

General Account of the Nations seen on the North Western Coast of America. — Their Situation, Villages, Population, &c.—Knowledge of the People to the Southward of Queen-bithe, in a great Degree conjectural.—Some Account of the American Continent, from Cape Saint James to the Southward.—Climates—Seasons—Winds—Storms—Harbours, Navigation, &c.

Coast of America; and, while the September.
Felice may be supposed to be pursuing her voyage to the Sandwich Islands, we shall fill up the interval of her arrival there, with Vol. II.

A such

1788. fuch an account of the country we have just superiors quitted, as we are qualified to make from our own experience, and such observations as suggested themselves to us while we were

acquiring it.

The commercial adventurers to this part of America, who had been led thither for the furs it produced, were not without that laudable and patriot curiofity which has animated others, and indeed operated in some of them to add new countries to the chart of the globe; but, whatever zeal they might possess, it was not in their power to spare an adequate portion of their time from their more important objects of commercial enterprize.

It is true, that in pursuit of them we fell in with parts of the coast that Captain Cook had not visited, and communicated with people whom he had never seen;—but the great object of our voyage continually checked any rising impulse to pursue the track of discovery; and our particular duty and interests forced us back to those parts of the coast which were more immediately connected with the purposes of mercantile adventure.—Hence it is that our account of

this

have just ke from ervations we were

this part nout that hich has d in some the chart ney might r to spare from their ercial en-

m we fell tain Cook ated with —but the lly checkle track of y and inarts of the tely conantile adccount of this

this part of the American continent will be 1788. confined within narrow limits:—It will, September. however, we trust, possess the merit which accuracy can give it, and assist those who may hereaster be employed to examine this remote portion of the globe.

The parts of which we have any particular knowledge, extend from the latitude of 45° North to 62° North. The longitude obtained from astronomical observations, is from 205° East, to 237° East of Greenwich. By this longitude we mean the Western boundary of the coast to the Northern Pacific Ocean.—This country, as it extends towards Hudson's or Bassin's Bay, is as yet unexplored, and, of course, unknown; nor can we form any probable conjecture whether such a space is occupied by land or sea, as we have already observed, in the introductory memoir which treats of the North West Passage, &c.

With respect to the inhabitants of this extensive shore, we have a knowledge of four different nations, whose occupations and manners bear a great similar to each other.

From every information we could obtain, there is reason to believe that the nation A 2 which 1788.

which inhabits Nootka Sound, and which extends itself both North and South of that port, is very numerous; but does not possess the same sierceness of character as their more Northern neighbours.

Maquilla, with whom the reader has already been made rather intimately acquainted, is the sovereign of this territory; which extends to the Northward as far as Cape Saint James, in the latitude of 52° 20' North, and longitude of 228° 30' East of Greenwich; and which cape forms the Southern extremity of the great groupe of islands that bounds the Northern Archipelago towards the Pacific Ocean; and to the Southward, the dominions of this chief stretch away to the Islands of Wicananish.

There are also persons of considerable power, though inferior dignity to the sovereign chiefs:—In this station of honour were Callicum and Hanapa, who have already been particularly mentioned; and the former of whom has been, we trust, a pleasing companion to the reader through many a page of this volume.—Indeed, as we had no opportunity of visiting the interior parts, at any distance from the Sound, we can only

com-

e

ed

w

M

to

d which a of that ot possess neir more

r has alacquaint; which
as Cape
o' North,
eenwich;
extremity
at bounds
the Pacific
lominions
Islands of

nfiderable the fovenour were e already he former fing comny a page ad no opparts, at can only communicate such information as we re- 1788. ceived from this amiable chief, whose frank serrament. and open disposition was ever obedient to our enquiry; and who, by possessing an understanding superior to the rest of his countrymen, was qualified to make those communications on which, as far as they went, we might have an unsuspecting reliance.

From him we learned that there were feveral very populous villages to the Northward, entrusted to the government of the principal female relations of Maquilla and Callicum; fuch as grandmothers, mothers, aunts, fisters, &c .- but the brothers, sons, and other male relations, were, from political motives, kept near the person of the chief himself. - It may indeed be recollected, that the village suddenly invaded by the enemy, and which occasioned a war expedition from Nootka Sound, has been mentioned in a former chapter as being governed with unlimited fway by the grandmother of Maquilla. The mother of Callicum enjoyed a fimilar delegated power over another diftrict; and several other villages were assigned to the direction of other relations, all of which were ready to join, as occasion re-A 3 quired,

1788. quired, for the support of their mutual SEPTEMBER. fafety, and to yield a ready obedience to the fummons of the fovereign chief: - the whole forming a political band of union not very unlike to the general system of government in Europe at an early period of its civilization, and which is well known under the appellation of the feudal system.

> The number of inhabitants in King George's Sound amount to between three and four thousand. Captain Cook estimates the village of Nootka to contain about two thousand inhabitants, and we do not think that it had undergone any change in its population when we were upon the coast. But there are two other subordinate villages in the Sound, which, between them, appeared to us to contain fifteen hundred people. One of them is fituated at a confiderable distance up the Sound, in a district committed to the jurisdiction of Hanapa.

To the Northward of the Sound there are four villages, and to the Southward of it there are an equal number, of which Maquilla is the chief. From the best information, each of these inhabited spots contain, on an average, about eight hundred

people;

people; so that the whole of Maquilla's subjects do not amount to more than ten thousand September.
people;—a very small number indeed to occupy so large a space of country;—but the
frequent wars which harass these little states,
and the sierceness of battle among cannibal
nations, are sufficient to satisfy us concerning
the stagnant population of these people.

mutual

e to the

: - the

f union

stem of period

known

n King

en three

out two

not think ge in its

the coast.

e villages

, appear-

d people.

nsiderable

ict com-

and there

outhward of which

e best in-

pots con-

hundred people;

a.

ystem.

The district next to King George's Sound to the Southward, is that of Wicananish: though he is not considered as equal in rank to Maquilla, yet he is entirely free and independent, and by far the most potent chief of this quarter. In the same district reside the chiefs named Detootche and Hanna, on two small islands, but who are entirely free and independent. These islands are situated a little to the Northward of Port Cox, and contain each of them about sisteen hundred people, and we did not understand that they had any other dependency.

The general residence of Wicananish is in Port Cox, where he lives in a state of magnificence much superior to any of his neighbours, and both loved and dreaded by the other chiefs. His subjects, as he himself informed us, amounted to about thirteen

4 thou

1788, thousand people, according to the following

In Port Cox, four thousand; to the Southward of Port Cox to Port Effingham, and in that port, two thousand; and in the other villages which are situated as far as the mouth of the Straits of John de Fuca, on the Northern side, there might be about seven thousand people.—Here the dominions of Wicananish end, and those of the next and last chief of the Nootka territory begin, whose name is Tatootche.

The names of the several villages belonging to Wicananish were given us by himself, and are as follow:-Kenoumahafat, Uth-uwil-ett, Chaisset, Elesait, Qu-quaet, Lee--cha-ett, Equo-lett, How-schuc-se-lett, Elolth-it, and Nitta-natt. These names are taken down in the manner they were pronounced by Wicananish; and, indeed, as we passed along the coast, we had communication with feveral of them, whose inhabitants came off to us at fea, particularly from Nitta-natt, Elefoit, and E-lolth-it. Indeed, from the apparent populousness of these villages, which we could very well distinguish, we rather think that the chief, either from modesty lowing

South-

m, and

e other as the

ca, on

t seven

ons of xt and

begin,

belong-

imfelf, Uth-u-

t, Lee-

ett, E-

nes are

re pro-

ed, as

hmuninhabi-

y from ndeed,

se vil-

guish, r from

odesty

modesty or ignorance, under-rated the popu-1788. lation of his country.

The subjects of Wicananish are a bold, daring people, extremely athletic, and fuperior in every respect to those of King George's Sound; and, at the same time, not so savage as those of Tatootche, who resides on the island that bears his name, and is fituated near the fouth head-land which forms the entrance of the Straits of de Fuca. With these people we had very little communication; but from the crowd of inhabitants collected to view the ship, and the number of boats filled with people which furrounded her, we shall not over-rate the number of inhabitants on this island, by estimating them at five thousand people.

The district of this chief extends to Queenhithe; and Wicananish informed us that it contained five villages, and about three thoufand inhabitants. We faw the large village of Queenuitett, near Queenhithe, and also feveral other smaller ones, as we coasted along the shore.

We could obtain no other knowledge of any villages to the Southward of Queenhithe, but from the further information of

ITAS. Wicananish. He indeed repeated the names SEPTEMBER. of several, which, according to his account, were situated a great way to the Southward, the inhabitants whereof not only spoke a different language from the Nootka natives, but who varied also in manners and customs. That this part of his intelligence was correct, we had sufficient proof, when we were off Shoal-water Bay, as the two natives who then approached the ship, spoke a language which seemed to have no affinity with that of Nootka, and appeared, in the circumstances of dress and the form of their canoe, to be a separate and distinct people from the American nations which we had visited.

The following names of the villages to the Southward of Queenhithe, were taken down at the moment, as Wicananish pronounced them:—Chanutt, Clanamutt, Chee-mee-sett, Lo-the-att-sheeth, Lu-nee-chett, Thee-wich-e-rett, Chee-set, Lino-quoit, Nook-my-ge-mat, Amuo-skett, Nuisset-tuc-sauk, Quoit-see-noit, Na-nunc-chett, and Chu-a-na-skett.

The knowledge which Wicananish posfessed of the names of these places, proves very evidently that either he or some of his people people have had some communication with 1788. the inhabitants of them. But whether this September. was a matter of design or hazard, of an occasional trading intercourse, or the accidental effects of a storm, which has been frequently known to have driven canoes to a great distance, and carried the affrighted Indian to the hospitality or the destruction of a remote coast, we cannot pretend to say; as it was not always in our power to make ourselves intelligible to the savages, or render them intelligent to ourselves.

These places are beyond the limits of that part of America comprised in the four nations, extending from Prince William's Sound to Queen Charlotte's Isles, and the Northern Archipelago; and from thence to Nootka and Cape Shoalwater; so that any history of the people that inhabit them, must be a matter of mere conjecture, and therefore totally improper to interrupt the authentic narrative before us.

Of the inhabitants residing up the Straits of de Fuca, we could obtain no information from the people of Nootka; but from the multitude which attacked the long-boat, we had no doubt that they were very numerous,

The

names
count,
hward,
poke a
natives,
ustoms.
vas corve were
ves who
anguage
ith that
circumir canoe,
from the
sited.

es to the en down nounced nee-méett, Thee-Nooktuc-fauk, d Chu-a-

nish pos-, proves ne of his people

The American continent, in almost every 1788. SEPTEMBER. part, presents nothing to the eye but immense ranges of mountains or impenetrable forests.—From Cape Saint James to Queenhithe, which we have confidered as the diftrict of Nootka, and inhabited by the same nations, this scene invariably presents itself, and admits of very little, if any variety. In fome places the country appears to be level on the coast, but still the eye soon finds itself checked by steep hills and mountains, covered, as well every part of the low-land, with thick woods down to the margin of the fea. The fummits of the higher mountains, indeed, were composed of sharp prominent ridges of rocks, which are clad in fnow in stead of verdure: and now and then we saw a spot clear of wood, but it was very rare, and of finall extent.

The climate of this country, that is from Cape Saint James to the Southward, is much milder than the Eastern coast on the opposite side of America, in the same parallel of latitude.

The winter generally fets in with rain and hard gales from the South East, in the month of November; but it very seldom happens st every

but im-

netrable

Queen-

the dif-

he same

s itself,

icty. In

be level

ds itself

ns, co-

w-land,

n of the

intains.

minent

snow in

we faw

y rare.

is from

ard, is

on the

parallel

h rain

in the

eldom

ppens

happens that there is any frost till January, 1788. when it is so slight as very rarely to prevent Septembers. the inhabitants from navigating the Sound in their canoes. The small coves and rivulets are generally frozen; but I could not discover that any one remembered to have seen the Sound covered with ice.

The winter extends only from November to March, when the ground is covered with snow, which disappears from off the lower lands in April, and vegetation is then sound to have made a considerable advance. April and May are the spring months, and in June the wild fruits are already ripened. To the Northward of King George's Sound the cold encreases, and the winters are longer; as to the Southward, it of course diminishes; and we should suppose that to the Southward of 45° there must be one of the most pleasant climates in the world.

The mercury in the thermometer often stood in the middle of summer at 70°, particularly in the coves and harbours that were sheltered from the Northern winds; but we very seldom had it lower than 40 in the evenings. Fires, however, were very acceptable both in May and September; but

we

1788. we attributed this circumstance, in a great strumber measure, to the South East winds, which were ever attended with rain and raw cold.

The North Westerly winds, on the contrary, blow clear, but are rather cool. The winds which prevail during the summer months, are the Westerly ones, which extend their influence over the Northern Pacific Ocean, to the Northward of 30° North, as the Easterly winds blow invariably to the equator from this latitude.

Storms from the Southward are very frequent in the winter months, but there is no reason to suppose that they operate with such a degree of violence as to prevent ships from navigating the American coast, in any season of the year.

There are several harbours in the district of Nootka, which are capable of receiving, into perfect security, shipping of the largest burthen. King George's Sound is an absolute collection of harbours and coves, which are sheltered from the violence of all winds. Port Cox and Port Essingham are of the first kind for capaciousness and safety; and to the Northward of Nootka to Cape Saint James, we may safely conjecture that there

are founds and harbours equal to any which 1788. have been already described. Besides, this SEPTEMBER. coast is by no means difficult to navigate, from its very deep waters and bold shores.

We cannot but consider it as a remarkable circumstance, that during the whole lingth of our coasting voyage, we did not meet with a single river of any magnitude. The very small streams which emptied themselves every where into the sea, were generally supplied by rains and snow from the mountains. We found also very sew springs; so that from these and other circumstances, with such accounts as we could get from the natives, we had been frequently disposed to imagine, that the land which we had considered as the American coast, was a chain of islands, separated by large and capacious channels from the continent.

* This conjecture will be considered in one of the Introductory Memoirs, with some account of the voyage of the American sloop Washington, in the autumn of 1789, which was not received till we were thus far advanced in our Narrative.

CHAP.

a great , which aw cold. the conol. The fummer hich exnern Pa-

North.

y to the

there is rate with ent ships

district ceiving, e largest an abso-, which winds. the first and to e Saint at there

1788.

CHAP. XXII.

Account of the District of Nootka continued .-Vegetable Productions.—Great Plenty of Wild Fruits.—Esculent Roots, &c.—Quadrupeds:— Deer.-Foxes.-Martens.-The Ermine.-Squirrel, &c .- Marine Animals :- The Whale, Sword Fish, Seals, &c .- Particular Account of the Sea Otter .- Various Kinds of Birds .-Aquatic Fowls.—Fish of various Kinds.— Manner of taking some of them. - Reptiles .-Insects. - Minerals. - Conjectures concerning Mines in this Country, &c. &c.

THE vegetable productions of the district of Nootka, which have come to our knowledge, are not numerous, though we must acknowledge that our botanical enquiries were necessarily very confined.—We have no doubt but that considerable additions might be made from this country to the collected stores both of Zoology and Botany; but we wanted skill sufficient to render ourselves serviceable in this pleasing range of science.—We shared the natural

lot

E

tl

ſŧ

stinued.—

ty of Wild

rupeds:—

rmine .-

he Whale.

r Account

Birds .-

Kinds .-

eptiles .-

concerning

e district

to our

ical en-

d.—We

le addi-

untry to

ogy and cient to

pleasing

natural

lot

lot of all private expeditions equipped for 1788. the purposes of commercial adventure, in September. which a knowledge of these branches of philosophy is not an essential qualification, and where even every pursuit of science must give way to those of mercantile advantage.

Among the trees which compose these forests, we observed the black and white spruce, with the pine and cypress; and a great variety with whose form and solitage we were wholly unacquainted; many of which, however, would answer every purpose of the dock-yard. Timbers cut from some of them proved so extremely hard, that it was with difficulty they could be worked into shape. We particularly remarked that in King George's Sound, Port Cox, and Port Essingham, the trees in general grow with great vigour, and are of a size sufficient for masts of any dimensions.

On the rocky islands, and in the woods, we found the wild strawberry in great abundance. There were also currant trees of the black kind, and gooseberry bushes, which seemed to bear fruit only in certain parts. There is a species of rasberry of the most delicious slavour, and far superior to any Vol. II.

TRUES. It grows on a larger bush than our European rasberry, and is free from thorns; but the fruit itself is so delicate, that a shower of rain washes it entirely away. There is also a small red fruit, not unlike in size, shape and taste, to our currant, which grew on trees of a considerable size, in the greatest abundance. It is a favourite food of the natives, and during the months of July and August, the chief employment was to gather it, and a species of blackberry, both red and white, but very much superior to our wild fruit of that kind, both in size and flavour.

The quantities of berry fruits that the natives brought us, proved their extreme plenty. To us they were a very falutary as well as pleasant addition to our table, and the sailors sat down every day to a pudding made of them. We also preserved several small casks of the red fruit with sugar, which lasted several months, and were very ferviceable to us at sea.

Wild leeks grow every where in the greatest profusion; and the esculent roots are in great variety, some of which have a taste similar to the sea spinnage. When, however, they re tasted.

European

; but the

hower of

ere is also

ze, shape

grew on

e greatest

of the na-

July and

to gather

h red and

our wild

l flavour.

that the

extreme

y falutary

table, and

a pudding

ed feveral

h fugar,

were very

he great-

ts are in

e a taste

nowever.

they

they could not be procured, the tops of the 1788. young nettle proved an excellent fucceda-September, neum. Of these the natives are immoderately fond; after having stripped the younger plants of a thin coat, they eat them in their raw state.

Towards the water-fide we observed great quantities of wild wheat, or goofe-grass. We every where found in the woods wild roses and sweet-briar, which perfumed the air. We faw also the anthoricum that bears the orange-flower, and many other kinds of plants, which our ignorance in the hotanic science prevents us from enumerating or attempting to describe. Indeed, the constant employment which our commercial concerns required of us, was wholly unfavourable to the refearches of natural philofophy; but we have every reason to believe that any one of botanical experience, who should visit this coast in the summer season, would add to the stock of his knowledge in this useful and delightful science.

The quadrupeds which we had an opportunity of feeing, were very few;—they were deer, racoons, martens, squirrels and foxes. The deer which we received as presents

B 2 from

VOYAGES TO THE

1788. from the chiefs were very small; but we have seen others in their possession of the moose kind, extremely large, with branching horns. We believe, however, that the latter were not in great plenty: indeed in all our excursions we never were so successful as to bring one home, though we had seen and wounded them.

The foxes are very common, and differ much in fize and colour; some are yellow, with a long, soft, and very beautiful fur: others are of a dirty red; and a third sort of a kind of ash-colour.

The marten bears a strong resemblance to that of Canada, particularly as to size and shape; but it is not so black, nor is its skin so valuable as those brought from that country. There is also another species of them here, whose hair is so very coarse as to be in little or no estimation with the natives.

The ermine is very scarce; and those of this animal which we saw were rather of a yellowish colour, and possessing, in no degree, that beautiful whiteness which makes them so estimable in the countries of Europe.

Neither

Neither racoons or squirrels appeared to 1788. be in great plenty; the former are tame like SEPTEMBER. those of Eastern America, and the latter are smaller than our European squirrel, but not of fo bright a colour.

During the time we remained on the coast, we saw but two beaver skins; but they were the richest specimens of that fur which we ever remember to have feen.

The natives made frequent mention of bears, of which they gave us to understand there were great numbers in the forests, of a very fierce nature, and with whom they fometimes had terrible battles: but we were never fo fortunate as to fee one of them; and though some of our people went out occasionally a bear hunting, they always returned without the gratification even of having feen their game.

Our knowledge did not extend further than to the above animals, though it is more than probable, that there are many other kinds of them who inhabit the forests of this country: - Indeed, we faw skins which ferved for the drefs, ornament, or armour of the natives, that must have belonged to animals which we had not feen. Though

B 3 thefe

fize and s its skin at coun-

but we

n of the

ranching

the latter

n all our

sful as to

seen and

nd differ

yellow,

iful fur:

d fort of

lance to

of them

to be in ves.

those of ther of a no deh makes of Eu-

Neither

1788. these might be got in bartering with those September. tribes who may be supposed to inhabit the interior parts of the country.

The mountain sheep, though inhabitants of the Northern part of the coast, do not extend themselves so far to the Southward as the district of Nootka; at least we never saw their sleece or their horns, which are in such universal use with the Indians of Prince William's Sound and Cook's River.

The fea coasts of this country abound with numerous marine animals; such as whales, both of the bone and spermaceti kind; thrashers, grampusses, porpoises, both black and white, seals, sea-lions, sea-cows, the river-otter, and above all, the sea-otter.

During the fummer, when employed in navigating the coast, we saw great numbers of whales, and were sometimes witnesses to dreadful battles between them, the sword-sish and the thrasher, who silled the air with the noise of their combats. The natives, in hunting the whale, prefer those small ones with hunches on their backs, as being the most easy to kill. They pursue also the sea-lion and the sea-cow for the same reason. The vast number of seals which are every where

those bit the

bitants do not thward e never h are in f Prince

abound fuch as rmaceti es, both a-cows, a-otter. loyed in umbers nesses to fwordair with natives. e finall as being alfo the

reason.

e every

where

where feen, render them an easy prey to the 1788. natives, who consider them as delicious food. SEFTEMBER. Their skins are of a filvery colour, spotted with black, and covered with a coarse hair.

The flesh of the sea-cow and sea-lion are esteemed peculiar delicacies, and are even preferred to the whale; but are very scarce to the Southward.—More to the North they are found in great plenty.

The number of these animals which are destroyed by the natives for food, must be very confiderable: the grampus and porpoise feem, in some degree, to escape this general destruction, being considered as inferior, both in point of usefulness or luxury. But abundant as the whales may be in the vicinity of Nootka, they bear no comparison to the numbers feen on the Northern part of the coast: indeed the generality of these huge marine animals delight in the frozen climates.

The fea-otter we believe to be an inhabitant of every part of the North Western. Coast of America, from the latitude of 30° North to 60° North. Their fur is the finest in the world; it possesses a jetty blackness, and is of exceeding beauty. The pe-

B 4

culiar

1788. culiar warmth it affords, renders it a most september. valuable clothing in the colder climates; but considered in an ornamental view, it has a rich and magnificent appearance, and, under a certain arrangement, may vie even with the royal ermine.

The ocean bordering on the American coast is not the exclusive habitation of the sea-otter:—that animal frequents the coast of Japan and that of China, particularly in the Yellow Sea, and the neighbourhood of Corea; but we have never heard that they are found farther to the Southward. They, indeed, delight in, as they seemed to be formed for, cold climates, and are wonderfully clad to resist the severity of the coldest region. There are, however, particular places to which they never fail to resort in great numbers, as is supposed, on account of the shoals of sish which frequent them, and are the food of the otter.

This animal, like the river-otter, is of an amphibious nature; but their peculiar element is the sea. They are sometimes seen many leagues from land, sleeping on their backs, on the surface of the water, with their young ones reclining on their breast.

t a most imates; v, it has e, and, vie even

merican of the he coast larly in hood of nat they They,

d to be vondercoldest ir places u great t of the and are

is of an iar elees seen n their , with breaft. As

As the cubs are incapable of fwimming till 1788. they are feveral months old, the mother September, must have some curious method of carrying them out to fea, and returning them to their que other hiding places on shore, or in the cavities of rocks that project into the sea: indeed, they are known to fleep with their young on their breast, and to swim with them on their back; but if they should be unfortunately overtaken by the hunters, the dam and her brood always die together: -She will not leave her young ones in the moment of danger, and therefore shares their fate.

From the formation of their lungs they are unable to remain under water longer than two minutes, when they are forced to rife to the furface for respiration; and it is this circumstance which gives their pursuers such advantage over them; -though the wonderful fwiftness with which they swim very often baffles the utmost attention and skill of the hunter.

Nature has furnished this creature with powerful weapons of offence and destruction. Its fore-paws are like those of the river-otter, but of much larger fize, and

1788. greater strength:—its hind-feet are skirted with a membrane, on which, as well as on the fore-feet, there grows a thick and coarse hair:—its mouth contains most formidable rows of teeth, superior to any other marine carnivorous animal except the shark.

The fur varies in beauty according to the different gradations of life. - The young cubs of a few months old, are covered with a long, coarse, white hair, which protects the fine down that lies beneath it.—The natives often pluck off this coarse hair, when the lower fur appears of a beautiful brown colour and velvet appearance. As they encrease in age this long hair falls off, and the fur becomes blackish, but still remains short.— When the animal is full grown, it becomes of a jet black, and encreases in beauty; the fur then thickens, and is thinly sprinkled with white hairs.—When they are past their state of perfection, and verge towards old age, their skin changes into a dark-brown, dingy colour, and, of course, proportionably diminishes in value.

This is the best account we could obtain of this curious and valuable animal; for it would be impossible for us to describe, with r marine ig to the ing cubs with a tects the natives hen the n colour crease in fur befhort .-becomes ty; the prinkled ast their rds old brown, ionably

obtain

; for it

e, with

any

e skirted

ell as on

d coarse

rmidable

any degree of fatisfaction, the different kinds of otter skins brought to us for sale.—The SEPTEMBER great variety of colour, from a chesnut brown to a jet black, which we observed in them, makes it difficult for us to ascertain the precise period of their lives when they have arrived at perfection. At first we really supposed them to be the skins of different animals, or of various species of the same animal: -but we afterwards discovered what we have already stated concerning the advancement of them to beauty; and perhaps other circumstances may combine to hasten or retard the period of their most perfect state.—We are disposed to imagine that they undergo an annual change in their fur, either by shedding the old, or acquiring new; and that their skins are considerably affected by the different seasons of the year.-We obferved that the skins of the otters killed during the winter, were of a more beautiful black, and, in every respect, more perfect than those which were taken in the summer or autumn.

The Chinese, who must be considered as the best judges of these skins, class them under eight or ten denominations, and affix 1788. to each a proportionate value, concerning serviness. which they would never suffer us, in our bargains with them, to intrude an opinion.

—As furriers, they held us, and perhaps with some reason, in very low estimation.

The male otter is, beyond all comparison, more beautiful than the female, and is diftinguished by the superior jetty colour, as well as velvet appearance of his skin; whereas the head, throat and belly of the female, is not only covered with a fur that is white, but which is also of a very coarse texture. The skins in the highest estimation, are those which have the belly and throat plentifully interspersed with a kind of brilliant filver hairs, while the body is covered with a thick black fur, of extreme fineness, and a filky glos.-Indeed in this state, the fur of the sea otter is, taken in all its circumstances, fuperior for cloathing, to that of any other animal in the world.

It is however faid in China, that the skins of this animal taken in the Corean and Japan seas, are superior to those of Russia or the North Western Coast of America.

The abundance of these animals, which frequent every part of the American coast, occasion

difficulty by the natives; who not only owe SEPTEMBER.
the magnificence of their appearance, as well
as a most comfortable protection against the
severity of their winters, to the skin of the
sea-otter, but also find in its sless what they
consider as most delicious food.

It differs from the river otter, or capucca, as called by the people of Nootka, and which is the same as that of Canada: in its form, size, and fur, it is far superior.

The species of birds which frequent the American shore are very confined:—We observed the crow, the magpie, the thrush, the woodpecker, the wren, the king sisher, the common land-lark, the plover, the hawk, and the white-headed eagle. The woodpigeon was also sometimes, but very rarely seen.

The aquatic fowls were far more numerous; and confifted of the common fea-gulls and shags; many kinds of ducks and divers; the sea-parrot, and many others of which we knew not the names.

Vast quantities of fish are to be found, both on the coast and in the sounds or harbours.—Among these are the halibut, her-

ring,

oncerning
i, in our
opinion,
perhaps
nation,
inparifon,
d is difolour, as
; wheree female,
is white,
texture.
ion, are
out plenbrilliant

e fur of stances, y other

ed with

s, and a

hat the ean and uffia or

which coaft, ccasion

1788. ring, sardine, silver-bream, salmon, trout, SEPTEMBER. cod, elephant-sish, shark, dog-sish, cuttle-sish, great variety of rock-sish, &c.—all of which we have seen in the possession of the natives, or have been caught by ourselves. There are, probably, a great abundance of other kinds, which are not to be taken by the hook, the only method of taking sish with which the natives are acquainted, and we had neither trawls or nets.

In the fpring, the herrings as well as the fardines, frequent the coast in vast shoals. The herring is from feven to eight inches long, and, in general, fmaller than those taken in the British seas. The sardine refembles that of Portugal, and is very delicious: they are here taken by the people in prodigious quantities. They first drive the shoals into the small coves, or shallow waters, when a certain number of men in canoes, keep plashing the water, while others fink branches of the pine with stones; the fish are then easily taken out with wooden troughs or wicker baskets. We have sometimes feen fuch numbers of them, that a whole village has not been able to cleanse them before they began to grow putrid.-After

After being cleaned, they are placed on rods, on, trout, sh, cuttleand hung in rows, at a certain distance, SEPTEMBER. cc.--all of over their fires, that they may be smoked; fion of the and when they are fufficiently dried, they ourselves. are carefully packed up in mats, and laid indance of by as a part, and a very confiderable part, of their winter's provision. The season for e taken by aking fish taking these fish is in the months of July inted, and and August. Certain people, at this time, are stationed on particular eminencies, to vell as the look for the arrival of the shoals, which can aft shoals. be very readily distinguished by the particught inches lar motion of the sea. The natives then embark in their canoes to proceed in their han those

mon.

ardine re-

s very dehe people

first drive

r shallow

f men in

ile others

nes; the

n wooden

ve fome-

n, that a o cleanfe

butrid.—

After

In the months of July, August, and September, salmon are taken, though not in so great abundance as the other sish, but are of a very delicate slavour. They are split, dried, and packed up, as has already been described, and are considered as a great delicacy. The salmon of the district of Nootka are very different from those sound to the Northward, which are of an inferior kind,

fishery. The fardine is preferred by them to every other kind of fish, except the fal-

and

1788. and of the same species with those taken SEPTEMBER at Kamtschatka.

During our flay in King George's Sound, we saw very sew sharks or halibut; but the cod taken by the natives were of the best quality:—they are also prepared, like the rest, for the purpose of winter stores.

We saw the red snapper here, but it was very uncommon; and we now and then obferved the large cuttle-fish, which the natives eat with great relish in its raw state.

The muscles are of a very large size, and filled with a small, seedy pearl, about the size of a pin's head, very ill-shaped, and by no means transparent. We saw also seaears, cockles, limpets, star-sish, and many other marine productions in great abundance. The small sea-crabs have a very delicate slavour, and are in great plenty.

The reptiles of this country are confined, at least as far as our knowledge extends, to a small brown snake, about eighteen inches in length, which fled on hearing the least noise. In our frequent visits to the woods we saw no other; so that they may be traversed without the least fear of meeting with those dangers from poisonous animals

of

e's Sound, ; but the f the best l, like the

ofe taken

out it was
I then obth the naw state.

fize, and about the d, and by also seaand many bundance.

confined, tends, to en inches the leaft the woods may be meeting s animals of the reptile kind, which infest the Eastern 1788. side of America. There are however, great September. quantities of musquitoes, which prove a severe inconvenience to the natives. We saw butterslies of various kinds, and some of uncommon size and beauty. The bee, common size and various species of moths, were in great numbers, and composed all that we recollect to have seen of the insect tribe on the North West Coast of America.

Of the minerals of this country, we can only judge from the different kinds of ore which we saw in the possession of the natives; and from those specimens, we are disposed to consider them of the most valuable kind.

The pure malleable lumps of copper ore feen in the possession of the natives, convince us that there are mines of this metal in the vicinity of this part of the Western coast. We once saw a piece of it, which appeared to weigh about a pound, through which an hole had been perforated sufficiently large for an handle to pass, in order to make a kind of hammer. On enquiring of the man in whose possession it was, from whence he procured it, he made us under-Vol. II.

1789. Stand that he had received it in barter from SERTEMBER. Some of the native people who lived more to the Northward.— We had also occasionally seen necklaces and a fort of bracelets worn on the wrist, which were of the purest ore, and to all appearance had never been in the possession of an European.

The natives make a kind of coarse red ochre, for the purpose of painting themselves, but more particularly their faces, which very probably contains metalline particles; we also observed that they employed a black pigment, which they use to paint their bodies. Over the latter they strew a glittering fand, which was very much esteemed by them; and from its appearance, our failors, at first, took it for gold. It was collected from a bed of rock of a whitish colour, at the bottom of a rivulet; it ran in veins, possessed a shining quality, and was of a gold colour. On breaking a piece of the rock, these shining particles vanished, and what remained, was black and flaky; which, however, on being reduced to powder, refumed the brilliant appearance we have mentioned, and formed the proudest ornament of the Nootkan inhabitants. Sir Franirter from

ived more

also occa-

of brace-

ere of the

had never

coarse red

hemfelves,

es, which

particles;

red a black

aint their

v a glitter-

efteemed

ance, our

It was col-

vhitish co-

it ran in

, and was

a piece of

ished, and

y; which,

wder, rewe have dest orna-Sir Fran-

cis

ean.

cis Drake speaks of this shining sand in his 1788. account of New Albion. But we are not September. sufficiently skilled in mineralogy, to justify our offering any observations concerning it.

We also saw several octangular pieces of rock chrystal, perfectly transparent, and worn by the natives as ornaments about their neck.

—They generally had about them a small piece of Muscovy glass, which they held in high estimation.

The imperfect knowledge we have yet obtained of this country, must render all conjecture vain as to its mineral possessions.—The Spaniards, however, who have the keenest scent of any people for those riches which are contained in the bowels of the earth, in the month of August, 1789, opened a mine in an island, called Hog Island, which is situated in the harbour of Friendly Cove, in King George's Sound. Their miners were kept constantly at work, and no one but themselves suffered to approach the island, except the soldiers ordered to guard it.

C 2

CHAP.

1788. September.

CHAP. XXIII.

The Persons of the Inhabitants described.—The Manner in which they treat their Infant Children.—Their Aversion to Beards.—Dresses, Male and Female.—Various Kinds of them.—Their Masks, and the Uses of them.—Disposition and Temper of the Natives.—An horrid Custom of killing a Slave every Month, for the Purpose of eating him.—The Ceremonies used on this Occasion.—The Circumstance which led to the Discovery of this cruel Practice, &c.

THE people of the Nootkan nation are, in general, robust and well proportioned;—their faces are large and full, their cheeks high and prominent, with small black eyes;—their noses are broad and flat; their lips thick; and they have, generally, very fine teeth, and of the most brilliant whiteness.

The manner in which the children of Nootka are treated when young, is not more extraordinary from its strange, and, as it should

should appear, total inutility, as from its agreement with the customs of the Chinese September. and Tartars, to whom this practice gives these people a considerable resemblance. The head of the infant is bound by the mother with a kind of fillet of several folds, as low down as the eyes, in order to give it a certain form, which, at this tender age, it is capable of receiving. It might be supposed that such a tight drawn ligature must cause considerable pain to the child; but we never obferved that any of the infants in fuch a state of preparation for fugar-loaf heads, suffered any visible pain or inconvenience.

Though the custom of compressing the head in this manner, gives them an unpleasant appearance, by drawing up the eyebrows, and fometimes producing the difagreeable effect of fquinting, as well as of flattening the nofe and distending the noftrils, they are by no means an ill-looking race of people. They have also the custom, which is known to prevail in fo many Indian nations, of plucking out the beard by the roots, on its first appearance; and, as it continues to fprout, to keep it down by the same practice. It is one of the domestic em-

C 3. ployments

bed.—The fant Chil--Dreffes, s of them. m.—Difives.—An ry Month, e Ceremocumstance this cruel

ation are, l proporull, their hall black at; their lly, very nt white-

ldren of not more nd, as it should

1788.

ployments affigned to their wives to watch SEPTEMBER. this appearance of manhood, and to eradicate the hairs as they come forth; which they do in a very dexterous manner with their fingers, and without giving the least pain in the operation.—Some of them, however, though we saw but very few of this disposition, when they advance in years, and become infirm, fuffer their beards to grow without interruption. - But, notwithstanding they have so great an aversion to the hair of their chin, that of the head is an object of their attentive vanity.-It is strong, black and gloffy, grows to a confiderable length, and is either tied in a kind of knot on the top of their heads, or fuffered to hang down their backs in flowing negligence.

In their exterior form they have not the fymmetry or elegance which is found in many other Indian nations.—Their limbs. though flout and athletic, are crooked and ill-shaped; their skin, when cleansed of filth and ochre, is white, and we have feen fome of the women, when in a state of cleanliness,—which, however, was by no means a common fight, and obtained with difficulty,—who not only possessed the fair

to watch eradicate hich they ith their ft pain in however, is disposid become without ling they r of their of their lack and gth, and the top ng down

e not the found in ir limbs, oked and canfed of have feen ftate of is by no led with the fair com-

complexion of Europe, but features that would have attracted notice for their deli- SEPTEMBER. cacy and beauty, in those parts of the world where the qualities of the human form are best understood. But these examples of beauty are by no means numerous among the women of Nootka, who are calculated rather to disgust than to charm an European beholder. Their hair, like that of the men, is black; their eyes are of the fame colour; and, in their exterior appearance, they are not to be immediately distinguished from the men. In their characters they are referved and chaste; and examples of loose and immodest conduct were very rare among them. There were women in Saint George's Sound, whom no offers could tempt to meretricious submissions.

The principal dress of the men is either composed of the skin of the sea-otter, or consists of a kind of slaxen garment, made by the women from the bark of a tree and the silament of a nettle, prepared in a particular manner. The skin of the bear, the racoon, or other animals, are sometimes worn, according to the caprices of sancy, or the temperature of the weather.

Ç4

The

The otter vestment is composed of two septembers large skins sewed on one side, which form a covering from the neck to the ancles; it passes under the left arm, and is tied over the right shoulder by a leathern thong sastened to the skins, leaving both arms entirely free from any kind of restraint. This garment, in its form and folds, is far from being ungraceful; and, when aided by the richness of the fur, wants nothing but cleanliness to make it a vestment of the most pleasing description.

They have also another garment, made from the inner bark of the pine-tree and the filaments of the nettle.—These are steeped for some time in urine; and having been well beaten, they are separated into threads, which is a matter of no great skill. A certain quantity of these threads joined together, form one of the stronger thongs, a number of which are prepared twice the length of the garment, and laid double across a long stick; when they are readily platted into the kinds of mat of which this article of the Nootkan dress is made. The women are very expert at this business, which is one of their principal employments.

This

d of two
ch form a
ancles; it
tied over
rn thong
arms ennt. This
is far from
led by the
but cleanthe most

ent, made ee and the re steeped ing been o threads, . A cerined togethongs, a wice the d double re readily hich this le. The bufinefs, oyments.

This

This garment, from its close contexture, 1788. is warm, and, when new and clean, is rather SEPTEMBEE. of an elegant appearance, especially when its edges are trimmed with a narrow fringe of the sea otter's skin; but the filth of the houses, and the personal nastiness of the people, almost immediately soils, and of course destroys its beauty: the natives call it a cotsack, and wear it in the same manner as their dresses of skin and sur.

The cap which they use as a covering for their head, is of a conic form, made of matting, and of so close a texture as to be capable of holding water. It is ornamented with painted representations of birds and other animals, and fastened by a leathern thong, tied beneath the chin. There is, without doubt, a very great convenience in this part of their dress, but it is by no means calculated to ald to the grace or sierceness of their appearance.

Their faces are generally painted with a fort of red ochre: in visits of ceremony every part of their body is bedaubed with it, which makes them of a reddish hue, and disagreeable appearance; and being mixed with train-oil, with which they previously

anoint

1783.

anoint themselves, is accompanied with a SEPTEMBER, rancid smell. In this fashion of painting themselves they adopt various modes, which, as it appeared to us, they appropriate to certain occasions. When they go on a war expedition, black is a prevalent colour, laid on in streaks, on a white ground; we have fometimes also seen them painted entirely white; and, at other times, of a bright red, over which they strewed a shining sand, which has been already described. But in whatever fashion they thought proper to colour themselves, they appeared to us equally difgusting; it was, if we may use the expression, when they were in deshabille, that they appeared to the greatest advantage.

The ears of the men are univerfally perforated. Some of these have several holes. in which they fix small leathern thongs, strung either with porcupines quills, small pieces of copper, or any other ornament they could procure from us. But buttons, when they could be obtained, supplanted all other articles, and we have fometimes feen their ears drawn down almost to their shoulders by the weight of them. The feptum, or that part of the nose which divides the nostrils.

nostrils, is also so whence pieces of or in various ways, a also round their made of metal, or solour, laid it; we have the ed entirely bright red, ining fand, ed. But in the or of the decorations.

The dress of the continuous mays, a also round their made of metal, or shells, and sometime the solution of the continuous manner than the continu

abille, that vantage.
verfally perveral holes, ern thongs, uills, small ament they tons, when ed all other feen their ir shoulders feptum, or divides the nostrils,

us equally

nostrils, is also sometimes perforated, from 1788. whence pieces of copper, iron or tin, shaped September. in various ways, are suspended.—They wear also round their wrists a kind of bracelet made of metal, or of leather strung with shells, and sometimes of a number of simple thongs of leather. They apply the same kind of ornament to their ancles; but with a greater number of thongs, and a proportionable encrease in the size of the beads or

The dress of the women very materially differs from that of the men; and is calculated, with great modesty, to prevent that personal exposure which accompanies the dress of the other sex. They are never suffered to wear the sea-otter skin, or furs of any kind, as far as we could observe. - Their dresses are made of mats, manufactured by themselves, in the form of a shift, without fleeves, which falls down to the ancle. A kind of mantle, with a hole in the middle, passes over their head, and is contrived to cover their arms without restraining their motion; though it very feldom happens that in any of their employments more than half the arm becomes visible. A cap of the fame

1788. fame kind as that of the men, compleats

SEPTEMBER. their drefs. Their long black hair hangs
down their back; but they are not allowed
to employ any other paint but of a red colour,
which, however, they use in great profusion. We observed very sew of them who
were adorned with the nose or ear decorations.

But these are the dresses of peace;—the people of Nootka have another for war, and is admirably contrived to answer the purpose for which it is put on. It consists of a thick leathern frock or doublet, made from the skin of the elk, cut into a fringe at the fides and neck, and adorned on the other parts with taffels of leather: it reaches from the neck to the heels, and is painted with various devices. This garment is fufficiently strong to refist the arrows or even the spears of their enemies, as by hanging loofe it yields to the force, and checks the progress both of one and the other. It may, therefore, be confidered as a very complete defensive armour. This drefs is accompanied with a mask representing the head of some animal; it is made of wood, with the eyes, teeth, &c. and is a work of confiderable ingenuity.

Of

.1

hair hangs not allowed a red colour, great profuf them who or ear deco-

peace;—the for war, and the purpose ts of a thick de from the at the fides other parts es from the d with vafufficiently n the spears ng loofe it he progress , therefore. e defensive ied with a ne animal: teeth, &c.

ne animal; teeth, &c. ingenuity. Of these masks they have a great variety, 1788. which are applicable to certain circumstances September and occasions. Those, for example, which represent the head of the otter, or any other marine animals, are used only when they go to hunt them.—In their war expeditions, but at no other time, they cover the whole of their dress with large bear-skins. They also adorn their heads with feathers and the down of birds,—a custom which they rigidly observe in their first approach to strangers.

When we first saw them dressed in this manner, their ferocious appearance was rather alarming; but this fingular mode of difguifing themselves, lost its deformity by a familiar intercourse, and being continually in the habit of observing the character of this inoffensive people. When sitting in their houses and conversing with their families, they lost all that air of ferocity which they derived from the dress we have just defcribed.—They were, in general, courteous to us, and affable to each other; and they feemed to entertain fomething like a very correct notion of right and wrong; being confident when acting with rectitude, and diffident when doing any thing under an

opposite

1788. opposite influence: for I do not recollect SEPTEMBER. a fingle instance, where the reproach we made them on any detection, was not attended with the most evident sense of shame. It would not, perhaps, be the best ground to form a judgment of their real character by their immediate conduct to us, as that might take its shape from the fear of our power, or the hope of our favour. But in their demeanour to each other, we frequently faw those attentions, and discovered those friendly dispositions which leave no doubt as to the amiable qualities they possess. On the other hand, their fanguinary appetites and cannibal propensities were but too evident: so that we were divided between our regard and abhorrence of the Nootkan people.

Callicum and Hanapa both declared their aversion to the practice of eating human sless; at the same time they acknowledged it existed among them, and that Maquilla was so much attached to this detestable banquet, as to kill a slave every moon, to gratify his unnatural appetite. — These chiefs, with every look and expression of abhorrence,

gave

recollect

proach we

as not at-

of shame.

est ground

character

is, as that

fear of our

. But in

frequently

ered those

no doubt

offess. On

appetites

it too evi-

l between

e Nootkan

lared their

man flesh;

d it existed

la was fo

banquet,

gratify his

efs, with

phorrence,

gave

gave us the following account of this bloody 1788. ceremony.

The number of Maquilla's flaves were very considerable, not only at Nootka, but in other parts of his territories. And when the fatal day arrived which was to be celebrated by the feast of an human victim, a certain number of these slaves were assembled in the house of the sovereign chief, who selected the object to be eaten by him and his guests, in the following curious manner: - The inferior chiefs who were invited to partake of the approaching banquet, performed the ceremonies which were appointed to precede it:-these consist of singing the war fong, dancing round the fire, and fomenting the flames by throwing oil into them. A bandage is then tied over the eyes of Maquilla, who in this blindfold state is to seize a slave. His activity in the purfuit, with the alarms and exertions of these unhappy wretches in avoiding it, form another part of this inhuman business. But it is feldom a work of delay,-fome one of these slaves is soon caught,—death instantly follows, -the devoted carcafe is immediately cut in pieces, and its reeking portions distributed 48

1788. buted to the guests: when an universal shout serrement of those who have escaped, declares the joy of their deliverance.

We were not by any means disposed to give credit to this extraordinary action, and rather imagined that it was invented to injure Maquilla in our opinion; for when we recollected that the pillow of Callicum was filled with human sculls, we could not but fuspect if the former was a cannibal, that the latter was also of the same description. Our subsequent enquiries, however, confirmed all that Callicum had afferted;—and many of the natives affured us that he was an honourable exception to the general disposition of the Nootkan people to human flesh. The sculls on which he reposed might, indeed, be the remains of his ancestors; or, which is more probable, the trophies of his prowefs, and preferved by him to record his valour: as standards taken from an enemy, in the wars of polished nations, are hung up as enfigns of their glory, in the public places of their metropolitan cities.

A circumstance however took place very foon after we had received the information we have just related, which induced Maquilla

him-

erfal shout es the joy

lisposed to ction, and ited to inr when we licum was ld not but il, that the tion. Our confirmed and many ie was an ral disposiman flesh. might, instors; or, rophies of to record rn an enetions, are ry, in the

n cities.
place very
formation
l Maquilla
him-

himself to confirm the truth of this cruel 1788. history, and to name even the very time when Settlemark. the last scene of his tragic gluttony was acted by him.

It so happened that the chief, in ascending the fide of the ship, by some untoward accident received an hurt in his leg. Orders were immediately given to the furgeon to do what was necessary on the occasion; and when he was about to apply a plaister to the wound, Maquilla absolutely refused to suffer the application, but fucked himself the blood which flowed freely from it: and when we expressed our astonishment and disgust at his conduct, he replied, by licking his lips, patting his belly, and exclaiming cloofb, cloofb; or good, good. Nor did he now hefitate to confess that he eat human flesh, and to express the delight he took in banqueting on his fellow creatures. Nay, he not only avowed the practice of which he had been accused, but informed us, as we stood shuddering at the story, that, a very short time before, the ceremony of killing and earing a flave had taken place even in Friendly Cove. We terrified him however into a VOL. II. pro1788. promise, that no such barbarity should be SEFTEMBER. again practised by himself, or any others in his territories; and gave him to understand, with the most determined tone and look we could assume, that he himself should not long survive another repetition of it.

CHAP.

la fu T

fi lo no

1788. September.

CHAP. XXIV.

Employments of the Men of Nootka.—They confift, in general, of hunting different Marine and Land Animals.—Killing the Whale, &c. described.—Method of hunting the Sea-Otter, the Seal, &c.—Their more domestic Occupations.—Making Implements for Fishing and War.—Their Canoes:—A Description of them.—A particular Manner of Fishing.—Employments of the Women.—Manner of collecting and preserving the Roes of Fish.—The Disposition of the People to War.—The Custom of exchanging their Women.—Their Religion, &c. &c.

THE occupations of the men on this coast were such as arose from their particular situation. Fishing, and hunting the land or larger marine animals, either for food or surs, form their principal employments.—
The common business of fishing for ordinary sustenance is carried on by slaves, or the lower class of people:—While the more noble occupation of killing the whale and D2 hunting

CHAP.

should be

others in nderstand,

nd look we hould not

it.

hunting the fea-otter, is followed by none SEPTEMBER. but the chiefs and warriors.

> Their dexterity in killing the whale is not easily described, and the facility with which they convey fo huge a creature to their habitations is no less remarkable. When it is determined to engage in whale-hunting, which the most stormy weather does not prevent, the chief prepares himself, with no common ceremony, for this noble diversion. -He is cloathed on the occasion in the seaotter's skin: his body is befmeared with oil. and daubed with red ochre; and he is accompanied by the most brave, active, and vigorous people in his fervice.

The canoes employed on this occasion are of a fize between their war canoes and those they use on ordinary occasions; they are admirably well adapted to the purpose, and are capable of holding, conveniently, eighteen or twenty men.

The harpoons which they use to strike the whale or any other fea-animal, except the otter, are contrived with no common skill. The shaft is from eighteen to twentyeight feet in length; at the end whereof is fixed a large piece of bone, cut in notches,

which

b

C

h

by none

whale is illity with reature to ole. When shunting, does not f, with no diversion. in the sead with oil, he is acceptive, and

ccafion are and thofe ney are adfe, and are eighteen

e to strike al, except common to twentywhereof is a notches, which which being spliced to the shaft, serves as a 1738. secure hold for the harpoon, which is fastened SEPTEMBER. to it with thongs.—The harpoon is of an oval form, and rendered extremely sharp at the sides as well as the point;—it is made out of a large muscle-shell, and is fixed into another piece of bone, about three inches long, and to which a line is sastened, made of the sinews of certain beasts, of several fathoms in length; this is again attached to the shaft sloats on the water by means of seal-skins silled with wind, or the ventilated bladders of sish, which are securely attached to it.

The chief himself is the principal harpooner, and is the first that strikes the whale.

—He is attended by several canoes of the same size as his own, filled with people armed with harpoons, to be employed as occasion may require. When the huge sish feels the smart of the first weapon, he instantly dives, and carries the shaft with all its bladders along with him. The boats immediately follow his wake, and as he rises, continue to six their weapons in him, till he sinds it impossible for him to sink, from

 D_3

the

1788. the number of floating buoys which are now attached to his body. The whale then drowns, and is towed on shore with great noise and rejoicings. It is then immediately cut up, when part is dedicated to the feast

cut up, when part is dedicated to the feast which concludes the day, and the remainder divided among those who have shared in the

dangers and glory of it.

The taking of the sea-otter is attended with far greater hazard as well as trouble. For this purpose two very small canoes are prepared, in each of which are two expert The instruments they employ on hunters. this occasion are bows and arrows, and a fmall harpoon. The latter differs, in some degree, from that which they use in hunting the whale; the shaft is much the same, and is pointed with bone; but the harpoon itself is of a greater length, and so notched and barbed, that when it has once entered the flesh, it is almost impossible to extricate This is attached to the shaft by several fathoms of line of sufficient strength to drag the otter to the boat. The arrows are small. and pointed with bone, formed into a fingle barb. Thus equipped; the hunters proceed among the rocks in fearch of their prey.-

Some-

hare now hale then with great mediately the feast remainder ared in the

s attended s trouble. canoes are wo expert employ on ws, and a s, in fome e in huntthe fame, ne harpoon so notched ce entered o extricate by feveral th to drag are fmall, to a fingle rs proceed

ir prey.— Some-

Sometimes they furprise him sleeping on his back, on the furface of the water; and, SEPTEMBER. if they can get near the animal without awakening him, which requires infinite precaution, he is easily harpooned and dragged to the boat, when a fierce battle very often ensues between the otter and the hunters, who are frequently wounded by the claws and teeth of the animal. The more common mode, however, of taking him is by pursuit, which is fometimes continued for feveral hours.—As he cannot remain under water but for a very short time, the skill in this chace confifts in directing the canoes in the same line that the otter takes when under the water, at which time he swims with a degree of celerity that greatly exceeds that of his purfuers. They therefore feparate, in order to have the better chance of wounding him with their arrows at the moment he rifes; though it often happens that this wary and cunning animal escapes from the danger which furrounds him.

It has been observed, in the account already given of the otter, that when they are overtaken with their young ones, the parental affection superfedes all sense of dan-

D 4

ger

ger; and both the male and female defend SEPTEMBER. their offspring with the most furious courage, tearing out the arrows and harpoons fixed in them with their teeth, and oftentimes even attacking the canoes. On these occafions, however, they and their litter never fail of yielding to the power of the hunters. The difficulty of taking the otter might indeed occasion some degree of surprise at the number of the skins which the natives appear to have in use, and for the purposes of trade. But the circumstance may be easily accounted for, by the constant exercise of this advantageous occupation: scarce a day passes, but numbers are eagerly employed in the pursuit of it.

The feal is also an animal very difficult to take, on account of its being able to remain under water. Artifices are therefore made use of to decoy him within reach of the boats; and this is done in general by the means of masks of wood made in so exact a resemblance of nature, that the animal takes it for one of his own species, and falls a prey to the deception. On such occasions, some of the natives put on these masks, and hiding their bodies with branches

le defend scourage, sons fixed oftentimes nese occatter never thunters. might incrise at the atives apurposes of y be easily exercise of

difficult to to remain fore made ch of the eral by the in fo exact he animal ecies, and n fuch occon these h branches

of

arce a day

employed

of trees as they lie among the rocks, the 1788. feals are tempted to approach so near the September. spot, as to put it in the power of the natives to pierce them with their arrows. Similar artifices are employed against the sea-cow, &c. The otters, as well as some of the land animals, are, we believe, occasionally taken in the same manner.

The very preparation for the butiness of hunting and fishing, requires no small portion of domestic employment. Their harpoons, lines, fish-hooks, bows and acrows, and other implements necessary in the different pursuits of peace and war, must make a very great demand upon their time. Besides, they contrived to forge the metals they received from us into various ornaments, after their fashion, for their favourite wives or mistresses. In these domestic operations the boys were always made to give their assistance, and learn to form the materials with which they were hereafter to gain their sustenance and their glory.

The ingenuity of these people in all the different arts that is necessary to their support and their pleasure, is matter of just admiration to the mose cultivated parts of the

the globe. Nature, that fond and bounteous SEPTEMBER. parent to her children of every kind, has left none of them without those means which are capable of producing the relative But the most laborious, happiness of all. as well as most curious employment in which we faw the natives of Nootka engaged, (for we had no opportunity of feeing them construct one of their enormous houses,) was the making their canoes; which was a work of no common skill and ability. These boats are, many of them, capable of containing from fifteen to thirty men, with ease and convenience; and at the fame time are elegantly moulded and highly finished; and this curious work is accomplished with utenfils of stone, made by themselves.

They even manufactured tools from the iron which they obtained from us; and it was very feldom that we could perfuade them to make use of any of our utensils in preference to their own, except the saw, whose obvious power in diminishing their labour, led them to adopt it without hesitation. In particular, they contrived to forge from the iron they procured of us, a kind of tool, which answered the purpose of hol-

lowing

bounteous

kind, has

se means

ne relative

laborious, t in which

aged, (for

them con-

ifes,) was

vas a work These boats

containing

n ease and

ne are ele-

shed; and

with uten-

from the us; and it

perfuade

utenfils in

the faw,

hing their

out hesita-

d to forge

s, a kind

ofe of hollowing lowing out large trees much better than 1788. any utenfil we could give them. This busi-September. ness they accomplished by main strength, with a flat stone by way of anvil, and a round one which served the purpose of an hammer; and with these instruments they shaped the iron from the fire into a tool bearing some resemblance to a cooper's adze, which they sastened to an handle of wood with cords made of sinews; and being sharpened at the end, was extremely well adapted to the uses for which it was intended.

Their large war canoes were generally finished on the spot where the trees grew of which they are made, and then dragged to the water-side. We have seen some of them which were sifty-three seet in length, and eight feet in breadth. The middle part of these boats is the broadest, and gradually narrows to a point at each end; but their head or prow is generally much higher than the stern.

As their bottoms are rounded, and their fides flam out, they have confequently fufficient bearings, and fwim firmly in the water. They have no feats, but feveral pieces

1738. of wood, about three inches in diameter, are SEPTEMBER. fixed across them, to keep the sides firm, and preserve them from being warped. rowers generally fit on their hams, but fometimes they make use of a kind of small stool, which is a great relief to them. In the act of embarking they are extremely cautious, each man regularly taking the station to which he has been accustomed. Some of these canoes are polished and painted, or curiously studded with human teeth, particularly on the stern and the prow. The fides were fometimes adorned with the figure of a dragon with a long tail, of much the fame form as we see on the porcelain of China, and in the fanciful paintings of our own country. We were much struck with this circumstance, and took some pains to get at the history of it; but it was among many other of our enquiries to which we

After we had been some time in King George's Sound, the natives began to make use of sails made of mats, in imitation of ours. We had, indeed, rigged one of Hanna's large canoes for him, with a pendant, &c. &c. of which he was proud beyond measure;

could not obtain any fatisfactory answer.

neter, are

firm, and

ed. The

but fome-

nall stool,

In the act

cautious,

station to

Some of

inted, or

th, parti-

ow. The

the figure

much the

rcelain of

ngs of our

ruck with

pains to

as among

which we

e in King

n to make

itation of

e of Han-

pendant,

d beyond

measure;

inswer.

measure; and he never approached the ship 1788. but he hoisted his pendant, to the very great SEPTEMBER. diversion of our seamen.

The paddles are nicely shaped, and well polished with fish-skin: they are about five feet six inches in length; and the blade, which is about two feet long, is pointed like a leaf, and the point itself is lengthened several inches, and is about one broad. At the end of the handle there is a transverse piece of wood like the top of a crutch. These paddles the natives use in a most dextrous manner, and urge on the canoes with inconceivable swiftness.

In no one circumstance of their different occupations do the natives of Nootka discover more dexterity than in that of fishing. They however always preferred their own hooks, which were made from shells, or the bone of fish, to ours; nor indeed would they ever make use of the latter; but our lines they considered as very superior to those of their own manufacture. These are made from the sinews of the whale, which furnishes them with the materials of all their different cordage,—or from sea-weed, which grows on the coast in great abundance. This

1788. is split, boiled, and dried, when it forms a SEPTEMBER. very tough and strong line.

> But, besides the common practice of angling, they have a very particular method of taking herrings, fardines, &c. This is managed with a stick or pole about eighteen feet long, with a blade of twelve or fourteen inches broad, and fix feet long, on both fides of which are fixed a number of sharp pieces or points of bone, about three inches in length. When the shoal of fish appears, they strike this instrument into the water, and seldom fail of bringing up three or four fish at every stroke.—We have often seen a fmall canoe nearly filled with herrings, &c. in a very short time, by this easy method of fishing.

But, although these people are so dextrous in their various employments, and so active when in a state of exertion, they are naturally of an indolent and lazy disposition; and would, in general, prefer to idle away their time in the filth of their habitations. than go forth to the honourable and diftinguishing, as well as necessary duties of killing the whale and hunting the otter. We have oftentimes feen the bufy Callicum obliged

t forms a

This is teighteen on both r of sharp ee inches appears, the water, ee or four often seen herrings,

dextrousl fo active
are natusposition;
idle away
bitations,
and disduties of
the otter.
Callicum
obliged

eafy me-

obliged to exert his compulsory power to 1788. call them from their domestic indulgence, September. to throw the harpoon, or let fly the arrow.

The women have also their appointed occupations. It is their department to clean the fea-otter skins, and stretch them on frames, which they perform with habitual ingenuity. Every branch of culinary science, as well as of the household economy, is likewife committed to them; and it is among their duties to keep watch during the night, in order to alarm the men in case of any fudden incursion of an enemy.-They not only drefs the provisions for the day, but prepare the stores for winter suftenance.—The garments which have been already described as made from the bark of trees, are of female manufacture. They also collect the wild fruits and esculent plants that are found in the woods, or take the shell-fish, which are in great plenty among . the rocks, or on the fea-fide. When the canoes return from their little voyages, they are employed in unlading them of their cargoes, hauling them on the beach, and covering them with branches of the pine, as a protection from the weather. On all these

1788. occasions, however, the female slaves take SEFTEMBEE. a proportionable share of the labour. They have also their conjugal and maternal duties; nor shall we be so unjust as not to mention that the women of Nootka are tender mothers and affectionate wives: indeed we have beheld instances of sondness for their children, and regard for their husbands, which mark the influence of those sensibilities that form the chief honour of the female character among the most polished

nations of the globe.

The sea is the great market to which these people resort, and where, as has already been made to appear, a vast plenty of sish of various kinds is purchased by their labour. According to the best information we could obtain, the ice, on this part of the coast, seldom or never precludes them from having access to the sea: though the very precautions they use in laying up stores for winter, and the history which Mr. Maccay gives of the distress they suffered while he was amongst them, is an evident proof that they sometimes undergo very great hardships from want of provisions during the cold months. Whatever food is capable of

being

to

aves take ir. They hal duties; mention ender moindeed we s for their husbands, ofe sensibiur of the st polished

which thefe as already nty of fish y their lamation we art of the them from h the very stores for Ir. Maccay d while he proof that reat hardluring the capable of being

being preserved, they do not fail to prepare 1788. for the colder seasons of the year. Even SEPTEMBER. the spawn of fish is considered as a winter store, and collected in the following manner. In the beginning of the fummer, they fpread at the head of the founds and bays a great quantity of the branches of trees, on which the spawn of the fish naturally incrusts itself; when, at a proper period, it is stripped off and put carefully into fish bladders. This kind of cavear the natives confider as a delicacy both in its dry and raw state. The roe of the salmon is also stored up in the same manner; but they collect it from the fish itself, which is seen in autumn almost bursting with this favourite article of winter luxury. They eat it as well as all their dried fish with oil, and without any other preparation. As it has been found necessary to mention in other parts of this volume, the different animals these people take for food,—for indeed they eat every thing, more or less, which they take, -we shall not add what might be esteemed an unnecessary repetition.

A state of savage life is universally found to be a state of warfare; and the Nootka Vol. II. E nations

1788. nations are not only in frequent hostilities SEPTEMBER. with the more distant tribes, but even among themselves; particularly Wicananish and Tatootche. Stratagem and surprise form the offensive points of their military art; its defensive operations, if we may use the expression, are vigilance and precaution. Their villages, &c. therefore, are generally built in situations not easily to be attacked without danger. But they do not trust to any security of fituation; for in peace, as well as in war, a continual watch is kept during the night by women, who, fitting round their fires, keep each other awake, by relating the battles of their nation, or recounting the prowefs and gallant deeds of their husbands and their children. One man alone performs the part of centinel on the outside of the house, where he is placed in such a manner as to hear the least noise that may be made in the woods, or on the water. Indeed, this continual vigilance is a most

> effential part of their government; as among these savage people an opportunity of gaining advantage is oftentimes the signal for war; and, therefore, they can never be said to be in a state of peace: they must live in

> > constant

ostilities n among nish and form the art; its e the exn. Their ally built d without any fecuwell as in uring the und their elating the inting the husbands alone peroutside of in fuch a that may e water. is a most as among ty of gainfignal for

ver be faid

ust live in

constant

constant expectation of an enemy, and never 1788. relax from that continual preparation against September. those hostilities and incursions which doom captives to slavery or to death.

The chiefs of this country have a custom which, as it appears principally to be derived from the wars of the different states with each other, may be mentioned with propriety in this place. This custom consists in yielding up their wives to, or interchanging them with, each other. A beautiful woman will fometimes occasion a war in the defarts of Nootka, as it formerly did in the fields of Troy: a woman is fometimes found necessary to sooth a conqueror, or to purchase a favourable article in a treaty. Indeed, the privileges which the chiefs possess of having as many wives as they please, may, perhaps, have arisen from an experience of the political purposes to which female charms may be applied in peace or in war.

We could not, however, but observe, that in the whole district of Nootka, the women did not appear to bear an equal proportion to the men. To the Northward, on the contrary, the number of females greatly pre-

E 2 pon

1788. ponderates; a circumstance which will en-SEPTEMBER. gage some degree of curiosity, as it is hereafter described in one of those chapters which contain the voyage of the Iphigenia from Samboingan to Nootka Sound.

The marriage ceremonies of these people consist of nothing more than a feast given by the friends of the parties. With what rites or forms they confign the dead to their last abode, we had no opportunity of obferving. We remember to have feen small oblong boxes, which contained the dead bodies of children hanging on the branches of trees; and which, as we understood, were, after a certain time, taken down and buried; but we rather think this custom was peculiar to children, as we never faw the remains of any person of full growth in fuch a fituation.

Of the religion of these people we have no very correct idea; but shall relate what we know of those principles which connect them with the Deity, and their present life with one that is to come. In most of their houses they have, as has already been observed, certain huge idols or images, to whom we never faw them pay any mark of common

respect,

m

th

chapters
phigenia
d.
fe people
aft given
ith what
d to their
ty of obeen fmall
dead bobranches
iderftood,
down and
is cuftom
hever faw

will en-

is here-

we have late what a connect resent life it of their been obtowhom common respect,

l growth

respect, much less of worship or adoration. 1788. These mishapen figures occupied, as it ap-September. peared, somewhat of a distinguished and appropriate place, wherever we faw them; but they feemed to have no exclusive privilege. whatever, and shared the common filth of those who lived beneath the same roof with them. Indeed, we had for some time, no reason for supposing that they had an idea of a Deity, till we explained to them the cause of our suspension from labour on Sunday; and we should have quitted America in a total ignorance, as to any principle of their faith, if the fon of Hanapa, a boy of very uncommon fagacity for a native of Nootka, had not unfolded to us the following very concife history of their religion; which, however, is fufficient to prove that they enjoy the common and confolatory belief of the intellectual world in a future and better state of existence.

This discovery arose from our enquiries on a subject of a very different nature.—On expressing our wish to be informed by what means they became acquainted with copper, and why it was such a peculiar object of their admiration,—this intelligent young

E 3 man

1788.

man told us all he knew, and as we believe all that is known by his nation on the subject. Where words were wanting, or not intelligible, which frequently happened in the course of his narration, he supplied the deficiency by those expressive actions which nature or necessity seems to have communicated to people whose language is confined; and the young Nootkan discovered so much skill in conveying his ideas by signs and symbols, as to render his discourse perfectly intelligible whenever he found it necessary to have recourse to them. He related his story in the following manner:—

He first placed a certain number of sticks on the ground, at small distances from each other, to which he gave separate names. Thus he called the first his father and the next his grandsather: he then took what remained, and threw them all into consusion together; as much as to say that they were the general heap of his ancestors, whom he could not individually reckon. He then, pointing to this bundle, said that when they lived, an old man entered the Sound in a copper canoe, with copper paddles, and every thing else in his possession of the same metal:

-that

—that he paddled along the shore, on which 1788. all the people were assembled, to contemplate stremments fo strange a sight; and that, having thrown one of his copper paddles on shore, he himself landed. The extraordinary stranger then told the natives that he came from the sky,—to which the boy pointed with his hand,—that their country would one day be destroyed, when they would all be killed, and rise again to live in the place from whence he came. Our young interpreter explained this circumstance of his narrative by lying down as if he were dead; and then, rising up suddenly, he imitated the action of soaring through the air.

He continued to inform us that the people killed the old man, and took his canoe; and that from this event they derived their fondness for copper. He also gave us to understand that the images in their houses were intended to represent the form, and perpetuate the mission of the old man who came from the sky.

Such was the imperfect tradition which we received of what may be called the sacred history of this country, and on which the inhabitants rested the common hope of

E 4 the

from each ate names. er and the took what confusion they were whom he He then, when they ound in a , and every

re believe

the fub-

g, or not

pplied the

ons which

communi-

confined;

d fo much

s and fym-

erfectly inecessary to

d his story

-that

me metal:

1788. the human mind in every state and form of SEPTEMBER our nature,—that there will be an existence hereafter, beyond the reach of sublunary forrow.

Thus have we given such an account of this people, country, and the customs of it, as occurred to our observation. We had not time, even if we had possessed the ability, to have pursued the track of the philosopher and the naturalist. We had other objects before us; and all the knowledge we have obtained was, as it were, accidentally acquired in the pursuit of them. Of the country we had no reason to complain, and we left Nootka Sound with no small share of esteem for the inhabitants of it,

CHAP.

1788. September.

CHAP. XXV.

The FELICE proceeds on her Voyage.—Obliged to lighten the Ship .- Arrive off Owhyhee, one of the Sandwich Islands .- Heave to in Toeyah yah Bay.-Receive great Quantities of Provisions. - The present State of that Island. -Present in the Name of Tianna to the Chief of it.—The FELICE leaves Owhyhee.—Improvement in falting Provisions .- Pass the Islands of Mowee, Ranai, Morotoi and Woaboo .- Arrive off Atooi; the political State of that Island. - Proceed to Oneeheow. -Large Quantity of Yams procured .- Proceed on the Voyage. - Make the Island of Botol Tobago Xima. - Round the Rocks of Ville Rete. -Make the Coast of China. - Anchor in the Roads of Macao,

WE now return to the progress of our voyage.—During the night after we left King George's Sound, it blew with great violence, accompanied by a very heavy, mountainous sea,—the ship labouring in an unusual manner; when at sour in the morning

CHAP.

d form of

existence

fublunary

ccount of

oms of it,

e had not

ability, to

hilosopher

er objects

e we have

ntally ac-

the coun-

, and we

I share of

1788. ing of the 25th, we were alarmed with an September account that there was four feet water in Thursday 25 the hold; and by eight o'clock the water

had not only gained on us, but was got above the ground-tier of casks, which made me at first apprehend that the ship, from her excessive tumbling and rolling, had fprung a dangerous leak. The pumps had been kept constantly at work, but after fome time, they became fo choaked with the small ballast, as to be no longer in a condition to deliver their water. While the carpenters were repairing them, the crew were employed in baling the water from all the hatch-ways. We continued, however, to pursue our course under close-reefed topfails and fore-fail, to the Southward, with the wind from the North West, which now blew a violent gale, and the ship moved heavily and flowly through the fea, from the great quantity of water in her hull.

Our alarms were very much encreased, when we found that at ten o'clock the water continued to baffle all our endeavours. In this situation, orders were given to bring the ship to, which was accordingly done under the close-reesed main top-sail on the

lar-

d with an

t water in

the water

t was got

vhich made

ship, from

lling, had pumps had

, but after oaked with

onger in a While the

, the crew

ter from all

d, however,

-reefed top-

ward, with

which now

hip moved e fea, from

n encreased,

'clock the

endeavours.

en to bring

ingly done

fail on the

lar-

er hull.

larboard tacks. I was confident as to the state and strength of the vessel, and there- Siptember. fore gave orders for all the spars and booms on the lee-side of the deck to be launched overboard without delay, which was no very easy business, from their size and the rolling and tumbling of the ship: however, with the affistance of hatchets and axes, this side of the deck was effectually cleared; when the ship was wore immediately, and put on the other tack; and the same operation was performed on the other fide, which lasted till three o'clock, when the spars were all launched overboard, and we almost instantaneously felt a good effect, by the diminution of the water from baling, as the pumps could not be immediately repaired.

We now discovered the cause of our past danger to have arisen from the great weight of timber lodged on the deck, which, with the heavy rolling sea, had opened her seams, and given passage to so large a quantity of water. After this operation, however, she became light and buoyant, and we pursued our course with renewed spirits and considence.

Thus

Thus we continued, without the interOctober. vention of any occurrence worth relating,
Wednesday15 till the 15th of October, which brought
us into fine and serene weather; when being in the latitude of the East-end of the
Island of Owhyhee, we bore up West, to
strike the island on the parallel. Our longitude, by account, was at this time 205° 65'
East of Greenwich; whereas by observation of the sun and moon, it was 209° 20'.
There being such a material difference, I
preferred the lunar observation.

Thurfday 16

On the 16th, by fresh distances of the sun and moon, and moon and stars, we were in the longitude of 207° 44′ East, and at noon the observed latitude was 20° 11′ North; our distance being about thirty leagues from the island of Owhyhee.

Friday 17

At five o'clock, on the morning of the 17th, to our infinite fatisfaction we discovered land, bearing from East South East, to West North West, at the distance of six leagues: but it was so very hazy, that the island was impersectly discerned: in clear weather, the high land of Owhyhee can be seen at the distance of twenty leagues.

We

We had, indeed, good reason to rejoice 1788. at the sight of this island, as we were greatly october, reduced in the article of provisions. We had given so large a portion of our stores to the Iphigenia, and our passage to the islands not being so quick as we had expected, the idea of that plenty, and those comforts which, as it were, waited our arrival there, silled every heart with joy and gladness.

As we approached the island of Owhyhee, a person who had never visited this part of the globe, would have seen nothing by which he could be led to suppose that it was the seat of luxurious abundance.—The high, mountainous appearance of the land, and the blackness cast over it from the fog and vapour, threw such a gloom on the whole scene, as to afford no expectation of hospitality from the inhabitants, or refreshment from cultivation.

It was too late in the evening to close in with the land; we therefore hove to for the night, at about the distance of four leagues from the shore, and waited with extreme impatience for the morning.

On the 18th, at day-break, we bore up, Saturday 18 and proceeded under a gentle fail to close

in

t, and at 20° 11' ut thirty nee.

ne inter-

relating,

brought

vhen be-

nd of the West, to

ur longi-

205° 65'

obierva-

209° 20'.

erence, I

es of the

, we were

ng of the
we discouth East,
ace of six
, that the
in clear
tee can be
ues.

We

1788. OCTOBER.

in with the land, which we accomplished about nine o'clock; when the late barren and unfriendly prospect was succeeded by a scene that might suit the fablings of poetry and romantic fiction. The haziness of the morning did not obscure the varied landscape before us. The great mountain, or Mouna Kaah, which is situated on the North East part of the island, was cloathed in clouds, which seemed; as it were, to be rolling down its declivity; while its fummit towered above the vapours, and prefented a sublime object of nature:-from its base to the sea was a beautiful amphitheatre of villages and plantations, while the shore was crouded with people, who, from the coolness of the morning, were cloathed in their party-coloured garments. Some of them were feated on the banks to look at the ship, while others were running along the shore towards the little sandy patches where their canoes are drawn up, in order to come off to us. We now hove to in the entrance of Toe-yah-yah Bay, which is fituated on the Western side of the island, and consequently defended from the violence of the trade-winds: nor was it long before a confiderable. complished

late barren

eeded by a sof poetry

ness of the

aried land-

untain, or

the North loathed in

ere, to be le its fum-

, and pre-

:-from its

phitheatre

e the shore

from the

cloathed in

look at the

along the hes where

er to come

e entrance lituated on

and confe-

ce of the

ore a con-

fiderable.

Some of

fiderable number of canoes came off to the 1788. Thip, with hogs, young pigs, taro-root, OCTOBER. plantains, fugar-cane, and a few fowls.

It was my intention to draw the supplies of pork from this island, and then proceed to Oneeheow, to procure a sufficient quantity of yams for the remainder of our voyage. In consequence of this determination, a very brisk trade was carried on with the natives, and before night upwards of four hundred hogs were purchased. The decks were loaded, and the boats filled with them and the vegetables, which also made a part of our present traffic. Indeed, such was the profusion of these articles which were brought to us, that many of the canoes returned without being able to dispose of their cargoes.

Among the multitude which visited us on this occasion, I observed but one person of rank: he came in a double canoe paddled along by twelve men, and accompanied by his wife and two young female children. He brought very large hogs, and a large quantity of cocoa-nuts, which he ordered on board the ship, and immediately followed his present, accompanying it with

the

the most friendly expressions and offers of OCTOBER. further service.—We were not dilatory in making him a fuitable return; and having thus won his confidence, I enquired of him concerning the present state of the island, with a view to the advantage of Tianna. He very readily informed me that old Tereeobeo had been poisoned, and that his fuccessor was Tianna's uncle. He also added, that in consequence of this revolution, a very fierce war had taken place between the inhabitants of Owhyhee and those of the island of Mowee, of which Titeeree was the reigning fovereign.

In answer to his information, I thought proper to inform him that Tianna would shortly return to Atooi in such a ship as mine, and that I had a present from him to the fovereign of Owhyhee, which I defired the chief would take upon himself to deliver, as a mark of Tianna's attachment to his uncle. By fuch well-timed act of regard, I hoped to perform a good office for my friend; and I have fince understood that it produced effects equal to my most sanguine wishes. But in order to give certainty to my commission, I made my request and

de-

delivered the production of the natives, and having ired of him to prevent the chimfelf, or full value.

Tianna.

That old By funfet we of fresh provision.

I thought
nna would
a ship as
om him to
h I desired
self to dechment to
act of reoffice for
rstood that
most fancertainty
equest and

de-

He alfo ad-

revolution.

ce between

nd those of

iteeree was

delivered the present before a great number 1788.
of the natives, which was also publickly ocroses.
tabooed: this arrangement was made in order
to prevent the chief from keeping the present
himself, or substituting another of inserior

By funfet we had purchased a sufficiency of fresh provisions to last us to China; we therefore prepared to make fail, in order to proceed to Atooi and Oneeheow: but the number of the natives, and the women in particular, were fo great, not only covering the decks, where there was any room, but even clinging to the rigging, that we were under the necessity of bribing them with prefents of some kind or other to procure their departure. Some of the women took to their canoes, but the greater part plunged into the sea, and swam to the shore.-The ship was no sooner cleared of its visitors, than it began to blow very fresh, when the top-fails were reefed, and we stood under an easy sail for the island of Mowee.

We now immediately fet to work in killing the hogs, and falting down the meat for feaftore. We followed the mode prescribed by Captain Cook, who would deserve the gravous. II.

1788.

titude of his country, of every maritime people, and of humanity at large, if his difcoveries had been confined even to those improvements he made in the interior government of ships and their crews. According to his directions, we falted down feveral casks of the finest pork in the world, which I am convinced would have kept to any length of time that it was possible for a ship to want it. We however made some small improvement, which confifted in preferving the pork of a middle fize, with the bones in it; but with the larger hogs we did not find an equal degree of fuccess. For this purpose the bone must be in a great measure, but not entirely, separated from the meat, so as to permit the falt to penetrate well to those parts of the flesh which remain attached to the bone. We also found that salt alone. placed in layers, answered better than pickle; and we remarked that not only the heat of the fun was unfavourable to this operation, but that the moon possesses also a putrefying influence.

f

V

n

ti

ra

Light winds prevented our reaching Atcoi
Thursday 23 until the 23d at noon, when we anchored in
Wymoa-bay. As we passed by the other
islands,

islands, canoes continually came off to us 1788. with young pigs and sugar-canes, which october. gave us an opportunity of completing our stock of the latter. It was indeed fortunate that we had laid in our stores of fresh provisions at Owhyhee; as, on passing by Mowee, Ranai, Morotoi, and Woahoo, not one large hog was brought off to us:—In all probability there was not sufficient time for that purpose as the ship was passing.—At Woahoo, indeed, we understood that the hogs, for some reason or other, of which we were not informed, were at that time under the taboo,—a kind of religious interdiction.

We had no fooner cast anchor in Wymoabay than it began to blow so very strong as to prevent any canoes from coming off to the ship.—Indeed I had no other motive for stopping here but to inform Taheo, the sovereign of it, that his brother Tianna would shortly return, and to make him such presents, and take such measures as might be of service to the chief, on his arrival at his native country, which had been for some time in a state of distraction, from the tyranny of its present government.

F 2

During

ning Atcoinchored in the other iflands,

maritime

if his dif-

those im-

or govern-

According

n several

ld, which

t to any

for a ship

ome small

preserving

e bones in

d not find

nis purpofe

asure, but

neat, fo as

ll to those

ttached to

salt alone,

an pickle;

he heat of

operation,

outrefying





IMAGE EVALUATION TEST TARGET (MT-3)



STATE OF THE STATE

Photographic Sciences Corporation

23 WEST MAIN STREET WEBSTER, N.Y. 14580 (716) 872-4503





1788.

During the whole of this day not a cance October. appeared; but in the morning of the 24th, Friday 24 though it continued to blow very fresh, a canoe came off with two men and a girl: they brought a small pig and some cocoanuts; nor was I a little furprized when the two men, on entering the ship, began to embrace my knees, and to cry out Noota, Noota; the name, as I have already obferved, by which I was known in thefe islands, as well as on the American coast. They then burst into tears, and enquired after Tianna.

From these people I learned that Taheo, growing infirm, suffered himself to be entirely governed by Abinui, who has been already mentioned in the memoir of our first voyage, and was the deadly foe of Tianna. Namaate-haw, another brother of Tianna's, and who was esteemed, after him, the bravest warrior of the Sandwich Islands. had fled with his brother's wife and children to a distant part of the island, to escape from the cruel power of Taheo; and that some part of their force was at this time in arms. It was, therefore, a very natural meafure for Taheo to forbid all communication

between

ot a cance the 24th. y fresh, a nd a girl: me cocoazed when nip, began out Noota. ready obin these ican coast. lenquired

at Taheo. to be enhas been oir of our e of Tianr of Tianhim, the h Islands, d children to escape and that s time in ural meaunication between

between his subjects and us, as he believed that we had brought back Tianna again; October. and an inhuman profcription had been published, threatening him with instant death, if he should land on that island. But, notwithstanding the taboo, these faithful people had ventured to come off to us, in order to inform Tianna, whom they supposed to be on board our ship, of his danger.-Besides the artless manner in which these men told their story, other circumstances concurred to convince us of the truth of it. No canoes visited us, and we heard the conchs resounding from the distant hills,a certain prelude of war.

Situated as we were, and without any other communication with the island but that which the zeal of these two men had led them to risque from a principle of affection, we could only, by their means, inform Tianna's wife and brother of the approaching arrival of that chief, who would shortly return in a situation to support them and himself against the unnatural proceedings of their tyrannic brother, and his inhuman minister. This confolatory and encouraging intelligence they undertook to F 3

1788. deliver, with certain presents, to Namaate-October. haw, and the wife of Tianna; and having received such as were provided for themfelves, they took an hasty leave, and paddled

fwiftly to the shore

Till the 25th, at noon, we remained in expectation of receiving fome intelligence from the island; when not seeing a single canoe in motion, we weighed, and proceeded to Oneeheow, where we anchored about fix o'clock in the evening, nearly in the same position which we had occupied in the pre-

ceding year.

On arriving off this island we did not experience the operations of any prohibition against us; on the contrary, we were furrounded by a crowd of natives, among whom were many of our old friends, whom we perfectly recollected, so that the ship was very shortly filled with visitors of all ages and But among feveral who exboth sexes. pressed their joy to see us, and who retained the remembrance of our kindness to them. was that affectionate islander to whom some of our officers had formerly given the wellknown, and I may add, honourable appellation of Friday; and if any of the companions Namaateand having for themand paddled

emained in intelligence ng a fingle d proceeded ed about fix n the fame in the pre-

did not exprohibition e were furnong whom iom we perp was very ll ages and l who exho retained is to them, vhom fome 1 the wellible appelf the companions

panions of my former voyage should peruse this page, they, I am fure, will recollect OCTOBER. with fomewhat of a grateful remembrance, the friendly and faithful fervices of honest Friday. Those services he now repeated; indeed, on the first fight of the ship, he fwam off to make an offer of them, and they proved of the utmost importance to us.

We had at this time neither bread or flour on board, and depended on procuring a quantity of yams sufficient to supply our wants during the remainder of the voyage. But as this was not the feafon for them, and they were too young to be dug up, we should have found it a matter of great difficulty to have obtained a fufficient quantity, if our friend Friday had not undertaken the important negotiation. We therefore provided him with fuch articles as were the most likely to forward our purposes; and, by his influence and perseverance, assisted with the bribes in his possession, he persuaded many of his friends to dig up the largest yams they could find, and bring them to market; fo that we at length obtained feveral tons of these most necessary provisions by the morn-

F 4

1788. ing of the 27th; and at noon we prepared October. to put to fea.

I am really at a loss how to describe the very marked concern, both in words and looks, that the inhabitants of this island exprefied, when they were informed of our approaching departure. Friday, however, remained to the last, and with him I entrusted a letter to Captain Douglas, with the strictest injunction to deliver it into his own hands, whenever he should arrive; which commission he readily undertook, and faithfully performed, as will appear in that part of the Iphigenia's voyage which relates to the Sandwich Islands. The subject of this letter was to inform Captain Douglas of the political state of Atooi, and to recommend fuch arrangements respecting Tianna, as might tend to reinstate him in his rights, or place him where he might be fecure from the menaced injuries of his unnatural brother. Nor was Friday forgotten, whose fidelity and attachment were already known to Captain Douglas, who was an officer on board my ship during our first voyage. I now presented that good fellow with such articles as I well knew would afford him the fatisve prepared

describe the words and is island exl of our apowever, re-I entrusted the ftricteft own hands, hich com-

d faithfully part of the tes to the f this letter of the porecommend

l'ianna, as s rights, or cure from ntural browhose fide-

known to officer on ovage. I with fuch

rd him the

fatis-

fatisfaction he deserved; when, after securing them in his maro, which is a cloth that OCTOBER, these people wear round their middle, he plunged into the sea; and as he swam towards the shore, from time to time turned his head towards us, and waved one hand, while he buffetted the billows with the other.

The wind blew fresh from the East North East, when we weighed anchor, and very foon lost fight of the island of Oneeheow.

We now purfued our voyage; and nothing occurred fufficiently interesting to merit a Novi relation, until the 16th of November, when Sunday 16 by feveral observations of the fun and moon, and the moon and stars, our longitude was 146° 54' East of Greenwich, and the obferved latitude 21° 4' North .- At this time we feldom ran less than fifty leagues a day, with very moderate and pleafant weather.

Our chief occupation, independent of the necessary attention to the course of the ship, was to dry and air the skins; a certain number being every day got up, spread in the fun, and then re-packed in the casks. In performing this business, we had the satisfaction to find that very few of these furs

were damaged; which fortunate circum-NOVEMBER. Stance we attributed to our great care in feeing them packed in dry casks, and keep-

ing them fecure from all damp.

Wednefday19 On the 19th of November, we, for the first time, experienced some alteration in the wind. It blew strong from the West; though it did not remain long in that quarter, but veered all round the compass; when it at length fettled in the Western quarter, and blew fo very hard, that we were obliged to lay to. This gale split our main top-sail,

Thursday 20 and did not subside till the following day, when it veered again to the East, and we

purfued our course.

It now became a matter of very necessary attention to make preparation for those tempestuous seas which we were about to enter. The old fails were accordingly unbent, and a new fuit brought to the yards; for it is well known to those who are acquainted with the navigation of the China feas, that a passage to Canton often depends on the goodness of a top-sail or a course. The change of the Monfoons, indeed, was over; yet even after that dangerous period, very violent gales of wind prevail in these seas; nor does the ate circumeat care in , and keep-

we, for the ration in the ration in the reft; though quarter, but when it at quarter, and re obliged to ain top-fail, lowing day, aff, and we

or those temout to enter. obent, and a for it is well ainted with seas, that a on the goode change of r; yet even tery violent s; nor does the the North East Monsoon, which had now 1788. taken its turn, acquire that steadiness which Precludes all danger, till the month of December.

The wind did not fix steadily in the Eastern quarter till the 21st, which alteration I attributed to our near vicinity to the Ladrone Islands, which are known, at times, to alter the current of the trade-winds.

We continued our course, without any DECEMBER, material occurrence, till the 1st of December; when in the evening of that day, we made the islands of Botol Tobago Xima. The weather was very dark, hazy and unpleasant; nor could we get more than a glimpse, as it were, of these islands, which however proved sufficient for us to ascertain them. By our lunar observations, brought forward, we were six leagues to the East when we made them.

The necessity of making these islands has been mentioned in that part of the voyage which treats of the various routes into the China Seas from the Pacific Ocean. The sight of them which we had obtained was, however, sufficient to justify our running during the night; and as there is no other

but

1788.

but the islet, named Little Botol, to the DECEMBER. Eastward of them, we were fatisfied as to its identity; and accordingly hore up to clear the dangerous rocks of Ville Rete, which we estimated to bear South West by West, thirteen leagues from this island. The clouds were uncommonly black, and the night had every appearance of bringing storm and tempest along with it.

About eight o'clock, our expectations were verified, as it began to blow very violently from the North East, with heavy rain. We however purfued our course, steering South West, which is a point more Southerly than the rocks bore off us. Indeed, I am clearly of opinion that a ship in this situation has no alternative but running; for if she is hove to, the violent and rapid currents might drift her so far to the Southward,—in addition to her natural drift, occasioned by the wind and sea,—that her entrance into the China Seas would become very dangerous; and, of course, her passage to Canton be rendered very uncertain. For though it may be by no means a defirable circumstance to run in a dark and tempestuous night through this narrow channel, yet I do not hesitate

to advise it in the strongest manner, if the 1788. islands of Botol Tobago Ximahave been seen December. at any time during the preceding evening.

The storm continued, with unabating violence, till twelve o'clock; during which time, we pursued our course to the South West, under close reesed top-sails and foresail, and hauled our wind to the West North West, with as much wind as the ship could well bear her courses, having as we supposed entered the China Seas. At one o'clock it blew with such encreasing violence, that we could very ill carry the sail we had aboard; but let the consequences have been what they might, it was indispensably necessary to proceed in this manner, in order to secure our passage to Canton, the wind hanging as it did so far to the Northward

At midnight our latitude, by estimation, was 21° 30' North, which was as near as we could, with any degree of prudence, round the dangerous rock of Ville Rete: and, at one o'clock, when we hauled up, we experienced such an heavy sea, that it became impossible for us to steer an higher course to the Northward than West by North, though the wind was at North North East:

otol, to the

itisfied as to

hore up to

Ville Rete,

h West by

island. The

k, and the

nging storm

ations were

y violently

rain. We

ring South

therly than

am clearly

tuation has

r if she is

ents might

d,—in ad-

ned by the

e into the

dangerous;

Canton be

igh it may

nstance to

t through

ot hesitate

1788. at least we could not take any other course December. which would not have prevented the ship from going through the sea. Besides, as we had reason to sear an opposing current, we were not without apprehensions as to our passage to Canton.

Tuesday 2 On the 2d of December, at day break, there was no appearance of land.—We had, therefore, every reason to believe that we were considerably advanced in the China Sea; but our apprehensions of being driven to the leeward of Canton did not entirely subside

wednessay 3 till the 3d, when the weather moderated, and the wind veered to the North East. At noon, our latitude was 22° 7' North, which evidently proved that we had not experienced any unfavourable current. We now hauled up North West by West, in order to make the coast of China.

Thursday 4 On the 4th, the long expected land of China appeared, and we beheld a sight of the most pleasing novelty to us, which was composed of innumerable sishing-boats dispersed over the sea. We passed by many of them; but they are so well acquainted with European shipping of the largest size, that they did not suffer their attention to be in

any

her course

d the ship

ides, as we

urrent, we

as to our

day break.

-We had,

re that we

China Sea;

iven to the

ely subside

moderated.

East. At

rth, which

xperienced

ow hauled

er to make

d land of

ght of the

thich was

boats dif-

y many of

nted with

fize, that

to be in


any i

any degree interrupted by so small a vessel 1788.

As the China coast is already so well known, I shall not delay the conclusion of my voyage by any observation, but proceed to relate that we purfued our course during the 4th; when, in the evening, the Lema Isles were discovered at about the distance of four leagues. As I was already acquainted with this navigation, we continued our courfe during the night between those isles, which is, beyond all comparison, the best passage; and in the evening of the following day, we happily anchored in the roads of Macao; the town bearing North North West, at the distance of three leagues; when an express was immediately forwarded to Canton, to inform our friends of the fafe arrival of the Felice.

And here I must take leave of the reader, whosekind attention has followed methrough this long and various voyage; and of which, indeed, as the two ships were obliged to separate at Samboingan, I may be said only to have performed a part.—The share which Captain Douglas had in it will be related in the following chapters.

VOYAGE



V O Y A G E

OF THE

IPHIGENIA, CAPT. DOUGLAS,

FROM

Samboingan, to the North-West Coast of America.

CHAP. XXVI.

The Felice departs from Samboingan.—The fubsequent Conduct of the Governor to Captain Douglas.—The IPHIGENIA fails from Samboingan.—Arrives off a small Island, now named Johnstone's Island.—Tawnee, a Sandwich Islander, falls sick and dies.—Pass through the Pelew Islands, &c. &c.

In the narrative of the former voyage it Fabruary. has been related, that on the 12th of Tuesday 12

February the Felice left the Iphigenia at Samboingan, preparing to take on board her fore-mast, and then to proceed on her voyage.

The causes which occasioned the separation.

1788.

tion of the two ships have already been mentioned; and the orders delivered to Captain Douglas on the occasion, are inserted in the Appendix.—The following pages, therefore, contain the voyage of the Iphigenia after she was left by her confort; which, we have reason to think, will be found to contain some important information relative to the geography and commerce of the North West Coast of America.

The Felice was no fooner failed from Samboingan, than the governor of the place assumed a very improper and ungenerous mode of conduct towards the ship that remained. The division of our force had encouraged him, as we suppose, to some unwarrantable proceedings, which shortly ended in a rupture on both sides, to the great injury of the proprietors.

The Iphigenia had received her mast on Tuesday 19 board, and was ready for sea on the 19th. She had also obtained several bags of rice, a quantity of vegetables, and some cattle from the governor.

As we had been informed that the most acceptable present we could make to the governor in return for his civilities and attentions dy been mened to Captain nferted in the pages, therethe Iphigenia fort; which, be found to nation relative e of the North

r failed from or of the place I ungenerous ship that reforce had ento some unshortly ended to great injury

her mast on on the 19th. ags of rice, a ne cattle from

that the most make to the lities and attentions tentions to us, would be a few bars of iron, 1788. I accordingly left fix bars with Captain FERRUARY. Douglas, desiring him to add as many more, to compose the intended compliment, and to draw bills on Canton for the amount of any expences which might have been requisite for the ship and her crew.

Captain Douglas accordingly waited on the governor, and invited him to dine on board the Iphigenia, previous to her departure. The invitation was accepted, and the entertainment passed off, to all appearance, with the most perfect satisfaction to all parties. In the evening the company adjourned, by the governor's invitation, to a ball on shore. But under the guise of politeness and hospitality, the subtle Spaniard was watching to take any advantage in his power; and on discovering that the principal part of the cargo confisted of iron, he turned his thoughts to the acquisition of that valuable metal; valuable indeed it might be called, for it purchases gold at Magindanao.—The King of Spain has prohibited this article from being fold throughout the Philippines by any person whatever, except his own commissioners, who take care to make it a matter

G 2

of

1788. of very costly purchase: the governor was,

Frequency. therefore, determined to seize the present
favourable opportunity of procuring it on
the very advantageous terms he conceived to
be in his power. So that when an officer

Wednesday20 was sent on shore the following day to settle
the account,—which did not, we believe,
amount to more than two hundred and sifty
dollars,—the governor at once threw off
the mask, and not only declared that the
whole of his demand should be paid in iron,
but that he would fix the price, and arrange
the weights according to his own pleasure.

Such was the answer which the officer was going to take back, when he and his boat's crew were arrested by a file of soldiers, and conveyed to a dungeon. The continuing delay of this officer's return, induced Captain Douglas to send another boat on shore to learn the cause of his detention; when the second party shared the sate of the first. At the same time the governor sent off a large proa, with sifty men, to take possession of the ship; and had not Captain Douglas been alarmed for the consequences to his people on shore, as well as to some of them who were placed in a conspicuous part of the

boat,

boat, he would certainly have funk her; which might have been done without much FEBRUARY. difficulty. He, however, thought it best to let this armed force approach without any interruption, and to suffer the Spanish soldiers to come quietly on board and take possession of the ship.

rernor was,

the present

uring it on

onceived to

n an officer

day to fettle

we believe,

ed and fifty

threw off

ed that the

oaid in iron,

and arrange

the officer

he and his

of foldiers,

e continuing

ced Captain

on shore to

: when the

e first. At

off a large

possession of

in Douglas

nces to his

me of them

part of the

boat,

n pleafure.

In consequence of these very extraordinary proceedings, Captain Douglas went on shore himself, to enquire into the cause of them: when the governor informed him that his fole object was to secure the payment of his bill in iron; and that the ship should not be suffered to depart till the iron was landed. It was in vain to represent that he had himself engaged, on their first arrival, to take bills for whatever they might wish to purchase. It was fruitless to urge the cruelty and injustice of invading the cargo of a vessel which had come in an affured confidence to his port. and by which the principal advantages of her voyage might be lost:-He was too determined in his baseness to listen to these suggestions; and Captain Douglas was obliged to return on board, and order feventy-eight bars of iron on shore, which was nearly half his cargo, together with one hundred G 3

and twenty dollars, which he collected in FEBRUARY. the ship. But the business was not yet finished; -for the governor was very peremptory in his affurances that he would be absolutely paid in nothing but iron.— To fuch an exaggerated imposition Captain Douglas refused to submit; and threatened, in the most serious manner, if the governor perfifted in his unwarrantable defigns, that he would throw the ship on his hands. This resolution brought the Spaniard to reason, who confented at length to receive the iron and the dollars, and gave orders to withdraw the foldiers from the ship: he nevertheless contrived to retard their departure till Captain Douglas had fent him fome wine, which he had previously promised him; and it was not before he had received this trifling prefent that he released the people from their confinement.

Such was the conduct of the governor of Samboingan: but, indeed, no other treatment was to be expected; as it is well known by every commercial nation, that the subjects of his Catholic Majesty, dispersed through India, are the resuse of mankind. It was, Friday 22 therefore, the 22d of February before the Iphigenia

collected in as not yet s very pehe would but iron. ion Captain threatened. he governor efigns, that ands. This to reason. ive the iron o withdraw nevertheless re till Capwine, which and it was trifling pre-

governor of other treat-well known the fubjects led through id. It was, before the Iphigenia

e from their

Iphigenia departed. On that day she weighed anchor and put to sea, without expending a grain of powder to do honour to such dishonourable people.

1788. MARCH. Saturday 2

On the 1st of March the Iphigenia had made a very inconsiderable progress on her voyage. She had been retarded by light and variable winds; while the numerous islands which she hourly saw and approached, made the navigation not only difficult but tedious, as she was obliged to proceed with the utmost care and precaution.

On the 2d of March, she fell in with a sunday a very dangerous reef of rocks, which extend East and West nearly ten miles. These rocks bear no place on any of the charts we had in our possession, and are out of the water about the size of a ship's hull. The centre of them lies in the latitude of 4° 10′ North, and longitude, by several lunar observations, of 126° 39′ East of Greenwich. In the position which the ship occupied, there was a strong current setting to the South East.

They continued their course amidst this archipelago of rocky islets till the 6th; Thursday 6 when at noon of that day, the latitude was

G 4 3° 45

3° 45' North, and the longitude 129° 7' East. 1783. The variation of the compass was 2° 15' MARCH. Weft.

As they were proceeding to the Northward and Eastward, on the 9th of March a small island appeared, bearing East half North, at the distance of about ten or twelve leagues. They continued steering up with it till nine at night, when observing a great number of lights on the shore, Captain Douglas imagined that they were kept burning in order to induce the ship to stop. At eleven o'clock, it being confidered as hazardous to run during the night, which was very dark, the ship was hove to, but no foundings could be obtained with fifty fa-Monday 10 thoms of line. At break of day on the 10th. they made fail to close in with the land, when feveral canoes were feen approaching. They therefore again hove to, in order to permit the natives of the island to come on board.—For some time they kept at a certain distance, holding up cocoa-nuts in their hands; but they no fooner faw the hatchets which were exposed to their view in return, than the Iphigenia was favoured with an immediate visit. From the whole of their conduct.

conduct, it very evidently appeared that they had never before beheld fuch an object MARCH. as that which now engrofied all their regard, as it called forth their utmost astonishment; and from the very great indifference with which they promiscuously received every thing that was offered to them, it seemed as if the ship alone was the object of their attention.

It was intended that the Iphigenia should remain off this island for a day, in order to get a supply of water, of which they were informed by the natives there was great abundance. In the afternoon the canoes returned with more cocoa-nuts and taroroot, and the inhabitants seemed to have learned, fince their last visit, the value of iron; as they now would take nothing but Owashee, Owashee, which is their word for that metal. They were entire strangers to fire-arms; for on one of them expressing a wish to have a pistol, Captain Douglas discharged it; - which alarmed him to fuch a degree, that when it was held towards him, he kissed the barrel, but could not be persuaded to lay hold of it.

This

9° 7' Eaft. vas 2° 15' he Northof March

East half or twelve g up with ng a great , Captain kept burnstop. At red as hawhich was o, but no h fifty fathe joth.

the land. proaching. order to o come on

at a cerits in their e hatchets

in return, d with an e of their

conduct,

1788.

This island, which was now named John-MARCH. Stone's Island, lies in the latitude of 3° 11' North, and in the longitude of 121° 12' East. It confifts of low land covered with verdure, and cocoa-trees, and is about a league in circumference. One tree in particular rifes above the rest, and appears at a distance like a ship under fail.-What the island produces, besides cocoa-nuts and the taro-root, was not discovered, as the inhabitants brought nothing to barter but those articles .- The natives did not appear to exceed the number of two hundred, and are a stout, robust people. Their canoes, which held twelve or fourteen of them, were exactly the same as those of the Sandwich Islands; and the people not only displayed the same activity in the water as the Sandwich Islanders, but made use of several expressions which Tianna readily understood. A fine breeze springing up, Captain Douglas gave up his design of taking in water at this island, and continued his course to the Eastward.

The Iphigenia proceeded in her voyage with very little variation of weather, till Sunday 16 the 16th; when Tawnee, a Sandwich Islander, from his watchful care and anxiety during

amed Johnduring Tianna's illness, was now fick hime of 3° 11' Several of the crew were also in the 1º 12' East. fame fituation; and the first officer, who th verdure. had been ill upwards of a month, was not league in vet recovered; and there was every reason icular rifes to fear a general fickness throughout the istance like ship. Tianna was now entirely recovered, island proand owed the re-establishment of his health taro-root, to the Peruvian bark, which operated almost its brought miraculously upon the chief of Atooi. The cles .- The latitude from observation was 2° o' North. he number and the longitude 136° 48' East. out, robust

The poor amiable islander at length baffled all the care which was bestowed upon him. -A continual bleeding at the nofe was the first symptom; and when that stopped, a fever succeeded, which seemed for some short time to yield to the bark; but the disorder at length triumphed, and Tawnee was the victim. About one o'clock, on the 23d, he sunday 23 quitted this world, and was configned, with the regret of every one on board, to a watery grave.

From a continuance of light and variable winds, with occasional calms, the Iphigenia advanced but very flowly on her voyage: it was therefore determined on the 28th, par- Friday 28 ticularly

1788. MARCH.

er voyage ather, till Sandwich nd anxiety during

eld twelve

y the same

s; and the

ne activity

inders, but

hich Tian-

ze spring-

his defign

and con-

rather to increase, to take every advantage of getting to the Northward. The ship was therefore put on the other tack, and though she did not make better than a North West, and sometimes a North West by West course, still it was better than continuing under that which had been attended with such discouraging circumstances.

Saturday 29 On the 29th, they had light airs and calms, with frequent fqualls of rain; on sunday 30 the 30th there was a moderate breeze from the Northward and Eastward, accompanied also with squalls and rain, which continued to prevail through several succeeding days.

Monday 37 On the 31st, the wind varied from North East to East North East; and sometimes North North East;—and, as they were approaching a groupe of islands, called the Carolines, Captain Douglas gave orders to bend the best bower and stream cables, and to keep a very strict look-out, as there would be great danger in squally, thick weather, and at the change of the moon, among a heap of low islands which had never been accurately surveyed. It was thought necessary therefore to run every risk to get to the

poard feemed ry advantage The ship was , and though North West, West course. ig under that

th fuch dif-

ght airs and of rain; on breeze from accompanied ch continued eding days. from North d fometimes ney were ap-, called the ve orders to cables, and there would ick weather. n, among a never been hought neisk to get to

the

the Northward, in order to obtain variable winds, and to get as foon as possible from MARCH. a vertical fun, and into more temperate weather.

1788.

On the 2d of April, a fresh breeze sprung Wednesday . up from the Northward and Eastward, with fqualls and heavy rain; but about ten o'clock in the morning the clouds dispersed, and from the medium of several very good distances of the fun and moon, the longitude was 134° 36' East of Greenwich, and the observed latitude 7° 25' North.

On the 3d, they had a fine breeze, with Thursday clear weather: at half past four in the afternoon faw land; and at fun-fet its extremities bore from West South West to West by North, distant about seven or eight leagues. As the Iphigenia began to be in want of wood, and in the hope of obtaining roots, of some kind or other, as well as cocoa-nuts, Captain Douglas determined to take this opportunity of supplying the ship. Accordingly, at eight in the evening, orders were given to shorten fail, and heave the main-topfail to the mast.

At day-break, on the 4th, two low islands Friday 4 were seen, covered with trees, bearing North

West

1788.

West by West, at the distance of seven or eight leagues. The land observed the preceding evening, now bore West South West, at the distance of ten or twelve leagues. As the latter appeared to be high land, and of considerable extent, it was considered as the most likely to afford some place of shelter and security; but on a nearer approach, it was discovered to consist of a cluster of islands; they therefore hauled their wind, and stood for the two low islands.

At feven in the evening feveral canoes were feen coming from them towards the ship. When they came alongside, they were presented with a small hatchet and two or three knives, which they took, and gave in return their whole cargoes, which consisted of nothing but two or three pieces of taro and a few cocoa-nuts.—In addressing themselves to the people in the ship, they appeared to repeat the words English and Moore,* which were naturally supposed to allude to myself, as it was then imagined that I had passed through these islands, and in my passage

Or probably Mora mey; which fignifies in the Pelew language, Come to me.

APRIL.

erved the preterved the preterved the preterved the preterved the preterved the leagues. As land, and of insidered as the acc of shelter approach, it a cluster of

d their wind,

ids.

feveral canoes towards the de, they were t and two or, and gave in hich confifted fieces of taro reffing themthey appeared and Moore,* to allude to ed that I had ad in my paffage

fies in the Pelew

fage had obtained some communication with the natives.

As there was no possibility of approaching the South East side of either of these islands, they stood to the Northward, in order to get round a reef of rocks, and to examine the NorthWest side of the largest of these islands; but on advancing towards it, reef appeared within reef, and from the mast-head a range of rocks were seen, extending to the Northward and Westward as far as the eye could reach.—The rock they were endeavouring to weather, was now about a league under their see; they therefore hauled their wind to the North.

Several canoes still followed the ship close; and, for a few nails, which were lowered over the stern in a basket, a return was made of an inconsiderable number of cocoa-nuts.

The people in one of the canoes were indeed disposed to play the rogue, and when they had got possession of the nails, refused to make any satisfaction. Captain Douglas therefore fired a musket over their heads, when every one of them leaped instantly overboard, and remained under the lee of their canoe; while those in the other canoes,

1

1788. APRIL. as if they felt themselves protected by their innocence, did not discover any signs whatever of terror or apprehension.

One of these boats continued to follow the Iphigenia for a long time, and one of the people cried out, from time to time, Echoo, Echoo, and exerted himself to the utmost in making signs for them to go back. -Indeed, when he perceived that all his endeavours were vain to perfuade them to return, his actions bore the appearance of a man in the most frantic distress. - After fome time they observed another canoe, containing at least twenty men, paddling towards them. At first they imagined that there were fome Europeans on board, and accordingly hove to; but when it was difcovered that there were none but Indians. they immediately made fail, as the ship was drifting fast towards the rocks under her lee: - the canoe however overtook them, and the people in her discovered the same eager anxiety with the other natives for the return of the ship; but as she was at this time in a dangerous fituation, very little attention was paid to the crying and continued entreaties of the islanders.

Captain

1788.

figns whatd to follow and one of ne to time, If to the utto go back. that all his de them to earance of a efs. - After ther canoe, paddling tonagined that i board, and n it was difbut Indians,

ed by their

took them, ed the fame tives for the was at this ery little atd continued

the ship was

Captain

Captain Douglas was now among the Pelew Islands; a particular knowledge and admirable description of which, we owe to the sensibility and talents of Mr. Keate .-The account of them written by that gentleman, from the information of Captain Wilfon, and other persons belonging to the Antelope packet, which was wrecked on the rocks that furround them, has been fo generally read, that I may speak of the circumstances which connect it with this page, as a matter of universal information.—Captain Douglas was ignorant that the Antelope had been lost here; and that her crew on one of these islands built a vessel, in which they returned to China. He therefore could not know that his countrymen had received every aid, comfort, and kindness which these hospitable islanders could afford; and that the fovereign of them had entrusted his fon to the care of Captain Wilson, to return with him to England, to be instructed in the arts and manners of our country. Had he been acquainted with these interesting occurrences, there is no doubt but his humanity would have exerted itself to the utmost, in order to contrive some further com-Vol. II. muni-H

1788.

munication with them;—for who can have the least doubt but that the canoes which followed the Iphigenia were fent to receive Lee Boo; or at least, to hear some intelligence concerning him; and that the native who has been described as calling after the ship, and employing the most frantic actions, when he found that he called in vain, was any other than Abba Thulle, the father of the young prince, agitated by the most poignant sensations of disappointment and despair.

As no attention whatever had been then paid by the East India Company to Abba Thulle, for the kind and humane treatment afforded by him to the crew of their ship the Antelope, he may be supposed to have been suffering, for too long a time, the alternate impressions of hope and fear.—It may therefore be conceived what his feelings were, when he sirst saw the distant sails of the Iphigenia whiten in the sun. It may also be imagined with what haste his canoe was launched from the beach to bear him to the ship, and how swiftly she was driven on to receive, as he might hope, a son, who was returned with the various

know-

ho can have anoes which at to receive fome intelliat the native ing after the antic actions, in vain, was the father of by the most ointment and

ad been then any to Abba ane treatment of their ship posed to have time, the aland fear.—It hat his feelthe distant in the fun. what hafte the beach to w fwiftly she might hope, h the various knowknowledge and attainments of Europe, to adorn and improve his own country.—But it is difficult to conceive, as it would be impossible to describe, what such a mind as his must feel, when the Iphigenia proceeded on her way, and the people on board, occupied in avoiding the surrounding dangers, were as inattentive to his distress, as they were ignorant of the cause of it.—We must, however, be contented to sympathize with the affliction of this amiable chief, as he returned in melancholy disappointment to his island,—and continue to accompany the Iphigenia on her destined course.

At noon they had a very good observation, when the latitude was 8° 20' North; the bearings of the different islands were as follow: the largest of the two islands, which Captain Douglas named Moore's Island, in honour of his friend Mr. Hugh Moore, bore South by East, half East, distant about five or six leagues; — two others, that were low and sandy, and which he named Good Lookout Islands, bore West South West, half South, distant three or sour leagues.—From the former to the latter is a reef of rocks, which runs in a North West direction, to H 2

1788. APRIL. 1788. April. the distance of eleven or twelve leagues, and extends five leagues to the North of the other two.

Friday 4

At one o'clock in the afternoon they founded, and found that they were in eight fathoms water; as the current fet them to the Westward, they stood on, being apprehensive, if they went on the other tack, that they should risk the being driven down on the reef, which was at this time on their lee-beam; they therefore kept the lead going; and as the water was clear to the bottom, people were ordered to the mast-head to give notice of any immediate danger, which might be easily avoided, as the sea was smooth, and the day remarkably clear.

At half past two, Moore's Island bore South by East, distant fifteen leagues; and till six in the evening the soundings were from eight to twenty fathoms, over large rocks. The lead was kept going every half hour during the night, without finding any bottom; and in the morning they had a steady breeze, having got clear of all the rocks and shoals which they met with in those unknown seas.—As they had several good observations of the sun and moon the day be-

fore

i 788. APRIL,

e leagues, and North of the

fternoon they were in eight nt fet them to , being apprene other tack, g driven down s time on their t the lead goear to the botthe mast-head ediate danger, , as the fea was ibly clear.

and bore South es; and till fix gs were from rer large rocks. ery half hour ding any botey had a steady the rocks and in those unveral good obon the day before

fore they made land, they were able to determine the latitude and longitude of Moore's Island, as well as of the reefs and shoals that extended to the Northward of it. - At noon, on the 3d, the latitude by observation was 8° 20' North; Moore's Island then bearing South by East half East, distant five leagues. Good Look-out Islands bore at the same time West South West half South, distant three leagues; fo that the former lies in the latitude of 8° 6' North, and longitude, reduced by the log, 134° 6' East; and the latter are in the latitude of 8° 13' North, and the longitude 133° 58'. The great shoal extends to the Northward as far as 8° 45';—to the Eastward 134° 13'; and to the Westward as far as the eye could reach from the mast-head, shoal-water was visible; which, in all probability, runs as far as the longitude of 133° 30' East.

During the night no foundings were ob- Saturday 5 tained with fifty fathoms of line. At eight in the morning, being in the latitude of Los Martines, they bore up a couple of points, in order, if possible, to get sight of it by noon;—but as there was no appearance of land, Captain Douglas hauled his wind,

 H_3 chusing

118

1788.

chusing rather to submit to the inconvenience which might arise from the want of wood, than risk his arrival on the coast of America too late in the season. He therefore no longer thought of looking for an harbour among a groupe of islands where, perhaps, no harbour of sufficient shelter and protection was to be found.

CHAP.

1788. May.

CHAP. XXVII.

See the Island of Amluk.—See Land, which is mistaken for Trinity Island.—A most violent Gale. — Description of the Land. — See the Island of Kodiak.—See Trinity Island.—Arrive off the latter.—Visited by two Canoes.—Send the Jolly-boat on Shore with an Officer, to try for Fish.—See Cape Greville.—Pass the Barren Islands.—Receive a Visit from a Russian and some Kodiak Hunters.—Run up Cook's River.—Communication with the Natives.—The IPHIGENIA weighs Anchor and drops down the River.—Steer to the Southend of Montagu Island.—Stand in for Snugcorner Bay, &c. &c.

NO event took place but the mere ordering and course of the ship, till the 30th of the succeeding month, when she was arrived in latitude 50° 29' North, and longitude 188° 26' East of Greenwich.—
The weather was moderate and hazy, and the wind settled at North East. Early in the morning they saw the Island of Amluk, bearing North by East, at the distance of H 4

Friday 30

CHAP.

onvenience

at of wood.

of America

ierefore no an harbour

e, perhaps,

and protec-

about twenty-four leagues. At nine o'clock 1788. they were and stood in for the land. At MAY. neon the weather became clear, and they faw the land bearing North North East, distant from twenty to twenty-three leagues.

On the 31st, they had light winds and Saturday 31 calms; at ten o'clock in the morning the clouds dispersed, and there was clear weather for half an hour; when an opportunity was taken to get a number of distances of the fun and moon, from a medium of which the longitude was 190° 19' East of Greenwich, and the observed latitude 50° 58 North.

JUNE. Sunday 1

The early part of the following day was clear and moderate; but the latter was cloudy, with fresh breezes. The crew were now bufily employed in airing and mending The latitude was 51° 49' North, the fails. and the longitude 193° 32' East of Greenwich.

A steady breeze from the Westward, continued with hazy weather through the whole of the 2d; and on the 3d they altered the course from North East to North East by North. The arms were now cleaned, and the arm-chest got off the deck into the cabin,

Monday 2 Tuesday 3 ine o'clock land. At and they orth East. ce leagues. winds and orning the ear weather tunity was nces of the of which

ig day was latter was crew were d mending 49' North, of Green-

of Green-

ide 50° 58

ward, conthe whole altered the h East by aned, and to the cabin, bin, to get them out of the way both of the feamen and the favages; for as they were approaching the land, there was good reason to expect a visit from the latter.

On the 5th, at day-light, Trinity Island Thursday s was feen bearing North North West, distant feven or eight leagues. At nine it bore South half East, six or seven leagues; and at noon the breeze which had blown all the morning to the North East, encreased to an hard gale; when the latitude, from an indifferent obfervation, was 56° 29' North, and the longitude 204° 54' East.

At noon it blew hard, and the gale encreased, so that they were obliged to hand the fore-fail and close reef the main top-fail: at eight in the evening, the extremity of the land from Cape Trinity, bore East North East, to North West by West, being distant from the nearest land six leagues. At eleven o'clock wore the ship, and stood to the Southward and Eastward. At fix in the morning Cape Trinity bore North North East, at the distance of about twelve or thirteen leagues. The gale continued to encrease; and at fix in the evening, the ship wore

1783.

1788. June. wore and stood to the Northward. No obfervation was made on this day.

Saturday 7

At four in the morning, it blew an hurricane:-reefed and handed the main-fail. and laid the ship to under a balanced try-sail, and got three balance tackles on the gaff to support it. At five, they saw the land, the extremities from Port Trinity bearing North North West, to West South West, and Two Headed Point West North West, -distant from the body of the land twelve or fourteen leagues. At fix they wore, and lay to on the larboard tack. It now blew the most tremendous storm that had ever been seen by any person on board; and at sour in the afternoon the gale not being in the least abated, they got the top-gallant masts down on deck, laying to with the head of the ship to the Southward and Eastward. About five the gale abated, but there was a most dreadful sea still running. At nine they made sail, and got the top-gallant masts and yards up. On the 8th, the wind still continued to the Northward and Eastward, but rather variable. The land was feen bearing North West, distant five or fix leagues. The ob-

Sunday 8

ferved

d. No ob-

ew an hurmain-fail, ed try-fail, the gaff to ne land, the aring North ft, and Two eft, - distant or fourteen d lay to on w the most r been seen l at four in in the least masts down of the ship About five most dreadey made fail, nd yards up. nued to the rather varing North The ob-

ferved

ferved latitude was 56° 20' North. Longi- 1788. tude 205° 36' East.

On the 9th, they had fair weather, with Monday 9 moderate and light breezes from the Eastward. The island which Captain Douglas took for Trinity Island, as it is in the same latitude and longitude which had been laid down, lies off the mouth of a large bay, furrounded with low land. The hills were covered with fnow, while the low lands poffessed the finest verdure, but not a tree was feen on the one or the other. In this bay there is a secure shelter from the North West winds, which, had it been known, would have afforded a certain protection to the Iphigenia in the late violent gale of wind. This land forms part of the coast between Foggy Island and Trinity Island, mentioned by Captain Cook, and has by no means the barren appearance of that land which is to the Northward of Trinity Island, and the Southward of Cape Greville. As the wind continued to the Eastward, they plied to the windward, and flood into eight fathoms of water, with a fandy bottom.

On the 10th the weather was moderate Tuesday 10 and hazy. At six in the afternoon they got a sight

1783. June. a fight of the land, bearing East North East, at the distance of about ten leagues. This land forms a cape projecting into the bay, which was now named Cape Hollings. It lies in the latitude of 57° 12' North, and the longitude of 207° 3' East. During the night no soundings could be obtained with seventy fathoms of line.—On the following

Wednesday: day at noon, the extremities of the land bore from West North West, to East by South; the Island of Kodiak bearing East. The observed latitude was then 56° 56' North, and the longitude, by a lunar observation, 205° 36' East of Greenwich. It had been rather calm through the day; but about five o'clock in the afternoon, a breeze sprung up from the Southward and Eastward, and drew round to the East.—They worked up the coast, and stood in shore to nine sathoms of water with a muddy bottom, the current being very much against

Thursday 12 them.—At noon of the 12th, Trinity Island bore East half South; the extremities of the continent bearing from East North East half East, to North half West; the distance of the ship, from the nearest land, was at this time seven leagues. The observed latitude

was

was 56° 48' North; and from a mean of eight distances of the sun and moon about three quarters after twelve at noon, the longitude was 205° 5' East of Greenwich.

At feven in the evening, a fine breeze fprung up from North North West, as they were steering through the passage between Trinity Island and the main, when they had regular soundings from seventeen to seven fathoms, over a bottom of fine sand.

On the North fide of the island towards the sea, there is a very fine bay, where ships may run in with fafety. Copious streams of water were running from the mountains, and great quantities of drift wood lying along the shore. About eight a native came off to the ship in a small canoe, and taking off the head of a feal which he wore on his own, he made them an obeifance, and asked them how they did, in the Russian language:-when, having taken a furvey of the ship, he paddled back to the shore.-Shortly after, another canoe with one man in it paid them a visit; who, in return for a few beads, with which he appeared to be infinitely delighted, offered the skin of a grey fox; but not being able to make it fast

1788.

was at this ed latitude

Iorth East,

the bay,

llings. It

North, and

During the

ained with

e following

of the land

to East by

aring East.

n 56° 56'

a lunar ob-

nwich. It

e day; but

n, a breeze

and East-

aft.—They

in shore to

nuddy bot-

uch against

inity Island

nities of the

h East half

distance of

This

ies.

was

1788. fast to the ship, as she was at this time June. making a deal of way through the water, he took it back with him. This man did not speak the language either of Cook's River or Nootka Sound.

They had in the morning of the 13th, Friday 13 light airs and calms, and at ten in the morning had cleared the passage. At noon, the observed latitude was 56° 45' North; and longitude, from the refult of feveral observations was, past noon, 206° 6' East: the extremities of Trinity Island bearing from South East by East, to South West; and those of the coast from West South West, to North North East, at the distance of four or five leagues. The variation of the compass was 24° 51' East. At eight o'clock in the evening the extremities of the continent bore from South West half South. to North North East. At nine they tried the current, and found it running four fathoms an hour.

Saturday 24 It being calm and no figns of a breeze, and as they had no foundings at the ship, which was four leagues from the land, Captain Douglas sent the jolly-boat with an officer on shore, to get some fish. At

noon

1788. June.

noon the extremes of the coast bore from South West to Cape Greville North North East, and Trinity Island South West by South, at the distance of ten leagues. At noon the observed latitude was 56° 59' North, and the longitude 206° 3' East. About one o'clock in the afternoon, a light breeze fpringing up, the ship stood towards the shore, and a gun was fired, as a fignal for the boat. At four she returned with some halibut. Mr. Adamson, the officer who commanded her, informed Captain Douglas that they had met with fome fishing canoes, and that the people who were in them, parted very readily with what fish they had, but requested snuff in return, holding forth their boxes to be replenished. At first it was supposed that they were Russians; but on confidering their drefs, with the incifion of the under-lip, it was very evident that they were either Kodiak hunters, or some of the natives of Cook's River: - Though two years before, fnuff was a commodity to which the latter discovered an extreme aver-

On the 15th, the wind was from the Sunday 15 Northward and Eastward, with a fog. At four

the 13th,
ten in the
At noon,
5' North;
of several
6° 6' East:
nd bearing
uth West;
West South
the distance
variation of
At eight

t this time

the water,

is man did

of Cook's

At eight ities of the half South, they tried g four fa-

a breeze, t the ship, the land, boat with fish. At noon

fion.

four o'clock in the afternoon a fresh breeze

fprung up, but the thick hazy weather con-

1788. JUNE.

Monday 16 morning of the 16th, the weather cleared,

tinued through the day. About five on the when they faw Cape Greville on their beam, bearing West, at the distance of nine leagues. They then altered their course to North North West, with a fine breeze. At noon Cape Whitfunday bore West half South:— The extremities of the land from the island of Saint Hermogenes, bore North West by North ten leagues, to South West by West. Here they faw feveral fea-otters sporting in the water, and great numbers of whales. The latitude at noon was 58° 01' North, and the longitude 207° 33' East of Greenwich. At midnight they had a fresh gale from the Southward, when they passed the Barren Islands. At fix in the morning two canoes came along-fide from Point Bede, and shortly after a Russian from the same place, with some Kodiak hunters. They brought a present of a dozen fresh salmon, and in turn received a small quantity of brandy, and some tobacco. At noon, the extremes of the larboard shore bore from South half West, to North West by North; and those

OIL

1788. June.

on the star-board side, from South South East, to North half West; Cape Douglas bore West half South; Mount Saint Augustine, North West half West; Point Bede, South East half East; and Anchor Point, North half West; distant from the starboard and nearest shore about six or seven miles.

The latitude at noon was 59° 41′ North. They had light winds as they run up Cook's River; and about two in the afternoon seven or eight canoes came along-side, from a few huts that were a little way a-head of the ship. All the natives of this place were ticket-men, and immediately produced their tickets, as passports for good usage;* but they were so poor as not to produce an inch of fur amongst them. About three in the

*These tickets are purchased by the Indians from the Russian traders at very dear rate, under a pretence that they will secure them from the ill treatment of any strangers who may visit the coast; and as they take care to exercise great cruelty on such of the natives as are not provided with these instruments of safety, the poor people are very happy to purchase them on any terms.—Such is the degrading system of the Russian trade in these parts; and forms a striking contrast to the liberal and humane spirit of British commerce.

Vol. II. I after-

or North, tof Greena fresh gale y passed the

esh breeze

eather con-

five on the

er cleared.

heir beam,

ne leagues.

to North

. At noon

f South.-

the island

h West by

ft by West.

sporting in

of whales.

orning two
it Bede, and
fame place,
ey brought

ey brought ion, and in of brandy, he extremes

; and those on

South half

1788. June. afternoon the tide set so strong against them, as well as in shore, that they were under the necessity of dropping anchor in sive fathoms and an half water, about two miles from the shore.—The extremities of the land were as follow:—The starboard shore, from South by East, to North half West: the larboard shore, from South South West, to North West by West: Cape Douglas, West by South: Mount St. Augustine, West: Anchor Point South by East half East; distant ten or twelve miles.

Captain Douglas now ordered the boat to be hoisted out, in order to go on shore to look for the watering-place, and observe the behaviour of the natives.—On landing, they found a fmall river running by the fide of the huts, and the natives very shy .-About fifty or threefcore of them fat basking in the fun, on the opposite side of the river, who took no notice whatever of the boat's crew. As the Iphigenia was in great want of wood and water, it was absolutely necessary to remain in their present situation till a sufficient supply was obtained of these effential articles.—Besides, there were no more than two casks of beef, and one of pork,

pork, on board, to serve them the rest of the fummer, and, as it might happen, to carry Jung. them down to the Sandwich Islands. A fupply of fish was therefore necessary to enable them to run the coast down to the Southward, where they expected to find abundance of furs; and this river was expected to yield plenty of falmon, which might be falted down for the remaining part of their voyage.

It was designed, on the morning of the 18th, to move the ship higher up, so as to Wednesday 18 lie opposite the mouth of this river; but before the tide became favourable she touched the ground; they therefore run out the kedge, hove up immediately, flipped the hawfer, and made fail, when they found a bank on the outfide with only two fathoms and a half: it being at this time low water, the boat was fent a-head to found; when they ran up the river about eighteen miles, and came to with the stream, over a fandy bottom, and about a mile and an half from the shore, which had a steep beach. The boat was then fent to find out the most convenient place for watering.

Soon after they had dropped the anchor, several canoes came from the huts which

I 2

they

ng against t they were anchor in , about two tremities of he starboard North half South South Cape Doug-. Augustine, y East half les.

d the boat to o on shore to and observe -On landing, ng by the fide very shy.m fat basking e of the river, of the boat's in great want ofolutely ne-Cent situation ained of these ere were no , and one of pork,

1788. June. they saw yesterday: and though the natives had nothing to sell, they continued near the ship till the evening. Some of them, indeed, caught a few salmon, which were purchased with beads. It appeared as if these people were on the watch to prevent any of the natives up Cook's River from

Thursday 19 visiting the ship.—The next day was employed in wooding and watering, clearing the hold, and brewing spruce beer.

Friday 20

On the 20th they had light winds and pleasant weather.—In the morning they sighted the anchor and moored ship, when all hands were employed in wooding and watering. The net was also hauled into the mouth of the river for salmon, but without success.

Saturday 21

On the day following the same weather and occupations continued. — About three o'clock in the afternoon five canoes came down the river, and the people in them called out *Noota*, *Noota*, as soon as they got along-side the ship. Five otter-skins were purchased of these savages, but they would take nothing except broad bar-iron; two feet of which were paid for each skin.

It

the natives ed near the f them, inwhich were peared as if to prevent River from , y was emng, clearing

t winds and orning they ship, when vooding and aled into the but without

ame weather About three canoes came ole in them n as they got -skins were they would on; two feet in.

Tt

It appeared as if they were at war with the Russians and Kodiak hunters, each of them being armed with a couple of daggers. -They earnestly entreated Captain Douglas to go higher up the river; and gave him to understand that it was from the report of his guns, which he ordered to be fired morning and evening, that they knew of his arrival. They also informed him that they had got a confiderable quantity of Natunichucks, or fea-otter skins; but were afraid to bring them down, on account of the Russians.

On the morning of the 22d it blew a fresh sunday 22 gale, which raised so great a surf in shore, that it was impossible to get either wood or water to the ship.—All the casks being full on the beach, it was thought proper to leave four men, with the second officer, on shore all night, to guard them. About midnight the wind shifted from South West to East, and brought fair weather along with it.

On the 23d, the weather was cloudy, with Monday 13 light winds from the Southward and Eastward. They now got the water on board, and coiled the cables below. The long-boat also having received some damage, she was I 3 hauled

1788.

1788. hauled up on the beach, and the carpenters and caulkers employed in repairing her;—
they were likewise set to work to prepare a couple of masts and yards for her, as it was intended to dispatch her up the river, as high as Point Possession, on the information of the natives.

Tuefday 24

The long-boat being finished, at four in the morning of the 24th, she was launched, and at half past ten was dispatched, with the turn of the tide, well manned and armed, on her intended expedition, under the command of the chief officer. The instructions given to him by Captain Douglas were to the following purport:—

"He was ordered to proceed up as high as Point Possession; to look into most of the small bays or low lands in search of inhabitants, and to barter his iron or beads for sea-otter skins, black soxes skins and salmon. If he met with any Russians, he was instructed to treat them with civility, but at the same time to be upon his guard, and not to suffer either them or the natives to enter into his boat.—In case of bad weather, or if by any unforeseen accident he should be detained four or sive days, Captain Dou-

glas

e carpenters
ing her;—
o prepare a
er, as it was
ne river, as
information

at four in s launched, ed, with the and armed, er the cominstructions glas were to

up as high most of the ch of inhar beads for ns and salns, he was ivility, but guard, and natives to ad weather, the should ptain Douglas glas mentioned his defign, at the end of that time, to follow him, with the ship, up the river, to Point Possession; and that he should fire guns to give him notice of his approach. The officer, however, was ordered to do his utmost to return to the ship at the end of sive days."

The carpenter and caulker being ordered on shore to procure some spars for oars, which were very much wanted, they were under the necessity of tracing the banks of the river to a confiderable distance before they could find any that would answer their purpose. When these people returned on board they declared, that as the long-boat turned the point, they heard the discharge of eleven great guns. Though Captain Douglas was, in some degree, alarmed when he first received this intelligence; yet as he had been informed by a Russian who went on board the Iphigenia at Point Bede, that none of his countrymen were fo high up the river; and as the long boat, if she had been attacked, would have returned, the wind being fair to come back to the ship, it was concluded, as it afterwards turned out, that these great guns were no-14 thing 1788.

1788. thing more than musquets, which the people had fired at some ducks, and whose report was conveyed by the wind, which blew right to the place where the carpenters were at work

work. About three o'clock in the afternoon of Wednesday 25 the 25th, two canoes came down the river. and brought a fea-otter cut through the middle, and otherwise mangled. It appeared as if these natives thought that the flesh was wanted, and not the skin; but no satisfactory explanation could be obtained, as they did not understand any words that were addressed to them; and indeed gave no cause for suppoling that they had ever traded with any European people. They had not a fingle bead of any kind in their possession; and the few which were now given them, feemed to attract that kind of admiration which is awakened by objects that have been never. or at least seldom seen before. It was conjectured that they were inland natives, who live up the country in the winter, and had descended some river which empties itself into Smoky Bay, as that was the quarter from whence they appeared to come. As it blew fresh, and there was a large swell oc-

- casioned

ch the people whose report h blew right ters were at

afternoon of wn the river, through the It appeared the flesh was o. fatisfactory as they did vere addressed ause for supd with any a fingle bead and the few feemed to n which is been never,

npties itself the quarter ome. As it ge fivell oc-- casioned

It was con-

atives, who er, and had

casioned by the tide, they left the ship, and went in towards the shore.

1788.

The weather on the 26th was moderate Thursday 26 and pleafant, and about nine in the morning two canoes came from the Southward, in one of which was the Russian who had paid the Iphigenia a visit from Point Bedc.—He brought a prefent of some salmon, which was returned by a fmall parcel of tobacco. At seven in the afternoon twelve double canoes came along-fide from the Southward: the people in them were Kodiak hunters, but they had neither skins nor fish; though they promised to bring some of the latter in the morning.

At one in the morning of the 27th, they Friday 17 faw the long-boat dropping down with the tide: and at two came along-fide the Iphigenia, having obtained nothing but one very indifferent fea-otter skin, and about two dozen of split salmon. - The officer, Mr. Adamson, reported, that as high up the river as 60° 42' North, he met with Ruffians and Kodiak hunters, who followed him from village to village, and had got entire possession of the river. The boat being returned, at fix o'clock the ship was unmoored:

1788. moored; and on the turn of the tide, they weighed anchor and dropped down the river.

At noon the observed latitude was 59° 58'

North.

About three in the afternoon, the flood-tide setting in, they dropped anchor just below Anchor Point, in seventeen sathoms of water.—The extremities of the Western shore bore from North West by North, to West by South; Cape Douglas bearing West; Mount Saint Augustine West North West, half North; and Point Bede South South East; distant three or sour leagues. At nine in the evening, with the turn of the tide, they hove up, and made sail with a light breeze from the Southward and Westward.

Saturday 28 On the 28th, at noon, Cape Elizabeth bore East South East, and the Easternmost of the Barren Islands, East South East. At about five miles off shore, there were no foundings with fixty fathoms of line. No observation was made of the latitude, but the longitude was 207° 46' East.

Sunday 29 At eleven in the morning of the 29th, the Easternmost of the Barren Islands bore South South East, and Cape Elizabeth North North East, distant about five leagues. The weather

weather being hazy, there was no opporde, they tunity of making an observation. the river.

1788. JUNE.

They stood to the Southward and Eastward till four in the morning of the 30th, Monday 30 with a moderate breeze from the Northward and Eastward, accompanied by hazy weather and rain. At ten, the island of Saint Hermogenes bore South West, distant seven leagues .- No observation.

They had now light winds and calms, Tuesday : with a strong current setting them to the Southward and Westward. At day-light, the extremities of the main bore from North West to North East half North, at the distance of about twelve leagues. At eight the body of the Barren Islands bore North West by West, distant fourteen leagues.

As they had been disappointed of the fupply of falmon which they expected to have found in Cook's River, and there being no more than three casks of provisions remaining, Captain Douglas was under the necessity of reducing himself and officers, as well as the feamen, to a very short allowance.

The latitude was 59° 2' North.

The wind continuing at North East, and Wednesday > East North East, the very course they fought

de South leagues. rn of the

is 50° 58'

he flood-

r just be-

thoms of

Western

North, to

bearing

ft North

il with a nd West-

Elizabeth ternmost. East. At were no ne. No ude, but

he 29th, nds bore h North ies. The weather

fought to steer, with an heavy swell, the 1788. hip laboured exceedingly, and made a very flow progress along the coast. About fix in the morning they food in to, within a league of, the main land. - At nine they unbent the main top fail to repair, and bent the old one. The main top-mast stav-sail also suffered considerably from the squally weather, as they were under the necessity of carrying a press of fail to keep the ship from being forced down by the current among the Barren Islands .- The weather was thick and hazy, fo that no observation could be made, nor had they any fight of land.

At five in the morning of the 3d, the Thursday 3 wind shifted to the South East, with moderate weather. At noon the extremities of the continent bore from North North West, to West by South, distant ten leagues; and the observed latitude was 59° 18' North.

At four in the morning of the 4th, they were about ten or twelve leagues from the continent, and at noon the extremities of the land bore from North East, to South West half West, distant off shore four leagues. The latitude was 59° 47' North. In the after-

Friday 4

1788.

JULY.

fwell, the nade a very bout fix in within a nine they r, and bent ft stay-fail he squally e necessity p the ship ne current he weather

with moremities of orth West, gues; and North.

bservation

ny fight of

4th, they from the emities of to South ar leagues.

In the

afternoon they had fresh North Easterly breezes, with squalls and rain; and in the evening the extremities of the continent bore from North North East half East, to West half South, at the distance of ten or eleven leagues.

On the 5th, at noon, the extremities of saturday 5 the land bore from North half East, to West half South, distant ten or eleven leagues.

The observed latitude was 59° 17' North. In the evening they had fresh gales, with heavy squalls and rain.

On the 6th, at noon, the extremities of Sunda Montagu Island bore from North by East, to North by West. It was the intention of Captain Douglas to keep without Montagu Island, from the number of funken rocks which lie in the inner passage; but finding it blow fo fresh, and the wind being right in his teeth, he could not effect his purpose...The latitude, from an observation, was 59° 36' North. They had now fair weather, with fresh Easterly breezes; and at three in the afternoon had foundings in twenty-five fathoms water. At fix, as the tide was fetting against them, they dropped the stream anchor in eight fathoms water, about .

On the 7th, at one in the morning.

Monday 7

about three miles from the shore of Mon-1788. tagu Island, the extremities of which bore JULY. East by South, half South, to North half East: and those of the continent bore from South West by South, to North North East, At half past eight they weighed anchor, and turned up that passage.

dropped anchor about eight miles to the Northward, in twenty-feven fathoms water, and fix miles from the shore. At nine they weighed again, and stretched over to within a mile of the continent, when there was no ground with thirty-fix fathoms of line.—At noon they were furrounded with land, except towards the passage by which they entered, and which bore South. The observed latitude was 60° o' North. They had light breezes and fair weather as they turned between Montagu Island and the main.—At

At eight in the morning of the following Tuefday 8 day, they were in the mid channel, between Mon-

a light breeze at East South East.

fix in the evening they came to with the kedge in thirteen fathoms water, about one mile and an half from the Montagu Island shore. At ten, they weighed anchor, with

1788.

Montagu Island and the Green Islands. At re of Monnoon, the extremes of the former hore from which bore West half South, to North North East, the North half body of the latter South by West; Cape t bore from Hinchinbroke, East North East; and an North East. island lying off Snug Corner Cove, North nchor, and by East; distant from Montagu Island two or three leagues.—Several guns were now morning, fired to acquaint the natives of our arrival. iles to the -The observed latitude was 60° 23' North. oms water. At four in the afternoon they stood over to t nine they the Western shore, with light winds and r to within clear pleafant weather. At eight in the ere was no evening they wore and stood in for the cove, f line.—At with light airs and calms. At noon, on the ı land, ex-

and other necessary matters.

On the 10th, fix canoes of the Chenou-Thursday 10 ways tribe came along-side, but had no more than one sea-otter skin among them, which was purchased, with five or six seal-skins for the rigging. Kennoonock informed Captain Douglas that a ship had been there, which

9th, dropped the stream anchor in five fa-Wednesday 8

thoms water, in Snug Corner Cove.-The

remainder of this day was employed in un-

bending the fails, hoisting out the boats,

had

had light
ey turned
main.—At
with the
about one
agu Island
hor, with

they en-

ne observed

following , between Mon1788. had failed only ten days before with plenty of skins, and it appeared for Cook's River. This intelligence was confirmed by the party who had been on shore for wood, as they had seen, inscribed on a couple of trees, J. Etches, of the Prince of Wales, May 9th, 1783, and John Hutchins.

CHAP.

th ca sk th

W

1788. JULY.

C H A P. XXVIII.

The IPHIGENIA fails from Snug Corner Bay .-They pass Kaye's Island .- Close in with Cape Suckling .- Slow Progress along the Coast, on Account of the Easterly Winds .- Send the Long-boat into Beering's Bay, which returns after having been driven out to Sea .- They see Islands of Ice.—Purchase a great Number of Sea Otter Skins, &c. of the Natives of Cross Cape.—A fingular Example of the Power of the Women among them .- Steer into Sea Otter Bay.—Pass Douglas Island.—Enter a Bay called Port Meares .- Pass Rose Point .- Observations on the Coast .- Join the FELICE at Nootka Sound.

TILL the 14th, the people on board the Monday 14 Iphigenia were employed in wooding, watering, and repairing the fails. During that interval they had been visited by some canoes, which brought fish, two river otterskins, and some seal-skins. Of this party there was a man of the Tauglekamute tribe, who informed Captain Douglas that they VOL. II.

CHAP.

h plenty

's River.

the parl, as they trees, 7.

th, 1783,

1788. had plenty of skins in his district, and promised to return the following morning to attend the ship thither. At three o'clock in the afternoon, a light breeze springing up from the West, they weighed, and turned out of the cove. At ten in the evening Cape Hinchinbroke bore South East by South, half South, and the North end of Montagu Island, South half East; distant from the nearest land four or five miles.

Tuesday 15 At eight o'clock in the morning two canoes of the Chenouways tribe came alongside with some skins, chiefly of the otter cubs, which Captain Douglas told them they ought not to destroy. At noon the weather was calm and cloudy, Cape Hinchinbroke bearing South South East, and the North East end of Montagu Island bearing South, distant three or four leagues; at eight in the evening the former of these places bore South East half South, and the latter South; distant from the main land four or five miles.

E

in

an

fq

lo

ſet

a p

of Kaye's Island bore North East by East half East, distant ten leagues. The extremities of the continent bore from North North

1738.

and proorning to
ee o'clock
ringing up
and turned
ening Cape
South, half
f Montagu
t from the

orning two
came alongof the otter
told them
t noon the
Cape HinEast, and the
land bearing
leagues; at
mer of these
oth, and the
main land

South end
East by East
The exfrom North
North

North East half East, to West by North; and Montagu Island from West half North, to West South West. The observed latitude was 59° 52′ North, and the longitude 214° 2′ East of Greenwich. At one o'clock in the afternoon a breeze sprung up from the Southward and Westward, they therefore set all their sail, and stood for the South end of Kaye's Island, as they knew from former experience that there was not any passage for a ship through Comptroller's Bay.

At fix in the morning they were close in Saturday 19 with the Cape, when they had ground from ten to twenty fathoms, over a clayey bottom. At noon the wind was variable; and Cape Suckling bore West by North, distant three or four leagues. The observed latitude was 59° 57' North, and the longitude 215° 51' East. They had a light breeze from the Southward and Eastward till half past three in the afternoon, when it took them back, and blew from East North East in heavy squalls with rain. Being close in with the low land off Cape Suckling, and the current setting them on Kaye's Island, they carried a press of sail to clear the South end of it.

K 2 At

1788. July. Sunday 20 At two in the morning the weather was moderate, with the wind at the East: A noon the body of Kaye's Island bore South West; the extremities of the continent from Cape Suckling bearing West by South to North East half East, distant eight leagues. The observed latitude was 59° 57′ North, and longitude 216° 14′ East. Light winds from the Eastward till six in the afternoon, when the wind came round to the North, and at eight shifted to the North East.

Monday 21

At sun-rise Kaye's Island bore West half North, distant sourteen leagues. At eleven it blew fresh, with the land in sight; and at noon the observed latitude was 59° 18' North, and the longitude 216° 23' East.— At sive in the afternoon they lay to under the main-sail, with strong gales from the North East, and extreme cold.

Tuesday 22

On the morning of the 22d they faw the land, bearing North North East, distant sisteen or sixteen leagues. At eight the gale abated, when they stood in for the land, as they did not wish to pass unseen on any part of the coast where there was a probability of inhabitants. At noon the weather became moderate, and the observed latitude

was

in

bo

to

 S_0

ba

th

ac

No

up

fte

it f

East: A pre South nent from South to at leagues. 7' North, ght winds afternoon,

East.
West half
At eleven
fight; and
ras 59° 18'
23' East.—
by to under

s from the

he North,

ney faw the aft, distant ght the gale r the land, feen on any s a probabi-he weather yed latitude

ude was was 59° 5' North, longitude 217° 10' East. Fresh breezes sprung up from East and East by North, with heavy rain, at six in the afternoon; and at eleven at night it blew very hard, which obliged them to wear, and stand to the Southward under courses and double reesed main-top-sail.

In this manner, and with the same variable Wednesday3. weather, the Iphigenia proceeded to run parallel with the coast, sometimes in fight of land, and at other times at too great a distance to see it, or obstructed from the view of it by an hazy atmosphere, till the 30th; when, at four o'clock in the morning, they faw land; the extremities of which bore from North West half North, to North East, distant six or eight leagues. From fix to ten they had a light breeze from South South West, with which they stood into the bay. At noon it was calm and hazy, when they made but an indifferent observation. according to which their latitude was 59° 27' North, longitude 219° 42' East.

At half past twelve a light breeze sprung up from the Westward, with which they steered North till six in the evening, when it sell calm. Being within a few leagues

K₃ of

1788. July.

Wednefday3●

1783.

of the low land, and on the East fide of the bay, they observed the appearance of smoke, and accordingly stood towards it; but the wind and tide failing, the long-boat was at eight in the evening hoisted out, in order to be fent to the head of the bay; but the appearance of bad weather occasioned her being detained till morning. At nine they clued the top-fails up, and dropped the stream-anchor in twenty-eight fathoms of water over hard ground. At midnight it was perceived that the ship had driven off the bank into deeper water; they therefore gave her more cable, as it was bad anchoring-ground; but as the wind and tide were both adverse, they kept the anchor down till near flack tide.

Thursday 32 At three in the morning they hove up, and made fail toward the low land, where they saw the smoke. At four the weather being moderate and clear, the long-boat was dispatched, well manned and armed, under the command of the chief officer, who was instructed to proceed towards the bottom of the bay, and to make such examination of it, and obtain such communication with any inhabitants he might find there, as would

tend

tl

tl

fide of the ot smoke, ; but the boat was t, in order ; but the sioned her nine they opped the athoms of idnight it driven off v therefore ad anchord tide were

y hove up, ind, where he weather g-boat was ned, under , who was bottom of nination of n with any , as would

chor down

tend

tend to the procuring furs, provisions, &c. At the entrance of this bay they had fifteen, ten, and eleven fathoms water, over a rocky bottom, but higher up no foundings could be obtained with fifty fathoms of line.—At noon the latitude, by account, was 59° 41' North, longitude 219° 47' East. At three in the afternoon, having loft fight of the long-boat, and finding that the was driven out to fea, they were and ran down towards her. At half past four they got fight of her, and within an hour after came alongfide, when she was found making very bad weather, on account of the heavy ica : The was immediately hoisted in, and they made fail to the Southward and Eastward.

At three in the morning of the 1st of Friday t August it blew strong from the North East, with heavy rain.—At noon, the latitude by account was 59° 10' North, longitude 219° 33' East. At three in the afternoon the weather moderated, when they tacked, and stood to the Northward and Eastward.

At fun-rife land was feen, the extremi- Saturday a ties of which bore North East half East, to West, distant six or seven leagues. At noon the extremities of the land bore from North

West, K 4

1738.

1788. West, to East South East, distant ten leagues.
August. The observed latitude was 59° 16' North, and the longitude 220° 11' East. In the afternoon the clouds cleared up from over the land, which gave them a sight of Mount Saint Elias, bearing North West by West, at the distance of about twenty leagues.—
On seeing something sloating which they could not ascertain, as they had but little wind, the jolly-boat was hoisted out to examine it, when it proved to be a dead bird, of a large size, which Captain Douglas has not thought worthy of a description.

Sunday 3

In the morning the jolly-boat was difpatched, with orders to proceed within a mile of the shore, to examine if there was appearance of inhabitants; and about noon she returned, in company with a large canoe, containing about thirty Indians.—They now dropped the best bower anchor in twentyseven fathoms water, and purchased of the natives several cotsacks or dresses of sea-otter skins, and a pair of gloves of the same. The extremities of land, when at anchor, bore from West North West, to East by South half South, distant sour or sive miles. The

ob-

observed latitude was 59° 10' North, and the 1788. longitude 221° 27' East.

n leagues. Jorth, and

the after-

over the of Mount

by West,

leagues.—

hich they

but little

out to exa-

ad bird, of

las has not

t was dif-

l within a

there was

bout noon

arge canoe,

They now in twenty-

ised of the

of sea-otter

same. The

chor, bore

by South iles. The

ob-

Early next morning the people returned, Tuefday 5.

as the failors observed, with all their old cloaths, as the cotfacks which they now offered for fale had been much worn: these articles, however, were purchased, with a quantity of falmon; and at nine o'clock they weighed anchor and proceeded along the shore.—At noon the extremities of the land bore from West by North to East; the latitude by observation was 59° 1' North, longitude 221° 33' East. The place where the thip lay was called Tianna's Bay, in honour of that chief; he was indeed very much diffatisfied with the present climate, against the cold of which he could not protect himself, though he had as much cloathing on him as he could well carry, and was become very impatient to return to Owhyhee.

At fun-rise on the 6th it fell calm, and Wednesday 6 continued fo till eleven o'clock, when a light breeze sprung up from the South West.-At noon Cape Fair Weather bore North East by North, and Cross Cape South East by East, distant from the nearest

land

1788. land four miles, running in for Cross Sound. August. The latitude by account was 58° 10' North, and longitude 223° 15' East.—At three in the afternoon, being pretty high up the Sound, and furrounded with what appeared to be islands, as far as the eye could reach, the jolly-boat was hoisted out, and sent to discover if they were rocks or islands of ice. On her return, the account of the officer was, that the island he touched at was ice, as well as two or three other smaller ones which he had passed: concluding therefore that the islands on the outside of them might be ice also, they hauled close in with the shore, and fent the boat a head

> At fix in the evening a canoe from Cross Cape arrived along-fide the ship with one man, who came on board quite naked. On being presented with a jacket, a pair of trowfers, and an hat, he appeared to be very much delighted, and requested them to go in close with the ship, when he would shew them the village of which he was an inhabitant. He accordingly went a-head in his canoe, and led them in among a parcel of rocks, with only three or four

to found.

fathoms

fs Sound. ' North, three in up the appeared ild reach, nd fent to ds of ice. he officer was ice, aller ones therefore of them

close in

at a-head

om Cross with one ked. On a pair of ed to be l them to he would he was nt a-head among a or four fathoms fathoms water, fo that Captain Douglas thought it necessary to take the pilotage of August. the veffel upon himself; and as it was dark and hazy, he found it a matter of fome difficulty to extricate himself from his very unpleasant situation. However, at half past ten at night, they came to in seventeen fathoms water, over a rocky bottom.

Very early in the morning five canoes Thursday 7 came along-fide, when forty fea-otter skins and feveral cotfacks were purchased; but the natives here feemed to understand the value of their merchandize, and Captain Douglas was obliged to give them the price they demanded. By eight o'clock they had quitted the ship:—But it is impossible to take leave of them without mentioning a circumstance, which appears to be peculiar to this tribe of Indians; among whom the women possess a predominant influence, and acknowledged fuperiority over the other fex: -of this they gave a very striking example.

One of the chiefs having unintentionally interrupted a canoe, in which was a woman, from coming close to the ship, she seized a paddle, and struck him so violently with it on the head, that he was almost disabled from

1788, August.

from employing a similar instrument, to ward off the blows which followed. In this manner they continued their contest, she in striking, and he in defending himfelf, for near half an hour; when Captain Douglas, in order to put an end to this fingular fray, fired a musquet over their heads, with concomitant figns of his displeasure, but without effect. For the woman now stepped into the canoe of the man, who appeared to be in a state of complete humiliation, and pulling out a knife from fome part of her dress, she spoke for some time, and then cut him across the thigh. Though the blood gushed in streams from the wound, she was about to repeat her violence, when Captain Douglas interfered in such a manner as to oblige this vengeful dame to return to her own boat, and give the bleeding object of her vengeance an opportunity to paddle away to the shore. During the whole of this engagement, if it may deferve that name, not one of the men dared to interfere; nay it appeared that they were in such an entire state of submission to female controul, that they could not dispose of a skin till

till the women had granted them the neceffary permission.

1788. August.

As these people had disposed of all their skins, at noon Captain Douglas made fail to the South East, with the wind from the North West. The observed latitude was 58° 02' North, and longitude 223° 26' East. The weather was now moderate and fair, and they kept a good look out at the masthead for canoes or smoke. At seven in the evening a canoe was feen approaching the thip, which foon after arrived with two large otters and one small one, just killed, which were purchased. The man on board the canoe gave them also to understand that more skins would be brought in the morning. They, therefore, at eight o'clock, ran into twenty-three fathoms of water, and dropped the best bower; bottom, sand and shells.

At sun-rise eight canoes came along-side, when sifty-six sea-otter skins were purchased, some of which were already formed into dresses. At eleven o'clock they weighed anchor and made sail, running along the shore, to the South East. The extremities of the

land bore from West South West, to South

an-

South

of a skin till

ment, to

wed. In

r contest,

ing him-

1 Captain

o this fin-

eir heads,

spleasure,

man .now

who ap-

humilia-

rom fome

ome time,

. Though

he wound,

ice, when

ch a man-

ame to re-

e bleeding

rtunity to

the whole

serve that

to inter-

re in fuch

male con-

South by East, off shore about three or four 1788. August. miles. At noon the observed latitude was 57° 38' North, longitude 224° 15' East. The weather continued moderate, with the wind from the North West. At two in the afternoon they faw a large bay, but being close in with the land, and there being no appearance of inhabitants, they tacked and Saturday 9 stood out. At ten it fell calm, and continued fo till noon the next day, when it was fo hazy as to preclude making an accurate obfervation. The bay they left the preceding evening bore North North East, off shore about two leagues. At three in the afternoon a fresh breeze sprung up from the Westward, and perceiving a bay which bore East off the ship, they hauled in, to see if there were any inhabitants; but not discovering the least figns of any, they hauled out again, and shortened fail for the night, not wishing to run on, lest they should pass any of the inhabited parts of the coast, and of course lose the advantage of trading with the natives.

on deck all their bread to dry. At noon
Mount Edgecombe bore North West by
West

ree or four titude was 15' Eaft. , with the two in the but being being no acked and continued it was fo curate obpreceding off shore the afterfrom the vhich bore to fee if t discoverauled out ight, not d pass any ft, and of with the

and got At noon West by West

West half West; the extremities of the land also bearing from North West half West, August. to East South East, distant off shore four miles. The observed latitude was 59° 19' North. From a medium of several distances of the fun and moon, the longitude was 224° 50' East of Greenwich.—At eight in the evening, it blowing fresh, they reefed the top-sails and shortened sail for the night, two small islands bearing from the ship South by East half East. The extremities of the land bore from North West by West half West, to South East by East, distant from the shore five leagues.

Early in the morning of the 11th they Tuesday 12 made fail for the land, and at noon it was distant about eight or nine leagues. The observed latitude was 55° 21' North, and the longitude 225° 57' East. A brisk gale fpringing up from the Northward and Westward, at three o'clock in the afternoon they ran across the mouth of a large bay which forms two capes. The fouthern one was called Cape Adamson, and is high, bluff land, lying in the latitude of 55° 28' North, longitude 226° 21' East. The other to the North was named Cape Barnett. It is low

towards the sea, but rises gradually within 1788. August. land to a confiderable height, and is in the latitude of 55° 39' North, longitude 226° 04' East.

> Having run a confiderable way up the bay, they entered the mouth of a strait pasfage, not more than half a mile across from shore to shore, steering North: by the number of whales which were blowing a long way within the passage, it was evident that there was plenty of water for the ship. At eight o'clock in the evening they dropped the best bower in seventeen fathoms, with a fandy bottom, about half a mile from the The ship was now entirely landlocked, except at the entrance; and her prefent situation was named Sea-otter Harbour, from the great number of those animals which were in the water. They were as thick as a flock of ducks; and the man at the mast-head taking them for rocks, and calling out accordingly, occasioned a considerable impediment in the course of the ship.

Early in the morning of the 12th, the Monday 11 . jolly-boat was dispatched to found, and the long-boat to look out for a watering

place.

tl tŀ

ſŧ

al

W

pa la

ca

ha

ally within d is in the de 226° 04'

ray up the Arait pasacross from the numing a long vident that e ship. At ey dropped ioms, with le from the rirely landand her preer Harbour, ofe animals ey were as the man at rocks, and

12th, the ound, and a watering place.

ned a confi-

rse of the

place. At nine the latter returned without having made the expected discovery. A very August. plentiful, as well as convenient run of water, was, however, foon after found by Captain Douglas on the opposite shore. He also saw many places where there had been fires, but no other traces of inhabitants.-In pulling up the bay he discovered a passage out to fea, and that it was an island where the ship lay: he is also clearly of opinion that the land which formed the straits to the Northward must consist of islands. - All hands were now employed in cutting wood, getting in water, or overhauling the rigging. Captain Douglas, therefore, took this opportunity of taking out the jolly-boat to explore the head of the straits; when, after pulling three or four hours, he faw two arms, one stretching towards the North, and the other about East South East. By the number of whales which he faw blowing in these different branches, he concluded there must be passages out to sea through both of them. He landed at feveral places, and faw fpots where fires had been made, as well as boards for canoes; but no other figns whatever of inhabitants. At seven in the evening he re-Vol. II. T. turned

1788. turned on board, and gave orders to get under way. At eight they steered through the mouth of the straits; Cape Barnett bearing South West by West half West, and Cape Adamson South by West half West.

They had light winds from the Northward till nine in the morning, when it freshened up. At noon the former Cape bore North West by West, and the latter North West. The appearance of a large bay bore North by West half West; a small island, about two miles in circumference, South South East, distant seven or eight miles. It was now named Douglas Island; and there are two or three small, low and rocky islands lying off its North and South ends: It is very high, and covered with verdure, and may be seen at the distance of sixteen or seventeen leagues. It lies ten leagues from the main land, in the latitude of 54° 58' North, and longitude 226° 43' East. tween this island and the main there is another of lesier extent, which is rocky, barren, and almost level with the water. Between these two islands they steered their course by compass, East South East, but could get no foundings with fifty fathoms

of

fto

th

an

go

ha

fro

No

obi

and

lun

ed through rnett bear-West, and alf West. the Northen it fresh-Cape bore atter North ge bay bore mall island, nce, South ight miles. fland; and w and rocky South ends: ith verdure, ce of sixteen

ers to get

ten leagues de of 54° 58' East. Bein there is h is rocky, the water. Reered their h East, but fty fathoms

of line. At three in the afternoon they had a steady breeze from the Westward, with August. clear weather, when they passed Douglas Island; but as they were steering in for a bay which bore North East by North, there came on a very thick fog. At half past four, they were visited by two canoes, who appeared to have come out of the bay for which the Iphigenia was steering. Twenty-six seaotter skins made in dresses, and some birds, were now purchased of their visitors, who were fond of iron and beads, and were fatisfied with any quantity that was offered to them.

At one in the morning it blew a stiff gale, Thursday 14 with thick and foggy weather; and they stood off South South West till four, when they have to. At nine the fog diminished, and they made sail in shore. At ten they got fight of Douglas Island, West by North half North. At noon the main land extended from East by North, to North West by North, distant four leagues off shore. The observed latitude was now 54° 43' North, and the longitude, as reduced from the last lunar observations, 227° 37' East. They continued steering in for the bay which was feen

1788.

1788. feen the preceding evening, and at two in . August. the afternoon they got within a small island that lies a quarter of a mile from the main land. Here it fell calm; and a chief, with two large canoes, each containing between thirty and forty people, came along-fide, finging a general chorus of no unpleasing effect. As the tide was adverse, the ship was driving down very fast towards the island which was under her lee. The chief was therefore defired to lay hold of a rope, and tow the ship higher up the bay, which was immediately done; the natives in the canoes continuing their fong as they proceeded. At three they dropped anchor in twenty-three fathoms of water, with a bottom of fand and shells.

The Western point of land which forms the bay, bore East South East, and the Eastern point, East North East; so that a ship lying there is only exposed to four points of the compass;—that is, between East South East and East North East: she will be land-locked every other way about a mile from the Western shore. It was now named Port Meares. The latitude of the ship at anchor was, by several observations,

54°

ot

th

D

fu:

Wa

eve

No

of

of

ing

ufu

fift

the

at two in mall island n the main hief, with ig between along-fide, unpleasing

wards the The chief of a rope, bay, which ives in the they proanchor in

with a bot-

, the ship

hich forms t, and the ; so that a sed to four s, between East: she way about It was now ude of the oservations,

54° 51' North, and longitude, according to the result of several distances of the sun and August. moon, 227° 54' East of Greenwich.

In Port Meares there are two large arms or branches of the sea; the one turns North North East, and the other about North North West, which Captain Douglas supposes to have a communication with Sca Otter Sound. During this and the two Friday 15 following days, they purchased several sea- Saturday 16 otter skins or nickees, as the natives called them. They obtained upwards of fixty cotfacks from this tribe, which Captain Douglas represents as the most liberal, unsuspicious and honest Indians he had ever know.

· They had now light winds from the West- Sunday 17 ward, with very pleafant weather. In the evening of the 17th the natives of the Northern or North North Eastern branch of the fea, made a large fire to give notice of their approach; and at one in the morn- Monday 18 ing they came along-fide, finging in their usual manner as they approached the ship. -Of these people they purchased between fifty and fixty skins made into dreffes, and the best they had yet seen.

L₃

On

1788. August. Wednefdayzo

On the 20th having invited three of the chiefs to dinner, they made Captain Douglas understand that they had disposed of all their nickees: but that if he would return with plenty of beads and iron, they would be prepared with a fresh quantity sufficient for his demands. They then took him on deck, and pointing out to sea, made signs that the nickees came from thence. Though there was no land to be feen, as the coast took an Easterly direction from Port Meares, at three in the afternoon they weighed and made fail, seering out to sea South East, with a fresh breeze from the Westward,-After running fix leagues, they saw land, bearing from East South East, to South West, distant about twelve leagues .- At nine it came on thick and hazv weather, when they have the ship to, with her head to the Northward and Westward.—During the night they had foundings from fixty to eighty fathoms, with a fandy bottom.

Thursday as

At eight in the morning of the 21st, it cleared up on the opposite shore, so that they had a sight of the land which forms Port Meares, bearing North North West, distant nine or ten leagues. They then wore and made sail to the South East. At

noon

tl

0

le

di

noon they were close in with the land, which extended East by North half North, August. to West by South. The observed latitude was 54° 06' North, and the longitude 228° 4' East. They now run along the shore, with a steady breeze from the Westward, towards a bay to which the natives had pointed. At two they faw a thick fmoke at the bottom of it, when they run into eleven and nine fathoms of water.-At half past two a thick fog coming on, and land feen from the mast-head, trending due North, it was determined to discover if there was any passage, or if the land that was feen joined the main. At a quarter before three o'clock, as no canoes came off, they fet a press of fail, and steered for the bluff high land that bore North. At five it cleared up, fo that they had a fight of both sides, as well as of a fandy spit, level with the water, which ran to the Northward, as far as the eye could reach from the mast-head. At seven they had a stiff gale, and saw the end of the low spit of fand. At eight they hauled round the point, when it was discovered that the land did not join the main, but formed a large island, which took a Southerly direction. -

L 4

Arter

n Douglas sed of all ald return ney would fufficient ok him on nade figns . Though the coast rt Meares. ighed and outh East. estward,faw land. to South gues .- At weather, h her head -During

ree of the

bottom. he 21st, it e, so that ich forms rth West, hey then

from fixty

East. At noon 1788. After rounding the fandy level, they came August. to regular foundings of ten, eight and seven fathoms of water about three or four miles from the island, the extremes of which bore from North by West, to South East by East half East.

Saturday 23

At fix in the morning of the 23d, feeing no appearance of inhabitants, they weighed anchor and made fail, standing to the South East, having land on both sides. The fandy point that was passed on the preceding evening, was named Point Rose. It lies in the latitude of 54° 18' North, and in the longitude of 228° 39' East.—It was now discovered that this was a large strait, and an island of great extent, where the anchorage is good, and which, to all appearance, affords feveral harbours on the Northern and Eastern sides. On the former there is a certainty of meeting with inhabitants; and, in all probability, with abundance of The centre of the island lies in the latitude of 53° 85' North, and in the longitude of 228° 54' East.

At noon they had light winds and calms, with clear weather, the extremes of the island bearing from North North West,

m

H

fe

CC

h

Vä

if

they came and feven four miles which bore a East by

3d, feeing y weighed the South The fandy ding evenlies in the the longiow discoit, and an anchorage arance, aforthern and there is a habitants; undance of lies in the

and calms, nes of the rth West,

the longi-

to South half East, and those of the continent from East by South, to North North August. East: distance of the coast nine leagues, and from the island about eight or nine leagues. The latitude, by observation, was 53° 55' North, and the longitude 229° 30' East.—The variation, per medium of fix azimuths, 17° 43' East; per amplitude, 17° 59'.

At nine in the morning of the 24th, the Sunday 24 longitude, from the medium of feveral diftances of the fun and moon, was 230° 16' East of Greenwich.—From nine till noon the weather was calm and clear, when the bearings of the land were as follows:-The extremities of the continent bore North West by North, half North, to East by South; a fmall bluff island, lying off the main, bearing North by West, distant ten leagues, and the extremities of Charlotte Island from West to South.

I shall here take the opportunity of obferving, that ships which arrive early on the coast, when they must expect to meet with heavy gales of wind, will find it their advantage to make the South end of this island, and to enter the straits in the latitude

1788.

tude of 52°, and the longitude of 229° 30'. 1788. August. when they will find shelter either in the island or on the continent.—It may be also added, that as ships which are returning from the North at a late period of the seafon, are liable to be blown off the coast, it would be advisable for them to make Douglas Island, and enter the straits in the latitude of 54° 30', and longitude 226° 30', when they will find good anchorage, as well as inhabitants, on the North side of the island. On the continent they will also have the advantage of Port Meares and Sea Otter Sound, besides several other bays which have not yet been explored, between 56 and 54 degrees of North latitude.

Monday 25

On the morning of the 25th they had lost fight of land, and, as the change of the moon was approaching, when a gale of wind might be expected, which, perhaps, would have obliged them to run immediately to the Sandwich Islands for a supply of provisions, it was resolved to steer at once for Nootka Sound, without encountering the land again, in order to add to their stockof furs.

Tuesday 26 On the 26th, at half past nine, their longitude, from a medium of several dis-

tances

rit

tances of the fun and moon, was 132° 38' 1788. East of Greenwich, with a strong gale, August. steering East North East; and at noon their latitude was, by observation, 49° 42' North.

At eight in the evening they were close in with the entrance of Nootka Sound, when it fell calm, and the tide setting out, they dropped the best bower anchor in twenty-three fathoms water.

At seven on the morning of the 28th, Thursday 28 a light breeze springing up from the Westward, they got under way, and stood in for the Sound; and before noon the Iphigenia, with her crew in good health and spirits, joined the Felice in Friendly Cove.

CHAP.

returning of the seahe coast, it make Douin the lati'3c', when as well as the island.
have the Sea Otter
ays which seen 56 and hey had lost

f 229° 30',

ner in the

nay be also

ge of the ale of wind aps, would ately to the provisions, for Nootka land again, rs.

ine, their everal diftances 179

1788. OCTOBER.

CHAP. XXIX.

The Iphigenia and North West America leave Nootka Sound .- Arrive off Mowee, one of the Sandwich Islands .- Tianna receives his Brother on board.—Arrive off Owhyhee.—A Vifit from the King.—Anchor in Karakakooa Bay.-Great Abundance of Provisions sent on board.—Ceremony of receiving Captain Douglas on Shore. - The NORTH WEST AMERICA parts from her Cable.—The King's Divers affift in recovering the Cable.—The IPHIGENIA parts from her Cable.—Suspect the Natives of this Act of Treachery.-The Divers again employed, and recover the Cable, &c .- Tianna leaves the Ship, to settle in Owhyhee .- An Account of the late Change in the Government of that Island, &c.

Monday 27 THE Iphigenia remained in Friendly
Cove after the departure of the Felice,
till the 27th of October, the interval of
which was employed in fitting the North
West America for sea, and making such
other

AMERICA off Mowee, Tianna re--Arrive off g.—Anchor bundance of mony of repore. — The ts from her in recoverparts from of this Act in employed, anna leaves An Account nent of that

n Friendly the Felice, nterval of the North king fuch other other preparations as their approaching voyage rendered necessary .- At noon on that DECEMBER. day they quitted Nootka Sound, and proceeded on their way to the Sandwich Islands: and as nothing particular happened in the course of it, but a scarcity of provisions, which occasioned a very short allowance, we shall at once suppose the Iphigenia and her confort to be in fight of Owhyhee; which welcome object presented itself to the crews of both vessels at day-light in the morning of the 6th of December:-the Saturday 6 West end of that island then bore South South West, three quarters West, distant nine or ten leagues; and the Island of Mowee bore West, distant seven leagues. The wind having drawn round to South South West, occasioned them to run over to the South East side of Mowee.

Tianna, whose impatience fince the Iphigenia left Samboingan, had fometimes broke forth into the violence of anger, and might have been expected, on approaching his native country, to have assumed the shape of the most violent joy, became grave and thoughtful; and any occasional eagerness which animated his looks and actions, when they

1788.

they drew nigh to the Sandwich Islands. DECEMBER. rather implied the anxiety of expectation. than fensations of pleasure. - He knew enough of the situation of his country to cause a very powerful contest between hope and fear in his bosom; and those apprehenfions of danger which weighed nothing with him when failing over distant seas, feemed, in some degree, to oppress his spirits, when he was about to encounter it. It was certainly a period of the most painful suspense, as he was uncertain whether the treasures he possessed would be employed to elevate him into consequence, or to purchase his safety;—whether they would be allowed to enrich himself, or seized, to form the wealth of others.—He had left his island in a state of peace, but he had every reason to fear that he should find it in a state of war; or at least under the government of an usurped power, which he could not for a moment suppose would be friendly to him.-Such appeared to be the state of Tianna's mind on arriving among his native islands.

We had no fooner appeared off Mowee than a great number of canoes came off with hogs, yams and plantains.—On this fide

of

of the illand there is a large town, the residence of Titeeree, the fovereign of Mowee, DECEMBER. who was at this time on a visit to Taheo. king of Atooi, in whose absence the government was left to the care of Harwallenee, brother-in-law to Tianna, of whose arrival he was no fooner informed, than he ordered a present of hogs for the ship; but before it arrived Tianna had observed his brother on shore, and having dressed himself in his best apparel, defired that a message might be fent to invite him on board.—On his arrival they met as brothers should do after a long separation; the whole of their conduct to each other was affectionate; -they melted into tears, and almost drew the same from the eyes of those who beheld them.—After their first emotions had subsided, the chief requested Captain Douglas to remain with him for a few days, and engaged to fupply him with any quantity of provisions that might be demanded; but as he faw no place where they could come to an anchor in fafety, the furf at the fame time beating with great violence, and an heavy swell with the wind blowing in shore, Captain Douglas

of

ich Islands.

expectation,

- He knew

country to

tween hope e apprehen-

ed nothing

istant seas,

ess his spicounter it.

most painin whether

be employ-

ence, or to

they would

r seized, to

had left his e had every

it in a state

ernment of

ld not for a to him.—

f Tianna's

off Mowee

ne off with

this fide

ve islands.

1788. Douglas was under the necessity of decli-

Tianna being extremely anxious to visit Owhyhee, they wore, and stood at noon for the North West point of that island.

Sunday 7

At noon on the 7th, a canoe from Owhyhee came along-fide, with a friend of Tianna, who had heard in the course of the night, from Mowee, of his arrival. — In the afternoon several relations of Abinui came on board, and in the evening Tianna dispatched a friend to Tome-homy-haw, to give him notice of their approach.

Monday 8

On the following morning a great number of canoes came off from Toe-yah-yah Bay, with hogs, fowls, and taro-root.—The winds were light and variable, and the latitude, by observation, 20° 11' North. At sun-set the extremes of Owhyhee bore from North to South by North, distance off shore three leagues.

an

tw

ad

011

fev

CO

tai

an

At two in the morning there was heavy rain, with thunder and lightning. At daylight they had loft fight of the North West America; but at nine saw her close in shore. At eleven they have to till the schooner came up. At noon they were only four miles

y of decli-

us to visit t noon for

om Owhyond of Tiurfe of the rival. — In of Abinui

ing Tianna ny-haw, to

great numoe-yah-yah
root.—The
and the laNorth. At

bore from

ce off shore

was heavy
g. At dayIorth West
se in shore.
e schooner

only four miles miles off shore, and the observed latitude 1788. was 19° 44' North. In the afternoon se-December. veral of Tianna's relations came on board; and so liberal was he disposed to be to them all, that if he had not been checked in his generosity, the whole of his treasure would have been at once divided among them. The King also sent a present to Captain Douglas, accompanied with a message that he would pay him a visit as soon as he had come to an anchor in the bay.

The current having fet them a confider-Wednesday 10 able way to the Northward, at day-light they made fail for the bay; and at noon the latitude, by observation, was 19° 35' North. Tianna now dispatched one of the chiefs who had come to welcome his arrival, to invite the King to come on board; and at two in the afternoon he made his appearance in a large double canoe, attended by twelve others of the same fize, beautifully adorned with feathers. As foon as he came on board, Captain Douglas faluted him with feven guns. After crying over Tianna for a considerable time, the King presented Captain Douglas with a most beautiful fan, and two long-feathered cloaks. The light Vol. II. \mathbf{M} winds




IMAGE EVALUATION TEST TARGET (MT-3)



Photographic Sciences Corporation

23 WEST MAIN STREET WEBSTER, N.Y. 14580 (716) 872-4503

OTHER RELEASED TO THE RELEASED



1788.

winds and number of canoes hanging on the ship, prevented her from making any way through the water; so that it became a matter of necessity to request his Majesty to taboo the ship, with which he readily complied, desiring permission, at the same time, for himself and several of the chiefs sleep on board.

Thursday 11

They continued working into the bay till two o'clock in the morning; when they dropped anchor in twenty-one fathoms water, at the distance of three quarters of a mile from shore. The King professed the warmest friendship for the Captain of the Iphigenia,—declared that the island should belong to him while he remained there,and, to prove the fincerity of his regard, exchanged names with him. But however flattering all these attentions might be, Captain Douglas thought it not impossible but that some attempt might be made to seize the schooner, as she appeared to be small, and her crew few in number; he therefore, in the evening, carried the King on board the North West America, when by faluting him with all her guns, and other explanations concerning the possibility of defending es hanging on m making any that it became est his Majesty which he readily on, at the same ral of the chiefs

g into the bay till ing; when they one fathoms waree quarters of a ing professed the e Captain of the the island should remained there,ity of his regard, m. But however ns might be, Capot impossible but be made to seize ared to be small, umber; he thereried the King on merica, when by r guns, and other e possibility of defending fending her, when attacked, by retiring to close quarters, the difficulty of getting pol- December, session of her must have appeared very evident to the royal visitor. When, however, Tianna explained to him the manner and time in which she was built, he intreated that a carpenter might be left at Owhyhee to affift Tianna in forming such another; and, indeed, so earnest were the requests of them both on this subject, that it was necesfary to make fomething of a conditional promise, at least, for their present satisfaction.

On the morning of the 12th the Cap- Friday 12 tains of both ships accompanied the King. and Tianna in the jolly-boat, on shore. They were met on the beach by three priefts, who chaunted a kind of fong, and presented a small hog and cocoa-nut; the former of which was given by the King to Captain Douglas .- This ceremony continua ed about ten minutes, after which they were introduced into a large house spread with mats, and a kind of party-coloured cloth; when, after the repetition of these ceremonies, and the priest had chaunted a third fong, two baked hogs were brought in, of which the English gentlemen alone M 2 eat,

1788. eat, and then proceeded to take a walk, in December. which they were not interrupted by a fingle person, as all the natives were subcoed on the occasion, and, of course, confined to their houses.

Nothing was feen in this little excursion worth a repetition, but a clump of cocoanut trees, whose trunks were pierced by. the balls of the Resolution and the Discovery. It being extremely hot, they returned and dined with the King, on fresh fish and potatoes. - The other chiefs fat at some distance during dinner, and then made their meal on roafted dogs, taro-roots and potatoes: as at this feafon of the year even the chiefs are forbidden to eat hogs and fowls, from the King down to the lowest Erec. In the evening the King and Queen returned with Captain Douglas on board the Iphigenia, as they considered it to be a luxury of no common description to sleep in his cot.

Saturday 13 This day was chiefly employed in killing and faiting down the hogs; but as the coppers on board for heating the water were very small, they made but slow progress in this necessary occupation.

At

take a walk, in pted by a fingle re tabooed on the onfined to their

little excursion clump of cocoawere pierced by. and the Discoot, they returned on fresh fish and s fat at some disthen made their o-roots and potahe year even the hogs and fowls, the lowest Eree. d Queen returned board the Iphiit to be a luxury n to fleep in his

pployed in killing ; but as the copthe water were flow progress in

At three in the morning of the 14th, the schooner came under the stern of the DECEMBER. Iphigenia, when Captain Funter gave the very disagreeable information that she had parted her cable. - After having moored her to the Iphigenia, Tianna was requested to go on shore, and entreat the King to send off his divers, in order to recover the anchor: and at eight o'clock he came off with them. The schooner having lain in thirty fathoms water, and not having lost more than three or four fathoms of cable, a very great depth must have remained for the natives to have explored, in order to fucceed in the business about which they were to be employed. The following ceremony, however, was to be performed, before they entered upon their fearch: -When their canoes were arrived at the place where the anchor lay, feveral calabashes with taro-root were presented by a chief to fix men, who employed about half an hour at the repast; when one of the chiefs who accompanied them gave three loud yells, and waved a piece of white cloth over his head; at this fignal the fix men plunged into the fea, and disappeared in a moment.—Four of the fix remained be-

At

M 3 neath 1788.

neath the water about five minutes; the DECEMBER. fifth continued about a minute longer, and when he came up was almost exhausted: two men immediately feized and dragged him to the boat: - In the mean time there was no appearance of the fixth, who was considered as lost, when he was seen near the furface of the water, but finking down again; three of the divers, however, plunged instantly after him, and brought him up, but in a senseless state, and with streams of blood issuing from his mouth and nostrils,-It was fome time before he was sufficiently recovered to inform them that he had not only got hold of the cable, but had cleared This man, according to the account of Captain Funter of the North West America, was beneath the water the space of seven minutes and an half. It appeared, however, that the anchor was in too great a depth of water to afford any prospect of its being re: covered.—These people were amply rewarded for their exertions.

Captain Douglas having given orders to right the anchor, thought it prudent to move further in towards the village of Kowrowa, and dropped anchor in twenty fathoms water, about e minutes; the ute longer, and most exhausted; zed and dragged mean time there fixth, who was ie was seen near ut finking down lowever, plunged rought him up, with streams of h and nostrils.was sufficiently that he had not but had cleared o the account of h West America, pace of feven mieared, however, great a depth of t of its being re:

given orders to prudent to move ge of Kowrowa, y fathoms water, about

e amply reward-

about a quarter of a mile from the shore; __ 1788. but, finding it to be bad ground, a warp was DECEMBER. run out, and the ship hauled into fourteen fathoms water.

At day-light the jolly-boat was fent to Menday s found, when, on its being discovered that the ground was by no means clear of the coral rock, on the Kowrowa side, they weighed anchor, and warped the ship opposite Sandy Bay, on the Karakakooa side, where they dropped the bower anchor in twenty fathoms water, with a bottom of grey fand; the two points which form the bay, bearing West half North, to South one quarter West, distant off shore about one mile. The evening was employed in killing and falting provisions.

Tianna had now determined to remain at Owhyhee, as Tome-homy-haw had given him a large tract of land in that island, where he would live in a state of honour and security, which the reigning distractions and jealousies of the government of Atooi would have denied him: besides, it was a matter of no great difficulty to get his wife and the rest of his family from thence to his new

fettlement.

M4

The

1788.
DECEMBER.
Friday 19

The weather having been very fqually to the Westward for some days past, Captain Douglas was apprehensive of a gale of wind blowing from the fea; he was therefore determined to get under way, and go in fearch of some place, among the other islands, where the vessels might lie in safety.-In the morning, therefore, they unmoored the ship, but in heaving the small bower they found the cable had parted.—On the very instant this discovery was made, the King and his chiefs fecretly quitted the ship and paddled hastily to the shore.—As the clinch was cut, to all appearance by design, there was little doubt on whom to fix the mifchief: Tianna, therefore, was fent to inform the King of the circumstance, as well as the suspicions connected with it, and that if the anchor was not found, his town should be blown about his ears.—This threat had the defired effect, for in a short time Tianna returned with a party of divers, who, after a repetition of the ceremonies already described, leaped into the water and disappeared.—The longest period which any of them remained under water was four minutes, but no anchor was to be feen .--They very fqually to s past, Captain a gale of wind as therefore deand go in fearch e other islands, e in safety.-In y unmoored the mall bower they .-On the very made, the King ted the ship and .—As the clinch by defign, there to fix the mifwas fent to innstance, as well with it, and that his town should This threat had ort time Tianna vers, who, after nies already deater and disapwhich any of r was four mito be seen.-They They were sent down a second time with 1788. the same success.—At length the buoy-rope December. was hooked with a small grapnel, so that the divers had now no excuse whatever as to the uncertainty where the anchor lay; accordingly two of them went down with a three and half inch rope, and bent it in twenty fathoms, as well as if they had been on shore, so that this important object was fortunately recovered; the loss of which would have been very distressing, as they had only one bower left, and an heavy sheetanchor, but without any cable of sufficient strength to bring the latter to the bows.

In the morning they had light breezes saturday are from the land, and as they were heaving up the anchor, in order to get an offing, an heavy squall appearing to be brewing from the Westward, the King, accompanied by Tianna and several chiefs, came on board; but the former, when he found that we shot out from the bay, thought it time to depart, and accordingly left the ship, attended by upwards of an hundred canoes.

As foon as they had got an offing, they have to, and the squall clearing away, Tianna's treasures were ordered to be brought upon

1783. DECEMBER,

upon deck.—They confifted, of faws of different kinds, gimblets, hatchets, adzes, knives and choppers, cloth of various fabrics, carpets of several colours, a considerable quantity of China-ware, and ten bars of iron.-These riches, for such they may be truly denominated to the owner of them, were not to be trusted in one bottom; and as there yet remained about the ship several double canoes that carried each from forty to fifty men, his trunk was handed into one. of them, the bars of iron into another, and so on, till he had no less than five canoes charged with his treasure, which was securely lashed to them.—Tianna, after intreating Captain Douglas again and again to bring his family from Atooi to Owhyhee, took a most affectionate leave of him and the whole crew, who had fo long been his constant companions and friends; nor were the latter without their emotions of regard, when they faw the chief, whose amiable disposition and superior qualities had won their fincere esteem through the connection of a long and dangerous voyage, about to be separated from them.—As Tianna left the ship, accompanied by a numerous train ωf

of Ca gu chi No

bee had tain Eu Ow Cap plad

eve

of C

hap

just V tho and and the as I trio had

boa

Sinc

vs of dif-

es, knives

rics. car-

ble quan-

of iron.—

be truly

m, were

; and as

p several

rom forty

into one.

her, and

ve canoes

was fe-

after in-

ind again

whyhee,

n and the

his con-

were the

regard,

amiable

had won

nnection

about to

nna left

bus train

οf

of his relations in their respective canoes, 1788.

Captain Douglas ordered a salute of seven Dicimana.

guns, as a mark of esteem to that respectable chief, and immediately made sail to the North West.

Though feveral European vessels have been off the island, yet as the Iphigenia alone had anchored in Karakakooa-bay, and Captain Douglas and his people were the only Europeans who have ventured on shore at Owhyhee since the unfortunate death of Captain Cook, the changes which have taken place in the island since that lamentable event, as far as they came to the knowledge of Captain Douglas, may be considered, perhaps, as a matter of sufficient curiosity to justify a cursory mention of them.

Many of the chiefs whom Captain King thought proper to particularife, are no more; and among them the friendly Kaireekeea and the treacherous Koah:—but Eappo, the faithful Eappo, who may be remembered as having brought the bones of the illustrious navigator to Captain Clerke, and who had married Tianna's fifter, was now on board the Iphigenia, where he had lived ever fince her arrival off the island. As to the

TEVO-

1788. revolution in the government, the most December. accurate account, in the opinion of Captain Douglas, was as follows:—

About three years after the death of Captain Cook, Maiha Maiha, - for that was the name which Tome-homy-haw then bore,had occasion to send a message to the King Terrecoboo, who, for some reason which did not appear, thought proper to put the messenger to death.—But Maiha Maiha being a very powerful chief, and possessing a bold and active disposition, contrived to unite the greater part of those of his rank to join with him in forwarding his re-, venge. He, therefore, went immediately to the King, who became fo irritated by his provoking accusations, as to refent the infult by a blow. On this act, which we must fuppose to have been confidered as in the highest degree criminal in the King himself, the Chiefs of the island fat in judgment during three days, when it was determined by their councils, that Terrecoboo should A cup of poison, therefore, fuffer death. was instantly prepared, and being given to Maiha Maiha, was prefented by him to the King, who refused it twice; when being

obsessible obsessible

info

able

obood fucc ed K Such revo no c glas

ing c

be r his f he w few the

cum

blow

the most f Captain

of Capwas the bore,the King n which put the laiha beoffeffing contrived e of his g his reliately to l by his the inwe must as in the himfelf, dgment ermined thould erefore. given to to the n being

111-

informed that another and more dishonourable mode of punishment was at hand, and Dicinara. observing that an executioner stood by his fide, in a state of preparation to knock out his brains, the wretched fovereign, in an agony of despair, drank off the deadly draught, and in a few moments fell from his feat and expired.

The fame power which doomed Terreeoboo to death, deprived his fon of the royal fuccession, and Maiha Maiha was proclaimed King, by the name of Tome-homy-haw. Such was the most probable history of this revolution; -though the King himself took no common pains to perfuade Captain Douglas that Terreeoboo was poisoned for having encouraged the natives to the murder of Captain Cook.

Tome-homy-haw, however, appeared to be rather an object of fear than love among his subjects .- As far as could be observed, he was of a tyrannic disposition, and possessed few of those qualities which gain a sovereign the first of all titles,—the Father of his people. Captain Douglas mentions a cire cumstance which proves at least, that if a blow from the hand or a weapon was confidered

PECINEER. in the King, the same violence from the foot was, by no means, considered as partaking of the same criminal nature.—Some of the thiefs proposing, on seeing Captain Douglas shave himself, that the King should undergo the same operation, his Majesty thought proper to kick them all, one after the other, not only without fear, but without mercy.

Sanday 21

On the 21st the ships made sail for Mowee, with the wind from the South. At noon the observed latitude was 20° 36' North, distant from Mowee four miles. fresh gale springing up from the Southward, they ran up to the head of the bay, and had regular foundings from thirteen to five fathoms of water over coral-rock, with some fpots of fand, where they might have anchored with safety to their cables, if the wind had not blown so fresh on shore. They, therefore, hauled out of the bay, and steered for the West point of the island. At six in the evening, they dropped the small bower anchor in five fathoms and an half of water, over fand and shells, and moored with the stream anchor, halt a cable each way.

1

CHAP.

be

Se

to

to c

ancl

one

1788. Dicimbia.

CHAP. XXX.

Arrive off Woahoo .- Reception given by Titeeree, to Captain Douglas .- Quit Wonboo, and proceed to Atooi .- Anchor in Wymoa Bay .-Tabeo, the Sovereign, retires up the Country.—He returns, and visits the Iphigenia.— Captain Douglas cautioned of secret Designs against him .- Proceed towards Oncebeow .-Forced by contrary Gales to Woahoo .-Arrive in Tiroway Bay in Owbybee. -Friendly Condust of Tianna and the King .-Alliance entered into by the Princes of the neighbouring Islands .- The Assistance given by Captain Douglas to the Sovereign of Owbybee, and Tianna. - Description of Tiroway Bay. - Quit Owhyhee. - Dispute among the Seamen at Wymoa Bay .- Proceed to Oneebeow for Yams. - Quit the Sandwich Islands, to return to the North West Coast of America.

No material occurrence took place from the 21st, but an attempt of the natives to cut the cable while the Iphigenia was at anchor off the Island of Mowee, for which one of them received a very severe correction.

HAP.

nce even

the foot partaking

ne of the

in Dou-

g should

Majesty

one after

out with-

fail for

e South.

s 20° 36'

niles. A

uthward,

and had

five fa-

ith fome

have an-

, if the

e. They, d steered

At fix

he fmall

an half

moored

ble each

1788. tion.—They had continued, for several days,
December. to beat about in search of a good anchoring
Place; and on the 30th, they worked round
the South-East end of the Island of Woahoo,
and at eight in the evening were close in with

wednesdays: a large bay.—The following day at noon, on finding that the current set them down towards a shoal, which the sea broke over with great force, they made sail and pushed out from the land, when they had sive, sour, and three and an half sathoms of water, about sour miles from the shore. At sour in the afternoon they tacked and stood in, to try for anchorage; but the wind blowing too fresh on land, and a number of shoals and banks being under their lee, they were obliged to put about.

1789.
JANUARY.

Having stood off till four in the morning, the wind drew round to the Eastward, and brought clear, moderate weather. They were now informed by the natives that Titeeree, the King, lived on the East-side of the bay.—The jolly-boat was, therefore, fent to sound opposite a fandy bay, while the Iphigenia stood off under an easy fail. At noon the jolly-boat made signal for anchorage, when they accordingly run in and dropped

for several days. a good anchoring ey worked round fland of Woahoo, were close in with ng day at noon, t set them down ie fea broke over de fail and pushed ey had five, four, thoms of water, e shore. At four ked and stood in, the wind blowing number of shoals eir lee, they were

to the Eastward, te weather. They natives that Tithe East-side of was, therefore, sandy bay, while der an easy sail. de signal for aningly run in and dropped

dropped the stream anchor in eleven fathoms of water, over fand and shells, at JANUARY. the distance of about three miles from a village, and two from an high bluff land on the Eastern side of the bay. The two extreme points which form this large bay, bearing from West half North, to East South East. It is called by the natives Witetee. and the only good anchorage appears to be on the Eastern side: while the trade-wind blows, a vessel may ride in safety; but if the wind varies to the South East or West. it then becomes dangerous, on account of the number of shoals and banks which it contains.

After they had dropped anchor, Captain Douglas dispatched a present to the King, accompanied with an invitation to see him on board, and at four in the afternoon he paid a visit to the Iphigenia. The sovereign of Woahoo was saluted with the discharge of sive guns on his arrival on board, and a second present of adzes, choppers and knives was offered to him; when he readily promised that the taboo should be taken off the hogs, as far as it related to them, and that they should be plentifully supplied Voz. II.

1789. from the islands of Mowee, Ranai, Mo-JANUARY. rotoi, and Woahoo.

Friday 2

In the morning the King repeated his vifit, bringing a present of hogs taro-root and
potatoes, with a turtle, and some fish of
the trout kind.—Early in the afternoon he
went on shore, and soon after Captain Douglas followed him in the jolly-boat. He was
received very cordially by Titeeree, who
took him round the village, shewed him
several plantations, and conducted him to
some large ponds, which appeared to be full
of fish.—He mentioned also some others
where he had a quantity of turtle, and promised to bring one on board the next day.

Saturday 3

The next morning Titeeree visited the ship, with a present of a turtle and some hogs.—About ten o'clock a double canoe, schooner rigged, came round the East point of the bay. The natives were deceived as well as the people in the ship; for they all imagined it to be the North West America, which had not been seen for some days, till the canoe came within a short distance. She had got jib, main-fail and fore-fail as well as those of the schooner.

On

Fu poi wit

dur

at anc oth kind of v thei utm

be v cove hide tain resto them

prog

to h than fome condi ever,

prese

ai, Mo-

d his vi--root and fish of rnoon he ain Dou-. He was ree, who wed him d him to

ne others. and proext day. ifited the

to be full

and fome ole canoe, East point

eceived as r they all

America, days, till

ice. She l as well

On

On the 10th they were joined by Captain 1789. Funter, who had been beating off the West JANUARY. point of the island for several days past, without being able to join the Iphigenia.

Nothing of material occurrence took place during the time which the vessels remained at Woahoo, except the loss of both their anchors; which Titeeree, who, in every other respect, behaved with the greatest kindness, contrived, though it blew a gale of wind, to heave up and get a-shore, with their cables. As this was a loss of the utmost consequence, and, situated as they were, would have prevented their future progress, it became absolutely necessary to be very ferious in their endeavours to recover them. The King did not attempt to hide the theft; and the people whom Captain Douglas sent to him to demand the restoration of the anchors and cables, saw them lying in his house.-Indeed, they seem to have been taken with no other view than to compel Captain Douglas to leave fome of his armourers at Woahoo, as the condition of their being restored. However, the anchors, &c. were regained, on presenting the King with a pistol, a mus-

N 2

1789. quet, and a small quantity of ammunition;

JANUARY. accompanied also with some very necessary

menaces, that if he did not restore the articles he had taken, his town should be laid
in ashes.

After having laid in such a stock of provisions as it was in their power to purchase, and having filled some casks with water, at half past five in the afternoon of the 25th, the two vessels got under way, and stood out of the bay. At noon of the sollowing day, the observed latitude was 21° 23' North; and the extremities of Woahoo bore from East by South, to North West by North, distant from shore about four miles.

Monday 26 At two in the afternoon of the 26th, they faw the island of Atooi, bearing West by North half North; and in the course of the night had a strong current setting against them, with the wind from the Westward.

Thursday 19 At noon of the 29th, they dropped anchor in Wymoa Bay, in twenty-three fathoms of water, over a muddy bottom:—The two extreme points which form the bay, bearing from East South East, to West North West. The Morai on shore, bore North East half North.

On

No

the

drea

who

one

thin

that

muc

mef

heo,

tion,

moa

were

for v

man

inch

an h

bitan

fugge

muel

Capt

vouri

great

one o

fmall

the arbe laid of prourchase, water, of the ray, and the fol-15 21° 23' Woahoo West by ir miles. ie 26th, ing West course of g against lestward. d'anchor fathoms The two bearing th West.

inition:

eceffary

On

East half

On the arrival of the Iphigenia and the North West America off the island, Taheo, JANUARY. the King, and all the chiefs, had gone to a confiderable distance up the country, dreading the effects of Tianna's anger, who, they had been informed, was on board one of the veffels, and had tabooed every thing on shore: but as it was understood that the chief, whose vengeance was so much dreaded, had been left at Owhyhee, messengers were immediately sent after Taheo, who in consequence of this information, returned in about three days to Wymoa; and on his arrival, several canoes were fent off with hogs, potatoes and yams, for which a most exorbitant price was demanded. A couple of hatchets, or eighteen inches of bar iron, was expected even for an hog but of a middle fize. This exorbitant disposition arose principally from the fuggestions of a boy, whose name was Samuel Hitchcock, who had run away from Captain Colnett, and was become a great favourite with Taheo himself .- Indeed, so great was his influence with the King, that one of the natives having stolen from him a fmall piece of cloth which he wore round $\cdot N_3$

his middle, Taheo ordered the culprit to be JANUARY. purfued to the mountains, whither he had fled, and when the wretched creature was taken, both his eyes were torn from their fockets, a pahoo was then driven through his heart, and his flesh stripped from the bones, as a bait for sharks.

> But though Taheo returned to Wymoa, he was by no means without apprehensions as to his fafety; nor would he accept of Captain Douglas's invitation to come on board the Iphigenia; feigning, as an excuse, that he had been ill used by the crew of a ship some time before. This alarm, indeed, in a short time subsided, and he paid his occasional visits to the ship, and a friendly communication, at least to all appearance, took place between the natives and their European visitors.

> At the same time, it was hinted to Captain Douglas to be continually on his guard against the designs of the King, and of Abinui his minister; and he was also informed of a poisonous root well known to the inhabitants of the Sandwich Islands, which when ground to powder, might be eafily scattered about the ship, or thrown upon their

thei who that be the Dou muc Tah prec his poife that

B whic no n fome ties, confi in tl whic dition fore of and a and f accon Owh

he 1

rit to be he had ture was m their through rom the

Wymoa,

hensions ccept of come on n excuse, ew of a , indeed, d his ocfriendly pearance, ind their

to Capnis guard l of Abiinformed o the in-, which be easily vn upon their

their cloaths, without being observed, and whose power is of such a deadly nature, JANUARY. that if the smallest quantity of it should be inhaled by the mouth or the nostrils, the consequence is immediate death. Captain Douglas, therefore, though he did not very much suspect any murderous intention in Taheo, or his people, thought it a prudent precaution, at all events, to make known his intention, if any attempt was made to poison any of the provisions fold to them, that he would not leave a native alive whom he should find within his reach.

But though the quantity of hogs and roots which they could obtain at Atooi, were by no means equal to their expectations, or fometimes even to their immediate necessities, opportunities were taken of doing confiderable fervice, by making fuch repairs in the fails, cordage, and other articles, which were effentially necessary to the condition of both the vessels. It was therefore determined to proceed to Oneeheow; and a's Namitahaw, with fix of his relations, and four women, expressed their wishes to accompany Tianna's wife and child to Owhyhee, he took them all on board, in the

1780. expectation that they would be of very great service to him in procuring such provisions as he wanted, in the island he was

proceeding to visit.

At two in the afternoon of Wednesday, Vedneíday i 8 the 18th of February, both vessels got under way; and at fun-fetting, Wymoa Bay Thursday 19bore North East. At noon of the following day, the South West end of Onecheow bore. West, at the distance of one mile, But strong gales coming on from the North West, and finding that they drove a considerable way to the Southward and Eastward of Oneeheow and Atooi, and there being every appearance that the wind would continue to the Westward, Captain Douglas determined to run over to Woahoo, in order to get a fresh supply of provisions, as they had killed their last hog. Accordingly on

Saturday 21 Saturday the 21st, at four in the afternoon, a fresh gale springing up from North North West, they bore away for Woahoo. At

Sunday 22 noon on the following day, they past the Western point of Witetee Bay, the soundings being from fourteen to three fathoms of water, and distant five or six miles from the shore. Captain Douglas observes that

this

this enco lies long

In to th nine, the p price dispo of th fidera thofe cles, that to be cessai

> A Wef tain casion hope reaso

> A bore by S leagu

f very h prohe was

nesday. got unoa Bay followecheow e mile, e North a cond Eastid there d would Douglas n order as they ngly on ernoon, h North po. At

bast the foundfathoms es from es that this this shoal runs out further than any he had encountered among these islands, and that it FEBRUARY. lies in the latitude of 21° 22' North, and the longitude of 202° 15' East of Greenwich.

In the morning of the 23d, they came Monday 23 to their former anchoring ground; and at nine, Titeeree came on board, and some of the passengers having informed him of the price paid for provisions at Atooi, he was disposed to imitate the exorbitant demands of the neighbouring island; and no inconsiderable quantity of powder and shot, for those were now become the favourite articles, was demanded for a fingle hog; fo that very peremptory methods were obliged to be employed in order to procure the necessary supplies.

A fresh breeze springing up from the Tucsday 24 Westward about noon, on the 24th, Captain Douglas embraced the favourable occasion to get over to Owhyhee, where he hoped to find greater plenty, and more reasonable demands.

At noon on the 2d of March, Owhyhee Monday 2 bore from North half West, to South East by South, distant from the shore about two leagues; and very shortly after Tianna came

on

1789. MARCH.

on board from a part of the island called Toce-Hye, — and when he had indulged himself for some time in the oppressive joy of yearning nature at the fight of his wife and child, he conducted the ship into a bay called by the natives Tiroway; and at four in the afternoon, they anchored in fixteen fathoms of water, over a fine fand, the two extreme points bearing from South South East half East, distant from the shore about a mile and an half. In the evening, by the provident care of Tianna, they received a considerable quantity of refreshments. Early next morning the jolly-boat was fent to found the bay, when good ground was found all across it, from fourteen to twenty-two fathoms of water, over a fine brown fand.

Tuefday 3

The King having been on a fishing party, he did not arrive till four in the afternoon; when he came, accompanied by his Queen and daughter, in two dispatch boats, having quitted his heavy canoes and attendants. He appeared to be overjoyed at their return,—expressed his hopes that Tianna had paid them all proper attention in his absence, and assured them that his power in the island, and all he himself possessed in it, was at their

furni forw every fince

TI

their

king a feat chief felf,

He

Titee

Moro comp fon or fide o haw reafor anna That tains

tity

1780.

their command. Indeed, the quantity of provisions with which he caused them to be furnished, and his anxious endeavours to forward the wishes of Captain Douglas in every thing, proved, beyond a doubt, the fincerity of his professions.

d called

ndulged

Tive joy

is wife

to a bay

at four

fixteen

the two

re about, by the

eived a

. Early

fent to

s found

nty-two

g party, rnoon :

Queen

having

turn,-

nd paid ce, and

island,

was at

their

fand.

The next day at an early hour, Tome-wednesday 4 homy-haw, Tianna, and several other chiefs, came on board the Iphigenia, and soon after the whole company were dismissed by the King, except Tianna; and having thrown a feathered cloak over Captain Douglas, the chief, in the name of the sovereign and himself, began to unfold the secrets of their political situation.

He stated that Taheo, king of Atooi, and Titeeree, the sovereign of Mowee, Ranai, Morotoi, and Woahoo, had entered into a compact with Terreemoweeree, the surviving son of Terreeoboo, who lived on the weather-side of the island, to disposses Tome-homy-haw of his rank and power for no other reason but because he had permitted Tianna to six his settlement at Owhyhee:—That Taheo had been furnished by the Captains Portlock, Dixon, &c. with a quantity of arms and ammunition, on an express

1789. MARCH.

press condition that he would not afford any fupplies whatever to Captain Meares and his affociates;—for the truth of which information, he appealed to the reception which that gentleman had lately found on putting into the island of Atooi, where he could not obtain any refreshment of any kind :- And Tianna, with tears in his eyes, and the most affecting expressions, declared his apprehensions of the distress which Captain Meares and his crew must have suffered from the want of provisions before he reached Macao, if he should have been able, by any means, to have compleated his voyage to China. The speech, which was of considerable length, concluded with entreating Captain Douglas to leave two of his men behind him, till his return from America, together with a fwivel gun, his own fowling-piece, and whatever other arms and ammunition could be spared by him.

The preparations which Captain Douglas had feen at the other islands, and the great demand he had experienced for powder, shot and musquets, induced him to give some credit to the scheme which Tianna had just mentioned: he, therefore, complied with

with to th the one

In carpe brou gun diffic peop

while

At

from was I when bay conied cipal atten Tiro fuper kooa;

beside from can c

not a

with that part of the request which related to the fire-arms, and immediately ordered MARCHthe carpenter on shore, to form a stage on one of the largest double canoes, to receive the fwivel.

afford

Meares

which

eception

ound on

here he

of any

is eyes,

declared

ch Cap-

fuffered

reached

by any

yage to

onfider-

ng Cap-

nen be-

merica,

h fowl-

ns and

Douglas

e great

owder,

to give

Tianna

mplied with

n.

In the afternoon of the following day, the Thursday, 5 carpenter having finished the canoe, she was brought along-side the Iphigenia, when the gun was mounted; but it was with great difficulty that the King could prevail on his people to keep their paddles in their hands while he discharged the piece.

At fix in the morning, the wind being Friday 6 from the Southward and Eastward, a fignal was made for the King to come on board, when they got under way, steering for the bay of Toee-Hye. The King was accompanied by his Queen, Tianna and other principal chiefs, while those of an inferior rank attended the ship in a fleet of thirty canoes. Tiroway-Bay, which they now quitted, is superior in many respects to that of Karakakooa, the ground being extremely good, with not a fpot of coral rock in any part of it: besides, vessels may lie at such a distance from the shore, that if the wind blows, they can clear the land with fafety. The latitude

1789. March. of the ship at anchor was 19° 4' North. At half past five in the afternoon, the best bower anchor was dropped in ten fathoms of water, opposite the village of Toee-Hye, the two extreme points of this large bay bearing from South West by South, to North West by North, distant from the shore three miles.

Saturday 7

In the evening, the King and his company went on shore; and on the following morning fent off a present of thirty hogs, a quantity of falt, cocoa-nuts, potatoes, and taro. As the trade-wind was now blowing fresh, Captain Douglas requested that he might, if possible, be favoured with immediate supplies, as he was in haste to sail for America. -Tome-homy-haw, therefore, dispatched messengers up the country, with orders for every one who had an hog to bring it immediately to the village, on pain of death: and at ten the next morning, he himself came off with a present of fifty hogs, some of which weighed fifteen stone. - In the course of the day other necessary articles were fent on board; and amongst other things were twelve geefe. It may be a matter of curiofity to mention that, at the same time, a boat came into the bay with a cock and

2 vebnu

o 4' North. At , the best bower thoms of water, -Hye, the two ge bay bearing to North West nore three miles. nd his company ollowing morny hogs, a quanatoes, and taro. blowing fresh, hat he might, if immediate supail for America. fore, dispatched with orders for to bring it impain of death: ng, he himself fifty hogs, some stone. - In the ecessary articles amongst other may be a matnat, at the same pay with a cock

and

and hen turkey. These animals were going 1789. round to breed at the village of Wipeeo. The March. hen, we were told, had already sat twice, in different parts of the island, and reared her broods to the number of twenty; so that in a few years there will be great abundance of that species of fowl in these islands.

In the evening Captain Douglas, after presenting some fire-arms and ammunition to the King and Tianna, took his leave of them; and at midnight they got under way. Their latitude at noon, on the next day, was 30° 21' North. They now pro- Monday 9 ceeded to Woahoo, where having got a confiderable quantity of wood, and made fome addition to the stock of taro and sugar-cane, they continued their course to Atooi; and in the evening of the 12th came to an an- Thursday 12 chor about two miles to the Eastward of the anchoring-ground. At day-light on the 13th, they got the boats out, and towed the Friday 13 ship into her former birth. Taheo and the other principal chiefs were gone to Punna, and Abinui was the only person of confequence remaining at Wymoa, who fent a present of an hog on board, but did not think proper to accompany it.

In

1789. MARCH. Saturday 14

In the morning, the long-boat was fent on shore for water, when the men on duty got to quarrelling with fo much violence, as to draw their knives against each other; and when Mr. Viana attempted to part them, a seaman, of the name of Jones, threatened to knock him down. As fuch a disturbance, if not checked in time, might have been attended with consequences that would prove fatal to the voyage, Captain Douglas ordered Jones to immediate punishment; to which, with the most horrid execrations, he refused to submit, and run for the foretop, in expectation of meeting with the blunderbusses which were generally kept there primed and loaded, in case of an attack from the natives, but was prevented from gaining his object by Captain Douglas, who fired a pistol over his head, and threatened him with a fecond discharge if he proceeded another step. But as it was very evident that feveral of the ship's crew were disposed to support him, he was ordered either to deliver himself up to punishment, or instantly to leave the ship; when he chose the latter without the least hesitation, and tranquillity was immédiately restored.

Having

five One yam and Nor force to b after anch beari by E of T South fhore Capta agitat with

cers t

during

two o

of the

had fo

and at

but be

terprif

escape

Vol.

as sent n duty olence, other: t them, eatened rbance, ve been d prove las orent; to rations, he foree blunt there ck from gaining fired a ed him led anoent that posed to r to deistantly e latter

Having

anquil-

Having compleated their watering, at five in the afternoon they got under way for Oneeheow, in order to obtain a supply of yams. But being prevented by adverse winds, and a current running strong from the Northward, to make Yam Bay, they were forced, to avoid being driven to the leeward, to bear up for the other bay; and in the afternoon of the following day, they dropped sunday, anchor in thirteen fathoms of water; the bearings of the two points being from South by East, to North by East; the small island of Tahoora bore at the same time, South South West half West, distant from the shore one mile and an half. In the evening, Captain Douglas being informed of a defign. agitated by several of the seamen to go off with the jolly-boat, gave orders to the officers to keep a strict watch; nevertheless, during the night, the quarter-master and two of the failors had got on shore in some of the canoes that were along-fide. They had formed a plan to get off with the boat, and at the same time to set fire to the ship; but being prevented in their diabolical enterprise, they had taken an opportunity to escape to the island. Two of them, how-VOL. II. ever,

1789. MARCH. ever, by the active zeal of honest Friday, a native of Oneeheow, who has already been mentioned in these pages with the esteem he so well deserves, were shortly brought back to the ship'; but the quarter-master, who was the ringleader in the mischief, could not be brought off on account of the furf, and was therefore left behind: for fuch was the fituation of both veffels, being in want of many necessary articles,—the North West America having also lost her anchor,—that though, according to his instructions, Captain Douglas was to have proceeded to the Northward, he was under the necessity of disobeying them, and proceeding immediately to the Coast of America, where he had every reason to hope he should meet with a ship from China.

The Iphigenia and the Schooner had now been near four months among these islands; and it is to the honour of Captain Douglas, that he conducted himself with that prudent attention to circumstances, as to have avoided any serious dispute with the natives of any of them.

CHAP.

They tu P

Sh

pro Vil Bu Co

by Tra the wie

fign Pro

Favin

on th

17896 MARCH.

CHAP. XXXI.

They leave Oneeheow, and proceed on their Return to the North West Coast of America .-Pass Bird Island .- The Arrival of the IPHI-GENIA and the North West America at Nootka Sound.—The Arrival of a Spanish Ship .- Seizure of the IPHIGENIA, &c .--She is obliged to leave Nootka Sound, and proceeds to the Northward.—Anchor off a Village named Fort Pitt. - Description of Buccleugh's Sound. - Anchor in Haines's Cove. An Account of Mac Intire's Bay,-Examine Cox's Channel .- A Design formed by the Natives to get Possession of the Ship .-Trade with the Natives of Tatanee. Quit the Coast of America.—Return to the Sandwich Islands .- Fortunate Escape from a Defign of the King and Chiefs of Owhyhee .-Proceed on their Voyage to China. - Arrive off Macao, &c.

HAVING got about a month's store of yams, the two vessels set sail; and having lost sight of the island of Oneeheow on the 18th, they proceeded in company to O 2 the

CHAP.

iday, a

ly been esteem

rought

master,

ischief,

of the

, being

s,—the

lost her

his in-

to have

as under

nd pro-

of Ame-

hope he

had now

islands:

Douglas,

prudent avoided

s of auy

a.

d:

1789. MARCH. Thurfday 19

the North West, with the wind from North North East. At three the next morning, land was seen a-head; and at sour, being almost close up with it, they have to 'till day-light.

This island or rock, bears the form of a saddle, high at each end, and low in the middle. To the South it is covered with verdure; but on the North, West and East sides, it is a barren rock, perpendicularly steep, and did not appear to be accessible but to the feathered race, with which it abounds. It was therefore named Bird Island. It lies in the latitude of 23° 07' North, and in the longitude of 198° 10' East, by a medium of several observed distances of the sun and moon.

Nothing very material took place during the voyage of the Iphigenia and North West America back to Nootka Sound. They both suffered those inconveniencies which may be supposed to arise from the scanty store of many articles necessary for the comfort and navigation of a ship.—It may be proper, however, to mention, that in the beginning of April, for two or three days together, it became impossible to steer the

ship,

four Dou fame latit 36°

fhip

Iphia with whice tween Spain prefer Apper find pers, and control for cathe N

Friend and coward, fun-fe

Th

North orning, being to 'till

m of a in the ed with nd East icularly ecessible which it d Bird 23° 07′ 198° 10′ eved dif-

th West
They
s which
c scanty
he commay be
in the
ree days
teer the
ship,

fhip, the compasses slying about each way four or five points in a moment.—Captain Apail.

Douglas remarks, that he experienced the same phænomenon last year about the same latitude. The latitude at this time was from 36° 19' to 36° 10' North, and the longitude from 208° 15' to 210° 13'.

The whole transactions concerning the Iphigenia, after her arrival at Nootka Sound, with the conduct of the Spanish commander, which have formed a subject of dispute between the Crowns of Great Britain and Spain, are stated at large in the Memorial presented by me to the House of Commons;—I must therefore refer the reader to the Appendix of this volume, where he will find the Memorial, with some other papers, explanatory of the mercantile plans and operations of the Associated Company for carrying on a Trade between China and the North West Coast of America.

The Iphigenia being permitted by the wednesday 2 Spanish commodore to depart, they quitted Friendly Cove, as is seen in the Memorial, and continued their course to the Northward, with the wind at South East.—At sun-set on the 4th, the Southern extremity Thursday 4

03

1789. ..June.

of Charlotte's Islands bore from West North West, to West by South, distant two leagues. At noon the next day the weather was thick and foggy.—The latitude by account was 52° 33' North; longitude 228° 27' East.

Friday 5

Saturday 6: In the morning of the 6th the fog cleared away, and there were a great number of feaotters playing round the ship .- At eleven they faw a small barren island.—At hoon the latitude by account was 54° 7' North, and the longitude 229° 9' East.—At three in the afternoon, the current having fet them to leeward, and out of fight of the island, and being surrounded with a number of small islets and rocks, they bore up to look out for some place of shelter before night. At five they passed between a low island and the main land.—At ten it fell calm. and the current fet them down to a small island, and no foundings to be obtained with eighty fathoms of line: the boats were therefore hoisted out, and the ship towed clear of the island, into 26 fathoms water, when they dropped the stream anchor over a muddy ground.

At break of day it was low water, when a ledge of rocks was feen above water, within less

lefs **fpri** ed d dyin in fi of th from and by o long

T mode noon the f three nativ that whic and : with anch a vill and h whic 220° Pitt.

the n

less than a cable's length of the ship: a breeze springing up, they weighed anchor and worked out of the found. At eleven, the wind dying away, the stream anchor was dropped in fifty-five fathoms water, at the entrance of the Sound. At noon a breeze fprung up from the South East, when they weighed and stood to the South West. The latitude by observation was 54° 45' North, and the longitude 229° 15' East.

The weather was now become fair and moderate; and the early part of the afternoon, on observing a canoe paddling towards the ship, they shortened sail, and purchased three cotfacks of the sea-otter's skin. - The natives made Captain Douglas understand that there were more nickees at a village to which they pointed.—He therefore wore, and stood to the North East, in company with the canoe; and at fix dropped the stream anchor in thirty-five fathoms water, opposite a village which stands upon an high rock, and has the appearance of a fort. This place, which is in the latitude of 54° 58', longitude 229° 43' East, Captain Douglas named Fort Pitt. They bought several otter-skins of the natives; but in the morning, there being JUNE.

, within

less

r, when

1 North

leagues.

her was

account

7' Eaft.

cleared

r of fea-

t eleven

At hoon

North,

At three

ing fet

t of the

number

to look

night.—

land and

m, and

ll ifland,

h eighty

herefore

ar of the

en they

muddy

1789. Juni. no figns of any further traffic, they weighed anchor and stood to the Westward.—At noon the observed latitude was 54° 46', and the longitude 229° 12' East.

In this large found, which was now named Buccleugh's Sound, there are several arms and branches, some of which take an Easterly direction, and run as far as the eye could reach; one or two others took a Northerly direction, and, in the opinion of Captain Douglas, communicate with Port Meares and Sea Otter Sound.—The two capes, which form Buccleugh's Sound, were named Cape Farmer and Cape Murray.—The former, which is the Southernmost, lies in the latitude of 54° 35' North, longitude 229° 16' East; and the latitude of the latter is 54° 43' North, and its longitude 228° 10' East.—A low island, covered with trees, about three leagues in circumference, which they passed the day before, and lies off Cape Farmer, was named Petries Island.—It is in the latitude of 54° 42', and in the longitude of 220° 20'.—An high mountain on the West fide of the found, where they perceived the appearance of a village with their glasses, was called Mount Saint Lazaro.—It lies in the

the 228° fail t

At Mear only from not t accou wind breez paffin middl was of and di three a fine found dropp water. mile f

as by of Am

that d

the latitude of 54° 52' North; longitude 228° 56' East. At eleven at night they made fail to clear a small rocky island that lies off Cape Murray.

eighed

t noon

nd the

named

larms afterly

could rtherly

Captain

res and which

d Cape

former,

he lati.

29° 16' 54° 43

aft.—A

t three passed

armer,

the la-

ude of

c West

ved the

glaffes,

lies in the

At noon the next day the entrance of Port Tucklay 9 Meares bore West by North, but having only the nine inch cable which was got from the Spaniards, Captain Douglas did not think it prudent to bring up there, on account of its exposure to the South East winds; but having, at this time a leading breeze, they steered right up the found, passing seven or eight islands which lie in the middle of it. - In the afternoon the long-boat was ordered out, and an officer fent to found and discover some place of shelter .- In about three hours he returned, having found out a fine cove, about four miles higher up the found; and at feven in the evening they dropped the bower anchor in fifteen fathoms water, over fand and shells, about half a mile from the larboard shore, and at twice that distance from the starboard shore.

Captain Douglas represents this harbour as by much the best he had seen on the coast of America.—The entrance of it is not more than half a mile from shore to shore, off which

1789. June.

which an island is situated of about a mile in circumference; so that a vessel may lay there in a state of security from all winds.—At the bottom of this cove, which is about two miles from the entrance, there is a very fine beach, and in the middle of it there is also a small island, round which the tide flows:

Friday 13 —It was named Haines's Cove, and is in the latitude of 54° 57' North, and longitude 228° 3' East.

Several fucceeding days were employed in purchasing furs, fish, and oil, and making fome necessary repairs to the ship and rigging: -Nor did any thing material happen till Wednesday 17 the afternoon of the 17th, when the chiefs of the two villages, on different fides of the cove, having had some disagreement, they prepared for war, and a very bloody conflict, to all appearance, was prevented, by the interpolition of the women, which, after a very loud and angry debate, that lasted upwards of an hour, produced a reconciliation between the hostile parties.—One of the chiefs, attended by his canoes, paddled round the Iphigenia, and chaunted a fong as an acknowledgment to Captain Douglas, that he had not taken part in the dispute; while whi villa chil wel

A 19th Wer out the Port an h Irvin 54° 2 East and West Sout or for T

funiniet flood regul fatho from

dropp

with

while the other party were received at the village of their tribe, by the women and children, with the tuneful acclamations of welcome or of triumph.

1785.

At eight o'clock, on the morning of the 19th, a breeze springing up from the South West, they weighed anchor, and made sail out of the cove.—At noon, the extremes of the land, from Cape Murray, which forms Port Meares, bore North East by East, to an high bluff, which was now named Cape Irving:—The latter lies in the latitude of 54° 49' North, and the longitude 227° 43' East.—The two capes, bearing about East and West from each other.—The North West point of Charlotte's Islands also bore South by West half West, distant twelve or fourteen leagues.

Friday 19

The weather was moderate and cloudy, with the wind from the South West.—At sun-set, there being the appearance of an inlet, which bore South South West, they stood across a deep bay, when they had irregular soundings, from twenty-six to eleven fathoms water, at the distance of two leagues from the shore;—the wind dying away they dropped the stream-anchor, the two points which

pen till
é chiefs
fides of
eement,
bloody
nted, by
h, after
t lafted
onciliaOne of
paddled
fong as
ouglas,
lifpute;
while

mile in

y there

s.—At

ut two

ry fine

is, alfo

flows:

d is in

ngitude

loyed in

making

igging:

which form the bay, bearing from West, one quarter North, to North East half East, distant from the shore four miles. It was now named M'Intires Bay, and lies in the latitude of 53° 58' North, and longitude 228° 6' East.

boat was dispatched to the head of the bay, to discover if there was any passage up the inlet;—and the account received on her return was, that toward the head of the bay a bar run across, on which the long-boat got a-ground; but that within it there was the appearance of a large sound. Several canoes now came along-side the ship, and having purchased their stock of surs, Captain Douglas got under way to look into an inlet which he had observed the preceding year. At noon it was exceeding hazy, and no observation was made.

Early in the afternoon the long-boat was fent, well manned and armed, to examine the inlet and found for anchorage; and foon after, twelve canoes being feen making their way towards her, while feveral others were coming off to the ship, Captain Douglas made fail after the long-boat, which had already

five cho four finatto Blak had He com to w

the fathowith chan

Who

Dou

nam

rapid and forms It wa

end d

Weft. If East, It was in the ngitude e longhe bay, up the

e bay a oat got was the canoes having Dou-

her re-

in inlet g year. and 'no

oat was xamine e; and making others Douglas ch had already already made a figual for anchorage.-Atfive o'clock they dropped the bower anchor in twenty-five fathoms water, about four miles. from the shore, and two from a small barren, rocky island, which happened to prove the residence of a chief, named Blakow-Concehaw, whom Captain Douglas had feen on the coast in his last voyage.-He came immediately on board, and welcomed the arrival of the ship with a song, to which two hundred of his people formed a chorus of the most pleasing melody.-When the voices ceased, he paid Captain Douglas the compliment of exchanging names with him, after the manner of the chiefs of the Sandwich Islands.

At seven in the morning they stood up Sunday sa the inlet, and at nine came to in eighteen fathoms water, when they moored the ship Through' this with the stream-anchor. channel, which is formed by Charlotte's Islands, and an island that lies off the West, end of it, the tide was found to run very rapid. The passage takes its course East and West, about ten or twelve miles, and forms a communication with the open sea. It was now named Cox's Channel.—Very

1789. JUNE ..

foon

1789. IUNE. foon after the ship was moored, the longboat was sent to sound in the mid-channel, but no soundings could be obtained with eighty fathoms of line; but near the rocks, on the starboard shore, they had twenty and thirty fathoms water.

Having been visited the preceding night by two canoes, which lay on their paddles, and dropped down with the tide, as was supposed, in expectation of finding us all asleep, they were defired to keep off, and finding themselves discovered they made hastily for the shore. As no orders had been given to fire at any boat, however suspicious its appearance might be, these people were suffered to retreat without being interrupted .-This night, however, there happened to be feveral women on board, and they gave Captain Douglas to understand, that if he or his crew should fall asleep, all their heads would be cut off, as a plan had been formed by a confiderable number of the natives, as foon as the lights were out, to make an attempt upon the ship.—The gunner therefore received his instructions; in consequence of this information, and foon after the lights were extinguished, on seeing a canoe coming

out f and paule whic preci

In Cone beach wood iffued thim whic when tend and a bring -So array extra of the one : Doug their a lon affure

> been inhab

long. annel. with rocks. ty and

night addles, as fupasleep, finding tily for iven to its apre fufpted. d to be ve Cape or his would ed by a as foon ttempt ore reence, of lights coming

out

out from among the rocks, he gave the alarm, and fired a gun over her, which was accompanied by the discharge of several muskets; which drove her back again with the utmost precipation.

In the morning the old chief, Blakow Monday 23 Coneehaw, made a long speech from the beach; and the long-boat going on shore for wood, there were upwards of forty men issued from behind a rock, and held up a thimble and fome other trifling things, which they had stolen from the ship; -but when they found that the party did not intend to molest them, they gave a very ready and active affiftance in cutting wood, and bringing the water-casks down to the boat. -Some time after the chief came on board. arrayed, as may be supposed, in a fashion of extraordinary ceremony, having four skins of the ermine hanging from each ear, and one from his nose; when, after Captain Douglas had explained to him the reason of their firing the preceding night, he first made a long speech to his own people, and then affured him that the attempt which had been made, was by some of the tribe who inhabited the opposite shore; and entreated;

1788.

1789.

if they should repeat their nocturnal visit, that they might be killed as they deserved.

—He added, that he had left his house, in order to live along side the ship, for the purpose of its protection, and that he himself had commanded the women to give that information which they had communicated.

This old man exercised the most friendly services in his power to Captain Douglas, and possessed a degree of authority over his tribe, very superior to that of any other chief whom they had seen on the Coast of America.

In the afternoon Captain Douglas took the long-boat and ran across the channel, to an island which lay between the ship and the village of Tatanee, and invited the chief to be of the party; who, having seen him pull up the wild parsley and eat it, he was so attentive as to order a large quantity of it, with some salmon, to be sent on board every morning.

At fix o'clock in the morning of the 23d, finding the ground to be bad, they ran across the channel to a small harbour, which is named Beal's Harbour, on the Tatanee side; and at ten dropped anchor in nineteen fa-

West
54°
—It
twen
flows
pendi
by ty
Thin pu

thon

from

and

bore

on t

the cl the proof to un half profreered canoes

but a

they ;

the h

rapid,

of the

1789.

thoms water, about half a cable's length from the shore; the land locked all round, and the great wooden images of Tartanee

bore East, one quarter North; the village on the opposite shore bearing South half West.—This harbour is in the latitude of 54° 18' North, and longitude 227° 6' East.—It was high water there at the change, twenty minutes past midnight; and the tide slows from the Westward, sixteen feet per-

pendicular.—The night tides were higher, by two feet, than those of the day.

The three following days were employed in purchasing skins, and preparing to depart; but as all the stock of iron was expended, they were under the necessity of cutting up the hatch-bars and chain-plates.

On the morning of the 27th, as soon as saturday 27 the chief returned, who had gone on shore the preceding evening, to get a fresh supply of provisions, Captain Douglas gave orders to unmoor, and a breeze springing up, at half past nine they got under way, and steered through Cox's Channel, with several canoes in tow.—At eleven, having got out of the strength of the tide, which run very rapid, they have to, and a brisk trade com-

al visit, eferved. ouse, in he purhimself that incated.—

friendly Douglas, over his ner chief of Ame-

las took channel, thip and the chief een him he was ntity of

n board

the 23d, n across which is nee side; teen fathoms 1789. June. menced with the natives, who bartered their skins for coats, jackets, trowsers, pots, kettles, frying-pans, wash-hand-basons, and whatever articles of a similar nature could be procured, either from the officers or the men; but they refused to take any more of the chain-plates, as the iron of which they were made proved so brittle, that it broke in their manusacturing of it.—The loss of the iron and other articles of trade, which had been taken out of the ship by the Spaniards, was now very severely felt, as the natives carried back no small quantity of furs, which Captain Douglas had not the means of purchasing.

This tribe is very numerous; and the village of Tartanee stands on a very sine spet of ground, round which was some appearance of cultivation; and in one place in particular it was evident that seed had been lately sown. — In all probability Captain Gray, in the sloop Washington, had fallen in with this tribe, and employed his considerate friendship in forming this garden; but this is mere matter of conjecture, as the real fact could not be learned from the natives. From the same benevolent spirit Cap-

tain and gufefu but t at the vi were board ly rei had I galed

fince was in flars in tion; the ne difference observe of the

The to the terver partice 18th vation 206°

ed their

ts, ket-

ns, and

could be

or the

more of

ich they

broke in

is of the nich had

oaniards, natives

s, which

s of pur-

the vil-

fine spet

appear-

place in had been

Captain

ad fallen his con-

garden;

re, as the

the nairit Cap.

tain

tain Douglas himfelf planted some beans, and gave the natives a quantity for the fame useful purpose; and there is little doubt but that excellent and wholesome vegetable, at this time, forms an article of luxury in the village of Tartanee. This people, indeed, were so fond of the cookery practised on board the Iphigenia, that they very frequently refused to traffic with their skins, till they had been taken down to the cabin, and regaled with a previous entertainment.

The weather had been so thick and hazy, fince they had quitted Nootka Sound, that was impossible to get a fight of the moon or stars for the purpose of making an observation; Captain Douglas, therefore, was under the necessity of reducing the longitude of the different places which he visited, from the observations he had made during his voyage of the preceding year.

The Iphigenia now proceeded on her way to the Sandwich Islands, without the intervention of any occurrence that merits a particular relation; when it appeared on the 18th of July, by a medium of feveral obser- saturday 18 vations, that she was in the longitude of 206° 20'. And at fun-rise of the 20th, the

1789. JUNE.

CX-

1789. July. extremes of Owhyhee bore from North East by North, to South half East, two leagues off shore.

The fecond visit of Captain Douglas to these islands had well nigh completed the misfortunes of his voyage;—as a plan had been formed by the chiefs of Owhyhee to cut him off with his crew, and then to rob and destroy the ship.—Indeed it was in a great measure owing to the manly and prudent conduct of Captain Douglas that this scheme, which was regularly formed and adjusted, proved abortive.—This design was to have been executed on board the Iphigenia; and the treacherous chiefs who were to have taken the lead in the business, had already introduced themselves into the ship. -One of them had got a pistol, others held daggers in their hands; and, as it may be supposed, all were, in some way or other, fecretly armed, because, as it afterwards appeared, each had his allotted part to perform in the intended maffacre. The king's elder brother and Aropee had engaged to kill Captain Douglas; - Pareeonow was appointed to stab Mr. Adamson, the principal officer;— Terreametee, the younger brother of the king,

king fice had which have their all the vesse and to propene wist

to C tation thou reful ferva had

mun Whe chad ship,

acco

an o

th East leagues

glas to ted the lan had whee to to rob as in a nd pruhat this ed and ign was Iphigeho were ess, had the ship. ers held may be or other, ards apperform 's elder kill Cappinted to ficer; of the king, king, was to perform the same inhuman office for the boatswain, and the other chiefs had each his murderous work assigned him; which being compleated, a signal was to have been given for the natives, who lay in their canoes, to get on board, and to throw all that remained alive into the sea.—The vessel was then to have been pulled in pieces, and carried up into the mountains, in order to prevent any suspicions of what had happened from alarming such strangers as might visit the island at any future period.

Such was the account which Tianna gave to Captain Douglas, with tears and lamentations, of the intended tragedy; in which, though he could not prevent the defign, he refused to co-operate, and had employed his fervant to give notice of it; but the man had been so closely watched by some or other of the chiefs, that he had not found an opportunity to make the purposed communication.

When, however, Captain Douglas faw the chiefs armed, and found that the queen had been fecretly conveyed away from the ship, he began to suspect mischief, and acted accordingly. He took care, in the first place,

1789.

1789. July. place, not to betray any figns of apprehenfion or alarm; and very properly conceiving that if he should call his people up to prevent the apparent danger, it might drive the infidious people to some act of despair that might produce very fatal consequences to the ship,—he determined to try a more tranquil method; and, under various pretences, got a pistol from one of the chiefs, and a dagger from another, and being armed himself, he waited with impatience for the arrival of Tianna, who was on shore, to determine in what manner he should finally proceed. In a very short time that chief came on board; and Captain Douglas taking him alone into his cabin, and bolting the door, he infifted upon being informed concerning the intentions of the king and his people; when Tianna threw himself upon the floor, in an agony of distress,—and unfolded what has been already related,—laid the whole blame on the king, and recommended that he should be instantly put to death. Captain Douglas immediately jumped on deck, with a loaded pistol in each hand, which had fuch an effect on the chiefs, who were affembled there, that they quitted the ship ship swif

sin t just off a nati to p the ceive passe and nativ and s

Fundat Cohom ness, the accasso of an to la

duct

O havi ship in an instant, and drove their canoe fwiftly to the shore.

prehen-

ceiving

to pre-

t drive

despair

quences

a more

us pre-

chiefs,

garmed

for the

, to de-

finally at chief

s taking ting the

ed con-

and his lf upon

and:und.—laid

recom+ put to

jumped

h hand,

fs, who tted the

ship

1789. JULY.

Such an hostile and treacherous conduct in the king and his attendants, as we have just related, might be supposed to have broken off all intercourse between the ship and the natives; but as it was absolutely necessary to procure provisions for the future part of the voyage, an humiliating apology was received from Tome-homy-haw, for what had passed, who laid all the blame on his chiefs; and a communication was renewed with the natives, which produced great plenty of hogs and fruit, as well as brass-rope, the latter article being provided on account of the miserable state of the cordage, &c. on board the ship.

On the 27th, Captain Douglas, after Monday 27 having left letters for myfelf and Captain Funter, in case either of us should touch at Owhyhee, quitted the island. - Tomehomy-haw, to the last, intreated forgiveness, and expressed the deepest concern for the alarm which he and his chiefs had occasioned; and Tianna, with all the sensibility of an honest and ingenuous mind, continued to lament it. - Indeed, fuch was their conduct and behaviour when the moment ap-

proached

1789. JULY.

proached for the Iphigenia to depart, that there can be no doubt but that British ships will hereafter find in this island, all the comfort, protection, and friendship, which Tome-homy-haw and Tianna may have it in their power to procure them.

Tuelday 28

On the following day they came to an anchor in Witetee Bay, in the Island of Woahoo; but every article of trade being now expended, the armourers were ordered to cut up the rudder chains, in order to purchase the provisions with which several canoes had come laden from the shore.

After touching at the other islands for Monday 10 water, yams, &c. on the 10th of August they quitted the Sandwich Islands, and made fail to the Westward.

> On the 4th of October, without having met with any intervening occurrence of particular curiofity, apprehension, or good fortune, that would justify a description, they faw the Coast of China; and, on the following day, the Iphigenia, after her long and various voyages, and all the dangers as well as interruptions encountered in them, arrived fafe, and came to an anchor in the roads of Macao.

> > **OBSER-**

of

pai

Αt

thi

Co

ten

dit

rea

enc

wa

It

nei

OBSERVATIONS

ON THE PROBABLE-EXISTENCE

OF A

NORTH WEST PASSAGE, &c.

THE attention of Great Britain, as well as of other commercial countries of Europe, has long been directed to the Coast of America, with the hope of discovering a passage between the Northern Pacific and Atlantic Oceans.—From the beginning of this century to the last voyage of Captain Cook, a general belief prevailed in the existence of such a passage, and various expeditions have been equipped and sent forth, to realize opinions sounded on it, or to put an end to it, by determining, if possible, that it was erroneous and without soundation.

It is as unnecessary, as it would be impertinent in me to enter at large into the well-Vol. II. Q known

ne to an of Woaing now red to cut purchase

irt, that tish ships the com-

hich Tonave it in

f August and made

ce of pargood forion, they the folher long angers as in them, or in the

OBSER-

known history of the original idea of a North West Passage, and the subsequent attempts to discover it, with the various disputes it occasioned.—I shall only observe that Mr. Dobbs, by whose influence, and from whose suggestions the variamentary reward was granted to the discoverers of this important object, closed his life, which was distinguished by an indefatigable attention to it, in a firm belief of its existence, and that the present century would not be compleated before the discovery of this passage would give new advantages to the commerce of his country.

Indeed it does not appear that the British nation was, by any means, satisfied or convinced that the voyages which had been performed for the discovery of a North West Passage had been decisive.—Though the Eastern side of America had been explored at large, yet the numerous Sounds, Bays, and Inlets remaining to be examined, were sufficient to justify a continuance of conjecture, and to re-excite the enterprising spirit of subsequent adventurers.

The beneficial consequences that would arise from the discovery of a North West Passage are self-evident; for although India

fo

ta

of

pa

hi

pr

cef

to wł

bit

CO

CO

to

fee his

bė

the

de

in

is, in a manner, brought so much nearer to Europe by the modern improvements in shipping and navigation, yet to shorten the present circuitous course, is an object of the sirst commercial importance.—It was indeed for this purpose that the voyage of Captain Cook was undertaken by the command of his Majesty, to discover, if possible, a passage between the two oceans; and to begin his research on the coast of New Albion.

The voyages which had been made in preceding periods to Hudson's and Baffin's Bays, with the same view, though unfuccessful, as to the main object, served rather to confirm the existence of it; and Mr. Dobbs, who had made it a principal object of his ambition and his life, was continually making converts to his favourite system. It was in consequence of his solicitations that Middleton was fent out; yet the question did not feem to have received any elucidation from his voyage.—His proceedings were faid to be kept fecret, or his account garbled; and the Hudson's Bay Company incurred a considerable degree of odium, which encreased in proportion as the existence of a North West

is

North

empts

utes it

t Mr.

whofe

d was

ortant

guish-

in a

ne pre-

before

ve new

untry.

British

or con-

en per-

1 West

e East-

pred at

vs, and

re fuf-

ecture,

of fub-

would

West

India

West Passage continued to grow on the popular belief and expectation.

Subsequent voyages were made without producing any certainty as to the great object of them; and the opinions of the public were either in a state of hesitation or division concerning it, when the naval minister of the period dispatched Young and Pickersgill fuccessively to Bassin's Bay, and Cook to the Western side of America, to determine the question, if possible, for ever.—How far this important matter is determined by Captain Cook's voyage, the account of it, univerfally read and known, will discover.-Those of Young and Pickersgill have never been published; but we are informed, on the respectable authority of the Preface to the Voyages of Captain Cook, that they failed entirely of the end proposed.—Baffin's Bay, therefore, which is yet unexplored, may be thought to afford some hopes of this most defirable communication.

In the voyage of Captain Cook it is feen, that after performing the lesser objects of it, he arrives on the coast of New Albion, and instead of beginning his researches in the latitude of 65° North, according to the lan-

guage

fu

riv

Pr

wl

the

ore

ab

fup

wh

dra

At.

tha

An

No

adı

bee

thi

fav

fro

Fel

titu

tha

froi

pro

thout object oublic vision ter of

.pd-

ok to rmine ow far Cap-, uni-

never on the to the

s Bay, nay be s most

feen,
of it,
n, and
the late lan-

guage

guage of his instructions, he commences his survey in a much lower latitude, until he arrives in King George's Sound, successively in Prince William's Sound, and the river which is since honoured with his name. He then sails to the latitude pointed out by his orders; and, in the end, finds an insurmountable obstruction in a barrier of ice which is supposed to reach to the North Pole; from which circumstance alone the conclusion is drawn, that there is no passage between the Atlantic and Pacisic Oceans.

It cannot, indeed, be too much regretted, that the particular portion of the Coast of America between the latitude of 56° and 50° North, and 47° and 48° North, did not admit of more attention than appears to have been bestowed on them. The weather in this important part of the voyage was so unsavourable, that the ships were prevented from approaching the coast; for though the Felice and Iphigenia did explore these latitudes, yet there is every reason to lament that Captain Cook was himself prevented from such an examination as would have proceeded from him.

Q3

When

When the great Navigator was engaged in exploring these low latitudes, he was, at that moment, in possession of Mr. Hearne's track across the continent of America to the North of 70°, which appears to annihilate all hopes of a passage between Fort Churchill and Copper-mine River. Yet Captain Cook, even contrary to his instructions, thought it expedient to explore those very parts on the Western side; a circumstance which may certainly justify us in supposing, that he did not think the route of Mr. Hearne so very conclusive as it has since been imagined.

A general conclusion has been also drawn, that a passage to the Northward of 70° would be of no general utility; and the probability, nay even the existence of a passage South of 70° is decided. Nevertheless, the naval minister, in full possession of the Hudson Bay Company's discoveries, thought it right to send both Young and Pickersgill successively into Bassin's Bay, to explore a passage that way; from which arrangement it may be concluded that government, at least, had every reason to believe that a North West Passage did exist; and I am by no means convinced by any subsequent voyages or reacconvinced by any subsequent voyages or rea-

fonings

fo

m

ch

lit

Pa

go

bu

He

COL

wh

per

cul

we

kee

ma

ven

is.n

acc

to 1

No

fou

wit

tho

con

pan

froi

aged

s, at

rne's

the

ilate

chill

ook,

ht it

i the

may

e did

very

awn,

rould

ility,

th of

naval

Bay

nt to

vely

that

v be

had.

West

eans

rea-

ings

fonings upon them, that the grounds of former opinions on this subject are materially changed.—On the contrary, the practicability, as well as possibility of a North West Passage still remains, as far as my judgment goes, in all its former state of expectation; but whether to the North or South of Mr. Hearne's track and fea, will be hereafter. considered. 1 20, 3, 3, 2, 2, 2, 2

It is well-known, that in the disputes which this subject occasioned, at a former period, much acrimony mingled in the difcussion; and the Hudson's Bay Company were accused of discouraging the pursuit, and keeping those discoveries which had been made, and might have aided the future adventurer, in mysterious darkness; or, which is much worse, of altering and falsifying such accounts of their people as they were obliged to unfold, relative to the enquiries after a North West Passage.—These prejudices are found still to prevail, but, as we believe, without any reason. We, at least, are amongst those who have an entire reliance on the communications of the Hudson's Bay Company; and if we should be found to differ, from Mr. Hearne, we trust it will appear that

that in the arguments which will be brought forward, we are supported by such facts as will justify our offering them to the public, in behalf of an opinion, which, from the authority of able men, and great names, has of late been considered not only as a fanciful theory, but become an unpopular doctrine.

For this purpose we beg leave to produce the voyage of the Iphigenia, as related in the body of this work; and it will there be seen that she explored the very tracks of the Coast of America which were not visited by Captain Cook, or other navigators; in which space is found the antient Northern Archipelago, agreeing in position and description with the accounts of the older voyagers.

This ship enters so far to the East, that she passes, by three degrees, the Western boundary of Mr. Hearne's sea in 72°, (but placed by Mr. Arrowsmith, in his chart lately published from Mr. Turner's charts and journals, in the latitude of 68° 15' North, and longitude of 228° East of Greenwich) when a clear and extensive passage is seen without impediments. This Archipelago is found to occupy a space from the latitude of 51° North, and longitude of 231° 45' East,

to

of

fo

of

of

of

be

are

bu

a l

45

the

bai

Fo

mo

Co

ſee

tac

ught to the latitude of 54° 30' North, and longitude of 227° East, the whole of which exts as blic, tensive space was not explored by Captain Cook. But though it may be faid that fome i the , has part of it was examined by the great Naviciful gator, when nothing of this nature was difcovered, it must be considered that islands ne. of great extent are fituated to the Westward duce d in of this Archipelago, and divided from it in fome places by a fea as wide as the channel ere be ks of of England, as has been proved by the track of the Iphigenia; and that it was the coast ifited s; in of these great Islands which he supposed to thern be the continent of America, which we scripare rather disposed to think he never saw; but, under that idea, continued to explore agers. that a latitudinal chain of islands, stretching from estern 45° to 65° North; nay, perhaps, much farther North and South, forming a Western (but barrier to the real continent of America: chart. harts For there is a ground for more than common conjecture, that King George's Sound, orth, Cook's River, and the whole coast hitherto vich) feen feen, are part of a lengthened chain of dego is tached islands. itude

East,

The channels of this Archipelago were found to be wide and capacious, with near

two

two hundred fathoms depth of water, huge promontories stretching out into the sea, where whales and sea-otters are seen in an incredible abundance.— In some of these channels there are islands of ice, which we may venture to say could never have been formed on the Western side of America, which is a mild and moderate climate; so that their existence cannot be reconciled to any other idea, than that they received their formation in the Eastern Seas, and have been drifted by tides or currents through the passage for whose existence we are contending.

We know not how to account for these large floating masses of ice in any other manner.—The Northern Pacific Ocean is never encumbered with interruptions of this nature, and is navigable in every season of the year; for, though the Nootka was frozen up so many months in Prince William's Sound, it was in a partial manner, and in an harbour whose water, to a certain depth, was freshened by the rivulets and ponds that were emptied into it. Here were evident reasons therefore why the frost should operate with more power there;—but,

or of ice

bu

wh ing the

a contain a cont

fupp

migl

or P

thing

uge

sea,

an

refe

we

een

ica,

; fo

d to

heir

been

the

con-

thefe

other

an is

f this

on of

fro-

Wil-

nner,

rtain

s and

were

frost

e ;--

but.

but, after all, the ice was not of an extraordinary thickness; and during the whole of the winter, the great Sound was without ice, and even the mouth of the river remained unfrozen. Indeed, had not the crew been wholly debilitated by their disaftrous sufferings, the ship would have been cut out of the ice, and put to sea.

In navigating the coast of this part of America from 45 to 63° North, nothing like a congregated body of ice had been feen: and, instead of supposing themselves to be navigating the Northern regions, the navigators might suppose themselves to be ranging beneath a tropical climate.—It would, however, be a fatisfactory circumstance, if it were possible to know whether that barrier of ice, feen by Captain Cook in Behring's Strait, continues immovably fixed; for it might be supposed that the Northerly winds. which are there fo very prevalent, might. perchance float the separated ice, as in other feas; and it is by no means unreasonable to: suppose, that in such case, the icy fragments might fometimes float towards Cook's River or Prince William's Sound; but no fuch. thing as a particle of ice has ever been feen from

from the month of March to October, the times and seasons when the North West Coast of America has been navigated.

fo

po

all

ob.

of

of

mi

me

fuc

giv

van

exp

pub

alm

con

any

the

to]

110

to th

tude

Hea ever

It

A writer of confiderable authority in whatever relates to geography and navigation*. has declared, that he has long suspected the North West part of Hudson's Bay to consist of broken islands, and his suspicions on this matter appear to arise from an examination of various maps, both printed and manuscript, communicated to him by the company, of the West side of Hudson's Bay. He represents them, however, to be difcordant and indistinct, and treats with merited contempt the folly of pretending, in fo short a time as has generally been employed, to determine with precision on the bays and inlets in fuch extensive founds as those of Wager and Chesterfield.—He is of opinion that Hearne's tract is decisive, as far as it goes, in case the lakes and rivers he passed were fresh water, which, however, is not! absolutely ascertained. But he is still indecifive as to the general question of a North West Passage; and, with all his knowledge of the subject, and ingenuity of investigation,

. Mr. Dalrymple,

gation, he chuses to leave the matter open for future discussion and enquiry.

the

7est

nat-

n*.

the

Ring

OII

imi-

and

the

Bay.

dif-

me-

in fo

oyed,

s and

se of

inion

as it

passed

not!

inde.

North'

ledge

vesti-

tion,

In speaking of the Chesterfield inlet, of which he saw four different charts in the possession of the Hudson's Bay Company, all of which differed from each other, he observes, that it was navigable for upwards of two hundred geographic miles for vessels of the largest burthen; and, he adds, it might have been expected that many commercial advantages would have enfued from fuch a discovery: but, continues he, I am given to understand that the Company's fervants are extremely averse to any Northern expeditions; and every man conversant in public business must know the difficulty, almost amounting to an impossibility, of constraining men at a distance to execute any thing contrary to their inclinations.

It appears, as has been just hinted, to be the opinion of this gentleman, that according to Mr. Hearne's information, there can be no sea communication from Hudson's Bay to the Pacific Ocean under 72° of North latitude, which is that of the sea seen by Mr. Hearne, the exact latitude of which, however, is not determined, though Mr. Hearne thinks

on the contrary, the map of the Canadian traders makes this identical Polar sea to be in the latitude of 68° 15' North; which is less than Mr. Hearne's observation at Congeca-tha-wha-chaga, viz. 68° 46' North, if that is an observation of reliance.

lo

ge

bе

m

m

O

in

ve

the

fho

the

cap

wh

info

in t

pan

ever

part

We

Paci

part

If the communications which have been made from the respectable authority of the Canadian Merchants, some of whom were fully adequate to this business, are thought deferving of credit, there must either be two situations where the Polar sea has been seen. in the varying latitudes of 68° 15' North, and 72° North, or the matter must rest in doubt between Mr. Hearne's observations and those of the Canadian merchants: we will, however, suppose, for a moment, that the latitude of the Polar sea, as marked by the l'atter, is correct; it then becomes by no means improbable that Cook's River may have fome communication with this fea, in 68° 15', as the distance from the highest latitude at which navigators have arrived in that river is 61° 30', and longitude 210°; and the latitude and longitude of the fea feen by the Canadians, 68° 15' North; and 228° East;

lian

be

h is

ige-

, if

been

the

were

ught

two

feen,

orth,

est in

tions

: we

that

y the

neans,

have

° 15',

de at

river

he la-

the

East;

the

the distance being no more than 620 geographic miles. If, therefore, we credit the Canadian accounts, which bear the character of accuracy, and thereby fix the fea feen by Mr. Hearne in the latitude of 68° 15', and longitude 228° East, it would at once suggest a more than possible communication between Cook's River and the Southernmost part of Baffin's Bay, or the Northernmost part of Hudson's Bay into the Atlantic Ocean. For it should be remembered, that in the highest known latitude of Cook's River, no impediment was observed to the further progress of ships, either from rocks, shoals, or a want of a due depth of water; the channel, on the contrary, appearing capacious and extensive, and abounding with whales.

There are, according to the most correct information, several curious charts or maps in the possession of the Hudson's Bay Company, drawn by different persons, and some even sketched by Indians, of the interior parts of the country, towards the North West, and the lands that bind the Northern Pacific Ocean.—On the face of these charts, particularly on one described by two Indi-

ans,

ans, appear feveral rivers and inlets, unknown to Europeans, which communicate with the Arathapescow lake; and from this lake the river Kiscachewan runs North West into the Pacisic Ocean, communicating, perhaps, with Cook's River, the Northern Archipelago, or what we shall call the Straits of John de Fuca.—These charts bear a great resemblance to those made by the Canadian traders, which renders them extremely interesting.

The Indian maps imply that Hudson's Bay communicates with the Polar Sea, which countenances the opinion of a passage by Repulse Bay, which itself has not been perfectly examined; and this seems, as it is observed by the same authority, to be confirmed by an anonymous manuscript belonging to the Company; but it expresses the water to be shallow where Captain Middleton went. The failure of this voyage, however, is well known to have excited great clamours and discontents, which, in many instances, struck at the sidelity of the relation.

Whatever may have been the justice of former complaints concerning the mysterious concealments of the Hudson's Bay Com-

pany,

pa

pt th

pr

tio

an

Ba

fail

fet

plo

but

plo

par

thi

der

him

yea

tha

will

Mr.

alre

his

time

the

adde

to t

un-

cate

this

orth

ica-

the

shall

hefe

hole

iders

Bay

vhich'

ge by

per-

it is

con-

long-

s the

iddle-

how-

great

many

ation.

ce of

rsteri-

Com-

pany,

pany, no charge of this nature can be imputed to the gentlemen who now compose that respectable corporation. Among other proofs of their liberal conduct and disposition, their present plan of making surveys, and prosecuting discoveries in Hudson's Bay, &c. deserves to be distinguished.

Mr. Duncan, a master in the Royal Navy, failed in the last Hudson's Bay ship to their fettlement, for the express purpose of exploring and furveying not only Hudson's Bay, but Baffin's Bay; he will therefore be employed this year, on his arrival at the Company's factories, to perform in small vessels this useful and necessary service.—We understand that the Company have engaged him, upon the most liberal terms, for two years; and it is therefore to be expected that, during the fummer of this year, he will have made a very confiderable progress. Mr. Duncan, as the reader will recollect, has already been mentioned with due praise, for his active and persevering spirit during the time he commanded the small vessel called the Princess Royal; and we should feel an. added fatisfaction on this subject, if it were to be his peculiar good fortune to succeed VOL II.

where a Middleton and fo many others have failed, and to make a discovery of so much importance to the commerce of Great Britain.

The observation naturally occurs, that the Hudson's Bay Company, in the employment of Mr. Duncan in this track of discovery, appear to be, by no means, without their expectation of fucceeding at last in discovering a communication between Hudson's or Baffin's Bay, and the Northern Pacific Ocean.

The voyage of the Felice is only an additional support.-She enters the Straits of John de Fuca between the latitudes of 48° 30' North, and the longitude of 235° East; and latitude 47° 30', and longitude 235° 30' East; and finds them fifteen leagues in breadth; very capacious, with a depth of 150 fathoms water, where whales and sea-otters were seen in great abundance.—If the ancient accounts of these places are referred to, there is found to be such an agreement between them and our own as to border on conviction.—When this sea or strait is entered, a clear, uninterrupted horizon to the East, presents itself to view in the longitude of 236° 30' East from Greenwich, which is no more than 460

leagues

fe

at

is

ci

M

to

ou

eac

dif

wa

ma

fpi

ma

in

glo

any

cou

unt

wh

gin

have

much

itain.

at the

ment

very,

their

disco-

dson's

Pacific

addi-

its of

18° 30'

; and

East;

eadth;

thoms

e feen

counts

found

m and

When

inter-

Celf to

from

460

agues

leagues from Hudson Bay, and occupies a fituation to the Eastward of Mr. Hearne's fea, agreeable to the observations before mentioned. If it should be asked why these straits were not penetrated, or at least some attempt made to penetrate them, the answer is at hand,—the destruction of our commercial enterprize by the ships of his Catholic Majesty.

The feveral voyages which have been made to the North West Coast of America, previous to those of the Felice and Iphigenia, have each thrown new lights, and made additional

discoveries in that part of the globe.

No fooner was the valuable commerce that was to be procured in King George's Sound made known to the world, than the active spirit of adventure arose; and, strange as it may appear, four different expeditions started in the year 1786, from different parts of the globe, to engage in this commerce, without any knowledge of each other's defigns, or of course suspecting any kind of competition, until they arrived on the Coast of America, when, as it may be supposed, any discouraging circum.france would come too late to make

make the adventurers shrink from the enterprize.

Previous, however, to every other expedition, a vessel was equipped in China in the year 1785, by gentlemen of the first mercantile abilities and reputation: the command of her was entrusted to Captain James Hanna, who fet sail in her to seek the distant continent of America, to explore its coasts, and to open such an intercourse with the inhabitants as might tend to a future commercial establishment with them. The fize of the vessel, which was under 70 tons, her equipment, which scarcely amounted to thirty persons, and every circumstance belonging to her, ferved to impress the minds of all concerned in the business with an high idea of the spirit of the man who had undertaken to conduct his little band of Argonauts in an almost untried course, and where dangers were not to be avoided, or prepared for by the communicated experience of preceding adventurers.

Captain Hanna, on leaving China, pursued his course in the vicinity of Japan, passing through the Laqueo Islands, and encountering fogs, vapours, and storms, till he arrived

in

in

pe

na

th

CT

w

an

CO

fea

Ca

on

to

fev

he

an

aft

hai

bo

mi

fo

the

me

ma

be

led

in King George's Sound,—the fecond European after Captain Cook had left it. The natives, presuming upon the inferior size of the vessel, and the confined number of the crew, made a desperate attack upon her. which was repulfed by the fuperior bravery and good conduct of their new vifitors.

These hostilities, however, soon ended in commercial friendship; and a quantity of sea-otter skins was obtained from them. Captain Hanna departed from these people on the most friendly terms, and proceeded to the Northward, where he discovered feveral founds, islands, and harbours, which he named Fitzhugh's Sound, Lance's Islands, and some particular parts which he named after Henry Lane, Esq; but particularly an harbour which he called Sea Otter's Harbour.

The journal of Captain Hanna was, as might be expected, very curious. He was fo kind as to submit the examination of them to us; and they appeared, in our judgment, to confirm the discoveries said to be made by De Fonte, and which may now be faid to be actually realifed by the knowledge we have of the Great Northern Ar-

chipelage. R 3

paffing unter-

urfued

enter-

expe-

in the

mer-

com-

James

distant

coasts,

th the

e com-

he fize

s, her

ted to

ce be-

minds

ith an

ho had

of Ar-

fe, and

led, or

experi-

arrived

. in

chipelago. Captain Hanna, we find, enters this Sound, as he esteemed it; whereas it is now known to be a part of the Northern Archipelago; but bad weather and an heavy sea obliged him to use his utmost expedition in getting out of it.

ric

in

Et

ver

Sou

exc

the

vou

Co

the

Ge

rio

to

and

plo

in t

in t

mo

fail

cor

Gu

Str

fail

m

In this voyage we see the extent of his discoveries; for his second voyage to the North West Coast of America, in 1786, did not lead to any thing further than what related to mere commercial adventure; and, before he could engage in a third, this active and able seaman was called to take that voyage from whence there is no return.

It was in 1786, that different bands of trading adventurers started up, as it were, both in India and England, to prosecute this commerce. From India, the equipments took place at Bengal and Bombay, under the patronage of the respective governments of those places. From the former sailed the Nootka and the Sea Otter,—from the latter, the Captain Cook and the Experiment. At the same period, another equipment took place, for the same purpose, in China; and the Sea Otter sailed from thence, and was joined by the Lark, which was sitted out with

with that intention, for the coast of America.

ters

it is

nern

avy

tion

his

the

did

vhat

and,

Rive

yoy-

ls of

rere.

cute

ents

nder

ents

the

ter,

At

ook

and

was

out

vith

About the same time certain merchants in England, and, in particular, the Messrs. Etches of London, engaged in a similar adventure. Having obtained license from the South Sea Company to carry on this trade exclusively, with regard to England, for the term of five years; and having been favoured with a permission from the East India Company to lade teas home from China, these gentlemen equipped the ships King George and Queen Charlotte in a very superior manner, and gave the command of them to Lieutenant Portlock of the royal navy, and who had already been frequently employed by them as master of a trading vessel in their service. These ships left England in the month of September, 1785, near seven months before any of the equipments fet fail from the different parts of India.

The Captain Cook and the Experiment, commanded by the Captains Lowrie and Guise, and under the superintendance of Mr. Strange, one of the Company's servants, sailed at the close of the year 1785, or early in the year 1786: they were equipped in the

R 4

beft

best possible manner by the public spirit of David Scott, Esq. of Bombay, who was the principal owner of them. Their commanders were men of abilities, and the inserior officers in every point of suitable character: so that considerable expectations were formed from such an equipment.

After remaining some time at Nootka Sound, they explored other parts of the coast, and arrived in Snug-corner Cove, in Prince William's Sound. In this progress they indisputably discovered that land to which Mr. Dixon gave the name of Charlotte's Isles, which he did merely from conjectural opinion, as they were never proved to be such till Captain Douglas, in the Iphigenia, sailed through the channel which separates them from what was then supposed to be the American Continent. Mr. Strange also first found the bay called Friendly Cove, which received its present name from that gentleman.

The King George and Queen Charlotte, though they possessed the advantage of being fitted out at the port of London, were appointed with numerous crews and officers of every denomination, as well as with an Po No ern bee Lo coi

and

the

wh

CO

to

th

th

th

me

the

Ch

Pr

he

by.

a p

Mı

the

the

wh

it of

s the

manferior

cter:

rmed

ootka coast.

rince

y in-

hich

otte's

Aural

to be

enia,

irates

to be

e also

Cove.

that

te,-

being

e ap-

ficers th an

nge-

arrangement of stores, &c. sufficient to command every advantage of trade, and also to make settlements, form sactories, which they were authorized to do, and build vessels, their voyage was tedious and dilatory; and their success, both with respect to commerce or discovery, by no means adequate to their superior equipment.

After these ships had separated, the Queen Charlotte proceeded to the Southward of Prince William's Sound; and continuing her course to that part of the coast named by Captain Cook Behring's Bay, she entered a port which then received the name of Port Mulgrave. Captain Dixon then proceeds to the Cape Edgecumbe of Cook, and from thence traces the coast till he arrived in a port which was honoured with the appellation of Port Banks; and finally discovered the Northern part of those islands whose Southern extremity was first discovered, as has been already mentioned, by the Captains Lowrie and Guise. The ship then takes her course down the Western side of these islands; and, rounding the Southern extremity of them, proceeds partly between them, and what was, at that time, supposed to be the continent

continent of America; but apprehensive of being entangled among these islands, she quitted them at once, and proceeded on her

voyage to China.

The King George remained a confiderable time in Prince William's Sound; from whence the dispatched her long-boat, at two different times, to Cook's River, which made a survey of some part of the coast between Prince William's Sound, that bore a considerable share in the general outline. She then left that Sound; and, after casually exploring the coast, and discovering an harbour or two, one of which was named Portlock Harbour, she took her course also to China; and both ships returned to Europe.

The Imperial Eagle, Captain Barclay, we believe, sailed from Europe the beginning of the year 1787; and not only arrived at Nootka Sound in August, but explored that part of the coast from Nootka to Wicananish, and so on to a Sound to which he gave his own name. The boat's crew, however, was dispatched, and discovered the extraordinary straits of John de Fuca, and also the coast as far as Queenhythe;—when, after the fatal catastrophe which happened to some of them,

3

his

to the plought no

m

fer tio

tov

W

ed

par the ner cov inle No

mo yet

coa

e of

fhe

her

rable

ence

erent

fur-

rince

rable

1 left

oring

two,

bour,

both

y, we

nning

ed at

I that

mish.

ve his

, was

inary

aft as

fatal

hem.

this

this ship quitted the coast, and proceeded to China; having performed the whole of the voyage in twelve months, which employed the King George and Queen Charlotte upwards of two years. The Nootka made no other discovery but that of distress and misfortune.

The year 1788 was productive of connecting, in some measure, the detached and separate discoveries of the ships already mentioned. There were then on the coast the ships Prince of Wales and Princess Royal, the Felice, the Iphigenia, Columbia, and Washington; who each contributed her share towards compleating the charts of the North Western part of the world which are attached to this volume.

The Princess Royal, Captain Duncan, in particular, enters the channel that separates the Charlotte Isles from the supposed continent, and proceeds exploring both sides; discovering numerous harbours, sounds, and inlets, which completely ascertains the Northern Archipelago. He occupies almost a whole summer in this station; and yet, strange as it may appear, quits the coast of America without knowing that Captain

Captain Douglas had already taken the fame courfe :-- vet has Captain Duncan, as might be expected from him, added many valuable remarks to the geography of this part of the world.

The Prince of Wales has added also confiderably to the geographical description of America. We have only to lament the loss of her commander to the country,—as he is now a prisoner with the Spaniards, and still supposed to be in that state of deranged intellects which immediately fucceeded the treatment he received from the commander of the Spanish ships. The part the Iphigenia and Felice bore in connecting these detached furveys, are recited at large in the pages of this volume.

The Washington entered the Straits of John de Fuca, the knowledge of which she had received from us; and, penetrating up them, entered into an extensive sea, where the steered to the Northward and Eastward, and had communication with the various tribes who inhabit the shores of the numerous illands that are fituated at the back of Nootka Sound, and speak, with some little variation, the language of the Nootkan peo-

ple.

pl

th

CO

an

pr

pe \mathbf{E}_{i}

fta

pa

ma

23 ho

no giv

ha

So

for

ing

Ea

the

qu

be

Ea

of

fame

night

uable

fthe

con-

on of

alofs.

he is

Rill

d in-

the

ander

genia

ched

es of

ts of

h she

g up

vhere

vard,

rious

ume-

ck of

little

peo-

ple.

ple. The track of this vessel is marked on the map, and is of great moment, as it now completely ascertains that Nootka Sound, and the parts adjacent, are islands, and comprehended within the Great Northern Archipelago. The sea also, which is seen to the East, is of great extent; and it is from this stationary point, and the most Westerly parts of Hudson's Bay, that we form an estimate of the distance between them.

The most Easterly direction of the Washington's course is to the longitude of 237° East of Greenwich. It is probable, however, that the master of that vessel did not make any astronomical observations to give a just data of that station; but as we have those made by Captain Cook at Nootka Sound, we may be able to form a conjecture fomewhat approaching the truth, concerning the distance between Nootka and the Easternmost station of the Washington in the Northern Archipelago; - and, confequently, this station may be prefumed to be in the longitude, or thereabouts, of 237° East of Greenwich. The ascertained longitude of Fort Churchill is 94° 12' 30" West of Greenwich; and, of course, the distance between between the Washington's most Easterly station is 1020 geographic miles; and, by the same calculation, from Hudson's House 660 geographic miles; and in the direction of East by North: but whether the intermediate part between these fixed points be fea, river, or land, is a question that must be left to the refult of future discovery.

Thus has been unveiled the whole of the American coast, particularly those parts between the latitudes of 50° and 55° North, and 47° and 48° North; and furely this furvey gives room for fomething more than conjecture on the subject. It will teach us also to pay some attention to the account of former navigators; fince those relations of them which have not only been suspected, but absolutely determined to be errors or fictions, now turn out to be real discoveries.

These particulars are faithfully extracted from nautical journals, and may be considered as interesting also, as they relate to the American commerce. It will, indeed, be for the honour of this country to bring these researches to a conclusion; for though it has been a received opinion that it would be in vain to look for a passage in Hudson's Bay to

N

for

pa

ye

th

No

de

the

Ea

ver

ver

int

of

the

wr

a k

ver

and

cor

are

ftre

the

any

wh

sterly

d, by

House

ction

inter-

its be

must

of the

ts be-

orth.

s fur-

than

ch us

nt of

cted.

r fic-

ries.

acted

confi-

te to

d, be

thefe

t has

be in

y to

ns of

the Southward of 67° latitude; and when we find held out to our view how much more Northerly ships must hold their course, at least fome part of their voyage, before they can pass from one side of America to the other. yet may not the fea feen by Mr. Hearne be that very highest point? - May not the Northern Archipelago, the Straits of John de Fuca, and Cook's River, all stretching to the North East, - some of them being more Eastward than this sea-may not these be the very passages?—Is it not possible that this very fea, feen by Mr. Hearne to push boldly into Hudson's Bay, or the Southernmost part of Baffin's Bay, be fome inlet or passage to the Northward of 67°?

If the corroborating proofs of former writers are brought forward,—if the having a knowledge that from the Copper-Mine River the Indians of Prince William's Sound and the Northern Archipelago procure their copper;—if from the Indians themselves we are informed that great waters, frue from ice, stretch themselves to the Northward;—if these particulars can be supposed to have any weight, how much will it be encreased, when it is known that ships have reached

between 61 and 62 degrees of latitude in Cook's River, where a navigable strait, of considerable extent, appeared to their view, free from ice or impediments of any kind; and where the rise and fall of the tide was so great, that there must be other extensive channels for the reception of the waters, which can only be to the East.

In no part of the year is ice found in Cook's River;—Mr. Hearne faw none in his sea, except on the margin of the shores, which may have accumulated there from the influx of fresh springs, &c.—The Western sea of America is also at all times navigable and free from ice, as far as we can ascertain, to the latitude of 64° North.

There is but one circumstance more before we close what we have to offer in favour
of a North West Passage, open to the purpose of navigation.—If, therefore, we cast
our eyes on the general map of the world,
particularly on the Northern portion of it to the
East, we find laid down on the chart that
great extent of land bounded by Bassin's
Bay, yet unexplored.—In the West we
perceive that portion of terra sirma, within
the arctic circle, bounded by ice, which
separates

fe pe the fee can the

wh Bai We

rol

mu read or i

feer

the two

rou

or to Sho peop

ture thou the

Prin Vo le in

it, of

view.

sind;

ras fo

enfive

aters.

ook's

s fea,

vhich

nflux

lea of

e' and

in, to

re be-

avour

pur-

caft

vorld.

tothe

t that

affin's

ft we

vithin

vhich.

arates

separates Asia from America, and which stopped the progress of Captain Cook; -let us then cast our eyes on that part of the sea feen by Mr. Hearne, and reconcile, if we can, the possibility of its being any part of the Frozen Ocean which we imagine to flow round those lands that are thought to reach to the Pole.—If it is the Frozen Ocean, to what height of latitude must the land of Baffin's Bay stretch ?—In what latitude the Western portion so bounded by sea?—We must either presume that these lands do not reach to the Pole, if this is the Frozen Sea; or if we conclude that they do, then the fea, feen by Mr. Hearne can be no other than the strait, or identical passage between the two oceans.

Can it be supposed that the Esquimaux round with their canoes either Bassin's land or the Western portion, to arrive at this sea. Should it not rather be believed that those people come from the Western side for the copper and the whale; and that this creature himself had made his passage through those very channels which had conveyed the roving tribe here from Cook's River, Prince William's Sound, or the Northern Vol. II.

The Indians seen by Mr. Hearne, and who, were destroyed by the party that conducted him through his dreary route, were, in all probability, a part of a tribe of the Western side, on an expedition to the mines to procure copper.—Perhaps they were in-

habitants

al

W

of

of

to

hi

th

in

fu

ted,

l by

into his

push

ptain

id to

re he

elieve

laffin.

azard

2°, or

rding

n that

n the

which

dfon's

nnels,

acious

r huge

affage. e, and

at con-, were,

of the

mines

ere in-

bitants

habitants of Cook's River.—Copper abounds amongst these numerous tribes;—it is the medium of barter with their more Southern neighbours. We have feen in their possesfion masses of considerable weight from the mines, and of extreme fineness. They told us that they went far Northward for it, and found the ore in the earth, scattered about, and, as we understood them, thrown up by a volcano from the sea. - The Indians seen by Mr. Hearne were Esquimaux, agreeing in manners and customs, and inheriting all that mifery of this extensive tribe, which is perceived on the Western Coast of America, as far South as to the latitude of 50° North:

It has been faid that the Spanish navigator, Don Francisco Antonio Maurelle, in 1775, visited that part of the continent of America not feen by Captain Cook in his progress to the Northward; and that this voyage, therefore, is peculiarly interesting to navigation, as he pronounces that no fuch straits are to be found as those of De Fuca, or fuch an Archipelago as that of Admiral De Fonte.

The

The particulars of this voyage, kept so secret by the Court of Spain, have been communicated to the world by that truly respectable, philosophic and learned gentleman, the Honourable Mr. Daines Barrington.—Its supposed merits for some time stood the test of criticism.—It received an additional authority after the return of our last circumnavigators, as it savoured their opinions that no credit was to be given to the supposed discoveries of De Fonte or De Fuca, which were now determined to be nothing more than the romance of a former century, or the siction of an enthusiastic mind.

m

al

W

fa

ra

m

by

in

an

R

in

In our turn, we do not hefitate to pronounce, that no attention whatever is to be paid to the charts of Mr. Maurelle, as totally contrary to truth and fact. They give no idea of the real position of the Coast of America; and, of course, involve the journals of the same navigator, from whence they have been drawn, in their own misrepresentations. There is no method more ready or more decisive, than to compare the chart of Maurelle's voyage with the chart of Captain Cook, or that which has been prepared from the voyage of the Felice and

pt fo .

com-

ly re-

man.

on.

d'the

tional

t cir-

inions

fup-

Fuca,

thing

itury,

o pro-

to be

as to-

y give

past of

jour-

hence

mifre-

more

re the

chart

been

the

ce and

the Iphigenia, and which comprehend all the discoveries made by other British navigators who have visited the American Coast. Mr. Maurelle's chart will then have abided a fair trial, and of course receive the judgment it deserves.

We have now stated fully, explicitly, and, we hope, without presumption, the different points which have given rise to our belief in the existence of a North West Passage.

An argument on which so much depends, requires every aid to support it that can be derived from any corroborating testimony; yet we shall not attempt to mention such as may be doubtful, however savourable they may be to our general purpose, without expressing our hesitation as to their authenticity.

Thus, if Mr. Peter Pond's discoveries were satisfactorily authenticated, they would operate powerfully in our favour, as they would materially correct the route of Mr. Hearne, by altering the sea seen by that gentleman in 72° to 65°, and consequently leave a ready and open communication between Cook's River and that sea; and, perhaps the same in Bassin's or Hudson's Bay; but we are

S 3 ready

ready to acknowledge that we are not without our doubts respecting Mr. Pond; as his account, however, is in every body's hands, we shall leave its claim to credibility exactly in the same state in which we found it.

But there is an author of great tespectability, whose observations we have already quoted, to whom we shall be indebted for further assistance; and as he states clearly the ancient accounts of the existence of the Archipelago of Saint Lazarus, and the Straits of John de Fuca, we rely with certainty on them, and are thus enabled, by his previous labours, to lessen our own. We shall only, therefore, with his assistance, state a few leading points, to shew the grounds on which we rest our belief of the existence of these places, which have been attributed by very learned men to the imposition of some, and the ignorance of others.

This author observes, that recent navigators have found an archipelago of islands, and the strongest indications of a large river, where such are described by Admiral de Fonte: and this, he adds, gives countenance to that too hastily exploded narration.—We have, it is true, old traditions or narra-

tives

vith-

s his

inds,

y ex-

nd it.

iecta-

ready

d for

learly

f the

1 the

cer-

y his

We

ance,

v the

of the

been

ne im-

thers.

navi-

lands.

river.

al de

nance

-We

narra-

tives

tives of the Archipelago of De Fonte, and the Straits of De Fuca, in Hacluit, Purchas and Harris, but on what grounds, or from what discoveries, is at present wrapped in obscurity. But Mr. Dalrymple comes. armed with better authority,—and informs us, that the Burgomaster Witson, in his second edition of the Nord and Ort Tartarye, in 1705, fays he had in his possession the original manuscript of the account of the celebrated navigator De Fonta, and not De Fonte, having surveyed Terra del Fuego in 1649.—This circumstance goes very far to prove that fuch a person did exist; and we may consequently form an opinion, that if he performed one voyage in 1649, that he might have accomplished the other as recited by Purchas, &c. in 1640; and the recent discovery of this very Archipelago ferves to countenance this opinion. But be this as it may, and whatever authority may be due to Burgomaster Witson, we are ready to vouch for the Northern Archipelago being in the same spot as that of De Fonta.

The account of the Straits of De Fuca is no less extraordinary.—A very curious piece of intelligence is communicated by

S 4 him,





IMAGE EVALUATION TEST TARGET (MT-3)



Photographic Sciences Corporation

23 WEST MAIN STREET WEBSTER, N.Y. 14580 (716) 872-4503

STATE OF THE STATE



him, on the authority of the Right Honourable Mr. Greville, who received it from
Sir John Macpherson, to whom it was related by some Spaniards at the Cape of
Good Hope; who informed Sir John that,
very lately, an entrance in the latitude of
47° 45' North was found, which conveyed
them in twenty seven days into the vicinity
of Hudson's Bay:—What can be said to such

extraordinary intelligence?

John de Fuca, according to Mr. Hacluit, was a Greek pilot, who in 1592, failed into an inlet of great breadth, between the latitudes of 47° and 48°, which led him into a far broader sea, wherein he failed twenty days, and arrived in the Atlantic Ocean.-He describes a great headland or island, with an exceedingly high pinnacle rock placed near it, which is, in all probability, the very island or headland whereon our friend Tatootche has his town and fortress; and as to the pinnacle rock, we have had ocular demonstration of its being placed in the entrance of this sea, as well as the great island or headland which we have particularized in the voyage of the Felice in that latitude.

Hofrom

as repe of

that,

veyed cinity

fuch

cluit.

f into

lati-

into

venty

an.— Iland,

rock ility,

our

for-

have

laced the

par-

ce in

De.

De Fuca, it seems, communicated this information to Mr. Lock, when that gentleman was at Venice, and offered to perform the voyage, on condition of receiving 60,000 ducats.—The venerable and parsimonious ministers of Queen Elizabeth. amongst whom was Cecil, refused: Mr. Lock being unable, out of his own private fortune, to reward the pilot, the matter dropped, though he continued to keep up a constant correspondence with him. Affairs taking another turn, it was determined to employ the pilot, and Lock went to Italy in order to bring him to England; when, on his arrival, he found that the pilot had died a short time before. Such is the account given by Hacluit, Purchas, &c. and adopted by all nautical historians since their time.

It is no less curious that another man, who was at Portugal about the same time, should have published a book, treating of a North West Passage, and stating that he had passed through it. This book was suppressed by the Court of Lisbon.—But to corroborate and strengthen my own affertions, I bring the authority of Captain Barclay's

Barclay's officers, &c. who faw every particular which I declare to have feen,—having furveyed these parts in a boar,—though he himself did not go within some leagues of the strait:—It is also to be remarked, that the Princess Royal, Captain Duncan, saw them also; and finally, we offer the proofs brought by the Washington, which sailed through a sea that extends upwards of 8 degrees of latitude.

In reading the accounts of the ancient voyagers, we were forcibly struck with the resemblance between the inhabitants as described by John de Fuca, and those with which we had a communication.—Amongst many particulars we will felect one, which is directly in point; independent of their being cloathed in furs and bears skins, as he mentions them, he goes on to tell us that they bind their childrens' heads between two boards when very young, which practice gives the head the form of a fugarloaf; and in our account of the people of Nootka, this custom has been particularly remarked, and we reckon Tatootche among the number of Nootkan Princes.—The latitude in which we found this strait placed, certainly

par-

n,---

1r.-

some.

e re-

ptain

, we

hing-

tends

cient

1 the

as de-

with

nongst

which

f their

ns, as

ell us

ls be-

which

fugar-

ple of

ularly

mong

e lati-

laced,

tainly

certainly differs from that in which the old authors have laid it down; but that may be easily accounted for, from the great difference between the cross-staff, which was the astronomical instrument of Columbus, and our quadrant;—and we believe, even a few years back, our navigators did not attend sufficiently to even the corrections necessary for the sun's declination, which will also produce a great difference of calculation.

Another account of a former date, relative to this passage, must not be omitted, which is the voyage of Thomas Peche, as given by Mr. Dalrymple.—He relates that he failed up the Strait of Anian, 120 leagues, in 1676, intending to return to England that way; but the month of October being well advanced, and the winds Northerly, -which, by the bye, we observed to be always the case, -he returned back, and coasting California, New Spain and Peru, came into the North Sea by the straits of Magellan, 1677:—He found from Cape Mendocino on the coast of California, the current set to the North East for more than 20 leagues within the channel:-But where these straits are situated.

ated, it is difficult to judge from the short account given of this man's voyage.

It would only encrease uncertainty, and involve enquiry in greater perplexity, if we were to enter upon an examination of the interior geography of this part of America. There are, it is true, charts formed of it, but it is impossible we can resign our judgment to them;—it is so easy to fill up spaces with imaginary lakes and rivers, that only tend to mislead us; and though the Arathapescow Lake bears all the marks of authenticity, yet we know not from any respectable authority, that its situation is astronomically fixed.

We must beg leave to add one more conjecture, which is that of Mr. Dalrymple, and in which I perfectly coincide, that the Lake de Fonte may be the identical Lake Arathapescow; which, if that should be the case, communicates with the Northern Pacific Ocean: and the Arathapescow Lake, according to two Indian manuscript charts in the possession of the Company, possess a communication with Hudson's Bay;—a circumstance which induces Mr. Dalrymple to remark, with his usual sagacity, that

, and
if we
of the
erica.
of it,
judgspaces
only
Araf auy re-

fhort

on is
conmple,
it the
Lake
he the
harts
feffes
;—a
mple
that
it

it would be highly expedient to examine what obstructions there are to navigate thither; for this lake is reported by Mr. Hearne,-from the information of the Indians, to be about 400 miles in length. He is also of opinion, that the most effectual method of making this examination, would be from the Arathapescow Lake, which by the observation of the longitude of Hudson's house, appears to be much nearer Hudson's house than Mr. Hearne's map represents it.- Indeed, though that gentleman has much merit for his enterprising spirit and painful researches, he has left much yet to be done; for it cannot be supposed that Mr. Hearne could possibly be qualified to form a chart of fuch extensive regions which should be definitive.

It may also be observed that the Hudfon's Bay Company have an house in
53° o' 32" North, and longitude 106° 27' 20"
West, which is above 530 geographic
miles from their nearest settlement in the
Bay; the distance, therefore, to compleat
the communication between that place and
Nootka, is above 700 geographic miles.
On the authority of Mr. Turner, the Hud-

fon

fon Bay Company's surveyor, the Indians report that the river continues to be navigable as far above Hudson's house as below it, and that it is as easy a navigation as that of the Thames, there not being one fall or rapid, after passing that near Winipig Lake, in a course of more than 200 miles: but it is probable that the communication between Hudson's Bay and the West Coast of America would, with more facility, be made in an higher latitude, by means of the Chesterfield inlet, or some of the inlets and rivers from Hudson's Bay, connecting with the Arathapescow, Dobaunt, and other lakes.

Of the navigation of the Western side of America we are clear and decided, as well as of those inlets, great sounds, and openings of the sea at the back of Nootka.— And as to the Eastern side of the continent, though, as yet, we have nothing but conjecture in favour of the belief that either through Hudson's Bay, or the Southern parts of Bassin's Bay, navigable inlets may be found to communicate with the Eastern Pacific Ocean,—one circumstance is clear in our favour, which is, that we have

as begation
as one
inipig
miles:
cation
Coast
ty, be
ans of
inlets
necting

d other

openotka.—
tinent,
it coneither
uthern
ts may
Eaftern
s clear
have

the most incontestable proof that the geography of Hudson's Bay is yet but imperfectly known, and that with Bassin's Bay we are wholly unacquainted; so that the idea of the discovery of a North West Passage still continues to have a reasonable foundation.—And we trust that the servants of the Hudson's Bay Company will conquer every aversion we are informed they have hitherto possessed to those Northern expeditions; which may, at length, end in the discovery of a North West Passage.

ACCOUNT OF THE TRADE

BETWEEN THE

North West Coast of America and China, &c.

IT must afford a very animating satisfaction to every patriot mind, that the trade and commerce of this country are gradually extending themselves over every part of the globe; and that from the encouragement given by wise ministers, and the enterprising spirit of opulent merchants, every corner of the earth where the winds blow and the sea rolls its waves, will, sooner or later, be explored, to encrease the wealth, the power, and the prosperity of the British Empire.

To Captain Cook, among other great and public benefits, we are indebted for the commerce of the North West Coast of Ame-

rica,

0

al

Vä

h

ica, and its profitable application to the China market; a commerce, which when more known, and of course more cultivated, will, we doubt not, prove of the first advantage to this country.

DE

. Bc.

fatis-

at the

y are

every

e en-

ants,

winds ooner

ealth.

ritish

t and

the Ame-

rica.

The riches which the immense Southern Pacific Ocean offers to the adventurous spirit of trade, is far beyond the present conceptions of it; and the empires of China and Japan may not only become new sources of commercial advantage to this kingdom, in the exports of her manufactures, but prove the means of encreasing her maritime strength; and thereby aggrandizing, in the most ample manner, the power of the British Empire.

In the preceding pages, which contain our observations on the probable existence of a North West Passage, some account is given of the several adventurers to the North West Coast of America since the discovery of its valuable commerce by Captain Cook. The fate of them, as it generally happens in all new schemes of adventure, has been variously unsuccessful.—Two of the small number of ships which have failed thither, have been wrecked, and others have proved Vol. II.

unfortunate either from the bad management or ignorance of their conductors; from whence a very false idea has arisen, that the trade of the North West Coast of Ame-

rica is an unproductive business.

Other opinions have been propagated which are extremely unfavourable to the adventurers who have engaged in this commerce. It has, indeed, been boldly afferted, and by many as confidently believed, that they have been engaged in a contraband trade on the American Coast .- It must, indeed, be extremely mortifying to those gentlemen whose patriotic and commercial spirit has led them into such adventurous undertakings, to find, that in addition to the great losses they have sustained, their characters, as fair and honest merchants, are attacked and calumniated: but the accusation, - which springs either from envy or ignorance, is founded in falshood, -and will, we trust, find a refutation in the commercial arrangements of those voyages which occupy the preceding pages of this volume.

The most immediate articles hitherto imported from America, have been the seaotter skin, and furs of an inferior value, of

which.

th th hi

b

co for the

ope

pa

is of try

Hu

Coa

purfelv with

expe

n

it.

b

10

13-

d,

at

nd

ft.

ose

er-

us

to

eir

ts,

ac-

vy

nd m-

ch

he.

m-

ea-

of

ch

which we have every reason to suppose there will prove a very great abundance, whenever the industry of the natives shall. be duly excited to extend their collection of them.—Besides, it should be observed, that this trade is in an infant state, and has been hitherto carried on only, as it were, in the vicinity of the American shores; -as those parts which have been already visited, are not, as has been imagined, the coasts of the continent, but an archipelago of islands, forming a kind of barrier to it. When, therefore, a commercial communication is opened with the continent itself, which there is every reason to suppose is numerously inhabited, a great and very valuable fource of commerce will be unfolded to our country; forming a chain of trade between Hudson's Bay, Canada, and the North West Coast of America.

The articles hitherto employed in the purchase of American furs, &c. are in themselves but of small value, when compared with the prices which these furs obtain at China and other markets; but when the expence of conveying them to their desti-

T 2

nation

nation is taken into the account, their acquired value is of no trifling confideration.

The first adventurers employed iron, beads, glass and Indian gewgaws, as the medium of barter; but they who fucceeded them, added British Woollens to the trade, and whole villages of American natives were feen clad in blankets, and decorated. with every article of English dress. Indeed, after some time, the Indians became so fond of wooflen articles, that no commercial engagement could be formed with these people in which they did not form the commanding inducement. The fea-otter skin may be a more beautiful and warmer garment, but it is infinitely more cumbersome than the blanket; which, when once adopted, was preferred in the most decided manner, from a fense of superior convenience; and respecting the articles of European dress for which their simple fancy or a love of novelty might be supposed to impel their choice, they might be fo varied as to keep awake those prepossessions till they become habits, whose calls must be supplied by British manufactures.

The

The number of people to the Southward of Nootka Sound, as far as the latitude of 45° or 46°, amounts at least to near fixty thousand. The calculation is made from the number of villages, each of which contains from fix to nine hundred inhabitants. To the Northward of Nootka, as far as the latitude of 61°, they are much more numerous; it may therefore be reafonably concluded, that the line of sea coast on the Western side of this Archipelago, without adverting to the Eastern side, possesses upwards of an hundred thousand people; which, after all, forms no very great degree of population for such an extensive length of country.

Something like a correct estimate may, therefore, be made of the advantages that would arise from supplying such a number of people with British manusactures, by calculating the probable exports, which, in this early stage of the North West American commerce, might be made from this country of coarse woollens, iron, cutlery, manusactured copper and tin; which, in particular, when worked up into the various articles in which it is commonly employed,

T

would

The

ac-

ion.

ron,

the

eded

rade.

tives

rated.

deed.

fond

l en-

eople

and-

may

nent,

than

pted,

nner,

and

drefs

ve of

their

keep .

come

Bri-

would form an immediate, as well as a very considerable export, as on several parts of the coast it was found to be the favourite object of the Indian market. It is, by no means, necessary to observe, that in proportion, as the manners of these people improved, and their civilization advanced, all these commercial articles would find an

encreasing demand.

The exports of America will confift of furs of the following species :- The seaotter, the different kinds and qualities of which have been particularly described in the voyage of the Felice;—the beaver. marten, fable, river-otter,—called by the natives capuca, - the ermine, foxes of different kinds, and particularly that whose skin is of a jet black; - grey, white and red wolves, wolvereens, marmots, racoons, bears, mountain-sheep, whose sleece is of extreme length and fineness, with the common and moose-deer or elk.

The fea-otter, though an amphibious animal, might, perhaps, have been more correctly classed among the sea-furs; for it is the peculiar happiness of this country. that the sea which washes its coasts, shares

with

parts

urite

y no

pro-

eople

nced.

nd an

ft of

e fea-

ies of

ed in

eaver.

y the

f dif-

whose

e and

oons,

is of

com-

bious

more

; for

ntry,

hares

with

with the land the plenty of commercial produce. The furred seal, sea-cow, sealion, the speckled seal and common seal, abound there.

Ginseng might also become a very valuable article of American export; for although it has not hitherto been found in great abundance in the vicinity of Nootka, the Northern parts, more particularly the shores of Cook's River, produce it in inexhaustible plenty. The ginseng of this part of America is far preferable to that of the Eastern side, and approaches nearer to that of China, which is universally considered of a very superior quality to the best ginseng of European exportation.

But the most valuable branch of commerce, which is offered spontaneously by the North West American Coast, is the Whale Fishery, which may be carried on to any extent; as those sish, both of the black and spermaceti kind, are universally abundant in those seas, with other marine animals, which yield an oil of a very superior quality. And here I shall beg leave to offer some observations on the probable advantages which may be derived to Great T 4

Britain from this fishery, not only in the Northern but the Southern Oceans; the former abounding with the black whale, and the latter with the spermaceti species.

These Fisheries are of such extent, reaching from Cape Horn to the Line, as, with that of the North West Coast of America, to be capable of employing feveral thousand tons of shipping. Even in its infant state, one hundred sail, at least, each vessel having thirty men on board, might be employed in this valuable branch of commerce. Of a ship's company, according to this regulation, I should suppose that twenty would be feamen, or people acquainted with the business of the fishery, and that the remainder would be boys apprenticed, or landmen, who are frequently received on board, and employed in these voyages: the number of feamen amounting in the whole to three thousand. Nor can it be supposed that this commerce, conducted under the influence of British liberty and the spirit of British merchants, would not encrease. Indeed, the acquisitions of it are so favourable to our own manufactures, and in such continual demand

the the

hale.

ecies.

tent,

e, as,

st of

veral n its

each

night

h of

rding

that

ac-

hery,

ently

these

unt-

Nor

erce,

itish

ints,

uisi-

own

de-

and

mand from foreign countries, that to supply the home and foreign consumption of its. several articles, would prove a most advantageous extension of the trade and navigation of Great Britain. But another important benefit will refult also from these fisheries; they will very greatly enlarge that nursery of seamen which may be considered as the mine of British strength and glory.-Nor do I hesitate to foretel, that if this branch of commerce is left free, and is not fuffered to be shackled by chartered privileges and legal monopolies, that it will, in a very short time, make such returns, as to discharge Government from the expensive encouragements of drawbacks and bounties.

It would be presumption in me to recommend any system of regulations for the due conduct, controul and encouragement of these sisheries, when such abilities and commercial knowledge as is possessed by Lord Hawkesbury, enlightens the proceedings of that branch of the administration which appropriates its labour and attention to the trade of our country; but I shall, nevertheless, take the liberty to suggest, that each ship employed in this commercial service, should be obliged to have on board six or eight apprentices, who should be limited with respect to age. If eight in number, four of them should not be more than ten or twelve years of age;—two others should not exceed sourteen years, and the remainder might be confined within the age of sixteen. The term of their apprenticeship should not be extended beyond sive years.—It would be needless to explain the utility and advantage of such an arrangement.

The navigation of these seas is most admirably adapted to form a school of maritime experience, while its peculiar safety is equally calculated to encourage mercantile speculation.—Nor should it be passed by without observation, that ships employed in the sishery or sur trade, may always depend upon such abundant supplies of almost every kind, as not only to surnish a plenteous variety of that whole-some food, but also to become an object of commercial consideration, while the Sandwich Islands offer a station for intermediate repose, where health animates the gales,

and

i

ercial

board

ild be

ht in

more

- two

s, and

vithin

their

ed be-

less to

f fuch

most

ool of

eculiar

ourage

l it be

t fhips

may

t fup-

t only

whole-

ject of

Sand-

nediate

gales,

and

and every species of refreshment is to be found on the shores.

The various articles of trade, both of an import and export nature, in this new region of commerce, which might be considered as attending upon our entrance into it, have already been mentioned; at the fame time we ought to keep in view, as an object of a great future advantage, those mines which are known to lie between the latitudes of 40° and 60° North, and which may hereafter prove a most valuable source of commerce between America and China. But to give them effect, as well as to forward other beneficial purposes, establishments must be formed, for which the North West Coast of America offers a mild climate and a fruitful foil, where grain of every species may be cultivated with a small portion of industrious exertion, particularly in the vicinity of Nootka, and in the country of New Albion.

Such is the general account we have it in our power to communicate of the commerce of that part of America which has fo lately been unfolded to us. We shall now proceed to discover the connection it

has

has hitherto formed with China, together with the prospect of opening a trading intercourse with Japan; which, if revived, and there is no doubt of the possibility of such an event, might, in due time, become an object of the first importance to the mercantile interest of this country.

m

th

is,

ha

tin

mı

in

the

ing

and

cor

fub

mi

tica

COL

hea

Ru

the

the

fur

the

H

to

me

The furs obtained by the several adventurers to the North West Coast of America, have been carried to the Canton market, where they were sold at very high prices.—The circumstance of supplying this market with American furs, has proved the means of opening a channel of trade between England and China for the Canadian and Hudson's Bay surs, which had not hitherto been attempted.—These surs also sold extremely well.

The commerce between Great Britain and the Empire of China, is altogether of fuch importance, that an investigation of those causes which operate to continue the balance of trade against us, and which may lead to a discovery of the means not only to diminish that balance, but to turn it in our favour, will, I trust, be favourably received by the public; and, in a particular manner,

ether

ading

vived.

ity of

ecome

mer-

idven-

Ame-

mar-

high

g this

red the

de be-

Cana-

ad not

rs also

Britain

her of

ion of

ue the

h may

t only

it in

urably

ticular

anner,

manner, by that great commercial body, the Honourable East India Company.—It is, indeed, but justice to declare, that much has already been done by them; at the same time truth compels me to observe, that much yet remains to be done, not only in giving every possible augmentation to the exports of this country, but in opening new channels of commerce, whenever and wherever an opportunity offers to accomplish such a desirable object.

In pursuing the general outline of this subject, and we do not profess to be so minutely informed as to engage in a particular discussion of it; we shall class the commerce of China under the following heads:—

First. The trade between China and Russia by land; in which may be included the North Western commerce by sea, as the principal staple commodities are chiefly furs, in which England participates, from the large quantity of the Canadian and Hudson's Bay furs sent from this country to Russia, and from thence, by the Russian merchants, by a long and circuitous land carriage, to Pekin.

Secondly.

· Secondly. The commercial connection between Great Britain and China.

Thirdly. The commerce between foreign nations with the country powers in India and China.

It is not necessary for me, were it in my power, to describe the vast extent of the Chinese Empire, and the state of its prodigious population. It is sufficient to observe, that fuch a country, and fuch a people, would form a commercial alliance of the first magnitude with Great Britain. The English certainly enjoy the far greater part of the import trade at Canton; but the whole European commerce, which, of course, involves our own, labours beneath very oppressive and encreasing disadvantages. Not can I understand upon what principle of found policy we continue to fubmit to the will and pleasure of the Chinese government, in our commercial concerns with it.

Ol

aı

CO

to

pe

of

qu

an

If we were to form our opinions of the general character of the inhabitants of China from those who inhabit the banks of the Canton River, it would be doing them a great injustice. A trading sea-port, which offers

n foers in in my of the prodioferve, eople, of the The er part ut the h, of eneath ntages. brinciubmit e go-

ection

of the China of the hem a which

ncerns

offers little or no other communication than with custom-house officers, brokers, and the inferior rank of tradefmen, does not qualify the voyager to judge of the nation to which it belongs; but, forming our opinion from those who have had opportunities of visiting the interior parts of China, we are disposed to believe that the Chinese are a liberal, enlightened and polished people, and that they profess themselves of fuch a character. It cannot therefore be supposed, if an Ambassador was sent to China from this country, with all the appropriate accompanyments of fuch a character, that he would not be received with fuitable respect and dignity.

Various are the oppressions which afflict our commerce with this part of the East, and it would require, perhaps, consummate skill in the arts of negociation, as well as a complete knowledge of the commercial history of China, and of the temper of the people, to bring any liberal arrangement of commerce between the two nations to a conclusion. The Chinese are well acquainted with the power of Great Britain, and they regard it with very considerable

appre-

apprehension. I relate it as an incontrovertible fact, that the Hoppo or Vice-Roy of Canton, in the year 1789, in his usual information to the Court at Pekin, transmitted a false account of the European shipping at his port. The encreasing number of them, particularly those of the English nation, was rather an alarming circumstance to the ministerial officers at Canton; and had the Emperor been informed of it, they would have been subject to his displeasure, from the supposed danger of suffering such an affemblage of foreign vessels. But they hushed their own fears, and satisfied their patriotic scruples, by remitting the usual revenues arising from foreign trade to the Royal treasury, and configning the encreased collection of duties to their own coffers.

At this port, as if it were contrived to shackle and oppress the European commerce, every transaction, of a commercial nature, comes under the jurisdiction of a body of merchants, consisting of eleven persons, or more, who are named the Hung, or the Houang.

On

pc

m

If.

in

fre

wi

bu

to

cai

It

off

w

wi

W

pro ne

po

sta

ver-

y of

l in-

anf-

hip-

nber

glish

ance

and

they

fure.

fuch

they

their

ufual

o the

en-

own

ed to

com-

ercial

of a

even

ung,

On

On the arrival of a ship at Canton, one of these merchants is appointed to conduct all her commercial concerns. He is then termed the fecurity merchant, and every trading transaction, relative to the vessel over which he is placed, entirely depends upon his controuling pleasure.—With this extraordinary authority, he possesses the power of arranging the trade of the cargo which he superintends, in any shape that may best answer his private advantage.-If, therefore, it should appear to be his interest to prevent the imported articles from coming to an equitable market, he will, by no means, consider the importer. but himself. For the native who wants to buy, and the stranger who wants to fell, can have no communication with each other. It is this strange, oppressive, intermediate official merchant, who acts for both, and to whose arbitrary dictates both must submit, without any means of revision or of appeal. While this fet of men remain in their present state of power, the imports can never come to a fair market, or the exports be reduced by competition to an equal standard.

Vol. II.

IJ

The

The greater as well as inferior Mandarins or Custom-house officers, subject the Houang merchants, in their turns, to heavy impositions, for which the latter reimburse themselves, by levying contributions on the European commerce.

All goods entered at Canton pay a very exorbitant duty in the first instance;—and if their owner should exercise the power which he has of objecting to the Houang merchant's price, he nevertheless cannot reembark a single article of them; as merchandize once landed at the port of Canton, can never be removed from thence, but by the native trader who may purchase it. A greater check on the spirit of commerce cannot be well conceived than such a tyrannical regulation.

The duties, at this port, have long been in a state of progressive encrease, and have, within these few years, advanced to 50 per cent.—The actual amount of them being no longer paid into the Royal treasury, for the reasons already mentioned, the Mandarins are become more and more avaricious, in proportion as the revenue from the duties encreases; and, as they are imposed

in V in tic

Pe

hi

tais the and aug Ind

carg is di as it

to J

fho:

or p
justi
perso
so th
to th

is to
Al
ing t

arins

Hou-

im-

burse

n the

very and if

which

mer-

ot re-

mer-

Can-

ience,

rchase

com-

g been

have,

to 50

m be-

afury,

i, the

e ava-

e from

y are posed imposed at the pleasure of the Hoppo or Vice-Roy, he contrives to accumulate an immense fortune during his administration; which, however, he is obliged to share, in some degree, with the ministers at Pekin, in order to prevent a discovery of his extortions on the Europeans at Canton.

All ships on their first arrival, pay a certain measurement, which is calculated by their tonnage, amounting to an heavy fum, and, within a few years, has been greatly augmented. A ship belonging to the East India Company, pays, I believe, from £.800 to f. 1200. All goods must be conveyed on shore by the boats of the country, so that continual robberies are committed on the cargoes fent for the ships to Canton, which is distant about fourteen miles; and strange as it may feem, no remedy is to be found, or punishment inflicted upon such open injustice. The Houang man is the only person to whom an European has access; fo that the foreign merchant is left entirely to the mercy of an agent whose interest it is to oppress him the most.

All Europeans are prohibited from entering the city of Canton; and if any should U₂ persist

persist in paying it a clandestine visit, as some have done, they are severely bambooed and turned back again. The Chinese call

an European a Fanqui.

It must, however, be observed, that the idea of the Houang merchants being fecurity for each other, is entirely fallacious; -for these commercial guardians are sometimes known to become bankrupts, and many Europeans have fuffered severely by the failure of them. I have some reason to imagine that the debts due to British merchants, and on which account Captain Panton in the Racehorfe, was fent to Canton, are not yet liquidated; and which, being incurred by the failure of a very confiderable Houang merchant, evidently proves that this body of men are not fecurity for each other. This debt amounted to fome hundred thousand pounds, part of which has been paid by installments, which have been in a course of payment for the space of ten years, without interest.—This money has, however, in fact been paid by the Europeans themselves; as, in order to discharge the debt, an additional duty has been laid on all European articles, which still conti-

nues:

t

tl

p

 \mathbf{f}

do

an

du

fei

nues: and as Great Britain possesses by far the greatest share of the China trade, she fuffers proportionably in these heavy and accumulating impositions.

This embaffy did not greatly enhance the consequence of the English nation in the opinion of the Chinese.—Lord Anson and Captain Panton stood in a very different view of respect and importance, -not that I mean to be understood as if the latter gentleman was deficient in any of those requifites which could give confequence or effect to his commission; on the contrary, he possessed them all,—but he was not, by any means, properly supported, or cloathed with that official consequence necessary to impress the China people with a due respect for, and awe of the country from which he came.

It is indeed a very evident, as well as mortifying proof, that the English name does not posless that consequence with the Chinese, which it merits in every country and corner of the globe, from their conduct towards the East India Company's fervants, who constantly remove to the . U a . .

iderable ves that for each ne hunnich has ave been space of s money the Eu-

ischarge

een laid

ll continues:

sit, as

booed

le call

at the

lecucious;

fome-

s, and rely by

eason to

sh mer-

in Pan-

Canton,

, being

Portuguese city of Macao for several months of the year.

In the feafon of 1789, on the arrival of the Company's ship in China, it became necessary for the supercargoes to remove, as usual, to Canton; on which the accustomed application was made to the Chinese for the common formality of permission. — This was, however, peremptorily refused, on the pretence that this application should be made through the Portuguese, who refused to exert themselves; and thereby the Portuguese governor of Macao had the power of throwing very confiderable impediments in the way of the British commerce. This disagreeable business was, however, at length fettled, but not without considerable delay, and, in all probability, some extortion.—But during this oppressive interval, the valuable ships of the East India Company lay at anchor in the Bocca Tigris, or at Wampoa, as they arrived, and without being able to procure the usual refreshments. Indeed the enormous fums constantly paid for the removal of the Company's servants to and from Canton, from whence they are forced by the Chinese, is not only a great com-

th

f

b

W

je

ra

mercial

onths

irrival

ecame

ve, as

tomed

for the

-This

on the

e made to ex-

uguefe

hrow-

in the

is dif-

length

delay,

-But

luable

at an-

oa, as

o pro-

r the

o and forced

com-

ercial

mercial enormity, but a degrading compliance on the part of Great Britain.

The Portuguese also, in this distant settlement, assume a language and conduct to British subjects, which cannot be at all reconciled with the comparative state of the strength, power and importance of their respective nations.—It is no uncommon thing at Macao, for the Company's servants to be imprisoned and otherwise ill-treated on the slightest pretences, and obliged to practise submissions which the service avarice of commerce can alone induce them to suffer, while it silences the resentment of those who employ them.

From all these circumstances the conclusion is at once forcible and evident,—that the trade between Great Britain and China should be arranged on an equal and respectable establishment.—Nor, if the proper means were employed, would such a desirable object be so difficult to accomplish as is generally imagined.

It is not to be supposed that the infant trade of the North West Coast of America to China escaped those depressing arrangements which narrow the advantages

U4 and

and difgrace the spirit of the long established and superior channels of commerce with this part of the Eastern world.—We selt and execrated the inconveniencies of them; but still a prospect of considerable advantage unfolds itself to the views of a liberated commerce, which would justify any encouragement from this country.

No communication had as yet taken place between the Russian Kamschadale and Siberian Provinces with China, but by land; and that intercourse having been interrupted for many years, -in consequence of disputes which arose, and have never been fettled between the courts of Petersburg and Pekin,—it became a matter of contemplation to have connected, in a great degree, the commerce of the North West Coast of America and these provinces with that of China and Japan.—If such a project had been carried into effect, it would have produced very beneficial confequences to this country; as her manufactures, instead of being fent through the empire of Russia, by way of Petersburg, and from thence into Siberia and Kiascha, would have been imported immediately by sea, and the furs

of

ha

fre

pa

tre

th

en

W

he

re

fo

W

m

th

by

be

W

no

th

fol

to

Fr

ith

felt

m ;

an-

ted

en-

ken and

id:

ipt-

dif-

een

and

pla-

ree, t of

t of

had

prothis

of Ma.

nce

een furs

of

of those countries received in barter; which, with the North West American furs, would have been sold at Canton, and the proceeds, from the natural channels of commerce, paid without compunction into the English treasury there, which would tend to lessen the exports of bullion from this country.

By this trade, Great Britain might have encreased her exports of broad cloth, coarse woollens, cottons, linens, hardware, and her tin and copper in all the variety of articles into which those metals are manufactured; for which would be received, as before observed, furs of all the various and valuable kinds with which that part of the world abounds. The quantity of exports must have been very considerable to supply the Russian provinces; and supplying them by this mode would prove the means of beating out of the market those French woollens and ironmongery with which it is now supplied; -as it cannot be supposed that the inhabitants would not prefer the folid and lasting manufactures of England to the flight cloths and brittle hardwares of France.

The

The confideration of this part of the Northern commerce naturally forces upon our attention the necessity of opening the Northern provinces of China, as well as the kingdom of Japan, in order to extend this chain of commercial intercourse.— Such an arrangement would open an instant and extensive channel for British manufactures, particularly those of tin and copper, more especially the former; the exports of which being of the first importance to this country, we consider as a subject that demands a distinct discussion, which it will receive in the succeeding part of these observations.

The present exclusion of the European nations from all the ports of the Chinese empire, except Canton, is a serious disadvantage to Great Britain.—While from the arbitrary regulations of the Chinese government respecting European commerce, our exports, besides the heavy duties to which they are subject, are taken by the purchasers at a price sixed by themselves. The same tyrannical and dishonest principle operates to enhance the price of every article we receive in return, and is the cause that

r

the

oon

the

las

end

ant

nu-

op-

orts

e to

that

will

ob-

ean

nese

fad-

the

ern-

our

hich

:ha-

The

ope-

ticle

that

fo

fo much bad tea is imported into this country.

It would be equally idle and impertinent to observe on the prevailing habits of all ranks of British subjects for the beverage produced by this oriental plant. It has long ceased to be a luxury among the great; and is become a kind of necessary of life even among the poor.—Though produced in the most distant quarter of the globe, its use is so naturalized to this country, as to be an article of general consumption, and productive of a very considerable public revenue*.

* This herb, which is supposed to possess qualities of a pernicious tendency by many medical writers, is, on the contrary, considered in China as replete with medicinal virtues. Its use in the country where it grows is universal and continual; and a doubt of its salutary nature, would be treated there, as arising from the most inveterate folly, or the grossest ignorance.—An inhabitant of China will tell you, that it braces the nerves,—invigorates their tone,—strengthens the stomach, and relieves depression.—It should, however, be observed, that the black teas only are in general use among the Chinese; and that the green and bloom teas are in a great degree, if not altogether, manusactured for foreign markets.

If, therefore, it is a national object to procure the teas and manufactures of China of better qualities and at a cheaper rate,some method should be devised by the British government to procure the Northern ports of that country to be opened to us, as well as to emancipate our trade from the vexatious bondage beneath which it groans in the only Chinese port which our ships are allowed to enter. To effect this, -and I have not the least doubt but it might be effected,-it is humbly fubmitted, whether it might not be proper to fend an embaffy directly to Pekin, with fuch a degree of confequence and splendour attached to it, as becomes the representative of a British monarch bearing his credentials to the fplendid court of a great Oriental fovereign.

The opening the door of these ports, by encreasing and improving the means of communication between the two countries, would produce the greatest advantages to each; and, without enumerating the particular benefits which would be derived to our own, I shall just observe, that by the exports of our tin alone, commerce would add an artificial mine of national wealth

to

ina

3ri-

ern

us,

the

ans

ips

nd I

t be

her

affy

on-

, as

mo-

en-

by

om-

ries,

to

par-

d to

the

buld -

alth

to

on Great Britain. In consequence of such an arrangement, the hitherto little known, but polished and wealthy kingdom of Corea, would be open to the British adventurer:—and, independent of the empire of Japan, we know not how to express our idea of the vast and inexhaustible sources of commercial advantage that would be gained by pursuing the system which is the object of this memoir to suggest and to recommend.

The finest teas are produced by the Northern provinces;—we should therefore receive them from thence free from that adulteration which the avarice of the Houang merchant not only allows but encourages.—The raw silk of those countries would also come to our market of the finest quality.

The kingdom of Corea would receive, and eagerly receive, the same manufactures as China, with this important addition,—that in so cold a climate, they would have our woollens directly from ourselves, instead of the light French cloths which make their way to them by the circuitous route of Pekin from Russia, or more immediately

high price of woollen goods, occasioned by the expensive mode of importing them, these people have recourse to thick printed cottons, which, after all, are by no means sufficient to protect them from the severity of their winters. This country produces the finest tea, but no silk. The Coreans receive it however from China, and return it thither to great advantage, worked up into silks and damasks, of a very fine and rich fabric. It is here also that the curious sailing waggon is to be seen, which is a very serviceable machine in the low and marshy grounds towards the Corean sea.

in

in

W

fo

of

fp

co

rai

hi

fill

tir

th

fo

ve

th

th

te

w

be

na

tic

Fo

The empire of Japan may be considered as a source of commerce distinct from that of China; but it is, nevertheless, open to the same spirit of commercial adventure,—contains similar resources, and promises to be a most profitable mart for British manusactures. The communication which one of the ships captured by the Spaniards at Nootka Sound, had with this country, in her voyage to the North West Coast of America, proves, in the fullest manner, that the inhabitants would gladly enter into a trading

ery

by

m,

ted

ms

ity

ces

ins

rn

up

nd

us

a

nd

ed

at

to e,

es

2-

ne at

in

of at

ıg

trading intercourse with us. It was, indeed, intended to have sent a ship from Canton in the present year 1790, had not the North Western commerce been interrupted, and for a time, at least, destroyed by the ships of his Catholic Majesty. From very respectable authority we are assured, that furs sell there at an immense price, while the country, climate, and inhabitants will warrant a more than probable conjecture, that such a commercial intercourse would prove highly advantageous to this kingdom.

China exports thither a few broad cloths, filks, cottons, sugar, hardware, furs, and tin in blocks, which fetches there almost the price of silver, as they use it not only for all culinary purposes, but to form those vessels and ornaments which they employ in their religious ceremonies.—In return for these articles, the Chinese receive gold, fine teas, and pure copper. But, upon the whole, the trade is not very considerable between these countries.

It is well known that the only European nation which enjoys a commercial connection with the Japanese, are the Dutch.—
Four Dutch ships are annually dispatched thither

thither from Batavia, and each of them pays an hundred thousand dollars for the privilege of this profitable traffic; of which a very adequate idea may be formed, when it will bear the previous impost of such an enormous sum.-The Dutch are too sensible of the advantages of this monopoly, not to clothe the whole in all possible fecrecy, or to colour it with every kind of fallacious description. But however ignorant we may be of their particular imports, exports, and mode of trade, we cannot but know that it is extremely advantageous to them, and would, consequently, prove of equal, if not fuperior benefit to us.—It may not be improper to add, that there is every reason to suppose the navigation to and from Japan to be a very fafe one, when undertaken at particular seasons.

The Chinese also engage in a traffic between the Philippines and Japan in the South. They import from the former wrought silks, gold, copper, and iron; and carry to the latter, spices, pepper, silver, and sugar.—This trade is very profitable to themselves, and extremely detrimental to

the subjects of Spain.

If a British settlement could be established on one of the Southernmost of the Corean isles, it would facilitate the intercourse between Great Britain and these parts of the globe.-Nor would the difficulty of completing fuch a plan occasion any uncommon risk, or demand more than common exertions; as we are given to understand that the natives are a mild, humane, and polished race of people, who would not hefitate to give the British voyager a most welcome reception. The practicability of such a colony, need not require any other argument, when it is known that on the Northernmost of these islands the Russians have formed a fettlement.

Besides the general British exports,—to which advantageous circumstance we are so continually obliged to recur,—the opening these channels would give new stability to the fur-trade, and enable us to annihilate, in a great measure, this profitable branch of the Russian commerce. The Russian settlements on Cook's River, down the Coast of America to the Southward, and on that chain of islands called the Fox Islands, for the sole purpose of collecting furs, together Vol. II.

If

pays

privi-

ich a

nen it

ch an

fensi-

y, not

crecy,

cious

e may

s, and

that it

, and

if not

not be

reason

Japan

ken at

ffic be-

in the

former

iron;

filver,

able to

ntal to

with the encouragement given by the Empress Catherine to all adventurers in, as well as the protection she holds forth to merchants who regularly profecute the trade between China and her dominions. by way of Kiascha, as set forth with equal accuracy and ability by Mr. Cox, in his account of the Russian discoveries, are circumstances which discover, in the fullest manner, the opinion which the court of Petersburg entertains of this commerce.— One branch of this trade,—the supplying China with the Canadian or Hudson's Bay furs,—we hope is already removed to this country, and that they will no longer find their way thither by the intermediate aid of the Russian merchants.

It may be faid, without any fear of contradiction, that this advantage has been obtained by the importation of the North West American furs into Canton: and there can be as little doubt that the continuance of fuch imports will ferve to augment it.—The reputation of the sea-otter skins brought no inconsiderable body of the Northern Chinese and Pekin merchants to Canton, a port which they had never before vifited,

0

by

dr

pr

ki

ch

th

are

th

e Emin, as orth to te the inions, equal in his are cirfullest ourt of erce. plying a's Bay to this er find iate aid

of coneen obh West ere can ance of .—The rought orthern Canton, visited, and

and at the distance of near one thousand miles from the places of their residence. Yet notwithstanding the length of this commercial journey, they found it answer to their entire fatisfaction, from being able to obtain the same species of furs which they had been accustomed to purchase at Kiascha, at a price fo much below the usual rate of that market. They arrived at Canton laden with teas, filk and ivory; and took back in return furs and broad-cloths .- The cloths imported by the East India Company, were distinguished by their particular preference and admiration; nor did they hefitate to acknowledge their great fuperiority over any woollens they had ever received by the way of Kiascha.

Furs form the principal and favourite dress of the inhabitants of the Northern. provinces of China; and those of the rarest kind and the highest prices are eagerly purchased by them.—From five hundred to a thousand dollars, and even a larger sum, are frequently given for a fingle fuit of this precious cloathing.

The skin of the fea-otter, from the thickness of its pile and the length of its fur,

forms

forms too cumbersome an habiliment for the people of the Southern provinces; they prefer, in general, the Canadian and Hudfon's Bay furs; but still, such as can afford it, feldom fail of having a cape of the feaotter's skin to their coats, though perhaps at the extravagant price of fix dollars.-On confidering, therefore, the prodigious population of China, and supposing the fur trade to be carried on under proper regulations, the inaccuracy of an opinion, which has been advanced with some degree of plausibility, that the Chinese market may be overstocked both with Canadian, Hudson's Bay, and the North West American furs, must appear evident to the most transient reflection.—On the contrary, it is our decided opinion, that the fea-otter skins which have been imported to China, fince the commencement of the North West American trade, have not proved sufficient to answer the demands of the fingle province of Canton.—Even there, the cold will often rendera fur dress necessary; more particularly as the Chinese are minutely attentive in proportioning their cloathing to the temperature of the moment, whatever it may be; and

fre-

20 O m

> C ef R en fta to CO

ce

fer the ide tra L

Gan Mid Earl King Lafe Notti Lord Suliv

frequently, in the course of the same day, add to or diminish the number or warmth of their garments, as from the varying circumstances of the atmosphere, &c. the air may demand a cooler or a warmer covering.

Having thus stated such information concerning the commerce of the North West Coast of America and the Northern parts of China, as well as the relative trade of Russia, as has been obtained by our experience and enquiries, we shall proceed to state a few particular circumstances relative to the foreign commerce of Canton and the country trade.

The following is a List of the ships of different nations in the River of Canton, in the year 1789; which will give a precise idea of the present superiority of the British trade, over that of all other European nations-

LIST of Ships belonging to the English East India Company, at Wampoa.

Ganges
Middlefex
Earl Mansfield
King George
Lafcelles
Valentine
Nottingham
Lord Macartney
Sulivan
Rockingham
Earl Wycombe

for

hey

Iud.

ford

fea-

haps

rs.—

zious

e fur

gula-

hich

e of

may

don's

furs.

nsient

deci-

which

com-

erican

nfwer

Can-

render

rly as

n pro-

rature

and

fre-

Walpole
Europa
Thetis
Ocean
General Elliot
Warley
Fort William
Duke of Buccleugh
Britannia
Pitt

X

English

English Country Ships trading to China, 1789.

Soliman Shaw Gangavar New Triumph Milford Shaw Ardefeer Victoria Snow Boddam Reyal Charlotte Sullimaney Grab Cartier Ganfava General Meadows Hornby Carnatic Shaw Biram Darius Surat Castle Thamtum Taz But Enterprize Nancy

Bombay Prince of Wales Hindostan Sultan Fier Refoal Mucky Fiez Allum Cornwallis Nonfuch Surprize Cheerful Yarmouth Britannia Snow Henry Refolution Warren Hastings Hibernia Indus Argonaut Princess Royal

Foreign Ships trading to China in 1789.

Dutch.

Meeryk Delft Christeffel Columbus Schagen Maria Cornelia

French.

Dauphin Danish.

King of Denmark
American.

Antony Brig Sampson Matfachussetts Aftrea Union American continued.

William and Henry, Brig Three Sifters, ditto Federalist Atlantic Light Horse

America
Tay
Washington
Morse

Columbia
Portuguefe.
Bom Jesus Alem
Marquis de Anjuga
Campeles

The

tr

m

eg

to

ye

an

ab

tic

m

pr

m

W

fid

th

ha

gr

of

ab

The advantages which must result to the manufactures of Great Britain, from the encrease of the China trade, is one of those truths whose evidence wants no support. Its tendency to encrease the nursery of our marine strength, must be acknowledged with equal justice. The English shipping at Canton gave employment, on an average, in the year 1789, to near two thousand officers and seamen.

It has indeed been objected, that the very great export of bullion from this country, absolutely necessary to purchase the homeward bound investments, is, in fact, a national difadvantage, which the accompanying exports of our manufactures by no means indemnify. This unfavourable representation of the China commerce, has, I must own, too much foundation. But it is well known to have undergone a very considerable change in the very point on which those who are disposed to condemn it, rest their objections. The exports of bullion have been for fome years, and are now in a gradual state of decrease, while the exports of British manufactures are in a proportionable state of augmentation: and if we add, XA which

The

1789.

which furely may be done upon the most satisfactory grounds, the new arrangements in trade of the Canadian and Hudson's Bay furs, and the added commerce of those of the North West Coast of America, we are justified in expecting, from the wise administration of the present East India Company, that the period is at no great distance when the balance of trade between Great Britain and China may be turned in favour of our own country.

Of our exports to that part of the East, broad cloths have encreased in a very extraordinary proportion, and the Company now fend thither a very large fum in that staple article. In 1789, several thousand bales were exported by them. The fur merchants who come down from the Northern provinces of China, take off great quantities of this cloth, and it is in an encreasing demand in every part of that vast empire. Camlets, shalloons, long ells, &c. with the coarfer woollens, have also very confiderably encreased as articles of China trade. Copper may be also added to the augmenting exports from this country to the same quarter of the globe. The manner in which

fa-

ents Bay

of

are

mi-

omdif-

reen 1 in

Last,

ex-

any

that

fur

rth-

uan-

fing

the

era-

ade.

ent-

ame

hich the the Company have it manufactured, in small bars, gives it an advantageous resemblance to the Japan copper.

Of this very valuable metal Cornwall produces the finest in Europe; and as the Dutch have not lately imported any from Japan, on account of its advanced price, the East India Company have the same prospect of encreasing gain from copper as from tin, as they are able to undersell the Japanese in their own market.

But a new and very fashionable article of the China market is tin, which will be found to be annually adding a very important proportion to the exports of the East India Company. The country at large, and the county of Cornwall in particular, are very much indebted to Mr. George Unwin of the Royal Navy, for the discovery and introduction of this valuable branch of the present China trade, when he was employed in the Company's fervice, and which may now be confidered as a staple article, from whence the British commerce will derive a very folid, and, as I trust, a lasting advantage. To that gentleman I am particularly indebted for much valuable information

formation on this subject; and whatever individual or general advantage proceeds from what I may call this new current of trade, it is to the indefatigable and commercial zeal of Mr. Unwin that Great Britain owes her acknowledgments. It was, indeed, at a critical moment for the county. of Cornwall, when this unexpected channel was opened for the confumption of tin.— The trade for this article was, at this time, on a very rapid decline; the mining parishes. began to experience the greatest distress, and the demand for it in the European markets was greatly decreased, on account of the late war, and the rifing troubles of Europe: fo that in the short space of nine months, tin became reduced one-fifth in value, which was a clear loss, besides the attendant inconvenience and distress, of 1.40,000 per annum to the county of Cornwall: nor did the future prospect offer any thing like encouragement or confolation to that respectable body of men, who compose the propriety of the mining estates in that valuable province. But the China commerce has revived their hopes, and I trust will not only re-establish the original confequence

ver

eds

of

er-

ain

in-

ity.

nel

ne,

hes .

ess.

ar-

of

Zu-

ine

in

the

of

rn-

any

to

ofe

hat

m-

ust

fe-

nce

quence of this part of Great Britain, but give it new vigour and encreasing opulence.

We feel, indeed, the greatest satisfaction, in stating our expectations on this fubject, that we do not proceed merely upon conjectures, however probable, but on facts, as we trust, decisive of the returning and encreasing prosperity of this ancient fource of British wealth. During the long period the East India Company have traded to China, the WHOLE of their exports, including every commercial article, have not amounted to more than f. 100,000, 'till within the last five years; and in that time, the average exports in their ships, in thirteen months, or two seasons, from Cornwall ALONE, have amounted to 2000 tons of tin, value f. 130,000, besides her share of copper.

The accounts received from China this feason, are also of the most favourable nature, and encourage the India Company to look to very considerable advantages from this branch of their exportation. The annual consumption of tin, at this time, in the China market, is from three to four thousand tons, supplied by the Dutch, in

the

the country trading vessels, and China junks from the Malay Islands.—But we trust such measures may be pursued by the proprietors of the tin mines, united, as it were, by a commercial union with the East India Company, that they may in time, and we hope at no very distant period, possels themselves of the China market for the exclusive sale of that valuable metal, which has for so many ages formed the principal wealth of their country.

The uses to which tin is applied in China, are of great variety; -among others. it is become an article of superstition and religious ceremony, a circumstance which cannot fail to create a very confiderable confumption.—The merchant who buys this metal, re-fells it to the gold-beaters, who manufacture it into leaf, which they dispose of to the priests, who, after the ceremonies of confecration, paste it in pieces on a kind of cartoon paper, near the fize of a card, and confign them to shops, where they are to be bought in every part of the empire. At the rifing of the fun, certain periods of the day, and the close of the evening, the Chinese are seen making what they

call

iks

ch

ors

y a m-

ope ves

ale

fo

of

hi-

ers.

and

ich

ble

uys

ers,

ney

re-

on

of

ere

the

ain

en-

ney

call

call chin, chin, to their Gods or Josses, by burning these papers, and making obeisance to the West; as the devotees are more or less ardent, they burn a smaller or greater quantity of these papers.—The consumption of tin, therefore, in this article alone, must be very great.

The river of Canton is supposed to be inhabited, if I may so express myself, by between sixty and seventy thousand people, who live on the water, all of whom expend their daily quota of these paper offerings. The population of China is not within our knowledge, but if we may judge from the calculation just related, and which we believe is pretty accurate, the number of inhabitants in the empire at large is so great, that there can be but little doubt, if we could get an entire possession of the China market, that there would be a ready sale for all the tin which Cornwall could furnish for exportation.

The Chinese also possess the art of extracting silver from that metal; and not only employ it in the composition of which they make their utensils for culinary and other domestic, as well as manufacturing pur-

poses,

poses, but also in making very large quantities of a white metal called Tutenage, which they export in the country trading vessels to all parts of India.—It cannot, therefore, be supposed, that the East India Company will not give a spirited encouragement to the exports of a commodity, which by promoting the interests of the county of Cornwall, and encreasing their own commercial revenues, will add to the general opulence of the nation.

It is not, however, in China alone that tin, under proper regulations, will find an advantageous market .- Bengal will, in future, be able to take off a very considerable portion at a very good price; the demand of that place being, at this time, equal to one-fourth of the annual produce of Cornwall, which will be dispersed through the interior parts of India; and if the Ottoman commerce should be thrown open to us, an added and very confiderable confumption of this metal will be the certain confequence.—Even from Bengal and Bombay, tin has found its way into the Western parts of Persia; and the exportation of it might be still further promoted, from the

com-

CC

by

y

fr

th

in

do

ar

va

gr

Ċi(

tir

an

jui

lef

otl

to

of

ret

Εu

the

bu

e,

1g

ot,

lia

e-

ch

ty

n-

al

at

an

u-

le

ıd

to:

n-

re

m'

s,

n

e-

y,

n

it

n-

by way of Surat.—And within these three years, Cornish tin, which had been carried from England to Turkey, notwithstanding the heavy duties with which it was charged in passing through the Grand Seignior's dominions, was seen selling as a favourite article of sale at an auction of the public caravans.—Indeed it is well known that the greater part of the Asiatic nations are as well acquainted with the value of this precious commodity of our country, as the natives of China.

The Chinese have usually received their tin by the English and Dutch country ships, and some small quantities by their own junks; and though the opium of Bengal lessened the quantity of bullion which must otherwise have been exported from thence to the Malayan nation, for the purchase of this essential commodity, yet still there remained a considerable balance against the European settlements in this branch of their commerce.—It should also be observed that the Malayans do not work their mines, but leave that important business, as well

as the refining of the ore, to Chinese settlers among them.

The Dutch East India Company contrive, with the mercantile fagacity of their nation, to derive a very confiderable revenue from this article. The fultan of Banee. who resides at Balam-bangan, on the island of Sumatra, and is within fight of the former place, is obliged to furnish them with fo many hundred tons of tin, at a low rate, which is freighted to Batavia in small veffels, and from thence transported to China in their ships, where it meets with a profitable sale, and saves the losing export of bullion.

Many objections have been raised to the exportation of tin to China from certain prejudices supposed to be entertained by the Chinese against the Cornish tin, on account of its not being found fo malleable as that obtained from the Malayans.—Actuated by a most laudable zeal for the particular interests of the county of Cornwall, as well as for the general extension of the British commerce, Mr. Unwin undertook to examine into the foundation of these objections, and accordingly made repeated experiments on

and cer we pol equ tha COL

the

of t to feq Col

fev fpe in

> itle me of

gri me are dir

an me ro

me

fet-

ive.

na-

nuè

nee.

land

for-

vith

ate,

vef-

hina

pro-

t of

the

tain

the

bunt

that

by

in-

well

tish

nine

and

on

the

the comparative excellence of the British and Malayan tin; when it appears by the certificates of the workmen employed, as well as the tin-lcaf in that gentleman's possession, that the produce-of Cornwall is equal, if not superior, in every respect, to that of the Malayans.—Of this he gave a convincing proof, by having beaten a pound of the former to a quantity of leaf fufficient to cover thirty-five square yards. In consequence of his experiments, the East India Company not only fent out the last season feveral books of the British tin-leaf, as specimens, to China and their settlements in India, but a proper quantity of the metal itself, in a control to give the utmost encouragement in their power to the exportation of tin from this country.

The export of bullion has been a most grievous burthen on our Oriental commerce, and it is the first duty of those who are engaged in the administration of it, to diminish, and if possible, to annihilate such an anti-commercial oppression.—The former might be accomplished, indeed, by narrowing the present extent of the China commerce;—but here the remedy would be Vol. II,

worse than the disease; as by lessening the importation of tea, now become almost a necessary of life among all classes of people in this country, it would re-open the door fo wisely that against the smuggling of that article, and introduce, instead of the wholesome produce of China, those adulterated teas which are equally injurious to the revenues of the country, as they are prejudicial to the health of its inhabitants. The latter is only to be obtained by those measures which will force our manufactures and produce into China and other parts of the East: nor have we the least doubt, but that if they were once received, the export of bullion thither,—that mischief of our Oriental trade, - would, in a short time, be greatly counteracted, and perhaps entirely suppressed.

These are objects which it will not furely be confidered as prefumption in us to recommend to the serious consideration of the legislature, and as we should hope, to be followed up by the active exertions of the grand commercial spirit of this country. They would heighten the flourishing state of our manufactures, - give added strength

g the

oft a

eople

door

f the

adul-

us to

tants.

thofe tures

rts of ; but

xport f our

ie, b**e** tirely

urely

o re-

n of

be, to

ns of

ntry.

state

ength

to our maritime power,—and, which is no trifling concern, though it may not be a fubject of general confideration, restore prosperity to the county of Cornwall, which it is not only the interest, but essential to the honour of England to maintain, as that corner of her territory was, as it were, the cradle of her infant commerce; and from whence she first derived, at the distance of many ages, a commercial character among the nations of the world.*

I shall only add, as it seems to be a link in that chain of commerce which it is the office of these pages, however impersectly, to enforce,—that Providence, by permitting Great Britain to make a discovery of the

* I shall not enlarge further on the subject of tin at this time; but I slatter myself, with the assistance of Mr. Donnithorne, the public agent for the county of Cornwall, whose zeal and abilities in the service of it are so justly acknowledged, and his friend Mr. Unwin, to whose commercial information and indefatigable attention, that county is under such very peculiar obligations, I shall shortly be enabled to make some proposals to the gentlemen of Cornwall respecting this valuable branch of commerce, which may not be deemed altogether unworthy their attention.

Sandwich

Sandwich Isles, seems to have intended that they should become a part of herself.—The situation, climate, and produce of these islands, may be made to answer very important commercial purposes; besides, the inhabitants are a brave and generous race of people, susceptible of the highest mental cultivation, and worthy of sharing, as they are already ambitious to share, the fate enjoyed by British subjects.—The well directed industry, and assured sidelity of half a million of people, would surely add to the grandeur and prosperity of the British Empire.

APPENDIX.

I

7

tho obfichat that twe rica cis

the

ly d

No I.

INSTRUCTIONS OF THE MERCHANTS PROPRIETORS.

To John Meares, Esq. commanding the Felice and Iphigenia.

SIR,

at

fe fe nhe ce

ey

di-

alf, to

ish

As the profecution of Voyages to distant countries must redound to the honour of those who undertake them, by elucidating the obscurities of Geography, and opening new channels for Commerce; and whereas it appears that a very beneficial trade may be carried on between China and the North West Coast of America, part of which was discovered by Sir Francis Drake, in the year of our Lord 1579; and considering that the situation of China, both for the outsit of vessels for the fur trade, as well as for the disposal of cargoes, is such, as must shortly destroy all competition, and give us the exclusive

clusive possession of this valuable branch of trade, much to the advantage of our country: from these considerations we have sitted out and equipped two good and sufficient vessels, for the purpose of establishing this branch of trade, viz. the Felice and Iphigenia.

And you are hereby required and directed to proceed with both vessels, with the utmost dispatch, to the North West Coast of America. The most expeditious route, we conceive, will be to proceed through the China Seas to the Southward, between Mindoro and Pelawan, and to the Southward of Magindanao; touching, if necessary, at Sooloo; and passing round the Northern extremity of New Guinea, get as far to the Eastward as the winds will admit, or you may judge necessary; standing then to the Northward of the Tropick, to obtain variable winds to carry you to America. As this is a navigation of great extent and duration; it is necessary you should provide yourself with a sufficient stock of water, as nothing so effectually checks the advance and progress of the Scurvy as a plentiful allowance of that article.

As the success of the voyage, in a great meafure, depends on your early arrival at Nootka; we defire, that, if you find yourself detained by the bad sailing of the Iphigenia, that you separate from her, and proceed singly to America.

You

Doug to C may ceed main to th posed ward the S fever each to ar temb val ti your him t may with o

The expect a carge the fire recommendation will be the ring yetend as

mend

arriva

of

'y:

nd

the

iz.

to

-lif

ica.

vill

the

and

, if

the

far

you

rth-

inds

iga-

Tary

ock

ad-

iful

nea-

ka; l by

rate

You

You will give instructions to Captain William Douglass to proceed with the utmost expedition. to Cook's River, and remain there as long as he may judge expedient; and from thence to proceed to Prince William's Sound; and after remaining there until the trade flackens, to proceed to the Southward, to Cross Sound (which is supposed to communicate with the bay to the Northward of Cape Edgcombe), and along the coast to the Southward, as far as Nootka; examining the feveral bays and islands, and making such stay in each as may be deemed expedient; endeavouring to arrive in Nootka Sound by the 1st of September, 1788; where he will await your arrival till the 15th of October:-And in case of your not appearing in that time, you will direct him to proceed to China with fuch a cargo as he may be able to procure; and to leave a letter with one of the chiefs, communicating only his arrival and departure.

The inhabitants of Nootka Sound being in expectation of arrivals, will, doubtless, provide a cargo of skins, which will become the prize of the first ship that arrives there. We, therefore, recommend to you, in the strongest manner, to use the utmost diligence in arriving there. During your stay at that place,—which you will extend as long as you judge proper,—we recommend to you to dispatch your long-boat, well

A 2 armed.

armed, under the command of a prudent officer, to Wicananish, twelve or thirteen leagues to the Southward of Nootka, where, we understand, many fine skins may be procured. We recommend to you, afterwards, to proceed to Barclay's Sound, and accurately examine the coast to the Southward, as far as the Spanish Settlements. Should the prospect of trade be encouraging, you will then return to the Northward, examining the different bays and harbours to the Northward of Nootka, particularly the coasts of Queen Charlotte's Islands, as far as 55° North; or execute as much of this part of your Instructions as is consistent with your arrival at Nootka by the 1st of September, 1788.

Should you, on your return to Nootka, find there the Iphigenia, you will, in such case, dispatch her to China with all the surs collected: and, as we propose returning her to you as early as possible after her arrival here, you will appoint with Captain Douglass a time and place of rendezvous, that you may receive the instructions and refreshments we may send you next season. We leave it to your discretion to winter upon the coast of America, or at the Sandwich Islands; though, considering the severity of the climate, as well as the health of your people, and that little advantage in the way of trade is to be derived from the former, during the winter seasons.

fon,

fo

y

tu

CC

m

th

na

yo

in

lu

pr

an

ar

m

pl

afi

of

fea

tra

lar

yo

ve

ev

the

fficer,

to the

fland,

ecom-

rclay's

to the

ments.

g, you

ng the

vard of

Char-

cute as

is con-

1st of

a, find

fe, dif-

lected:

s early

ill ap-

lace of

nstruc-

u next

winter

ndwich

of the

le, and

s to be

ter fea-

fon,

fon, we conceive it will be more eligible for you to winter at the Sandwich Islands, and return to the coast early in March; of which you will take care to inform the Indians at Nootka, that they may expect your return.

Although you are abundantly provided with copper, iron, and other articles of trade, we must recommend to you the strictest economy in the application of them; as it appears that the natives are such intelligent traders, that, should you be in the least degree lavish, or inattentive in forming bargains, they will so enhance the value of their surs, as not only to exhaust your present stock, but also to injure, if not ruin, any surre adventure.

As every person on board you is bound by the articles of agreement not to trade,—even for the most trisling articles,—we expect the fullest compliance with this condition; and we shall most assured avail ourselves of the penalty a breach of it will incur. But as, notwithstanding, the seamen may have laid in iron and other articles for trade—thinking to escape your notice and vigilance,—we direct, that, at a proper time before you make the land of America, you search the vessel carefully, and take into your possession every article that can serve for trade;—allowing the owner its full value.

A 3

As

ge

an

an

CO

be

it :

YO

de

an

po

fhe

ke

fue

wi

he

fer

if

an

ing

of

th:

aw

Sal

the

to

As other furs bear no proportion, in value, to those of the sea-otter, these are to be, of course, the principal object of your trade.—Beavers and soxes, particularly the black skins, are of confiderable value in China. Marten skins will not bring more than one dollar each.

We recommend to you also, as an object very deserving of your attention, the procuring as much whale-oil and whale-bone as possible; for which you are provided with a sufficient quantity of casks.

Ginseng and Snake-root are said to be produced on the North West Coast of America: you will collect as much of both these articles as possible; and you will bring with you samples of the different ochres and minerals which the natives use as paints.

Muscle-pearls are said to be in great abundance on the North West Coast of America:—Coral is also an article on the coast. You will bring as much of both as possible.

Spars, of every denomination, are constantly in demand here:—Bring as many of those as you can conveniently stow.

Hurst or Nourse-skins are to be procured in abundance:—Their value here is twenty Spanish dollars per hundred.

As it appears that the natives are ever on the watch to take advantage of weakness or negligence,

e, to

urfe.

and

con-

l not

very g as

for

ntity

uced

will

ble:

the tives

bun-

-Co-

ring

ntly

you

d in

nish

the

gli-

nce,

gence, it is necessary to be always on your guard, and to exert, at all times, the utmost vigilance and caution. At the same time, however, we recommend, in the strongest terms, the utmost forbearance with them in every circumstance where it may lower you in their opinion, or endanger your safety. Humanity and your own interest demand it.

You will endeavour to propagate at Nootka, and at the Sandwich Islands, the breed of your poultry of every kind: also of hogs, goats, and sheep. On your arrival, you will land Comekela, who is a native of the Sound, giving him such presents as you may think proper.

On your return to the Sandwich Islands, you will land Tianna at Atooi, or any of the islands he may defire. You will also give him such prefents as you think useful or acceptable; and, if possible, you will reserve some of your sheep and goats as a present to this chief: as, by leaving them in his possession, there is a better chance of their being taken care of, and increasing; and thus rendering these islands the best place of refreshment in the world.

We particularly direct, that you do not bring away any of the inhabitants of America, or the Sandwich Islands; as there is no certainty that there will be any opportunity of returning them to their own country.

A 4

Should

Should you, in the course of your voyage, meet with any Russian, English, or Spanish vessels, you will treat them with civility and friendship; and allow them, if authorized, to examine you, apers, which will shew the object of your voyage:—But you must, at the same time, guard against surprize. Should they attempt to seize you, or even carry you out of your way, you will prevent it by every means in your power, and repel force by force. You will, on your arrival in the first port, protest before a proper officer against such illegal procedure; and ascertain, as nearly as you can, the value of your vessel and cargo; sending such protest, with a full account of the transaction, to us at China.

Should you, in fuch conflict, have the superiority,—you will then take possession of the vessel that attacked you, as also her cargo; and bring both, with the officers and crew, to China, that they may be condemned as legal prizes, and their crews punished as pirates.

Recommending to you unanimity with your officers, and the strictest discipline towards your ship's company, and wishing you a successful voyage,

We remain, Sir,
Your obedient and numble servants,
(Signed) THE MERCHANT PROPRIETORS.
CHINA, Dec. 24, 1687.

Ex

for low farr of tha the

> fall tag im per for

the yo

Nº II.

ORDERS TO CAPTAIN DOUGLASS.

Extrast of a Letter from Mr. Meares to Capt. W. Douglass, commanding the Iphigenia.

SIR,

ge,

ndine

our ard

ize you

and val

cer

as and

unt

eri-

ffe1

ing

hat

eir

bur

ur

ful

RS.

AS foon as I have made the fignal for feparation, you will proceed to put the following Instructions into execution; and, at the same time, I beg leave to point out the necessity of your strictly adhering to the time and place that I have appointed you to meet me; as on these, in a great measure, depend the success of the voyage you are engaged in.

I have to acquaint you, that you will be allowed one per cent. on the cargoes of the Iphigenia and Felice, which will be paid after the fale of the furs. I need not remark how advantageous this may turn out to you; nor are you to imagine that it is done as an incitement to the performance of your duty to your employers; for if they had an idea that any inducement was wanting, they would not have conferred on you the prefent command, nor have committed to your care the trust they have done; but they

were

were fenfible, that when the Iphigenia was entrusted to you, and such unlimited confidence reposed in your honour, that nothing further was requisite to impel you to promote their interest. This is only to remind you of the confidence reposed in you, and to caution you to be on your guard, and to keep a good look out that your officers and crew punctually obey the articles they have figned; and that they are not permitted to trade or traffic with the natives for furs, or any other valuable article: and it is my particular defire, that not even a curiofity be purchased on the coast of America, and as few as possible at the Sandwich Isles:—fuch an intercourse only tending to gratify an idle and vain whim, at the expence of the infant commerce now about to be established.

Should any illicit commerce be discovered to you, or by you, you will note the same in the log-book, mentioning the time and place of such detection, the articles purchased, and the names of the persons concerned; so that the offenders may be brought to justice. You will take the articles so purchased into your own possession, to be deposited amongst the cargo: and if any person on board your ship should have imprudently shipped any articles of commerce, you will seize the same for the benefit of your employers,—noting all the particular circumstances in the log-book.

You

pu giv you in poi and blu nat

in, the

ind the

you

rag old wif ing

me

n-

ce

vas

eft. re-

ur

ur

ey

to

ny

le_

on

at

ly

he be

to

he ch

es

TS

he

to

r-

y

ze

10

u.

You will keep a register of all the surs you purchase, their quality, number, and prices given, in a book kept for that purpose; so that your employers may be a judge of your economy in the trade committed to your care. I need not point out the necessity there is of husbanding it, and taking every precaution that your it on and blue-beads do not become a drug amongst the nations you may chance to trade with.

Your furs, when classed, are to be packed in chests. Let them be smoaked and carefully put in, with heavy weights over them; so that when they are produced at market, they may bear such an appearance as will enhance their value.

In your commerce with the Indians, I defire you totally to reject the skins of the cub otters, as they are of no value; and their purchase only induces the natives to deal destruction amongst them; when, at a future period, they would be more estimable.

Otters tails are valuable; you will, therefore, purchase all you can: but by no means encourage them to bring small pieces of otter-skin, or old skins, they being of little value; and it likewise encourages the natives to be remiss in hunting the more valuable otter.

The cutting of skins should be discouraged; and by this means the trade would be much mended.

Black

Black fox-skins are very valuable; you will therefore purchase all you can get. The river-otters, and inferior surs, I leave entirely to your own judgment to purchase or not: but I beg leave to remark, that by directing the pursuits of the natives entirely to the sea-otter, it may be the means of encreasing their stock of that valuable fur,

The beaver, if black, will bring from ten to twelve dollars; the river-otter from four to five: Marten skins, if black, are valuable; but those that are brown, are in little estimation.

The small hurst-skins are valuable, and are an object of commerce, being worth from ten to sifteen dollars per hundred.

As there are confiderable quantities of ginfeng to the northward, I recommend your procuring as much as possible; giving the natives to understand that their women and children should be employed: and if you were to buy it only from them, it may be the means of turning their industry to account.

During the time you remain in port, your carpenters may be employed in cutting down spars, and fawing plank; particularly boat's knees and timbers,—all which bear a good price in China.

The procuring oil is an object worthy your attention:—It is worth, in China, forty-five pounds sterling per ton; and whale-bone, likewise, is very valuable.

You

will

ver-

your beg

luits

may

va-

n to

ive:

hoſe

e an

to

eng

ring

der-

rom

in-

car-

ars,

and

ina.

our

five

ke-

Cour

be .

You will preserve samples of all minerals. And I beg you to be particular in your enquiries from what parts the natives of the North procure their copper.

When you return to China, as you will touch at the Sandwich Islands, I recommend to you to fill all your casks with salt pork; which will sell well at China, or serve for sea store for the next equipment of vessels in your employers' service for the coast of America.

In short, I recommend to your particular attention and study to lade on board your vessel all such articles as you may judge will turn to account in China.

Should you have any favourable opportunity, I recommend your falting fish, viz. cod and herring, of which there are such abundance to the Northward. In all these particulars, you will be regulated by time: I have pointed out the respective value of those articles;—your own prudence will do the rest. As you have a crew sufficient for every purpose, and their wages are high, so, in my opinion, their exertions for the benefit of their employers should be proportionably strenuous.

From experience we know, that most excellent rope may be made at the Sandwich Isles. You will prohibit all fishing-lines being purchafed by individuals; and let them be bought on account

account of the ship, made into cordage, and the overplus carefully put by, that it may be returned into store:

Industry and activity are the forerunners of good order and discipline. By keeping your people thus employed, I trust you will be enabled to render a good and profitable account to your employers.

You will take care to have a fair log-book kept for the concern. It is to contain every minute transaction of your voyage, from day to day. You will therefore mention therein all purchases you make of articles of commerce. You will also note down the good or bad behaviour of your officers and crew; and thus afford to their employers a medium to distinguish merit from worthlessness. This log-book is to be signed by yourself.

On your return to China you will feal up your log-book, charts, plans, &c. &c. and forward them to Daniel Beale, Esq. Canton, who is the oftensible Agent for the concern: and you have the most particular injunctions, not to communicate, or give copies of any charts or plans that you may make; as your employers affert a right to all of them,—and, as such, will claim them.

Should you, in the course of your voyage, meet with the vessels of any other nation, you will have as little communication with them as possible.

poi to i will pri Spa aut mit frie on you

we out coa Pri you mo be, of tou get mi to

abl

thi

I

and

c-

σf

11

d

11

pt

te

y.

es

11

ρf

ir

y

11

ď

ıe

re

at

1t

possible. If they are of superior force, and desire to see your papers, you will shew them. You will, however, be on your guard against surprize. Should they be either Russian, English, Spanish, or any other civilized nation, and are authorised to examine your papers, you will permit them, and treat them with civility and friendship; but, at the same time, you must be on your guard. Should they attempt to seize you, or even carry you out of your way, you will prevent it by every means in your power, and repel force by force.

When I make the fignal to separate, or in case we should lose company, you will pursue, without loss of time, your way to the North West coast of America, either to Cook's River, or Prince William's Sound, whichever place, in your judgment, should be first touched at. The most expeditious route, I should imagine, will be, to proceed to the Southward of the island of Magindanao, between Mindoro and Pelawan; touching, if necessary, at Sooloo, and passing round the Northern extremity of New Guinea, get as far to the Eastward as the winds will permit, or you may judge necessary; standing then to the Northward of the Tropick, to obtain variable winds to carry you to America. And as this is a navigation of great extent and duration, I recommend the most particular care of your

water,

water, and that your crew have a plentiful allowance of it.

You will remain as long in Cook's River and Prince William's Sound as you think eligible. I think it will be more advisable to seek new places, than to wait the daily, but precarious supplies, that may be brought you.

As I mean to proceed direct for Nootka Sound, and from thence purfue my course to the Southward; you will, therefore, knowing this determination, make your dispositions accordingly: exploring every place between Cook's River and Nootka, particularly Cross Sound, (which is supposed to communicate with the bay to the Northward of Cape Edgcombe) and all along the coast to the Southward; examining the several bays and islands, and making such stay in each as may be deemed expedient; endeavouring to arrive at Nootka by the first day of September, 1738, where you will await my arrival in Friendly Cove,—a plan of which I enclose you. You will wait for me till the first day of November; when, on feeing nothing of me, on that day you will make the best of your way to the Sandwich Islands, and anchor in Wymeo Bav, in the island of Atooi; remaining there twelve days; when, if I do not arrive during that interval, you will proceed to China, and follow the directions I have given you; -leaving a letter with Taheo, or Abinui,

Ab dep fhal app the

of put

Nor it as by t

bou

for plianemp felve But laid ing rect, the

fully that full

V

Abinui, communicating only your arrival and departure. But as nothing but some accident shall prevent my arrival in Nootka by the time appointed, you may faithfully expect to see me there, to settle our future operations.

As one of the vessels is to remain, and the other return to China, you will see the necessity of thus meeting, in order that one vessel may put her cargo on board of that which returns.

In your examining the Northern coast, you will recollect Queen Charlotte's Islands, in 55° North latitude. In executing this, you will do it as far as is consistent with your arrival at Nootka by the first of September.

I have mentioned before, that every one is bound by the articles of agreement, not to trade for the most trisling article. The fullest compliance with this condition is expected by your employers, who will undoubtedly avail themselves of the penalty a breach of it will incur. But as, notwithstanding, the seamen may have laid in iron and other articles for trade,—thinking to escape your notice and vigilance,—I direct, that, at a proper time before you make the coast of America, you search the vessel carefully, and take into your possession every article that can serve for trade,—allowing the owner the full value for it.

Vol. II

al-

nd

I

es.

es,

nd,

th-

er-

ly;

ver

ich

the

ong fe-

in

ur-

epival

ou.

mday

nd-

the

ys;

vou

ns I

. or

ui,

B

In

In addition to the other articles of commerce mentioned, you will bring a sample of the different ochres the natives use as paint.

Muscle-pearl is in great abundance to the Northward, and coral; you will procure as much of these articles as you can.

As it appears that the natives are ever on the watch to take advantage of weakness or negligence, it is necessary always to be on your guard, and exert, at all times, the utmost vigilance and caution. At the same time I recommend the utmost forbearance, where it may not lower you in their opinion, and endanger your own safety. Humanity and your own interest demand it.

You will be particularly careful to preserve a breed of the various animals put on board you for the Sandwich Islands.

On no account are you to bring away any of the natives of America or the Sandwich Islands, or any other islands you may discover; except your reasons are so cogent and strong, as will ensure you the countenance of your employers.

The introduction of woollens is of the utmost consequence, could it be done amongst the people of America:—at all times use your endeavours to barter with them for such as you have on board. The great advantages that would accrue to your country, as well as credit to yourself, will make you attentive to this point.

As

fhi

int

wil

as i

fhi

to

fo y

fro

And

who

ety,

you

rew

ploy

fhou

and

com

R

As there is a quantity of fpruce on board your ship, you will, when you see occasion, make it into beer, and serve it out to your crew; which will be a considerable saving of your spirits;—as those two articles will not be allowed your ship's company together.

Permit me to add,—that as you will be intitled to whatever praise may be due to your conduct, so you will also bear any blame which may arise from want of attention to your employers' interest. And you will promise, in my name, that those who distinguish themselves by good order, so briety, and exertion, as well as by obedience to your commands, shall meet with an adequate reward, either by promotion in their present employ, or by protection and recommendation, should they leave it.

Recommending unanimity with your officers, and the strictest discipline towards your ship's company,—

I remain, Sir,

Your most obedient servant,

JOHN MEARES.

Feb. 2, 1788.

Nº III.

B 2

cr-

the ich

the gliard, and utyou

ve a 1 for

ety.

y of nds, cept l en-

most peoours oard. your nake

As

No III.

INSTRUCTIONS to explore the STRAITS or JOHN DE FUCA.

To Mr. Robert Duffin, First Officer of the Felice.

SIR,

YOU will proceed with the long-boat to the Southward of this port, in order to trade with the natives for furs; for which purpose I have put under your charge sufficient articles of commerce. You are now so well acquainted with the nature of a trip of this kind, that it would be needless to give you any instructions for the conduct you are to pursue.

Trusting intirely to your discretion, I have considerable hopes that you will prove successful, as you visit the numerous villages seated along the shore leading to the Straits of John De Fuca. You will enter this strait as far as you sind any inhabitants, or prospect of surs; and as we had an hint of a distant nation residing up this sea, the exploring of it, so as not to retard materially your course to the Southward, may be of consequence; particularly if you should be fortunate enough to find a harbour.

When

Tat alor it v

fo a bay a pa exist

circuter t

ftant

join

in g in the place avoid that condibe the processor, dation

who

unde

When you leave this strait, you will touch at. Tatootche's Island, and at the villages seated along the shores to the Southward.—I think it will be advisable to avoid Queenhithe.

If the winds and weather should be tolerable, so as to permit you to pursue your course to the bay which we named Shoal-water Bay, it will be a particular satisfaction, if only to ascertain the existence of another nation, distinct from that of Nootka; much more so if that bay, or places adjoining, are capable of receiving shipping.

As it is impossible to provide against contingent eircumstances, I therefore leave every other matter to your own prudence.

I recommend to you, particularly, to be confiantly on your guard; to keep your arms dry and in good order, and at nights to avoid anchoring in the vicinity of any large village or populous place:—and I intreat you, above all things, to avoid any warfare with the natives; but to let that humanity, good faith, and steady line of conduct which has hitherto guided our actions, be the leading principles of your mind in all your proceedings. Your own goodness of heart will not, I trust, permit you to fanction any depredations on the defenceless savage nations with whom you may have intercourse, by any person under your orders.

B 3

You

tard may ould

lice.

boat

rade

se I

s of

with

bluc

the

nave

fuc-

ated

De

you

and

up '

hen

You will take possession of this strait, and the lands adjoining, in the name of the King and Crown of Britain; and instill into the minds of the inhabitants that you will return shortly to sulfill any treaties of commerce or amity that you may make with them, and for which you have my authority.

I beg that you will keep a memorandum of your proceedings, take sketches of the land, and make other proper remarks.

I propose waiting in this port until your return. Should any unforeseen accident, however, oblige me to leave it, you will proceed to Nootka, and join me there.

Wishing you success,

I remain, Sir,

Your most obedient Servant,

J. MEARES.

FELICE, Port Effingham, July 13th, 1788.

Nº IV.

COPY of Mr. DUFFIN's JOURNAL.

ON the 13th of July, 1788, left the ship, with the long-boat, manned and armed, bound to the Southward, to trade for furs and explore the coast. At eight A. M. came to, in a sandy bay, at a small distance from the ship, to put the boat to rights. At 11 A. M. left this bay, after having got some victuals cooked. This day, or log, contains 12 hours, and ends at noon.

14th.—Wind from the South East with constant rains. At five o'clock came to in a sandy bay opposite to the village of Attah. Came along-side, a number of canoes; but no appearance of any surs:—Bought from them some hurst-skins and a sew sish, for beads. These people behaved very civilly, not offering to commit any depredations: fired a musketoon at sun-set, as a signal for the natives not to approach the boat in the night.—A. M. the wind Westerly, and cloudy weather: at sive o'clock weighed, and run to the village, and lay on our oars till 8 o'clock. Not seeing a single skin, thought it advisable to proceed to the Sound, having a favourable wind. Steered East and East North East along the coast,

B 4.

at.

ES.

nt,

d the

g and ds of ly to

t you have

m of land,

ir re-

vever.

otka,

o IV.

at the distance of a quarter of a mile. This coast, in general, to a village called Nittee Natt, affords a very pleasant prospect:—is mostly a sandy beach, but no soundings with 20 fathoms, within a quarter of a mile of the shore. There are also a number of water-falls, and the surf breaks very high all along the coast, which lies East and West, per compass. At noon a pleasant breeze and cloudy weather. The point which forms the entrance of John De Fuca's sea, which I call Point Entrance, East by South; Tatootche's Island South East by East, off the former four leagues, and from the latter ten leagues—latitude observed 48° 38' North.

15th—Pleasant breezes from the Westward, and clear weather. At half past one P. M. run into a small sandy bay, seeing two or three houses there, and came to; upon which all the natives quitted the place, they being only sishermen, taking their sish with them. Seeing no probability of getting any surs here, I weighed and ran out again, and came to off the village of Nittee Natt, a quarter of a mile from the shore; attempted to enter a rivulet there, but sound too great a surf on the bar to approach, so ran out and came to anchor in 10 sathoms, sand; Point Entrance bearing South by East—the village now off half a mile: eame along-side the chief, named Kissan: latitude at noon 48° 34' North.

16tb

16th-Pleasant weather, wind Northerly: at fix P M. weighed, having purchased several skins; ran into a fandy bay, or rather cove, where there was a village, two canoes in company decoying us in; when, immediately on our approaching the shore, the natives affembled on the beach with spears, bludgeons, bows and arrows, &c. making at the fame time a difinal howling, using threatening postures, which I thought was to prevent us from landing, but I was mistaken; for I had a shower of arrows thrown round the boat, from a rock at a small distance from us, but luckily none hurt us; feveral fell on the boat's awning, but did not penetrate through; upon which I found myself under the necessity of firing at them, but was at too great a distance to do execution. They then began to launch feveral large canoes, with a number of spears, &c. on which, I discharged a musketoon at one of them, but, I believe, did not wound any one. However, they immediately left her, and ran howling into the woods; I then faw a man come running down to the beach with a half-pike, which they had found means to take out of the boat, unknown to us. I then perceived that was the reason of their committing hostilities, being defirous of retaining what they had stolen. Upon my receiving the half-pike hostilities ceased. I hope there are none of them killed, though, at the fame time, they very richly

aft, ords

hin also ery

and

eze the

and

ies, ved

rd, run

ves ien,

ıbiran

tee

attoo

out

int

ow ned

611

deserved it. Weighed and run out, seeing no likelihood of getting any furs. Steered East along the coast, and passed Point Entrance at the distance of half a mile. At half past seven o'clock, feveral rocks lying off, and the furf beating very high, at ten P. M. came to in eleven fathoms; coral rocks. Calm all the night; the water very fmooth. At day-light we found ourfelves a-breast a small village: several canoes came off, but no appearance of any furs. The people faid they were all subject to Wicananish; -behaved very civilly:-bought from them fome fish. At feven o'clock weighed, and rowed to the East up the straits, it being calm. At nine o'clock, fprung up a light breeze from the Southward. This coast lies due East and West, per compass.— Coasted along shore at the distance of half a mile: foundings eleven fathoms; several places no ground at twenty fathoms.—This coast is entirely a bed of rocks. At half past eleven A. M. saw the entrance of a deep bay; entered ditto at noon, it promifing very fair for a harbour.-Latitude obferved, 48° 27' North.

17th.—At two P. M. came to in a small cove in three and three quarters fathoms, close to the rocks. Regular soundings along the bay, from sifteen to sour fathoms, half a mile from the shore. This is an excellent harbour for a vessel of about 100 or 150 tons; but not water enough

over

g no East

t the

even

beat-

even

the

came

eople

-be-

fish. East

lock.

vard.

ſs.—

nile:

ound

a bed e en-

n, it

e ob-

cove

o the from

the veffel

ough

over

over the bar for a larger one, there being only two fathoms at high water, and the tide flows eighteen feet. The bay is a very fafe place for a ship to ride in the summer months:—no wind can hurt her except at South East, and then the bay being very deep, there cannot be much fea. is also good holding ground, being a muddy and fandy bottom. The people here all claim Tatootche for their chief. They appeared, to us, to be a bold, daring fet of fellows; but not being near any of their villages, I was under no apprehensions. At seven A. M. came along-side the boat feveral canoes, with a great number of men in each. Several of the people attempted to come into the boat; I, at the same time, defiring them to keep out, not permitting any of them to come in; neither did any of the people in the boat fay, or offer to do any thing to them. One of the canoes put off a little from the boat: when one of the favages in her took up a spear pointed with muscle-shell, and fixed it to a staff with a cord made fast to it, at the same time putting himself in a posture of throwing it, and signifying, by his gestures, that he would kill me: I, at that time, took no notice of him, not thinking him ferious. Upon inspecting, however, their canoes, I found them all armed with spears, bludgeons, and bows and arrows; I also perceived a number of armed people amongst the trees on shore, opposite the boat: I then found they meant

ti

to take the boat; upon which, I ordered the people to get their arms ready, and be on their guard, and narrowly to watch the motions of the man with the spear, and if he attempted to heave it, to shoot him. The words were scarce uttered, when I saw the spear just coming out of his hand at Robert Davidson, quarter-master and cockswain; on which I ordered them to fire, -which one person did, and killed the man with the spear on the spot, the ball going through his head. The rest of the people jumped overboard, and all the other canoes paddled away. We instantly had a shower of arrows poured on us from the shore; upon which a constant fire was kept on them, but with no effect, they sheltering themselves behind large trees. I was wounded in the head with an arrow immediately as the man fell. We weighed anchor, and pulled out with two oars, keeping the rest of the people at the arms. We found the shore on both fides lined with people, armed with spears, stones, &c. so that it appeared plainly their intent was to take the boat. A great quantity of arrows and stones came into the boat, but fortunately none were wounded mortally. Peter Salatrass, an Italian, had an arrow sticking in his leg all the time till we got clear of them, not being able to pull it out without laying open the leg, the arrow being bearded, and with two prongs; I was obliged to cut his leg open to get it out, as it had penetrated three inches. The Chinaman

1

I

rd.

ıan

to

en

Co-

on

lon

ot,

of

her

ver

on

ith

ge

ow

an-

he

he

ith

eir

of

or-

ter

his

ot

:he

wo

get

'he

ian

Chinaman was also wounded in the fide, and another feaman received an arrow near his heart. As foon as we got clear of them, we made fail, and turned out of the bay. - Soundings as regular as coming in:—the wind Westerly. Stood over to the other shore, meaning immediately to return to the ship, as I found the natives intirely bent on mischief, and that we could not proceed along the coast with safety and without endangering our lives:-I also found my head very fore, the arrow having penetrated into my skull, and would certainly have killed me, had it not been for my hat, which broke its force. At noon, pleasant breezes and clear weather; Tatootche's Island South. West. This place obtained the name of Port Hawkesbury, and the other bay I called Hostility Bay.

18th.—Pleasant weather; wind South South West. At four P. M. tacked off the South shore, four miles, and stood over to the North shore of the Straits. At seven o'clock tacked again off shore, half a mile: at sun-set the entrance of Port Hawkesbury North by East, Tatootche's Island South; Point Entrance West South West; off the latter eight leagues, and from the former three leagues. Steered during the night North West by West, and West North West, with a pleasant breeze and foggy weather, and returned to the ship.

(Copy)

ROBERT DUFFIN.

No. V.

No V.

MR. MEARES'S INSTRUCTIONS to CAPTAIN DOUGLAS, on leaving the AMERICAN COAST.

To Captain William Douglas, commanding the Iphigenia.

SIR,

AS I mean to proceed, immediately on the launch of the North West America, to the Sandwich Islands, and from thence to China,—the whole charge of the Iphigenia and North-West America, will consequently devolve on you.

Though I entertain the highest opinion of your capacity to conduct so weighty a charge, yet, nevertheless, I think it necessary to point out the route you are to pursue after I separate from you. I have no doubt of your ability to put into execution any measure or plan for the benefit of your employers: and as you have already given a convincing proof of this in your late voyage, so in the active scene that I am about to lay before you, I have no doubt but that your diligence and caution will be redoubled, to bring your future voyage to a happy conclusion. I take the liberty of mentioning this, as it will require your utmost attention, your utmost application and perseven

rance,

T

y

C

tu

C

ta

rance, to put into execution such plans as I shall lay down for the benefit of your employers. As I place before you an extensive field to employ your abilities in, I am well assured that you will take advantage of this circumstance, and shew the world, that in my opinion of you, I have not been mistaken.

ate-

, to

.--

rth-

ou.

our

yet,

the

ou.

exe-

our

con-

o in

fore

and

ture

erty

nost

eve-

nce,

In order to put every means in your power that I can to ensure success, I have supplied you with every species of stores on board the Felice:-Yet, nevertheless, from the scantiness of the supply,—though all I am enabled to give you, -you will have difficulties to conquer, which I foresee will require all your vigilance to provide against. The material supplies which I have given you of. flower and bread, will, I flatter myself, be of effential consequence, when added to those that you will receive at the Sandwich Islands. You will there falt down your pork; in performing which, I recommend to you to be particularly careful, following the method which Captain Cook directs; as by not observing this, Captain Colnett, of the Prince of Wales, lost the greatest part of his provisions before he reached the latitude of 30° North, on his proceeding to the coast of America. For this purpose I have given you every cask in my ship, except the ground tier. The next object of your attention will be vegetables, particularly the yam; of those you will obtain

obtain such a quantity, as I trust will prove a great refreshment, even on the American Coast. During the time you are at the Sandwich Islands, I recommend your serving no bread; as the abundance and variety of vegetables will render it needless; and such a saving, in your present state, will tend materially to the success of your voyage. I recommend the same precaution in respect to your flower.

As your stock of liquors is entirely exhausted. and having none to supply you with, in lieu thereof I have fent you all the effence of spruce in my possession, as also melasses, in order to make beer. You will use this supply at your pleasure; and as there will not be melasses sufficient, I recommend to you trying at the islands the experiment of boiling down fugar-cane; of which, Captain Cook made a pleasant and agreeable beer for his crew: but if you can effect making a fyrup, it must be particularly grateful to your people with tea, as I have no fugar to fupply you with, and your own is entirely gone. You will try the poffibility of diffilling rum; for which purpose I fend you a still and copper. If these points are happily effected, you will find yourself possessed of the resources to put into execution the plan that I place before you. At all events, I have the strongest reliance on your being able to conquer every difficulty.

From

T

if

b

al

fo

th

fo

be

do

th

of

tr

bl

ne

le

aft.

nds,

the

ider

fent

our

ı in

fled.

ere-

my

eer.

and

om-

nent

tain his

p, it

with

and

the

ofe I

s are essed

plan

have

con-

rom

From the information which I have received from the Princess Royal, I think it necessary to warn you of the dangers attending your stay at those islands; where a crew, immersed in pleasure, may become but too easy a prey to so daring and resolute a set of people. Your judgment will point out to you to draw your principal resources of provisions from Owyhee, the windward isle. The danger of anchoring here, from the multitude of people, is but too evident. With the bay of Mowee you are acquainted:-Here I would recommend you to anchor, if a spot free from coral rocks can be found. For though Titerree is fovereign of Mowee, Morotoi, and the adjacent isles, yet the factions subfishing between the lesser chiefs will, in all probability, prevent their combining to commit hostilities on you. The distance also you lie from the shore of this island will, in fome measure, tend to your security; and amongst the whole group of those islands, I know no place fo eligible, provided good anchoring-ground can be found. When the trade-wind blows, it comes down in refreshing breezes from the summits of the mountains, and meliorates the scorching heat of the sun,—every where so pernicious. If the trade-wind ceases, and the North-West winds blow, you have feveral large and capacious channels to put to sea through, and the danger of a lee-shore is removed:—and permit me to observe, Vol. II. that






IMAGE EVALUATION TEST TARGET (MT-3)



STATE OF THE STATE

Photographic Sciences Corporation

23 WEST MAIN STREET WEBSTER, N.Y. 14580 (716) 872-4503 OTHER THE SECTION OF THE SECTION OF



that this is the only station you can occupy amongst these islands, where this danger is to be avoided; and it is a danger of such magnitude, that I must entreat you, the moment you see it blacken in the North-West, to put instantly to sea, as the only means of safety.

The favage fierceness of the people of Wahoo, will, I should suppose, render your stay at that island very short. The populousness of Atooi may deter you from making any long stay in Wymeo Bay: - You will therefore finally close your route at Onehow, where I trust you will guard carefully against the art and cunning of Taheo and Abinui, for I think them dreadful, mercenary, artful villains. As they attempted to poison the crews of the Prince of Wales and Princess Royal, you will guard against such a diabolical defign, by inspecting the cocoa-nuts, yams, water, &c. making the feller tafte each. From Tianna we have a full knowledge of the extreme subtilty of a poison in their possession, which operates instantaneously on the vital powers. Should you discover such an attempt, I recommend to you to feize those concerned; and as a transaction of this nature cannot take place without the knowledge of Taheo and Abinui, such wickedness ought to be made an example of. The commerce that the natives of Atooi have had with Europeans, has operated so much on their

n

n

their natures, that too much caution or vigilance cannot be exerted.

cupy

o be

ude.

sce it

ly to

ihoo.

that

Atooi

ay in

close

will

ng of adful,

npted

s and

uch a

-nuts,

f the

effion,

owers.

ecom-

d as a with-

fuch

le of.

have

ch on

their

On no account suffer more than one or two on your decks at a time. Keep people constantly in your tops, with arms ready, your guns loaded and primed; and never permit the natives to swim about the ship; or, most assuredly, you will have your cables cut.

I trust that you will procure a good supply of cordage; and I should imagine that their mats, cloth, &c. might be held in as much request on the Northern station of America, as they are on the Southern;—you will therefore purchase as many as you think proper for the American market.

I have great hopes that Tianna will be of confiderable fervice to you.—To this chief I recommend you to be particularly attentive. The plaing him agreeable to his wishes either on Owyhee, with his relation Tome Tomy Haw, the sovereign of that island and Atooi, or with his brother Nawmity Haw and family, on the latter island, is a point that I feel myself extremely interested in. Whatever Tianna's ambition may be on seeing himself so powerfully supported, yet we must not lose sight of prudence in settling our friend; and we shall prove his truest and most faithful one's, in placing him exactly in the station we took him from. We must therefore not let his ambition

ambition stimulate us on the one hand, nor our own desires on the other, to raise our friend to a station ever envied amongst mankind. Through the generofity of Mr. Cox, he returns unboundedly rich to the circle of his friends. Though greatly deserving in himself, yet the line of prudence must not be passed; and the example of Omai shews us the danger attending the smiles of fortune, even amongst favage tribes. Independent of any other consideration, a fruitless contest might be entered into, which might, eventually, be extremely detrimental: You will therefore difmis him with such presents, in addition to what he has, as you may think proper to confer on him; and as you know his language so well, I entreat you to meet his ideas of happiness as far as prudence permits, or circumstances put it in your power.

The island of Onehow furnishes the pearl-oyster. You will endeavour to make Tianna sensible of the treasures they contain, and the importance of them to us; and I have hopes, that during your stay you

will fully afcertain this point.

If you think proper to feek the new discovered island, said to lie to the North West of Atooi, you will in this, as in every other point, be guided by your judgment.

As foon as the America is launched, I shall proseed on my voyage to China, when you will take

on you the direction of future operations. As you have now fo scanty a supply of falt provisions on board, and the obtaining fish being very precarious, I recommend to you to make the best of your way to the Sandwich Islands, as soon as the America is ready for sea:—but in this you will be directed by your judgment, and the supplies of fish. Should you procure enough of this article to permit you to remain on the coast till the end of October,—to employ this time to advantage, I recommend to you to steer to the latitude 46° North, and trace as much of the coast between 469 and 40° as you can; as this month is esteemed tolerably good. You may fortunately, by exploring this part of the coast, light on some new tribes, which I have the strongest reason to imagine inhabit these parts. I have a knowledge that the Spaniards obtained a prodigious number of otter-(kins, which were brought to Manilla in the Galleons, and from thence to China, where I saw them. I am morally certain that they were not procured to the Northward of 46°, as no where did I meet with an atom of the manufactures of Spain, either iron or copper. This portion of America is now all that remains to be known to us; and so fortunate a moment may be seized to acquire a competent knowledge of this part of the coast, as will either determine us in future to give up this Southern portion of the continent, as unproductive of mercantile

to a ough

undough pru-

le of niles pen-

ontest nally, e dis-

what him; itreat

prüyour

of the them y you

vered Atooi, uided

l prol také

mercantile advantages, or feek the fea-otter in these parts. It becomes a question, where did the Spaniards procure these skins? And this point I hope you will be able to clear up, so as, next year, to enable us to take advantage of any discovery you may make. I ever meant, at some future period, to trace this part of the coast. The necessity, however, of my immediately proceeding to China, will prevent any expedition of this kind on my part; and your having the North West America to assist you, will, I trust, enable you to perform it effectually, should you determine to spend the month of October on the coast:—But I leave this point to be determined by your own judgment and concurrent circumstances.

The knowledge we have now obtained of the coast of America, and of the periodical winds and seasons, gives us an advantage over all competitors. The years 1790 and 1791 bid fair to be the most productive that we may ever meet with. Having these slattering prospects before us, our exertions must be redoubled, essectivally to sweep the coast before any vessel can arrive from England. In order to accomplish this, you will leave the Sandwich Islands as early as possible in the year 1789; and, at the same time, for fear of accidents, or separation, give your orders to Mr. Funter, that he may proceed, and put his part of the plan of operations into execution.

The

in

the

it I

ear,

rery

ne•

ling

cind

Veft

u to

e to

ut I

own

the

and -eti

the

vith.

our

veep Eng-

eave

the

Mr.

rt of

The

The Northern district of the continent, I leave to you and the America; the Southern flation I shall occupy myself, from China; and I am not without hopes, that by the first of May, 1789, I shall reach the coast. I then shall proceed as circumstances arise:-but let me range which way I will to the Southward, I shall not attempt to go to the Northward of Nootka. On your part, I have no doubt of your arrival on the coast of America some time about the first of April, 1789. By this time the monfoon will be fet in, which, experience has taught us, blows close home to the American shore. Therefore, to embrace the advantages which the monfoon offers, instead of going immediately to Prince William's Sound, as others have done, I recommend you to make the coast to the Southward: and as you have the credit of discovering the Great Island, the Northwest side of which, comprehending nearly four degrees of latitude, is entirely undiscovered; I therefore recommend your making Cape Saint James, the Southern extremity of the Great Island, as the first point on the continent of America.

Should you find yourself retarded by the North West America's being a bad sailer, you will proceed fingly to the coast, leaving her to follow at leisure, to put into execution your instructions: but this being a very unlikely circumstance, as

C 4

you

you will probably find her a prime failer,—in that case, you will proceed in company to the Coast, until you make Cape Saint James; when she will immediately separate from you.

As you steer along the North-west side of the Great Island, you will explore it minutely, to the height of 54° North; where refides a chief, whose district is large, and where Captain Dixon procured, in a few hours, two hundred cloaks, or fix hundred skins. Between this chief's residence and Cape Saint James, is a tract of coast unexplored; and we may not, perhaps, vainly flatter ourselves, if we suppose, that in such an extent of country there refide many chiefs and numerous inhabitants. The monfoon will gradually blow you along this coast; and as you will have time and the feafon before you, you will explore it thoroughly. Having performed this point, from which great advantages may be expected, you will, of course, proceed to Otter Sound, and the bay to which you have been pleased to give my name. From hence you will proceed gradually to Prince William's Sound, visiting the various places on the coast where you have already been, and with which you are now fo well acquainted, particularly Cross Sound, which appears to be of superior importance. In pursuing this track, I recommend your arriving there by the twentieth of May; where I think you ought to remain till the

-in

ho

en

:he

he

ef.

on

or

ace

ex-

ter

ent

2uc

ow

me

it

om

ou

the

my

lly

ous

en,

ed, of

, I

eth

till

the

the first of June, in order to draw, if possible, something from Cook's River; to which place I would by no means have you go, as it is now totally in the possession of the Russians: proceeding there would only be a waste of valuable time. On the first of June, therefore, you will leave the Sound, and again proceed to the Southward, retracing your old stations, (collecting the sure as they are procured) until you arrive at the place you have appointed to meet the America. That period, I beg may not be later than the first of August, 1789.

As there is sufficient scope to employ the N. W. America between the latitudes of 50° and 45° 30° North, so in this station must she be occupied.— Therefore let your orders to Mr. Funter be clear and explicit. When you separate at Cape Saint James, he will proceed into the Great Channel, and steer up the North-east side of the Great Island, as high as 54° 30' North; and be employed alternately between the island and the main-land of America; a plan of which is now in your possesfion, as well as information of the various chiefs, and their places of residence:-the paper of surelligence respecting this, which I fortunately procured, accompanies these instructions; a copy of which you will give Mr. Funter, with a strict charge not to proceed to the North West side of the Great Island, except in your progress you see occasion

occasion to direct him. The N. W. America is so admirably adapted for this station, that we cannot but congratulate ourselves on building such a vessel. When the winds blow hard from the Great Island, she has but to seek shelter on the American shore, amongst the many bays and harbours that are there, where reside numerous inhabitants. When she is driven from this station by strong winds, the Eastern shores of the Great Island afford a certain asylum; particularly the harbour of Port Royal. Thus will she be employed until the period that you appoint for the rendezvous arrives; which, I trust, will be about the beginning of August. By this time she will have traversed repeatedly the head of the Great Island,—the North-eastern shore of the same, -and all the main continent from 50° 30' North, to 54° 30' North. Thus every inch of ground between Prince William's Sound and Nootka will be occupied and repeatedly traversed, except the North West fide of the Great Island; and as here again you may expect a further supply since you left it, I leave it entirely to your option and discretion to permit the N. W. America to run down this station, on her way to join me at Nootka.

When you meet at the time appointed, you will write me fully of your proceedings; and you will proceed with the Iphigenia, with all dispatch, to Mednoi, or Copper Island; where I trust you

will

will arrive by the tenth of September, or at least before the North-westers set in.

ei s

an-

ha

cat

eri-

urs

nts.

ong

ord

of

the

ar-

ing ried

-the

nain rth.

ince

pied Vest

you

ir, I

n to

sta-

you

you

tch,

you

will

In performing this part of your instructions, I leave you to act at discretion, and as circumstances arise. You may meet with, or hear of other ships being on your station, with whom you will have to contend; or other material circumstances, which may make a deviation from these orders necessary. I therefore here leave you entirely free; as I must repeat, I do also in every other respect. I have pointed out the object of Copper Island; and no season appears so favourable to put a visit to it in execution, as the month of August; by which period, I trust, both you and the N. W. America will have swept the Northern station effectually; at least, what remains to be done, you will order Mr. Funter to perform previous to his joining me at Nootka; at which place I shall await his arrival until the 20th day of November, 1789; when feeing nothing of him, on that day I shall proceed to the Sandwich Islands, and wait your and his arrival in Wymeo Bay, on the island of Atooi; or at the anchoring-ground, the island of Onehow, until the first day of January, 1790; when, neither you nor the N. W. America arriving, I shall conclude that some fatal accident has happened, and make the best of my way to China. This period leaves sufficient time for the completion of all operations; yet I hope that the Iphigenia and North

North West America will reach the islands by the first of December, 1789.

I here leave discretional powers with you; searful of circumstances arising which no human forefight can guard against. You will perceive how much I rely on your judgment and abilities.

Favourable winds may permit you to reach Copper Island by the 1st of September; when you will explore the island, and endeavour to find a place of shelter against the approaching equinoctial,—ever to be dreaded in high Northern latitudes.— If the copper-ore is in huge masses, you must blow them up with powder, and lade on board as much as you can, with safety to your ship; and also of sandel-wood, or of any other sweet scented wood that you may find. Having performed this, you will embrace the Northerly winds, which by this time will be set in, and proceed direct to join me at the Sandwich Isles, as before instructed;—when the suture operations will be adjusted for the returning ship to proceed to China,

Wishing you health and success,

I remain, dear Sir,

Your very obedient Servant,

J. M E A R E S.

FELICE, Friendly Cove, in King George's Sound, September 20, 1788.

COPY

the

carore-

how

op-

will

lace

5.-

low

uch

o of

boos

you

this

join

....زا

for

PY

No I.

COPY OF THE MEMORIAL

Presented to THE House of Commons, May 13, 1790:—Containing every Particular respecting the Capture of the Vessels in NOOTKA Sound.

THE Memorial of John Meares, Lieutenant in his Majesty's Navy, most humbly sheweth,—That early in the year 1786, certain merchants residing in the East-Indies, and under the immediate protection of the Company, desirous of opening a trade with the North West Coast of America, for supplying the Chinese market with furs and ginseng, communicated such design to Sir John Macpherson, the Governor-general of India, who not only approved of the plan, but joined in the subscription for its execution; and two vessels were accordingly purchased, and placed under the orders and command of your Memorialist.

That in the month of March your Memorialist dispatched one of the said vessels, which he named The Sea Otter, under the command of Mr. Tipping, to Prince William's Sound, and followed her in the other ship, which he named The Nootka.

That

That on your Memorialist's arrival in Prince William's Sound in the month of September, he found the Sea Otter had left that place a few days before; and, from intelligence he has fince received, the ship was soon after unfortunately lost off the coast of Kamtschatka.

That your Memorialist remained in Prince William's Sound the whole of the winter; in the course of which time he opened an extensive trade with the natives; and having collected a cargo of surs, he proceeded to China in the autumn of 1787.

That in the month of January 1788, your Memorialist having disposed of the Nootka, he, in conjunction with several British merchants residing in India, purchased and sitted out two other vessels, named the Felice and Iphigenia; the former your Memorialist commanded, and the latter he put under the direction of Mr. William Douglas. That your Memorialist proceeded from China to the port of Nootka, or King George's Sound, which he reached in the month of May, and the Iphigenia arrived in Cook's River in the month of June.

That your Memorialist, immediately on his arrival in Nootka Sound, purchased from Maquilla, the chief of the district contiguous to, and surrounding that place, a spot of ground, whereon he built a house for his occasional residence, as well as for the more

con-

h

d

la

to

ni

C

48

fe.

th

bı

th

to

A P P E N D I X.

10

cc

ly

ce

in

ve

u-

e-

in

(i-

er

he

he

ım

ed

ng

th

li-

ri-

he

ng

ıſe

re nconvenient pursuit of his trade with the natives, and hoisted the British colours thereon; that he also erected a breast-work, which surrounded the house, and mounted one three-pounder in front. That having so done, your Memorialist proceeded to trade on the coast, the Felice taking her route to the Southward, and the Iphigenia to the Northward, confining themselves within the limits of 6c° and 45° 30' North, and returned to Nootka Sound in the month of September. That on your Memorialist's arrival there, his people whom he had left behind, had nearly compleated a veffel, which, previous to his departure, he had laid down; and that the faid vessel was soon after launched by your Memorialist, and called the North-West America, measuring about forty tons, and was equipped with all expedition, to affift kim in his enterprizes.

That, during the absence of your Memorialist from Nootka Sound, he obtained from Wicananish, the chief of the district surrounding Port Cox and Port Effingham, fituated in the latitudes 48° and 40°, in consequence of considerable prefents, the promise of a free and exclusive trade with the natives of the district, and also his permission to build any store-houses, or other edifices, which he might judge necessary: that he also acquired the same privilege of exclusive trade from Tatootche, the chief of the country bordering on

the

the Straits of John De Fuca, and purchased from him a tract of land within the said strait, which one of your Memorialist's officers took possession of inthe King's name, calling the same Tatootche, in honour of that chief.

That the Iphigenia, in her progress to the Southward, also visited several ports, and in confequence of presents to the chiefs of the country, her commander had assurances given to him of not only a free access, but of an exclusive trade upon that coast, no other European vessel having been there before her.

That your Memorialist, on the 23d of September, having collected a cargo of furs, proceeded in the Felice to China, leaving the Iphigenia and the North-West America in Nootka Sound, with orders to winter at the Sandwich Islands, and to return to the coast in the Spring. That your Memorialist arrived in China early in the month of December, where he sold his cargo, and also the ship Felice.

That a few days after your Memorialist's arrival in China, the ships Prince of Wales and Princes Royal, fitted out from the Port of London by Messrs. John and Cadman Etches and Cocame to Canton, from a trading voyage on the North West Coast of America; and your Memorialist finding that they had embarked in this commerce under licences granted to them by

m

pe

at

foc

Ro

ria

COI

cha

COS

No

fub

rial

wil

ann

with

with

V

the East India and South Sea Companies, which would not expire until the year 1790, and apprehending at the same time that the trade would suffer by a competition, he and his partners affociated themselves with the said Messrs. Etches and Co. and a formal agreement was executed in consequence between your Memorialist and Mr. John Etches, then supracargo of the two ships, making a joint stock of all the vessels and property employed in that trade; and under that firm they purchased a ship, which had been built at Calcutta, and called her the Argonaut.

n

le

g

0-

i-

ka

ch

g.

in

0;

i-i

34

on

Os

he

0-

13

þу

Sh

That the Prince of Wales having been chartered to load teas for the East India Company, foon after returned to England; and the Princess Royal and Argonaut were ordered by your Memorialist to fail for the coast of America, under the command of Mr. James Colnett, to whom the charge of all the concerns of the company on the coast had been committed.

Mr. Colnett was directed to fix his residence at Nootka Sound, and, with that view, to erect a substantial house on the spot which your Memorialist had purchased in the preceding year, as will appear by a copy of his instructions hereunto annexed.

That the Princess Royal and Argonaut, loaded with stores and provisions of all descriptions, with articles estimated to be sufficient for the Vol. II.

trade for three years, and a vessel on board in frame, of about thirty tons burthen, lest China accordingly in the months of April and May, 1789. They had also on board, in addition to their crews, several artificers of different professions, and near seventy Chinese, who intended to become settlers on the American coast, in the service, and under the protection of the associated company.

That on the 24th of April, 1789, the Iphigenia returned to Nootka Sound; and that the North-West America reached that place a few days after: That they found, on their arrival in that port, two American vessels which had wintered there; one of them was called the Columbia, the other the Washington: that on the 29th of the same month, the North-West America was dispatched to the Northward to trade, and also to explore the Archipelago of St. Lazarus.

That on the 6th of May, the Iphigenia being then at anchor in Nootka Sound, a Spanish ship of war, called the Princessa, commanded by Don Stephen Joseph Martinez, mounting twenty-six guns, which had sailed from the Port of San Blas, in the Province of Mexico, anchored in Nootka Sound, and was joined on the 13th by a Spanish snow of sixteen guns, called the San Carlos, which vessel had also sailed from San Blas, loaded with cannon, and other warlike stores.

That

CC

fed

offi

 \mathbf{D}_0

tha

bos

wa

Ki

mi

ma

tha

cer

the

lic

wer

the

and

Do

ing

hab

hois

forr

deri

at t

bety

Nor

ty;

0

ſ-

to

10

ed.

e-

he

ew.

in

in-

m-

th

vas

lfo

ing

hip

Don

-fix

las,

tka

hifh.

ich

vith .

hat

That from the time of the arrival of the Princessa until the 14th of May, mutual civilities pasfed between Captain Douglas and the Spanish officers, and even supplies were obtained from Don Martinez for the use of the ship; but on that day he, Captain Douglas, was ordered on board the Princessa, and, to his great surprize, was informed by Don Martinez, that he had the King's orders to feize all ships and vessels he might find upon that coast, and that he, the Commander of the Iphigenia, was then his prisoner: that Don Martinez thereupon instructed his officers to take possession of the Iphigenia, which they accordingly did, in the name of his Catholic Majesty, and the officers and crew of that ship were immediately conveyed as prisoners on board the Spanish ships, where they were put in irons, and were otherwise ill treated.

That as soon as the Iphigenia had been seized, Don Martinez took possession of the lands belonging to your Memorialist, on which his temporary habitation before mentioned had been erected, hoisting thereon the standard of Spain, and performing such ceremonies as your Memorialist understands are usual on such occasions; declaring at the same time, that all the lands comprized between Cape Horn and the sixtieth degree of North latitude, did belong to his Catholic Majesty; he then proceeded to build batteries, store-

E 2 houses,

houses, &c. in the execution of which he forcibly employed some of the crew of the Iphigenia, and many of them who attempted to resist, were very severely punished.

That during the time the commander of the Iphigenia remained in captivity, he had frequently been urged by Don Martinez to fign an instrument, purporting, as he was informed, (not understanding himself the Spanish language) that Don Martinez had found him at anchor in Nootka Sound; that he was at that time in great distress; that he had furnished him with every thing neceffary for his passage to the Sandwich Islands; and that his navigation had in no respect been molested or interrupted: but which paper, on inspection of a copy thereof, delivered to Mr. Douglas, appears to be an obligation from him and Mr. Viana, the fecond captain, on the part of their owners, to pay on demand the valuation of that vessel, her cargo, &c. in case the Viceroy of New Spain should adjudge her to be a lawful prize, for entering the Port of Nootka without the permission of his Catholic Majesty: that Captain Douglas, conceiving that the Port of Nootka did not belong to his Catholic Majesty, did frequently refuse to accede to this proposal; but that Don Martinez, partly by threats, and partly by promifes of restoring him to his command, and of furnish-

ino

in

fio

rie

26

ma

cec

An

An

fell

the

tra

infl

arti

the

ext

clo

him

mu

ftor

on t

Sup

and

whi

on t Nor

Ί

ing him with such supplies of stores and provifions as he might stand in need of, ultimately carried his point; and having so done, he, on the 26th of the same month, was restored to the command of the Iphigenia, but restrained from proceeding to sea, until the return of the North-West America; insisting that he should then dispose of her for 400 dollars, the price which one of the American captains had set upon her.

c

n

t

a

:-

d

t-

n

p.

a,

in

r-

of

s,

e-

res

h-

ng

That during the time the Spaniards held posfession of the Iphigenia, she was stripped of all the merchandize which had been provided for trading, as also of her stores, provisions, nautical instruments, charts, &c. and, in short, every other article (excepting twelve bars of iron) which they could conveniently carry away, even to the extent of the master's watch, and articles of cloathing.

That the commander of the Iphigenia, finding himself thus distressed, applied for relief, and after much solicitation obtained a trisling supply of stores and provisions, for which he was called upon to give bills on his owners. The articles so supplied were charged at a most exorbitant price, and very unequal in quality or quantity to those which had been taken from him.

That notwithstanding what had been infisted on by Don Martinez, respecting the sale of the North-West America, he had constantly resused

E 3

to dispose of that vessel on any ground, alleging that, as she did not belong to him, he had no right to dispose of her; that the North-West America not returning fo foon as was expected, he, Capt. Douglas, was told by Don Martinez. that on his ordering that vessel to be delivered to him for the use of his Catholic Majesty, he should have liberty to depart with the Iphigenia; that heaccordingly, on the first of June, wrote a letter to the master of the N. W. America, but cautiously avoided any directions to the effect defired, and availing himself of Don Martinez' ignorance of the English language, he instantly sailed from Nootka Sound, though in a very unfit condition to proceed on fuch a voyage, leaving behind him the two American vessels, which had been suffered to continue there unmolested by the Spaniards, from the time of their first arrival; that the Iphigenia proceeded from thence to the Sandwich Islands. and after obtaining there such supplies as they were enabled to procure with the iron before mentioned, returned to China, and anchored there in the month of October, 1789.

Your Memorialist thinks it necessary upon this occasion to explain, that in order to evade the excessive high port charges demanded by the Chinese from all other European nations excepting the Portuguese, that he and his associates had obtained

ebta thou that been ther East tensis

and cipa nexi obta men fo to or ci

flag.

Ί

men

T

of y chair Iphi foor a bain the cd to to

ship vest ho

obtained the name of Juan Cawalho to their firm; though he had no actual concern in their stock; that Cawalho, though by hirth a Portuguese, had been naturalized at Bombay, and had resided there for many years, under the protection of the East India Company, and had carried on an extensive trade from thence to their several settlements in that part of the world.

That the intimacy subsisting between Cawalho and the governor of Macao, had been the principal cause of their forming this nominal connexion; and that Cawalho had in consequence obtained his permission that the two ships above mentioned, in case it should be found convenient so to do, should be allowed to navigate under, or claim any advantages granted to the Portuguese stag.

That this permission had answered the purpose of your Memorialist, so far as respected the port charges of the Chinese, until the return of the Iphigenia; but the Portuguese Governor dying soon after her departure, and Cawalho becoming a bankrupt, his creditors demanded his interest in that ship; that your Memorialist having resisted their claim, an application was made by them to the succeeding governor for possession of the ship; that the governor had, in consequence, investigated the transaction, and finding that Cawalho had no actual concern or interest in the pro-

E 4 perty,

perty, obliged her to quit the port; that this proceeding had subjected the Iphigenia at once to the increased port charges, which were instantly demanded by, and paid to, the Chinese.

Your Memorialist has stated this transaction thus fully, in order to shew that the Iphigenia and her cargo were actually and bond fide British property, as well as to explain the occasion of the orders which were given to her commander, extracts of which accompany this, and are referred to in the journal of that ship, having been under the inspection of Don Martinez.

Your Memorialist further begs leave to state, that after the departure of the Iphigenia, Don Martinez became apprized of the purport of the letter with which he had been furnished; and that, on the return of the North-West America off the port of Nootka, on the 9th of June, she was boarded and feized by boats manned and equipped for war, commanded by Don Martinez; that he did tow and convey the faid vessel into the Sound, and anchoring her close to the Spanish ships of war, did then take possession of her in the name of his Catholic Majesty, as good and lawful prize; that the above mentioned vessel was foon after hauled alongfide of the Spanish frigate; and that the officers and men, together with the skins which had been collected, amounting to 215, of the best quality, and also her stores,

ren

COL

cer

and

tha

by

fea

in

afte

and the

(ex

Ma the

tine

for

app

July

We

cun ding

abso

fkir. had

of h

gen

tackle, and furniture, articles of trade, &c. were removed on board the Spanish frigate; that the commander of the North-West America, his officers and men, were accordingly made prisoners, and Mr. Thomas Barnett, one of the officers of that vessel, and some of her men were, as appears by the affidavit of William Graham, one of the seamen belonging to that vessel, afterwards put in irons.

That the Princess Royal arriving a few days after the seizure of the North-West America, and being allowed by Don Martinez to depart, the skins collected by the last mentioned vessel (excepting twelve of the best quality, which Don Martinez thought sit to detain) were returned to the master, and, with the permission of Don Martinez, were shipped on board the Princess Royal, for the benefit of the owners; and that ship, as appears by her journal, put to sea on the 2d of July, to pursue the trade upon the coast.

That Don Martinez, after seizing the North-West America in the manner and under the circumstances above stated, employed her on a trading voyage, from which she returned after an absence of about twenty days, with seventy-sive skins, obtained by British merchandize, which had either been found in that vessel at the time of her capture, or had been taken from the Iphigenia; and that the value of the surs so collect-

ed, cannot, upon a moderate calculation, he estimated at less than 7,500 dollars, and which Don Martinez had applied to his own advantage.

That the Argonaut arrived off the port of Nootka on or about the 3d of July, 1789. That Don Martinez, on observing her in the offing, boarded her in his launch, and with expressions of civility, promised Mr. Colnett, her commander, every assistance in his power; that before the Argonaut entered the Sound, Mr. Thomas Barnett, (who had belonged to the North-West America, and who was then a prisoner) came off in a canoe, and informed Mr. Colnett of the proceedings which had taken place, and of the danger to which he was exposed; but that, under the assurances given by Don Martinez that the Argonaut should remain unmolested, and being in want of refreshments for the crew, Mr. Colnett proceeded into Nootka Sound.

That, notwithstanding the assurances given by Don Martinez, he, on the next day, sent the sirst lieutenant of the Princessa, with a military force, to take possession of the Argonaut; and that ship was accordingly seized in the name of his Catholic Majesty; the British slag was hauled down, and the Spanish slag hoisted in its stead.

That on the seizure of the Argonaut, her officers and men were made prisoners; and Mr. Colnett was threatened to be hanged at the yard-arm,

:

in

in

w

fo

pr

OT

R

of

ac

M

W

he

wi

W

ed

CO

hi

m

be

2

in case of his refusing compliance with any directions which might be given to him.

That on the 13th of July, the Princess Royal, as is stated in her journal, again appeared off the Port of Nootka; that her commander approaching the Sound in his boat, in expectation of finding there the commander of the expedition, (from whom he was desirous of receiving instructions for his future proceedings) was seized and made prisoner by Don Martinez, and under threats of hanging him at the yard-arm, forced him to send orders to his officers to deliver up the Princess Royal without contest.

That a Spanish officer was dispatched into the offing with these orders; and that the vessel was accordingly seized in the name of his Catholic Majesty, and brought into port; that her crew were in consequence made prisoners; and that her cargo, consisting of 473 skins, including 203 which had been put on board her from the North-West America, was seized.

That Mr. Colnett, from the circumstances of his capture, became so deranged, that he attempted frequently to destroy himself; and that, according to the last accounts received, the state of his mind was such, as to render him unsit for the management of any business which might have been entrusted to his care; that in this melancholy

choly situation, however, Don Martinez, notwith-standing the vessel and cargo had before been formally seized, attempted to procure from him the sale of the copper, of which a principal part of the cargo of the Princess Royal had been composed; and that such sale would actually have taken place, had not the other officers of that vessel, seeing Colnett's infanity, prevented it.

Your Memorialist farther begs leave to reprefent, that the American ship Columbia intending to proceed to China, the crew of the North-West America were ordered by Don Martinez on board her; principally, as your Memorialist understands, for the purpose of assisting her in her navigation to China; the greatest part of her own crew, as well as of her provisions, having been previously put on board the Washington, in order that she might be enabled to continue on the coast.

That the Columbia having reduced her provifions confiderably from the supplies she had spared to her consort, was surnished from the Argonaut, by order of Don Martinez, with what was necessary for her voyage, said to be intended, however, for the supply of the North-West America; that previous to the departure of the Columbia, ninety-six skins were also put on board her, to defray the wages of the officers and crew of the

North-

fi(

f

North West America, under a supposition that their late employers would be unable to liquidate their demands; first deducting, however, thirty per cent. from the sales, which Don Martinez had agreed should be paid for the freight on the said skins to the American commanders.

That the Columbia, thus supplied, left Nootka Sound accordingly, and proceeded to the Southward; that a few days after she entered Port Cox, where she was joined by her consort the Washington, from whom she received a considerable number of skins, conceived to be the whole, excepting the ninety-six before mentioned, which had been collected by the Americans and Spaniards, as well as by the British traders; and with which, after sparing a further quantity of provisions to the Washington, the Columbia proceeded to China, where she arrived on the 2d of November, and landed the crew of the North-West America.

That the crew of the North-West America, previous to their leaving Nootka Sound in the Columbia, saw the Argonaut proceed, as a prize, to San Blas; and that her officers and men, who were Europeans, were put on board her as prisoners; and that the Princess Royal was shortly to follow, with her crew in confinement in the same manner. The Washington, on joining the Columbia

Iumbia in Port Cox, gave information that the Princes Royal had also sailed for San Blas.

That Don Martinez had thought fit, however, to detain the Chinese, and had compelled them to enter into the service of Spain; and that, on the departure of the Columbia, they were employed in the mines, which had then been opened on the lands which your Memorialist had purchased.

Your Memorialist begs leave to annex a statement of the actual as well as the probable losses which he and his associates have sustained from the unwarrantable and unjustifiable proceedings of Don Martinez, in open violation of the treaty of peace subsisting between this country and the Court of Spain, and at times and in situations where, according to the common laws of hospitality, they might have expected a very different conduct.

Your Memorialist therefore most humbly begs leave to submit the case of himself and his associates to the consideration of Government, in sull considence that the proper and necessary measures will be taken to obtain that redress, which he and his associates have, as British subjects, a right to expect.

(Signed) JOHN MEARES.

London, 30th of April, 1790.

of America

Spanish dollars,

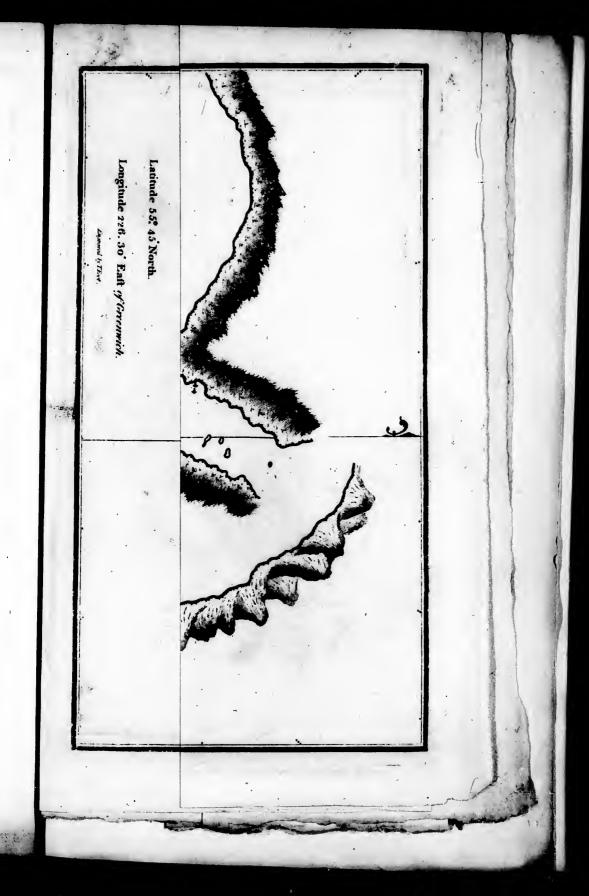
20,000

Spanish collars, 500,000

A STATEMENT of the ACTUAL and PROBABLE LOSSES Sustained by the Associates Merchants of London and India, by the Capture of their Ships.

500,000	Spanin collars, 300,000	153,433	Spanish dollars, 153,433
		20,000	coaft of America
			the affociated merchants now in captivity, from the time of their failing to the time of their return to the value of the North West America, on the
			the amount of which cannot now be afcertained the amount of wages due to all the fervants of
			o the loss of the officers' charts, journals, nau-
		23,864	cent, the usual premium
	2,000 To the particular loss of the veilel of 30 tons, in	2,000	o the agent's expences in returning to England
	the Affociated Merchants	1,200	of Mr. Martinez, at the same valuation
200,00		47,300	cels Royal, at 100 dollars per skin
	have been obtained by the Argonaut, 2000		which vouchers are ready to be produced of 473 fea otter fkins, feized on board the Prin-
100,000	fea otters skins, at 100 dollars per skin To the value of the cargo which would probably		o the equipment of the Princes Royal; for
	-	39,816	o the equipment of the ship Argonaut; for which wouchers have been obtained
100,000	kin	3,719	ing near two years wages, on their return to China: for which vouchers have been obtained
	have been obtained by the North Weft Ame-	15,534	which vouchers have been obtained o cash paid the crew of the N. W. America, be-
100,000	otters kins, at 100 dollars per fkin To the value of the cargo which would probably		and other incidental expences incurred, for
	To the value of the cargo which probably would have been collected by the Iphigenia, rooo fea		o cash paid the crew of the Iphigenia, on their
Sp. Doll.	PROBABLE LOSSES.	Sp. Doll.	ACTUAL LOSSES.
	MERCHANTS of LONDON and INDIA, of the Capture of their conference	N UNU TAN	MERCHANTS of LONDO





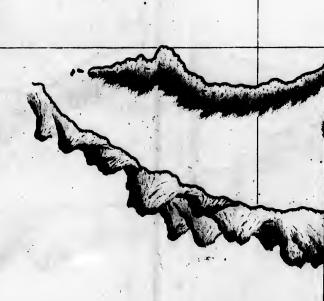



OTTER SOUND.


Latitude 55. 45 North.

Longitude 226. 30' East of Greenwich.

Expressed by There.








() Mon ()

PORT MEARES.

The state of the s






PORT MEARES.

Latitude 54? 51 North.

Longitude 227. 54.Eaft of Greenwich.

Lanned & Live





RAFT-COVE,

linken by M. Funter, Mafter of the NORTH WEST AMERICAN.

Lat. 50°35' N. Lon. 231°55' E. of Greenwich





(Of Metch)


RAFT-COVE,

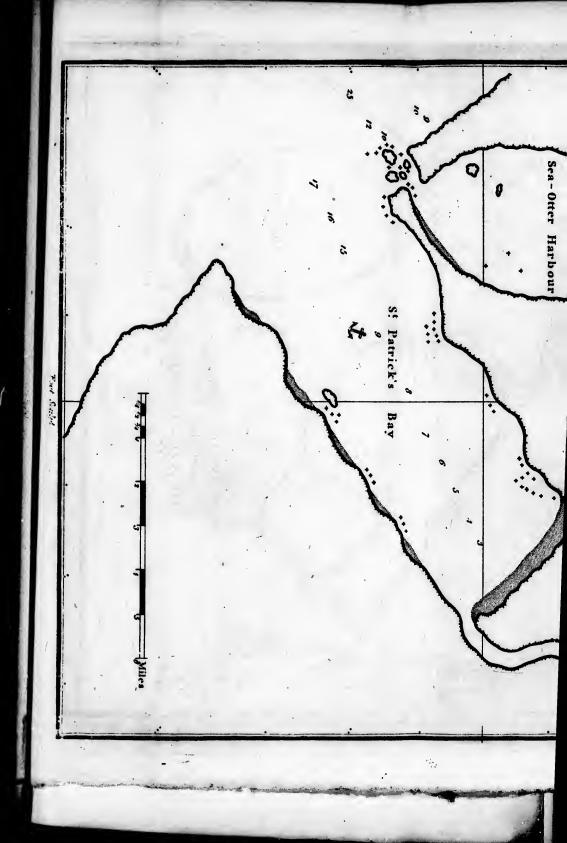
Inken by M. Funter, Master of the NORTH WEST AMERICAN.

Lat.50º35'N. Lon. 23tº55'E. of Greenwich

Engrand by T.Foot.










SEA OTTER HARBOUR

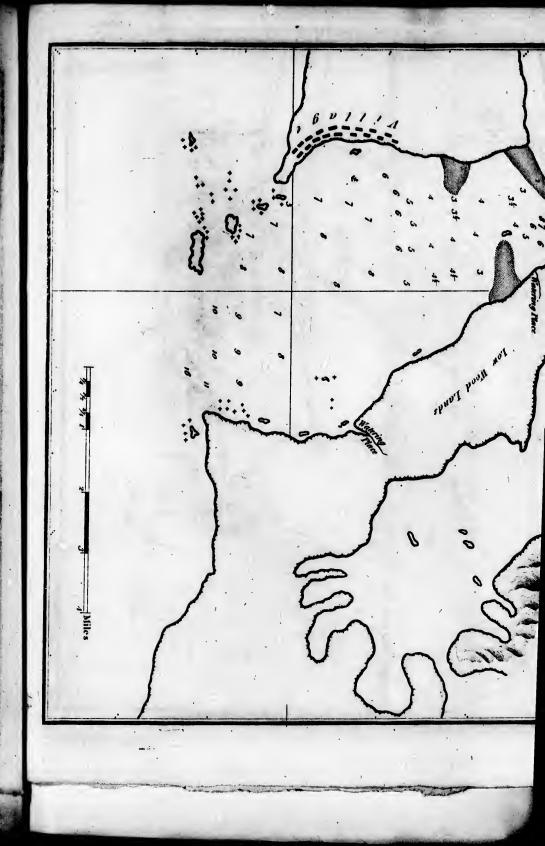
ST PATRICKS BAY.

uht fames Hanna Tutrick's Bay Lon. 231° 24 East of Greenwich.

Sea-Otter Harbour











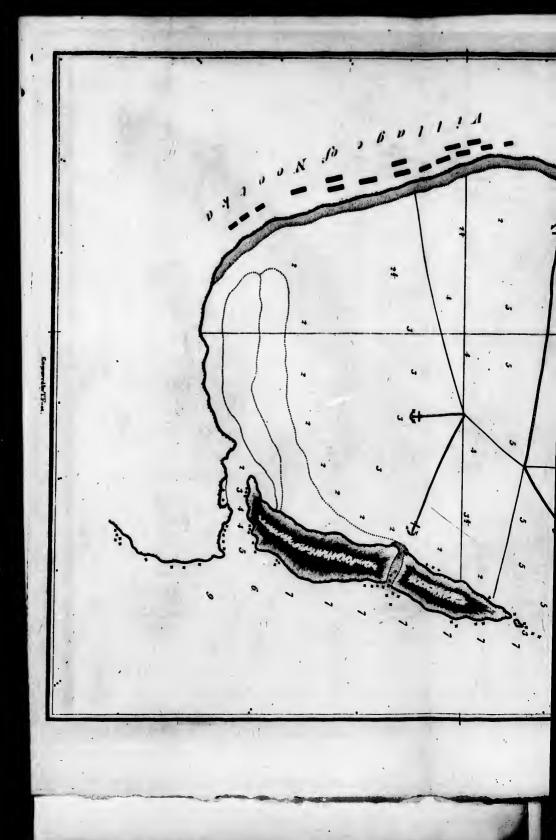
FRIENDLY COVE

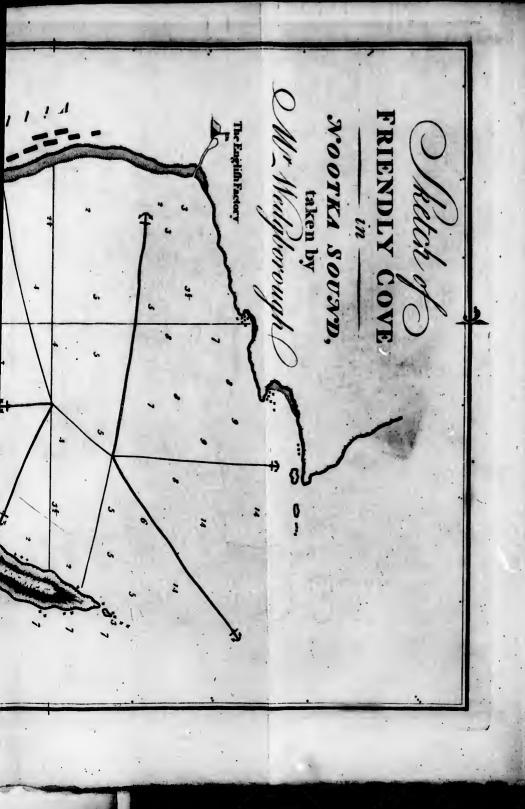
TO THE SOUND.

Taken by

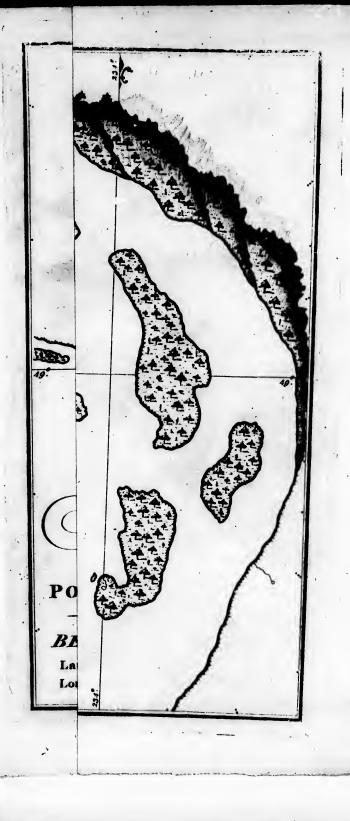
OME Medghorough

The state of the s









The second section of the second section of the second sections of the second section section

A the state of the second seco




BERKLEY'S SOUND.

Latitude 49. 00 North.

Longitude 223, 48 East of Greenwich.





ð