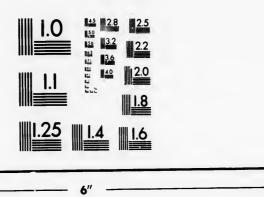


IMAGE EVALUATION TEST TARGET (MT-3)



Photographic Sciences Corporation

23 WEST MAIN STREET WEBSTER, N.Y. 14580 (716) 872-4503

CIHM/ICMH Microfiche Series. CIHM/ICMH Collection de microfiches.



Canadian Institute for Historical Microreproductions / Institut canadien de microreproductions historiques



(C) 1985

Technical and Bibliographic Notes/Notes techniques et bibliographiques

The Institute has attempted to obtain the best original copy available for filming. Features of this copy which may be bibliographically unique, which may alter any of the images in the reproduction, or which may significantly change the usual method of filming, are checked below.			qu'i de d poli une mod	L'Institut a microfilmé le meilleur exemplaire qu'il lui a été possible de se procurer. Les détails de cet exemplaire qui sont peut-être uniques du point de vue bibliographique, qui peuvent modifier une image reproduite, ou qui peuvent exiger une modification dans la méthode normale de filmage sont indiqués ci-dessous.					
V	Coloured covers, Couverture de co				Coloured Pages de				
	Covers damaged Couverture endo				Pages da Pages en	maged/ idommag	ées		
	Covers restored a				Pages res	stored an staurées	d/or lami et./ou pell	nated/ iculées	
	Cover title missir Le titre de couve			\Box	Pages dis Pages dé	scoloured colorées,	, stained tachetée:	or foxed/ s ou piqu	ées
	Coloured maps/ Cartes géographi	iques en couleu	r		Pages de Pages dé				
	Coloured ink (i.e. Encre de couleur			\checkmark	Showthre Transpare	-			
	Coloured plates a Planches et/ou il				Quality o Qualité is		ries/ l'impress	ion	
	Bound with other Relié avec d'autre				Includes Compren	suppleme d du mat	entary mai ériel supp	terial/ lémentai:	re
	Tight binding may cause shadows or distortion along interior margin/ Lare liure serrée peut causer de l'ombre ou de la distortion le long de la marge intérieure Blank leaves added during restoration may appear within the text. Whenever possible, these have been omitted from filming/ Il se peut que certaines pages blanches ajoutées lors d'une restauration apparaissent dans le texte, mais, lorsque cela était possible, ces pages n'ont pas été filmées.				Only edition available/ Seule édition disponible Pages wholly or partially obscured by errata slips, tissues, etc., have been refilmed to ensure the best possible image/ Les pages totalement ou partiellement obscurcies par un feuillet d'errata, une pelure, etc., ont été filmées à nouveau de façon à obtenir la meilleure image possible.				
	Additional comm Commentaires su					•			
This i	item is filmed at t	he reduction ra	tio checked below	·/					
Ce do	ocument est filmé 142	au taux de réd	action indiqué ci-c	dessous. 22X		26X		30X	
	12X	16X	20X		24X	1	28X		32X

The to t

The pos of t

Original beg the sion other sion or il

The shall TING which

Map diffe entir begin right requ meth The copy filmed here has been reproduced thanks to the generosity of:

Library of the Public Archives of Canada

The images appearing here are the best quality possible considering the condition and legibility of the original copy and in keeping with the filming contract specifications.

Original copies in printed paper covers are filmed beginning with the front cover and ending on the last page with a printed or illustrated impression, or the back cover when appropriate. All other original copies are filmed beginning on the first page with a printed or illustrated impression, and ending on the last page with a printed or illustrated impression.

The last recorded frame on each microfiche shall contain the symbol → (meaning "CONTINUED"), or the symbol ▼ (meaning "END"), whichever applies.

Maps, plates, charts, etc., may be filmed at different reduction ratios. Those too large to be entirely included in one exposure are filmed beginning in the upper left hand corner, left to right and top to bottom, as many frames as required. The following diagrams illustrate the method:

L'exemplaire filmé fut reproduit grâce à la générosité de:

La bibliothèque des Archives publiques du Canada

Les images sulvantes ont été reproduites avec le plus grand soin, compte tenu de la condition et de la netteté de l'exempiaire filmé, et en conformité avec les conditions du contrat de filmage.

Les exemplaires originaux dont la couverture en papier est imprimée sont filmés en commençant par le premier piat et en terminant soit par la dernière page qui comporte une empreinte d'impression ou d'iliustration, soit par le second plat, selon le cas. Tous les autres exemplaires originaux sont filmés en commençant par la première page qui comporte une empreinte d'impression ou d'illustration et en terminant par la dernière page qui comporte une telle empreinte.

Un des symboles suivants apparaîtra sur la dernière image de chaque microfiche, selon le cas: le symbole → signifie "A SUIVRE", le symbole ▼ signifie "FIN".

Les cartes, planches, tableaux, etc., peuvent être filmés à des taux de réduction différents. Lorsque le document est trop grand pour être reproduit en un seul cliché, il est filmé à partir de l'angle supérleur gauche, de gauche à droite, et de haut en bas, en prenant le nombre d'images nécessaire. Les diagrammes suivants illustrent la méthode.

1	2	3

1	
2	
3	

1	2	3		
4	5	6		

errata to

pelure, on à

fétails

es du modifier

er une

ilmage

227

32X

J

1

E

F

THOUSAND * ISLAND * HOUSE,

ALEXANDRIA BAY, N. Y.




THE LARGEST HOTEL ON THE RIVER.

LIGHTED WITH ELECTRICITY.

Elevator and all the Modern Improvements.

SEND FOR FREE GUIDE BOOK.

R. H. SCUTHGATE, - - PROPRIETOR.



A

F

MEANDERINGS

AMONG

A THOUSAND ISLANDS;

OR, AN ACCOUNT OF

CAPT. VISGER'S DAILY TRIP

ON THE

RIVER ST. LAWRENCE.

WATERTOWN, N. Y.:
TIMES AND REFORMER PRINTING AND PUBLISHING HOUSE,
1886.

Entered according to Act of Congress, in the year 1882, IN THE OFFICE OF THE LIBRARIAN OF CONGRESS, Washington, D. C.

ha uj co O O ao So ri

aj to do ir: pr di ol

th Isl be

hun tere him 182 twe tree 170 fect var

MEANDERINGS AMONG A

THOUSAND ISLANDS.

BY THE WANDERER.

The St. Lawrence is a very monarch of rivers. The rainfalls of half a continent, gathered into the largest reservoirs of fresh water upon the earth's surface, constitute its sources of supply. The course of its stream for more than seven hundred miles, from Lake Ontario to the Gulf, where its vast volume mingles with the Ocean, lies between shores, and over soils and rocks whose character changes with almost every geological formation known. Scattered along its whole length are numerous Islands, whose varied aspects and formations, as well as the constantly changing appearance of its banks, present every variety of natural scenery to the voyager upon the waters.

That portion of the River which extends from Lake Ontario down the course of its stream for about fifty miles and which is irregularly filled up with Islands, of which the entire number is probably near two thousand,* varying in size from a few feet in diameter to many miles in extent, was originally termed by the old French and Canadian voyagers

THE LAKE OF A THOUSAND ISLANDS.

It has a breadth from Kingston, in Canada, to Cape Vincent, on the American shore, the direct line being across Long or Wolfe Island, which is about where the waters, in common parlance, begin to be designated as "the River" of about ten miles, from

^{*}Note. The number of Islands is often asked. They are commonly said to be about eighteen hundred. Mr. Hough, the historian of several of the countries of Northern New York, in a very interesting and exhaustive work on the Thousand Islands, published in 1880, while I notice he does not himself vouch for their accuracy, quotes two English writers who visited the Islands about 1822 and 1826, as saying that the number as ascertained by the commissioners for running the boundary between Canada and the United States, was 1692, counting every projecting rock having but a single tree. Another, about the same time, writes that "the number according to the latest surveys was 1700." The fact is that not only the limit of what are known as the Thousand Islands is very imperfectly defined, and perhaps differently by different individuals, but the actual number is constantly varying from the varying height of water in different years.

which it gradually though irregularly diminishes to less than one mile, where a ferry now connects the termini of railroads at the Canadian town of Brockville, and the village of Morristown on the New York side. It is this portion, perhaps more particularly the central and lower part of it, where the Islands are more closely disposed, which has come to be designated as the "Thousand Islands of the St. Lawrence," and which has long been known and celebrated by poets and novelists for its singular and natural beauty. The wild forest, intermingled with partial cultivation upon its Islands and shores; the many narrow and tortuous channels, land-locked bays, with secluded and sheltered nooks among its several clusters, alternated with extensive stretches of open water, many of which themselves might well be called lakes, all clear and pure as the most transparent crystal, present scenes of enchantment, whose beauties are ever changing and never wearying to the eye of the beholder.

to

d

ir

 \mathbf{d}

hath W ar ex se vi su in pl

The new years

the

tri

do



THE STEAMER "ISLAND WANDERER."

It is a region, which, while multitudes have desired to visit, and in fact of which may have caught partial glimpses in the hasty

than one ds at the vn on the darly the re closely thousand down and distriction ous changes of open akes, all cenes of

r weary-

passage of the old St. Lawrence steamers down the usually navigated channels, yet comparatively few have been able entirely to explore. The time and expense required to traverse all its multiplied channels, and the meagre facilities within reach for doing so, have, until very recently, effectually concealed many of its most delightful views from the observation of the multitudes who desire to see them. Within a few years and largely by the efforts of

CAPT. E. W. VISGER,

a life-long resident of the vicinity, who has constantly endeavored to extend the excursions of his steam yachts, many of the more interesting and less frequented localities have been brought to the delighted vision of thousands who otherwise had never come within their reach.

The very best and most satisfactory view that can possibly be obtained, in a short time, of the wonderful beauty here so lavishly displayed, is undoubtedly to be had in taking an excursion on one of the trips of this steam yacht.

THE "ISLAND WANDERER"

has been built and arranged with the express purpose of affording the best facilities for visiting the scenery among the Islands. While, of course, it is not pretended to pass through every channel and to give a view of every Island, or even to embrace the whole extent of all these several magnificent clusters, the trip does present in its entire compass of about forty miles, and in a general view, the more prominent features of the most interesting portions, such as is not to be had so satisfactorily in any other way. Nor in fact, is it to be obtained at all in any way, except by the employment at a large expense of

PRIVATE YACHTS.

These from their smaller sizes are able to enter the narrower channels, and so to visit the several localities in more particular detail, yet from their smaller elevation above the water fail to present the more extended panoramas, the views of which are obtained from the higher decks of the Wanderer, and very often also they occupy several days in exploring the ground traversed by her in a single trip. If one has leisure and means at command, it would undoubtedly be pleasant and interesting, after obtaining the general

isit, and e hasty view of which we have spoken, to visit with smaller boats and more particularly to explore the narrower channels and more secluded nooks, occasionally taking a bass or pickerel for picuic dinner from the well-known fishing grounds, of which we catch the most delightful though more transient glimpses from the deck of the Wanderer.

We take it for granted that no one who visits these now celebrated Islands will wish to leave them without participating at least once (and many go many times without failure of interest) in the enjoyment of this excursion, and as it will be regarded by many persons as desirable to preserve some memento of so delightful an experience, this little account of the trip, with some local and historical information in regard to prominent places and objects of interest which it brings to view, has been prepared, which in connection with the

MAP OF THE ROUTE

and the adjacent portions of the river (of which copies are for sale on the boat,) will both serve the immediate purpose of giving such information as is often desired, and afterward of preserving their features in the memory of those who have enjoyed the excursion.

As the boat stops briefly at the principal summer resorts on her route among the Islands, the visitor may commence his journey at any convenient point. The time table and fares are so arranged as to give every one the entire round, and generally if desired to stop over a few hours at any of the landings between the trips and assume his journey on the return of the boat, all in one day and for a single moderate fare.

W

fo

tl

SE

The trip proper, however, commences at the village of

ALEXANDRIA BAY,

which seems to be a sort of central headquarters for most of the various movements of summer life among the Islands, although it is perhaps true that hundreds who have reached only some of the upper parks suppose (we think however erroneously) that they have seen the Thousand Islands, when, in fact, they have never yet set eyes on the loveliness which surrounds this most charming of all their summer resorts. For the sake, then, of following the entire route in regular order, we will make this our

ats and lore sepicuic atch the deck of

w celeting at erest) in ded by delightne local and ob-, which

for sale ng such g their cursion.

orts on s jourso arif deen the in one

of the ough it of the at they ever yet ning of the en-

STARTING POINT,

and begin our account with the departure of the boat from her dock in front of Cornwall Brothers' stone store. I do not propose to give any lengthened description of the village and its famous hotels. This is to be found in the Hotel Guide Books, and as this little book is supposed to be in the hands of those who either have had or will have opportunity to see those for themselves, the labor of description may well be spared. Of the village itself, it may be of some interest to the curious in the local antiquarian history, to note that its site was selected so far back as 1804 by a surveyor for

JAMES LE RAY DE CHAUMONT.

This gentleman was the son of a distinguished French nobleman, and left the court of France towards the close of the last century and settled in this country. Whether or not it was in anticipation of the political troubles then brewing, and which a few years later eventuated in the bloody scenes of the French revolution, we cannot certainly say, but it is a well-known historical fact that then and soon afterward there was a very considerable French immigration to this and other points contiguous to the St. Lawrence. DeChaumont became a proprietor of extensive tracts of land in Jefferson county, and it was under his auspices that this town and others were first permanently settled. He gave his name and the names of various members of his family to many towns and villages, among them that of his son Alexander to Alexandria. He was long known as a very popular and public-spirited citizen, who not only encouraged settlement and improvement upon his own lands, but identified himself with all the interests of the country of his temporary adoption, but finally returned to his estate in France about 1810.

Alexandria Bay was chosen as the most feasible locality along this part of the river for a

PORT OF ENTRY

for a considerable section of the adjacent country, being, in fact, the only good harbor easily accessible between Clayton and Morristown, a distance of about thirty-four miles. In the very early settlement it had a considerable trade in timber and staves, of which vast quantities were collected every season in the sheltered waters near the village. I have thought of this as the probable

re

gu

fo

TI

uı

bo

 \mathbf{of}

ar

fil

m

br

uı

th

 $\mathbf{r}_{\mathbf{0}}$

wh

origin of the familiar cognomen by which the little settlement has The place where the principal produce of been so long known. their industry was carried to be sold or bartered was really a "bay," probably the lower of two, which together embrace the peninsular point and neck upon which the village was first built, and which the venerable Chauncey Westcott, Esq., now the oldest inhabitant, informs me was the usual place where the timber for So short and easy a title naturally rafts was chiefly collected. transferred itself to the whole settlement, and so the village acquired the sobriquet which it seems destined now to retain. collections of timber in various forms, were annually floated by the merchants who purchased them in large rafts to the Montreal Later, and in fact up to about 1860, in the flourishing Tays of lake navigation, before the steamboats were superseded the railroads on either side of Lake Ontario, it was a place for arge shipments of produce from the interior.

Many thousands of bushels of grain and packages of dairy products found their way to distant markets over its wharves. The cutting and gathering of wood for the supply of the Steamboats, which navigated the Lake and River was also a very important industry, the activity of which for a long period gave winter employment to a considerable part of the population, and enabled many to pay for their land.

But perhaps we are dwelling too long upon these local memories of the past, and you will be impatient for the enjoyment of the present in the commencement of our promised excursion. We will choose the afternoon trip as the one more generally patronized from this point, and on fine afternoons, as are most of those in summer on the St. Lawrence, it will be a real luxury to get away from the hotels and breathe freely the pure ozonic air that at this hour is usually fanning the surface of the water to a gentle ripple.

Going on board a few minutes before the hour of starting, we may have a brief opportunity to gaze upon the

PANORAMA OF LIFE AND BEAUTY

which spreads around us. It may be supposed that you have not failed to notice the magnificent hotels which are just at hand, the two larger, the "Thousand Island House" and the "Crossmon," both within a few rods on either side immediately fronting, and the well kept grounds extending to the river, and the "St. Law-

rence," somewhat smaller, but still able to accommodate about 100 guests, just opposite us and a block further back. While waiting for the boat to start let us take a preliminary view of

WHAT IS GOING ON ABOUT US.

The dock itself presents a busy scene. Lusty porters sweating under the enormous loads of baggage going off in the afternoon boats for the railroads at Cape Vincent and Clayton, and parties of ladies and gentlemen hurrying to the same destination. Skiffs are gaily flitting in various directions over the river in front, some filled with parties of pleasure rowing about for their own amusement; some intent on preparations for fishing; some perhaps bringing passengers from the Islands in the vicinity, for departure by the boats, or perhaps to join the Wanderer in her favorite excursion.

THE MORE DISTANT SURROUNDINGS

may well also take a moment of our attention. Look right over the stern of our boat across the bay below Crossmon's. On the rocky point beyondis



BONNIE CASTLE,

the beautiful and unique summer residence of Dr. J. G. Holland, whose name you will at once recognize as the accomplished and

ent has
duce of
really a
ace the
t built,
e oldest
aber for
aturally
lage acn. The
ated by
Montreal
urishing
perseded

airy proes. The amboats, mportant inter eml enabled

place for

ocal metanjoyment excursion. rally patre most of luxury to ozonic air water to a

arting, we

u have not t hand, the Crossmon," onting, and e "St. Lawtalented editor of Scribner's Magazine, and one of the most celebrated of our American literary men—whom not to know something of, especially here at Alexandria Bay, for which he has done so much, and where he is so loved and honored, were a display of ignorance not lightly to be confessed. The Doctor thinks this part of the St. Lawrence, if not the most delightful, yet "the sweetest spot on earth," and no doubt the high excellence of his literary work is largely due to the inspiration of the summer breezes which for three or four months in the year it gives him so richly to enjoy.* In front of Bonnie Castle we have

AN EXTENDED AND MAGNIFICENT VIEW

down the channel of the river, which is studded with islands that seem to float like emeralds on a sea of glass. On a few of them are small cottages, but they are too distant to be readily distinguished, and in fact for the owners of most of them we shall ourselves have to refer to the list published in connection with the map. The Sunken Rock Light House about half a mile distant, beyond which lies an island of some forty acres in its primitive forest condition, called Deer Island, and the Canadian Light House about four miles distant on the head of a large island known here as "Grenadier," you will not fail to see. A little to the left of these, across the channel of the river, about a mile distant, but still in good view, is what is known as

MANHATTAN ISLAND,

on which are the tasteful summer residences of Judge James Spencer, of New York city, and J. L. Hasbrouck. It is the largest and central island of quite a little group which is known as bri on

You were ago

a g

nov

a b Des cov yea The care

on than the N. occur as the diar this having poer

inte of s

Islan pose of it

^{*}Note. Since the first edition of this work was printed. Dr. Holland has passed away. He died suddenly at his residence in New York city in October, 1881. His last utterance is supposed to have been inspired with the thought of a projected visit to his place here to look after some improvements which he had planned, and to which he had often referred for sometime before, for he loved the Islands almost like a child. The expression quoted in the text is literally that given in reply to a question of the writer whether he did not weary of the kt. Lawrence—"It is to me," he said, "the sweetest spot on earth." He then went on to speak of the constant, all-winter longing he felt, almost counting the days to the approach of the time when he could escape the wearlness, or as he expressed it, the "incessant grind" of the city to this delightful home. Dr. Holland was of course known and appreciated simply as a man, a citizen, a Christian and a public benefactor. At his first vieit in the summer of 1877, which he spent as a guest at one of the hote's, he decided to make this his summer home, and purchased the point upon which Bonnie Castle now stands. He at once put his heart into all the needs of the place, and identified himself with its interests in every plan for public improvement, especially in intelligence and morality. The successful establishment of a young peoples' literary association, and the extensive enlargement and adornment of the church, at which he and his family constantly attended, were some of the results not only of his large-hearted liberality, but of his personal attention and effort. He was loved and mourned in Alexandria Bay, as few men have been anywhere upon so short an acqualntance. A handsome memorial tablet bearing his name has been placed by the voluntary contributions of the people of the village in the Reformed Church, whose inscription recites that he was "an earnest and cheerfui Christian, our beloved fellow worshipper, friend and generous heiper of all good things."

"Manhattan group," some of which are connected by rustic bridges, and together are a little paradise. This is the first Island on which any one attempted a summer home.

SETH GREEN,

now widely known as the fish commissioner of the State of New York, built a cottage there, where his family summered, and he went a fishing for two or three seasons, about twenty-five years ago, and it is a very probable supposition that he had acquired, a part at least, of the skill in fish-ology which has since become so celebrated and useful. Glancing still around to the left we get a glimpse of a small house on elevated ground, which is on

DESHLER'S,

a beautiful Island of about fifteen acres, the property of W. G. Deshler, Esq., a banker of Columbus, Ohio, one of the early discoverers of the beauty of the Thousand Islands, who for many years has generally made Alexandria Bay his summer quarters. The little cottage is for the accommodation of the man who takes care of the Island, Mr. Deshler preferring to remain with his family at Crossmon's. Still further to the left, and above Deshler's, is

HART'S ISLAND,

on the highest point of which, the tower and roof of a large and handsome cottage show themselves among the oaks which crown the summit. It was erected by the Hon. E. K. Hart, of Albion, N. Y., about 1873, but has usually for a few summers past been occupied by parties from Ogdensburg. Hart's Island is reputed as the place where the Irish poet, Moore, wrote the celebrated Canadian Boat Song, early in the present century. The tradition has this foundation, that the published works of Moore mentioned it as having been written on the St. Lawrence, as also one other of his poems, and since this establishes the fact that he visited the Islands somewhere, the song is just as likely to have been composed here as anywhere else, which is probably about all there is of it.

Away past the head of Hart's Island and quite across a larger intervening stretch of water on the other side of it, we get a view of several cottages in the forest on

W

ost cele-

w some-

as done splay of his part

weetest

literary

s which

chly to

nds that hem are guished, res have p. The beyond est cone about here as f these, still in

James elargest nown as

y. He died ssed to have provements to loved the reply to a e said, "the felt, almost urse known list visit in his his summut his heart public iming peoples nich he and berality, but wenen have s name has ed Church,

fellow wor-

WESTMINSTER PARK.

iı

S

d

u

 \mathbf{y}

p

tl

q

it

fr

 \mathbf{tl}

w.

of

ar

cl

is

m

ur

an

by

pr

SO

fro we

fai ob

a c an

res

pu shi

which occupies five hundred acres of the lower point of Wells Island. You will also notice the long dock built for the use of the Park on this side, and some distance back from the shore, the spire of Bethune Chapel crowning the high wooded knoll where it shows itself among the forest growth. It is a pretty structure, erected by the Park Association for the use of its residents and visitors, where divine worship is observed in the usage of the Presbyterian Church during the visiting season. As opportunity will be given to call at the Park on our return homeward, a nearer and more satisfactory view of the improvements of this magnificent summer resort, which are more on the other side, may be had by any one desiring to visit them. The next in order of the circuit of the panorama before us, is a fine summer house erected in 1881 for Mrs. LeConte of Philadelphia. It is on

ISLE IMPERIAL,

which was formerly not much more than a little cluster of rocks with a few trees on one of them, but having been enlarged by filling between and around them, is so finely located in front of the hotels and but a few hundred yards distant, as to have become one of the most attractive of residences. Next in order is a new cottage on another small Island formerly called "Maud," not much more than the size of a city lot, but named by Dr. Livingston, of New York city, the present proprietor, "Linlithgow Island." Miss Bullock, of Adams, owns the cottage perched on the cliff almost directly beyond, which is on a high bluff of Wells Island, well named Point Lookout, as it looks out on the most magnificent prospect in every direction. Professor Hopkins, of Hamilton College, owns and occupies a small cottage on a jutting point of the same Island immediately above. On the same Island not far above, are to be seen between the smaller Islands, some of the buildings of a large dairy farm of five hundred acres, at which our cottage summer residents find it convenient to be supplied with milk during their stay. Nearly between the dairy buildings and our position.

FLORENCE ISLAND

has a small tasty cottage owned by H. S. Chandler, Esq., understood to be connected with the "New York Independent."

RYE ISLAND

immediately above, was cleared of its timber some years since, and some cultivation attempted upon it, but the effort to make it productive has long since been abandoned, and having partially grown up with young trees, it is a favorite camping ground for parties of young people who desire to remain in the vicinity of the village and hotels. It is still owned by Messrs. Walton, the original proprietors of all the islands in the vicinity, who have declined for the present to dispose of it, though we believe they have had frequent opportunities to do so at a large price.

FRIENDLY ISLAND,

which will be easily distinguished as we pass on up our course, by its name conspicuously painted on the steep abattis of rock which fronts the channel of the river just above, is owned by some gentlemen in New York city, who purchased it some years since, as was understood for purposes of improvement, which for some reason have not been affected.

In the interval between Rye and Friendly Islands, peeps out of the foliage where it is snugly nestled among embowering trees, an unpretending cottage that you would hardly observe except by close inspection. It is on Welcome Island.

EDGEWOOD PARK

is a beautiful tract of thirty acres, artistically laid out with three miles of finely graded drive-way, commanding the finest views upon the river. "Edgewood" is adjacent to and just above Alexandria Bay, is reached by a two-minutes row and also connected by a very pleasant four-minutes drive from the village. private family resort, and the club numbers among its members some of the most prominent and best families in the country, drawn from different cities and towns, it being understood that while wealth is not a pre-requisite to membership, that social worth and family standing are. We quote from a recent prospectus: object of the club is to provide for its members and their families a desirable summer resert which shall combine all the comforts and conveniences of nome, which shall be in its nature a private resort, and which above all shall be exempt from social pests and public annoyances; one of the cardinal conditions of membership being that the applicant shall be a lady or gentleman in the

f Wells
se of the
the spire
it shows
erected
visitors,
byterian
be given
ad more
summer
any one
t of the
1881 for

of rocks by fillt of the ome one iew cotot much ston, of Island." cliff al-Island, magnifi-**Iamilton** point of not far e of the hich our ed with ngs and

, under-

fullest and best sense of that term." The main features are the groves, foot-paths and drives, a commodious club house with all modern conveniences, which is to be supplemented by family cottages for rooming. Large stables are also provided, and driving will be introduced as an added feature to this attractive resort.

de

 \mathbf{p}

pi th

gr Cl

al

tl

ev

th

ra

in

ot.

the

on

180

ac

we na

ne

Above Welcome and Friendly Islands, and in full view, are the white cottages of

PULLMAN ISLAND, .

which, although by no means pretentious in its architectural erections, yet from its associations is probably an object of quite as general interest as any in the vicinity. It is the property of George M. Pullman, Esq., of Sleeping Car notoriety, whose entertainment of General Grant with a large party of friends in the summer of 1872, has so impressed itself among the notable events of the Islands as not soon to be forgotten.

THE VISIT OF THE PRESIDENT OF THE U.S.,

a notable event at any time, was especially so as it occurred the summer preceeding the presidential election which gave Gen. Grant his second term of office, and was of course a matter of interest throughout the country. The political caldron was boiling with all the activity incident to a near election, and multitudes of patriotic citizens, to say nothing of aspiring politicians, all over the country suddenly discovered how exceedingly pleasant, convenient and conducive to health it might be to visit the St. Lawrence and go-a-fishing, for what? may easily be conjectured. But this visit, whether or not it had anything to do with the next presidency, evidently had a great deal to do in directing public attention to the Islands as a delightful and accessable summer resort, and it probably lost none of its natural effect upon the public mind from the circumstance that a large party of members of the newspaper press, on an excursion from Watertown, where they were in attendance on an editorial convention, had been very handsomely entertained at an outdoor collation on the same Island early the same season.

There had for some years been a plentiful lack of accommodation for any very large number who might desire to spend some time at the Islands. This year the lack, greater than ever, was

formerly the joint property of Henry R.

Heath of New York city, and C. E. Goodwin,

of Oneida, N. Y., who

built here about 1873,

and who with their many

friends have made the

Islands merry with their

annual gatherings. Mr.

Heath having this year


(1884) become sole pro-

de monstrated in a very practical way. As the immediate result, plans for new and larger hotels, long before talked of, found active promoters with the necessary amount of capital. The next season these two immense caravanseries were ready for the reception of guests, and since that time Alexandria Bay has been famous. Changes and improvements have since been continually going on all looking particularly to the accommodation of the increasing

But by this time the boat will be starting—we shall soon see more evidences of the improvements of which we speak. As we pass up the river the first to claim our attention is a very neat cottage, or rather two of them, on a little cliff, which emerge from their hiding behind Friendly Island on the right. They are on

thousands who have here annually sought health and recreation.

NOBBY ISLAND,



NOBBY ISLAND. prietor, has enlarged the buildings and added other improvements which add greatly to the natural beauty of the Island already celebrated.

CHERRY ISLAND

on the left, had a small, rough cottage erected upon it, as early as 1860, which has been variously and irregularly occupied, mainly as a convenient shelter for camping parties. In the year 1881 there were two other and better cottages built, the first, a large house named "Melrose Lodge," by parties from Chicago, socially connected with the Pullman's. In fact the wife of A. B. Pullman, Esq., with her friend Mrs. G. B. Marsh, are joint owners. The

quite as of George rainment ummer of

ts of the

U. S.,

arred the en. Grant f interest ing with tudes of all over ant, con-St., Law- ${f red.}$ But ext presilic attener resort. blic mind the newshey were andsomeearly the

commodaend some ever, was upper and smaller cottage is owned by Rev. George Rockwell, now of New York city, but best known in this region as for more than twenty years the pastor of the Reformed Church, the first organized in Alexandria Bay.

He calls his place Sunny Side.



ab

of est bo fin

riv ing

to

dro per her obs tair and

cot sho

SUNNYSIDE.

Nearly opposite this we pass quite near Pullman Island. Just above Cherry Island you mark the singular Rock known as Oven Island, or as some call it

"DEVIL'S OVEN,"

which rises out of the deep water much in the general form of



an old fashioned outdoor Dutch oven, and to complete the resemblance, has a large opening at the water level under one side, which is said to have been one of the hiding places of the celebrated Bill Johnson, who figured largely hereabout in the border troubles of 1837-38, the scene of whose most famous exploit we will pass by and by.

There is a current belief that the wreck of a schooner of some size with all the spars and sails set has lain submerged on the channel

side of Oven Island for more than fifty years. It was known that about that time since a large steamer passing in the vicinity of Warner's Island one dark night run down a vessel which sank out of sight almost in a moment. Search was made by parties interested to a considerable extent, but they could not even reach the bottom at the supposed place of the collision, nor did they ever find a trace of the vessel. The fact gave rise to a tradition that the river here could not be fathomed. Probably the swift and whirling currents carried out their sounding lines, and made it difficult to ascertain how deep the water really was.

It happened only a few years since that a young man was drowned just in front of the Oven by the upsetting of a sail boat, and persons dragging for the body at the bottom of the river, which is here more than a hundred feet deep, discovered some large obstruction, the character of which could not certainly be ascertained, but which many of them firmly believed to be the ancient wreck.

Within half a mile above the Oven, we pass on the left, five cottages on as many different Islands. The first, quite near the shore we can only name as

ell, now

ore than

organ-

Just

as Oven

CUBA,

owned by W. F. Storey, built about 1876, but which has since been but irregularly occupied, usually, we believe, by parties renting it for the season.

WAU WINET

is the second, said to be so called from the name of an Indian village on Narragansett Island. The cottage was built in 1880, and the Island, though small, is nearer the channel, and has not only been handsomely improved, but occupied every summer by the owner, Mr. C. E. Hill, of Chicago, who with a very trim and lively little steam yacht of the same name constantly running to and fro, plenty of banners by day, and vari-colored lights by night, makes things look lively and enjoyable throughout the visiting season.

WARNER'S ISLAND,

iı

w

m

In

ar få

on

bu

th

ro

CO:

th

pa

tir

the third, is situated nearly in the centre of the channel, so that we pass quite near, and get a good view of the improvements. It is the property of H. H. Warner, Esq., well known in Rochester, N. Y.

Above Warner's a large and conspicuous residence has been built on what was formerly Pratt's, but now called Comfort Island. It is owned by Mr. A. E. Clark of Chicago, and was occupied for the first time in 1883. The view from the tower is said to be extensive and beautiful. On Centennial, formerly a part of the same Island, but now artificially separated, Mr. H. Sisson, formerly a merchant of Alexandria Bay, built a little cottage in 1876.

Still above and on a point of the main land at the left, a large and handsome cottage called Bella Vista Lodge, will attract attention. It is the property of Mr. F. J. Bostwick, of Newport, R. I., and was also first occupied in 1883.

All along our right, from Pullman's Island up, we have been passing near the shore of Wells Island, which though rock bound, and in some places somewhat precipitous to some fifty or sixty feet in height, is covered generally with quite a considerable native forest growth. The whole frontage is understood to have been sold not long since by Mr. Sisson to parties who contemplate improvement, but whose work has been carried no further than a lit-

ince been s renting

ndian vil-1880, and not only er by the and lively o and fro, nt, makes season.

el, so that nents. It cochester,

has been ort Island. upied for to be exact of the sson, forge in 1876.

ft, a large attract atewport, R.

have been ck bound, or sixty able native have been aplate imthan a little cleaning up of underbrush, and encouraging the proper growths. The range is terminated by a miniature "Anthony's Nose" of bare rock marked "Louisiana Point," purchased a few years since by the Hon. Judge Labatte, of New Orleans, while on a visit here, with the purpose of a summer home, which was built in 1881. In a little bay immediately above are a few acres of smoother land, most of which is very prettily shaded, which has been laid out and mapped in small lots and designated

"EMERALD PARK,"

and which are understood to be held for sale by Mr. Sisson, at low rates, for the convenience of those who do not desire, or whose means do not permit the occupation of an entire Island.

Immediately above, and apparently adjoining, was originally a low island of a few acres, intersected with marsh, but having been improved by digging out the marsh, has been separated into a cluster of small Islets and called

SEVEN ISLES.

These are all covered with a young growth which bids fair to become the loveliest of groves, shading all the narrow channels. A small cottage, half hid among them, is owned, as in fact is the whole cluster, by Hon. B. Winslow, of Watertown, formerly a member of the State Senate from this district.

In Densmore Bay, above, and some distance to the right, Mc-Intyre, the photograph man, who takes pictures of all the Islands and parties who desire them, has a little home cottage and picture factory, which he properly enough denominates

"PHOTO."

There are also farm houses and farms now on both sides, those on the right hand being on Wells Island, the left the main shore, but it is hardly necessary to do more than to call your attention to the patience and economy necessary to dig a living among these rocks. Evidently these shores are not calculated to compete in corn and wheat cultivation with the prairies of the west. Nevertheless these farmers do contrive to live very comfortably, principally off the products of the dairy, as what land there is, not entirely unfertile, is best adapted for grazing.

A small cottage on a point of the main land called Allegheny Point, is owned by Mr. J. S. Laney, of Foxburg, Pa.

t

b

h

is

R

tl

aı

SI

be

on

sta

an

сy

wi

ch W

are

va W

des

eı

all

his

tiv

Another just above on an Island is the property and summer residence of J. M. Curtis, of Cleveland, Ohio, who has also purchased some twenty acres of the first point above Alexandria Bay, and made some improvements there, looking to a park of some sort, but which is not yet occupied.

POINT VIVIAN.

About a mile above Warner's Island on the main, is a little cluster of twelve or fifteen cottages which will attract attention. They have been built mostly by residents of the interior of Jefferson county, for the convenience of spending a few weeks of the warm season on the river. They purchased this wooded point, and have built each to please himself, and so form a little neighborhood where each has an independent home, but yet in the society of his friends.

Nearly opposite, "Isle Royal" is the summer residence of Mr. Royal Dean, of New York.

For the next two or three miles, although the channel is contracted, in some places to less than half a mile in breadth, and in fact has the local name of "The Narrows," yet its deep and rapid flow indicates most forcibly the immensity of this magnificent river, especially as we remember that this is in fact only about half or less than half the mighty tide which it is constantly sending to the sea. All along the Narrows there are irregular branching bays on both sides, some of which are hidden behind peninsular points which would only need short channels through their isthmus connection with the main to change them to Islands. The most beautiful of these, about a mile above Point Vivian, was long known as "Page Point," and later as "Grinnell Park," from the names of former owners. It is now called

CENTRAL PARK.

This embraces some fifty acres, still largely covered with the original forest. This was several years since opened and cleared of its undergrowth, and being perhaps the finest grove in this part of the river, became a favorite resort both for picnic dinners of fishermen and for pleasure parties from the surrounding country. It is now owned and controlled by the "Central Park Association,"

summer also puriria Bay, of some

llegheny

s a little attention. of Jefferas of the point, and neighbore society

ce of Mr.

d is con, and in
nd rapid
agnificent
tly about
tly sendrebrancheninsular
igh their
ids. The
was long
from the

the origred of its s part of s of fishntry. It ociation," under whose direction it is being still further improved and opened to the public. A hotel and a number of pleasant cottages are now erected and others are in process of construction. Situated as it is on so narrow a part of the main American channel, and surrounded with sheltered bays and high rocky points, it bids fair to become one of the pleasant resorts of the river.

A very pleasant cottage on a small Island near this Park is called Bay View, and is said to be owned by parties residing at Westmoreland, N. Y.

Less than a mile above this a very cozy summer house on a half-acre Island on the left, called

CALUMET,

is the property of Rev. Renry R. Waite, formerly U. S. consul in Rome, now engaged as superintendent of educational statistics in the Census Bureau at Washington, and who generally makes an annual visit of a few weeks with family and friends.


On the main shore in the immediate neighborhood one or two small cottages have been recently built, whose ownership we have been unable to ascertain.

COLLINS LANDING,

only a few hundred yards above, was formerly one of the wooding stations for the old American line of steamers on Lake Ontario, and also the site of a steam saw mill, whose only relic, a rusty cylinder boiler, lies on the shore ornamented with one of Mr. Warner's "Safe" signs.

Shortly above Collins Landing the narrow channel begins to widen, and a number of farm houses, with a factory for Limburger cheese on the Wells Island side, somewhat vary the landscape. While the shore of Wells continues rocky, the farms on the main are now more extended and the land generally susceptible of cultivation. About half a mile above the cheese factory on Wells Island, is the Peel Dock, so called from the destruction the steamer Sir Robert Peel. emembered incident of the border troubles of 1837-38, to which allusion has already been made. Not to enter at length into the history of these troubles, it may be sufficient to say that an abortive attempt to revolutionize the Canadas, generally known as the

Patriot war, found many sympathizers and awakened great interest all along the border. The burning of the American steamer Caroline near Niagara by a band of men from Canada, while it aroused a general indignation throughout the States, especially intensified the excitement here, and produced a feeling difficult to



PEEL DOCK.

at

ye

the no

> ha me by

rei

repress. Men were enlisted, and organizations effected, under the name of "Hunter Lodges," who threatened and in fact attemped an invasion of Canada in the interest of those who desired revolution. The particulars of the burning of the Peel are thus related by Mr. Hough in his history of Jefferson County:

On the night between the 29th and 30th of May, 1838, the British steamer Sir Robert Peel was plundered and burned at Wells Island, upder the following circumstances * * * * She was on her way from Prescott to Toronto, with nimeteen passengers, and had left Brockville in the evening, which was dark and rainy, and arrived at McD andle's wharf, on the south side of Wells Island, in the town of Clayton, at midnight, for the purpose of taking on wood.

Threats of violence had been intimated, and before the steamer had left Brockville, it was hinted to one on board that there was danger of an attack, but this threat was not regarded. The passengers were asleep in the cabin and the crew had been engaged about two hours in taking on wood, when a company of twenty-two men, disguised and painted like savages, and armed with muskets and bayonets, rushed on board yelling and shouting, "remember the Caroline!" drove the passengers and crew to the shore, allowing but a hasty opportunity for removing a small part of the baggage, and towards morning, having cast the boat into the stream, to about thirty rods distance, set it on fire. The scene of confusion and alarm which this midnight attack occasioned among the passengers can be better imagined than described.

Some of them fied to the shore in their night clothes, and a considerable portion of the baggage was lost. After the boat was fired in several places, a party including Thomas Scott, a passenger (a surgeon who had staid to dress a wound.) got into two long boats and started for Abel's Island, four miles from Wells Island, where they arrived about sunrise. He stated that there were about twenty-two persons

eat intern steamer , while it especially ifficult to

under the

bert Peel was he was on her vening, which

in the town of

attemped

d revolu-

was hinted to he passengers wood, when a ets and bayors and crew to e, and towards . The scene of he be better im-

e baggage was for (a surgeon fur miles from y-two persons besides himself and the wounded man, in the two boats The brigands were known to each other by fictitious names, as Tecumseh. Sir William Wallace, Judge Lynde, Capt. Crockett, Nelson, Captain Crocker, Bolivar and Admiral Beubo. Several thousand dollars in one package, and also smaller sums, were take i from the boat and various articles of clothing. The only house in the vicinity of the wharf was the woodman's shanty, where the passengers found refuge until five o'clock in the morning, when the Oneida, Captain Smith, came down on her regular trip, and finding the distressed situation of the anfortunate persons returned with them to Kingston. It is said to have been the intention of those who took the Peel, to have captured with her aid the steamer Great Britain the next day, and to have cruised with these steamers on the lake, and transport troops and supplies for the patriot service.

The leader of this outrage was William, or as he was commonly called, "Bill Johnson," well known on the border for his bitter hatred of the English and Canadian governments, and ready for any measure that might aid the so-called "patriot" cause. So far from denying, it appears that he rather gloried in the exploit. course it at once not only awakened the indignation of Canada, but aroused our own government to the necessity of guarding the frontier and preventing a breach with the Canadian authorities. Gov. Marcey, then in the executive chair of New York, himself visited Jefferson county and took measures to repress any further hostile demonstration. A large reward was offered by our own, and a larger by the Canadian executive, for the arrest of the outlaws, and the officials of both countries united in the effort for their capture, especially Johnson. It has, however, been hinted that the American detail professedly engaged in this service, did not lose a great deal of necessary sleep by their watchfulness. Johnson was aided, in his hidings among the Islands, by his daughter, it is said in a boy's disguise. As she was then a very attractive young woman, a spice of romance for a long time attached to her adventures, and her fame as "Queen of the Isles" extended through the whole region. The writer met her many years since at Clayton, where she was married and the mother of a family, who, so far as discovered, bore no especial marks of royal birth. She is, we believe, now dead, but some of Johnson's sons are now living in Clayton.

Late in the fall he was arrested by the American authorities, but escaped, and was re-arrested two or three times, until finally the border having become quiet, he returned to Clayton and was no more molested. Indeed so far from the American government having any continued desire for his punishment, he seemed to meet with favor, and as probably a good democrat, was appointed by the administration of President Pierce, keeper of the light at Rock Island, which shines on the very spot where the Peel was burned. The explanation is believed to be that he had before rendered effectual, though perhaps not very reputable service, to the U. S. in the war of 1812, when, employed as a spy, he had suc-

ceeded in plundering the British mails of important dispatches which he brought to the American officers at Sackets Harbor. This explanation has at least the color of plausibility, as it is said he was appointed by the recommendation of Gen. Scott, who as an officer of the American army, was during the war engaged in the military operations then in progress upon the frontier, and probably knew all about Johnson's services.

But to return to the description of our trip. Not far above the Peel dock we come to some recent improvements upon a cluster of small islands, and upon the shore of Wells, that have incidentally grown out of the location of the Thousand Island Park, which we are now rapidly approaching. We cannot particularize them all. On the small islands at the left are several summer residences of various sizes and pretensions. The nearest, "Frederick Island," is owned by a gentleman of that name, a merchant of Carthage, N. Y. The second, "Occident and Orient," by a New York gentleman named Washburn. The third is an expensive house built by E. N. Robinson, a broker, who was somewhat noted for large operations in Wall street, where it is said he both made and lost sums of money reaching into the millions, very rapidly. There are some two or three more distant cottages on Islands whose names and owners are in the list and map we use. Over back of these Islands is a little hamlet known as

FISHER'S LANDING,

where a comfortable house, called the "Central Hotel," entertains in a quiet way a good many summer guests. On the Wells Island side we pass some clusters of cottages and one hotel, the "Wellesley House," before reaching the Park proper, for the names of whose owners we again refer to the lists on the map, at "Jolly Oaks" and "Waving Branches." As we turn to the right to make our landing at the Thousand Island Park, we pass the Rock Island Light House, which guards the navigator against several surrounding dangerous rocks, and indicates the proper entry from the open water above into the narrower channels we have been ascending. Some two or three miles distant across the intervening stretch of open water above, and nearly in the center of a large level island, a large building somewhat resembling the Thousand Island House at Alexandria Bay, looms conspicuously into view. It is the Round Island Hotel.

ROUND ISLAND,

some 150 acres in extent, is laid out as a park around it. It was purchased about six years since and is conducted nominally in the interest of the Baptist denomination. It is about two miles this side of the village of Clayton, which it hides from our view, and being easy of access from the railroad at that point, is quite a favorite resort for the denomination named and many others. morning trips of the Wanderer now frequently extend to Round Island. The approach shows its shores to be rocky, apparently of sandstone formation, and some fifteen or twenty feet in height from the water. They are generally bordered by small trees which have survived from the original forest. The central part of the Island is level or but slightly undulating, and had been for many years under cultivation as a farm, but is now laid out as a great lawn, around which is an extended drive, the Hotel being near the The outer and wooded border is laid out in lots for cottages, of which there are over fifty, and more in course of erec-Some of those fronting the river channel are in excellent taste as gems of cottage architecture.

THOUSAND ISLAND PARK.

Here the boat makes a stop for several minutes, and we have time to land and walk a little about the Park if desired. But to get a satisfactory view of the Park it would have been better to have come up on the morning trip and wait over, as many do, resuming the excursion in the afternoon.

We need say but few words of this Park, which has become one of the summer institutions of the country, and has already been visited by thousands, both from Canada and the U. S. It had its begining in the winter of 1874-75, although by the invitation of its projector, Rev. J. F. Dayan, parties of ministers and others, chiefly members from the Methodist Espiscopal Church, had the autumn before visited various localities of the Islands within a radius of several miles for the purpose of selecting a site. The upper end of Wells Island, on the American side, was finally chosen, and arrangements informally commenced for its purchase. During the winter the projectors effected an organization, at first under the name of the "Thousand Island Camp Meeting Association," of which Dr. E. O. Haven, then Chancelor of Syracuse University, and afterward one of the Bishops of the Methodist

ispatches or. This is said he ho as an ed in the and proba-

above the cluster of bidentally which we them all. dences of Island," Carthage, ork genve house noted for oth made rapidly. Ids whose back of

," enterhe Wells notel, the t, for the e map, at the right pass the ainst sevper entry we have the interenter of a oling the picuously

Episcopal Church (but since deceased,) was president, and Rev. J. F. Dayan, secretary and general manager. With considerable negotiation and some hesitation in regard to the quantity of land needed for the success of the enterprise, they finally purchased all the land in the neighborhood then open to sale (about 950 acres), and employed an engineer to lay it out suitably for the purposes they intended it to serve. Reserving a strip all around the shore, and other grounds for the public uses, a considerable space was marked off in avenues and lots, which were offered for sale the following spring. By this time a dock for steamers, and various buildings for boarding hall, offices, stores and some lodging rooms to be owned and controlled by the association, were in good progress. By active effort, and extensive advertising, the project sprang into success at once. Lots were immediately and largely taken. Provision was made by the trustees for a series of meetings at which the ablest speakers on religious and philanthropic subjects were to be heard. Soon not only the lots on the Park itself, but all the desirable shore property near, with the small islands in the near vicinity, advanced largely in price and found eager buy-Thousands became visitors, hundreds purchasers, and very many builders, so that there soon arose a considerable summer village, perhaps averaging a thousand or fifteen hundred inhabitants for two months in the year, and often increased to more than double that number on the days of special interest in the meetings There are now probably more than three hundred buildings on the grounds, most of which are private cottages. tion of course, has occurred in the management, and some grumbling at the strictness of regulations made, or believed to be necessary for the preservation of good order upon the grounds, but on the whole the institution has had large success. It is, however, understood that there has been a change in the management, and that still greater effort is to be made for continuance of growth. A comfortable and commodious hotel, whose want was long felt and often expressed by those who were dissatisfied with the rather primitive accommodations at first provided, and who were willing to pay for better, was erected in 1883, and other improvements looking to permanency and comfort are in progress. The whole Park was practically but a sort of mammoth out-door hotel, where most of the guests took meals at the boarding hall, but very generally looked for their own lodgings in cottages and tents. Still, rooms were to a limited extent provided in the upper lofts of some of the

buildings, and at the same time, many families lived and had all arrangements for providing the table in their own cottage and tent homes.

and Rev.

nsiderable by of land ourchased

bout 950

r the pur-

ound the

able space

d for sale

ners, and

e lodging e in good

he project

largely

meetings

opic sub-

ark itself.

islands in

ager buy-

and very

summer

d inhabi-

nore than

meetings

buildings

ome fric-

e grumb-

oe necess, but on

however.

ent, and

growth. long felt

he rather

e willing

ovements

hole Park

ere most

generally

ll, rooms

me of the

Our stay at the Park is limited to a few minutes, and after receiving probably a large addition to the number of her passengers, the Wanderer moves on her way. Any further information in relation to the Park, is, if desired, easily accessible in some of the publications issued in its interest, notably in a little book, entitled "The Thousand Island Park, its Origin and Progress," which may probably be found at the Book Stands, and perhaps also on the boat.

From the Park Dock we move around the upper end of the Island, and you will not fail to notice the beautiful situation and ornamentation of some of the cottages nearest the river bank, along whose rocky but yet beautiful and level plateau shore we pass quite near enough to get a good view.

The Hub House, which was a very fair-sized hotel only a few rods distant from the Park, and which occupied rather more than the original whole of the Rocky Hub on which it was built, was destroyed by fire in the winter of 1883–84, and has not been rebuilt.

A few rods back and above we see Grenell's. It is on a small Island, originally a spur, but now separated from the larger one above, which is also owned and to some extent farmed by Mr. Grenell, who has resided here for many years, giving entertainment to a few guests perhaps in the rather primitive style of a country tavern. Several cottages perched on high points of the larger Island may be found on the list in connection with our map.

Very soon the boat swings around to the left to pass up the channel between what is marked on our map after the old charts as "Stuart," but which has been known as "Jeffers" and now commonly as Grenell's Island, from the name of the owner.

This constant change of names of Islands is to be regretted as leading to great confusion. But it goes rapidly on, especially with the smaller Islands, which, with every change of ownership, are apt to be baptised with new names to suit the tastes of the new owners. But this is not all, nor the worst. Many of the larger Islands are given names on the charts published by authority of the English and American governments, entirely different from those in common use. This has an illustration in the Islands just about us. That on the left is named on the English charts

"Stuart," which was copied on the map in common use and also on the American charts. The early deeds named it "Jeffers" by which it seems to have been once generally known. So of the Island on our right. It is on the charts, both English and American as "Murray," but hereabouts is universally called "Hemlock Island." It is doubtful now if any one living in the vicinity should hear of either "Stuart" or "Murray" Island he would know what was meant.

Quite a lively controversy arose a few years since as to the proper name of "Wells Island." It is marked on the charts "Wellesley" and on the map by both names. When the Methodist people inaugurated the Park, "Wellesley" had never been heard of in the vicinity. The publisher of the map, which was first issued the same season which opened the Park, and which was based on a copy of the old English charts, in this, as in several instances, inserted both names. With the names only as given in the chart, the map would have been of very little value, for no one here knew anything about them. But when the Park began to be talked of, some astute Methodist brother discovered that Wesley was a contraction of Wellesley, and of course for a Methodist Park that would be the right name for the Island, and great efforts were made to bring the longer name into use, much to the disgust of the older inhabitants. They had received title to their lands as being and situate on "Wells Island," and had no notion of giving up the title either to farm or Island especially for a jawbreaking name like that proposed. A good deal of discussion arose in the newspapers and otherwise as to the proper designation, but in the vicinity and among the residents at least, the new name is no go. But, say the Park people, "it is the old name, the charts all have it, and no chart has the name Wells Island." The facts seem to be these:

So long ago as the close of the last century, before the Islands were finally divided between Canada and the state of New York, one William Wells, a resident of Brockville, though it appears a native of New Hampshire, was engaged in lumbering upon this Island, which he continued for many years, and as is generally the case in new countries, it took the name of its first occupant, and came to be known, as it always since has been in the neighborhood, as "Wells Island," and all the deeds of land upon it are located by this name. The original patent of the Islands to Elisha Camp in 1823, did not mention any of the Islands by name, but

 \mathbf{f}

ic

and also fers' by o of the l Ameri-Hemlock y should ow what

s to the e charts Methoer been ich was l which n several given in r no one egan to red that Method great to the their notion r a jawcussion lesignahe new me, the The

Islands
York,
pears a
on this
ally the
at, and
ighborit are
Elisha

ie, but

simply conveyed all the Islands belonging to the state of New York, lying between certain designated points on the River. Upon a very old map in the possession of Messrs. Cornwall & Walton, of Alexandria Bay, which they received with an early purchase of lands upon Wells Island, and all the other small Islands lying between certain defined points, and which is said to have been made for the commissioners of the U. S. who run and established the boundary line, this is designated "Wells Island." The date of the map is lost or omitted, but it is believed to be about 1820.*

The history and authority of the name "Wellesley" is believed to be simply this: About 1817 or 1818 an English officer, Captain W. F. W. Owen, R. N., surveyed the River, presumably by the authority of the British government, and a chart was made by him on which were inserted names upon many points which, with a few exceptions, had not been before known or heard of. evident from the fact that many of them were memorials of the European wars, in which the English had recently been engaged. Some were adopted from places where important events had transpired, others from officers who had become distinguished. Now Captain Owen had of course some show of right in giving such names as he pleased, so far as the English side of the boundary was concerned, but it may be questioned how far it was suitable or in the best taste to apply them upon American territory, without regard to the commonly used designation of the inhabitants. But he did so very extensively, of which this is an example. Wellesley being the family name of the Duke of Wellington, the hero of Waterloo, which by the way is commemorated in the immediate vicinity, the beautiful and significant name of the "Lake of the Island," as applied to the land-bound and secluded sheet which lies, as it were, in the bosom of this very Island, and is about five-sixths surrounded by its shores, is on the chart changed to "Lake Waterloo." It is to be regretted that the U. S. officers charged with the American lake survey, of which the charts of this part have been recently published, have in so many instances followed this unauthorized Englished nomenclature to the exclusion of names locally much better known. "Wells" is and was for years known and used in the whole region, while "Wellesley"

^{*}Note. This map is entitled, "A map of all the Islands of the St. Lawrence within the State of New York" and is in two large sheets, evidently made with great care, and each sheet signed, "Wm. A. Bird." It is much dilapidated by age and use, having been used through several extended law suits. It evidently covered originally all the Islands patented to Camp in this part of the River, which were those between Morristown and the most westerly point of Grindstone Island.

was never heard of in the vicinity till about the time the Thousand Island Park was inaugurated, when it was brought into notice by a copy of one of the sheets of the English charts, which was borrowed and used by the gentlemen interested while engaged in canvassing for the beginnings of their enterprise, and is the same that afterward became the foundation for the very little map which has been so much used by visitors. But we are for a while about to lose sight of Wells Island, and it is a fit time to dismiss this wearisome discussion about the name into which we have been led by a desire to get the facts fully before the public, which we believe has not before been done.

As we pass up the channel between Grenell's, or Jeffers, or Stuart Island, whichever you choose to call it, and Hemlock or Murray (you see names are as plenty as the Islands,) away to the right is the

CLIFF HOUSE,

another small Summer Hotel, built on a high bluff at the foot of the Island last mentioned. It was kept by Mr. E. Garrettson, formerly of the Globe Hotel in Syracuse, and generally patronized in summer by guests from the Central City. It has not been open for two years past. Our route lies up near enough to the Island to catch a good view of some cottages along its shore, for the names of whose owners we must again refer you to the list before mentioned. Through much of this passage the village of Clayton is in full view, being about three miles distant, but we soon lose sight of it as we turn short to the right, enter a narrow gap between Hemlock and Robbins Island, and emerge into Eel Bay, an expanse of water some three miles in diameter, with only a few low Islands, which do not interrupt the view quite to the wooded shores of another part of Wells Island again. Our way lies pretty close along the eastern shore of

GRINDSTONE,

one of the largest of the Thousand Islands, being about four or five miles long by two and a half wide, having on it some 200 inhabitants, who reside on farms in a fair state of cultivation, and are enabled to furnish a considerable amount of supplies for the consumption of visitors. Passing around its northerly point, which is an immense naked hill, bordered by a forest growth of several acres on the side toward Canada, we speedily enter

Thousand notice by was bored in cansame that which has about to his wearien led by the believe

Jeffers, or mlock or ay to the

e foot of arrettson, atronized been open he Island b, for the dist before Clayton soon lose between Bay, an ly a few e wooded es pretty

four or e 200 inion, and s for the y point, rowth of

CANADIAN WATERS,

which open to our view a great stretch studded with Islands and divided into channels in a manner to bewilder any attempt to enumerate or arrange them. Hardly any of them seem to be more than a few acres in extent. Though generally rocky, they are nearly all more or less wooded, even rocks with scarce standing room for a man often supporting a tree or bush to which he might cling in case of shipwreck. Some, however, bear evidence of the destructive ravages of fire, which has often sadly marred their original beauty. It evidently now

REQUIRES SKILL TO GUIDE THE COURSE OF OUR CRAFT.

Many channels open in every direction, but only the skillful pilot knows in which of them it is safe to venture. Hidden rocks Some indeed reveal their position near the surface, abound. when on a very light day, their light brown clouds the deep green of the deeper water, but others lie further down, and all the more dangerous, because, although unseen, they are still within reach of our keel. But our pilot never hesitates. He only keeps a keen eye on the land-marks, knowing that in the right channels there is generally more than a hundred feet of water between us and the bottom. Passing through some five or six miles of such navigation, sometimes almost shut up in the narrow passages, and again crossing wide stretches that are on every side broken and bounded by Islands, turning now to the right, and anon to the left as quickly, we wind tortuously among the changing channels sometimes within a few feet of the rocky shore, until finally after a seeming exceedingly narrow escape from wreck upon a jutting point, we cross a not very wide passage opening eastward to an extensive bay, and make our landing at the Canadian town of Gananoque, of whose steeples we have for some time caught occasional glimpses between the Islands.

GANA NOQUE

is the nearest Canadian town of any size to the great body of the Thousand Islands. It is nearly opposite and about five miles in a direct line from Clayton, and ten or twelve from Alexandria Bay, though it requires a ferriage of nearly double that distance from either, on account of the winding passage made necessary by intervening Islands. It is situated at the mouth of a river bearing the same name, which was the original natural discharge for a considerable number of small lakes lying some miles to the northward. The

Rideau Canal, which joins the St. Lawrence at Kingston with the Ottawa, diverts the water from some of them for the use of its higher levels, so that the stream is probably not so large as it would be if it received all that naturally belonged to it. It is, however, still sufficient for moving a considerable amount of machinery, which is employed for flouring and saw mills and also for various purposes of manufacture, chiefly of nails, agricultural implements, furniture and various hardware supplies. The dam which gives the fall is situated in the village, above which the stream is navigable for skiffs, with only one other portage, fifteen or twenty miles to some of the lakes which are its sources of supply. As these abound with fish and game they are often visited by sportsmen from the American side, who report the lakes to be of great beauty, and the sport, both in hunting and fishing excellent.

Gananoque has a population of about three thousand inhabitants, with five churches of different denominations. There are several hotels where sportsmen on the river occasionally stop, as the fishing in front is said to be the best in the St. Lawrence, but there has been no sustained effort to direct attention to it, as a place of summer resort, and the sportsmen who frequent its waters are mostly in parties from Clayton, Alexandria Bay and other places on the American side. The Grand Trunk Railroad passes and has a station about two and one-half miles North of the town, but the principal business access has hitherto been by the Steamboats navigating Lake Ontario, which call here on the passage up or down the river.

LEAVING GANANOQUE,

our course is at first over a considerable stretch of open water, across which the Gananoque channel, so called, is marked by a light house and beacon, known as "Jack Straw." These serve both to mark hidden shoals and as a guide for the egress of the navigator across, and out of the apparently land-locked sheet of water which stretches away on both sides. After passing between the light and beacon, our boat leaves the usual channel, which we can see marked by another light off to the right, and plunges into the depth of

HALSTEAD'S BAY,

where seemingly there is no way, and which is to all appearances completely shut in. When, after passing dangerously near some small rocky islets, we seem within a few rods of landing upon a

bel


a n tior n with the use of its as it would, however, machinery, for various aplements, h gives the anavigable miles to ese abound from the ty, and the

There are ly stop, as rence, but to it, as a its waters and other and passes the town, he Steamassage up

cer, across ght house to mark or across, h stretchd beacon, urked by

earances ear some g upon a

low rocky point directly in front, a sudden turn to the right opens a straight but narrow estuary along which we obtain a clear view a mile or more directly ahead. What had before appeared in a solid mass as a continuous point of the main land, melts into an Island cluster, among which, as we progress, we catch glimpses of varied and intricate channels in every direction. From the contracted channel along which we now sail, other passages open and mingle in a labyrinth seemingly almost interminable. Once almost grazing a round rock that rises on our left much in the shape of a haycock, and not much larger, we almost instinctively listen for the shock of the boat striking as she passes. But our course is straight on, though in a channel often exceedingly narrow, but almost as direct as a surveyor's line, till finally emerging from a strait between two high rocks, where one could easily toss a pebble to either shore, we enter the more open and usual channel where a sharp turn to the left shows us a light house about two miles ahead, a wide stretch of water dotted with Islands all about, but no visible opening through the forest-covered, rock-bound land, which to all appearance completely blocks the way. Wells Island lies to the right, the Canadian main to the left, on both of which a few scat-



INLET TO THE LAKE OF THE ISLAND.

tered farm houses and fenced fields betoken partial cultivation. Just before reaching the light house a little cluster of Islands appear on the right, and just past these the shore of Wells Island rapidly recedes, and appears to meet the land from

below at an exceeding rocky and precipitous part near the end of a narrow bay. No definite opening is here visible, in that direction, but a reference to the map shows a narrow passage, which is

really not more than a man's long leap across. It is the "Inlet to the Lake of the Island," down which the water rushes with a current sufficient to turn a mill, which might there be built with one end each in Canada and the State of New York, and not be a very large mill either. The magnificent cluster in front and on both sides is considered one of the finest, if not the very finest in the St. Lawrence. The Islands are generally well wooded, and you will think them gems of the first water. The entire Canada water at this point is not much more than a mile in breadth and gradually contracts for about one and a half miles, and in that space are about eighty Islands, some of which are of considerable size and in partial cultivation. They seem as if placed here for the express purpose of damming the stream and disputing the passage of the water, which, however, finds its way in many narrow and intricate passages, generally with a rapid current, to the open water below. From the broad channel in which we have been sailing, we enter a narrow pass of troubled waters, between the beetling bluffs of "Ash Island" and Lyndoe light house, situate on a small Island of not more than one acre. Our way is for a short space between these almost perpendicular rocks crowned with forest growth on one side, and Islands of the greenest and freshest foliage on the other. white cottage, the residence of the light keeper, shows itself like an apparition and vanishes like magic. We catch glimpses of little spots of beauty which change and are renewed like the pictures of a kaleidoscope. Λ mile of such sailing from the light house and the boat swings again to the right and enters a narrow strait, whence for a moment she emerges at the end of a broad sheet, bounded by Islands which are covered by a forest growth of the greenest verdure, but only immediately with another sharp turn in the contrary direction to enter with the seething current into another and narrower strait, where you are almost startled with the appearance of a little Island right under the bow, past which the water is rushing as from a broken mill dam. This is the vicinity of the

FIDDLER'S ELBOW,

S

o

b

tl

M

probably so called from the sudden and rapid turns necessary to its navigation, although there is a tradition that on some fine summer afternoons, the sweet sounds of a violin have been heard, and some keen eyed sight-seers have even pretended to discern the appearance of an old-man with something that looked like a fiddle, accompanied by a small boy, on a cliff at the head of an Island upon which

he "Inlet to with a curt with one of be a very and on both est in the St. and you will water at this dually conserved and in partypress purthe water,

te passages,
From the
a narrow
sh Island'
more than
lmost pere, and Isl-

A little self like an es of little pictures of house and tit, whence ounded by nest verdecontrary and narearance of is rushing

sary to its e summer and some e appeare, accomon which it is known that a light house formerly stood. But whether it be the ghost of some departed keeper of the light house, or musical genius who may formerly have presided at the rural merry-makings of the neighborhood, or a creature of veritable flesh and blood, no one, not even Capt. Visger, seems able to give any account. The locality, however, is probably more celebrated for its marvelous loveliness than any other portion of the St. Lawrence. Its numerous and intricate channels and hidden recesses are only known to the most experienced boatmen and fishermen. Capt. Visger, we perceive, has given this particular part of his trip the name of the

LOST CHANNEL.

What particular private information the Captain may possess of its former navigation is more than we are able to divine. The only record of its use, which, after long research, we have discovered is in the account of the celebrated voyage of Capt. Jasper Western, who must have passed through it in the noted expedition of the "Send," from Oswego, for the relief of the log fort that was hidden among the Islands af far back as the time of the Pathfinder in the old French war, for the particulars of which, with the account of its discovery and capture by a party of Indians under the renowned French Captain, Mons. Sanglier, we refer to the most interesting and romantic histories of the Life of Leather-Stocking, the Border Scout, written by Mr. Fennimore Cooper. It will be remembered by those familiar with those most veracious chronicles, that after the re-capture, which was successfully effected by the skill of the Pathfinder, aided by the prompt re-appearance of Capt. Western in the "Seud," the fort was abandoned and the military defenses destroyed, as no longer of value. It is of course to be inferred that at the same time all knowledge of the proper approaches were purposely lost, and we surmise it has never since been discovered till Capt. Visger in his zeal for exploration of all the hidden recesses of the Islands, for the delectation of his passengers, searched it out in his steam yacht, the "Wanderer." It is almost certain that the block-house fort must have been somewhere in this vicinity, from the very sufficient reason that no other is so admirably adapted to the purpose for which it was built, and no other has ever been discovered, and here it is certain that neither the French Captain nor even his Indian allies would ever have found it but for the rascally treachery of Lieutenaut Muir, an English officer who accompanied the expedition with the

real design of betraying it to the French, but covered his nefarious purpose with the pretense of making love to Mabel Dunham, the pretty daughter of the Sergeant in command of the party. It is to be regretted that no amount of research has yet discovered the ruins of the log fort, or exactly identified the spot where these notable events transpired, and it is hereby suggested that a promising field is here open for the labors of amateur antiquarians, where more minute researches might be as amply rewarded as were those of Jonathan Oldenbuck in his famous exploration of the Kaim of Kinprunes.*

As we emerge from the cluster of the "Fiddler's Elbow," we come into view of Grenadier Island Light House, the same seen at Alexandria Bay before starting. A few houses and fences are to be seen upon the shore of "La Rue," the large Canadian Island at the right, but the main, which is now visible on the left, is high and in many places precipitous. Only a single house with a dock on which is piled wood, ready corded, for sale to passing steamers, relieves the almost unbroken wilderness shore. Just below this, which is Darling's wharf, the Captain, if the day is sufficiently quiet, will let you hear a

VERY DISTINCT AND DISTANT ECHO,

produced evidently by the return of the sound of his whistle from the perpendicular rock just opposite.

Along down this usual Canadian channel, past both La Rue and Club Islands, some signs are manifest of the cultivation of the land in small patches between the rocks on both sides of us. Swinging short around the foot of Club Island, in front of a little Canadian hamlet, very appropriately named Rockport, we soon leave Canadian waters, and catch a view of several cottages and the Hotel on

01

tr

se

ha

Is

fac

Ce

bo

pic

giv and

the

WESTMINSTER PARK,

at whose dock we make our last landing before returning to Alexandria Bay. The name is at once suggestive of something Presbyterian, but we can assure the reader that there is nothing unpleasantly "blue" about this Park. The Association was formed principally by gentlemen in sympathy with the Presbyterian church,

^{*}Note. We are most happy to announce to the sight-seeing public, that Captain Visger has promised that no pains shall be spared in searching out the precise locality of the ruins above referred to, and when found, it shall certainly be brought within the route of his Steamer, and not only distinctly marked on every map, but particularly pointed out to every passenger who takes the least interest in dentifying it.

nefarious nham, the v. It is to overed the here, these ed that a iquarians, warded as oration of

oow," we ne seen at ces are to an Island ft, is high th a dock steamers, clow this, afficiently

stle from

La Rue on of the s of us. f a little we soon ages and

to Alex-Presbyunpleased princhurch,

er has promreferred to, ily distinctly it interest in

but its gates are always freely wide open to every one. The organization was formally effected and land purchased in September, 1877, and during the fall of that year work was commenced in clearing and opening avenues through the dense forest growth which covered a large part of the grounds. Lots were laid out and a considerable number sold in the spring of 1878, at which time a hotel was erected and the Park opened to public use. Its growth has not been so rapid as that of the Thousand Island Park, having lacked the concentration and energy of denominational purpose which characterized the other. Whether it is because Presbyterians have not the push, and energy, and combined effort, and shouting power of their Methodist brethren, or because they are naturally slower and more conservative, we do not pretend to decide. Little effort has ever been made here in the way of inangurating meetings, and bringing noted speakers to draw the crowds, only a Sunday school convention for a week having been held in 1879. The trustees have rather sought to make it a place where individuals and families who desire may find and enjoy a quiet home, with abundant room to ramble, or ride through the extensive avemies, for which purpose carriages are at hand for those who desire to use them.

The grounds have been opened but just sufficiently to develop the possibilities of the future. They afford views of forest and water in every conceivable variety, and on the higher points, of great extent. The growth has been considerable, solid, and of good material, but from the great extent of the grounds is not so obvious at a single glance as if the improvements were more concentrated. Some fine cottages and residences have been built, which with the Park House, generally accommodate a population of several hundreds during the summer months. The trustees have large faith that this is yet to be the Park of the Thousand Islands. In its natural features, and the great variety of its surface and scenery, it is thought by some much to resemble the great Central Park of New York City, but the large circuit of its water boundary, and the greater height of its eminences and rocky precipices, with the great extent and variety of its natural forest growth, give it the advantages of mingled and various views of land, water and foliage no where else to be seen except among the Thousand Islands of the St. Lawrence. While the boat lies a few minutes at the dock, we may call at the Park House, stroll about some of the nearest avenues, and so get a glimpse of some of the cottages

embowered among the trees, but to fully explore them all, needs a day, or at least several hours, when as we walk or ride, each new turn will reveal new and different phases of natural loveliness.

Leaving the dock at Westminster Park, our course is at first along its northerly shore, a rocky bluff of some forty or fifty feet in height, upon whose summit may be seen sume elegant residences but half hidden in the forest which crowns it. Doubling the Cape at the foot of Wells Island, we turn our prow in the direction of Alexandria Bay, of whose immense hotels, especially the imposing front and tower of the Thousand Island Honse, we have at intervals caught sight, since rounding the lower end of Club Island, opposite Rockport. We get a distant view of several fine places to the eastward, which are on a cluster of small Islands known as "the Chain," some of which are built upon and improved. The finest places are probably those of H. A. Packer, and Robert Packer,* sons of the late Asa Packer, President of the Lehigh Valley Railroad and Coal Company, and largely connected with the Coal and Iron Interests of Pennsylvania. These gentlemen have expended large sums in building and beautifying their Islands. Among the ornamental structures is a very fine Iron bridge joining two of their Islands, under which the smaller class of our steam yachts pass freely, and which is reported to have cost not less than five thousand dollars.

The view of these places is, however, too distant to be perfectly satisfactory, unless, as is sometimes the case, when time permits, Capt. Visger passes around that way to give his passengers an opportunity for a nearer inspection. In that case we should find other and quite extensive improvements in the neighborhood, notably on "Summer-Land," the largest Island of this cluster. This, which contains about fifteen acres, has been purchased by a company of gentlemen mostly from Rochester, N. Y., who have already erected twelve or fifteen cottages, and more are in contemplation.

Islan

seve

E. II

who

ton,

vicin

But i

tion.

for w

impre mode

to no.

At our right as we pass up, and somewhat higher than the "Chain," we get a good view of "Fairy-Land," an Island of some twenty acres, on which the Haydens, father and sons, of Columbus, Ohio, have made and are constantly adding to improvements upon their summer homes, of an extent and variety no where else surpassed in this vicinity. Three fine residences front the water, whose surroundings have been beautified with an untiring care and

^{*} Note. Both these gentlemen are now deceased, but their families continue to own and occupy the Islands.

l, needs a each new iness.

is at first fifty feet gant resibling the direction ne imposhave at b Island, ne places mown as ed. The Robert e Lehigh with the nen have Islands. e joining ur steam

perfectly its, Capt. pportunther and tably on s, which ipany of

ly erect-

less than

chan the of some 'Colum-vements tere else e water, care and

at an expense which must have already reached far into the thousands. Boat houses, yacht houses and other conveniences for the eujoyment of life upon the river, are by the water-side, while a fine tower for outlook, surmounted by a flag-staff, crowns the summit, and windmills raise the water from the river into tanks, whence it is distributed for irri-


gating lawns, and the supply of every conceivable want.

Our trip now draws to a close. We pass near the foot of an Island, formerly known here as Steamboat Island, on which for several years stood a small hunting and fishing lodge, owned by A. E. Hume, Esq., an English gentleman of leisure and sporting taste, who was said to have been formerly engaged in business at Charleston, S. C., but who for several years almost made his home in the vicinity of Alexandria Bay. He called the Island "Plantaganet." But in 1882 the hunting lodge gave place to a more pretentious erection. The Island was sold to Judge Donahue, of Brooklyn, N. Y., for whom Mr. Pope superintended most extensive and elaborate improvements in grading, and erected a large house with all the modern conveniences, finished throughout in a style second in beauty to none, for a summer residence of the best class. Judge Donahue

n and occu-

has also, we believe, baptized the Island with the name of St. John's.

Shortly beyond this we pass quite near enough for a good view of "Manhattan," Judge Spencer's elegant summer home, before referred to. We obtain a distant view of "Long Branch," owned by Mrs. Clarke, of Watertown, who visits and entertains hosts of friends here, and nearer, of "Point Marguerite, the summer place of E. An-



thony, Esq. The latter gentleman has here about 20 acres of land lying contiguous to the shore, where he indulges his taste for country life in directing the cultivation of garden and grounds. He is, however, better known among photographic and picture men, as an early discoverer and successful operator in photography, and edits a monthly journal devoted to it. He probably made some of the first, perhaps the very first sun pictures ever produced in America. He is now the head of the oldest and most extensive house in the country for the supply of instruments and materials to that line of art. We pass quite near the light house and directly in front of Bonnie Castle, landing in good time, and with an appetite sharpened for supper by the bracing and life-giving breezes of the St. Lawrence.

Erc

The trip has given us all a rare and inexpensive treat, not soon to be forgotten, and we instinctively resolve to repeat it at the first favorable opportunity.

. John's. ood view efore rewned by of friends

of E. An-

of land or coun-

He is.

en, as an

nd edits e of the

merica. e in the

t line of of Bon-

ened for wrence. not soon the first

CORNWALL BROTHERS' TICKET AGENCY,



ALEXANDRIA BAY, N

Tickets for Montreal, Quebec. Todousac, Ha-Ha Bay, Gulf Ports, Halifax, St. Johns, Portland, Boston, White Mountains, Lakes Champlain and George, Saratoga, New York, and all points East

LOWEST EXCURSION RATES.

Secure your tickets before taking the steamers, and save the difference between Local and Excursion Rates.

OFFICE at STONE STORE STEAMERS LANDING.

Also AGENTS AMERICAN EXPRESS CO., and Dealers in

TACKLE, CAMP AND ISLAND AND GENERAL MERCHANDISE,

TIME OF DEPARTURE AND ARRIVAL OF BOATS:

Leave for the East and West, 7:00 a.m., 7:30 a. m., 2:40 p. m., 3:20 p. m. Arrive at Utica 1:45 p. m and 10 p. m.; Albany, 5:00 p. m. and 2:00 a. m.; New York, 9:00 p. m. and 7:00 a. m.; Saratoga, 8:05 p. m.; Boston, 6:25 a. m.; Syracuse, 1:20 p. m. and 10:10 p. m.; Buffalo, 7:30 p. m. and 6:15 a. m.; Detroit, 6:55 a. m. and 6:00 p. m.; Chicago, 7:40 p. m. and 6:10 a. m.

Leave for Montreal at 7:30 a. m. Arrive at Montreal 6:30 p. m. Leave for Ogdensburg 7:00 a. m. Arrive at Ogdensburg 10:30 a. m.

Arrive at Alexandria Bay from the East and West at 11:45 a. mi. 12:00 m., 6:30 p. m. and 7:50 p.m. Erom Montreal, 11:30 a. m. From Ogdensburg, 5:30 p. m.

STEAMER ISLAND WANDERER"

leaves for a forty mile trip among the Islands at 8:00 a.m. and 2:16 p. m., returning at 12:00 m.,

DISTANCES FROM ALEXANDRIA BAY:

To Niagara Falls	log I Ma Oama
77 (46CTCUWI)	
WHILE MUUINSIINS OF ALL	Platts
	Quebec
baratoga, via Montreal 379 "	Albani

To Oswego. 160 New York, via Montreal 350 Brockville 350	
New York via Montreal	mile
Brookyillo	66
Brockville 350	66
	66
Quebec 847 Albany, via Montreal 417	66
	66
Boston, via Portland	66

THE OLD AND RELIABLE LINE, RICHELIEU AND ONTARIO NAVIGATION CO.

THE ONLY LINE RUNNING THROUGH BOATS BETWEEN

Clayton, Round Island and Thousand Island Parks, Alexandria Bay and Montreal



THE ONLY LINE MAKING IMMEDIATE CONNECTION

with Steamers at Montreal for Quebec, and all routes for the White Mountains, Portland, Boston, Saratoga, New York and the South.

Through the Lakes of the Thousand Islands

-AND-

DOWN THE RAPIDS BY DAYLIGHT.

All the Rapids are run under the guidance of old and experienced pilots, including the world famous Indian "BAPTISTE."

Leave CLAYTON		•			-		-	_	_			_		6:30 A.M.
" ROUND ISL. " THOUSAND			ĸĸ	٠,		-		-	-	-	_ •	•	•	6:40 "
" ALEXANDR	IA BAY	-		Ŧ		-	- *			-			_	7:30 "
Arrive Montreal	-	-	-	•	-	-	-	-	-		-	-		6:30 P. M.

By an arrangement with the GRAND TRUNK RAILWAY, Tourists and others can procure "OPTIONAL TICKETS," onabling the holder to travel by STEAMER or RAIL for a whole or a portion of the route thus obviating the necessity of deciding as to the conveyance before starting.

WILLIAM EDGAR,

G. P. Agent Grand Trunk Railway.

ALEX. MILLOY,

Trav. Manager R. & O. Nav. Co.

N CO.

Montreal



TON

nd, Boston,

slands

HT.

the world

6:30 A.M. 6:40 " 7:00 " 7:30 " 6:30 P.M.

an procure ole or a por-rting.

) Nav. Co.

