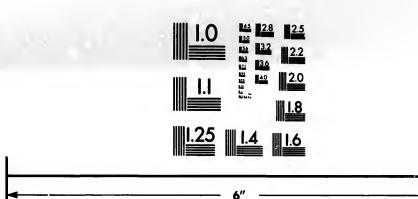


IMAGE EVALUATION TEST TARGET (MT-3)



Photographic Sciences Corporation

23 WEST MAIN STREET WEBSTER, N.Y. 14580 (716) 872-4503

STATE OF THE STATE



CIHM/ICMH Microfiche Series. CIHM/ICMH Collection de microfiches.



Canadian Institute for Historical Microreproductions / Institut canadian de microreproductions historiques



(C) 1987

Technical and Bibliographic Notes/Notes techniques et bibliographiques

L'Institut a microfilmé le meilleur exemplaire

The Institute has attempted to obtain the best

	12X	16X	20X		24X	28X		32X
		1						
	item is filmed at t document est filmé (14	au taux de réd			2	6×	30X	
	Additional comm Commentaires su							
	have been omitte Il se peut que cer lors d'une restaut	s text. Wheneve ed from filming, rtaines pages bl ration apparaiss	r possible, these		ensure the be Les pages to obscurcies pa etc., ont été	, etc., have bee est possible im talement ou pa ar un feuillet d' filmées á nouv silleure image p	age/ rtiellement errata, une eau de faç	t e pelure
	Tight binding ma along interior ma La reliure serrée (distorsion le long	rgin/ peut causer de l	l'ombre ou de la			disponible or partially ob		
]	Bound with other Relié avec d'autre	es documents			Comprend di	plementary ma u matériel supp		•
	Coloured plates a Planches et/ou ill				Quality of pr Qualité inéga	int varies/ ale de l'impress	ion	
	Coloured ink (i.e. Encre de couleur			V	Showthrough Transparence			
	Coloured maps/ Cartes géographic	ques en couleur	•		Pages détaci			
	Cover title missin Le titre de couver					oured, stained o prées, tachetée		05
	Covers restored a Couverture restau					ed and/or lami rées et/ou pell		
	Covers demaged/ Couverture endor				Pages damag Pages endon			
7	Caloured cavers/ Couverture de co				Coloured pag Pages de cou			
vhice spre	which may be bit th may alter any of oduction, or which usual method of fil	f the images in may significan	the tly change	poin une mod	t de vue biblic image reprodi	qui sont peut-é ographique, qui uite, ou qui peu la méthode no essous.	peuvent r	nodifie er une

The copy filmed here has been reproduced thanks to the generosity of:

Library of Parliament and the National Library of Canada.

The images appearing here are the best quality possible considering the condition and legibility of the original copy and in keeping with the filming contract specifications.

Original copies in printed paper covers are filmed beginning with the front cover and ending on the last page with a printed or illustrated impression, or the back cover when appropriate. All other original copies are filmed beginning on the first page with a printed or illustrated impression, and ending on the last page with a printed or illustrated impression.

The last recorded frame on each microfiche shall contain the symbol → (meaning "CONTINUED"), or the symbol ▼ (meaning "END"), whichever applies.

Maps, plates, charts, etc., may be filmed at different reduction ratios. Those too large to be entirely included in one exposure are filmed beginning in the upper left hand corner, left to right and top to bottom, as many frames as required. The following diagrams illustrate the method:

L'exemplaire filmé fut reproduit grâce à la générosité de:

La Bibliothèque du Parlement et le Bibliothèque nationale du Canada.

Les images suivantes ont été reproduites avec le plus grand soin, compte tenu de la condition et de la netteté de l'exemplaire filmé, et en conformité avec les conditions du contrat de filmage.

Les exemplaires originaux dont la couverture en papier est imprimée sont filmés en commençant par le premier plat et en terminant soit par la dernière page qui comporte une empreinte d'impression ou d'illustration, soit par le second plat, selon le cas. Tous les autres exemplaires originaux sont filmés en commençant par la première page qui comporte une empreinte d'impression ou d'illustration et en terminant par la dernière page qui comporte une telle empreinte.

Un des symboles suivants apparaîtra sur la dernière image de chaque microfiche, selon le cas: le symbole — signifie "A SUIVRE", le symbole ▼ signifie "FIN".

Les cartes, planches, tableaux, etc., peuvent être filmés à des taux de réduction différents. Lorsque le document est trop grand pour être reproduit en un seul cliché, il est filmé à partir de l'angle supérieur gauche, de gauche à droite, et de haut en bes, en prenant le nombre d'images nécessaire. Les diagrammes suivants illustrent le méthode.

1	2	3

1	
2	
3	

1	2	3
4	5	6

pelure, n à

rrata

tails du

odifier

une mage

32×

OPENSEASON PRESTING

RESTING


DIN STRING WILLS WHICH

RETREATS



RIVERS & MOUNTAINS


RAND AVERY SUPPLY CO., EOSTON.











TEMISCOUATA LAKE.

RESTING RETREATS

AMONG THE

Lakes, Rivers, and Mountains

OF

NORTHERN MAINE AND NEW BRUNSWICK.

ISSUED BY THE


NEW BRUNSWICK RAILWAY.

E. R. BURPEE, General Manager. N. T. GREATHEAD, G.P.A.

EASTERN R.R.
ARTHUR SEWELL, President.
I. TUTTLE, G.P.A.
Boston, Mass.

FEMISCOUATA LAKE.

MAINE CENTRAL R.R.
PAYSON TUCKER, Gen'l Manager.
F. E. BOOTHBY, G.P.A.
Portland, Me.





INTRODUCTION.

HE desire to go fishing is inherent in every son of Adam. It remains in what anatomists call a "rudimentary" state about as long as original sin does, — that is, until the youth has stepped into his first pair of long boots, - when it springs forth into marvellous life and activity. In the make-up of the average city man and woman, there also exists a longing for nature just as it came from the hand of the divine Artificer; a sort of je ne sais quoi, which finds expression in those marvellous institutions known as picnics; an indefinable and insatiable appetite for the new and the natural, which has sent tourists from our shores tramping over every island and mountain between the poles. The human soul wearies of modern improvements, longs for the world of its grandfather's days, and flies to the uttermost parts of the earth to find and enjoy it for a little while. Vain hope! As sure as fate and as remorseless as the taxcollector, fast in the wake of the pioneer tourist comes the modern landlord with his enormous hotel, his transcendent clerks, with railroads, telegraphs, daily papers, and all those other things which make a holiday a farce, and banish nature to regions yet unexplored.


Gentle reader, I have a secret for you; but tell it not to any one, lest all the world should hear it, and hasten to the spot. There is a land where lofty hills raise their summits to the clouds, and not so much as a footpath upon them; vast forests, large enough to make a dozen States like Rhode Island, given over to the bear, the moose, and other game; a hundred lakes on whose bosom are flocks of wild fowl; and, let me whisper it, streams where salmon and trout crowd each other in darksome pools beneath the shadow of trees which were old when "The Mayflower" dropped her anchor in Plymouth Bay; and all these within twenty-four hours' rail of Boston. There the most devoted lover of "roughing it" can have his fill of pleasure. There those who revel in contemplation of the sublime and beautiful will find glorious landscapes and magnificent combinations of rocks, water, and verdure.

If the tourist prefers to sojourn in the quiet cities and towns of "away down East," he will find very much to interest him. In St. John, the commercial headquarters of the Province of New Brunswick and a large part of Nova Scotia; in Fredericton, the pretty capital of the Province; in St. Andrews, the most charmingly situated watering-place on the whole sea-coast, - there are many things worth seeing. It is a little over one hundred years since the St. John Valley was first settled; but the people who inhabit it, their associations, their business and political connections, and the character of their country, have combined to produce a social and industrial condition unlike any thing in the United States, yet, withal, interesting and progressive. In many respects the tourist from the States will find his surroundings much like those at home; in many others, especially if he knows how to look beneath the surface of things, he will discover novelties. The Provinces afford a quaint combination of the old and the new, of staid English conservatism and pushing American enterprise; and there is scarcely a locality not worthy a visit from those in pursuit of pleasure or instruction, or both combined.

The valley of the St. John, or, more properly speaking, Western New Brunswick, is intersected in all directions by the New Brunswick Railway, which has branches running to all the principal centres of population, as well as into the heart of the far-famed county of Aroostook in the State of Maine. The route of the several lines embraced in the New Brunswick Railway Company's system lies, for the most part, through districts of great natural beauty. At all of its principal stations, and at all its terminal points, there is much to interest pleasure-seekers; while from the stations on the northern end of the railway, some of the best inland fishing-grounds in America can be reached in from one to five hours' drive.

The stream of pleasure-travel to this interesting country is already very large, but the area over which it is distributed is so extensive that the number of tourists might be quadrupled, and yet scores of charming localities would remain without a visitor.

From Boston, connection is made by the Eastern and Maine Central Railroads, with the New Brunswick Railway at Vanceboro' on the international boundary line. The tourist may here turn southward to St. Andrews, may proceed eastward to St. John or Fredericton, or turn northward to Woodstock, Aroostook, or the fishing-grounds on the tributaries of the Upper St. John; excursion tickets to either of these points, at reduced rates, being sold by the lines mentioned above. He will be able to tell, after reading this pamphlet through, which one he will visit, or whether he will extend his holiday long enough to make a flying trip to them all.





"OPEN SEASON"

AND

RESTING RETREATS.

CHAPTER I.

THE ST. JOHN.

ery. It is a noble river. Rising in the northern part of the State of Maine, it flows northward, receiving numerous tributaries. At a distance of three hundred miles from the sea, it turns eastward, curving around the northernmost peaks of the Alleghanies in a grand sweep of seventy-five miles; thence it takes a southward course, widening as it goes, until it finds its way to the sea through a rocky gateway whose walls tower grandly above the ebbing and flowing tide. For three hundred miles farm succeeds farm on either shore without a break, except where some town or village raises its spires heavenward. It reaches from the present away back into the past. To ascend it from its mouth to its source is to travel backward over two centuries of Canadian history.

At the sea-shore, where its waters mingle with the ocean, are ships laden in marts far distant; and on every hand the evidence of a refined civilization. Two hundred miles and more up the river we see the new farm and rough cottage of the pioneer English settler. A few miles farther we enter a remnant of "Ancient Acadie," with many of the manners and customs of Evangeline's days yet remaining. A little farther still, and we see the bright light of burning flambeaux marking where the Indian, spear in hand, hovers over the deep pool in which lazy salmon are swimming. And, farther still, the great river is only a forest brook, winding among grand trees not yet desecrated by the woodsman's axe. The St. John has witnessed many stirring scenes. Where the wharves of Carleton now are, and salt sea-breezes blow in from the sea, - a prosaic-looking place enough, was enacted a grand drama of woman's heroism; and so long as Canada has a history will the name of Madame Latour and the fame of her heroic defence of Fort La Tour be remembered. Within a stone's throw of Gibson Station, on the New Brunswick Railway, stood Fort Nachouac, for a long time the centre of French power in Acadie. Of the gallant struggles here, in which the Chevalier Villebon played so grand a part, there is now no trace, except an occasional bullet or rusted sabre which the ploughshare finds in the mellow soil. At Au-pak, or head of tide, - now called Savage Island, — a few miles above Fredericton, there stood, about a century ago, a large building of poles, - the great council-house of the Melicetes, who then controlled the whole river; the Mohawks having retired to the St. Lawrence after the treaty of Am-wee-nac. Along the shores of this river in days yet longer past, the Mohawks waged such terrible warfare, that, even though ten generations have come and gone since the last battle was fought, the Melicete to-day shudders at the mention of their name.

Since 1784, when a regular provincial government was

established in New Brunswick and Fredericton, founded by Gov. Thomas Carleton, the River St. John has been a scene of long-continued peace. The first English-speaking settlers upon the St. John came somewhat earlier than this. In 1761 Israel Perley was sent from Massachusetts to explore what was afterwards called Sunbury County, Nova Scotia, and is now New Brunswick. Proceeding overland from the settlements in Southern Maine, he came upon the head waters of the Oromocto, which stream he followed to the St. John, and found the deserted farms of the Acadians. This expedition led to the establishment of the Maugerville Colony from Massachusetts. In 1839 a war-cloud appeared on the horizon, owing to certain territorial disputes between the British Government and the United States; but, thanks to the good sense of both parties, a collision was avoided. The American tourist who finds his way into Aroostook, and walks through its thriving towns, or drives out among its magnificent farms, ought to bless the memory of Daniel Webster, who secured for his government this territory in the treaty which followed "the Aroostook War."

From a point two and a half miles above Grand Falls, the St. John is the international boundary, and continues to be so for seventy-three miles. In all its four hundred and fifty miles of course there is no choicer scenery than is to be found in this portion. The hills are bolder, the islands smaller and more picturesque, than they are farther down river, and, although there are wanting those grand stretches of water which characterize the Lower St. John, their place is more than supplied by the curving shores which limit the field of view, and give it a lake-like character.

The central point on the Upper St. John is the Grand Falls, and it is central not only in point of distance, but by reason of its excellent hotel accommodation. The Grand Falls Hotel is a new house expressly intended for tourists,

and kept in first-class style. There are several other houses which furnish good accommodation. Whatever may be the ultimate destination of the down-East tourist, he is recommended to include Grand Falls in his trip, and, if he confine himself to the Upper St. John, to make that town his head-quarters.

From Bangor, Me., to Woodstock, N.B., the scenery along the line is a succession of mills and tanneries, rivers and forests, granite rocks and pine-trees, farms and practical-looking towns and villages, but not much to awaken enthusiasm after leaving the Penobscot River. That portion of the New Brunswick Railway by which the traveller approaches Woodstock possesses some interest apart from its capacity as a common carrier of freight and passengers, it having been the first road projected in Canada; the late John Wilson of St. Andrews, N.B., having proposed its construction from that town to Quebec in 1828,—only three years after the opening of Stephenson's first railway.

Woodstock is prettily situated on the bank of the St. John, a hundred and forty-seven miles from the sea, and is a town of about three thousand population. It is the centre of as fine an agricultural district as can be found in the same latitude in America. The roads through the adjoining parishes, bordered as they are with well-tilled farms, on which are admirable substantial and ornamental dwellings, afford a series of carriage-drives not to be surpassed in interest and beauty. Twelve miles distance by a road, from a point upon which is a magnificent view of hills and valleys, with the grand summit of Katahdin in the background, is Houlton, a genuine Yankee village, a bustling lively place, and a pretty one as well. Houlton has railway connection with the New Brunswick Reilway system by a short branch line, and is happy in the matter of hotel accommodation.

From Woodstock northward the railway follows the course of the St. John, and for one hundred and thirteen miles the

traveller is scarcely out of sight of the river for five minutes at a time. For nearly every mile of this distance the country is finely cultivated; and the landscape is an ever-changing panorama of broad farms, snug homesteads, winding river, tree-fringed islands, dark groves of evergreens or the lighter foliage of birch and maple crowning the gently sloping hills, and here and there coming down to the riverbank. One pretty village succeeds another, and every turn in the roadway opens long vistas of as fair a land as one can wish to look upon. Moose Mountain stands out boldly upon the northern horizon, noticeable, not for its height, but because it contrasts so strongly with its surroundings. It gets its name from its resemblance to the shoulders of a moose.

At Newburg Junction, six miles from Woodstock, connection is made with the Gibson branch of the New Brunswick Railway, by which Fredericton is reached after a ride of fifty-seven miles through an interesting country. The traveller from the West, who intends to make Fredericton his first stopping-place, would not, however, take this route.

"Muniac, Muniac!" calls out the brakesman as the train rolls up to an unpretending station forty-eight miles from Woodstock. A very pretty landscape the river makes here as it sweeps between the hills; but it is not for this that we pause to notice the spot, nor are we interested by the stories of possible gold-mines among the deep ravines. through which flows the stream from which the station takes it name. This is historic ground, for it is Am-weenac where the pipe of peace was smoked by the Melicetes and Mohawks after a war which had lasted for many Tradition tells us that long ago the contending tribes, wearied with conflict, had lain aside the bow, and sought rest, - the Micmacs on the shore of Lake Temisquata; the Melicetes, at Au-pak, or head of tide. Winter was coming on, and the warriors went to the sea for Paska-dum qua-diah, or haddock. [The down-East reader

will here find the origin of the name Passamaquoddy.] Nine men only were left at the home encampment. Two of these, while hunting, made their way to Am-wee-nac, where they found encamped a large party of Mohawks preparing for a descent on Au-pak. Quickly they returned, and took counsel with their friends, which resulted in the nine men embarking in their canoes to try and accomplish by strategy what they could not by force. Approaching Am-wee-nac, they kept close to the western shore of the river, out of arrow-shot from the Mohawk encampment, and one after the other passed around the point, landed, carried their canoes into the woods, hurried across a narrow neck of land to the river again, a little way below, and again poled up around the point; and thus they kept up with the three canoes a steady procession all day long, and, so the story goes, long into the night. Meanwhile, all was excitement in the Mohawk camp, and fear that the Melicetes were too strong in numbers to be successfully coped with; so that when morning came, and five of the nine came over to propose a truce, the calumet was quickly brought, and a lasting treaty agreed upon; and so, saith the veracious chronicler Gabe, a sturdy hunter of the olden sort, ended the war in which had been spent the best blood of three generations of warriors. "Is it true, Gabe?" we asked. "You no believe him, mebbee you tell how war did stop," is the conclusive rejoinder.

Andover is a station fifty-seven miles from Woodstock. There is a pretty village here built along the river-bank irregularly for about a mile. It has two hotels and several fine residences. Andover has many attractions to visitors. The village itself is like a hundred other little country towns, though few, perhaps, are as prettily located; but there is within easy reach much that is interesting. A drive of six miles will take one to the Aroostook Falls,—a charming spot for a picnic, and a place well worth seeing.

These falls are, as their name signifies, on the Aroostook River, about three miles from its junction with the St. John. Anywhere else than in this country of grand scenery, they would be noted, and people would make long journeys to see them. "The Falls" is the name given to a series of cascades through a wild and picturesque gorge a quarter of a mile long, terminating in a deep pool with precipitous banks a hundred feet high. There is good trout-fishing both above and below the Falls, and a good fisherman may get a salmon in the great pool. Most persons who visit Andover spend a day at the Tobique Narrows, or go a short distance up that stream fishing. The Narrows will be more particularly described in a succeeding chapter. Five and a half miles from Andover is Aroostook Junction, whence a branch line goes to Presque Isle, Me., thirty-three miles distant. The main line continues along the St. John, and at eighty-one miles from Woodstock reaches Grand Falls.






CHAPTER II.

GRAND FALLS, N.B.

EW places within the reach of tourists possess so many and such a variety of attractions as the Grand Falls of the St. John River. In the grandeur of the cataract, the rugged sublimity of the gorge, the fury of the rapids, the rich coloring of the rocks, the lovely outlooks from the high hills, the charming drives, the strong, pure air, the quaint customs of the French habitans, and last, but not least, the excellent fishing-grounds within easy reach, it is without a successful rival. Even in the old stage-coach days, when it was seventy-five miles to the nearest railway-station, the Falls attracted many visitors. In 1872 in three months over twelve hundred guests registered at what is now the American House, then the leading hotel of the place, and • most of these were persons from a distance spending a holiday with horse and carriage leisurely through the country. Since the New Brunswick Railway has reached there, the tide of travel thither is increasing, and the prospect is, that a new claimant and a powerful one has risen to demand the attention of the army of pleasure-seekers which every year is abroad in the land. That the Falls will become popular would seem to be assured by the fact that the posi-



GRAND FALLS, N.B.

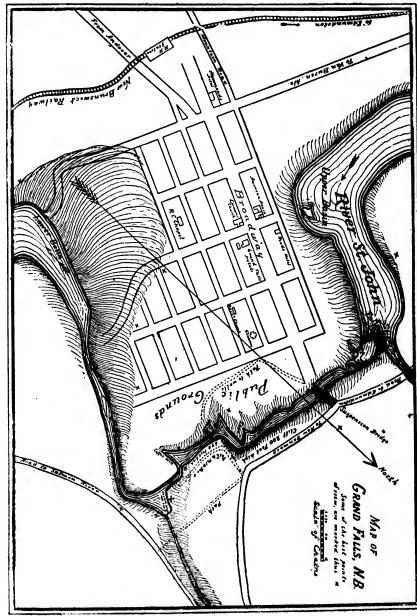


tion of the town is such, that, be it never so warm a day, there is generally sufficient circulation of air to prevent sultriness. Moreover, there are retired nooks - not a few. but dozens of them - among the rocks or the recesses of the neighboring forests, where there is perennial shade; so that this town, though more than a hundred miles in any direction from salt water, is in a great measure free from the objection, on account of intense summer heat, which is made with so much reason to many very interesting places. A very few words will suffice to describe the town. It stands on a horseshoe-shaped peninsula (see map) formed by a bend in the river, is laid out with mathematical regularity, and built up with a refreshing indifference to any thing like symmetry. A street large enough for a farm, and called Broadway, runs through the centre of the town. A little way from one end of it is the railway station, and a little way from the other end the Falls. There is about threequarters of a mile between the two points. To describe the cataract itself and its surroundings passes the power of pen or pencil. It is easy to give heights and distances, and a painter may make the rocks stand out upon his canvas, and the water seem to seethe and boil; but the best description, the most skilful picture, would lack the life of the scene. The frowning cliff is overwhelming to look upon, not only because its summit is two hundred feet above the place. on which we stand, but because the mighty waves which break against its base proclaim its majesty in their thunder. The cataract is glorious to behold, not only for its seventyfive feet of height, but for its changing lights and shadows, its prismatic effects, its steaming clouds of spray, its solemn voice which seems to make the very rocks tremble. most one can do is to tell the visitor where to go, so that he may see all that is to be seen, and see it to the best advantage. Let the tourist follow the directions contained in these pages; for they have been tested a hundred times, and

he will leave the Falls persuaded that not even Niagara, with all its grandeur, excels this splendid cataract.

The peninsula upon which the village stands is twenty chains wide in the narrowest part, with banks nearly perpendicular descending to the river. That next the upper basin is one hundred and twenty-five feet high; that next the lower basin, two hundred and fifty feet high. This configuration of the country gives variety of scene, and is, perhaps, the reason why the warmest days of summer are usually tempered by a slight breeze. A ravine which was formerly the old river-channel bounds the village on the west, and separates it from what is known as the mountain, the top of which is about twelve hundred feet above sealevel. One of the pleasantest walks in the neighborhood of the Falls is up the side of this hill, and the outlook from the top is very fine. Seven hundred feet below, and a quarter of a mile away, is the village. A thousand feet below, and less than half a mile away, is the blue water of the lower basin. Fair farms and cosey homesteads greet the eye in every direction. You can discern the break of the water as it makes its first plunge at the great cataract, and just catch a glimpse of it as it issues from the mouth of the gorge foaming from its mile struggle with the rocks.

If the first visit to the Falls is made at night, the best place to go to is the bridge. At times a lunar bow can be distinctly seen spanning the gorge; and occasionally will-othe-wisps hovering over the moist, mossy caverns. In the daytime it is better not to go to the bridge in the first instance. The best course to take is to go down Front Street, or the street next the upper basin. From this a grassy, shaded road turns to the left, which leads directly to the brink of the caldron into which the river plunges Without waiting to analyze the view, pass over the canal upon which the mill stands, and go out to the rock which




MAP OF GRAND FALLS. N.B.

e 8

f

3.



projects in the face of the Falls, and a little below the crest. If these directions are followed, the first impressions of the Falls will exceed the most vivid anticipations. It is idle to attempt to depict the scene. The plunge of the cataract is seventy-five feet, and the distance from one side of the gorge to the other in a straight line is three hundred feet. Excepting in very dry summers there is an unbroken curtain of water from one side to the other, falling into a whirlpool of terrific power. Clouds of spray hang around the base of the Fall, or drift heavily against the black walls of rock.

About three-quarters of a century ago Sir John Caldwell dug the canal, and built a saw-mill at the Falls. A long boom was anchored in the stream above the cataract, and men were employed to guide into the boom the logs which floated down the stream. Two men would man a canoe, and they towed the logs by means of an iron dog and chain fastened to the canoe. One day a large pine log floated by the boom, and down towards the cataract. A canoe quickly went in pursuit: the dog was made fast, and the voyageurs dipped their paddles with all their power, for they had run a greater risk than usual. For a moment the canoe and log remained stationary; but soon the remorseless current bore them backwards towards the abyss, slowly at first, but soon with the speed of an arrow. One chance of life remained, - to break the chain: so one of the voyageurs rose, and struck at it with his axe. But for once his sure aim was at fault: the axe missed its mark, and slipped from his hands into the water. And now he dropped upon his knees, and above the thunder of the cataract rose his voice in prayer for his wife and little ones. The other sat motionless, except his giant arms, which wielded the paddle with the energy of despair. And so they went to their death. Tradition tells of another scene enacted here many years ago. An Indian girl of the Milicetes was taken prisoner by the Mohawks, who had killed her father and brothers. Her captors planned a night descent upon her tribe, and she was directed to build a fire to mark the nearest point to the Falls which could be safely approached by canoes. She built the fire on the rocks below the Falls, and then, as a guaranty of her good faith, led the advancing canoes. Straight for the light she steered. Closely the warriors followed, over the Falls the whole band sailed, and none escaped.

The view from the foot of the cataract is very striking; and perhaps the best view in the whole gorge is from the point which projects out into the stream just above the outlet of the canal. Very few persons go there, as it is somewhat difficult of access, and it is generally enshrouded in spray.


After having examined the points of interest on the west side, the best course to adopt is to cross the bridge to the eastern shore, and go cut upon the rocks just below the main fall. At one point here a descent can be made to the water's edge; but it is dangerous. The best point to see the logs go over the Falls is on this side, and it also affords the best view of the rapids at high water.

The bridge is the second structure erected across the gorge. The first was upon a different principle from this one, and it fell, causing the loss of two lives. The present bridge is very substantial.

The favorite place of resort in the gorge is "The Wells," situated about half way between the two basins. The Wells are immense holes worn in the rock by the action of the water upon small stones. They occur in the neighborhood of most all waterfalls, but at the Grand Falls are exceptionally large. They serve to indicate the immense age of the gorge. So gradual is the process of erosion, that the work of a year is not noticeable; and it is doubtful if in twenty-five years there would be any appreciable increase in the size, even of those wells which are always exposed to the



GRAND FALLS, N.B. - DOWN THE NARROWS.



action of the water. This being so, it is difficult to conceive of the time occupied in wearing away the three thousand cubic feet of rock which have been displaced to form



THE WELLS, GRAND FALLS NARROWS.

the Great Well, especially in view of the fact that for centuries the water has run through it only for a few months in each year. It may not be uninteresting to mention here that geologists are of the opinion that the Falls have worn

their way up from the lower basin to the position they now occupy. At one time they say the peninsula of Grand Falls was a horse-back separating a large lake from the ocean, the outlet being through the old river valley near the rail-



SCENE OPPOSITE WELLS, GRAND FALLS NARROWS.

way station. Subsequently, as the whole continent was raised up from the ocean, the old channel was closed, and a new one opened, following the general course of the present one. Whether these theories are correct or not, it is certain that forces of marvellous magnitude, and slow in

their operation, formed the gorge. This is evident from the fact that the strata are all standing in nearly a perpendicular position, and are twisted, or rather *crumpled*, as one would crumple the leaves of a book by pressing upon their edges.

The descent to the Wells is through a grove of spruce for the first hundred and fifty feet, or to high-water mark. Thence a farther descent of fifty feet perpendicular, but about two hundred over the rocks, leads to a natural platform close to the water. At this point the river, which just above the Falls is eight hundred feet wide, is contracted to a width of sixty feet, and pours over a slanting fall of thirty feet. A precipice rising two hundred feet sheer from the water forms the opposite shore. The first feeling which comes to a stranger as he stands on this platform is of bewilderment. The solid rocks seem afloat, and to be borne along at headlong speed against the foaming water. It is necessary, in order to take in the full majestic beaut, of such a spot as this, to remain in contemplation of it until this feeling of confusion gives place to one of security; and it is because they violate this rule that so many persons who visit great cataracts come away with crude and unsatisfactory ideas respecting them.

The Wells are five in number; one of them, the smallest, being always full of water, and another, the largest, being nearly always dry. Pulpit Rock is near at hand. This is a large block standing upright on its base, and is so called from its resemblance to an old-fashioned pulpit. It is well named too, for it proclaims with silent eloquence the great power of nature. The view up the gorge is grand beyond description. It presents a vast amphitheatre where-of the floor is of water, and the walls of perpendicular rock from one hundred and fifty to two hundred and twenty-five feet high. A frowning precipice on the farther shore looms up like the ruined portal of a cathedral built

by giants. In every direction are towering crags crowned with foliage, and draped with mosses and lichens of all shades and hues. The ceaseless thunder of the water reverberates through the rocky chamber, combining with



PULPIT ROCK, GRAND FALLS NARROWS.

the rush of the rapids and the grandeur of the rocks to call up sensations of awe. There is not within the range of summer travel a more sublime scene than that presented by this view from the Wells. The illustrations will give some little idea of it; but they necessarily show only a part, and are, as a matter of course, lacking in the contrast between the life-like speed of the water and the solemn firmness of the rocks.

d

1

The view down the gorge at this point is closely shut in by the lofty rocks, which seem to bar the river's passage. "The Coffee-Mill," a whirlpool about one hundred feet in diameter, forms a prominent feature in this scene. From the Wells a safe path leads up to the bridge. Every foot of the distance is interesting. -About a hundred yards from the Wells is a ravine the bottom of which is of broken stone, and slopes to the river. This is the best place to get souvenirs of the Falls in the shape of prettily-marked stones. The best are to be found close to the water. The upper side of this ravine rises at an angle of about seventy degrees for the first thirty feet, and above this is perpendicular for a To one approaching, it appears an impassable barrier; but on closer examination a natural footpath will be found about half way up the slope, by which the point can be passed without difficulty. The best course to take from this point is directly out over the rocks, until a view of the bridge is obtained. The contortions of the strata are more marked in this part of the gorge than in any other, and are worthy of particular examination. At the point whence the best view of the bridge is obtained are three large wells of great depth, and always full of water. A few words descriptive of the scene at this point will perhaps give an idea of the scenery in the gorge. The spectator here has before him a vista of white water, nearly half a mile long, terminating in the great cataract; and about the middle distance the bridge spans the gorge with a clear altitude of a hundred and twenty-five feet. The furious rapid breaks upon the rocks at his feet, and throws its spray around him. The river is about a hundred feet wide, and the farther shore is a precipice over two hundred feet high. On all sides, excepting that occupied by the great cataract, the view is shut in by

the lofty rocks. These certainly are the materials for grand scenery. The Cave, so called, is up the rocks to the left, and it is visited by every one. Many persons go no farther up the gorge than this point; but those who do not mind a little climbing are recommended to go on, as many most interesting places lie between the cave and the bridge. A good path leads up to the top of the gorge near the bridge, and most remarkable mosses may be found while ascending. It will take from four to six hours to go from the Wells to the bridge, and see all that is worth seeing. One accustomed to climbing the rocks could make the circuit in an hour, but would see very little.

Some of the finest views at the Falls are from points on the eastern side of the gorge. They are reached by going out the Tobique Road (so called) marked on the plan "road to New Denmark," taking the first path to the right (see plan), and following it around the top of the gorge to Lover's Leap and Falls Brook. From the Grand Falls Hotel to Falls Brook is about a mile. After leaving the highway road, one who is intent on seeing the best views will have to trust somewhat to his own exploratory powers: the only direction which can be given is to follow the general course of the path, making occasional departures from it so as to approach near the edge of the cliff. The Lover's Leap is so called for no particular reason. It is an overhanging precipice about a hundred and seventy-five feet high and at its base is a pool of unknown depth called Falls Brook Basin. tradition of doubtful authenticity mentions this rock as a place whence Indians cast their captives taken in war. It is certainly well adapted for such a purpose; and the tradition has this much to commend it. The outlook from the top is superb; the deep black pool so far below, the lofty precipices on either side, the silvery threads of Falls Brook against the deep gray of the rocks, the forest raising its branches to the sky, combine to make a beautiful picture. It is matter of doubt whether it is harder work going down to Falls Brook than it is coming up again: the only thing certain about it is that the views from the rocks below are well worth the trouble of ascending and descending. The easiest way to get to Falls Brook is to go up from the lower basin in a canoe at low water. At very favorable seasons one may go in this manner as far as the Coffee-Mill, and possibly skilful canoe-men might reach the foot of the Falls at the Wells: this, however, is only at very low water. At any other time no craft could live anywhere between the two basins.

All tourists are recommended to begin at the river-bank, directly opposite the railway station, and walk along until they strike the street nearest the gorge, for the views down river, including the lower basin, are especially fine; also to go up the highway on the east bank of the river to the top of the hill above the Falls. In driving, to go down the road to Salmon River, to the place marked on the plan with an asterisk. There is good partridge-shooting down this road in the autumn. A very beautiful drive in the evening is up the road to Van Buren for a mile or so. The river above the Falls makes a charming picture at sunset. The ascent of the mountain has been already spoken of: reference is made to it again for the purpose of naming the elevations to be seen from it. The hills about the centre of the field of view, but a little to the right, are the Salmon River Mountains, and are about nine miles away. They form a continuous range terminating on the south in a hill called Blue Bell. The pale-blue range north of these, and just on the horizon, are the Blue Mountains, sixteen hundred feet high and about twenty-five miles away. The conical hill north of these is Bald Head, twenty-two hundred feet high and thirty-five miles away. If the day is very clear, Bald Mountain, the highest elevation east of Katahdin, can be seen to the north of Bald Head. It is twenty-eight hundred feet high and

е

t

11

e

h

d

е

A

t

n

e

S

g

about forty miles distant. From Bald Head to the extreme southern point of view is over fifty miles.

The aforegoing pages are intended for practical use as a guide to the Falls. No attempt at description has been made beyond what was absolutely necessary to secure this object, and this for two reasons: firstly, the limits of this book would not permit a description of the various points of interest in detail; and, secondly, the writer is conscious of his inability to depict the grandeur and beauty of this wonderful place. If there were only two or three points of interest, it would be not very difficult to tell all about them; but they are innumerable. This may sound like exaggeration, but it is not. It is the sober truth, that, outside of the town plat, every foot of the peninsula is interesting. universal verdict of those who thoroughly explore it is that it is unrivalled. The writer spent two days of 1879 with a high Dominion official, whose home is not far from Niagara, in visiting those of the chief points to be got at in that length of time. As we stood at nightfall looking down into the lower basin, whose pale-blue water, two hundred and fifty feet below us, bore upon its bosom masses of foam as it moved majestically on between its forest walls, he said, "This exceeds my utmost expectations. It is unquestionably the finest scenery in Canada."

Lord Dufferin, who visited the Falls in 1873, declared publicly that the scenery was finer than any he had then seen in Canada. Such testimony as this could be multiplied a thousand-fold.

At whatever time during the season of open water a tourist may select to visit the Grand Falls, he will find them an object of great interest. There is always a large flow of water over them. This is, of course, greater in the month of May than at any other period; and during that month the Falls and the gorge present a scene of indescribable grandeur. The spring freshet usually adds over fifteen

feet to the depth of the river above the Falls, and increases its breadth considerably. When one thinks that all this immense body of water passes through the gorge, which at some places is not more than a hundred feet wide, it is easy to believe that the result must be a terrible struggle between the rocks and the water. And so it is. Falls are then about twice as wide as at low water, but are not more than ten to twenty feet in height; and the water, forced into the narrow passage, rises in a vast wave higher than the top of the cataract. Vast columns of spray shoot high into the air as though forced up by some huge engine. The commotion of the water is terrible. At one moment it presents a level, seething, yellowish-white surface; suddenly a fearful gulf will open, disclosing bare black rocks a hundred feet below. For an instant it will seem as though some unseen power was about to rend the sides of the gorge in twain as the gulf widens more and more; but quick as thought its watery walls close together in a foam-crested wave, with a crashing roar louder than thunder. Never is the appearance the same for a minute at a time.

в

t

t

0

d

S

a-

d

n

 \mathbf{d}

a

d

ŀе

e

at

a-

n

The visitor in June will not have such good opportunities of seeing the rocks as he would have later in the season; but the rapids are finer, and the cataract grander, then, than in midsummer. An opportunity is also afforded in June to observe the "logs going through." Very large quantities of lumber are cut upon the head waters of the St. John, and floated down the river. This necessitates the passage of thousands of logs through the gorge, and it is extremely interesting to watch them. To give an idea of the power of the rapids, and at the same time of the depth of the water, it may be mentioned, that, just above the bridge, there is at half freshet a fall of a few feet, caused by a sudden narrowing of the channel and a consequent heaping-up of the water behind. Logs from

twenty to forty feet long coming over this fall are carried down out of sight in the seething pool below, and, after remaining buried for a few moments, spring up, as if shot from a cannon, clear of the water. Others will be borne along perpendicular, half their length out of water, spinning like a top.

Strawberry season begins at the Falls about the first week in July. This is a matter of some importance, because there is no place in the world where better strawberries can be had, or more of them. If one has a fancy for "a plate of rich strawberries all smothered with cream," he won't be disappointed if he asks for it anywhere along his route, from Woodstock up, after the first of July. Perhaps the best time of all to see the Falls is the latter part of September, when partridges are ripe, and Jack Frost has breathed upon the forests. The tinting of these Northern forests in autumn is superb, and nowhere has it a finer effect than when in combination with the lichens and mosses, the rocks and the water at the Falls.

Parties spending a few days at the Falls, and desiring a little trout-fishing, can have it without any difficulty. Without particularizing, it may be mentioned that two or three streams empty into the St. John in the neighborhood, upon which there is very good fishing, although in none of them, except Salmon River, seven miles away, are the trout large. The Rapides des Femmes Stream is three miles below the village, on the western bank of the river. There is a beautiful fall here about one hundred feet high. Here is located the Salmon Hatchery, which of course is well worthy a visit. In the fall large flocks of ducks frequent this portion of the St. John, although the locality is rather unsuited to shooting water-fowl, owing to the rapid current, which renders it nearly impossible to approach the game, except from up stream, without being observed.

Not the least interesting feature of a visit to the Falls is

the opportunity afforded to study the manners and customs of the French habitans and the Danish immigrants. Two races of people more diverse in their manners, customs, and ideas, it would be difficult to find.

d

r

t

e 1-

k ie n

e m st r, n u-nid

a h-ee on a, e. he u-ed it. he ot-it up

is

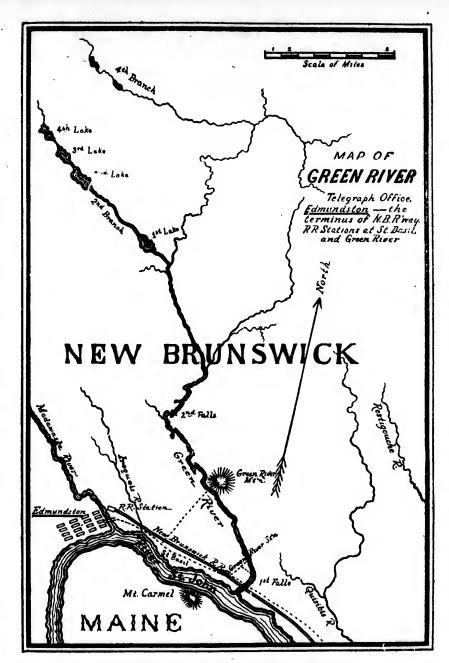




CHAPTER III.

AROOSTOOK.


HE fertility of Aroostook County, Maine, is almost proverbial. The first settlers were attracted by the rich, deep intervales along the river-bank; but, as these became occupied, the highlands were taken up, and found to be equally productive. The county lies, for the most part, north of the watershed between the rivers of Southern Maine and the St. John, which the British Government for a long time contended was the boundary between the United States and New Brunswick. The province of Quebec, or Lower Canada as it was then called, also claimed this territory. A glance at the map will show that the Aroostook River is very crooked, and one would naturally conclude that its course would be characterized by the beauty of the scenery. Such is emphatically the case. The views along the St. John are grander, but they could not be more beautiful; while the elegance of the farmhouses, and high cultivation of the fields, gives the Aroostook a character which the St. John above Andover can scarcely claim as yet; for it must be remembered, that in no part of New England has agriculture been more successfully prosecuted than in this far-off corner of Maine. This latter fact is being every day more and more appreciated, and a tide of immigration is steadily setting in that direction.



t e

е

SECTIONAL MAP OF GREEN RIVER.



be many years before the millions of acres of magnificent upland here are occupied, even at the present rate of settlement; but when they are, and this rich region pours the wealth of its products down to the cities by the sea, the whole State will enter upon a new era of great and permanent prosperity. The most southerly town in Aroostook is Houlton, which has already been referred to. It does a large business in the lower part of the county, and formerly commanded the trade of the whole of it; but, as settlement increased, extensive business establishments grew up in the interior, which, with the construction of the New Brunswick Railway, have removed the centre of trade to the valley of that river from which the county takes its name. Houlton, however, continues to be a prosperous town. New Brunswick Railway has a branch line up the Aroostook Valley, which is operated as a main line in connection with the line below Aroostook Junction. From the Junction to the boundary line is four miles. A passing view of the Aroostook Falls is afforded from the train, which, after the boundary is passed, runs along the river-bank, disclosing a series of charming views. At seven miles from the Junction Fort Fairfield is reached, - a pretty village prettily situated, and a trade-centre of considerable importance. The fort from which the village takes its name stood on the hill overlooking the railway-station. It was built in the days of the bloodless Aroostook war, and has long since been dismantled. A part of the escarpment remains, and one of the barracks; and the imaginative tourist may stand on the commanding height, and people the peaceful valley below with contending armies, if he can emancipate his mind from the influence of the genius of peace and contentment which rests upon the landscape. The view from the fort is very fine. The village has good hotels, and claims to be the most hospitable place beneath the stars and stripes, and, what is more to the purpose, has merit on which to base its claim. Twelve rules up the lovely river valley brings us to *Caribou Station*, so called from the village on the opposite side of the stream. Caribou claims to be the smartest town in the country, and looks forward to a prosperous future, which is unquestionably in store for it, and the near approach of which is evidenced by the growth of trade. It has a fine large hotel, situated on an elevation, a pleasant place to make your headquarters for a day or two while you drive along the many country roads which centre here. New Sweden is only a short distance away.

Fourteen miles from Caribou is **Presque Isle**, a very thriving town, the largest in Aroostook except Houlton. It has a capital hotel; and, although in the immediate vicinity there is not much to interest tourists, it has always been a point of importance to anglers and sportsmen, as some of the best localities for fishing and hunting are very readily reached from it. **Mars Hill** is a prominent elevation sixteen hundred and fifty feet high, and situated just at the boundary-line. The drive around the base of the mountain is very beautiful. In every direction throughout Aroostook are enterprising villages, and the people are marked by their intelligence and admirable business habits. A more prosperous section of country it would be difficult to find.





cs in oy on or ds

ce

ry

It ity

of

ily

ix-

he

iin

ok

eir

os-

CHAPTER IV.

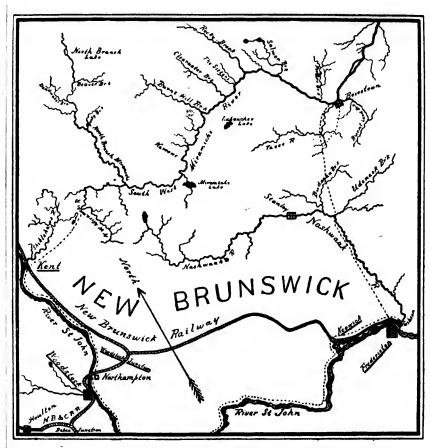
WHERE TO GO FISHING. - THE SALMON STREAM.

N the following pages a few of the leading fishing

"trips" to be reached via the New Brunswick Railway are described, and a few hints given to those who have no experience in life "along the stream." No attempt has been made to mention all the places where one may go for a good day's sport. In describing the various ways in which a pleasant day may be spent around Grand Falls, mention has been made of several streams where trout can be taken at any time during the There are hundreds of such places along the St. John, above Woodstock, to which no reference whatever can A simple catalogue of their names would make a fair pamphlet. The only resorts which space will permit a description of are a few of the leading ones which combine good fishing, choice scenery, and the necessity of camping out. Little can be said to assist any one in making a choice between them, except that there need be no fear of disappointment in selecting either. The South-west Mira-This excellent salmon stream is reached from Kent Station on the New Brunswick Railway. A party of

anglers can suit their own convenience as to where they will procure their outfit. Those who already have the appliances

for camping and sport will of course bring them with them. Those who have not can purchase good outfits at Bailey's or Dalzel's in St. John, or at Fredericton. Provisions for the




MAP OF THE SOUTH-WEST MIRAMICHI RIVER.
Railway and Telegraph Stations thus: — Kent.

trip should be purchased before leaving the towns for the forest. The country stores may happen to be "short" on the very lines wanted most. Sportsmen should bring their own tents if possible.



SQUA-TOOK PEAK.



arrangements for a team to be ready on the arrival of the train have been made by telegraph, to camp on the bank of the Miramichi the first night after leaving Boston, though too late, perhaps, to hook a salmon. The Miramichi is a large river with innumerable branches, and has



SCENE ON MIRAMICHI.

a general course from west to east across the Province of New Brunswick, finally emptying its waters into the Gulf of St. Lawrence. The best place for salmon is on the southwest branch, which is only fifteen miles from Kent Station. From the point where the road from the station strikes the river to Boiestown—where the fisherman will either turn

about, and return the way he has come, or go by highway to Fredericton — is sixty miles. The best salmon-hole is at Burnt Hill, about twenty-five miles down stream from the point of embarkation. Other favorite places are the Clearwater Rocky Bend, Rocky Brook, and Three-Mile Rapids. The salmon are not as large as on the Restigouche, being rarely taken above twenty-five pounds in weight; but they are very gamey, and he who kills one of them need not fear to try his hand at a forty-pounder. As an instance of the abundance of these noble fish, it may be mentioned that Mr. E. H. of Fredericton, one of the owners of the fishing-privileges on the stream, took twenty salmon and grilse in an afternoon. On one occasion he killed five fullgrown salmon, and hooked the sixth, but lost him, within an hour at the Rocky Bend. This same gentleman has taken sixty salmon in a fortnight; but then he is a very king with the rod and fly. Grilse, or young salmon, afford a great deal of sport. They are a very active fish, weighing from two to five pounds. A general opinion prevails among fishermen that the grilse is a two-years old salmon. as the young salmon is called in England as soon as it begins to migrate, have in that country been caught, marked, and set free again. The same fish have been taken six or eight weeks later, weighing then from three to five pounds. The late Duke of Athole caught a salmon in the Tay weighing just ten pounds. It was marked, and returned to the river, in the lower part of which it was caught after five weeks and two days, when it was found to weigh twenty pounds and a quarter. From the facts one is apt to conclude that our fishermen are in error; but, be this as it may, it is impossible to have better sport than grilse afford; and, when the fisherman has hooked one, he has little time to discuss the question of age, for his best skill is needed for his fish. The right of fishing on the South-west Miramichi belongs to private persons; but heretofore no objection has been made to strangers going thither, and the writer has been informed by one of the proprietors that the stream is open to the public for fly-fishing. There is good trout-fishing here. The scenery on the South-west Mira-

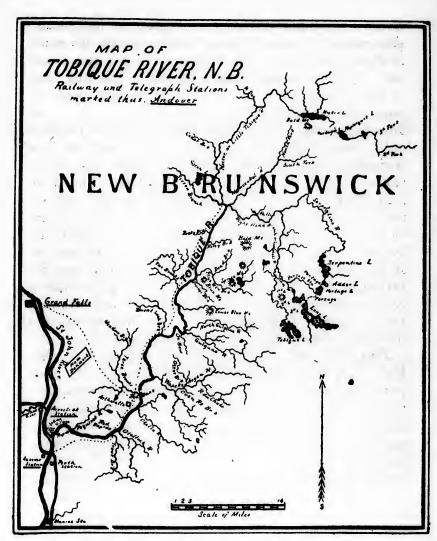


SNAKE-BROOK MOUNTAIN, SOUTH-WEST MIRAMICHI.


michi near Boiestown lacks boldness, but in the upper portion of the river is very fine. High hills succeed each other, with deep ravines clad with beautiful forests. The varied shades of green on these hillsides is somewhat remarkable, and relieves the scenery of any thing like monotony.

About fifteen miles above Boiestown is a somewhat remarkable cascade on Falls Brook, a tributary stream, the waters of which descend over one hundred feet in a perpendicular From Boiestown, a road forty-five miles long leads to Fredericton, the capital of New Brunswick; and carriages can be obtained for conveyance there. For a long distance the road follows the Nashwaak Valley, and at three miles from Fredericton passes the village and mills of Marysville, owned by Mr. Alexander Gibson, one of the busiest and prettiest places in the Province. The Methodist Church here is a perfect gem in its way, and was built by Mr. Gibson, at a cost of fifty thousand dollars, for the use of his family and employees. It is free to all, however. Immediately opposite Fredericton is Gibson, one of the termini of the New Brunswick Railway; and the best course to take on arriving here is to go up the railway. to Grand Falls, and rest for a day or two before returning home. Persons desirous of really first-class salmon and trout fishing are strongly urged to try this trip.

The Tobique. It is said by some travellers that the River Tobique, a tributary of the St. John, is the most picturesque stream in America. Whether this be entirely true or not, the claim is not made without many good Directly across New Brunswick, in two directions, run great belts of azoic rock. They are convergent, having their apex not far from Vanceboro Station on the European and North American Railway. One belt, that with which we are concerned, extends in a north-easterly direction to the Bay Chaleur. It is along the northern side of this that the Tobique runs; and its picturesqueness is due to the striking shapes into which the silurian rocks were thrown when this great mass of granite and porphyry rose from the cleft earth. The Tobique affords excellent fishing. It is a great spawning-ground for salmon, and the trout in its waters are legion. It is about sixty-three



SECTIONAL MAP OF TOBIQUE RIVER.



miles from its junction with the St. John to the Nictau or the Forks, where the river divides into three branches, each some fifty miles long. Andover Station, New Brunswick Railway, is two miles below the mouth of the Tobique.



TOBIQUE NARROWS.

Here the tourist who is to ascend the Tobique should stop for a day to engage a guide and canoe. These can be hired at the Indian Village, which stands on the point just above where the St. John receives the waters of its great tributary. This Indian Village contains a representation of the story of the crucifixion,—a curious-looking structure of wood; and it will repay a visit by giving an insight into the present way of living of the descendants of as hardy a race of warriors as ever trod the green forests of America. A few simple men and women, without a single trace of the long-faded glory of their nation, they live in this lovely spot in wretched imitation of civilized life. Good trusty guides are the men, strong and active in their canoes, wonderfully adept with the salmon-spear; but every thing like romance or heroism is as completely gone as if it had never existed. They bear their yoke of conquest heavily, and, though unconscious of it, are staggering beneath it to a grave.

The entrance to the Tobique is between a flat island and a flat mainland; but a mile farther on perpendicular walls of rock raise their heads on either shore. The Narrows of the Tobique afford a striking bit of scenery. They are about half a mile long, from fifty to a hundred feet wide, the walls being in some places one hundred and fifty feet high. midsummer the water forms a succession of black fathomless pools with short chutes between them, -at times of freshet, as wild a rapid as one need care to see. A stranger gazing on the torrent that seethes, boils, and dashes against the rocks at these seasons, would scarcely believe that every year, when the waters are at their wildest fury, hundreds of rafts are run through the Narrows; yet such is the fact. And exciting work it is, requiring skill and daring; but in these great requisites no man is more endowed than the New Brunswick woodsman. Rough he may be to look upon; but his heart is as true, and his hand as firm, as those of any mailed knight who ever couched his lance

"For God and his fair lady."

The river valley widens out above the Narrows, and in its windings presents a wonderful variety of scene. Now our canoe seems afloat on some lake shut in by hills; in a moment

a grand passage opens through the wall of living green, and a long vista stretches before us with mountain-tops on the



PLASTER CLIFF.

far-off horizon. Here a snug farmhouse stands by the riverbank, with a homelike look about it; here a rough crag

raises its hoary head against the sky; here long, low lands, here queer-looking round hills, like exaggerated haystacks, make up the landscapes. At twenty-eight miles from the St. John is the great Plaster Cliff, an enormous deposit of red



BLUE MOUNTAIN, TOBIQUE RIVER.

gypsiferous sandstone interstratified with pure white fibrous gypsum. It has a frontage on the river of half a mile. Its height at the point shown in the illustration is one hundred and thirty-five feet. The summit of the rock is worn by the action of the frost and water, so as to give it the appearance of a gigantic ruin to one drifting by it in the evening

twilight. Twelve miles farther up the stream is Blue Mountain Bend. The Blue Mountains have an elevation of sixteen hundred feet above the sea-level. The view from them is very fine. At the Bend is somewhat of a remarkable echo. If a pistol-shot is fired on the shore opposite the red cliff, just below the turn in the river, the report will come back sharp and clear; and then the mountain-gorges will take it up, and it will roll away up the ravines, dying away like distant thunder. No other New Brunswick river presents so striking a scene as those in which the Blue Mountains form a part. Ten miles beyond the Bend is the Riley Brook settlement. Every one who goes up the Tobique should leave the river here, and ascend Bald Head, a peak which rises about five miles to the south, and occasional glimpses of which can be had through the foliage along the river-bank. Nowhere can one get so good an idea of what the wilds of New Brunswick are like as from the top of this mountain; for its commanding position makes it worthy the title. Bald Head is twenty-two hundred feet high, and is almost a complete cone, its summit having about half the area of an ordinary railway-car. The ascent is extremely steep; but the broken porphyry rocks give capital foothold and handhold, when necessary. It can be ascended only on the northern and western sides. On the south and east it is nearly perpendicular for about a thousand feet. It rises from a valley, the elevation of which is about six hundred feet above sea-level; and the rugged summit, sixteen hundred feet overhead, seems almost ready to fall upon the observer. The approach to this valley is by a forest-road; and the glimpses of the mountain-peak through the dense foliage are a never-to-be-forgotten sight. The view from the summit is extremely fine. Far away on the south-western horizon Katahdin's summit stands clearly out against the paler blue of the sky; to the north, a nest of mountains and the grand dome of Bald Mountain; to the west, a tiny patch

of light green, just where the forest and sky meet, marks the top of the mountain in the rear of Grand Falls; to the north-west is a magnificent table-land, covered for four hundred square miles with dense birch and maple forests, a few mountain-peaks breaking the smooth outline of the horizon: to the south, a wide valley flanked by conical hills, behind which range follows range till the eye cannot distinguish the earth and sky. For one hundred miles the Tobique pursues its winding course within the range of vision, and here and there glimpses of its shining surface meet the eye. whole county of Victoria with its million acres, a large part of Carleton, and portions of York, Madawaska, Northumberland, Gloucester, and Restigouche, are within the field of view, and this from a summit so small, that, standing on the northern edge, one can throw a stone a foot in diameter across the mountain-top, and send it thundering down a thousand feet or more on the southern side.

The Nictau, or Forks, is an enchanting spot. A settler has lately gone there, and his chopping and cabin somewhat mar the beauty of the spot; yet it is beautiful still. Three rivers meet here in a deep pool, wherein one may see huge salmon swimming, tall trees throwing their shadow and image upon the water.

The fishing thus far is very good so far as numbers go; but the fish are not large. It is necessary to know where to fish; but this the guides can tell. At the foot of Forbes Island, three miles below Nictau, the writer caught trout on one occasion as fast as he could drop his flies upon the water, using two rods, with another person to take off the fish. He has fished the stream many times, and always had good sport. Of the streams into which the Tobique divides Nictau, the Left-hand branch, or Little Tobique (the geographical Right-hand branch) is the best for trout. The right-hand, or Campbell River, is a favorite resort for salmon. The Mamozekel, or centre branch, is not a very

good stream for fish. It is a strange fact that salmon will only go to the right-hand branch, and white-fish only to the left-hand branch. One-half mile from Nictau, on the Left-hand Branch, is the gelebrated White-fish Hole. There is



GREAT WHITE-FISH HOLE, LITTLE TOBIQUE LAKE.

usually good trout-fishing there. If trout-fishing is all that is wanted, the Little Tobique is the best branch to ascend. Tobique Lake is the source of this branch, a pretty sheet of water famed for its big trout, the flat rock in the centre where fishermen pitch their tents sometimes, and the rocky

dome of Bald Mountain on its southern shore. Bald Mountain is not very difficult of ascent, and the view from the summit is grand in the extreme. From Tobique Lake a portage of three miles leads to Bathurst, or Nipisiguit Lake,



LITTLE TOBIQUE LAKE.

the source of the Nipisiguit, a fine stream for salmon and trout, emptying into the Bay Chaleur. Fishermen frequently ascend the Tobique, and descend the Nipisiguit, or vice versa. It is recommended to any who can spare the necessary time, — say at least a fortnight. No one ever ascends

the Mamozekel for sport. It runs into a perfect nest of mountains, so much alike that it is difficult to tell one from the other. The Campbell River is a rapid, rocky stream, flanked in places by palisades two hundred feet high. There




SCENE ON LITTLE TOBIQUE LAKE.


is good trout-fishing in it, and many salmon are speared there. It is suggested that good casts for salmon might be found at the Falls, six miles up, the Salmon Hole, a mile farther, and at Serpentine Falls, on the tributary of that name, about seven miles beyond the Salmon Hole. The merits of these places in this respect have yet to be tested.

Within a few years the Tobique will have to be struck off the list of streams which with their fishing combine the charm of roughing it; but, until that time does come, it is strongly recommended to tourists who will be satisfied with good fishing and admirable scenery; while, except on the head waters and in a few places in the lower part of the river, the number of fish to be caught is smaller than on some of the trips to be described hereafter, the beauty of the stream, the almost tropical luxuriance of vegetation, the grandeur of the landscape, give it the very front rank among the forest streams of New Brunswick.

Above the Tobique a number of tributaries enter the St. John, but none that need be mentioned here until Grand River, fourteen miles above Grand Falls, is reached. station and telegraph-office is called St. Leonards. Grand River is not much esteemed for its fishing, but is worthy of mention as being a favorite way of reaching the Restigouche, the greatest of all Canadian salmon streams, where forty-pound giants lie waiting for the well-directed fly, and hundreds of sportsmen and sportswomen, from princesses of the blood to poaching habitans, have gained magnificent piscatorial triumphs. It is twelve miles from the mouth of Grand River to the Wagan, a little stream running from the north. A portage of three miles leads to the Wagansis, a branch of the Restigouche. The trip across, or "through the Alders" as it is called, is a little tough at the start; but, when the Restigouche is reached, it is easy enough. when the Restigouche is reached, it is easy enough. The right of salmon-fishing on all the principal streams is held by lessees under the Federal or local Governments. mission to fish is usually accorded to visitors by the lessees. Such of the privileges as are, or become, vacant are sold at public auction at Fredericton. Further information on this point can be obtained from the Crown-Land Office, Fredericton.



EDMUNSTON, N.B.





CHAPTER V.

THE TROUT STREAMS.

DMUNDSTON, the northern terminus of the New Brunswick Railway, is thirty-nine miles from Grand Falls, and five hundred and thirty-six from Boston. It is prettily situated on rising ground, at the confluence of the Madawaska and St. John. Behind the town rise high, wooded hills, forming a background against which the white houses of the village stand out clearly. Viewed from the Block-House Hill, an eminence on the lower side of the River Madawaska, where the British Government in troublous times, now happily forgotten, erected a stronghold the stone walls of which yet remain, Edmundston makes a lovely picture. Entering the village, we find it regularly laid out, but only partially built up according to the street lines, with two or three nice dwelling-houses and a very good hotel. The views from the town and neighboring hills are superb, - on the one side rugged and picturesque, as one would expect the hills and crags to be against whose summits for so many months of the year the winds from the Labrador expend their fury; on the other, clothed with a mellow beauty which gives the scene almost a tropical aspect. A few steps from the centre of the village an irregular rock rises above the roadway, and affords a fine outlook, especially in the evening, when the sun is setting. The St. John, always majestic, moves slowly along to the sea, and for ten miles you mark its course as it passes between rich lowlands and around islands fringed with alder and elm. The gently sloping hills are cleared to the summit, and a half-dozen hamlets nestle at their feet, with here and there a tall church-spire from which the soft tones of the angelus are borne to us on the quiet air. The sombre front of Mount Carmel, nine miles away, contrasts grandly with the rich. blue of the sky; and the long still reaches of water mirror the landscape in every detail. The scene is a hallowed On these fertile shores, then covered with mighty pine-trees, a band of exiles from "the Acadian land" rested after long wanderings, and these are their descendants. whose "homes of peace and contentment" we are looking upon.

Edmundston boasts of little except its scenery to interest the stranger. Yet, if "the proper study of mankind be man," this town and the district of which it is the centre afford a theme well worthy of careful investigation. In some respects the habitan of to-day is just as his ancestors were a century and a half ago. The plain, unvarnished truth is that contact with Englishmen and Americans of the rougher sort has robbed them of much of that noble simplicity of manner which characterized the generation of which only a few white-haired relics remain. Yet now and then we meet one of the old sort, whose kindly face and courteous demeanor stamp him a gentleman. Such as these have a simple code of honor which is refreshing in these days of bonds and registrations, and guaranties and defal-Unable to read or write, they neither give nor cations. expect any other surety of good faith than a promise. They are courteous with a politeness that is never servile, unshaken in their faith in the Church and her teachings, giving freely while they live of their substance for religion

and charity, and, dying, never forget to provide for masses to be said for the repose of the soul. Unfortunately, these fine types of one of the purest-hearted races which ever lived are fast passing away. To those who know well the character of the Acadian French, Longfellow's grand poem comes with peculiar freshness and beauty. Very many of the habitans speak English. It is customary to make much sport of the French spoken by them; but it is not half as bad as it is represented to be. Of one thing one may be certain: if he undertakes to converse in French with a habitan, and is not understood, he may safely conclude the fault is with himself. The Madawaska people may have degenerated; but they have not yet got so low that they can understand the ordinary French of the school graduate.

About five miles below Edmundston, on the Canadian side of the river, is the convent and school of the Sacred Heart, an institution of more than a local fame. The chapel of St. Basil, at the same place, is a very fine structure of wood.

But, beautiful and interesting as its surroundings are, Edmundston's chief claim to the consideration of tourists consists in its being the headquarters of the great fishingtrips of the Upper St. John. A reference to the large map published herewith will show, that, within a short distance of Edmundston, three considerable tributaries enter the St. John: these are the Madawaska, at the mouth of which the village is situated, Green River, nine miles below, and Fish River, twenty miles above. Several smaller branches of the St. John will also be noticed; but it is proposed to describe only the larger streams and lakes. tributaries of the St. John above Grand Falls there is generally very good trout-fishing. Salmon cannot at present ascend above the Grand Falls; but when the Dominion Government build, as they propose, a fishway through the canal at the great cataract, the upper water of the river will


ON THE ST. JOHN RIVEP.

become a famous salmon-ground. Fishermen who desire to take salmon will find ample directions where in a former chapter.

The largest fish taken in the Upper St. John is the toque, or toledi (which, by the way, some claim are the names of distinct varieties of fish). The average weight of these is from fifteen to twenty-five pounds. Occasional specimens are taken weighing thirty-five pounds. They are shaped somewhat like a salmon, and marked somewhat like a trout; are good eating, though a little coarse. not take the fly, but are speared, or taken by trawling. whitefish (pointu noir) is also found abundantly here. are a beautiful fish, weighing from half a pound to a pound. They smell exceedingly like a cucumber, and, when cooked and eaten fresh from the water, are, in the opinion of many, far superior either to trout or salmon. When large, they are speared, but generally are netted. They take neither bait nor the fly. Trout are innumerable, and of all sizes, from the little brook-trout of an ounce weight to magnificent six and seven pounders. If it is possible to become surfeited with trout-fishing, here one may be. Although, as everywhere else, skill counts for much, and secures geherally the best prizes, any person, no matter how awkward he may be with the rod and line, is certain of good sport if he have a good guide. Nearly all the "trips" can be made by ladies without discomfort or even inconvenience The ordinary means of locomotion is the log canoe or peroigue (pronounced pe-roig). This will carry three persons, including the guide and their camping fit-out. It is better for each person to have a canoe. French guides can be procured for one dollar per day. They will furnish the canoes, blankets for their own use, plates, &c., and can generally supply a few simple "cooking-tools," as their phrase is. The fisherman must provide the tent, his personal outfit, and the provisions. Some persons prefer Indian guides. Their



ON THE ST. JOHN RIVEP.




charge is about the same. They generally use birch-bark canoes. These are much lighter, and generally more graceful, than the peroigue, and quite as steady in the water; but the latter are stronger. Large parties are recommended to take a batteau, - a wide boat with pointed ends, well adapted to carry heavy loads, and run rapids. In such a case canoes ought to be taken; but so many will not be required as in cases where the baggage of the party is transported in them. No directions can be given as to the quantity of provisions to be taken. Of the "staples," pork, potatoes, tea, and flour, - the guide will tell about how much will likely be required. In the matter of "incidentals each person must consult his own taste and the space at his disposal in his canoe. A few simple articles not strictly necessaries will be found to come in play very well, such as pickles, coffee, condensed milk, sugar, cheese, and one or two other things which a glance around a grocerystore will suggest. It is prudent to take some good liniment on such a trip, something good for internal as well as external use, the change in the manner of living often rendering something of the kind very valuable. In the matter of tents, the best is none too good, if it be not too heavy and complicated; but a square piece of cotton will do very well in the absence of any thing more elaborate. Indeed, if one has good health, a good long cruise may be made without taking any shelter; for the guide can easily extemporize one; and, if the worst comes to the worst, a bed on the ground before a huge fire, with nothing between you and the stars, and little more between you and mother-earth, will bring pleasant dreams and a sure appetite for breakfast. Every one of a party ought to have two good woollen blankets and a rubber one. They can manage with less, however, very comfortably, In the absence of rubber blankets, a piece of oiled canvas will be found serviceable for the protection of clothing and provisions in case of rain.

In the matter of clothing, each must consult his own convenience as to quantity. Any strong material will do. Woollen socks are much the best kind; and, whatever else you leave behind, take at least one extra pair of these. Low shoes are preferable to boots, as they let the water out; for wet feet and fishing are inseparable. Therefore a pair of stout leather slippers, to be worn in camp at night, are a source of great comfort. As this book may fall into the hands of those whose fishing expeditions have never led them far away from settlements, the above suggestions are made, not as covering every thing needed on a long trip (for many things are required which are not mentioned, and your guide will see that you do not forget them), but simply as hints to secure comfort. Novices ought to remember that towels do not grow on alder-bushes, nor is soap to be picked up on the beaches.

Good guides can be obtained at Andover, Grand Falls, or Edmundston without difficulty. It is not usually necessary to engage them in advance; but, if requested, the hotel-keepers at any of the towns will do so.

The FISH River or Eagle Lakes. This trip is wholly within the State of Maine. Fish River, as before mentioned, enters the St. John about twenty miles above Edmundston, and at its mouth is the pretty little village of Fort Kent. The scenery in the neighborhood of Fort Kent is very picturesque: the hills are higher and more conical than lower down the river, the islands more numerous, the river more winding, and its banks closer together. Fish River drains a series of eight lakes, and the fishing-trip may be all down stream. Guides and canoes had better be arranged for at Edmundston, and sent up the St. John to Frenchville, a most beautiful spot five miles from Edmundston. From Frenchville a portage of five and one-half miles leads to Long Lake, the source of one of the branches of Fish River. This point is seventy-five

miles by water from Fort Kent, or ninety-five from Edmundston. A direct course down stream will pass through Mud Lake, Cross Lake, Square Lake, and Eagle Lake. The shores of Long Lake are largely settled: the others are yet



NEAR FRENCHVILLE, ME.

in a wilderness state. The scenery is very beautiful, and there are many quick runs of water which give a life and zest to canoeing. Fishing is very good,—not perhaps entirely equal to what it is in some other streams, but on the whole well worth going for. When the head of Eagle Lake is

nolou ow for

of a the led

are for our as hat

ked

or ary ep-

is fore ove age fort fore

ore oser the loes up

iles five e of five reached, two routes present themselves to the fisherman. He may either continue down the lake to the mouth of the stream, or ascend the West Forks through Upper Lake to Eagle or Portage Lake (a distance of about forty miles), whence a short carry will take the canoes into the Little Machias, a tributary of the Aroostook. It follows also, as a matter of course, that Fish River may be reached from the Aroostook; and as a matter of fact very many parties go that way. Formerly by way of Houlton, and thence by stage forty-five miles to Presque Isle; now the route preferred is by rail over the Aroostook branch of the New Brunswick Railway.

Green River is a tributary of the St. John, entering the

main stream from the east, about nine miles below Edmuudston. Excepting its extreme head waters, it lies wholly within New Brunswick. It is a large stream, and takes its name from the color of the water, which is so marked as to be observable for some distance after its junction with the St. John. There is a railway station at the mouth of Green River; but it is better, under existing arrangements, to go to Edmundston, and there make preparations to ascend the stream. If a party of ladies and gentlemen are travelling together, and a few hours' fishing is all that is wanted, a very pleasant way to spend a couple of days is to drive from Grand Falls to Edmundston (the distance is thirty-eight miles), and stop for a little while to fish at the Lower or First Falls of Green River. These Falls are reached by a road about a mile long, which leaves the main highway at Green River Station. In ordinary seasons one is sure to have very good sport, and, if the time is very favorable, fine large trout may be taken here. Canoes can be obtained at the Falls for a sail up the stream; and altogether a pleasant time may be had if the materiel for a picnic is taken along.

highway enables the tourist to see the many beautiful landscapes much better than he can from the railway train, for

BRUNS ort Kent Caribou SOALE OF MILES

MAP OF EAGLE OR FISH RIVER LAKES.

Railway Stations and Telegraph Offices marked thus: - St. Leonards. Highways

prelew the ndolly its s to the een go the ling d, a rom ght irst oad


een

ery out alls nay The ndfor

an. the to

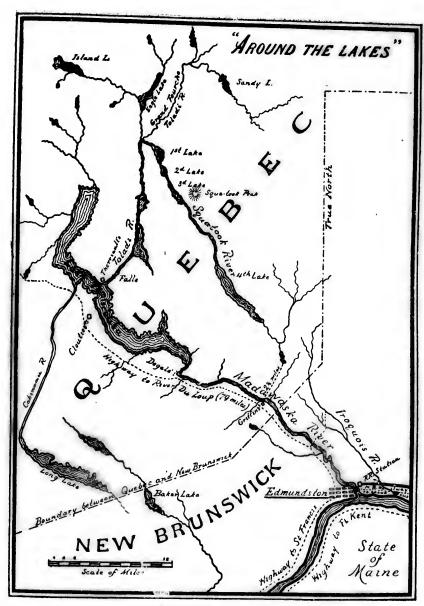
es), ttle as a the

> go by



the reason that the former runs for the most part nearer the river than the latter. It is well worth while, for those who live in cities, or whose ideas of a country road are derived from occasional jaunts through the farming districts of the New-England States to spend a day in leisurely passing through a part of this Madawaska country. Nowhere will they see more beautiful landscapes, and nowhere, at least in North America, a quainter people. One thing is especially noticeable: the habitan always shows deference to strangers. If he meets them in a narrow place in the road, his anxiety to make the passing easy for them, no matter at what inconvenience to himself, is so intense as sometimes to be amusing. If you meet a troop of children returning from school, no matter in what sport they are engaged as your carriage passes, the little folks, girls and all, become quiet, and the hats are doffed with an easy grace a city swell might envy. You may shower upon them the most execrable French, or with gestures, and the half-dozen French words everybody knows, endeavor to carry on a conversation, the habitan will never betray his amusement or astonishment even by a smile, but will answer you in his own language, even though he repeats what he has to say in English. As you pass a wayside brook, you will see a party of buxom women washing their clothes beside a great fire, and, in lieu of using a washboard, pounding each article with a short, flat piece of wood. So primitive are all the domestic appointments, that, were it not for the telegraph lines by the roadside and the railway track not far away, one would almost think he had been transported back to his grandfather's If the party drive up from Grand Falls, they had better go on to Edmurdston. About two miles above Green River Station a large cross stands by the roadside. The view from this point up river is beautiful beyond description. The late Hon. Joseph Howe declared it to be the finest in all Canada. If it is not proposed to extend the drive any farther up river, the return to Grand Falls should be by the Western or United States shore of the river, passing through the smart little village of Van Buren with its mills and immense starch-factories.

Those who propose to ascend Green River should go by train to Edmundston, and, putting the camping-kit into an express-wagon, drive to Albert's on Green River, about twelve miles from the mouth of the stream. A road across the country makes the distance from Edmundston to Albert's about eight miles. It passes over some lofty hills, from one of which the whole course of the St. John, for forty miles, lies with the range of view. Canoes can be obtained at Albert's, and guides as well, generally: nevertheless, it is advisable to guard against disappointment by making inquiries at Edmundston as to the likelihood of getting them, and, if it appears doubtful, to take them from there. Good fishing begins immediately, the trout increasing in size as you ascend the stream. You can catch just as many as you wish. The writer and two others, while drifting down the first four miles above Albert's, took twentyfive dozen fine trout in three hours. A gentleman who visited Green River lakes in the summer of 1879 says that the catch of trout was so large, that he and his companions discontinued fishing, as "it seemed wasteful to kill more than we could carry away. As it was, we took half a canoe-load, and might easily have filled it." There is this difference between Green River and most other streams: in the former, one can take trout anywhere; in the latter, unless one has a good guide, he may have very poor sport. It is twenty miles from Albert's to the Forks. The righthand branch (the left going up) leads to the lakes, and affords the best fishing. Very large trout, whitefish, and toledi are taken here. The lakes are four in number, the first three being about the same size, - say two miles long by a mile wide. The fourth lake is smaller. There are no



ŝ


e n

y to ıt SS 1s, þr bе ry of m sas ty-10 \mathbf{at} as re a is in r, t.

tid
id
id

ıg 10

SECTIONAL MAP.



dangerous rapids on Green River. The scenery is picturesque. High hills shut in the river for most of its course, which is very winding, affording an ever-changing panorama of islands, ravines, and noble forest-crowned summits. The clear limpid water, the smooth, curved, gravelly beaches, the hundred shady nooks where the living green can scarcely be distinguished from its reflection in the water, and above all, the fish, so plentiful that no sportsman is so poor as not to have good luck, form a combination of attractions hard to be resisted.

The Temiscouata and the lakes connected with it hold out the greatest attractions to sportsmen, or tourists in search of the beautiful. The attention of the reader is directed to the sectional map, and he is asked to note the position of Edmundston. He will observe that the Madawaska River is the outlet of a large lake, Temiscouata, a sheet of water twenty-eight miles long, with an average width of five miles. On the eastern shore is the mouth of the Toledi, which river, at seventeen miles from Temiscouata, divides into three branches; the west branch draining two very considerable lakes; the centre or Grande Fourche also getting its water from lakes; and the east branch or Squatook flowing through a series of lakes, and in a line nearly parallel to Temiscouata, one of its branches taking its rise in a little sheet of water only two and one-half miles from the Madawaska River, at Griffin's, sixteen miles from Edmundston. The Toledi and its tributaries flow through country yet in a state of nature; so that not only do the streams and lakes teem with fish, but game of all kinds, from the lordly moose to plump partridges, abounds on the hillsides. Mr. Levite Thertiault, M.P.P., who has a summer residence at the mouth of the Toledi, informed the writer that in the fall of 1879, while drifting down the stream in his canoe, from the first Toledi lake to the mouth, a distance of eight miles, he saw four bears and

two caribous. Very few persons visit these waters in the summer for hunting, although many do for the sake of the fishing. The reason of this is easily understood. The class of visitors has largely consisted of young men out



SCENE ON MADAWASKA.

for a short holiday, young fellows with crude notions of fishing, and none at all of hunting. Now and then some sportsman in the true sense of the word finds his way there, and enjoys a few weeks of as thorough forest life as he could get in the most retired fastnesses of the Rocky

Mountains. In 1879 the Hon. W. W. T. of Portland, Me., took his degree of K.R. (Knight of the Rifle) by a skilful shot on the shores of the Fourth Squatook Lake, which brought to his feet a gigantic black bear. Mr. McD., a high State official at Ottawa, owns three lakes in Quebec, where he "cultivates" trout for his private fishing. He was tempted two years ago to visit the Toledi, and try his skill there, and now his carefully protected lakes miss their own when summer comes; for he is away on these forest-locked lakes and streams.

f

If one, on arriving at Edmundston, only has a day at his disposal, and wishes to spend that upon the water, it is recommended that he confine himself to the Madawaska River. A very pleasant course to adopt, when there is a party of two or more, is to send the canoes up the stream, and drive in a carriage to the place of meeting, and there picnic. The sail home in the evening will be most delightful, and very good fishing can be had. The Madawaska is a large and very beautiful stream. It consists, for the most part, of a succession of deep pools separated by short rapids, but none of them rough enough to make even the most nervous feel timid, if we except what is called the Little Falls at Edmundston, which, however, it is not necessary to pass. In many places the clearings reach the river-bank; but for the most part the trees along the shore are standing, and give the landscape all those lights and shadows and clear mirroring of the foliage which render river scenery in the forest so enchanting. Words cannot do justice to the quiet enjoyment of an evening spent in this way. It may be true enough that

"Atra cura post equitem sedit;"

but the grim spectre has never learned how to follow a swiftly gliding canoe when the peace of a summer sunset rests upon nature, and no sound breaks the stillness but the murmur of the rapids and the even-song of the birds. Does poetry delight you most, then you will find a rhythm in the motion of your little craft and the beat of the wavelets on yonder beach that the masters of the pen can only feebly imitate; are you an artist, then see how Nature has pictured herself in that deep pool where every detail of the landscape is reproduced, but softened, and made more beautiful even than the reality. But if you are not of this sort, but only a practical fellow who would like a nice trout for breakfast, then let your flies drop just opposite where that little brook trickles down the bank, and, my word for it, before the canoe has floated by, you will get one.

For a trip of less than a week's duration, the canoes should be sent to Cloutier's, a wayside inn twenty-eight miles from Edmundston, and nearly opposite the mouth of the Toledi. Unless it is intended to make Cloutier's the headquarters for the trip, and return there every night, a full camp equipment ought to be taken along. Having proceeded to Cloutier's in carriages, the party will set off at once across Lake Temiscouata, to the mouth of the Toledi. Here is the best place to take whitefish to be found in the maritime provinces of Canada, two hundred and eighty-five barrels of these having been taken at the time of the fall run in 1878. About a mile from the Temiscouata are the Falls of the Toledi, around which canoes have to be carried when ascending the stream. Above this point an uninterrupted stretch of smooth sluggish water extends to the Forks, a distance of sixteen miles. As a general thing, there is not very good fishing in localities similar to this; but the Toledi is somewhat exceptional, and very nice trout can be taken at the points where small spring brooks contribute their waters to the main stream. Owing to the calmness of the water, a canoe can be propelled along this part of the journey with the paddle alone, and about a day will be occupied in making the distance. At least another day should be spent at the Forks in fishing, which is very excellent there at all seasons. From the Forks to Edmundston is about a day and a half's journey when the wind is favorable. Parties consisting of gentlemen only ought to ascend either the West Branch or the Grande Fourche. Both afford excellent fishing: the latter perhaps the best, especially above the Big Jam, which is about a mile from the junction of the streams. The current will be found quite rapid, and progress will have to be made by "poling." This is the invariable method of propelling a canoe against rapid water. If there is one canoeman, he stands in the stern of the canoe, and shoves it along with a pole about ten feet long. This is very easy to write; but the thing itself is not so easy to do, as many a novice who has found his first attempt followed by an ignominious tumble into the water can testify. The skill with which the French or Indian guides will force their loaded canoes up foaming rapids, their quick judgment to seize any little advantage offered by a projecting rock below which there is ever so slight an eddy, the grace with which they preserve their balance when the pole loses its hold on the slippery rocks, are really remarkable. It may be well, perhaps, to say here that there is little or no danger in canoeing on these streams. As a general thing, in those places where the water is deep enough to make a fall into it perilous, nothing but the grossest carelessness will lead to an overturn. The writer has gone many hundred miles, in his canoe, and up and down as rough bits of water as are generally considered navigable by craft of any kind, and has never known an accident to happen more serious than an occasional wetting resulting from carelessness. little danger is there, and the chances for undue exposure are so slight, that ladies frequently make some of the longest and most difficult fishing-trips.

Around the Lakes. This is a favorite trip, and justly so. Edmundston is the starting-point, and the course


is up the Madawaska to Griffin's, a distance of sixteen miles. From this point a portage of two and a half miles to the east leads to a small sheet of water known as Beardsley or Mud Lake. Oxen can be obtained at Griffin's for the transportation of the *impedimenta* and canoes over this road: and, if he meets with no drawback, the fisherman ought to "boil the kettle" the first night on the shores of Fourth Squa-took Lake, twenty miles in a direct line from Edmundston by land, but nearly one hundred by water, and down stream all the way. To those who have never sailed down rivers and lakes through miles of forest, it is useless to try to describe the glorious trip; to those who have, it unnecessary: but, entre nous, it would be impossible any way. There is something about it which cannot be put on paper, or on canvas either. Here is a catalogue of the attractions, —a hundred miles of noble lakes and beautiful rivers, forests abounding in game, waters teeming with fish, hosts of wild fowl, and lovely scenery. From the top of Squa-took Peak, a conical hill which rises from the shore of the Third Lake, an excellent idea can be obtained of what a Canadian forest is like. About three hundred square miles lies within the field of vision; and everywhere, except on the western horizon, where a line of light green shows the settlements on the west of the Temiscouata, or where some lake or stream glistens in the sunlight, is unbroken forest. From Squa-took Peak the forest reaches for two hundred miles to the east, south-east, and north-east, without a break, or as far as from Boston to the head of Lake Champlain in a direct line. The trip around the lakes can be made in four or five days; but it is better to take a longer time, halting to ascend some of the tributary streams, or the main Toledi itself, when the Forks are reached. A tourist with only four or five days at his disposal is recommended to select some of the other routes herein spoken of.

From all these excursions the return to Edmundston is in canoes. Every part of them may be made by water, except the portages; but it is preferable to begin some of them, as has been recommended, in carriages. The reason of this



SCENE ON SQUA-TOOK.

is, that the rate of progress up stream is somewhat slow, except the water be sluggish, as it rarely is; and, besides, a drive through this country in any direction gives a pleasing variety to a holiday. On the lakes many a pleasant sail may be had when the wind is favorable. Sometimes it is



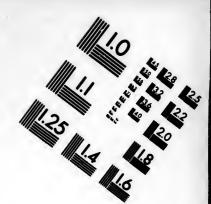
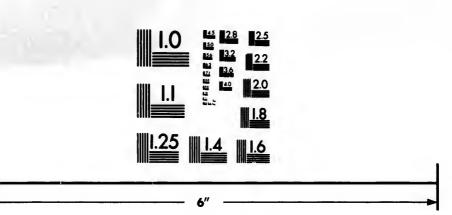


IMAGE EVALUATION TEST TARGET (MT-3)



Photographic Sciences Corporation

23 WEST MAIN STREET WEBSTER, N.Y. 14580 (716) 872-4503

STATE OF THE STATE



safe to hoist a sail in a single canoe. Indians often stand a spruce bush in the bow of their "barks," which sit almost upon the surface of the water, and fly along at great speed before a wind dead astern. If a little improvised yachting



IN CAMP ON SQUA-TOOK.

is wanted, it can be had with safety by securing two or three canoes side by side, but a little distance apart, which can be easily done by means of the "setting-poles," and extemporizing a sail out of a blanket. As a general rule, however, persons unaccustomed to canoeing had better not experiment at novel means of locomotion. Trust the guides. Avoid attempts at assistance in seemingly difficult places, unless asked for it; for what appears to a novice an unlooked-for and somewhat perilous emergency is altogether likely to be nothing at all out of course, but only one of the ordinary incidents of canoeing, and entirely free from risk of any kind. With these few parting words of advice, this imperfect account of the fishing-trips of the Upper St. John must be brought to a close.





CHAPTER VI.

PLACES OF INTEREST TO TOURISTS.

T. JOHN. — When one speaks of St. John, New Brunswick, he must be understood as including not only the municipal district called by that name in law-books and legal proceedings, but the city of Portland and the suburbs of Fairville and Simonds as well, which merge into it. These two cities and

their immediate surroundings contain a population of about fifty thousand people, — all of whom are commonly spoken of as residents of St. John, although the inhabitants of the city

proper do not number more than half that figure.


Being the principal city in the Canadian maritime provinces, St. John is the objective point of all the railway routes east of Bangor. Fast trains,—one of which, "The Flying Yankee," makes the trip between Boston and St. John in about fifteen hours, connecting at Vanceboro' with trains for Fredericton, St. Andrews, St. Stephen, Woodstock, Houlton, and all points in northern Maine and north-western New Brunswick. At St. John a new cantilever bridge, now in course of construction, will very shortly enable connection to be made with the Intercolonial Railway running east to Halifax, and the north shore of New Brunswick, thereby avoiding the present troublesome ferry transfer. Passen-

gers for St. John will also be landed on the city side of the harbor by means of this bridge.

St. John is well provided with hotels, notably the Royal, the Dufferin, and the new Victoria, enjoying a good reputation for the comforts they afford guests. Here most tourists come, no matter what is their particular destination "down East." It is a sort of distributing point for travel; but its surroundings are so attractive and interesting, that many visitors make it their summer headquarters.

If you ask a resident of St. John what its chief attraction is, he will probably tell you that it is its delightful climate: and however much a visitor may differ with him, and place in the foremost place the charming scenery to be found within a radius of a few miles, it cannot be denied that St. John summer weather is thoroughly enjoyable. Every one has heard of the famous Bay-of-Fundy tides. These at St. John rise and fall a distance of thirty feet, and this ceaseless ebb and flow seems to produce atmospheric influences which temper the heat of the summer days. An oppressively warm day is an exceptional occurrence; and when one does occur, as the sun goes down the temperature goes with it, and the evenings and nights are deliciously cool, the air being laden with "the odor of brine from the ocean." tarily the city is highly commended. The citizens boast that at least once in twenty-four hours the winds sweep out over the ocean every breath of impure air which has gathered in the city during the day. Persons whose physical health requires strong, pure air, and a moderate temperature, find a summer in St. John very beneficial.

Overlooking the cities, the harbor, and the bay, rises a steep hill, known as Fort Howe at its western extremity, and as Mount Pleasant where it falls away to the east. From this elevation the finest view of St. John and its surroundings can be obtained. Fort Howe now consists of a few antiquated cannon and a dismantled observatory; but



CASTLE HOTEL, ST. JOHN. (Now in course of erection.)

time was when it was the scene of all the merry life of an English garrison, and there yet remain many evidences of the days of military occupation. With one spot, an old and long unused well, a pleasant memory is associated; for as she stood beside it, bare-armed and bare-headed, the rosy "daughter of the regiment" won the heart of William Cobbett, then a soldier in the Fifty-fourth Foot, afterwards one of the most powerful of English writers. He himself has told the story in his graceful way.

Mount Pleasant is the suburban home of some of the wealthiest business-men of the city. It is crowned by the splendid grounds and mansion of Robert Reed, about being converted into an hotel, which for pleasantness of situation, and extent and interest of prospect, will be almost unrivalled.

Within the limits of the landscape and sea view, which this elevation overlooks, are many things of interest. On the southern horizon, "the far blue hills" of Nova Scotia are to be seen, trending southward until they are lost to view, and only the sea line bounds the range of vision. Portland lies at the foot of the hill, and beyond Portland, St. John; while the centre of the scene is made up of the harbor with its white-winged ships and busy steamers. Partridge Island guards the entrance to the harbor; and beyond it vessels of all sizes, from the ocean-steamer to the fishing-smack, from the full-rigged ship to the puffing tug, may be seen coming and going over the waters of the bay.

All visitors to St. John drive out to the suspension bridge to see the falls, the "reversible cataract," of which an American humorist has written most amusingly. The St. John River, which a few miles from its mouth widens into a spacious bay, makes its exit to the sea through a narrow channel between high walls of limestone. The depth of the water here is very great, the soundings showing over seven hundred feet in some places. Where the passage between the rocks is narrowest, a ledge extends across the channel,

and over this the river falls, the height and direction of the plunge being determined by the state of the tide. At low tide the fall is down-stream, at high tide it is up-stream; and at a time between the two, there is no fall at all, and vessels pass up and down with perfect safety. The highway suspension bridge crosses below the falls, and the view from it is excellent. The new railway cantilever bridge lies nearly parallel to the suspension bridge.

The surroundings of St. John are very picturesque, and several days could be enjoyably spent in driving over the country roads. Numerous suburban villages are within easy reach; and some of them, notably Rothsay, are very beautiful. Along the shores of the Kennebeccasis, or the seacoast, or out among the lakes and hills to the east, are many points of interest. There is a good beach for sea-bathing within a short distance of the city, and many places are within easy reach where a day's good stream fishing can be had. yachting-parties, the channels among the islands in the bay, or, perhaps better still, the magnificent reaches of the St. John River, offer many inducements; and yachts can be hired without difficulty. For a short sea-voyage, nothing can be better than a trip across the bay to Digby and An napolis in the steamers of the Nova Scotia Line, which go over and back in a day. For a short country visit, there is Clifton (the great strawberry headquarters), Sussex Vale, Hampton, and other charming places. For a longer one, there is picturesque Cape Breton away to the east. Indeed, as a headquarters for tourists who want to spend a holiday where they can have variety in their pleasures, and see something new every day, it is difficult to name a place better adapted than St. John.

In 1877 St. John received its "baptism of fire," when half the city was laid in ashes, and twenty million dollars' worth of property destroyed. The work of rebuilding has proceeded rapidly, and for the most part a very excellent class of structures has replaced those destroyed. Among them is the custom-house (said to be one of the finest in the world), the post-office, the city building, some of the banks, and nearly all the churches: some of the latter are worth a visit; and most tourists go to see Trinity Church, on the walls of which are hung the Royal Arms which in old Colonial days adorned the Council Chamber of the old Town House in Boston. A story is told of them, that they once had a place on the walls of Trinity Church, New York, and were saved from that building when it was destroyed by fire. They have ornamented old and new Trinity, St. John, for nearly a hundred years.

From St. John, the trains of the New Brunswick Railway afford a means of reaching Fredericton, the capital of the Province, built on the river's bank some eighty-five miles from the sea.

Fredericton. — Fredericton has direct connection by rail with "Bangor, and all points west," by a branch line of the New Brunswick Railway at Fredericton Juncton, where passengers from the West for Fredericton change cars. With its suburbs, Fredericton can claim a population of nearly ten thousand people. It is beautifully situated on a level plain, flanked by gently rising hills, the river sweeping before it in a magnificent curve. "The Celestial City" is the name by which the provincialists call their capital, — whether because of the beauty of its location, the superexcellence of the people, or both or neither, deponent saith not; but it is a pretty place, and worth a visit of a day or Its strong points are its elm-trees and its flowergardens, both of which attain remarkable excellence. Many of the streets are completely shaded by the tall elms which the residents of the last generation thoughtfully planted; and the example of these worthies is being so generally followed, that, in a few years, the city will be a perfect mass of foliage.

Fredericton has a tree-embowered cathedral; a university

the ow m;

nd

ay om ies

ind the asy ful.

or nts

asy For ay, St.

be ing In go

is ile, ne, ed,

lay see ace

alf rth ro-

of

building, situated on the hillside, and commanding a magnificent river view; the Parliament Buildings, a new and handsome Gothic structure of grayish freestone; the Government House, a large stone building in the centre of fine grounds; a well-equipped normal school, and other places of interest.

The suburban drives are many and very attractive. One of them, known as "the old road," discloses such extensive and beautiful vistas of scenery, wherever a break occurs in the densely shady foliage, that many tourists pronounce it unsurpassed.

Fredericton has lately been provided with a fine system of water-works, which meet an objection heretofore made by visitors, who complained, and not without reason, that the water from the wells was not wholesome. It has now one of the finest systems of artificial supply. The city has several good hotels, chief of which are the "Barker" and the "Queen."

Passengers from Fredericton can go up the St. John Valley by the New Brunswick Railway, which has a branch line from Gibson, a village on the eastern branch of the river, opposite the city.

St. Andrews. — St. Andrews, situated on Passama-quoddy Bay, is the coming watering-place. It is charming in situation, easy of access, and altogether one of the best adapted places for a summer resort along the whole Atlantic Coast. Passengers for St. Andrews change cars at Vanceboro', and take the train going south. The town itself is a quiet little place of, say, three thousand population. It was once the headquarters of a great West-India trade, but the days of its commercial greatness are past; although its inhabitants fondly hope it will one day become one of the winter ports of Canada. When this does happen, the prettiest place on the coast will be spoiled, from the tourist's point of view; although there will yet remain the spacious bay, the

scores of islands great and small, the rivers and lakes where trout innumerable await the angler.

The popularity of St. Andrews as a pleasure resort is annually increasing. Many distinguished Canadians have summer-residences there; and the Hotel Argyll, built especially for the accommodation of tourists, has achieved a wide and enviable notoriety.

For bath, boating, yachting, and the other recreations of a summer holiday, St. Andrews is unsurpassed. The old town itself is a pleasant place in which to pass a summer. Its level streets, its delightful country walks and drives, and the general air of restfulness which is over the whole vicinage, are conducive to the thorough enjoyment of those who make their holidays a genuine recreation.

Passamaquoddy Bay is a splendid land-locked basin, with an area of about one hundred square miles. The West Isles shelter it from the sea outside, and make it almost like a lake. It is a famous place for fishing; and here are caught by millions the little herring, which, in tin and oil, are given to the world as sardines. Around the shores are many interesting villages; and at the principal entrance to the bay is Eastport, a town well known to all who travel down East by water. The St. Croix River empties into the bay, and forms for its entire length the international boundary. Upon its banks are situated the important and very thriving towns of Calais and St. Stephen. These two places have connection with St. Andrews by rail or by steamer. In every respect that can be suggested, the situation of St. Andrews as a summer resort is favorable; and its future popularity would seem to be assured.

nd ovne of

ig-

ne ve in it

of by he ne

hn ch he

nd


ng est tic eeis

its he iti-

It

he

A pleasure trip to any one of the delightful spots described in this work will be greatly enhanced by a reliable Guide. The Pathfinder Railway Guide is the official publication for New England, Canada and the Provinces, and contains full time-tables and a large number of maps. Address—Pathfinder, Boston.



W. H. HERBERT, Proprietor. ST. ANDREWS, N. B. HOTEL ARGYLL, - W. Sca. side Resort. The Favorite Resort of the Provinces. The Great Sca-side Resort.

