

CIHM/ICMH Microfiche Series.

Ø

CIHM/ICMH Collection de microfiches.

6



Canadian Institute for Historical Microreproductions / Institut canadien de microreproductions historiques



#### Technical and Bibliographic Notes/Notes techniques et bibliographiques

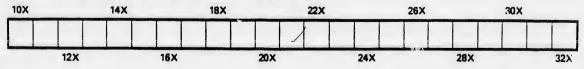
The Institute has attempted to obtain the best original copy available for filming. Feetures of this copy which may be bibliographically unique, which may alter any of the images in the reproduction, or which may significantly change the usual method of filming, are checked below.

1

L'Institut a microfilmé le meilleur exempleire qu'il lui a été possible de se procurer. Les détails de cet exemplaire qui sont peut-être uniques du point de vue bibliogrephique, qui peuvent modificr une image reproduite, ou qui peuvent exiger une modification dans le méthode normale de filmage sont indiqués ci-dessous.

-	Coloured covers/		Coloured pages/	
	Couverture de couleur		Peges de couleur	
	Covers damaged/		Pages demeged/	
	Couverture endommagée		Pages endommagées	
-	Covers restored and/or laminated/		Pages restored and/or laminated/	
	Couverture restaurée at/ou pelliculée		Pages resteurées et/ou pelliculées	
	Cover title missing/		Pages discoloured, stained or foxed/	
	Le titre de couverture manque		Pages décolorées, tachetées ou piquées	
-	Coloured maps/		Pages detached/	
	Certes géogrephiques en couleur		Pages détachées	
.7	Coloured ink (i.e. other than blue or bleck)/	57	Showthrough/	
<u> </u>	Encre de couleur (i.e. autre que bleue ou noire)		Transparence	
7	Coloured plates and/or illustrations/		Quality of print varies/	
-	Planches et/ou illustrations en couleur		Qualité inégale de l'impression	
-	Bound with other material/		Includes supplementary meterial/	
	Relié avec d'autres documents		Comprend du matériel supplémentaire	
7	Tight binding may cause shadows or distortion		Only edition aveilable/	
	along interior mergin/ Lareliure serrée peut causer de l'ombre ou de la		Seule édition disponible	
	distorsion le long de la marge intérieure		Pages wholly or partially obscured by errata	
_	Biank leaves added during restoration may		slips, tissues, etc., have been refilmed to	ſ
	appear within the text. Whenever possible, these		ensure the best possible image/ Les pages totalement ou partiellement	
	have been omitted from filming/ Il se paut que certaines pages blanches ajoutées		obscurcies par un feuillet d'errete, une pelure, etc., ont été filmées à nouveau de facon à	
	lors d'une resteuration apparaissent dans lo texte,		obtenir la meilleure image possible.	
	mais, lorsque cela était possible, ces pages n'ont pas été filmées.			
-	Additional comments:/			
-	Commentaires supplémentaires:			

This item is filmed at the reduction ratio checked below/ Ce document est filmé au taux de réduction indiqué ci-dessous.



The to th

> The pose of th filmi

Origi begii the i sion, othe first sion, or ill

The shall TINI white

Map diffe entin begi right requi The copy filmed here has been reproduced thanks to the generosity of:


Douglas Library Queen's University

The images appearing here are the best quality possible considering the condition and legibility of the original copy and in keeping with the filming contract specifications.

Original copies in printed peper covers are filmed beginning with the front cover and ending on the last page with e printed or illustretad impression, or the back cover when eppropriete. All other original copies are filmed beginning on the first page with e printed or illustrated impression, and ending on the lest page with a printed or illustrated impression.

The last recorded frame on each microfiche shall contain the symbol → (meaning "CON-TINUED"), or the symbol ▼ (meaning "END"), whichever applies.

Maps, plates, charts, etc., may be filmed at different reduction ratios. Those too large to be entirely included in one exposure are filmed beginning in the upper left hand corner, left to right and top to bottom, as many frames as required. The following diagrams illustrate the method:



L'exemplaire filmé fut reproduit grâce à la générosité de:

Dougias Library Queen's University

Les imeges suiventes ont été reproduites avec le pius grand soin, compte tenu de la condition et de le netteté de l'exempielre filmé, et en conformité avec les conditions du contrat de filmege.

Les exempleires origineux dont la couverture en pepier est imprimée sont filmés en commençant per le premier pist et en terminant soit par la dernière page qui comporte une empreinte d'impression ou d'illustration, soit par le second piet, selon le ces. Tous les autres exemplaires origineux sont filmés en commençant par la première page qui comporte une empreinte d'impression ou d'illustration et en terminant par la dernière page qui comporte une telle empreinte.

Un des symboles suivants apparaîtra sur la dernière image de chaque microfiche, seion le cas: le symbole → signifie "A SUiVR<sup>2</sup>", le symbole ▼ signifie "FIN".

Les cartes, pianches, tabieaux, etc., peuvent être filmés à des taux de réduction différents. Lorsque le document est trop grand pour être reproduit en un seui cliché, il est filmé à partir de l'angle supérieur gauche, de gauche à droite, et de haut en bas, en prenant le nombre d'Images nécesseire. Les diagrammes suivants ~ illustrent la méthode.



1	2	3
4	5	6


ails du difier une nage

rata )

elure.







# Tents, Flags, Awnings,

CASERO

# CAMP FURNITURE

203 (iold and Silver Medals and First Prizes, at leading Exhibitions in various parts of the World, testify to our superiority.

# Cole's National Mfg. Co.

SEND STAMP FOR CATALOGUE,

Copley,

Ottawa.

160 SPARKS STREET, OTTAWA.

Portraits. ->>>Views.

# Kodaks

· Photo. Supplies. ·

# Tourists

132 Sparks St.

AND OTHERS, WILL FIND ALL THEY REQUIRE IN

# Medicines, Coilet Hrticles, &c.

R. A. McCORMICK'S ... DRUG STORE...

Sparks St.

...OTTAWA.

... PRESCRIPTIONS A SPECIALTY ...

Telephone 159

### ...THE...

OTTAWA RIVER NAVIGATION CO.

# SNAP SHOTS

#### ON THE

# OTTAWA RIVER

#### AND

# RIDEAU LAKES

WITH MANY ILLUSTRATIONS OF INTERESTING PLACES AND SCENES

> ALSO, A SHORT DESCRIPTION OF THE OTTAWA RIVER & POINTS OF INTEREST TO THE TOURIST WHO MAY MAKE THE TRIP VIA THE GRAND RIVER AND RIDEAU LAKES THROUGH THE......

MOST CHARMING SCENERY IN AMERICA

BETWEEN

## MONTREAL, OTTAWA AND KINGSTON.

Ž

MONTREAL: DESBARATS & CO., ENGRAVERS AND PRINTERS.

1898

RE DS.


Co.

ws.

. ©

FIND

VA.



# THE OTTAWA.



HIS noble river, known to the old *voyageurs* and early settlers as the "Grand River," is upwards of six hundred miles long and has twenty tributaries of large size, besides numerous smaller ones. Beautiful, wonderful, lovely, are not extravagant or ridi-

culous adjectives when used to express the delight of those who, for the first time, enjoy a trip on the steamers of the Ottawa River Navigation Company.

The Ottawa is broader two hundred and eighty miles from its mouth than it is between Ottawa city and the Lake of Two Mountains, and flows with such a strong and deep flood that the green waters of the St. Lawrence, for many miles below the confluence of the two rivers, are pressed against the southern shores.

Coming from the Far North, from regions comparatively little known, even at the present day, there is a certain mystery about this "Grand" river which awakens our curiosity and engenders a spirit of romance, and, as we ascend its current, the beautiful islands and the picturesque scenery of its banks command our admiration.

The Ottawa was the highway of the early French explorers, missionaries and fur traders in their journeys from Montreal to the great lakes Huron and Superior, and the Far West. It was traversed by the red man as well as the coureurs des bois. It was ascended by Champlain, in 1613-who was the first explorer-on his voyage to discover what he had been led to suppose was the North Sea. During this voyage up the Ottawa, with two canoes, he experienced much hardship and many difficulties; continually menaced by wandering bands of Indians, he was at last forced to abandon his provisions and to trust entirely to hunting and fishing to provide him with the necessaries of life. Champlain finally reached the country of Nipissing nation, on the shores of Lake Nipissing, and, finding that the Ottawa as a route to the North Sea was a mistake, he resolved to return to Quebec, which he reached, after great hardships and privations, and he soon afterwards sailed for France.

# OTTAWA.

Ottawa, the Capital City of British America, dates its origin from the commencement of the Rideau Canal, under Lieut.-Col. By, Royal Engineers, in the year 1826. Following the troops that accompanied By to the scene of operations came first the cluster of laborers' shanties which formed around the canal's eastern terminus at Entrance Bay, with the somewhat better dwellings in which the traders who furnished the necessaries of life were accommodated. Situated at the confluence of the



Glimpse at the Parliament Buildings : Post Office and Custom House to the left.

Rideau and Gatineau with the Grand River (now called the Ottawa), each of them draining districts rich in agricultural and timber resources, and just at the point where it became necessary to rearrange the rafts brought down from the immense timber regions of the Upper Ottawa on account of the impossibility of carrying them unbroken over the Chaudière Falls, the village grew rapidly to be a town of importance. In 1854, a population of 10,000 being attained, the town was transformed by Parliament into a city under the name it has since borne, the change taking place 1st of January, 1855,

In 1857, Her Majesty fixed upon it to be the permanent seat of government of United Canada, a decision rati pul lian con arn Par add Ott bec sys


wh of has ran wil an sec exp go

suc see its sce cor

ratified and confirmed by Parliament. In 1859, the public buildings required for the accommodation of Parliament and the Civil Service were commenced, and were completed in  $186_{\odot}$ , causing the removal to Ottawa of an army of public officials with their families. In 1866, Parliament met in Ottawa for the first time, thus further adding to the population and importance of the place. Ottawa added to her greatness and dignity in 1867 by becoming the Capital of the Dominion under the political system then established.

With the addition thereto of the population of Hull, which is practically a suburb of the political metropolis, of 11,265, the population of Ottawa stands at the present moment at 65,265. No other city east of Winnipeg has shown such a marvelous rate of growth, and warrants the belief that at the same rate of increase it will not be long before Ottawa will take third place among the cities of the Dominion. She now ranks second in Ontario. In point of wealth and commercial expansion and importance the development and increase go hand in hand.

The front portions of the city of Ottawa stand on a succession of bluffs, and when viewed from the river are seen to great advantage. From the high cliffs, on which its noblest buildings have been erected, can be witnessed scenes of natural beauty unsurpassed by any on the continent: rich in all the varied charms of mountain,



Rafting up Timber on the Ottawa.

lates anal, (826. scene nties us at gs in f life of the



y called rich in e point orought Upper g them ge grew populasformed as since 855, the perdecision

6

river and forest, and enhanced by the surrounding triumphs of architectural skill. To the east the river can be seen for many miles wending its way through field and forest towards the ocean. Close at hand are the timber slides by which the square timber from the Upper Ottawa passes down without damage into the navigable water below. To go down these slides on a crib of timber, as almost every visitor to the capital—from the Prince of Wales, the Princess Louise, Prince Leopold



The Chaudiere Falls. Ottawa.

(Duke of Albany), and the Grand Duke Alexis of Russia, down to the humblest individual—has done, is as exhilarating as it is exciting.

Ottawa is divided by the Rideau Canal running through it, and is laid out in wide, regular and uniform streets, which are planted with shade trees and provided with drinking fountains. Its geographical location, when compared with other cities, makes Ottawa one of the most easily accessible cities from all points of Canada, and with its seven railroads and many steamboat facilities possesses more and better forwarding capabilities than any of its inland sister cities.

**Hylmer,** a short distance, from Ottawa, is, on account of its delightful situation, an ideal place to spend a summer vacation. The Ottawa River, expanding into what is called Lake Deschênes at Aylmer, affords good fishing, and there is ample room on the broad face of the Lake for "C see aro dat and spo ma for nad Ele Ay



One Tree Point, Aylmer.

for boating of all kinds. The accompanying cuts of "One Tree Point" and Hotel Victoria will give those seeking "pastures new" an idea of what there is at and around Aylmer, Quebec, in the way of hotel accommodation and scenery. Queen's Park, which is about one and one-half miles above Aylmer, is a most béautiful spot; and is well provided with means to while away many a pleasant hour; among its attractions being the forest, promenade pier, water chute and floating promenade, the maze, fine boats and bath houses. The Hull Electric Company's cars run through to the Park, passing Aylmer and Hotel Victoria en route. See the Hull Electric Company's advertisement at the end of this book.



Hotel Victoria. Aylmer, Que.

trican field the pper able timthe pold



tussia, exhi-

nning niform ovided , when of the anada, acilities es than

a sumo what fishing, e Lake

# THE TRIP BY STEAMER.

cc

0

la

he

si

sl


la

E

tl tl tl

ai be fu li ti a fi

The trip by steamer, either "up the Ottawa" to the capital of the Dominion; or "down the river" to Montreal, is one of the most beautiful and charming trips in Canada. The steamers are modern steel vessels, very fleet, and well adapted for day tourist travel; commodious and comfortably furnished, and the meals are well prepared and nicely served; the officers of the Company are experienced and renowned for their politeness and at ention to passengers.



Approaching Besserer's Grove on the Ottawa.

Leaving the capital of the Dominion behind, the tourist will see on the north side the month of the Gatineau, a large and important lumbering stream, which has been surveyed for three hundred miles from its junction. The steamer touches at Templeton, on the Quebec shore, thence proceeds to


**Besserer's Wharf,** in Ontario. Here there is a very confortable and commodions hotel, the Jubilee House, which is a new summer resort within easy access of the eity of Ottawa. The special attractions being cool shades and breezes among the pine trees on the river bank ; excellent fishing and boating, and perfectly safe agreeable bathing on the fine beach. The guests at Jubilee House no doubt thoroughly enjoy themselves at this popular resort.

Eighteen miles further, the Lièvre River, after a course of two hundred and eighty miles, falls into the Ottawa. Upon this river, four miles from the steamboat landing, is the village of Buckingham.

**Cumberland** is passed about 9.00 a.m., and the scenery here is very beautiful; the village being picturesquely situated on the rising bank of the river on the Ontario shore—i. c., the right hand side.

**Rockland** is a flourishing town, having two or three large saw-mills and many fine residences; that of W. C. Edwards, M.P., the member for the county of Russell in the Dominion Parliament, and the principal proprietor of the Rockland Mills, being one of the most complete on the river.

**Churso**, a village on the Quebec shore, is soon passed, and just below this point the steamer glides between very beautifully wooded islands. These islands being so profusely wooded with very tall elm and basswood trees of luxuriant growth of branches, give to them, when the trees are in full leaf, at a slight distance, the extraordinary forms and outlines of animals or of such things as our imagination may portray. The Thurso islands are favorite resorts for picnics, camps and hunting parties.



A few Speckled Beauties.

to the r'' to rming essels, ravel; meals ers of their



nd, the of the stream, es from , on the

s a very House, s of the bl shades r bank ; greeable e House popular

10

The steamer stops at the small village of Wendover for a moment, and then speeds along to Treadwell, five miles below.

The North Nation River is the next large tributary on the Quebec side and the South Nation on the Ontario or south side. These two streams have each a course of nearly one hundred miles.



Grand Hotel, Caledonia Springs.

**Papineauville**, on the North Nation, is a thriving little town, with lumber and grist mills, and water power in abundance.

Montedello is five miles from Papineauville, where the seigneur of Petite-Nation, the late Hon. Louis Joseph Papineau, resided. His name fills many pages of Canadian history. After his pardon and return from banishment he mingled very little in politics, but lived to see many of the dreams of his turbulent youth and manhood realized by other hands. The Château Montebello is one of the very few old French seignorial establishments existing at the present time-and that only in the province of Quebec. The château is charmingly situated on the bold bank of the river, among grand old pine and hemlock trees, monarchs of the primeval forest; which, no doubt, could they speak, would tell a tale of baronial splendor and of the magnificent entertainments which have taken place within the walls of the old château in days gone by. The scenery in this vicinity can hardly be surpassed in any portion of the country, blending the bol anc

L'O Pre

> gre a g Sal

im of gre Ca pro for Yc me du we to<sup>v</sup> we ca

be

II

over five

itary tario se of



little er in

re the oseph Canaanishto see ihood is one ments e proted on e and vhich, ronial which eau in hardly ng the boldness of hills with the placid beauty of quiet waters and well tilled plains.

Eighteen miles from Papineauville the boat stops at L'Orignal, the county town of the united counties of Prescott and Russeil. Here travellers for

**Caledonia Springs** disembark. The Springs have a great efficacy in rheumatic and gouty diseases. There is a good hotel there. The Springs are four in number, Saline, Sulphur, Gas, and Intermittent.

It was about 1840 or 1841 that the first hotel of any importance was erected at the Springs. The first owner of the hotel was Mr. William Parker, an American, of great energy and push, who succeeded in making the Caledonia Springs celebrated, not only for the curative properties of its waters, but also as a fashionable resort for the *élite* of Montreal and the towns of northern New York State. Horse racing, which attracted noted sporting men both from the United States and Canada, was indulged in with much *éclat*. This was the age before there were railways to take the citizens of Montreal and other towns to the seaside summer resorts, and, as the springs were within easy access by steamboat or by driving in carriages, it can readily be understood how the place became, at that time, a fashionable resort.

Mr. Parker established a printing house, and a weekly paper was issued at the Springs; and, as there was no



Long Sault, on the Otta va.

lack of literary talent among the visitors, it became an interesting feature of the place. The original Canada House was destroyed by fire after it had been standing for twenty-five years, and a new hotel, also the Canada House, but built of stone, was erected about 1868, and was a very fine substantial building. The present hotel, the "Grand," erected on the site of the old, is a fine building, capable of accommodating a large number of guests.

**Grenville** is a few miles lower down on the north shore. The river here passes close to the Laurentian Mountains, and, narrowed also by islands, flows swiftly down the Long Sault Rapids, or "Chute-à-Blondeau," in a foaming and impetuous torrent, which stops all navigation except that of downward-bound lumber rafts.

The sportsman will find Grenville the most convenient point of departure for the wild and romantic lake country of the Laurentian hills. This tract resembles the Adirondack region of New York in its geological formation, as well as in its abundant lakes and streams. The whole country is dotted over with lakes, and, with short "portages" from stream to stream, the sportsman can go great distances in a canoe.

On the islands and south shore is the village of Hawkesbury; and the mills built upon the islands are some of the largest upon the Ottawa River.

The Grenville Canal was built to overcome the rapids of the Long Sault. The old canal was designed and commenced by the Royal Engineers, for the Imperial Government, in 1829, but this canal was greatly enlarged by the Dominion Government a few years ago; the work, however, has never been completed sufficiently to allow the free passage of large river steamers with any degree of regularity, therefore passengers from the steamer "Empress" are transported to Carillon in twenty minutes by the

**Carillon & Grenville Railway.** This railway, operated exclusively in connection with the passenger steamers of the Ottawa River Navigation Company, is to-day, perhaps, the only broad gauge road in the Dominion (*i. e.*, a gauge of 5 feet 6 inches), and is, therefore, unique and interesting.

Upon the Quebec side, opposite the half-way station on the Carillon & Grenville Railway, is the Thermopylæ

ne 111 mada nding mada d was l, the puildmests. shore. tains, n the foamgation


enient ountry dironon, as whole "porto great

nge of ds are

rapids ed and aperial darged e work, o allow degree teamer ainutes

perated mers of y, pern (*i. e.*, que and

station nopylæ



Gatineau Point, the Confluence of the Gatineau and Ottawa Rivers.

of Canada, where a deed of "derring-do" was performed than which no greater is recorded in history. In 1660 the colony was on the eve of destruction. The full force of the Iroquois tribes was in arms to sweep the French into the St. Lawrence. Dollard des Ormeaux and sixteen young Montrealers resolved upon a deed which should

adı

his



The Old "Carillon "Carillon and Grenville Railway Locomotive,

teach the Indians a lesson. They bound themselves by an oath neither to give nor take quarter. They made their wills, and took the sacrament in the little church at Montreal. They then started up Lake St. Louis and the Ottawa to this point, where they built a palisaded fort. Some Indians had joined them, but during the fight which ensued only three or four Algonquins remained faithful. Soon the Iroquois canoes came dancing down the rapids. A war party of three hundred warriors had been up the river. They speedily discovered the fort and rushed to attack it. Day after day they met with a bloody repulse. Sullen with rage, they sent for reinforcements, until more than eight hundred warriors surrounded the palisades.

15

The story of the "Heroes of the Long Sault" has been admirably told by Mr. George Murray, B.A., F.R.S.C., in his celebrated poem, "How Canada was Saved."

Daulac, the captain of the fort, in manhood's fiery prime, Hath sworn by some immortal deed to make his name sublime; And sixteen soldiers of the Cross, his comrades true and tried, Have pledged their faith for life and death, all kneeling side by side. And this their oath, on flood or field, to challenge face to face The ruthless hordes of Iroquois- the sconrges of their race-No quarter to accept or grant, and loyal to the grave, To die, like martyrs, for the land they had shed their blood to save.

Soft was the breath of balmy Spring in that fair month of May, The wild flower bloomed—the Spring bird sang on many a budding spray—

When, lond and high, a thrilling cry dispelled the magic charm, And sconts came hurrying from the woods to bid their comrades arm, And bark caroes skimmed lightly down the torrent of the Sault, Manned by three hundred dusky forms—the long expected foe.

Eight days of varied horrors passed; what boots it now to tell How the pale tenants of the fort heroically fell? Hunger and thirst, and sleeplessness. Death's ghastly aids, at length Marred and defaced their councly forms, and quelled their giant strength;

The end draws nigh—they yearn to die—one glorions rally more For the sake of Ville-Marie, and all will soon be o'er; Sure of the martyr's golden crown, they shrink not from the cross. Life yielded for the land they love, they scorn to reckon loss.

The fort is fired, and through the flame, with slippery, splashing tread. The Redmen stumble to the camp o'er ramparts of the dead, There, with set teeth and nostrils wide, Daulac, the danntless. stood, And dealt his foes remors less blows, 'mid blinding smoke and blood. 'Till, hacked and hewn, he reel'd to earth, with prond, unconquered glance, Dead—but immortalized by death—Leonidas of France! True to their oath, his comrade knights no quarter basely craved— So died the peerless twenty-two—so Canada was saved.




The Big Dam at Carillon, on the Ottawa.

formed n 1660 ll force French sixteen should

lves by y made urch at and the ed fort. t which aithful. rapids. up the rushed bloody ements, rounded

Soon we approach Carillon, and from the train have a full view of the great Carillon Dam. This dam, built across the river to increase the depth of water in the Carillon Canal, is one of the greatest triumphs of engineering skill in the Dominion. It was constructed by the Dominion Government at a total cost of \$1,350,000; it is two thousand four hundred feet long and twelve feet high, and was completed in 1881.

**Carillon** (chime of bells) has become a favorite resort, in summer, for visitors both from Ottawa and Montreal. There are two hotels (the Queen's and Kelly's), and



The Steamer "Sovereign" of the Ottawa River Line, on the Lake of Two-Mountains.

the first-class boarding-house "Bellevue," which, under Madame Gaherty's able management, is one of the best summer boarding-houses on the river. The view of the river and rapids of Carillon, the magnificent stretch of country to the south, from Bellevue House, on the top of Carillon Hill, is grand in the extreme ; and the park-like pine groves in rear of the house, which are always accessible to the guests, make the situation of Bellevue delightfully agreeable. Bellevue has a history ; it was built by the late Commissary-General Chas. John Forbes about 1827. The old residence in its day has been the scene of many festivities, many people of distinction constantly coming there to stay-Sir John Colborne, the Earl of Dalhousie, Sir John Kempt, Sir Charles Bagot, Sir Charles Metcalfe, and Lord Sydenham, all governors of Canada, besides numerous military and civil grandees, have been enter ite p real about oneof S thro they serv after



mo No sce: Rig fro: bey Mo tan wh sur

tain fan fro

1 have 1, built in the f engiby the c; it is ve feet

resort, ontreal. s), and



۶,

1, under the best w of the retch of ie top of oark-like ys accesdelightbuilt by es about scene of onstantly Earl of r Charles Canada, ave been entertained there—in days gone by. Carillon is a favorite place for excursionists, who, leaving the city of Montreal by steamer "Sovereign" for a day's outing—arriving about noon and leaving for the return trip about half-past one—spend the time in driving to the picturesque village of St. Andrews; a visit to the great dam; or strolling through the pine groves of Bellevue; and on the return they are quite ready for the excellent dinner which is served on board the steamer "Sovereigu" immediately after the vessel starts from Carillon.



Field of Stones, on top of Rigaud Mountain. Ottawa River in the distance.

Soon after leaving Carillon the steamer passes the mouth of one of the great tributaries of the Ottawa—the North River (Rivière du Nord). And now a beautiful scene meets our view as we approach the landing for Rigaud. The large, thickly wooded island immediately in front of our course is called Carillon Island (Jones'), and beyond it we see the first glimpse of the Lake of Two Mountains, with Mounts Brûlé and Calvaire in the distance, and Rigaud Mountain on our right hand. The whole is a panorama of scenic beauty which cannot be surpassed.

**Rigaud Mountain** stands out a bold and square mountain, surmounted by a cross, and belonging to the same family of igneous mountains with those which start up from the prairie land round Montreal. Upon the summit

of this mountain is a very singular plateau, covered to a great depth with rounded boulder-stones each about the size of a man's head. These stones consist mainly of different rock from the mass of the mountain, and they lie in long ridges as if turned up by a plough. The natives have styled this place very appropriately the



A bit of "Como" Road.

"Devil's Garden." The Geological Report of 1863 classified it under the heading of "Moraines."

At the foot of the mountain is the pretty town of Rigaud, on the Rivière-à-la-Graisse, thriving and clean and bright, with its tinned roofs. There is a large French college here. The town is one mile from the steamboat landing.

Steaming down the lake, the boat passes St. Placide, and makes a short stop at Pointe-aux-Anglais (Englishman's Point). History fails to tell us who this Englishman was, and, seemingly, none of his descendants can be found at this sequestered spot at the present time. We cross the lake to the south shore, passing the fine summer residences of many Montrealers on Hudson Heights, and soon arrive at

**Badson**, which is a picturesque spot, and much frequented as a summer resort.

in wo

res de the Co elu is (M

lei ize

ht off th Of th in Tr

> ch m



ed to a out the inly of id they . The ely the



of 1863

town of 1d clean a large rom the

Placide, English-Englishes can be ne. We summer thts, and

d much

Just below Hudson the lake narrows to a half mile in width, and as soon as the steamer rounds the long wooded point on our right, we come in sight of

**Como.** This is a beautiful and charming summer resort, perhaps the most picturesque of all the many delightful spots on the Lake of Two Mountains, where there are several fine substantial summer residences. Como is renowed for its grand shade trees of oak and elm, which completely overshadow the high-road. There is a first-class boarding-house here, "Willow Place" (Madame Brasseurs's), which is celebrated for its excellent table and comfortable accommodation, and is patronized by Americans as well as Canadians.

H. R. H. the Duke of Connaught, while on a duckhunting expedition late in the fall of 1869, when an officer of the Rifle Brigade, stayed at Riversmead, Como, the guest of the late R. W. Shepherd (President of the Ottawa River Navigation Company); and it was then that His Royal Highness enjoyed his first sleigh drive in Canada, going from Como to Vaudreuil, on the Grand Trunk line, seven miles distant.

There are some fine apple orchards at Como, where the choicest Canadian apples are cultivated for the English market.



One of the " Royal Oaks." Como.

11

to

to

ta

C

M

tl by te

M tl ir

20

**Oka.** Leaving Como, the steamer crosses the lake to Oka, the mission of the "Lac des Deux-Montagnes." This is an Indian village of the Iroquois and Algonquin tribes. The mission was established in 1721, the Indians having been transferred from Sault-an-Récollet, north of the city of Montreal, where they had been previously stationed.

The mountain behind the village is called "Calvaire." Four chapels are built at intervals on the road to the top



The Oka Church and Seminary.

of the monntain, and on its summit three other chapels are visible from the deck of the steamer. These chapels (the stations of the Cross) were built by Rev. Father François Picquet, who came from France to Canada in 1733, and was in charge of the mission of the Lake of Two Mountains. The chapels were built about 1740; and in each of the seven there is an extraordinary carving of wood, representing the mysteries of the Passion of our Lord. It is recorded that these wonderful carvings were made by a Canadian, who, in the words of a well-known priest, "had more good-will than capacity"—but it is nucertain when the carvings were placed in the chapels, probably about the middle of the last century.

Old oil paintings, which were first placed in the largest chapel on the summit of Calvaire by Father Picquet, works of art and copies of the great European masters,

21

ake to gues.'' onquin ndians orth of riously

aire."



chapels chapels . Fàther mada in Lake of nt 1740; v carving on of our ngs were 11-known -but it is chapels,

he largest Picquet, masters, were removed, many years ago, to the church at Oka to save them from destruction, where they may be seen to-day.

Every year, on the 14th of September, a pilgrimage takes place to the summit of Calvaire. The "Fête du Calvaire" pilgrimage is religiously attended by all French Canadians within a radius of thirty miles from Oka. Many steamers are employed in carrying the pilgrims to this fête, and the wonderful order and decorum observed by the thousands of visitors on that day is really a matter of astonishment to those who have seen large crowds assembled in other places.

**Les Crappistes.** The smaller elevation to the east of Mont Calvaire is the site of the first Trappist monastery this building is now used as an agricultural college—but in the valley beyond the hill, hidden from view, is the new monastery of La Trappe, which was built in 1892.



The Road on Pine Bluff, Oka.

This is a fine substantial stone building, and has ample accommodation for a large number of visitors. The Trappists are agriculturists, and a visit to their large fa.m, orchards and vineyards is the most convincing proof that they are successful and scientific farmers. The fine thoroughbred stock of cattle, horses, sheep and swine of many breeds delight the eye of the stock-raiser. The Trappists' cheese, Port-du-Salut, has a world-wide reputation, and sells as high as imported Swiss cheese; and

as fabricators of wine and cider they keep up their old world reputation.

The rules of the order of the La Trappe monks are very strict; and only male visitors are admitted into the Monastery—ladies are politely stopped at the threshold; no conversation between the members of the Order is permitted, except by special permission of the Abbot, and then as few words as possible must be used. The monks are compelled to rise at 2 a.m. for prayer that meditation. One meal a day only, as a general rule, is permitted, and there is entire abstinence from meat, fish, eggs or butter; a spare quantity of bread, vegetables and



to M ref

3.3

as

vi: th in

O

The Trappist Monastery, Oka.

milk only being allowed. It is most interesting to watch the morks in the field performing their silent labor, in the garb of their Order, and the sombre brown costume of the novice brother forming a striking contrast to the bright dress of the brother in full orders. How strange all this active life going on without a sound being uttered; to see them fall suddenly on their knees while the father, whose duty it is, performs "the office." Everything is done by rule, and whatever the occupation, it must be snspended when the bell sounds for the religious exercises.

A day or two may be spent most pleasantly at the Monastery, where the comforts of man are well attended to by the polite and gentlemanly monks of La Trappe.

Stages are always in readiness at the steamboat wharf at Oka to meet the steamer every day to convey visitors

23

eir old

tks are nto the shold ; rder is Abbot, The ver chud rule, is at, fish, bles and



to watch labor, in costume st to the v strange uttered; the father, ything is must be exercises. ly at the attended Grappe. oat wharf by visitors



The Trappists at Dinner.

to the Monastery for a trifling fare. Parties may leave Montreal in the morning, reach Oka at 10.30 o'clock, and return same day, by the same steamer, "Sovereign," at 3.25 p.m., thus having ample time to spend at the Monastery and as well to drive to the top of Mount Calvaire, visiting *en route* the seven stations of the cross, and enjoy the most magnificent panorama of the lake and surrounding country from the summit.

Che Lake of Cwo Mountains now widens out, below Oka, to its greatest width, about fifteen miles, and far



The Trappists in Meditation.

on the right we see the tinned spire of the parish church of Vaudreuil, gleaming in the level rays of the declining sun. On the left extend the two northern branches of the *embouchure* of the river, which, after passing in the rear of the Island of Montreal and enclosing the Ile Jésus, unite with the St. Lawrence below.

Immediately ahead is seen the point of the Island of Montreal (Bout-de-l'Isle). This is perhaps the most interesting and historical portion of the river.

Boisbriant, the residence of the late Sir J. J. C. Abbott, stands out prominently, and around the end of the island, towards the east, the palatial summer residences of R. B. Angus, Esq., Hou. L. J. Forget and others of prominent .

citizens of the metropolis of Canada, are visible through the trees.

24

When the whole Boutde-l'Isle was thick forest, the domain of Boisbriant—a fief noble was granted by the King of France, in 1672, to Sidrac du Gné, sieur de Boisbriant, and

One of the Stations of the Cross on Mount Calvary.

the first house was erected in that year. Dn Gué sold this fief in 1679 to Charles Le Moyne de Longueuil and Jacques Le Ber, merchant princes and fur traders. The tower on the top of the hill is the rnin of an old windmill erected by Le Ber in 1688—this mill was loopholed for musketry as a protection against the Indians. The Iroquois succeeded in burning this mill in 1691, after a very gallant defence made by Le Ber and his people.

Fort Senneville, the ruins of which are situated on the shore of the lake, immediately below the fortified windmill, may easily be discerned from the deck of the steamer. Тћ 169 апо арј

and fer wa du me Mo

25

n church leclining nches of g in the le Jésus,

Island of the most

Abbott, ie island, of R. B. rominent a



merchant top of the Le Ber in s a proteccceeded in nt defence

ated on the ified windhe steamer.



Near Vaudrueil, on the lake of Two Mountains.

This fort was built by Le Ber's son, it is supposed, about 1693. The fort consisted of a manor house, courtyard, and four towers or bastions, which commanded all approaches either from the land or the water.

A large trade was carried on here with the Indians, and several hostile attacks were made on the fort at different times by the Iroquois and Mokawks. But the fort was finally burnt by a detachment of American troops, during the American War of Independence, in the summer of 1776, under General Arnold, on their march to Montreal. The ruins of the old fort have, for some years,



Fort Senneville, near Boisbriant.

a de

of p

chai

sary

tree

Son

26

been carefully preserved, and, being now covered with vines and creepers, form an interesting feature in the landscape. Truly, if we do overcome Nature, she has her revenge, for when the ugliness of our handiwork falls into ruin, she works them up into picturesqueness, and, festooning them with verdure, smothers their hard and ungraceful outlines. Tourists should not omit to visit this old relic, which recalls the heroic times of our country's history. We pass quite close to Dr. Girdwood's island, disclosing the extensive green-houses and forcinghouses on it, and shortly afterwards we arrive at St. Anne-de-Bellevue. The steamer goes through a lock there, thence under the two iron bridges of the Grand Trunk and the Canadian Pacific lines between Montreal and Toronto. These fine structures demonstrate two different styles of iron bridges, viz., the former that of seven and thirty years ago, and the latter that of the present cantilever style of bridge; and it is remarkable that these two samples of great engineering skill should be placed within fifty-five feet of each other.

**St. Anne-de-Bellevue** is a thriving village, and was formerly the point of landing of the old French *voya-geurs*, who, in cauoes, traversed the waters of the upper Ottawa to secure in northern forests the furs which were at one time the staple product of Canada.

The little stone building near the locks (used since 1860 as a village school) was the first stone church of St. Anne's, and also the last church on the route in which the old *voyageurs* stopped to pray to their titular "Sainte Anne," putting themselves under her protection when they set out on their perilous voyages to the great North-West. The voyage was really only supposed to have begun in earnest when St. Anne was left behind. This little old church was built in 1703. It was at St. Anne that Tom Moore, while passing down the Ottawa in canoes, saw something of the fur-trading life, and was inspired to write his musical "Canadian Boat-Song," which has made the locality famous.

Leaving St. Anne, the steamer crosses over to the south shore and skirts along for some distance the northern shore of Ile Perrot. This island takes its name from Monsicur Perrot, a great fur-trader, who established a trading-post on the island in 1670.

ed with e in the she has ndiwork quevess, eir hard omit to es of our rdwood's forcinge at St. h a lock ie Grand Montreal e two dift of seven e present that these be placed

and was nch *voya*the upper which were

used since irch of St. e in which ar "Sainte tion when reat Northed to have ind. This t St. Anne Ottawa in e, and was toat-Song,"

over to the e the northname from stablished a The steamer passes quite near to Sherringham Park, a delightful picnic ground on He Perrot, and the resort of pleasure-seekers (brought there by steamer specially chartered for the occasion), who find here all the necessary conveniences, combined with fresh air, fine shade trees, excellent boating and fishing—for a day's outing. Some fine summer residences of Montrealers are seen



Le Ber's Mill, St. Anne-de-Bellevue, West End Montreal Island.

very distinctly, on the Island of Montreal, from the deck of the steamer as we pass. Bay View, Beaurepaire, and village of Pointe-Claire, with the quaint old-fashioned windmill and handsome church, stand out prominently. The first church at Pointe-Claire (built on the site of the present substantial edifice) was erected in 1713.

The stone windmill on Pointe-du-Moulin was erected in 1700—thirteen years before the first church, and it, too, was intended, like that at Bout-de-l'Isle, for



Tom Moore's House, St. Anne.

protection against the Indians, being loopholed for unsketry.

We pass the summer resorts of Lakeside, Valois, and on the point below Valois the splendid club-house of the Forest and Stream Club can be distinctly seen from the steamer as she glides swiftly along.

We are now well into the Lake of St. Louis, which is the confluence of the Ottawa and St. Lawrence rivers. The waters of these two rivers do not seem to mix at all, but run side by side the whole length of the lake, and showing clearly and distinctly their respective colors until they are rudely tossed about in the great rapids below Lachine. Just above Lachine we pass the beautifully wooded Island of Dorval, formerly the residence of Sir George Simpson, Governor of the Honorable Hudson's Bay Company. It was at his fine residence on Dorval Island that Sir George entertained H. R. H. the Prince of Wales on his memorable visit to Canada in 1860.

the deck paire, and fashioned minently. site of the


as erected irch, and l'Isle, for



blioled for

valois, and ouse of the n from the

is, which is mix at all, e lake, and colors until pids below beautifully ence of Sir e Hudson's e on Dorval the Prince 1860.



V ( Isolas

Entrance to St. Anne's Locks, Grand Trunk and Canadian Pacific Bridges.

#### The Ottawa River Navigation Company.

**Eachine** is famous for its historical incidents. The origin of the name *La-Chine* is said to have been given derisively to the place in consequence of the failure of de La Salle's search of the route to China and Japan in the year 1669.

The great massacre of Lachine occurred on the 5th of August, 1689, when fifteen hundred Iroquois traversed Lake St. Louis and silently landed at Lachine that dark, stormy night, massacring over two hundred men, women



Among the Islands, St. Anne-de-Bellevue.

and children with great barbarity, and carrying off over one hundred and twenty prisoners, who, it is said, were cruelly burnt and sacrificed to satisfy the vengeance of the Redman.

It was at Lachine that the British General Amherst landed September 6th, 1760, with ten thousand troops, after having "shot" all the rapids of the St. Lawrence, and marched on to Montreal the same day, camping before the city, which capitulated on the following day.

Lachine is now almost a suburb of the city of Montreal, and is quite a manufacturing centre. There is direct connection by rail with the city every hour, and electric trolley cars run every half hour during the day and night.

At Lachine the passenger list is always increased by a number of persons who have come out from Montreal to take a trip down the Rapids, which lie between Lachine and thrill A unde Raily of en

devie rock but the



but ene ing of t

Rig wit the of i we find and cha

#### Snap Shots on the Ottawa River and Rideau Lakes.

31

. The n given ilure of apan in

e 5th of caversed at dark, , women



g off over aid, were geance of


Amherst nd troops, St. Lawame day, n the fol-

of Mont-There is hour, and g the day

creased by 1 Montreal en Lachine and the city; and the running of these rapids forms a thrilling termination to the very charming trip.

A short distance from Lachine the steamer passes under the great cantilever bridge of the Canadian Pacific Railway, lately completed, and which forms a new feature of engineering skill. The

**Eachine Rapids** are the most perilous in the whole devious channel of the St. Lawrence, for the dangerous rocks which lie just below the surface would deceive any but a skilful navigator. The swarthy pilot who takes the wheel at this point pays little attention to anything



Entering the Lachine Rapids.

but the duty in hand, which certainly demands all his energies. Casting alternate glances at him and the rushing waters ahead of us, we involuntarily breathe words of the hymn—

"Steady, O Pilot, stand firm at the wheel."

Right in our path lies a ragged rock which threatens us with instant destruction; but a turn of the wheel at just the right moment sends our good craft a little to the left of it, and the apparent danger is past. With bated breath we watch for the next peril that looms ahead of us, to find it, like its predecessor, vanquished by the strong arm and steady nerve of the man to whom every inch of the channel is as familiar as a beaten path.

The Ottawa River Navigation Company.

0

Mil

\*Pass

Mi

GRA

STE CAN CAN RIC



Old Windmill, near Montreal.

**Montreal.** Entering once more into quiet waters, we steam on our way to Montreal. The first sight that meets our view is the great Victoria tubular bridge of the Grand Trunk Railway, which is one of the greatest wonders of the age, and now being transformed into a modern cantilever bridge. The bridge is nearly two miles long, and the iron tube through which the train passes rests on twenty-four piers. The whole structure, which was completed in 1860, cost nearly \$7,000,000. After passing under the bridge, through the centre span, the city of Montreal comes into sight. A view of the Commercial Metropolis is presented, which is unequalled from any other point, not excepting the magnificent scene from the summit of the Mountain Park.



Snap Shots on the Ottawa River and Rideau Lakes.

## Ottawa River Navigation Go.

#### MONTREAL TO OTTAWA TIME-TABLE.

Miles	MONTREAL	e 8 00 A. M. e 8 18	G. T. R
9	Lachine, Steamer leaves	. 8 20 Breakfast.	
27	St. Anne's abou	t 940	STEAMER
36	Oka	10 30	1
37	Como	10 40	1
37 38	Hudson	10 50	141
42	Pointe-aux-Anglais	II IO	1 4
48	Rigand "	II 45	in
53	Carillon Arrive "	12 25 NOON.	
53	Carillon Leave "	12 30 P. M.	C. & G.
66	Grenville Arrive "	12 55	R. R.
66	Greuville Leave "	1 05	
71	L'Orignal (for Caledonia Sp'gs)* "	I 30	
		Dinner.	
84	Montebello	2 45	
89	Papineauville	3 00	STEAMER
90	Brown's Wharf	3 15	9
95	Wendover	3 35	1 3
101	Thurso	4 00	1
105	Rockland	4 30	1 2
109	Buckingham, Prince's Wharf "	. 4 55	20
I 10	Cumberland	5 00	
122	East Templeton	5 55	
130	OTTAWA Arrive "	6 35	

\*Passengers for Caledonia Springs may dine on Steamer after leaving Greuville.

#### **OTTAWA TO MONTREAL TIME-TABLE.**

Miles	OTTAWA	ve 7 30 A. M.	
8	East Templeton abo		
.,	Hast rempicton to the test to the	Breakfast.	
20	Cumberland	8 45	
21	Buckingham, Prince's Wharf "	8 50	1 X
25	Rockland	9 05	H
29	Thurso	9 25	1
35	Wendover	9.55	E.S
.40	Brown's Wharf	10 25	STEAMER.
41	Papineauville	10 40	S I
46	Montebello	11 05	
59	L'Orignal (for Caledoma Sp'gs) "	12 05 NOON.	
64	Grenville, Arrive "	12 50 P. M.	
			0.8.0
64	Grenville, Leave	1 05	C. & G.
77	Carillon Arrive	1 40	R.R.
77	Carillon Leave "	<sup>1</sup> 45 Dinner,	8
S2	Rigaud "	2 20	d
55	Pointe-aux-Anglais	2 50	*
92	Hndson	3 95	1
93	Como	3 15	2
93	Oka	3 25	4
103	St. Anne's	4 05	8
103		5 25	STEAMER
	Lachine Arrive "	The second secon	
121	L'achine	5 35	1
1,30	MONTREAL vià Rapids, Arrive "	6 30	

#### CONNECTIONS WITH

GRAND TRUNK RAILWAY at Lachine for trips "Up the River," or at Lachine or at St. Anne's for "Down the Rapids." All passengers from Montreal taking Grand Trunk train for Lachine to connect with steamer for Ottawa and intermediate ports.

STEAMER "JAMES SWIFT" at Ottawa, for Rideau River and Kingston. CANADA ATLANTIC RAILWAY at Ottawa, for Parry Sound, &c.

CANADIAN PACIFIC RAILWAY, connecting with this Line at St. Anne's, Hudson and Ottawa for Montreal vià Rapids, or at Ottawa for points West of Ottawa.

RICHELIEU & ONTARIO NAVIGATION COMPANY'S steamer at Montreal, for Quebec and Intercolonial Railway--steamers of this line going alongside to transfer passengers.

aters, we ight that bridge of e greatest ed into a early two the train structure, 7,000,000. ntre span, ew of the inequalled cent scene

The Oltawa River Navigation Company.

## Montreal to Ottawa.

"Up the Ottawa."

The steamer "Sovercign" leaves Lachine wharf for Ottawa and intermediate ports daily (Sundays excepted), on arrival of train leaving Montreal at S a.m. from the Grand Trunk Depot.

## THIS IS THE ONLY DIRECT RIVER ROUTE TO OTTAWA.

Passengers arrive at Ottawa at 6.30 p m.

## The Most Beautiful Ten Hours Sail on the Continent.

\$2.50 First-class fare to Ottawa 4.00 Round trip (boat and return rail, or vice versa). 5.00 Return . . . . . Second class fare . . . . . Excellent meals served on board steamer.

Baggage checked.

Tickets may be procured in Montreal at the following offices :

WINDSOR HOTEL,	
WINDSON ILS	
BALMORAL HOTEL,	
ST. JAMES ST. OFFICES,	137,
ST. JAMES ST. OTTE	138,
Do	1301
	178,
Do	./0,

President.

I. I. GIBB,

GRAND TRUNK STATIONS, (Bouaventure and St. Henri.) HEAD OFFICE O. R. N CO 161 to 165 Common St. Canal Basin.

R. W. SHEPHERD, Managing Director.

## Ottawa to Montreal.

The splendid new iron steamer "Empress" leaves Queen's Wharf, foot of dassex Street, Ottawa, daily (except Sunday) at 7.30 a.m.

Electric Car Service from all the hotels in Ottawa direct to

The trip between **Ottawa**, the political capital, and **Montreal**, the commercial capital of Canada, by the river, is one of

## The Most Charming Excursions in America,

combined with every comfort modern luxury commands.

The steamer passes magnificent scenery the whole way,

#### Shooting Lachine Rapids.

and arriving at Montreal at 6.30 p.m. Going alongside R. & Ont. Nav. Co. Steamer for Quebec at Montreal to transfer passengers and baggage.

Itical to think 1	41										. \$	2.50
First-class fare to M	ontreat	• •		•	•	•						4.00
Return		•	•									1.75
Return " Second-class fare Round trip tickets (					:1 <sup>·</sup>		-,;	ce.	716	2.50	a)	5.00
Found trip tickets (	boat and	l ret	ur	n ra	п,	01	6.4		e e		,	0.
Round - I	4 )		01	1 ho	arć	1 5	tea	an	ier			

Excellent meals (50 cts.) served on board

ED. KING, Sparks Street. E. C. ARNOLDI, TICKET OFFICES, Ottawa : Cor. Sparks and Metcalf Streets. a la mo

To situ Am Oka Cor stea 8.00 of 1 6.30

Tic

cor Tri

Gr wit 41

Re

fre 41

let M

34

٤.

Na.

tawa and of train

VA.

#### ntinent.

2.50 4.00 5.00 1.75

g offices :

ons, St. Henri.) Co, mon St., canal Basin.

Director.

## eal.

ves Queen's Sunday) at

wa direct to

d Montreal, of nerica,

iler iee.

ids. de way,

for Quebec at

. . \$2.50 . . 4.00 . . 1.75 versa) 5.00

r. reet.

Metcalf Streets.

Snap Shots on the Ottawa River and Rideau Lakes.

## Str. "Sovereign,"

a late addition to the Company's fleet, is a copy of the most modern American river steamers.

#### DELIGHTFUL DAY EXCURSIONS.

#### Str. "SOVEREIGN"

To CARILLON (which is 50 miles up the Ottawa, and beautifully situated at the foot of the Rapids), passing Lake St. Louis, St. Anne's and picturesque Lake of Two Mountains, Indian village of Oka, Mount Calvary, with its seven famous old French chapels, Como, etc., allowing parties about one hour at Carillon before steamer leaves to return. A pleasant park at the landing. Take 8.00 a.m. train for Lachine to connect with steamer—the mileage of this trip being about 110 miles; arriving home *viá* Rapids at 6.30 p.m.

Fare for Round Trip from Montreal, Children under 12 years, Half Fare.

Tickets for these excursions at the Grand Trunk Railway offices, Windsor or Bahmoral hotels, and at the offices 143 and 184 St. James Street, and are optional to return from Lachine by train or down the Rapids by boat.

## AFTERNOON TRIPS (STR. "SOVEREIGN").

Returning down the Rapids in the cool of the evening.

To LACHINE by Grand Trunk Railway, 5.00 p.m. train to connect with steamer to SHOOT THE RAPIDS. Fare for Round Trip, 50 cents (or Electric Cars to Lachine).

To ST. ANNE'S (hallowed by memories of Tom Moore), per Grand Trunk; leave daily (except Sunday) 1.30 p.m., to connect with Str. "SOVEREIGN," which leaves there for Rapids about 4 p.m. Fare for Round Trip, So cents.

## SATURDAY AFTERNOON TRIPS.

Returning home by the Rapids.

To LACHINE-5.00 p.m. train from Bonaventure Depot. Round Trip, 50 cents.

To ST. ANNE'S—From Bonaventure Depot at 2.15 p.m., and from Windsor Station 1.30 p.m. Boat leaves St. Anne's at about 4 p.m. Round Trip, 80 cents.

To HUDSON, on LAKE OF TWO MOUNTAINS—Take train at Windsor Station at 1.30 p.m.; arrive Hudson 2.45 p.m. Steamer leaves at 3 p.m. sharp for Montreal, passing through Lake of Two Mountains, Lake St. Louis and Rapids. Round Trip, \$1.00.

35

Ŀ

The Ottawa River Navigation Company.

THE . . .

## Str. "Empress"

is a splendid large iron steamer of a beautiful model, and considered one of the fastest river boats in Canada. She is a modern boat, with every convenience. Her dining room, on the main deck aft, is a nice, light, airy room, capable of seating over seventy persons at one time.

The "Empress" has accommodation for eight hundred passengers.

#### DELIGHTFUL DAY TRIP.

be 1

is th

RE

Fre

S

ST OK CO

HU RI CA

ST GH L'

CA

Μ

TI

Ν.

Take Steamer "Empress" at 7.30 a.m. for Grenville or any of the beautiful stopping places. The most favorite points for picnics are Besserer's Grove, about eleven miles below Ottawa—there is a fine summer hotel there, the "JUBILEE HOUSE"; Cumberland, Thurso and Montebello. The sail through the islands below Thurso, and the extraordinary beauty and picturesque scenery in the vicinity of Montebello, together with the fine old Manor House and parklike grounds, makes Montebello the most favorite resort for picnic parties. The proprietor of the Manor House is always ready to give visitors an opportunity of viewing the place when possible.

Day Excursion Fares per Str. "Empress": \$1.00

Ottawa to Grenville and Back, \_ \_ Except Saturday and Wednesday, MEALS EXTRA.

Saturday and Wednesday Excursions, - 50C.

#### TICKET OFFICES, OTTAWA:

QUEEN'S WHARF: ED. KING, 27 Sparks Street. E. C. ARNOLDI, 91 Sparks Street, corner Metcalf.

N. B.—The principal hotels at Ottawa are : Russell House, Grand Union, Windsor, the Gilmour House, and Hotel Cecil.

36

snap Shots on the Ottawa River and Ridean Lakes.

37

#### ,

del, and la. She r dining ry room, me. ght hun-

Grenville ost favorut eleven tel there, nd Monteurso, and ery in the old Manor o the most tor of the an oppor-

50c.

treet. 1er Metcalf.

e: nour House,

### STEAMERS

SUITABLE FOR

## **Excursions or Pig-Nics**

may be chartered on reasonable terms on applying at the HEAD OFFICE, MONTREAL, or to CAPT. BOWIE, OTTAWA.

#### CALEDONIA SPRINGS, THE SARATOGA OF CANADA.

Passengers for the celebrated CALEDONIA SPRINGS will be landed at L'Orignal, where they take stages for Springs. This

#### RETURN TICKETS, INCLUDING STAGE, AT LOW RATES,

is the river route to the Springs.

#### GOOD FOR THE SEASON.

From	Montreal, return, both ways by boat	\$3.70
4.6	" round trip, C. P. R., and return by boat,	
	or vice versa	4.00
	Ottawa, return (boat)	3.00

#### Summer Hotels # Boarding-houses.

ST. ANNE'S-Clarendon Hotel. OKA-Two Hotels and several Boarding-houses. COMO-Mme Brasseur's first-class Boarding-house. HUDSON-Hudson Hotel and Hodgon Bros' Boarding-house. RIGAUD---Hotels and Boarding-houses. CARILLON-Sovereign Hotel, Kelly's Hotel, and the Bellevue Boarding-house (Mrs. Gaherty's). N.B.-The Bellevue Boarding-house has lately come under new management. Visitors and guests will find there most excellent accommodation and board. ST. ANDREWS-Sauvé Hotel and several Boarding-houses. GRENVILLE-Mrs. McIntyre, Hotel, etc. L'ORIGNAL-Ottawa Hotel and L'Orignal Hotel. CALEDONIA SPRINGS-THE GRAND HOTEL and Lake View House. MONTEBELLO-Hotel and Boarding-houses. THURSO-Ottawa "Beach House," etc. BESSERER'S-"Jubilee House." Summer Hotel.

N.B.-All the above places are reached by DAILY LINE STEAMERS.

COMMUTATION TICKETS AT REDUCED RATES ISSUED.

The Ottawa River Navigation Company.

38

## MOONLIGHTS. PILGRIMAGES. PIC-NICS.



THE "DUCHESS OF YORK" AT SHERRINGHAM PARK.

#### THE

## Steamer "Duchess of York"

is a new steel steamer built especially for carrying a large number of passengers, with all modern conveniences, and fitted with electric lights. This steamer is open for charter: *Lachine Rapids, Day Excursions or Moonlights*.

## SHERRINGHAM PARK

is on Isle Perrot, a secluded spot, and a charming place for pic-nics.

The Park is furnished with cottage and other conveniences, covered platform for dancing, swings, tables, seats and play-ground.

There is splendid fishing and perfectly safe boating, and row-boats may be hired at reasonable rates.

The steamer "DUCHESS OF YORK" may be chartered for Sherringham Park or elsewhere. Apply at

#### 165 COMMON STREET.

R. W. SHEPHERD,

Menaging Director O. R. N. Co.

TEL. 1029.

ך ever

with MO

> DA<sup>r</sup> Chi

Arr and H

Ri

то

Isla Me Pi

La

€.

Snap Shots on the Ottawa River and Rideau Lakes.

## MARKET LINES.

The Steamer **PRINCESS** leaves Montreal at 6 a.m. every WEDNESDAY and SATURDAY for

St. Anne's, Oka, Como, Hudson, Pt. Anglais, St. Placide, Rigaud, St. Andrews, Carillon, Pt. Fortune,

with passengers and freight, arriving at Montreal every MONDAY and THURSDAY about 1.30 p.m.

The Steamer **MAUDE** leaves Montreal on TUES-DAYS and FRIDAYS at 6.30 p.m. for

Chute Blondeau, Grenville, Hawkesbury, L'Orignal, Montebello, Papineauville, Brown's Wharf, Kain's Wharf, Ottawa, etc.

Arrives at Montreal every MONDAY, about 2 p.m., and THURSDAY, about 11.30 a.m.

Head Office: 161 to 165 Common St., Canal Basin,

MONTREAL.

## Richelieu and Ontario Navigation Co.



C. F. GILDERSLEEVE,

AMERICA'S SCENIC LINE. 39

"NIAGARA TO THE SEA."

Steamers leave TORONTO daily (except Sundays) and KINGS-TON following morning at 5 a.m., for Montreal through the tooo Islands and Rapids of the St. Lawrence.

Daily from Kingston and 1000 Islands ports to Montreal, July 10 to August 28. Experienced Rapids Pilots on all our Steamers.

Connections at MONTREAL for QUEBEC and Lower St. Lawrence Summer Resorts :

Murray Bay, Cacouna, Tadonsac, Ha! Ha! Bay, Chicoutimi and Lake St. John Districts.

Write for "Niagara to the Sea."

For full information, address :

General Manager.

G. A. BROWNE, Traffic Manager.

General Offices, 228 St. Paul St., Montreal, P. Q.

ES.

ιк.

## ork"

ig a large nces, and open for *loonlights*.

ning place

other congs, tables,

e boating, s. e chartered

0. R. N. Co.

## New Boat and Rail Tour,

COMPRISING

## The Ottawa River, The Georgian Bay, The St. Lawrence River.

#### ROUTE:

MONTREAL TO OTTAWA, by Ottawa River Navigation Co. Steamers.

OTTAWA TO PARRY SOUND, by Ottawa, Arnprior & Parry Sound Railway.

PARRY SOUND TO PENETANG, through the grand scenery of the Georgian Bay, by N. S. Nav. Co. Steamers.

PENETANG TO TORONTO, by Grand Trunk Railway.

TORONTO TO KINGSTON, by Grand Trunk Railway.

KINGSTON TO MONTREAL, by Richelieu & Ontario Navigation Company Steamers, viâ the Thousand Islands and St. Lawrence Rapids.

The above tour is one of the **FINEST IN AMERICA**, taking in, without doubt, the most picturesque river and lake scenery; and this trip has only been possible since the opening of the Ottawa & Parry Sound Railway.

#### RATES FOR THE ABOVE TOURS.

From Montreal, via Ottawa River, Parry Sound, Penetang,	
Toronto and St. Lawrence River	#22.75
From Montreal, viá Niagara Falls	25.00
From Buffalo, viá Niagara Falls	25.95
From Niagara Falls	25.00
From Toronto	22.75

Meals and berths not included, on steamers, in above rates.

Tickets may be procured from any Grand Trunk Agent at the above mentioned starting points.

At Montreal, tickets may be procured from the

#### OTTAWA RIVER NAVIGATION CO.'S OFFICES,

ALSO,

GRAND TRUNK RAILWAY OFFICES.

Thr

Dov

Mon I of the says

> The ing sur

on mea Kir

8 a 6.30 Sw hal stea abc Fro R. doo abc

> ov tif tha St

Snap Shots on the Ottawa River and Rideau Lakes.

41

#### A Grand All-Boat Trip, NEW AND CHARMING,

. . . VIA . . .

The Picturesque Ottawa River to Ottawa;

. . THENCE . . .

Through the Surpassingly Beautiful Scenery of the Rideau River and Lakes;

. . . AND . . .

#### Down the St. Lawrence from Kingston to Montreal by Boat, through the Famous Thousand Islands and Rapids of the St. Lawrence.

This trip occupies four days and three nights starting from Montreal, and all by boat.

Mr. J. W. Burdick, the well-known General Passenger Agent of the Delaware and Hudson Canal Company's Railway, who made the trip up the Ottawa and through the Rideau Lakes, in 1894, says:

"It is one of the finest boat trips on the Continent. Much too fine to be buried in oblivion."

Every year this ALL-BOAT TRIP is becoming more popular. The beautiful picturesqueness of the Ottawa River and the charming and entrancing panorama of the Rideau Lakes cannot be surpassed anywhere.

The Round Trip Ticket costs \$11, including mea.s and berths on the Rideau boat. The trip can be done easily, including all meals on the other lines as well as hotel charges at Ottawa and Kingston, for about sixteen dollars.

The Tourist may leave Montreal on a Monday or Thursday, at 8 a.m.,  $vi\dot{a}$  Ottawa River steamer to Ottawa, arriving there at 6.30 p.m. Spend the night at Ottawa. As the steamer "James Swift" does not leave Ottawa until 3 p.m., the tourist has a whole half day to see the many sights of the capital of Canada. The steamer "James Swift" arrives at Kingston the following evening about 6 p.m. The night is spent at Kingston, either at the Frontenac or some other hotel, and an early start is made by R. & O. N. Co. steamer the next morning for Montreal, from the dock opposite the Frontenac, arriving at Montreal  $vi\dot{a}$  the Rapids about 6.30 p.m.

#### Undoubtedly this is one of the Jolliest Trips in America.

If the tourist has the time, it would be worth while to stop over at Kingston a day in order to make an excursion up the beautiful Bay of Quinte, by one of the numerous excursion steamers that ply on the bay.

Str. ''James Swift'' leaves Ottawa 3 p.m. Tuesdays and Fridays. Do leaves Kingston 6 a.m. Mondays and Thursdays.

tion Co.

ur,

& Parry

l scenery . . y. o Navigals and St.

A, taking scenery; ng of the

ang, \$22.75 25.00 . 25.95 . 25.00 . 22.75

e rates.

gent at the

FICES,



U

N P

E

Р.

С.

L

## THE HOUSE-FURNISHING STORE.

Nearly an acre and a half given over to this important branch of our immense business-FIXING HOMES.

BEDROOM SUITS, Hardwood, Mirrowed Dressers,	complete
Chanda Full-sized Beds, 10r	
BEDROOM SUITS, Solid Oak, for	11.00
BEDROOM SUITS, Solid Oak, for the	23.00
BEDROOM SUITS, Piano Finished, for	"ე
	NTC)

#### PARLOR SUITS (OUR SUPERIORITY PROOFS).

FANCY CORDUROY-New, Very New-5 pieces . . . 27.00 BROCADE PLUSH, 6 pieces . . .

## STOVES, CROCKERY, SILVERWARE.

As a Carpet House we are unrivalled.

TAPESTRY CARPETS, English make, 22c., 25c., 35c., 5oc., 65c. per yard.

BRUSSELS CARPETS, English make, Soc., 90c., \$1.00, \$1.10, \$1.20 per yard.

VELVET PILE CARPETS, new colorings, new designs, 95c., \$1.10, \$1.50 per yard.

WOOL CARPETS (all wool), Canadian, 6oc., 7oc., 75c. per yard. UNION CARPETS, Canadian, very pretty, 25c., 4oc., 5oc. per yard.

SQUARES, RUGS, MATS, etc.

See our offerings, and if we can save money for you, buy.

## BRYSON, GRAHAM & CO.,

OTTAWA, ONT.

Visit our Dining Parlor and Lunch Room.

## ore

OR ST.



## DRE.

branch of

, complete . . . \$ 7.00 . . . 11.00 . . 23.00

#### OFS).

. . . \$16.00 . . . 27.00 . . 29.00

#### ARE. d.

., 35c., 50c.,

\$1.00, \$1.10,

lesigns, 95c.,

5c. per yard. toc., 50c. per

or you, buy. CO.,

m.



## PAINT

#### DO YOU USE PAINT?

are the paints everybody uses in Canada when UNICORN they want a good article, a regular sun-fighter and weather shield. It is made to wear. It is made to last. It is guaranteed just right.

EXTERIOR WHITE LEAD.

MIXED

PAINTS

a new thing in lead. Just what was wanted. Enormous sales. Send for our bocklet on Exterior White Lead and find out about it.

VARNISH STAINS.

One stroke of the brush stains and varnishes at same time. The most unornamental piece of wood or furniture looks beautiful after an application.

These are only a few lines. We have

#### PAINT FOR BARNS. PAINT FOR BRIDGES, PAINT FOR FENCES.

#### CARRIAGE PAINTS. WAGGON PAINTS,

PAINT FOR ALL KINDS OF WORK.

Coach Colors, Varnishes, Dry Colors, Kalsomines, Brushes, Glass, Mirrors, Artists' Materials.


## A. RAMSAY & SON, MONTREAL,

Established 1842.

## Photographic Supplies. \* \*

Get your KODAKS, CAMERAS, and all supplies where they can be got cheapest. Bring or send your Plates and Films to be carefully ueveloped. Printed and mounted at reasonable rates.

Art & Photo. Emporium, 1822 Notre-Dame St., Montreal.



#### KINGSTON AND OTTAWA

#### VIA

#### RIDEAU RI'ER AND LAKES.

**6**73.



ROBABLY no trip is attracting more of the attention of tourists just now than that between Kingston and Ottawa *viâ* the Ridean Canal. The distance is 126½ miles, and the journey is made by the steamer "James

Swift'' in twenty-six hours. The Rideau is not an ordinary canal. It is a waterway between the two cities mentioned, made by connecting a large number of the most beautiful lakes on the continent. The actual canal is comparatively short, while the lakes afford delightful sails and scenery, and invigorating air.

The canal was constructed by the British Government as a military work, at a cost of five million dollars, as far back as 1830. If, in time of war, the navigation of the St. Lawrence were interrupted, this canal, in conjunction with the Ottawa River, would furnish direct communication between Montreal and the great lakes.

Cranberry Lake is a large expanse of water, and contains many islands of considerable extent. Connected to the north are several lakes in which there is superb fishing.



Part of Channel near Jones' Falls.

#### The Ottawa River Navigation Company.

**Jones' Falls** is one of the most beautiful spots in Outario. It is not only beautiful, but interesting and historic. The dam at the falls is a stupendous piece of work, and at the time it was built was the largest structure of the kind in the world. Read the size of it: four hundred feet long, three hundred and one feet thick at the base and ninety feet high. It is horseshoe in shape, and the mason work is most enduring. The locks, four in number, were cut through the solid rock, and each one lifts the boat twentytwo feet. At the top is simply fairy land. There are



many nooks, bays and inlets, and pretty places which are taken advantage of by camping parties. No better fishing exists anywhere than there is in this locality. An empty string on a fishing journey is an unknown thing here.

Leaving Jones' Falls, "The Quarters' are entered. Here is where the headquarters of the construction staff were established. Sand Lake is next entered.

The next lake is Opinicon, or Wild Potatoe Lake. It is six miles long and two wide, and is literally covered with islands.

Passing through Chaffey's Locks, Indian Lake is reached. Its shores are high and rugged and the scenery wild. The steamer glides through a little isthmus and into my wit



of an fu in we Of

it m w ar T in th ba fo

> S an R Is il

C

Snap Shots on the Ottawa River and Rideau Lakes.

into Clear Lake, and later through Fiddler's Elbow, a mystifying place, into Newboro Lake, which is dotted with beautiful islands of different sizes.

Touching at Newboro, a pretty village of one thou-



The Russell, Uttawa.

sand inhabitants, the boat is lifted by the last lock on the up-grade, and then passes through a cut, a mile long, and into Little Rideau Lake, which is the summit level. The next body

of water is Big Rideau, which is twenty-one miles long and varies in width from one to eight miles. There are

fully two hundred islands in this lake.

The last lock is Hartwell's, about two miles from Ottawa. Passing through it the steamer enters Mutchmore's Cut, the shores of which are lined with cedars and summer residences. The deep cut, about a mile in length, is navigated and the steamer drops into the



The Gilmour, Ottawa.

basin at Ottawa. The "James Swift" leaves Ottawa for Kingston every Tuesday and Friday at 3 p.m.

## CONNECTION FOR THE THOUSAND ISLANDS VIA KINGSTON.

.....

The steamer "James Swift" upon arrival at Kingston connects with the steamers of the Thousand Islands and St. Lawrence River steamboat companies. These resorts are also accessible *via* New York Central & Hudson River Railroad, connecting with steamers of the Thousand Island Steamboat Company at Clayton, and Cape Vincent.

Enclose 2c. to B. W. FOLGER, Jr., Kingston, for illustrated pamphlet.

Ontario. c. The d at the kind in et long, l ninety on work vere cut twentyhere are



which are ter fishing An empty g here. e entered. ction staff

Lake. It y covered

Lake is the scenery hutus and

## TIME-TABLE FROM OTTAWA TO KINGSTON.

## Steamer "James Swift"

will leave the Ottawa Forwarding Co. Wharf, Canal Basin, Ottawa, every Tuesday and Friday, at 3 p.m., calling at

																				6.30	p. n1.
Manotick		•	•		•	•		•	•	•	•	•	•	•	•	•	•	•	•	7.30	<b>.</b>
Lindeav's Wharf	۱.											•	•	•	•	•	•	•		1.3-	
																				0.30	4.6
- · · · · · · · · · · · · · · · · · · ·																				9.30	
Mr																	•		-		
Smith's Falls, W	• •	1.1.			av	a1	nđ	S	at	ur	da	v								5.00	a.m.
Oliver's Ferry .	C		ic.a	rta 6	• )	u														6.45	**
Oliver's Ferry .	•	•	·			•	•	•	•	•		·	•							8.00	44
Portland	•	•	٠	٠	•	•	•	•	•	•	•		'	•		·	Ċ			0.45	6.6
Manhoro															•	•	•	•			
Tomes' Falls													٠	•	•	•	•	•			
() 1 Dout																				****0	
Kingston Mills																				. 3.00	
Kingston		•	•																	. 7.00	
Kingston	•	•	*	•	•	•		•													

## TIME-TABLE FROM KINGSTON TO OTTAWA.

## Steamer "James Swift"

will leave Swift's Wharf, Kingston, every Monday and Thursday at 6 a.m., calling at

Kingston Mills																				7.00	a.m.
Seeley's Bay																				10.30	**
Seeley's Bay	•		·	•	•	•	•	•	•	•	•		•							11 20	4.6
Jones' Falls	•	•	•	·	·	٠	·	·	·	·	·	•	·	·	·	•	•	•	•	11.30	n 111
Mambara																•		•	•	1.30	P
Weatport																		•	•	3.30	
Portland		•													,					5.00	**
Portland	. '	•	•		•	•	•	•	•	•		·		·						6.15	
Oliver's Ferry	• •	•	•			·	·			•	•	•	•		•	·	·				
Smith's Falls											•	·	•	·	·	·	٠	•	•	0.00	
Merrickville .																				11.00	
Burritt's Rapid																				1.00	a.111.
Burritt's Rapi	15				· `	•		,	T											2.15	6.6
Beckett's Bridg	ge,	1	`ue	SC	lay	r a	1.0	i	ŀr	a	ay		•			•				2.1.3	
Lindsay's Wha	ırf														•		•			. 3.15	
Manotick .																				. 4.30	**
Manotick .																				8.00	**
Ottawa	•	•	•				• •		• •	•			•	•					•		
				1.		.1.		. 1.	~				ahl	е 1	vit	ho	nt	110	əti	ce.	

Right reserved to alter above time-table without notice.

CAPT. D. NOONAN, PROPRIETOR, KINGSTON, ONT.

## Sp at

## T

Aylı

#### STE

H reaso H Man

48

.19

# Spend your Summer at Aylmer, Quebec.

Only 35 minutes ride from Ottawa Over the finest equipped Electric Railway in Canada.

THE HULL ELECTRIC COMPANY'S CARS leave Hull, from the Ottawa Electric Railway terminus every ten minutes in Summer, running through to Aylmer, Hotel Victoria, and Queen's Park.

## Splendid Boating, Good Fishing, In Cake Deschenes.

STEAMBOAT EXCURSIONS TO CHATS RAPIDS AND QUYON.

HOTEL VICTORIA, new, all modern conveniences, reasonable rates, open all the year.

For further particulars, address H. S. DUNNING, Manager, Hotel Victoria, or

W. R. TAYLOR,

SEC.-TREAS. THE HULL ELECTRIC CO., AYLMER, QUEBEC.

ON.

9

,

Ottawa,

30 p.m. 30 66 30 " 30 \*\* 15 " 00 a.m. 6.6 45 66 00 66 .45 .30 " .00 p.m. .45 6.6 .00 .00 \*\*

WA.

,,,

Thursday

7.00 a.m. 0.30 '' 1.30 " 2.30 p.m. 6.6 3.30 66 5.00 ... 6.15 .. 8.00 4.6 11.00 1.00 a.m. 6.6 2.15 ... 3.15 4.30 " 8.00 "

ETOR, N, ONT.

Hats~

50

THE NEWEST DESIGNS. BEST...

... English and American Makers.

Furs-

IT WILL PAY THE TOURIST TO SEE US IN THIS LINE."

## HENRY J. SIMS & Go.,

HATTERS AND FURRIERS,

108 Sparks Street,

OTTAWA.

## ► Balmoral Castle Hotel, ► MONTREAL.

ONE OF THE MOST CENTRALLY LOCATED A. ARCH. WELSH, HOTELS IN THE CITY. ACCOMMODATION FOR 400 GUESTS. PROPRIETOR.

This favorably known hotel has recently been refitted at a cost of \$40.000 It is conducted on the American and European plan; and is palatial in appointment, yet home-like. Elegant lofty Duing Hall, Ball Room and Café The improvements include new plumbing and modern sanitary arrangements; new carpets and furniture; also the conduit system of elect<sup>1</sup> lighting — the safest in the world.

FINE CUISINE UNDER AN EXPERIENCED FRENCH CHEF AND PERSONAL SUPERVISION. TABLE D'HOTE, MUSIC, 5 TO B P. M. FREE BUSSES MEET ALL TRAINS AND BOATS.

Street cars to all parts of the City pass the door every two minutes. TERMS AMERICAN PLAN \$2.00 TO \$4.00 EUROPEAN, \$1.00 AND UPWARDS.

F

## ...Smoke...

LA MANOLA CIGAR

## The new 10c. Gigar,

MANUFACTURED BY

The Blackstone Cigar Factory,

MONTREAL.

## akers.

HIS LINE.

••

TAWA.



## WELSH,

ost of \$40.000 s palatial in om and Café tarv arrangeect lighting

8 P. M.

TO \$4.00 UPWARDS.

GAR

,

etory,







F. X. St-Jacques,

Proprietor.



Ouick Work. of Quick Work for

We Make a Specialty Travelers.

WHEN IN OTTAWA

52

Star Laundry Go. TRY THE

20100

... 48 Queen Street.

F

ō

i1 r d

PHONE 577.

## **Fine Groceries**

Campers' Supplies a Specialty.

It will pay parties from ont of town to call and SEE US.

Orders neatly packed and promptly shipped.

## COWAN & SON,

OTTAWA. 166 SPARKS STREET,

## W. H. MARTIN...



Merchant Tailor,

133 Sparks Street,

... OTTAWA.

Advertisements. Che... Che... Che... Che...

Windsor, Ottawa, Canada.

53

Further Enlargement of 40 Rooms.

Rates graduated according to location of Rooms.

76 SPARKS STREET,

Ibotel Cecil,

#### Wellington St.

....Ottawa.

#### OTTAWA.

THE proprietor of this new hotel has studied the comforts of the travelling public so long and so carefully, that every traveller finds his smallest needs anticipated, and a hundred comforts awaiting him, not usually found in a hotel.

4

Altogether, the Hotel Cecil is one of the most comfortable, convenient and moderate priced hotels in Canada, and is thoroughly first-class in every appointment.

Perfect cleanliness, good food well cooked, convenience in reaching Parliament Buildings and the centre of the business district, and electric railways in every direction.

...RATES: \$2.00 UP... G. H. GENSLINGER, Proprietor.

treet.

ecialty

for

ecialty.

ò.

hipped.

WA.

bant r.

TAWA.



Advertisements. 54 R. ANDERSON, Electrical - +++ -Contractor, 158 Canal St., OTTAWA, Ont. TELEFHONE 958. JAMES A. OGILVY & SONS, The Largest Exclusive Dry Goods Store in Ganada, CORNER ST. CATHERINE AND MOUNTAIN STREETS, MONTREAL. FRASER, VIGER & CO. Italian Warehouse, The Leading House in Canada for 207, 209 & 211 St. James St. Fine Groceries, Provisions, MONTREAL. Wines, Liquors & Fine Havana Cigars. ESTABLISHED 1869. ...J. H. WILSON... IMPORTR AND DALER IN Shelf and Heavy Hardware. Bar and Hoop Iron, Paints, Oils, Varnishes, Carriage Wood and Trimmings. Stoves and Tinware, Drain Pipe, Cement, &e.,&c. ..... MONTREAL. 1874 NOTRE-DAME STREET, BRANCH IN VALLEYFIELD.

SA)

An

Gl

F

F

55

## THE BUSHNELL CO., LTD.,

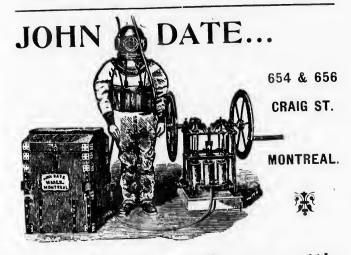
REFINERS AND IMPORTERS OF

## Petroleum and its Products.

SARNIA PRIME WHITE, CROWN ACME WATER WHITE.

American "Acme" Prime White, American "Acme" Water White, Pratt's Astral Oil,
Globe Engine, Cylinder and Machine Oils, Arctic Cup and Motor Greases, Renown Engine and Atlantic Red Oils.

REFINERIES: SARNIA AND PETROLEA. WAREHOUSES: MONTREAL AND QUEBEC. HEAD OFFICE: BOARD OF TRADE BUILDING, MONTREAL.



## Brass Founder 🔊 Goppersmith.

Diving Apparatus \_\_\_\_\_ Patent Dry-Earth Closet Commodes. Plumber, Gas and Steamfitter. ELECTRIC BELLS AND WIRING.

Ont.

NS,

۱,

FREAL.

Э.

lames St.

N...

е,

ings,

c.

TREAL.

## Lindsay-Nordheimer Go. — Pianos

#### 2366 St. Catherine Street,

#### MONTREAL.

This firm supplies a beautiful HEINTZMAN & CO. Upright Piano for the steamer "SOVEREIGN." We take pleasure in referring our patrons to the firm.

## THOMAS LIGGET,

IMPORTER OF

## Carpets, Curtains, Floor Cloths,

175 to 179 Sparks St., OTTAWA AND Glenora Buildings, MONTREAL.

## JAMES M. AIRD, Bread, Cakes & Candies

Factory & Office : 99 & 103 St. Urbain Street. RETAIL STORES: 1859 Notre-Dame Street, 2721 St. Catherine Street, Telephones 1025, 1340, 6488. MONTREAL.

ESTABLISHED 1870.

GEO. F. PHELPS,

IMPORTER, WHOLESALE & RETAIL DEALER IN

Oysters, Fish, Game, Poultry, &c.,

56 Victoria Square, ....MONTREAL.

Telephone 519.

**MOTTO: ''THE BEST.''** On the boat, and at all stopping places, ask for

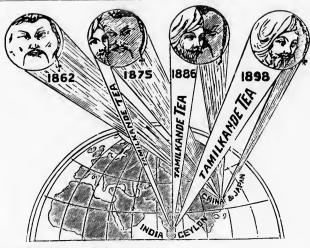


Also, note that Caledonian leads all Natural Mineral Waters. CHARLES GURD & CO., MONTREAL. AL

peı gro jus

TA

TI



#### ALMOST A TOTALITY ...

& CO. /e take

ths,

ies

TREAL.

&c.,

EAL.

Ε,

ER, CTAR, DDA,

&C. ets. REAL.

reet.

Ś,

Your faither will remember when the ECLIPSE was in its penumbral stage only. Nowadays TAMILKANDE teas—British grown teas, remember—are in the ASCENDANT the world over just like other things British.

Sealed Lead Packets only, 25c., 30c., 40c., 50c., 60c. TAMILKANDE TEA CO., IMPORTERS, 18 ST. MAURICE ST., MONTREAL. DIRECT IMPORTERS OF ASSAM AND CEYLON TEAS. Write for Sample order.

The Foremost Pianos of the Day, and Largest Selection in Ganada.



STEINWAY, KNABE, NORDHEIMER, MASON & RISCH, GERHARD HEINTZMAN,

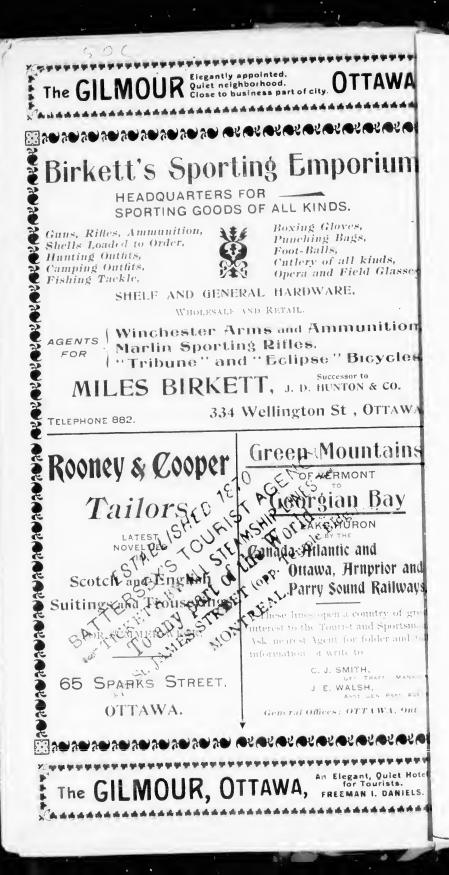
Pianos of Roble Tone & Exquisite Finish.

SOLE AGENTS:

J. L. ORME & SON,

189 SPARKS STREET,

....Оттаwa.



# )TTAWA

## oriun

S.

ves, lags,

all kinds, Field Glassez

E,

#### munition

#### Bicycles

ssor to TON & CO.

t, OTTAWA

## ountains

MONT

## nn Bay

URON

#### ic and Arnprior and bund Railways

a country of grouist and Sportsman for folder and 10 to to

MITH, GIT TRAFF MANAN VALSH, ANGT GEN PASS AU OTTAWA, OHL

#### 

egant, Quiet Hotel for Tourists. EMAN I. DANIELS.

\*\*\*\*\*\*\*

.



