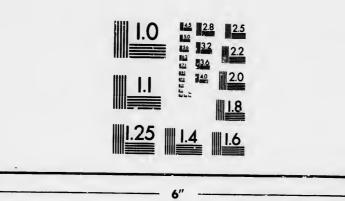


## IMAGE EVALUATION TEST TARGET (MT-3)



Photographic Sciences Corporation

23 WEST MAIN STREET WEBSTER, N.Y. 14580 (716) 872-4503 SIM STATE OF THE S

CIHM/ICMH Microfiche Series.

CIHM/ICMH Collection de microfiches.



Canadian Institute for Historical Microreproductions / Institut canadien de microreproductions historiques



C) 1986

#### Technical and Bibliographic Notes/Notes techniques et bibliographiques

The Institute has attempted to obtain the best original copy available for filming. Features of this copy which may be bibliographically unique, which may alter any of the images in tha reproduction, or which may significantly change the usual method of filming, are checked below.		L'institut a microfilmé le meilieur exemplaire qu'il lui e été possible de se procurer. Les détails de cet exemplaire qui sont peut-être uniques du point de vue bibliographique, qui peuvent modifier une image reproduite, ou qui peuvent exiger une modification dens la méthode normale de filmage sont indiqués ci-dessous.					
Coloured co				Coloured pag Pages de cou			
Covers dama	nged/ endommagée	•		Pages damag Pages endom			
	red and/or laminat estaurée et/ou peli	7			ed and/or iami rées et/ou pei		
Cover title m	nissing/ ouverture manque				oured, stained rées, tachetée		
Coloured ma	ips/ raphiques en coulei	ar		Pages detach Pages détach			
	(i.e. other than blueur (i.e. autre que			Showthrough Transparence			
	tes and/or iliustrat ou iliustrations en			Quality of pri Qualité inéga	nt varies/ le de l'impres:	sion	
	other meterial/ autres documents				olementary ma ı matériei sup;		
La re liure se	g may cause shado r margin/ rrée pout causer de long de la marge i	l'ombre ou de la		Only edition a	disponible		
Biank leaves added during restoration may appear within the text. Whenever possible, these have been omitted from filming/ Il se peut que certaines pages blenches ajoutées lors d'une restauration apparaissent dens le texte, mais, lorsque cela était possible, ces pages n'ont pas été filmées.				slips, tissues, ensure the be Les pages tot obscurcies pa etc., ont été f	or partially of etc., have be st possible im alement ou pa ir un feuillet d 'Ilmées à nouv illeure image ;	en refilmed ( age/ irtiellement 'errata, une ( eau de façor	pelure,
Additional commentair	omments:/ es supplémentaires	:					
		atio checked below. duction indiqué ci-d					
10X	14X	18X	22X	26	×	30X	
128	164	20X	1	24¥	28.4		227

The to the

The post of t

Original beg the slor other slor or li

The sha TIN whi

Maj diffe enti beg righ requ met The copy filmed here has been reproduced thanks to the generosity of:

Douglas Librery Queen's University

The images eppearing here are the best quality possible considering the condition end legibility of the original copy and in keeping with the filming contract specifications.

Originei copies in printed peper covers ere filmad beginning with the front cover end ending on the last pege with e printed or illustreted impression, or the beck cover when eppropriete. All other originel copies ere filmed beginning on the first pege with e printed or illustreted impression, end ending on the last page with e printed or illustreted impression.

The last recorded frame on each microfiche shall contain the symbol → (meening "CONTINUED"), or the symbol ▼ (meening "END"), whichever applies.

Maps, plates, cherts, etc., mey be filmed et different reduction ratios. Those too lerge to be entirely included in one exposure are filmed beginning in the upper left hend corner, left to right end top to bottom, es meny fremes es required. The following diagrems illustrete the method:

L'exempleire filmé fut reproduit grâce à le générosité de:

Douglas Library Queen's University

Les imeges suiventes ont été reproduites avec le plus grend soin, compte tenu de le condition et de le netteté de l'exempleire filmé, et en conformité avec les conditions du contret de filmege.

Les exempleires origineux dont le couverture en pepier est imprimée sont filmés en commençant per le premier piet et en terminent soit per le dernière pege qui comporte une empreinte d'Impression ou d'iliustretion, soit per le second plet, seion le ces. Tous les eutres exempleires origineux sont filmés en commençent per le première pege qui comporte une empreinte d'Impression ou d'Illustretion et en terminant par le dernière page qui comporte une telle empreinte.

Un des symboles suivents appareîtra sur la dernière imege de cheque microfiche, selon le ces: le symt pie → signifie "A SUIVRE", le symbole ▼ signifie "FIN".

Les certes, pienches, tableaux, etc., peuvent être filmés à des taux de réduction différents. Lorsque le document est trop grend pour être reproduit en un seul cliché, li est filmé à partir de l'engle supérieur geuche, de geuche à droite, et de heut en bas, en prenent ie nombre d'imeges nécesseire. Les diagrammes suivants illustrent la méthode.

1	2	3

1	
2	
3	

1	2	3
4	5	6

elure, à


rata o

tails

du odifier une

mage

32X



## HINTS FOR PLEASURE SEEKERS.

THE

# THOUSAND ISLANDS,


THE ARCHIPELAGO OF THE



## ST LAWRENCE RIVER

BY ONE WHO HAS BEEN THERE

WATERTOWN, N. Y.:
TIMES AND REFORMER PRINTING AND PUBLISHING HOUSE.
1886.



'And they were happy, and well content, sailing the way the river went."

c/cP Golden liner June 1975



There St. Lawrence gentlest flows, There the south-wind softest blows, There the lilies whitest bloom, There the birch has leafiest bloom, There the red deer feed in spring, There doth glitter wood-duck's wing, There leap the muskallonge at morn, There the loon's night song is borne, There is the fisherman's paradise, With trolling-skiff at red sunrise.

# THE THOUSAND ISLES.

BY HON. CALEB LYON.

HE Thousand Isles, The Thousand Isles, Dimpled the wave around them smiles. Kissed by a thousand red-lipped flowers, Genmed by a thousand emerald bowers, A thousand birds their praises wake, By rocky glade and plumy brake, A thousand codars' fragrant shade Falls where the Indians' children played, And Fancy's dream my heart beguiles While singing thee, The Thousand Isles.

The flag of France first o'er them hung,
The mass was said, the vespers sung.
The friars of Jesus hailed the strands
As Blessed Virgin Mary's lands,
The red men mutely heard, surprised,
Their heathen names all christianized.
Next floated a banner with cross and crown,
'T was Freedom's eagle plucked it down,
Retaining its pure and crimson dyes
With stars of their own, their native skies.

The Thousand Isles, The Thousand Isles, Their charm from every care beguiles. Titian alone hath power to paint The triumph of their patron saint, Whose waves return on Memory's tide; LaSalle and Piquet, side by side Proud Frontenac and bold Champlain, There act their wanderings o'er again; And while their golden sunlight smiles, Pilgrims shall greet thee, Thousand Isles.



HON. R. A. LIVINGSTON'S ISLAND.

## A SUMMER PARADISE.

THE THOUSANDALISLANDS.

ATURE nowhere presents more alluring charms than in that labyrinth of land and water, known as The Thousand Islands of the St. Lawrence, and nowhere else, during our sultry summers can pleasure and health seekers find the objects sought in larger measure. In the old Indian days this beautiful extent of the river was called Manatoana, or Garden of the Great Spirit, "and well might the islands when covered with thick forests, the deer swimming from wooded isle to wooded isle, and each little lilly-padded bay nestling in among the hills and bluffs of the islands, and teeming with waterfowl, seem to the Indian in his half poetic mood like some beautiful region dedicated to his Supreme Deity."

#### HISTORICAL.

This region has a history full of romantic interest, as anyone can imagine when he remembers that it has four times been the border land between contending nations: First between the two great Indian races, the Algonquins, and the Iroquois; next between the French and the English, and twice between the English and Americans. But our space is too limited for more than a few items.

The St. Lawrence was discovered by Jacques Cartier, a good Catholic on St. Lawrence's day in 1535, hence the name. Fort Carleton, the ruins of which are seen upon the upper end of Carleton Island, just below Cape Vincent, was built in the beginning of the Revolutionary war by the British commander.

Gen. Carleton. It was the principal military station above Montreal, and remained in the possession of the British until the beginning of the war of 1812. The boundary line between Canada and the United States which runs through these islands was not defi-

nitely settled until 1822. The first steamboat on the St. Lawrence, was the Oneida in 1817. It caused great excitement along the shores.

The Patriot War, a Canadian outbreak, which led to exciting military adventures on the St. Lawrence, occurred in 1837 to 1839. During this war the British steamer Sir Robert Peel, was fired and burned on the south side of Wells Island on the night of May 20th, 1838, and the "Battle of the Windmill" occurred near Prescott in November of the same year, a memorable battle to the clder Crossmon, who was taken prisoner during the engagement, tried and sentenced to be shot. Owing to his extreme youth a respite was obtained and he was afterwards ransomed, thus barely escaping with his life.



THE WINDMILL.

#### GEOLOGICAL.

The geological formation of the Thousand Islands is mostly gniess rock of the Laurentian period. The rock is composed largely of a reddish feldspar, with mixtures of quartz and hornblende, and a little magnetic iron ore. There are also occasionally thin veins of trap and greenstone, and in places a variety of crystalline mineral forms. Potsdam sandstone occurs among the islands in thick masses, rising sometimes into high cluïs. Before reaching Brockville from above, and for a long distance below, a calciferous sandstone and the older limestones continue the only rock, and in these are

found the organic remains of lower forms of animal and vegetable life.

#### EARLY ACCOUNTS.

The first mention of the Thousand Islands was by Samuel Champlain, who visited Lake Ontario and the upper St. Lawrence in 1615. In his meagre descriptions he mentions some beautiful and very large islands at the beginning of the St. Lawrence. It is supposed that some French explorers who went up the river about 165c, gave the region its present name "Milles Isles," or Thousand Islands. In the papers relating to De Courcelle's and De Tracy's expeditions against the Indians in 1666, the islands are complained of as "obstructing navigation and mystifying the most experienced Iriquois pilots."

In the year 1620 a Capt. Ponchot described the region somewhat minutely in his journal, which was afterwards published in Switzerland, and there have been frequent allusions to, and descriptions of it written and published from that time to this. The picturesque scenery of this spot also seems to have made a lasting impression upon French artists, as one of the finest paintings which greets the eye of an American on entering the Picture Gallery at Versailles, presents a view of these attractive wilds.

#### IN ROMANCE AND SONG.

We find them occasionally in the poetry and fiction of this latter period. "The Canadian Boat Song," by the great Irish poet, Thomas Moore, commencing:

"Faintly as tolls the evening chime
Our voices keep tune and our oars keep time,"

was written in 1804, it is said, on Hart's Island, opposite The Crossmon. During their passage down the river James Fennimore Cooper and Washington Irving visited the Thousand

Islands and were fascinated by them. Cooper makes them the scenes of some of the most interesting incidents of "The. Pathfinder," from which we copy the following:

"By sunset again the cutter was up with the first of the islands that lie in the outlet of the lake, and ere it was dark she was running through the narrow channels on her way to the long. sought station. At 9 o'clock, however, Cap insisted that they should anchor, as the maze of islands became so complicated and obscure, that he feared, at every opening, the party would find themselves under the guns of a French fort. \* \* \* The islands were so numerous and small



as to baffle calculation, though occasionally one of a larger size than common was passed. Jasper had quitted what might have been termed the main channel, and was wending his way, with a good stiff breeze and a favorable current, through passes that were sometimes so narrow that there appeared to be barely room sufficient for the Scud's spars to clear the trees; at other moments he shot across little bays, and buried the cutter again amid rocks, forest and bushes. The water was so transparent that there was no occasion for the lead, and being of very equal depth, little risk was actually run."

Farther on he describes the island where "The Pathfinder" and his party secreted themselves, which is so good of many others that we insert it here:

"Lying in the midst of twenty others, it was not an easy matter to find it, since boats might pass quite near and, by the glimpses caught through the openings, this particular island would be taken for a part of some other. Indeed, the channels between the islands that lay around the one we have been describing, were so narrow that it was even difficult

8 t 7.

bert 838, ar, a nent, and

lands
The
lspar,
a litionalplaces
tsdam

ching ce belimese are

visited e men-It is gion its rcelle's

is jourllusions resque ists, as Picture to say which portions of the land were connected, or which separated, even as one stood in their centre, with the express desire of ascertaining the truth. The little bay, in particular, that Jasper used as a harbor, was so embowered with bushes and shut in with islands, that the sails of the cutter being lowered, her own people on one occasion, had searched for

hours before they could find the Scud, on their return from a short excursion among the adjacent channels in quest of fish."

#### IN THE PRESENT.


"Now, however, the inexorably rotating kaleidoscope of time has shaken away the savage scenes of old, never to be repeated, and new ones appear to the eye of the present. No longer in Aiexandria Bay-fortunately still beautiful-does Nature reign in silent majesty, for the constant flutter and bustle of the life and gayety of a summer resort have superseded her. But although Alexandria Bay is in the continual tumult of life, for some fortunate and almost unaccountable reason, the Thousand Islands are not in the least tinctured with the blase air of an ordinary watering-place, nor are they likely to become so. There are hundreds, thousands of places. rugged and solitary, among which a boat can glide, while its occupant lies gloriously indolent, doing nothing but reveling in the realization of life; little bays almost land-locked, where the resinous odors of hemlock and pine fill the nostrils, and the whispers of Nature's unseen life seem but to make the solitude more perceptible.



SAFE POINT.

Sometimes the vociferous cawing of crows sounds through the hollow woods, or a solitary eagle lifts from his perch on the top of a stark and dead pine, and sails majestically across the blue arch of the sky. Such scenes occur on a heautiful sheet of water called Lake of the Isle, lying placidly and halmily in the lap of the piney hills of Wells Island, reflecting their rugged crests in its glassy surface, dotted here and there by tiny islands. In the stillest

bays are spots that seem to lie in a Rip Van Winkle sleep, where one would scarcely be surprised to see an Indian canoe shoot from beneath the hemlocks of the shore into the open, freighted with a Natty Bumpo or a Chingachgook, breaking the placid surface of the water into slowly widening ripples. In such a spot, one evening after a day spent in sketching, when paddling our boat about in an indolent, aimless way, looking down through the crystal clearness of the water to the jangle of weeds below, now frightening a pickerel from his haunt or starting a brood of wood duck from among the rushes and arrow-heads, we found ourselves belated. As the sun set in a blaze of crimson and gold, two boatmen moving homeward passed darkly along the glassy surface that caught the blazing light of the sky, and across the water came, in measured rythm with the dip of their oars, the tune of a quaint old half-melancholy Methodist hymn that they sang. We listened as the song trailed



FIDDLER'S ELBOW.

after them, until they turned into an inlet behind the dusky woods and were lost to view. From such romantic and secluded recesses, one can watch the bustle and hurry of lite as serenely as though one were the inhabitant of another planet."

#### IN RECENT LITERATURE.


During the past few years wherein the Thousand Islands have suddenly become one of the leading resorts for summer recreation, they have been prominent in the current literature and pictorial illustrations of the country. Newspapers and magazines have made them the subject of many long and interesting articles; reporters, essayists, romancers, poets and humorists have seemed to vie with each other in calling the attention of the public to this place of enchantment; and the consequence is that a vast and annually swelling tide of humanity flows that way, and many linger there from early June until late October.

od in cular, that d for Scud, arsion quest

ly ronaken
never
opear
onger
ostill
silent
r and
of a
l her.
is in
some

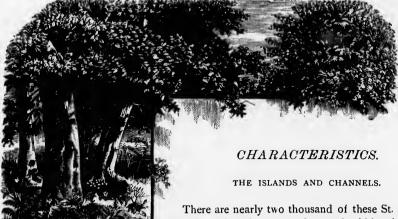
blase, nor There laces, ich a upant othing f life; where and ispers out to otible.

litary cross ke of ecting tillest Fair St. Lawrence! What poet has sung of its grace As it sleeps in the sun, with its smile-dimpled face Beaming up to the sky that it mirrors? What brush Has e'er pictured the charm of the marvelous hush Of its silence, or caught the warm glow of its tints As the afternoon wanes, and the even-star glints In its beautiful depths? And what pen shall betray



AT NOBBY ISLAND.

The sweet secrets that hide from man's vision away
In its solitudes wild? 'Tis the river of dreams;
You may float in your boat on the bloom-bordered streams,
Where its islands like emeralds matchless are set,
And forget that you live, and as quickly forget
That they die in that world you have left; for the calm
Of content is within you, the blessing of balm
Is upon you forever.—Anon.



There are nearly two thousand of these St. Lawrence islands, and perhaps one thousand within six miles of Alexandria Bay, this being the central part of by far the most beautiful and wonderful section of the river. They are nearly all small, usually varying in size from a few square yards of surface to several acres. Many of them are separated only by narrow channels, which are generally deep, but sometimes shallow. Quiet and inviting little bays are found here and there. All the islands are thickly studded with trees of rich toliage, but generally of moderate or stunted growth, many of which stand close to the water's edge, and afford cooling shade to passing boatmen. In the bays and by the sides of the islands is excellent fishing, bass and

pickerel being the principal fish, but the famous muskallonge is sufficiently numerous to warrant the fisherman in expecting an electric bite from him at any moment, which will put his strength and skill to their utmost test.

#### WELLS ISLAND.

Special mention should here be made of the largest of the islands, the lower end of which is just below the village of Alexandria Bay. It is eight miles long and from a few feet to four miles wide. Portions of it have been cultivated as farms for the last half a century. Other parts are charmingly wooded, and some of its rock features are exceedingly picturesque. The lower portion is separated into two parts by the "Lake of the Islands," which is connected with the river

on the American and Canadian sides by two narrow channels. This quiet lake, three or four miles long, is fringed with rich foliage and occasional bold rocks, and is a favorite fishing and hunting resort.

#### AS A SUMMER RESORT.

OLD TIMES.

Not until 1872 was the attention of the general public turned to the Thousand Islands as a "watering place," or resort for pleasure seekers and invalids, although some discerning



INLET TO THE RIFF.

ones had been in the habit of spending a few summer days or weeks there for more than a quarter of a century There Governor previous. Seward shook hands across the party chasm with Silas Wright, and caught bass and muskallonge with him from the same boat, exchanging practical quotations and cheerful jokes instead of political opinions and arguments. There Rev. Dr. Geo. Bethune dropped theology, and Gen. Dick Taylor forgot military tactics, and floated sociably together down There among the islands. the wily Martin Van Buren, his witty son John, Frank

Blair, and other politicians of the old school, found respite from the affairs of the State and partisan squabbles, and were soothed and softened by the influences of nature. And when these intellectual giants returned from their fishing expeditions they found rare good cheer and comfort in the unpretentious old Crossmon House at the Bay, where the elder Crossmon was then known as the prince of country landlords, and in such goodly company learned thoroughly the fine art of managing and entertaining guests.

In the summer of 1872 two or three things occurred opportunely to draw immediate attention to the river attractions. George W. Pullman, the palace-car king, had become enamored with the place, purchased a beautiful island nearly opposite the Bay, and erected thereon suitable buildings for a luxurious summer residence. By his invitation, in 1872, Gen. Grant and family and a party of friends went to Pullman's Island, as his guests, and remained eight days. The same season a large party of New York and Southern editors



CATCHING MUSKALLONGE.

made an excursion to the islands, and dined al fresco on the same island, the viands being furnished from the cuisine of the Crossmon House. These two events brought the islands to the notice of the people in all parts of the country.

So when the big new hotels were opened in the summer of 1873, the people at once began to hasten to them, and since then they have continued to come every year in large

numbers. About the same time there began to be a great demand for islands on which to build summer cottages. A large number were sold in 1872 and '73, and the demand and sale have continued each year since. Of course the best of the islands have now been appropriated, but there are many desirable ones left, and beautiful points also on the main shore and on Wells Island.

e

ds oit er ore

oss las

nd ing ind pogueo.

got ted own here ren, ank

and hen

oss-

any

### DISTINGUISHED GUESTS.

The Crossmon has been particularly honored of late by being the chosen stopping place of President Arthur, Gen. Sheridan, Cardinal McCloskey, Herbert Spencer, Charles Dudley Warner and the artist Reinhart.

#### FISHING PICNICS.

Several of these enjoyable affairs come off every pleasant day. A party of from ten to twenty-five ladies and gentlemen set off in a steam yacht for some distant fishing-ground, taking liberal supplies from the hotel, and about half as many oarsmen as excursionists.

Each oarsman takes his own skiff and fishing tackle. The boats being towed in single file behind the yacht, present the appearance of some strange marine animal with a very long tail. An island is selected as the base of operations, and here the yacht is moored to the shore and the party separates, each skiff with its two or three occupants taking a different direction, with the understanding to meet again at that island for dinner. At the appointed hour the boats return, and the oarsmen nearly all of whom are good cooks, set at work preparing dinner. A fireplace is quickly improvised out of rocks, and the savory odors of a hot dinner soon mingle with the piney odors of the woods. The yacht carries boards for tables and the island sup-



plies rocks to support them. The afternoon is spent in rambles on the adjacent islands, or in story-telling under some big tree, while two or three drowsy gentlemen go off to sleep under the influence of the fresh air and a hearty dinner. Frequenters of the islands often bring hammocks with them for these occasions.



PICNIC DINNER ON AN ISLAND.

es

en id, sts.

The state of the s

けったが、

nds, or o sleep s often



In 1823 all the islands on the American side between Ogdensburg on the St. Lawrence and Grindstone Island in Lake Ontario were granted to Elisha Camp of Sackets Harbor, and all titles within these limits must be traced to this proprietor.

Island Royal, owned by Mr Royal E. Deane of New York, is situated opposite Point Vivian, two miles from Alexandria Bay, and quite near Wells Island. The veranda of the cottage is twenty feet, above the water, and from this elevation a view unsurpassed upon the channel may be enjoyed. Many of the river

captains pass within hailing distance of this beautiful spot. Mr. Deane and family for many years have been summer residents upon the river.

Just above the village in the American channel, is Warner Island, own-

ed by H. H. Warner, of Rochester, who is famous for the magnitude, boldness and success of his business operations. The line steamers pass within a few teet of his cottage. Mr. Warner and family are in the habit of remaining here two or three months of the year, and their gracious hospitalities have won them hosts of friends among the frequenters of the housand Islands.

We have already referred to Pullman's Island.



WARNER ISLAND, AS SEEN FROM WELLS' ISLAND.

S. meri-

he St.
Lake
np of
these
tor.
York,
andria
e cottion a
e river
Deane

ver.

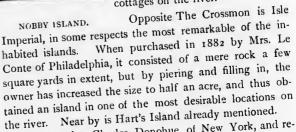
l, ownsuccess

Mr.
ar, and
s of the

Near by is Nobby, which, owing to its position and natural formation is one of the 18 most desirable among the islands. The owner, H. R. Heath of New York, has devoted

ments both on Nobby and the famous Oven which is also in his possession.

Rye Island has recently been purchased by Nathaniel W. Hunt, of Brooklyn, and re-christened St. Elmo. The cottage is a prominent one, and is the design of the architect who has built most of the finest cottages on the river.



Plantagenet Island was purchased by Judge Charles Donohue, of New York, and rechristened "St. John." He has built a handsome cottage upon it and is constantly making improvements.

The details might be indefinitely extended.



A short distance down the river from the Bay is a triplet of charming little islands. They are: Little Lehigh, owned by Chas H. Cummings, of New York; Sport, owned by Mrs. H. E. Packer of Mauch Chunk, Pa., and E. P. Wilbur, Bethlehem, Pa., and Idlewild, owned by Mrs. R. A. Packer, of Sayre, Pa. The first two are connected by a handsome wrought iron bridge.

Sport Island is nicely terraced, and a private gas house furnishes the means of illuminating it at night with two hundred lights.

the rove-

been
Hunt,
ed St.
minent
archie finest

is Isle
the inIrs. Le
a few
in, the
hus obions on
oned.
and remaking

le islands. owned by l Idlewild, handsome

of illumin-



and

for s

gic and

It par

mi

the roa

ed

the


in

Ba

fu

Many small capes which scallop the main shores of the river, afford beautiful building sites, and some of them are adorned by handsome cottages. The demand for these capes has increased of late, and it is probable that before many years the shores for a long distance each way from the Bay, as well as the islands, will be thickly studded with cottages,

owned by health and pleasure seekers from abroad. Perhaps the most desirable point on the river was purchased by Dr. J G. Holland, the celebrated author, and late editor of The Century. It is at the mouth of the lovely little bay overlooked by The Crossmon, and only a few rods from it across the water. Dr. Holland has expended many thousands of dollars in erecting here a luxurious cottage and im-



DR. J. G, HOLLAND'S LATE RESIDENCE, "BONNIE CASTLE,"

proving the ground. The point is named "Bonnie Castle," from one of Dr. Holland's The family are in the habit of spending three to four months of the year on this island and here Dr. Holland did much of his literary work.

SOME NAMES EXPLAINED. The historically fur out Devil's Oven is an island so named from a water cave into which a boat can be vowed from the river. This cave was the hiding place for many months of the famous "Ital Johnson" during the Patriot War of 1837-39. Aided and sus-

tained by his daughter Kate, he finally escaped. Goose Bay is a well known fishing and hunting ground three miles from the village. Eel Bay is another at the head of Wells Island. Halstead's Bay is another on the Canadian side. Fiddler's Elbow is a thick and favorite cluster of islands in the Canadian waters.

The Riff is the long narrow inlet to the Lake of the Islands. It is over a mile long, and so narrow that a child can throw a stone across it at any point, and yet is navigable for small yachts.



THE RIFF.

gicus purposes and the accommodation of visitors. Here are held Sunday school, temperance and educational conventions every season.

THE COTTAGES.

The river cottages are numerous and every year important additions are made to them. It is noticeable that as time passes the new ones constructed are more and more costly.

#### PARKS.

Round Island Park occupies a large Island nine miles above Alexandria Bay. It belongs to a Baptist Association, which was organized in the summer of 1879.

The Thousand Island Park of the Methodists is on the upper end of Wells Island, two miles below Round Island. It was started in 1873, and to its natural beauties have been added delightful drives and walks; a village of cottages, bath honess, and buildings for reli-

Westminster Park is at the foot of Wells Island about a mile and a half from the Bay.

It was purchased in 1874 by a Presbyterian stock company, and has been rapidly improved, having now several miles of drives, and some fine buildings. In the midst of the ground is a high hill, to the top of which is a winding roadway. This hill is called Mt. Beulah, and is surmounted by a pentagonal chapel, which will accommodate one thousand persons, and has a tower 136 feet high, presenting one of the best views of the river and islands.

These parks are connected with each other and the Bay many times daily by steamers, which afford delightful little trips.

Although the Thousand Islands are now dotted with



Holland's ar on this

lding

capes

distages,

lland,

ely lit-

. Dr.

ind im-

cave into e for many ed and sus-


village. Eel anadian side. vaters.

cottages and thronged here and there with people, their original wild beauty and enticements remain, the trees and rocks; the majestic flow of crystal pure waters; the yet purer air, with its splendid tonic and healing properties; the every varying views; the opportunities for boating, fishing, hunting, bathing, etc.; all are here, and man has added to them yet more.

#### RIVER SPORTS.

Boating, fishing, hunting, cruising among the islands in row boats or steam yachts,

visiting many points of historical or traditionary interest, picnicking in large or small parties, open air feasting, and lounging under the trees by the water's edge, are terms which sum up the principal sports of the There are many small boats at the Bay, and many good oarsmen stand ready to serve at a moderate price, those who want their ser-These oarsvices. men are a convenience, but not a necessity, to the enjoyments among the islands. They know all the good fishing grounds, can give all needed instruction in the art of catching, will furnish the requisite fishing tackle, and cook the fish in




DESCENDING THE RAPIDS.

dainty and appetizing style when caught.

Black bass and pickerel, large and gamy, abound in these waters-many muskallonge are also caught every season, and the lady or gentleman who hooks and secures one or more of these largest and best of all fresh water fish, becomes the heroine or hero of the day on returning to the Bay.

Ladies are often the lucky ones, and sometimes pull in a muskallonge of enormous size, courageously refusing the while all masculine assistance.



Occasionally a muskallonge weighs as high as forty pounds, a pickerel as high as twenty pounds, and a bass as high as six or seven pounds. The muskallonge are mostly taken between the middle of May and the last of July; the bass bite best between the middle of June and September, while the pickerel are caught early and late in the season, and all the season.

Trolling is the usual and most exciting method of fishing among the islands, though much pleasant still fishing is also done.

ce-

air,

for

ore.

hts.

allonge or more

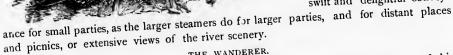
Late fall and early spring, as all hunters know, are the times for shooting duck, when 24 they flock to the bays and coves of this section of the river, by thousands. It is not unusual for a fishing party to return to the Bay at night with a hundred or more fine fish, nor for the hunter to come in with fifteen or twenty broad-billed trophies of his marksmanship.

### STEAMERS AND YACHTS.

The large line steamers are seen plying up and down the river at frequent intervals. All of them touch at the Bay, and many others nearly as large are devoted to excursions. A new company has been formed to meet the demands and necessities of the increasing

travel along the River and Lake Ontario, by putting on a line of floating palaces, similar to those on the Hudson, and costing from \$80,-000 to \$100,000 each.

An important feature of life at the Bay, and among the Thousand Islands, is the great and increasing number of steam yachts, large and small, which glide to and fro over the water and in and out among the island channels, during the pleasure season. Some of these are models of architectural beauty, such as can be seen almost nowhere else. In going considerable distances on the river, these yachts afford a swift and delightful convey-



#### THE WANDERER.

The best way of gaining a comprehensive idea of the magnitude and wildness of this archipelago is by taking a trip on the Island Wanderer. This fast steamer makes two trips daily of forty miles each, taking in on its way some of the most intricate channels among the islands.

### A SCENE OF ENCHANTMENT.

The summer night scenes at the Bay are wierdly enchanting, and European travelers say they remind them of the night scenes at Venice, and are quite as beautiful. The illuminations extend far up and down the river, on gliding yachts, and steamers, on the islands, along the grounds, and in the windows and towers of the great hotels, and added to these are the lights of the village, and nightly displays of Chinese lanterns, Roman candles, rockets and other fireworks. This superb kaleido-cope of river fires must be witnessed to be appreciated.

#### IMPORTANT EFFECTS.


An ardent admirer of the Thousand Islands has said that they were conducive to four important effects: health, happiness, enthusiasm and love. Concerning this last it should be said that Cupid is all powerful here. The momentous question which is the key of

matrimony has been asked and answered many scores of times among these charming islands.

#### ALEXANDRIA BAY.

This village is the central point of interest from its nearness to the most picturesque part of the islands. It has a population of about seven hundred, and is prettily situated on a point of land between two river bays making it almost water bound. The fishing in this vicinity is better than elsewhere owing to the greater number of islands which cause quiet shallows where fish delight to congregate. Here, too, is the

CHURCH OF THE THOUSAND ISLANDS, built in 1851 through the instrumentality of Rev. Dr. George W. Be-



IN CANADIAN WATERS.

thune, of the Reformed Dutch Church, who was a regular visitor at the Bay for many successive years commencing as early as 1845. The church building, which is a chaste stone structure, with truncated tower, stands on a knoll in the edge of the village.

#### METHODIST CHURCH.

There is also a pretty little church recently completed by the Methodists at a cost of about \$6,000, finished inside in black walnut and ask, and nicely carpeted. It has a capacity for seating about 300 persons.

#### PROSPECTIVE EPISCOPAL CHURCH.

Bishop Huntington and others are making an effort to secure the erection of an Episcopal Chapel at the Bay, and a part of the necessary funds have been pledged and collected.

of on g the iber

and

s.

ıg

 $^{\mathrm{nd}}$ 

on

es,

ad-80,-

fro and hanseaare peaulmost g conn the ord a

nvey-

places

of this to trips among


ravelers e illumi-

#### LIBRARY.

A fine library has been established at the Bay for the use of visitors, under the auspices of the Y. M. C. A. It has about one thousand volumes, a large portion of which were generously donated by its founder, Dr. Holland. These will be increased from year to year.



DEVIL'S OVEN.



SPORT ISLAND.

## THE CROSSMON.

THE OLD AND NEW.

We now come to that which provides sweet and invigorating rest after the varied river



sociabilities, we mean THE CROSSMON. The old hotel under the same managenient as the new, has been referred to. It had been the stopping place for visitors to the islands for more than a quarter of a century and acquired during that time a reputation of which any hotel with similar tacilities might be proud. The new, many-towered Crossmon consists of a five story building, covering exactly the site of the old hotel of pleasant memories. It is a picturesque structure, surrounded by wide verandas and traversed by spacious

THE SITUATION AND OUTLOOK.

It is most charmingly situated, close to the river

on the north and the little gem of a bay from which the village takes its name on the east, thus having two water sides. Its windows, verandas and towers afford extensive views of the river and islands in three directions. Most of the prominent islands and cottages may be seen from it, together with miles and miles of the sweeping, bounding, gleaming river The hotel has in reality two fronts (with their entrances,) the one being toward the river, where boat-passengers enter, and the other on the main village street, where carriages are the mode of conveyance

PRINCIPAL ADVANTAGES OF THE CROSSMON.

The office, wine room, billiard 100m and barber shop being on the street front of the hotel, are entirely removed from the water front, where the verandas are, and where the guests like to assemble for games and promenading. An elevator runs from the basement to the top of the building, and the broad stairways in both main building and wing, afford quick means of egress in case of fire.

The hotel is lighted throughout with gas, and supplied with pure river water, which is forced by a steam engine into an enormous copper tank on the roof, and conveyed from there to the various floors by means of galvanizel iron pipes, thus doing away with all danger of lead poisoning, and other impurities. On every floor are water-closets and bath-rooms, with hot and cold water. Ejectrical bells and speaking tubes connect the office with every part of the building. It will accommodate three hundred guests and is adapted to satisfy those who are accustomed to luxurious homes.



y of a ras

gly

ver

ast,

of nay

ver

ver.

are

f the

e the

THE CROSSMON IN 1863.

The table is supplied with all the delicacies of the season, prepared by accomplished cooks; and the best brand of foreign wines, beers and liquors await the orders of all who desire them.


Morning concerts are given by a fine orchestra, and the amusements of the day are varied in the evening by music, dancing and g mes in the parlors, and thus the r ound o enjoyment may be continued from early morning until late bedtime. There are over five hundred feet of verandas, and guests may promenade the entire distance, and through the long halls, without obstruction.

Appetizing lunches are neatly put up free of charge at the hotel, for picnic and fishing parties, and, after a ride on the river, are often enjoyed in the open air, under the trees,

even better than the most sumptuous dinners in the dinning rooms. Poats, oarsmen and fishing tackle can be engaged for parties wishing them by applying at the hotel office.

The grounds of the hotel, over an acre in extent, have been nicely grassed and graded, and are beautified in places by beds of flowers.

On the east, towards the bay, is an extensive lawn, reaching to the water's edge. On this side is the principal landing place for yachts and smaller boats. On the north is a



THE CROSSMON IN 1879.

rocky incline, spotted with grass and flowers. The grounds, as well as the buildings, are brilliantly illuminated at night, colored lights shining in all the towers, which have a peculiarly beautiful effect as seen from the river.


Notwithstanding the extensive accommodations, The Crossmon is crowded much of the time during the warm season, and it is therefore a good plan for parties wishing rooms, to engage them in advance by letter, or through the agency of friends.

Address,

CROSSMON & SON,

THE CROSSMON,

ALEXANDRIA BAY, N. Y.




THE CROSSMON IN 1881.

he to

re u-

Υ.

The following are the names of the inhabited islands and points beginning in order at Clayton and extending below Alexandria Bay. STEWART, OR JEFFERS-ten acres, owned by . . . . . . E. P. Gardiner, Syracuse, N. Y.; John Rogers and Miss Haskell, Carthage, N. Y.; L. J. Burdette, Otsego Camp Club; Caleb Clark, Cooperstown, N. Y.; Miss E. M. Griswold, Adams, N. Y.; Wesley M. Rich, Joseph Sayles, Rome, N. Y.; Reuben Fuller, Chas. Ellis, Clayton. N. Y.; Chas. Chickering, Copenhagen, N. Y.; C. O. Pratt, Syracuse, N. Y. Two in Eel Bay—two acres, owned by . . . . . . . . . . . . . . . . . Dr. E. L. Sargent, Watertown, N. Y



LITTLE WHORTLEBERRY ISLAND-half acre, owned by ...... Mrs. Lena E. B. Brown, Wilberham, Mass. Twin-one acre, owned by ...... I. L. Huntington, Watertown, N. Y OCCIDENT AND ORIENT -- three acres, owned by. ..... E. W. Washburne, New York  RIVER SIDE—(Main Land) one acre, owned by ... ............ James C. Lee, Gonverneur, N. Y. Killien's Point—(Main Land) one mere, owned by.... Killien, Loekport, N. Y Holloway's Point-(Main Land) one sere, owned by ............. Nathan Holloway, Omar, N. Y Fisher's Landing—(Main Land) two acres, owned by...Mrs. R. Gurnee, Miss Newton, Omar, N. Y WAVING BRANCHES—owned by....D. ('. Graham, Stone Mills, N. Y.; A. Snell, Lafargeville, N. Y.; J. Petrie, Watertown, N. Y.; Jerome B. Louks, Lafargeville, N. Y.; Isaac (Wells Island.) Mitchell, L. Hughes, Stone Mills, N. Y.; L. Aiusworth, F. Smith, H. S. Tolles, Ira Traver, Watertown, N. Y. THROOF DOCK-(Wells Island) owned by . Dr. C. E. Latimer, New York, N. Y., and Dr. S. J. Latimer, New York, N.Y., and Prof. Hoos, Cortland, N. Y. BAY VIEW-owned by....... C. S. Lyman, Westmoreland, N. Y



yton

N. Y York N. Y

N. Y., rs. N. Y s and Caleb

Vesley nyton. N. Y

N. Y , N. Y

New York
un, Mass.
ego, N. Y.
own, N. Y
euse, N. Y
own, N. Y
New York
New York
New York

New York

hage, N. Y

Point Vivian—ten acres, owned by Rezot To	zer. J. J. Kinney, E. O. Hungerford, George
Point Vivian—ten aeres, owned by	Evans Mills, N. Y., and others.
(Main Land.)	John Lindner, Utica, N.Y
Landner's—one acre, owned by	Royal E. Deane, New York
ISLAND ROYAL—one acre, owned by	J. M. Curtls, Cleveland, Ohio
CEDAR -one acre, owned by	Hon, W. G. Rose, Cleveland, Ohio
WILD Rose—one acre, owned by	J. M. Curtis, Cleveland, Olrio
Gypsy Island—two acres, owned by	J. S. Laney, Foxburg, Pa
ALLEGUENY POINT-(Main Land) two acres, owner by	A. C. Melntyre, Brockville, Ont
Photo-two acres, owned by	Rev. Walter Ayrault, Geneva, N.Y.
Belle Island-quarter acre, owned by	Hon Bradley Winslow, Watertown, N. Y
Seven Isles—five acres, owned by	by Hon. D. C. LaBatt, New Orleans, La
SEVEN ISLES—five acres, owned by. Louisiana Point—( Wells Island) three acres, owned Ouartette Island—quarter acre, owned by	Mrs. Wm. Egan, Chicago, Ill
QUARTETTE ISLAND-quarter acre, owned by	

### SUNNYSIDE,



Bella Vista Lodge—(Main Land) five acres, owned by	
Bella Vista Lodge—(Main Lana) nive acres, owned by  James H. Oliphant, Brooklyn, N. Y  Nemah-Bin—two acres, owned by  A. E. Clark, Chicago, Ill	NE
NEMAH-BIN—two acres, owned by	Co
Comfort—two acres, owned by H. II. Warner, Rochester, N. Y Warner Island—one acre, cwned by Rev. W. Walsh, Medina, N. Y	W
Minium—owned by Miss Virginia Walton, Alexandria Bay, N. Y.	L

ISLAND GRACIE—owned by	Miss Gracie M. Fox, Alexandria Bay, N. Y
WAU WINET-one-half acre, owned by	C. E. Hill, Chleago, Ill
Cuba—one acre, ownel by	W. E. Story, Buffalo, N. Y
DEVIL'S OVEN-one acre, owned by	
SUNNY SIDE—(Cherry Island) five acres, owned by	Rev. Geo. H. Rockwell, New York
Easton—four acres, owned by	James E. Easton, Brooklyn, N. Y
MELROSE LODGE-(Cherry Island) nine acres, owned by	Chicago, Ill
INGLESIDE—(Cherry Island), owned by	
SAFE Point—(Wells Island) four acres, owned by	H. H. Warner, Rochester, N. Y
CRAIG SIDE—(Wells Island), owned by	II. A. Laughlin, Pittsburg, Pa
West Point-seven acres, owned by	John Mathews, New York



FISHING PARTIES AT FROST ISLAND.

Pullman—three acres, owned by	
Noney—three acres, owned by	H. R. Heath, Brooklyn, N. Y
LITTLE ANGEL—one eighth acre, owned by	
Welcome—three acres, owned by	Hon. S. G. Pope, Ogdensburg, N. Y
FRIENDLY—three acres, owned by	E. W. Dewey, Brooklyn, N. Y
LINLITHGOW—one-fourth acre, owned by	Hon. R. A. Livingston, New York
FLORENCE—two acres, owned by	
St. Elmo—three acres, owned by	. Nathaniel W. Hunt, Brooklyn, N. Y
FELSENECK—(Wells Island) owned by	Prof. A. G. Hopkins, Clinton, N. Y
POINT LOOKOUT—(Wells Island) one acre, owned by	Miss L. J. Bullock, Adams, N. Y
EDGEWOOD PARK—(Main Land) thirty acres, owned by	Edgewood Park Association

eorge

, N.Y York , Ohlo I, Ohio

, Ohio rg, Pa le, Ont a, N.Y

ms, La

ago, Ill

kee, Wi<sub>s</sub> yn, N. Y icago. Ill ter, N. Y ina, N. Y Bay, N. Y

V. Y V. Y V. Y

, Pa N. J N. Y N. Y

Ohio Ohio York York York

N. Y Navy York York York

bus, O N. Y York N. Y rg, Pa Conn e, Dak v York yre, Pa v York nk, Pa yre, Pa ciation llowing Chase, Gray, chester. hmond w York w York n, Conn n, N. Y w York n, N. Y y, N. Y ew York vn, N. Y vn, N. Y ew York lew York

Birch—seven acres, owned by	
DINGLESPEIL—four acres, owned by	Joseph Babcock, Alexandria Bay, N. Y
Ours—three acres, owned by	Mrs. M. Carter, Poughkeepsie, N. Y
Lone Pine Island—one acre, owned by	7m. M. Comstock and Walter Rulison, Evans Mills
Helen's Island—owned by	Mrs. O. G. Staples, Washington, D. C
Rob Rov—two acres, owned by	A. H. Greenawalt, Pittsburg, Pa
LITTLE DELIGHT—two acres, owned by	Louis W. Morrison, New York
COVART ISLAND—one acre, owned by	John C. Covart, Cleveland, O
CLOUD REST-four acres, owned by	
CHILLON ISLAND—four acres—owned by	A. H. Greenawalt, Pittsburg, Pa
Lily's Island—quarter acre, owned by	
Berkshiretwenty acres, owned by	



Dedicated to the Guests of The Crossmon.

### ON THE ST. LAWRENCE.

By GEORGE C. BRAGDON.

WAY! away! the golden day
Beams brightly on the river,
And time beguiles where happy isles
Rest peacefully forever;
And smilingly forever,
Invitingly forever.

Where isles of green o'erlook the sheen Of fair St. Lawrence river, The silver sheen round isles of green. Upon St. Lawrence river. Ah! fair the isles, adorned with smiles
To greet the wooing river;
We float between, 'neath branches green,
And long to float forever,
To dream and float forever,
Forgetfully forever.

With line and boat to dream and float
On blue St. Lawrence river,
To dream and float with line and boat
Adown St. Lawrence river.



IN THE REEDS NEAR WELLS ISLAND.

Now dipping oar recedes the shore.

And on the restless river
We gaily ride, we bound and glide,
While sunbeams flash and quiver,
Around us flash and quiver,
From billows flash and quiver.

And all is bright and care is light On old St. Lawrence river; And care is light, and all is bright Upon St. Lawrence river. Shall we forget the friends we met
And loved upon the river?—
Its songs and dreams and changing gleams?
No, never; and no, never,
We shall forget them never,
We can forget them never.

The thousand joys and sweet alloys, Of dear St. Lawrence river, With sweet alloys the thousand joys Of Thousand Island River.

### ROUTES TO THE BAY.

Leave the N. Y. Central at Rome, and enter the palace cars of the Rome, Watertown & Ogdensburg Railroad. A few hours' ride on these will bring you to Cape Vincent, thirty miles from Alexandria Bay, where steamers run to and fro twice a day, connecting closely with the trains.

Take the West Shore route via Utica in connection with Utica and Black River Railroad, or via

Syracuse in connection with the Rome, Watertown and Ogdensburg Railroad.

Or if you please, take the other branch at Watertown, and ride through a picturesque country to Ogdensburg (six hours from Rome,) and there take steamer up the river to the Bay, 36 miles.

Or leave the Central at Syracuse (which shortens the distance for parties from the west,) and take the Syracuse Northern to Richland, from which place the

route is again on the R., W. & O. R. R.

On starting from Oswego (to which city is a railroad from Syracuse and lines of steamers from all the principal points of the great lakes, some of which go to the Bay,) a branch of the R., W. & O. connects with the main road to Richland,

Or if from the east, you take the Delaware & Hudson at Troy or Albany, going through Saratoga and along the west shore of Lake Champlain, to Rouses Point, there taking the Ogdensburg & Lake Champlain R. R. to Ogdensburg, having a delightful sail from Ogdensburg by steamer to Alexandria Bay.

Or leaving Albany or Troy via D. & H. C. Co., taking steamers through Lakes George and Champiain (the most delightful of all.) to Plattsburgh, D. & H. to Rouses Point, O. & L. C., and steamer to Alexandria Bay, making one of the best trips in this country.

Or you can leave the Central at Utica and take the cars on Utica & Black River R. R., which will take you without change of cars to Clayton, in four and a half hours, 12 miles from Alexandria Bay, where a steamer will be found which will complete the journey in one hour.

Or from Chicago and the west you can take the First Limited Express via Chicago & Grand Trunk R. R. at 3:20 r. m. daily, with through Pullman Sleepers for Boston, arriving at Alexandria Bay the next evening in time for supper, via steamer from Kingston, 25 miles distance. The "boss" route.

Or from Portland, Old Orchard Beach, Montreal or Quebec and Maine resorts, take the Grand Trunk R. R. to Brockville, Gananoque or Kingston, and steamers from those points to Alexandria Bay, making one of the most delightful rips in this country.

ful trips in this country.
Or starting from New York, take the New York, Ontario & Western R. R. from West 42-1 St., Cortlandt or Desbrosses Sts, ferries, and enter the though Pullman Buffet Sleeping-Cars for Cape Vincent; (this is the only route from New York running Pullman Sleepers to the islands.)

At Cape Vincent the new Steamer St. Lawrence makes close connection with the trains, running 30 miles down the river, through the islands to the Bay. Connections with the Pennsylvania R. R. by this route are made in Jersev

City, in Union Station, and all transfer across New York City avoided.

From Portland, Old Orchard Beach, and Maine resorts, take the Portland & Ogdensburg R. R., passing through the White Mountains and Vermont, via Rouses Point to Ogdensburg, and steamer to Alexandria Bay. This is the shortest line from the White Mountains and Maine.

The U. & B. R. R. R. has been completed to Ogdensburg, from which point steamers also run to the Bay. A four-horse coach will run from Redwood station to the Bay, seven miles, connecting with the trains.

Visitors from the east whose route is by the Northern Railroad, which connects with the Vermont Central, will take a steamer at Ogdensburg for the rest of the journey, which leaves upon the arrival of train, reaching the Bay in time for supper.

The Royal Mail line of steamers run from Niagara Falls to Montreal, passing down the St. Law-rence by daylight, and stopping at the Bay.

Since the completion of the Lake Ontario Shore Railroad, facilities for reaching Alexandria Bay from the west have improved. Parties may now leave Niagara Falls in Palace cars in the morning and ride in them to Cape Vincent, and there taking a steamer, arrive at the Bay in time for supper.



gleams?

### HOTELS EN ROUTE.



### DISTANCE CARD.

		22.5	Montreal to New York
		40 Miles	Montreal to New York 251 "
Niagara to	Toron	167 6	" "Albany
	- Alovo	ndria Dav	" Troy
0 to	Alovon	dria Bay	4 ( Coratora
City ton to	Alovar	dria Bav	White Mountains201
Alamandui	. Bay t	o Montreal	Ogdensburg to Ottawa
Alexandra	n Day o	Watertown 28 "	Ogdensburg to Ottawa
	"	Utica132 "	Montreal to Quebec
44		24 "	a 3 1 mm to Malone
6.6	"	Brockville 24 "	6 Chatealigay
44	66	Portland, via O.&L.C.400 "	Chateaugay Chasm44
66	44	Boston, via O. & L. C. 442	" Ralph's 88 "
66	66	Ogdensburg 36 "	
		tland278 "	" Saratoga
Montreal	to Por	ciana	

THE FAVORITE ROUTE FOR FASHIONABLE PLEASURE TRAVEL,

### WATERTOWN & OGDENSBURG RAILROAD,

The Only ALL-RAIL Route to the Thousand Islands,

Elegant new SLEEPING-CARS on Night trains, and DRAWING-ROOM CARS on Day trains.

### Souid Trains

from Niagara Falls, via Lewiston; from Rochester, via Charlotte; from Syracuse, from Rome and from Utica.

### TO THE THOUSAND ISLANDS.

Trains run direct to Steamboat docks at Cape Vincent and Clayton, making immediate connections with fast Passenger Steamers for Round Island, Thousand Island Park, Alexandria Bay, Westminster Park and all Thousand Island Resorts.

The lilustrated Book.

### "ROUTES AND RATES FOR SUMMER TOURS,"

is published for gratuitous distribution. Copies may be obtained at principal Tourist Ticket Offices, or it will be mailed to any address upon receipt of ten cents postage.

Sills beautiful book of 100 pages, profusely illustrated, contains maps, cost of tours, list of hotels, and describes over 300 Combination Summer Tours via Trenton Fails. Clayton and Alexandria Bay, Thousand Islands and kapids of the St. Lawrence River, Ottawa River, Saguenay River, Ha-Ha Bay, Hudson River, Guif of St. Lawrence, Lake Champiain, Lake George, Lake Memphremasog, White Mountains, Green Mountains, Adlrondack Mountains, Cittles of Ottawa, Montreal, Quebec and Halifax to Portiand, Boston, New York, and all Mountain, Lake River and Sea Shore Resorts in Canada, New York, and all New England.

This book has been revised for the season of 1886, and contains many new illustrations.

This book furnishes a full and complete description of the attractions of the many summer resorts along the line of the Rome, Waterrown & Ogdensburg Railroad, the St. Lawrence River, Northern New York and Canada. It contains also a list of names of principal islands and owners.

The book also contains a guide to the Hunting and Fishing Resorts of the Adirondack Region, with complete and reliable maps of the same.

The maps in this book are of great value to the tourist, especially the map of the Thousand Islands and map of the Rapids of the River St. Lawrence.

The extensive system of Combination Summer Excursion Tickets issued by the Rome, Watertown & Ogdensburg Railroad, and described in this book, embraces every first class transportation line in the North and East, and includes all of the principal resorts and places of interest.

This book will be mailed free to any address upon receipt of ten cents postage.

It is the best book given away. Send to General Passenger Agent, Oswego, N.Y., for a copy before deciding upon your summer trip.

Summer Excursion and Tourist tickets via this line to all principal resorts along the St. Lawrence River. Also combination Excursion tickets via Thousand Islands and Rapids of the River St. Lawrence, Montreal, Quebec, the River Saguenay, Lake Champiain, Lake George, the White Mountains, Saratoga, to all Mountain and Sea Shore Resorts in the East, can be purchased at principal Ticket Offices of connecting lines; also at Cook's Tourist Ticket Offices, and of F. C. Belden or C. B. Hyde, agents, Nlagara Falis; A. M. Barnum, agent, Buffalo; F. J. Amsden or Lewis & Co., agents, Rochester; P. B. Brayton, agent, Syracuse; H. I. Fay, agent, Utica; also at Principal Depot Ticket Offices of the Company.

For Time Tables, through ar arrangements and other information, apply to nearest Ticket Agent, or address General Passenger Agent, Os.ve., o, N, Y.

H. M. BRITTON.

THEO, BUTTERFIELD,

General Manager

General Passenger Agent.

.406 Miles ..251 " ..251 "

ands. rietor

ietors ietors

rietor rietor

orietor prietor prietor

prietor

prietor

anager prietor

..212 " ..201 " ... 53 ''

..180 " .. 61 "

... 73 " ...741 " .... 88 "

...255 "

### THE MOST DIRECT,

AND BY FAR THE

### MOST ATTRACTIVE ROUTE

BETWEEN-

THE EASTERN COAST, THE WHITE MOUL STRESORTS, AND

### ALEXANDRIA BAY AND THE THOUSAND ISLANDS,

\_\_\_IS VIA THE\_\_\_\_

### PORTLAND & OGDENSBURG RAILROAD

AND ITS CONNECTIONS.

Daily Train Service, during the Pleasure Season, between

### PORTLAND, MAINE, and OGDENSBURG, N. Y.,

In well appointed cars, over good track, and through the finest scenery on the Continent.

The Route is through the famous

### NOTCH OF THE WHITE MOUNTAINS,

Across Vermont, skirting the beautiful Green Mountain Range, bridging Lake Champiain at Rouse's Point, and thence over the O. & L. C. Rit, to Ogdensburg, where connection is made with all points in the Thousand Island district.

At Portland, connection is made with all lines from Boston, the principal Beach Resorts,

### OLD ORCHARD, MT. DESERT, AND THE PROVINCES,

And at Norwood and Ogdensburg with through lines to and from Syracuse, Niagara Falls,

AND ALL POINTS WEST.

Tourists Eastbound, via the St. Lawrence River and Montreal should take trains leaving Montreal via

### South Eastern Railway or Central Vermont Railroad,

Connecting with P. & O. RR., by which routes only can they conveniently and at least expense reach the principal WHITE MOUNTAIN Resorts, as well as the Watering-Places of the Coast.

Through tickets to Portland and East may be obtained at principal offices of R., W. & O., U. & B. R., N. Y. C. & H. R., and their Western connections, and at ticket offices of F. & O. RR. Return tickets may be had for Montreal, Ogdensburg, Niagara Falls, and ALL POINTS WEST.

Letters of inquiry addressed to General Ticket Office will be promptly answered. J. HAMMOND, Sup't. OFFICES AT PORTLAND, ME. CHAS. H. FOYE, G. T. A.

### West Shore Railroad. New York Central & Hudson River Railroad Co. Lessee.

Superbly Built and Magnificently Equipped

### STEEL RAIL TRUNK LINE

-BETWEEN-

New York, Albany, Buffalo and Niagara Falls,

Forming in connection with the HOOSAC TUNNEL LINE and the popular Great Western Railway,

### THE SHORTEST ROUTE

BETWEEN BOSTON, BUFFALO, NIAGARA FALLS, DETROIT AND CHICAGO,

### THE FINEST NEW SLEEPING-CARS

Ever placed in service on any line are run regularly between

BOSTON and CHICAGO, NEW YORK and CHICAGO,

-AND-

NEW YORK and BUFFALO and NIAGARA FALLS.

### MAGNIFICENT NEW PARLOR-CARS.

With elegant interior decorations of the latest designs, are run regularly between

BOSTON and SYRACUSE, NEW YORK and BUFFALO,
NEW YORK, PHŒNICA and SUMMIT, CATSKILL MOUNTAINS,
NEW YORK and ALBANY, LONG BRANCH and SARATOGA,
NEW YORK and SARATOGA, WASHINGTON and SARATOGA,

NEW YORK and CALDWELL (Lake George.)

Trains to and from New York run via the Picturesque West Shorelof Hudson River and through the Mohawk Valley,

Tickets on sale at office of West Shore Route, No. 330 Washington Street, Boston; office of Fitchburg Railroad No. 250 Washington Street, Boston; Depot Ticket Offices of Fitchburg and Boston; Hoosac Tunnel and Western Railroads, and at prin ipal offices throughout New England; No. 363 Broadway, No. 942 Broadway, New York City. For rates, sleeping-car accommodations and information, call on nearest agent, or address—

HENRY MONETT, General Passenger Agent,

NEW YORK CITY.

E

ND

AD

Y.,

NS,

ICES,

via road,

ch the

C. & H. R.,

Sup't.

### THE MISSOURI PACIFIC RAILWAY COMPANY.

COMPRISING THE GREATEST

RAILROAD SYSTEM ON THE AMERICAN CONTINENT, EXTENDING INTO THE

STATES of MISSOURI, KANSAS, ARKANSAS, TEXAS, NEBRASKA, LOUISIANA, and the INDIAN TERRITORY.

THE FAVORITE ROUTE TO

### SAW FRANCISCO,

And all Parts on the Pacific Coast.

ONLY TWO CHANGES OF CARS FROM THE EAST TO THE PACIFIC COAST.

The Direct and most Pleasant Route to the City of Mexico.

### PULLMAN PALACE BUFFET AND DINING-CARS.

Palace Reclining Chair Cars free of Charge.

H. W. HOXIE, 1st Vice President.

W. H. NEWMAN, General Traffic Manager.

H. C. TOWNSEND, General Passenger & Ticket Agent, ST. LOUIS, MO.

W F. TOWNE, General Eastern Agent. Wm. E. HOYT, Eastern Passenger Agent. 391 BROADWAY, NEW YORK.

### Grand Trunk Railway,

-INCLUDING THE-

Chicago and Grand Trunk Railway, Detroit, Grand Haven and Milwaukee Railway, Chicago, Detroit and Niagara Falls Short Line; the

### Great International Highway

Between all Cities in Ontario and Quebec.

### THIS GREAT TOURIST LINE

-IN CONNECTION WITH THE MAGNIFICENT PALACE STEAMERS OF THE-

### Richelieu & Ontario Navigation Co.

Reaches all the famous Summer Pleasure Resorts,

Clayton, Alexandria Bay, Thousand Islands, Rapids of the St. Lawrence, Montreal, White Mountains, Portland and the Beaches, Saratoga Springs, Lakes Champlain and George, the far famed Saguenay River, &c., &c.

### PULLMAN PALACE SLEEPING

### AND PARLOR CARS

are attached to all Express Trains, and run through on quick time.

An extensive variety of Tourist Tickets on hand at all principal offices, comprising the most popular and interesting routes on the Continent.

Passengers from Chicago and the west can take the Chicago and Grand Trunk Railway

FAST LIMITED EXPRESS.

And arrive at Alexandria Bay in time for Supper next evening, via Steamer from Kingston or Gananoque, making this the most desirable route, with the fewest changes for the Tourist and pleasure seeker.

SEE THAT YOUR TICKETS READ VIA THIS POPULAR ROUTE.

They can be purchased at lowest fares at all stations and agencies.

Wm. EDGAR, General Passenger Agent. L. J. SEARGEANT, Traffic Manager.

J. HICKSON, General Manager.

Head Office, MONTREAL.

. ~

NT.

AS,

**3**,

HE

exico.

ge.

Manager.

er Agent.

### NEW YORK, ONTARIO AND WESTERN RAILWAY CO.

### ONTARIO ROUTE

SEASON OF 1886

### ONLY LINE RUNNING THROUGH

### PULLMAN PALACE BUFFET SLEEPING CARS

BETWEEN NEW YORK AND THE THOUSAND ISLANDS.

The Pullman Buffet Sleepers rua on this line are of the latest model, and are the most magnificent cars put in the public service.

### DEPOTS AND FERRIES IN NEW YORK

### At foot of WEST 42nd STREET and JAY STREET.

Thousand Island Express leaves New York, 42nd st. depot 5:45 p. m., Jay st. 5:15 p. m., arriving at Cape Vincent 10:30 A. m., and at Alexandria Bay, via Steamer St. Lawrence at 12:30 p. m.—running twenty-five miles down the river through the entire length of the Thousand Islands.

New York Express leaves Alexandria Bay via Steamer St. Lawrence at 1:10 P.M., leaving Cape Vincent at 4:00 P.M., arrives at New York at 9:25 A.M.

### Through PULLMAN SLEEPING CARS between Cape Vincent and New York.

All trains via the "Ontario Route" run along the picturesque West Shora of the Hudson, through the Highlands, over the foot hills of the Catskills and through the mountain regions of Central New York, as well as through the beautiful valleys of the Delaware, Susquehanna and Chenango Rivers, making the landscape route across the Empire State.

### TOURISTS' TICKETS ON SALE AT ALL OFFICES,

Embracing Trips to Niagara Falls, Lake Regions of Canada, Thousand Islands, Montreal, Quebec, Lake Champlain, White Mountains, etc., etc.

Time Tables, Tickets and Information Furnished at any of the Company's Offices Below.

In Brooklyn—No. 4 Court street, No. 838 Fulton street, No. 860 Fulton street, Brooklyn Annex office, foot of Fulton street, 107 Broadway, Williamsburgh, 210 Manhattan Ave., Greenport. In New York City—Nc. 363 Broadway, corner Franklin street, No. 946 Broadway, near Madison Square, No. 737 Sixth Avenue, corner of 42nd street, No. 1,323 Broadway, near 33d street, No. 146 East 125th street, Harlem, No. 207 Broadway, World Travel Company, N. Y., O. & W. R'y, foot of West 42d street.

Agents of the New York Transfer Company, New York, will furnish tickets, and check baggage from residence to destination.

Send for a copy of "Summer Homes" along the New York, Untario & Western Railway, with full list of Summer Hotels, Boarding Houses, terms, etc. This book is replete with valuable information, and is furnished free on application.

J. E. CHILDS, Gen'l Manager.

J. C. ANDERSON, Gen'l Passenger Ag't.

POST BUILDING, 16 & 18 EXCHANGE PLACE, NEW YORK.

### THE LEADING FIRST CLASS LINE,

----AND ----

### FAVORITE ROUTE FOR FASHIONABLE PLEASURE TRAVEL

### UTICA & BLACK RIVER R. R.

THE ONLY ALL-RAIL ROUTE TO THOUSAND ISLANDS.

20 MILES SHORTEST. -

2 HOURS QUICKEST

Route from NEW YORK, NEW ENGLAND and the EAST and SOUTH,

### To Clayton and Alexandria Bay.

The Only Route Running Wagner's Palace Sleeping and Drawing-Room Cars.

### ST. LAWRENCE MAIL,

with Wagner's Paince Siesping-Car attached—New York to Clayton without change. Leavos New York every night, except Saturday, at 9 p.m., Albany 1:50 a. m. connecting with the 6 p.m. train from Boston and New England; Utica 5:10 a. m., arrives at Clayton 9:35 a. m., connecting with steamer J. F. Maynard, arriving at Alexandria Bay 10:36 a. m. Breakfast at Lowville 7:30 a. m., making two hours quicker time, an 1 saving 20 miles in distance.

### ATTENTION IS RESPECTFULLY DIRECTED TO THE THOUSAND ISLAND FAST LINE,

A new fast train with WAGNER SUPERB DRAWING-ROOM CARS, ALBANY TO CLAYTON WITHOUT CHANGE. Leaves New York 11 p. m., or by People's Line steamers 6 p. m., Albany 9:10 a. m. connects at Schenectady with train leaving Saratoga 8:50 a. m. leaves identical Springs 9:40 a. m., leaves Utea 12:45 m. every noon except Sunday, on arrival of through Express Train from the East, West and South, and lands passengers at the regular holts and ready for the evening's entertainment. This is in every respect a first class train; it is rux expressly for the tourist travel, and makes only no VERY FEW STOPS.

### Everybody Takes this Route to the Thousand Islands,

because it is the only All-Rail Route! Only Direct Rou'e! Only Route running Wagner's Palace Sleeping-Cars through without change! Let Only Route running Wagner's Drawing-Room Cars! Only route making an all-rail connection with the Royal Mail Line of ste mers. Shortest and quickest route to Chayton and Alexandria Bay. All trains via this route arrive at the Tho isand Islands by daylight, and all passengers are landed at Hotels in ample time to get their meals at regular hours. It excels all other routes in beautiful scenery, smooth track, elegant coaches, courteous and attentive employes. Connections made in Union Depots thus avoiding all transfers of passengers or buggage. Through Cars! No delays at junctions! Information regarding excursion rates, time table, arrangements, &c., cheerfully furnished.

Combination Excursion or 'Fourists' Tiekets to Montrenl and Quebse, vin this line and River St. Lawrence, and return via White Mountains or via Lake Champiain Saratoga. &c., are issued by and placed on sale at the principal tieket offices of the New York Central & Hudson River, Pennsylvania Eric, Central Vermont and other principal railways. See that your tiekets read via this route Passengers can stop at Trenton Falls.

Through tickets to Watertown. Clayton and Alexandria Bay, Brockville and Ottawa, also excursion tickets to Clayton and Alexandria Bay and return, at reduced rates, can be obtained at all the principal ticket offices of the New York Central & Hudson River R. R., and connecting lines, and at the offices of People's Line steamers.

### BE SURE YOUR TICKETS READ VIA UTICA & BLACK RIVER R. R.

When you cannot get through tickets, buy to Utica only. Bagyage checked to and from all principal points. Ready June 1st the litustrated book. Routes and Rates for Summer Tours, profusely illustrated, mailed to any address upon receipt of three postage stamps. Send for a copy before deedding upon your summer trip.

THEO, BUTTERFIELD, Gen. Pass. Ag't, Utica, N. Y.

E. A. VAN HORNE, Gen'l Sup't.

0.

n D

gnifl-

neent e river

incent gh the

ES.


Annex In New re, No. t 125th I street.

aggage

ith full mation,

g't.

HUDSON RIVER BY DAYLIGHT.



### STEAMERS

ALBANY, C. YIBBARD,

AND

### DANIEL DREW,

Leave New York, Vestry St. Pier 8:40 A. M., 22nd St. Pier 9:07 A. M., Arriving at Albany 6:10 P.M.

Leave Albany, foot of Hamilton Street, 8:30 A. M., Arriving at New York, 22d St. Pier 5:30 P. M., Vestry St. Pier 5:50 P. M.

Through and Excursion Tickets Sold to

### ALEXANDRIA BAY.

BAGGAGE CHECKED TO DESTINATION.


For Information and rates of Tourist Tickets embracing the Hulson and St. Lawrence Rivers, Address:—C. R. VAN BENTHUYSEN, General Ticket Agent, VESTRY ST. PIER, NEW YORK.

C. T. VAN SANTVOORD, General Mauager.

### STEAMER ISLAND WANDERER.

DESCRIPTIVE TIME TABLE.

### The Steamer Island Wanderer on her Forty Mile Trip Among the Islands.



Leaving Alexandria Bay at 8:01 A. M. and 2:15 P. M., passing Friendly Island. Nobby Island, Cherry Island, Pullman Island, Wauwinet Island Warner Island Devil's Oven Louislana Point, reaching Thousand Island Park at 8:40 A. M. and 2:55 P. M., Round Island Park 9:01 A. M. Then passing many miles among

### THE GREEN DECKED ISLES

crossing the bauadary line between the United States and Canada. passing Lake Island, Quarry Island, Hay Island and baudreds of others of tess historic note. We reach Gananoque, Ont., at 10 A. M. and 4:00 P. M., stopping 25 minutes in the afternoon for a stroll in Canada. Theore we pass

M.,

M.

to

88:-

ger.

### DOWN THE CANADA WATER,

going among large groups of the most beautiful Islants in the grand old St. Lawrence, which has heretofore never been explired by a large Steamer, nor has eye ever gazed upon from a steamer's deck. Also rounding the noted Fiddler's Bibow and passing through

### THE LOST CHANNEL,

(the most interesting feature of the trip.) we enter the main channel of the Canadian waters. passing close to Echo Point, reaching Westminster Park at 11 A. M. and 5 P. M. From here we pass close to Sport Island. Havden's Island, St. John's Island, Long Branch Manhattan Group, Anthony Point, Bonnie Castle. Hart's Island. Imperial Island, reaching Alexandria Bay in time for dinner and tea. 12 no m. and 6 P. M. We also leave Alexandria Bay at 12 noon, for Thousand Island Park and Round Island Park and return, and again at 6 P. M., for Thousand Island Park and return.

THE STEAMER ISLAND WANDERER is the only boat that makes this trip regular twice daily through the season (Sundays excepted.) Leaving Alexandria Bay Sun lays at 3:00 P. M., returning at 6:00 P. M.

Maps of the River and Route, also descriptive books may be found with our Ticket Agents at Cornwall Bros., and Thousand Island House News Stand, Alexandria Bay, R. A. Irving, Thousand Island Park, Charles Brittan, Gananoque, Hotel Westminster Park, and on board the Steamer at News Stand.

### FARE, ROUND TRIP FROM ANY POINT, 50 CENTS.

E. W. VISGER, CAPTAIN.

### CORNWALL BROTHERS,

### GENERAL TICKET AGENTS,

Alexandria Bay, Jefferson County, N. Y.

Tickets for Quebec, Ha-Ha Bay, Gulf Ports, Halifax, Portland, Boston, White Mountains,



Lake Champlain, Lake
George, Saratoga, New
York, and all points East
and West sold at

### LOWEST EXCURSION RATES.

Secure your tickets before taking the Steamers and save the difference between Local, and Excursion Rates. Baggage checked to all points. Also dealers in

Domestic ₹ Fancy Dry Goods, Notions, Carpets, Hats, Caps, Clothing, Boots ₹ Shoes,

GROCERIES, FISHING TACKLE,

Hardware, Crockery, Paints, Oils, Etc.

They pay CASH for all their purchases thereby getting the Benefit of all discounts, which enables them to sell goods CHEAP. They have also a

### CUSTOM TAILORING DEPARTMENT,

In charge of one of the best and most experienced cutters in the country.

CAMP AND ISLAND SUPPLIES

\_\_\_AND\_\_\_

### FANCYGROCERIES

THEY MAKE A SPECIALTY.


They employ experienced and courteous salesmen, who do not consider it trouble to show goods. All are cordially invited to call and see them.

ALEXANDRIA BAY, JUNE, 1886.

### TRENTON FALLS AND MOORE'S HOTEL.

### TRENTON FALLS,

Situated on the line of the U. & B. R. RR., 18 inlies from Utica and 102 miles from Alexandria Bay. Is one of the Most Delightful of Summer Resorts. The romantic beauty of the place, with its rock-bound and tree-embowered stream, its rushing and picturesque : ails, its retired and shady walks, is unsurpassed. Besides, the air and water there are the purest. It is reached by a few minutes' ride from Utica on the area, and it has a Hotel of National REPUTATION.



ion

sell

are

### MOORE'S HOTEL

is a very spacious three-story building, with long and wide plazzas, attractive rooms, and a most genial and accomplished host. The liotel has a front of 136 feet, plazza 12 feet wide, a dining-room 6 by 80 feet, large and well ventilated suites of rooms, a table supplied with all the dainties of the season, served in the best style—in fact, all the Luxuries of a

### FIRST CLASS WATERING-PLACE HOTEL.

Mr. Moore has been to great trouble and expense in building stairways, laving out the beautiful grounds, and making arrangements for perfect security in visiting the wild falls and chasms of the stream. His Hotel is also

### AN ART GALLERY OF GREAT INTEREST.

Tourists and Pleasure-Seekers Should not Overlook this Charming Summer Resort,


Passengers en route to or from Alexandria Bay, via Utica & Black River RR., have the privilege of stopping off at Trenton Falis, and resuming the trip at their pleasure.

### CENTENNIAL HALL.

### ALEXANDRIA BAY, N. Y.

One of the most attractive features at Alexandria Bay is Centennial Hall. It is a magnificent structure in the style of a Swiss cottage, 60x14 feet in size, entirely surrounded by a broad veranda 8½ feet wide, making the entire dimensions 77x31 feet; thus affording a delightful uninterrupted promenade of 216 feet.

The entire finishing and furnishing is of the richest description. Its sides are made up of windows, from each of which is a fine view. At each end are windows of stained glass. Flagstaffs surmount the edifice, bearing the respective banners of the United States and England. Well, you ask, what is all this for? Just what we are coming at. Here will be kept



ALL THE DELICACIES OF THE SEASON.

Here you will find the most delicious of ice creams, made of cream, too, my dear madam. Think of an iced lemonade in this delightful spot! Perhaps it is some of those fresh tempting oranges, pine-apples, peaches or bananas that you prefer. If it be anything in the line of fruits, or the most tempting of confectionery, they are here. Here, too, is the

### CHOICEST LITERATURE OF THE DAY.

Books, papers, magazines, etc., and McIntyre's Gems of the Thousand Isles are had here, and in fact much of all that goes to make life pleasant as well as profitable. In a word, Centennia. Hall is un Grand Place du Resort.

DO NOT FAIL TO VISIT IT.



We grow hundreds of kinds of FLOWER AND VEGETABLE SEEDS, and import from the most renowned growers in the World. We design to keep the best seeds in the world, and the most complete assortment of everything worthy of culture.

We also publish the following works:

nt da

ed

of ffs

of

the

and

nia.



A beautiful Horticultural Magazine, published monthly. Each number contains a handsome Colored plate, 32 pages of reading matter, and many fine WoodCuts. It has several departments.

EDITORIAL, containing articals on leading Horticultural subjects, with fine illustrations.

CORRESPONDENCE: Each number has interesting communications from every section of the country, while from time to time we are favored with valuable contributions from over the ocean.

FOREIGN NOTES is an interesting department, as it contains the latest garden notes from foreign journals.

PLEASANT GOSSIP: In this section practical answers are given to questions that daily arise in plant and garden culture, and much information is imparted in a plain and pleasant way.

**OUR YOUNG PEOPLE:** is entertaining, instructive, and fully illustrated.

Price \$1.25 a year; five copies \$5.00



A BEAUTIFUL WORK OF

Over One Hundred Pages,
One Colored Flower-Plate,
and 1000 Illustrations

with descriptions of the best Flowers and Vegetables, with prices of seeds, and how to grow them. All for 10 cents. In English or German.

### VICK'S

### FLOWER AND VEGETABLE GARDEN,

Revised and Enlarged.

CONTAINING

Two Hundred and Ten Pages,

SIX COLORED PLATES,

and many hundred Engravings. In elegant cloth \$1.25.

ADDRESS JAMES VICK, ROCHESTER, N.Y.

### 1886. The Old Established Route. 1848.

OGDENSBURG & LAKE CHAMPLAIN RAILROAD,

THE MOST DIRECT LINE BETWEEN

## Alexandria Bay, Thousand Islands,

AMA

New York, New Haven, Hartford, Providence, Worcester, Troy, Albany, Saratoga, Boston, Lowell, Lawrence, Nashua, Portland, White Mountains, Old Orchard Beach, Mt. Desert,


- שאלם-

# THE ADLOONDACK WILDERNESS,

Via the Great Natural Highways,

MALONE AND CHATEAUGAY.

THE ONLY LINE RUNNING IN DIRECT CONNECTION WITH LAKES



PIONEER CROSSING-POINT LOOKOUT.

IKES CHAMPLAIN AND GEORGE STEAMBOATS,



CASCADE AND BUTTRESS.

### CHATEAUGAY CHASM AT CHATEAUGAY.

wishing to visit the Chasm, can leave Ogdensburg in the morning, having hotel has been erected for the accommodation of excursion parties. most of the time at the Chasm, returning the same afternoon. Watkins Glen, has been recently made accessible to the public. Parties This WONDERFUL FREAK OF NATURE, said to equal Ausable and

at the Ticket Office, Ogdensburg. Chateaugay Chasm and Ralph's Upper Chatea.gay Lake, upon application ROUND TRIP TICKETS can be had at REDUCED RATES for

### THIS COMPANY HAS LATELY ADDED

NEW ROLLING-STOCK,

WESTINGHOUSE AUTOMATIC AIR BRAKES, MILLER'S PATENT PLATFORM AND COUPLERS, STEEL RAILS AND SOLID ROADHED,

and every appliance for the safety and comfort of Passengers.

BE SURE YOUR TICKET READS VIA O. & L. C. RAILROAD.

CORNWALL BROS., Ag'ts, Alexandria Bay, N. Y.

FRANK OWEN,


A. A. GADDIS

General Manager

Gen'l Passenger Agent.


OGDENSBURG & LAKE CHAMPLAIN RAILROAD

# VIEWS OF CHATEAUGAY CHASM SCENERY





WONDERFUL FREAKS OF NATURE.



SPARTAN PASS-RAINBOW FALLS.

RAILROAD. **OGDENSBURG** å LAKE CHAMPLAIN

### The CENTRAL VERMONT RAILROAD

IS THE MAIN AVENUE FOR

Tourist and Pleasure Travel

BETWEEN-

MONTREAL, BOSTON, NEW YORK,

and all Summer Resorts in New England and Canada, including

The GREEN, WHITE AND ADIRONDACK MOUNTAINS,

Lakes Champlain and George and Block Island.

A SOLID ROAD BED LAID WITH STEEL RAILS.

DOUBLE DAILY FAST EXPRESS TRAIN SERVICE,

WITH-

Pullman and New York Central Palace Buffet Parlor and Sleeping Cars between

Montreal & Boston, Montreal and New York, Montreal and the White Mountains,

are advantages only offered by this popular and

old established

MODEL TOURIST ROUTE.

J. W. HOBART, Gen'l Manager, St. Albans, Vt.

WONDERFUL FREAKS OF NATURE

S. W. CUMMINGS, Gen'l Pass. Ag't

### THE COMBINATION BUTTON COMPANY

OF NEW YORK.

### Manufacturers of the Celebrated Reversible Uniform Button.

### OWNERS OF THE FOLLOWING PATENTS .

N. F. Palmer's Patent, dated September 29, 1885.

September 21, 1885.
February 9, 1886.
February 9, 1886.
February 9, 1886.
February 9, 1886.
II. R. Heath's " " February 3, 1886.

Patented in England. France, Germany, Austria, Belgium, and Canada. OFFICE: NEW YORK MERCANTILE EXCHANGE BUILDING.

Cor. of Hudson & Harrison Streets.

SALESROOMS: No. 48 HOWARD ST., NEW YORK CITY.



### SIDE VIEW

of Reversible Button, screwed on the shank, ready to be sewed on the garment.



### UNIFORM VIEW

showing the gold top of Reversible Button, with raised



### CITIZEN.

showing plain hard rubber of the Reversible Button, when the gold side is reversed.



### SECTIONAL VIEW.

showing the screw thread running through the center of the button.





### SHANKS.

Fig. 1 represents the shank used for b-ittoning.

Fig. 2 is the shank used where the buttons are put
on for ornaments.

The adjoining cuts represent the Celebrated Reversible Button, manufactured only by this Company under its patents. It is the only Button ever introduced to the public combining in ONE both a UNI-FORM and CIVILIAN'S Button. It needs only to be' seen to be appreciated, as it is economical, durable, and simple in construction. The body of the Button is made from the best hard rubber of any desired pattern. The side to be displayed on uniforms is covered with a tight-fitting eap of gold, silver, or such other metal as may be required, and upon this is stamped the letters or monogram desired by any organization or eorporation using the Button. The reverse side displays the plain rubber. Either side can be shown at the will of the wearer, as a change can be effected in a moment's time. No shells, covers, or duplicates are involved, one simple, durable Button doing duty for two It is particularly adapted to the use of U.S. Army and Naval Officers, National Guard, Railroad and Steamship Employees, Police and Fire Departments, Knight Templars. Grand Army, and other uniformed organizations. For terms, samples, and further information, apply to or address

### H. R. HEATH,

General Manager,

New York Mercantile Exchange Building.

Cor. Hudson & Harrison Sts., New York.

۷Y

ING.

ITY.

Repany ntro-

UNIto be'

able, itton

patered

other nped

tion

side

 $\begin{array}{c}
 \text{covn} \\
 \text{cted}
 \end{array}$ 

ates

duty

J. S. road

oartuni-

fur-

ing.

