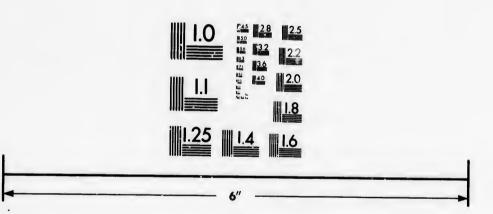


IMAGE EVALUATION TEST TARGET (MT-3)



STANDAM SERVICE OF THE SERVICE OF TH

Photographic Sciences Corporation

23 WEST MAIN STREET WEBSTER, N.Y 14580 (716) 872-4503

STAN STAN SECTION STANDS

CIHM/ICMH Microfiche Series.

CIHM/ICMH Collection de microfiches.



Canadian Institute for Historical Microreproductions / Institut canadien de microreproductions historiques



(C) 1986

Technical and Bibliographic Notes/Notes techniques et bibliographiques

Th to

The post of fiir

Oribes

The sha TIN wh

Ma diff ent beg righ req mer

Blank leaves added during restoretion may appear within the text. Whenever possible, these have been omitted from filming/ Il se peut que certeinas peges blanches ajoutées lors d'une restauration epparalssent dans le texte, mais, lorsque cele était possible, ces pages n'ont pas été filmées. Additional comments:/	cludes supplementary material/ omprend du metériel supplémentaire nly edition available/ sule édition disponible
Commentaires supplémentaires: . This item is filmed at the reduction ratio checked below/ Ce document est filmé au taux de réduction indiqué ci-dessous. 10X 14X 18X 22X	ges wholly or partially obscured by errata ps, tissues, etc., heve been refilmed to sure the best possible image/s peges totelement ou partiellement scurcies par un feuillet d'errata, une pelure, c., ont été filmées à nouveau de façon à tenir la meilleure image possible.
12X 16X 20X 2:	26X 30X

The copy filmed here has been reproduced thanks to the generosity of:

Douglas Library Queen's University

The Images appearing here are the best quality possible considering the condition and legiblity of the original copy and in keeping with the filming contract specifications.

Original copies in printed paper covers are filmed beginning with the front cover and ending on the last page with a printed or illustrated impression, or the back cover when appropriate. All other original copies are filmed beginning on the first page with a printed or illustrated impression, and ending on the last page with a printed or illustrated impression.

The last recorded frame on each microfiche shall contain the symbol → (meaning "CONTINUED"), or the symbol ▼ (meaning "END"), whichever applies.

Maps, plates, charts, etc., may be filmed at different reduction ratios. Those too large to be entirely included in one exposure are filmed beginning in the upper left hand corner, left to right and top to bottom, as many frames as required. The following diagrams lilustrate the method:

L'exemplaire filmé fut reproduit grâce à la générosité de:

Douglas Library Queen's University

Les images suivantes ont été reproduites avec le plus grand soin, compte tenu de la condition et de la netteté de l'exemplaire filmé, et en conformité avec les conditions du contrat de filmage.

Les exemplaires originaux dont la couverture en papier est imprimée sont filmés en commençant par le premier plat et en terminant solt par la dernière page qui comporte une empreinte d'impression ou d'illustration, solt par le second plat, seion le cas. Tous les autres exemplaires originaux sont filmés en commençant par la première page qui comporte une empreinte d'impression ou d'illustration et en terminant par la dernière page qui comporte une telle empreinte.

Un des symboles suivants apparaîtra sur la dernière image de chaque microfiche, seion le cas: le symbole → signifie "A SUIVRE", le symbole ▼ signifie "FIN".

Les cartes, planches, tableaux, etc., peuvent être filmés à des taux de réduction différents.
Lorsque le document est trop grand pour être reproduit en un seul cliché, li est filmé à partir de l'angle supérieur gauche, de gauche à droite, et de haut en bas, en prenant le nombre d'images nécessaire. Les diagrammes suivants illustrant la méthode.

1	2	3

1	
2	
3	

1	2	3
4	5	6

rrata o

e

étails

s du ocdifier

r une

Image

pelure, n à

32×

Prince Edward.

Island:

The EDITH and LORNE PIERCE COLLECTION of CANADIANA




Queen's University at Kingston

*

12

An Island Evangeline.

2/1



Provincial Building and Queen Square Gardens, Charlottetown.

THE GARDEN OF THE GULF:

Prince Edward Island.



AND ITS HANDSOME AND DELIGHTFUL CAPITAL

CHARLOTTETOWN.



BEING PICTURES AND DESCRIPTION OF THE CHARMS OF CITY AND SEASHORE AS SUMMER RESORTS.



ONE OF A SERIES OF VIEW BOOKS OF

Canadian Scenic Places
PUBLISHED BY
W. G. MACFARLANE,
TORONTO.

GEO. CARTER & CO., PUBLISHERS, CHARLOTTETOWN,



Victoria Row and some Representative Business_Blocks.



Park Roadway, Charlottetown.



View East from Post Office, Overlooking Harbor.

THE GARDEN OF THE GULF,

PRINCE EDWARD ISLAND.

.

THERE is something very distinctive about Prince Edward Island with its brilliant atmosphere, its depth of color, its luxuriance of foliage. One almost thinks he is in the tropics in that intensely clear air, every object shows so vividly and colors seem to breathe, they have so much life in them. The Island seems to have been steeped in sunshine, giving the earth its deep red hue, the foliage its luxuriant green. It is a veritable garden province and its rolling hills are dotted with happy homesteads and farms.

Charlottetown, the Island's Capital, is a prosperous city of about twelve thousand inhabitants, just emerging into the name and appearance of metropolitan status. It has many things to recommend it to the tourist and sightseer. It is a busy city, situated upon a magnificent harbor, and its wide streets and avenues of shade trees, not to mention its substantial architecture, give it an aristocratic appearance. But the chef d'oeuvre of the city is Queen Square with its Legislative Building in the old colonial style, flanked on either side by the Court House and Post Office. Then facing the square are rows of handsome business blocks. There are few churches in Canada that surpass in magnitude St. Dunstan's R.C. Cathedral. It is a magnificent structure and the architectural feature of the city. St. Paul's (Anglican) and St. James (Presbyterian) are also fine edifices. Among the other notable buildings are Prince of Wales College, Bishop's Palace, City Hall,



The Seats of Authority, the Colonial Building, Court House and Post Office,



Fort Edward and the Dogs of War.



St. James Presbyterian Church.



St. Paul's Anglican Church.

Masonic Temple, Prince Edward Island and Charlottetown Hospitals and the Public Schools.

On the western shore is Victoria Park, a delightful recreation ground, with its pretty drives and lawns for sport. It is approached by a breezy roadway and at its entrance are the guns and ramparts of Fort Edward.

There are pleasant drives all about Charlottetown and one of the principal ones is that to Warren Farm, the chief historic spot on the Island, the site of the old French Capital, Port La Joie. Now nothing remains but mounds and excavations, while some old relics dug up there are reminders of the French community and of Fort Amherst, which was afterwards built by the English at the spot.


Numerous excursions are offered from Charlottetown by water to various south shore places, and the drives over the rolling hills and along pastoral valleys are charming.

Charlottetown is connected with the outside world by several lines of steamers, including those of the Charlottetown Steam Navigation Co., running to Pictou and Point du Chene.


It is the terminus of the Plant Line from Boston and a port of call of the Quebec Steamship Co's Steamer "Campana," running from Montreal to Pictou.




A Typical Summer Scene.



Upper Prince Street.
 St. Dunstan's Cathedral and Bishop's Palace.
 Queen Square.
 Market Building.



The New Prince Edward Island Hospital.




Magnificent St. Dunstan's Cathedral,



Kent Street School. Prince of Wales College,


Merchants Bank.



From the Roof of the Prince Street School a magnificent view is to be had of Charlottetown and its spacious and long tongues of land effectually protect this fine expanse



of Charlottetown and its spacious Harbor. Into the Harbor flow three rivers, the York, Elliot and Hillsborough, ectually protect this fine expanse of water from the storms without.



How the Island is reached, Steamers "Northumberland" and "Princess" of the Charlottetown Steam Navigation Company.

THE NORTH SHORE RESORTS.

,

ABEAUTIFUL drive across the Island from Charlottetown brings one to the charming seaside resorts of the north shore. These are also reached from nearby stations of the Prince Edward Island Railway. Here are fifty miles of white sand dunes or hills that the billows of old Atlantic have piled up and fifty miles of glistening white sand beach as fine as dust and as hard as a billiard board. There is no finer surf bathing in the world, and the facilities are excellent for all kinds of sport, deep sea fishing, trout angling, wild fowl shooting and so on.

Tracadie, Stanhope, Cove Head and Brackley Beach, are almost due north from Charlottetown and about fifteen miles away. These resorts are grouped within a few miles

of each other and are all delightful places offering the full list of attractions enumerated and some additional. At Tracadie is the Acadia Hotel and the Tracadie golf links. From here too



The Tracadie Fisheries.



Old Government House Avenue.

the Acadian settlements can be reached in a day's excursion. At Brackley Beach is Shaw's Hotel, at Cove Head is the Cliff House. At Stanhope is the summer residence of Alex. McDonald, of Cincinnati, the Standard Oil magnate. Rustico is further to the west and the Seaside Hotel is located here. This is reached by coach from Charlottetown, or by train to Hunter River.

Summerside, on Bedeque Bay, is the commercial centre of the western end of the Island, and is headquarters for wild fowl shooting in Richmond Bay. Near Summerside is Malpeque, another charming north shore resort. At eastern end of the Island are Souris and Georgetown.

Prince Edward Island is being visited annually by an increasing number of tourists. The trip thereto, whether by direct steamer or by rail and water route via Nova Scotia and New Brunswick towns and cities, is a pleasant and varied one, and on the Island are found every form of summer amusement, excellent hotel accommodation and a climate unsurpassed on the continent. The air is remarkably fresh and buoyant, there is an entire

absence of fog and the temperature is cool with breezes always blowing from the Gulf. Were the north shore within easy reach of as large a population as the New Jersey coast resorts it would attract as many hundreds of thousands of tourists and health seekers every year. People, however, are learning to take more extended vacation trips, to hunt out new places and the Island will attract ever increasing throngs.




In the Surf at Tracadie.



A Picturesque Rock at Cavendish, near Rustico.




The Island's Lovely Beaches At Cavendish.



Fifty Miles of White Sand Dunes.




Abegweit Cradled by the Wave.



Warren Farm, the Site of the old French Capital, Port La Joie.



A Harvesting Scene in the Land of Sunshine,



The Government Steamer "Stanley," Breaking Through the Ice.

ISLAND COMMUNICATION IN WINTER.


71NTER communication is one of the most engrossing questions with the Islanders. For years they have been agitating for tunnel connection with the mainland, but no practical step has been taken in that direction yet. Navigation across the Straits of Northumberland to the mainland is rendered difficult by the drift ice from the Arctic, which obstructs the passage. The splendid ice-breaking government steamers Minto and Stanley, however, successfully cut the floes and solid ice and keep up regular communication during the winter. It is an exhilarating trip to take and it is interesting to watch the steamers attack a mammoth floe and by repeated assaults force a passage through.

Our illustrations show both the new way and the old way of reaching the Island in winter. Until recently a great deal of the travel was in ice boats crossing between the Capes, Traverse and Tormentine, a distance of nine miles. The standard ice boat is eighteen feet long and five feet wide. It has a double keel, which serves for runners. The crew are hardy, courageous men and the passengers work their passage. Each man is strapped to the boat and starting out from the shore they shove the boat over the hummocks and hollows of the hard ice. Occasionally one of the party drops in an air hole but the strap saves him. Then the boat is at length launched in the channel of the Straits and the oars do the work until the hard ice of the other shore is reached. If there is much "lolly" (a sort of slush which frequently floats in the water to the depth of several feet) the difficulties of the journey are greatly increased.

It takes from three and a half to six or seven hours to cross and on the coldest day crews and passengers arrive at their destination dripping with perspiration.



The Winter Journey at the Capes—The Ice_Boats.



Landing from the Ice Boats.
 The Ice Breaking Steamer "Minto."
 The Ice Boats and their Crews.



Scenic Canada Photo Album Series.



Published by

W. G. MacFarlane,
Toronto.



The Garden of the Gulf-Prince Edward Island.

Through the Evangeline Country to Halifax.

St. John-City and River.

Fredericton—The Celestial City and the River St. John.

The Pittsburg of the North-Sydney, Cape Breton.

Toronto-The Ideal Summer City.

Montreal-Historic and Picturesque.

Ye Ancient Citie of Quebec and ye Renowned Saguenay.

Port Arthur and Fort William and the Gateway to the West.

EACH 25 CENTS.

Cooldom Tourists and Sportsmen's Guide to

