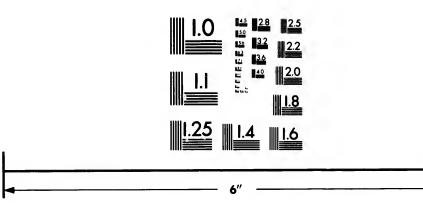


IMAGE EVALUATION TEST TARGET (MT-3)





Photographic Sciences Corporation

23 WEST MAIN STREET WEBSTER, N.Y. 14580 (716) 872-4503





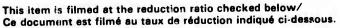
Technical and Bibliographic Notes/Notes techniques et bibliographiques

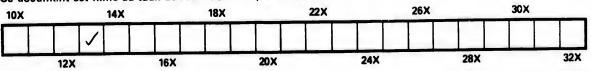
The Institute has attempted to obtain the best original copy available for filming. Features of this copy which may be bibliographically unique, which may alter any of the images in the reproduction, or which may significantly change the usual method of filming, are checked below.

L'Institut a microfilmé le meilleur exemplaire qu'il lui a été possible de se procurer. Les détails de cet exemplaire qui sont peut-être uniques du point de vue bibliographique, qui peuvent modifier une image reproduite, ou qui peuvent exiger une modification dans la méthode normale de filmage sont indiqués ci-dessous.

C

	Coloured covers/ Couverture de couleur		Coloured pages/ Pages de couleur	O
			P	be
	Covers damaged/		Pages damaged/ Pages endommagées	th
	Couverture endommagée		Pages endommagees	sic
			Descent and (or lowingted/	ot
	Covers restored and/or laminated/		Pages restored and/or laminated/ Pages restaurées et/ou pelliculées	fir
	Couverture restaurée et/ou pelliculée		rayes restaurees at ou periodicus	si
			Pages discoloured, stained or foxed/	or
	Cover title missing/	V	Pages décolorées, tachetées ou piquées	
	Le titre de couverture manque		rages decolorees, lacherees ou piquees	
			Pages detached/	
TX	Coloured maps/		Pages détachées	IT
	Cartes géographiques en couleur		rayes uctachees	sh
			Chowthrough /	TI
	Coloured ink (i.e. other than blue or black)/		Showthrough/ Transparence	w
	Encre de couleur (i.e. autre que bleue ou noire)	18 <u>-</u>	Tansparence	
			Quality of print varies/	M
\square	Coloured plates and/or illustrations/		Qualité inégale de l'impression	di
	Planches et/ou illustrations en couleur	<u> </u>	duante mogule de l'impraction	er
		_	Includes supplementary material/	be
\square	Bound with other material/		Comprend du matériel supplémentaire	riş
	Relié avec d'autres documents			re
		_	Only edition available/	m
	Tight binding may cause shadows or distortion		Seule édition disponible	
<u> </u>	along interior margin/ La reliure serrée peut causer de l'ombre ou de la	ليسب	Seals surrou disponisio	
	distortion le long de la marge intérieure		the second state of the second by organ	
	distortion le long de la marge inteneuro		Pages wholly or partially obscured by errata slips, tissues, etc., have been refilmed to	
	Plank leaves added during rectoration may		ensure the best possible image/	
	Blank leaves added during restoration may appear within the text. Whenever possible, these		Les pages totalement ou partiellement	1
	have been omitted from filming/		obscurcies par un feuillet d'errata, une pelure,	
	Il se peut que certaines pages blanches ajoutées		etc., ont été filmées à nouveau de façon à	
	lors d'une restauration apparaissent dans le texte,		obtenir la meilleure image possible.	
	mais, lorsque cela était possible, ces pages n'ont			
	pas été filmées.			
	Additional comments:/			
	Commentaires supplémentaires:			





Th to

Th ро of fili

> Or be th sic ot fir

> TH sh TI w

M di eri be rig re m ails du difier un© nage The copy filmed here has been reproduced thanks to the generosity of:

Library Division Provincial Archives of British Columbia

The images appearing here are the best quality possible considering the condition and legibility of the original copy and in keeping with the filming contract specifications.

Original copies in printed paper covers are filmed beginning with the front cover and ending on the last page with a printed or illustrated impression, or the back cover when appropriate. All other original copies are filmed beginning on the first page with a printed or illustrated impression, and ending on the last page with a printed or illustrated impression.

The last recorded frame on each microfiche shall contain the symbol → (meaning "CON-TINUED"), or the symbol ▼ (meaning "END"), whichever applies.

Maps, plates, charts, etc., may be filmed at different reduction ratios. Those too large to be entirely included in one exposure are filmed beginning in the upper left hand corner, left to right and top to bottom, as many frames as required. The following diagrams illustrate the method:



L'exemplaire filmé fut reproduit grâce à la générosité de:


Library Division Provincial Archives of British Columbia

Les images suivantes ont été reproduites avec le plus grand soin, compte tenu de la condition et de la netteté de l'exemplaire filmé, et en conformité avec les conditions du contrat de filmage.

Les exemplaires originaux dont la couverture en papier est imprimée sont filmés en commençant par le premier plat et en terminant soit par la dernière page qui comporte une empreinte d'impression ou d'illustration, soit par le second plat, selon le cas. Tous les autres exemplaires originaux sont filmés en commençant par la première page qui comporte une empreinte d'impression ou d'illustration et en terminant par la dernière page qui comporte une telle empreinte.

Un des symboles suivants apparaîtra sur la dernière image de chaque microfiche, selon le cas: le symbole → signifie "A SUIVRE", le symbole ▼ signifie "FIN".


Les cartes, planches, tableaux, etc., peuvent être filmés à des taux de réduction différents. Lorsque le document est trop grand pour être reproduit en un seul cliché, il est filmé à partir de l'angle supérieur gauche, de gauche à droite, et de haut en bas, en prenant le nombre d'images nécesseire. Les diagrammes suivants illustrent la méthode.



1	2	3
4	5	6

irrata to

pelure, n à



GEOGRAPHICAL DESCRIPTION

OF THE

STATE OF TEXAS;

ALSO, OF THAT PART OF THE

WEST COAST OF NORTH AMERICA,

WHICH INCLUDES

OREGON,

AND

UPPER CALIFORNIA.

WITH MAPS.

PHILADELPHIA: THOMAS, COWPERTHWAIT & CO. 1846.



Entered, according to the Act of Congress, in the year 1846, by THOMAS, COWPERTHWAIT & CO.

in the clerk's office of the District Court for the Eastern District of Pennsylvania.

(2)

ţ

DESCRIPTION

OF THE

STATE OF TEXAS.

TEXAS was annexed by the universal desire and consent of her people and Legislature, as well as by the consent of the Congress of the United States, in December 1845, as the twenty-eighth State of the American confederacy. From the year 1836 to the period of annexation, it formed the independent Republic of Texas. Previous to that date, it was connected with Cohahuila, and with it comprised one of the States of Mexico.

by

rict

The state extends from 26° to 42° north latitude, and from longitude 17° 20' to 28° 50' west of Washington city. Its boundaries, as defined by an Act of the Texan Congress, are as follows: "Beginning at the mouth of the Sabine River, and running west along the Gulf of Mexico, three leagues from land, to the mouth of the Rio Grande; thence up the principal channel of said river to its source; thence due north to the 42° of north latitude; thence along the boundary line as defined in the treaty between the United States and Spain, in the year 1819, to the place of beginning. The area within the above boundaries is estimated at 324,018 square miles, or 207,371,520 acres. From the foregoing it will be seen that Texas is a large and comprehensive state, being seven times the area of Pennsylvania, and more than two and a half times larger than Great Britain and Ireland. A line drawn from the mouth of the Rio Grande or Rio del Norte, in a direction N. W. by N. to

7060

(3)

the north-west corner of the state, on the 42° of north latitude, would measure 1300 miles nearly; a direct line from Galveston to Santa Fé, 820 miles; and an east and west line, on the 32d parallel of latitude, from the eastern boundary of the state to the Rio Grande, would be 650 miles in length.

Texas is nearly all comprised in the southern part of that vast interior plain of North America which extends from the Arctic Ocean to the Gulf of Mexico. Though comparatively a dry country, it is well supplied by rivers: commencing on the east by the Sabine, that stream is followed in sequence by the Trinity, Brazos, Colorado, Guadalupe, San Antonio, Nucces, and Rio Grande del Norte. The sea-coast, into which these rivers are discharged in a distance of about 400 miles, is indented by Sabine Lake or Bay, Matagorda, Espiritu Santo, and numerous lesser bays and inlets, besides the mouths of the rivers, yet does not present a single haven admitting vessels of large draught. Galveston bar has 12 feet of water, San Luis Inlet 10 feet, and the entrance to Matagorda Bay 11 feet: south of the latter, the entrances of the rasses or inlets are seldom over 4 feet.

The Sabine River is navigable for small steamboats about 100 miles. The Neches, the chief tributary of the Sabine, 80 miles; the Trinidad 150 miles, and the Brazos 250 miles. The Colorado is obstructed by a raft 10 miles above its mouth, but measures are in progress for removing this, when it is anticipated that it will be navigable for small steamboats to Austin, more than 200 miles from the Gulf of Mexico. The Guadalupe, San Antonio, and Nueces rivers, are navigable for short distances only. The Rio Grande, Rio del Norte or Rio Bravo, (for it is known by all these different names,) has a course of not less than 1800 miles; yet it is of but little importance as a navigable channel, being generally so shallow, except within 200 miles of its mouth, that Indian canoes can hardly float in it, and occasionally, during the heat of summer, it is, in places, entirely dry and without water.

The general aspect of Texas is that of a vart inclined plane, gradually sloping from the mountains on the west. south-eastward to the sea, and intersected by numerous rivers, nearly all having a south-easterly direction. It is divided into three separate regions : the first extends along the coast inland, from 70 to 100 miles in width. The soil of this region is chiefly a rich alluvium, with scarcely a stone, yet singularly free from stagnant swamps. Broad woodlands fringe the banks of the rivers, between which are extensive and rich pasture lands. The second division, the rolling prairie region, extends for 150 or 200 miles farther inland, its wide, grassy tracts alternating with others that are thickly timbered. These last are especially prevalent in the east, though the bottoms and river valleys throughout the whole region are well wooded. Limestone and sandstone form the common substrata of this region; the upper soil consists of a rich friable loam, mixed to some extent with sand. The third, or mountain region, situated in the west and north-west, forming the eastern division of the Rocky Mountain range, is but little known : many portions of it consist of an elevated table-land, where the prairies not unfrequently resemble the vast steppes of Asia.

The southern part of Texas, lying between the Nueces River and the Rio Grande, is different in character from the other parts of the country, being usually considered as a desert. Fresh water and grass are scarce, yet the mustang or wild horse is frequently met with. The vegetation consists chiefly of the musquit-bush matted with vines, which grows six or seven feet high, and is difficult to penetrate. The Mexicans call this species of thicket happoral; it covers the whole region in question, and is interspersed with small salt lakes and ponds.

In the month of March 1846, the American army, commanded by General Taylor, marched from Corpus Christi across this desert to the Rio Grande opposite to Matamoras. The march occupied 17 days, being lengthened nearly one half by the necessity of diverging from a direct line in order to reach the various springs of fresh water scattered along the track. In the lower part of their courses, the Nueces and Rio Grande are about 120 miles apart.

Ł The Texan year consists of a wet and a dry season. The former lasts from December to March, during r, which N. and N. E. winds are most prevalent; the latter, ti from March to the end of November, during which the ſ winds vary from the S. E. round to S. W., may be sub-C divided into spring, summer, and winter. From April CI to September, the thermometer, in different parts of the fc country, has been found at a general average to range G from 63° to 100°. The warm season is, however, tem-N pered by continual and strong breezes, which commence cł soon after sunrise, and continue till about 3 or 4 o'clock S٤ P. M., and the nights throughout the year are cool. nt From March to October little rain falls, though thunder th storms frequently occur. During the rest of the year ve wet weather is prevalent; the rivers swell and inundate WE the country, and the roads are generally rendered for a tag time impassable. Snow is seldom seen in winter except of on the mountains. The climate is mild and agreeable, and on the whole is admitted to be more salubrious than abe that of Louisiana, or the adjacent parts of Mexico.

Sal The surface of Texas is in most parts covered with zos luxuriant native grasses, affording excellent pasturage; mil it has also an ample supply of timber. Live oak is ren abundant, white, black, and post oak, ash, elm, hickory, nav musquite, walnut, sycamore bois d'arc, so called from 200 the Indians using it to make their bows, cypress, &c., San are among the common trees, and the mountainous dist parts in the north-west abound with pine and cedar of Bra fine quality. Among the natural curiosities of the a co country, is the "Cross Timbers," a continuous series of imp forests, varying in breadth from 5 to 10 miles, and exshall tending in a direct line from the sources of the Trinity, dian northward to the Arkansas river. It appears at a disduri tance like an immense wall of wood; and from the west, and such is its linear regularity, that it looks as if it were

1

Í

prings lower de are

season.

during e latter, lich the be subm April s of the to range er, temmmence o'clock are cool. thunder the year inundate red for a er cxcept grceable, ious than xico. ered with asturage; ve oak is , hickory, lled from ress, &c., untainous cedar of es of the series of s, and exe Trinity, s at a disthe west. if it were planted by art. It forms the great boundary of the western prairies.

Texas is amply supplied with fruits and garden products. The climate of the lowlands is too warm for the apple, but almost every other fruit of temperate climes comes to perfection. Peaches, melons, figs, oranges, lemons, pine-apples, dates, olives, &c., may be grown in different localities. Grapes are abundant, and very tolerable wine has been made from some kinds; vanilla, indigo, sarsaparilla, and a great variety of dyeing and medicinal shrubs and plants are indigenous, and on all the river bottoms is an undergrowth of cane, so thick as to be almost impervious. Along the water-courses also and near the sea, the larger trees are sometimes wreathed with Spanish moss, which serves both for fodder, and for the manufacture of cheap bedding, &c. The flora of Texas is particularly rich and copious.

The grains chiefly cultivated are corn and wheat: the average crop of the former on good ground, is from 50 to 60 bushels per acre: two crops may be gathered in the year, the first being usually planted in February, and the second late in June. Wheat has been cut in May, and the same land has yielded a good crop of corn in October; rye, barley, oats, &c., are suited for the upper country, and rice near the river estuaries, but small quantities only of these grains have hitherto been raised.

The modes of husbandry in Texas are of the most simple description. The first object of the farmer after building a small and temporary log-cabin, is to enclose a sufficient space of the open level adjoining, by the erection of a rail fence; he then proceeds to break up the land with a light plough, which is usually drawn by oxcn. The Texan farmers generally content themselves with one ploughing previously to planting; manuring is seldom resorted to; the seed-time for some cotton and most other crops is in February and March: a few hoeings to destroy weeds, to thin and earth up the young plants, is all that is required on the part of the husbandman to bring them to perfection.

of

th

pl

of

T

be

n

le

el

С

1

g

Cotton is the great agricultural staple of the state, and it is affirmed to be decidedly superior, as a cotton growing country, to the best districts in other parts of the Union. Some cotton growing lands, yield it is said from one and a half to two bales of clean cotton per acre. Its cultivation hitherto has been principally on the Brazos and Colorado, Red and Trinity rivers, and Caney creek; but it is steadily on the advance. Cotton planting begins in February, and picking in June. The sugar-cane is also said to attain to greater perfection than on the Mississippi, and an average of 3,000 pounds to the acre has in some cases been attained. Tobacco, the mulberry tree, and potatoes, both common and sweet, grow well.




Catching wild horses on the prairies of Texas.

The raising of live stock is the principal and favourite occupation of the Texans, and many of the prairies are covered with a valuable breed of oxen, which thrive well with but little attention. Profitable trade in cattle is opened with New Orleans; and hides, horns, and tallow, are beginning to be exported to Europe. The rearing

band-

state, otton ts of said per ly on , and otton The ction bunds acco, and

are well e is low, ing of horses and mules is also extensively pursued; sheep thrive on the upper lands, but require folding; hogs are plentiful, and large quantities of pork are raised. Herds of buffaloes and wild horses wander over the prairies. These animals have been considerably reduced in number since the first settlement of the country, but are still numerous. The wild horses are often caught with a leathern rope or cord, having a running noose on one end, and in a manner similar to the mode in which wild cattle are taken on the pampas of South America. The Texan horses, or mustangs, on being properly broken, generally become useful animals.



Panther.

Deer are every where abundant in Texas; bears, cougars, panthers, peccaries, wolves, foxes, raccoons, &c., are common, and many of the planters keep packs of large and powerful dogs to prevent the destruction of their herds and flocks. Most of the birds known in the other parts of the United States are common to Texas, and the bays, &c., abound in fish of excellent quality, beds of fine oysters, and other testacea. Alligators are sometimes met with in the rivers, particularly Red River and its tributaries; turtles, &c., in the estuarics. There are several kinds of venomous serpents, and, as in all other warm countries, musquitoes and other insect annoyances are common.

In many parts of the rolling prairie region, coal of a

g

8

superior quality and iron ore have been found, and it has been supposed that beds of these valuable minerals extend over a great part of the country. Silver mines were wrought towards Santa Fé in the north-west, till the works were destroyed by the Comanches. Nitre abounds in the east, salt is obtained from numerous lakes and springs, and bitumen in several places; granite, limestone, gypsum, slate, &c., are abundant, except in the low alluvial region.

Previous to the year 1690, Texas formed merely a nominal province of the vice-royalty of Mexico or New Spain, and was inhabited wholly by predatory Indian tribes; but in that year the Spaniards, having driven out a colony of French, who had established themselves at Matagorda Bay, made their first permanent settlement at San Francisco, in the vicinity. A few other small settlements were formed, from time to time, but little or no attention seems to have been paid by the vice-regal government to such distant and profitless es. tablishments. Until the year 1821, the only places occupied by a white population were the Spanish posts of San Antonia de Bexar, Bahia, or Goliad, and Nacogdoches, comprising in all about 3000 inhabitants. Soon after that time, an attempt was made to establish here the independent republic of Fredonia; but the Mexican constitution attached the territory to the province of Cohahuila, forming one of the united provinces a State, bearing the names of both. In consequence of the encouragement held out to settlers, there was a great influx of emigrants into the territory from the United States, many of whom carried with them their slaves. In 1832, the people of Texas formed for themselves a separate State constitution, and endeavoured to obtain from the Mexican Congress an admission into the confederacy as an independent State. This being refused, a state of things ensued which resulted in an appeal to arms. Texas was invaded by a Mexican army, headed by Santa Anna, the President, in person. At first the overwhelming numerical superiority of the invaders

gave them some advantages, which enabled them to exhibit a remarkable ferocity towards their prisoners, several hundreds of whom were massacred in cold blood. But this was soon reversed; and at the battle of San Jacinto the Mexicans were utterly routed, and their President was taken prisoner by the Texans. In March, 1836, the people of Texas declared themselves independent, and afterwards formed a constitution and government and elected a chief magistrate. The republic was recognized by the United States, France, England, and some other nations; but not by Mexico.

The population amounts to about 140,000, nearly all of which consists of Americans from the United States. The slaves amounted, in 1843, to 22,412. The military force was composed chiefly of volunteer troops and militia; the navy consisted of a sloop of war, two brigs, and an armed steamer, several schooners, &c. The value of the imports of Texas for the year ending July 31st, 1844, was \$686,503.03. Exports for the same period, 3615,119.34; Net duties, \$177,861.85. Direct taxes levied in 1844, \$50,790.52; the public debt is reported (but not officially) at \$8,169,000.

The question of annexing Texas to the United States was agitated immediately after the declaration of Texan independence, by numerous individuals in both countries, but was declined by the American government, until Mexico herself, or some of the great foreign powers, should recognise the independence of the new republic; at least until the lapse of time, or course of events, should have proved, beyond cavil or dispute, the ability of the people to maintain their sovereignty, or to uphold the government constituted by there. The events of the last eight or nine years have shown Texas as practically independent; acknowledged as a political sovereignty by the chief European powers, and Mexico herself refraining from any further attempt to re-establish her authority over the new republic.

During the session of 1844, '45, a bill passed both Houses of Congress of the United States, providing for

t, till Nitre erous aces; dant. ely a New hdian lriven selves ettleother e, but y the ss eses ocsts of acog-Soon herc xican e of State, e en. t innited aves. 'es a otain conised.

il to ided

the ders

hd it

erals

hines

11

1

T

ie

tl

tı

S

t

d

a

C

the annexation of Texas. The government of the latter was somewhat tardy on the subject; but the inhabitants evinced such strong feelings in its favour, that the constituted authorities were at length obliged to perfect the measure. On the 18th of June 1845, the Texan Congress were then in session at Washington, on the Brazos River, when both Houses unanimously consented to the terms of the joint resolution of the United States, providing for the admission of Texas as one of the States of the American Union. A convention of delegates of the people of Texas met July 6th, 1845, and ratified the act finally ceding the Republic to the United States. In the United States Congress, assembled at Washing. ton City, December 1845, a constitution for the govern. ment of Texas was submitted, and adopted by a vote of 141 to 56 in the House of Representatives, and 31 to 15 in the Senate. By the same resolution, it was decided that Texas should be entitled to two members of the House of Representatives until the next census of the United States. Texas has also two Senators in the national councils.

The new constitution of Texas is conformable in all respects to that of the United States, and is nearly similar in its provisions with the constitutions of the other slave-holding states. Entire freedom of opinion, and liberty of the press, are guarantied. No religious test shall be required as a qualification for office. No person shall be imprisoned for debt. No monopolies or perpetuities shall be allowed, nor shall the law of primogeniture or entailment ever be in force in Texas. Every male white person, over twenty-one years of age, who is a citizen of the United States, or of Texas at the time of the adoption of the constitution, and who shall have resided in the state one year preceding an election, and for the last six months within the county where he offers to vote, shall be a qualified elector.

The executive of the State of Texas consists of a governor and lieutenant-governor; both elected for two years; the salary of the first governor is \$2000 annually. The lieutenant-governor is president of the Senate, and is to exercise the authority of the governor in case of the death, resignation, &c., of the latter. The Legislature consists of a Senate and House of Representatives. Senators are elected for four, and Representatives for The members of both Houses receive three two vears. dollars per day for their services, and three dollars mileage for every twenty-five miles in going to or returning from the place of meeting of the Legislature. One half of the Senate is to be renewed biennially, to effect which purpose, one half of the first chosen Senators were elected for two years only. The Judiciary consists of a Supreme Court, a District Court, and such inferior courts as the Legislature shall from time to time establish; and such jurisdiction may be vested in corporation courts as may be deemed necessary, and be directed by law. The judges of the Supreme and District Courts are appointed by the Governor, by and with the advice and consent of the Senate, for six years. The judges of the Supreme Court receive a salary of \$2000, and the judges of the district courts a salary of \$1750 annually.

The constitution provides that the Legislature shall, at their first meeting, and in the years 1848 and 1850, and every eight years thereafter, cause an enumeration to be made of all the free inhabitants (Indians, not taxed, Africans, and descendants of Africans, excepted) of the State, designating particularly the number of qualified electors; and the whole number of representatives shall, at the several periods of making such enumeration, be fixed by the Legislature, and apportioned among the several counties, cities, or towns, according to the number of free population in each, and shall not be less than 45, nor more than 90.

Until after the first enumeration and apportionment appointed by law, the following is to be the apportionment of representatives amongst the several counties, viz.: the county of Montgomery shall elect four representatives; the counties of Red River, Harrison, Nacogdoches, Harris and Washington, three each; the coun-

in all simother , and s test erson erpegeni-Every , who time have , and offers

a gotwo ially. 13

1

3

3

ł

latter tants cont the Conrazos o the , prostates es of d the tates. hing. vernbte of to 15 cided f the f the a the

tics of Fannin, Lamar, Bowie, Shelby, San Augustine, Rusk, Houston, Sabine, Liberty, Robertson, Galveston, Brazoria, Fayette, Colorado, Austin, Gonzales, and Bexar, two each; the counties of Jefferson, Jasper, Brazos, Milam, Bastrop, Travis, Matagorda, Jackson, Fort Bend, Victoria, Refugio, Goliad, and San Patricio, one each; total, 67 representatives.

The whole number of senators shall, at the next session after the several periods of making the enumeration, be fixed by the Legislature, and apportioned among the several districts to be established by law, according to the number of qualified electors, and shall never be less than 19, nor more than 33. Until the first enumeration as provided by law, the senatorial districts shall be as follows, each district electing one senator:

Dist. Counties.

 1. Fannin, Lamar.
 11. Galveston.

 2. Red River, Bowie.
 11. Galveston.

 3. Harrison.
 13. Austin, Fort Bend.

 4. Nacogdoches, Rusk, Houston.
 14. Colorado, Fayette.

 5. San Augustine, Shelby.
 15. Bastrop, Travis.

 6. Sabine, Jasper.
 16. Washington, Milam.

 7. Liberty, Jefferson.
 17. Victoria, Gonzales, Jackson.

7. Liberty, Jefferson. 8. Robertson, Brazos. 9. Montgomery. 10. Harris.

Dist. Counties.

- 18. Bexar.
- 19. Goliad, Refugio, San Patricio.

In addition to the above, the counties of Fannin, Lamar, Red River, and Bowie, conjointly, shall elect one senator; making 20 senators in all.

On the annexation of Texas, the President of the United States directed an army of about 3000 men, under the command of General Taylor, U.S.A., to take a position at Corpus Christi, the nearest town in Texas to the southern boundary, for the purpose of repelling a threatened invasion of that part of the United States by the Mexicans.

The army moved from Corpus Christi, March 11th, 1846, and on the 28th of the same month, arrived on the left bank of the Rio Grande, opposite to Matamoras, where it encamped in a commanding position, which was afterwards strengthened by the addition of strong field.

i

I

¥

istine, veston, s, and r, Bran, Fort io, one

xt sesumeraamong cording ever be enumets shall

a.

1. Jackson. n Patricio.

nin, Laelect one

t of the men, unto take a Texas to belling a States by

rch 11th, ed on the tamoras, hich was ong fieldworks. A depot was also established at Point Isabel, near the Barra, or Brazos Santiago, 30 miles in the rear of the encampment.

The Mexican forces, on the opposite side of the river, assumed a belligerent attitude, and on the 12th of April, General Ampudia, then in command, notified General Taylor to break up his camp within 24 hours, and to retire beyond the Nueces river, and in the event of his failure to comply with these demands, announced that arms, and arms alone, must decide the question. But no open act of hostility was committed until the 24th of April. On that day, General Arista, who had succeeded to the command of the Mexican forces, communicated to General Taylor that "he considered hostilities commenced, and should prosecute them." A party of dragoons of 63 men and officers, under the command of Captain Thornton, were, on the same day, despatched from the American camp to ascertain whether the Mexican troops had crossed, or were preparing to cross the river, "became engaged with a large body of those troops, and after a short struggle, in which 16 were killed and wounded, including the commander, the remainder were surrounded and made prisoners."

The intelligence of this event, together with those of the previous murder of Colonel Cross and the death of Lieutenant Porter, excited the most intense interest in all parts of the Union. Active measures were immediately taken to reinforce the army on the Rio Grande, and acts were promptly passed by both houses of Congress, appropriating \$10,000,000 to carry on the war, authorizing the government to accept of the services of 50,000 volunteers, to increase the ranks of the regular army, to equip for sea all the available naval force, and directing the President to issue his proclamation, declaring a state of war to exist between the United States and Mexico, which was accordingly proclaimed, May 13th, 1846.

With the exception of Galveston and Houston, the towns of Texas are, for the most part, mere villages. Austin, Houston, Galveston, San Augustine, and Mata1

1

1

5

1

5

B

1

3

2

-

gorda are cities incorporated on the plan of those in the United States.

Austin, the capital of the State, is in Travis county, on the left bank of the Colorado River, upwards of 200 miles from its mouth, and 1681 miles from Washington City. It contains the late Capitol, and President's House, with two churches, and from 280 to 300 dwellings: population, from 1000 to 1500.

Galveston, the capital of Galveston county, is the chief sea-port, and largest town in Texas; it is situated on the east end of Galveston Island, fronting the bay of that name; 255 miles from Austin, 400 miles from New Orleans, and 1609 miles from Washington. This city was laid out in 1837, and has from 5000 to 7000 inhabitants; it has considerable commerce, and constant intercourse with New Orleans, New York, and other ports. The harbour is good, and the entrance to it has 12 fect water on it at low tide.

Houston, the second town in Texas, in point of importance, is at the head of permanent navigation on the Buffalo Bayou, a small but deep stream, which flows into Galveston Bay; it is the capital of Harris county. It was settled in the year 1836, and was for a short time the seat of government. Houston bids fair to become a considerable town; in 1845 from 12,000 to 15,000 bales of cotton were shipped from it: population, 4000 to 5000. It is 80 miles from Galveston, 175 from Austin, and 1529 from Washington.

San Augustine, the capital of San Augustine county, is situated on the Ayish Bayou, a small stream which flows into the Angelina, a tributary of the Neches River, 312 miles from Austin, and 1369 from Washington; it is one of the finest towns in Texas, being in the midst of a fertile and healthy cou try. Here is the University of San Augustine, and the Wesleyan College of Texas: population, 1500.

San Antonio, or San Antonio de Bexar, the capital of Bexar county, is 115 miles S. W. from Austin, and 1796 from Washington; it is one of the oldest in the

counpwards from tol, and om 280 0. he chief d on the of that New Orcity was abitants; percourse ts. The s 12 fect

point of avigation stream, apital of 1836, and Houston 845 from from it : n Galvesgton.

am which am which e Neches om Washs, being in Here is the an College

the capital m Austin, the oldest

2 *

towns in Texas, and was for a long time a Spanish, and afterwards a Mexican military post. The fort or Alamo, has been called the Thermopylæ of Texas, in commemoration of its gallant defence by Colonel Travis and his brave companions, in 1836, against the Mexicans: it is now in ruins. The town once contained 6000 or 8000 inhabitants, but at present the population is estimated at 1800. The houses are mostly of one story, built of stone, and with terraced roofs.

The most important of the other towns are Nacogdoches and San Felipe, or San Felipe de Austin, with 1000 inhabitants each. Washington, with 600, Brazoria, Matagorda, and Velasco, with 500 each, and Bastrop, with 400.

Santa Fé, the chief town of New Mexico, is within the bounds assumed by the late Congress of Texas, but the latter never acquired possession of that part of the country, and it is still under the government of Mexico. It has from 5000 to 6000 inhabitants, and is the chief emporium of the overland trade that has been carried on from the State of Missouri since the year 1822. There the American and Mexican traders traffic the manufactures and imported goods, brought by the former, for the peltries and bullion of Mexico, and a considerable amount of specie reaches the United States by this route.

The annual value of the overland commerce has been estimated when at its height, from 1834 to 1841, at two millions of dollars; since the last named period, the trade was suspended for \circ time by the Mexican authorities, but it is now reviving. In the year 1845, there left Independence for Santa Fé, 141 waggons, 21 carriages, 1078 oxen, 716 mules, 39 horses, and 203 men, employed as drivers, &c. The cost of the goods thus transported, in the States, according to the invoices, was \$342,530; cost of outfit, waggons, teams, &c., \$87,790; duties, \$107,757; cost of freight from Independence to Santa Fé, 10 cents per pound, being the usual rate of carriage.

17

Э

3

1

2

1

S

n

S

e

d

11

1,

g

:5

12

18

0

19

i

1

1

1

1

1

>

In the carly state of the Santa Fé trade, packhorses and mules were employed in the transportation of goods, but waggons are now used; the traders commonly form caravans of sometimes a hundred waggons in company. From Independence to Santa Fé the direction is W. by S., nearly: the distance is about 780 miles, and many dangers and privations are encountered. Part of the route is through a country much infested by hostile Indians, who sometimes attack the traders, when the latter defend themselves with their rifles. The United States government has, on several occations, sent escorts of troops for the protection of the caravans.



Indians attacking the Santa Fé Traders.

Corpus Christi, a new town on Nueces Bay, and below the mouth of Nueces River, was for some time occupied by the American army under the command of General Taylor, previous to its advance to the Rio Grande.

Point Isabel, a small village on the coast, 110 miles south of Corpus Christi, was inhabited by Mexicans. On the late approach of General Taylor's army, they evacuated the place, burning the custom-house and some other buildings. It is on a high bluff, which projects a short distance into the sea, and is opposite the Barra, or Brazos Santiago, an opening from the Gulf of Mexico into the lagoon, into which the point projects.

About 30 miles nearly south of Point Isabel, and on the Mexican or right bank of the Rio Grande, 20 miles from its mouth, is Matamoras, the most important town in this quarter. Seen from the American side, it has the appearance of being an American town. The. streets intersect each other at right angles, and are lined with various kinds of shade-trees. Some of the build. ings are of brick, in the modern style. The Cathedral, market, and houses occupied by the military, are among the finest in the place. The dwellings of the lower classes are constructed of canes, brush-wood, &c., and are essen. tially Mexican. There are several forts armed with gune of different calibre, and a garrison usually of 500 or 600 men. The population is from 5000 to 7000; it was once more considerable, but has declined in consequence of the internal commotions of the country. Matamoras i about 2050 miles south-west by west from Washington city, and nearly 600 almost due north from the city of Mexico.

It may not be improper here to add, that the town of Matamoras was recently much injured by a cannonad from the American batterics on the opposite side of th Rio Grande, consequent upon the commencement o hostilitics between the two republics of the Unite States and Mexico.

ackition comgons e dit 780 tered. fested aders, rifles. occahe ca-

and beime ochand of the Rio

l0 miles exicans. ny, they

TRAVELLING ROUTES IN TEXAS,

Austin to Sabine Town. Richmond Columbia -From Austin 33) Bastrop Brazos River-76 109 Navasota River - -Robbin's Ferry, on the 33 142 Trinity - - -48 190 -to Crocket . . 25 215 . Nacogdoches -62 277 _ . San Augustine --35 312 Milam -- --15 327 Sabine Town --. 15 342 Austin to the Rio Grande. From Austin Bastrop 33 R. Sau Marcos -45 78 to R. Guadalupe - $\mathbf{20}$ -98 San Autonio 148 -50 R. San Miguel ---42 190 Rio Fijo - --30 220 R. Nueces --62 282 Rio Grande - --50 332 Austin to Galveston. to From Austin Bastrup -33 La Grange 73 40 Ruteraville 5 28 -San Felipe de Austin 42 120 Houston 55 175 -- -Galveston 80 255 -Austin to Matagorda. to From Austin Bastrop 33 . Lagrange - -40 73 ---Columbus --35 108 -_ _ Egypt - ---30 138 _ Preston 20 . . -. 158 Matagorda 40 198 --Austin to Brazoria. to rom Austin 3an Felipe de Austin,

120

as before - - - -

Brazoria	40 11	200 211
Austin to Washington From Austin	, <i>T</i> .	8.
Bastrop ·	33	
Lagrange	40	73
Rutersville	5	78
luciastry	20	89
Independence	29	121
Washington	11	133
Austin to Matamor	as.	
From Austin		
Restrut	33	
Gonzales Goliad San Patricio	55	88
Gohad	60	148
San Patricio	75	223
Matamoras	145	368
Austin to Corpus Chr From Austin Bastrop Gonzales Golad Corpus Christi	33 55	88 148 193
Nacogdoches to Natchin La.	tach	cs,
From Nacogdoches		
San Augustine	35	
Milam	15	50
Sabine Town	15	65
Fort Jesup, La	29	91
Natchitoches	25	119
Nacogdoches to Fulton,	Ar	k.
From Nacogdoches	32	
Henderson Dangerfield	80	112
Boston	81	143
Fulten	45	189

40 160

40 000

OREGON AND CALIFORNIA.

The map of Oregon and California represents that part of the west coast of North America which extends from north latitude 32° to 54° 40', and from the Pacific Occan to the Rocky Mountains. It includes an extent of country one-fourth the size of Europe, being 1560 miles in length, with a breadth varying from 350 to 800 miles, and an area of about 825,000 square miles, or 528,000,000 acres.

3337.7

88

18

23

88

-18

9:1

8,

50 65

94

119

¢.,

112 148

189

Oregon forms the southern part of the "North-west Coast," a term used in the United States to designate that portion of country lying along the shores of the Pacific Ocean, from Cape Mendocino, in north latitude 40°, to Cape Prince of Wales, in latitude about 65°. The northern section of California, reaching from the sea 800 miles eastward to the Rocky Mountains, and two degrees of latitude in width south of Oregon, being about a fourth part of the territory which is included within the bounds of the "North-west Coast." The term in question was derived from the circumstance of the part of the country to which it is applied lying in a direction north-west from the settled districts of the United States.

The coast of California, as well as most part of the coast of Oregon, differs essentially from that on the Atlantic in the same latitudes. The Atlantic coast is low and open, indented with numerous bays, sounds, and river estuaries, accessible everywhere, and opening by many channels into the interior. The Pacific coast, as far north as Cape Flattery, is high and compact, with few bays, and but one (the Columbia river) that opens a passage of any importance into the heart of the country. The immediate coast is bold and abrupt, being of the character that seamen call iron-bound; some distance in. land it is skirted by ranges of mountains, standing as ramparts between it and the interior country. From about latitude 34° to 38° hardly an island is to be met with, and

(21)

the harbours are few and inefficient, except in the case of the Bay of San Francisco; but from Cape Flattery, the southern boundary of the Strait of Juan de Fuca, the coast assumes, in going northward, a different aspect: the continent, as well as the larger islands, though the shores are still elevated, is indented with innumerable gulfs, bays, sounds, harbours, &c. Various narrow passages, or canals, as they are chiefly called, run up into the interior, forming numerous islands, and containing many fine harbours, that are destined doubtless at some future period to teem with a busy population.

Within the Strait of Juan de Fuca and the Gulf of Georgia the rise and fall of the tides is about eighteen feet, and the depth of water is in most cases sufficient for large-sized merchantmen. South of Cape Flattery the harbours at the mouths of rivers are generally obstructed by sand-bars, and even the mouth of the Columbia is impracticable for a considerable part of the year, during which time it is equally dangerous to leave it. In the year 1841, the U. S. sloop-of-war Peacock, belonging to the exploring expedition, was wrecked at the mouth of the Columbia, and several merchantmen have also been lost near the same spot.

Oregon and California are bounded on the east by the Rocky Mountains, which extend, under different names, from the Arctic Ocean to the Isthmus of Darien, where they connect with the Andes of South America. Southward of latitude 40° north, they are called the Anahuac Mountains, and farther south the Sierra de los Mimbres, the Sierra Madre, and the Mexican Cordilleras; the whole range extends in a direction from north-west to south-east, and at different distances from the coast. In I latitude 40° it is about 750 miles from the Pacific, while in 54° 40' it is not more than half that distance.

Between the Rocky Mountains and the Pacific Ocean both Oregon and California are traversed by two, and in some parts three, lofty ridges, which divide the country into distinct belts or regions. The most elevated portion of the Rocky Mountain chain is about the 52d degree of north latitude. Mount Brown and Mount Hooker, its most lofty peaks, are respectively 16,000 and 15,700 feet high; further southward the highest summit is Fremont's Peak, which is elevated 13,570 feet above the level of the Gulf of Mexico. This lofty peak is called after the enterprising officer whose name it bears, and who ascended to its summit August 15th 1842, and determined its height and character. On its western declivity the Green River, the head stream of the Colorado, and on the opposite side the Big Horn River, a tributary of the Yellow Stone, take their rise.

In these mountains many of the great rivers of North America have their sources, and flow hence to all points of the compass. Within a short distance of the South Pass there rise, on the eastern side, the Missouri, the Yellow Stone, the Platte, and the Arkansas, the waters of all of which are carried through the Mississippi into the Mexican Gulf, and the Rio Grande del Norte or Rio Bravo, which flows into the same arm of the Altantic; while, on the western side, are found the sources of the Colorado, the Snake or Lewis, the Flathead or Clarke's, and the main Columbia. Farther north rise the Saskatchawan, whose waters flow through Lake Winnipeg into Hudson's Bay, and the Athabasca and Peace Rivers, head tributaries of the Mackenzie, which winds its course to the Arctic Ocean.

The wild goat and sheep of the **Rocky Mountains** were long supposed to be peculiar to that range, and derived their names from that circumstance: but they now are known to abound also in the Sierra Nevada of Califor- K nia, as well as in

3

3

8

:

e

G

w

ip

n-

SS

hf

en

nt

ry

bb.

m-

ar,

it.

be-

the

ave

the

nes,

iere

uth-

uac

rcs.

the

t to

In

hile

cean

and

oun-

rated

: 52d

ount



nia, as well as in Rocky Mountain Goat. the cascade range of Oregon. The first is as large as the domestic sheep, its fleece hanging down on the sides like that of the Merino breed. The hair is long and straight, coarser than that of the sheep, but finer than



Rocky Mountain Sheep.

that of the common goat. Both these animals inhabit the most lofty peaks of the mountains, their range extending, it is said, from Lat. 40° to 65°. The Rocky Mountain, or big-horn sheep, is larger than any domestic sheep: the horns of the ram are immense. The hair is

like that of the reindeer; at first short, fine, and flexible; but as winter advances, it becomes coarse, dry, and brittle; though it feels soft, it is then so close as to become erect. These animals collect in flocks of from three to thirty, the young rams and the females herding together, while the old rams form separate flocks. The horns of old rams attain a size so enormous that they effectually prevent the animal from feeding upon level ground. The flesh is said to be superior to any domestic mutton.

In the Rocky Mountains there are several passages or gaps, through which travellers journey from one side of the continent to the other; that used by the traders of the Hudson's Bay Company is a tremendous cleft, overhung by the loftiest peaks of the great chain; it passes between Mount Brown and Mount Hooker, both of which rise far above the inferior limit of perpetual snow, and present a grand and imposing spectacle. Farther to the southward, in latitudes 46° 30' and 44° 30', are the gaps through which Lewis and Clarke travelled, in their journey to and from the opposite sides of the American continent. Still farther south, is the "South Pass," the most remarkable in the Rocky Mountains, and one of the

38

ıd

n

m

ii-

st

he

ge

id,

5°.

in,

is

do-

the

are

r is

xi-

ind

be-

om

ing

l'he

hey

evel

do-

BOF

e of

the

ung

reen

rise

pre-

the

gaps

our-

con-

most

' the

most noted passes through a mountain chain in the world. It was discovered some years ago, and was explored and described by Captain Fremont, U. S. A., in the year 1842. The South Pass is at the head of the Sweetwater, a tributary of the Platte or Nebraska river, and at the base of the Wind River chain of the Rocky Mountains, in north latitude $42^{\circ} 25'$, longitude $32^{\circ} 10'$, west of Washington City, or $109^{\circ} 10'$ west of Greenwich. The Pass is from 15 to 20 miles wide, and so gradual in its ascent, from the plains east and west of it, that it is not very easy to determine precisely its culminating point, and wagons or travelling vehicles of any kind may pass through with as much ease as along a level and beaten road.

The chief river of the North-West Territory, is the Columbia or Oregon. It is the largest American stream which flows into the Pacific Ocean. Its main source is in the Rocky Mountains, about latitude 50 degrees north, whence it takes a course, at first north-west and then south, for a distance of 875 miles to its junction with the Lewis or Snake river, which joins it from the south-east, a few miles above Wallawalla; from hence to the ocean, the direction of the united stream is nearly west, and the distance 350 miles. The chief tributaries of the northern or main branch, are the Flat Bow or Kootanie, and Clarke's or M'Gillivray's, and Okonagan rivers.

Lewis, Snake, or Saptin river, is the great southern branch of the Columbia; from its source in the Rocky Mountains, north of Fremont's Peak, it has a course of about 780 miles; its rapids and falls greatly obstruct cance navigation. The Kooskooskee, Salmon, and other rivers, both from the east and west, flow into it. At its confluence with the main stream, the Lewis river is 600 yards wide: at the same point the Columbia has a breadth of 1000 yards; in the latter, both above and below the junction, there are many obstructions; about 180 miles lower down are the Dalles, where there is a succession of rapids and falls in the river for several

m

8

th

tio

G

ar

be

th

ar

va

es

fro

Ca

80

th

80

du

dis

th

to

wł

sti

G

ris

the

we

an

of

Re

br

inl

ex

as

60

m

sa.

miles; 40 miles below, and 130 miles from the sea, are the Cascades, where the river breaks through the Cascade range; its channel is here compressed into a narrow go.ge, only 150 yards across, and its waters are hurried with great violence over its rocky bed; at the foot of the Cascades it meets the tide, and thence to the sea the river is rarely less than a mile broad; within six or seven leagues of the Pacific, it increases in width from two to four miles, and at its mouth its width is seven miles.

The Columbia preserves throughout its character as a river, being rapid in its current, and perfectly fresh and potable to within a league of the ocean, except during very dry seasons and the prevalence of violent westerly winds. Ships of 300 or 400 tons can ascend nearly to the foot of the Cascades; the navigation, especially of the lower part of the river, is somewhat dangerous, in consequence of its numerous shoals. The Columbia and its tributaries are famous for their salmon. which comprise six different species, and are all excellent eating; these fish are taken in great numbers by the Indians, as well as by the white settlers, chiefly at the foot of the various falls and rapids in the rivers; they begin to ascend from the sea about the middle of April, and in the course of three or four months are found at the heads of the remotest tributaries.

A short distance below the Cascades, the Willamette river enters the Columbia from the south; it rises on the west side of the Cascade range, in about latitude 44° north, and has a course of about 200 miles. In the valley of this stream, nearly all the American emigrants are settled; and at the falls, 15 miles from its mouth, is Oregon city, an American village of 50 or 60 houses; the country in the vicinity, and all along the coast to the southward, presents greater advantages of soil and climate than any other part of the territory. Near the southern boundary of Oregon, are the Umpqua and Klamet rivers, but neither of them offers any facilities for commercial communication; on the former, a few

miles from its mouth, the Hudson's Bay Company have a trading post or fort.

The only other river of any note in Oregon, is Frazer's, the Tacoutchee Tesse of Mackenzie. It flows in a direction nearly south from the Rocky Mountains, into the Gulf of Georgia; its course is about 750 miles in length, and it drains with its tributaries nearly all the country between the parallels of 49° and 58°, and westward of the Rocky Mountains. Thompson's and Stuart's rivers are its chief branches; on all these rivers there are various trading posts of the Hudson's Bay Company established.

The Colorado, or Red River of California, so called from the colour of its waters, is the principal stream of California; it flows from the Wind River chain a southsouth-west course of about 1100 miles, into the head of the Gulf of California. The country in its vicinity, for some distance from its mouth, is flat, and is overflowed during the rainy season, when the quantity of water discharged is very great, and high embankments are thus made by the deposit of mud on each side, similar to those on the Lower Mississippi. The region through which the Colorado flows is almost unknown, being still in possession of the native tribes. Green and Grand rivers are the largest of its upper branches; both rise within the limits of the United States-the first at the base of Fremont's Peak, and the other on the western side of Long's Peak. The Gila, the largest and most southern tributary of the Colorado, is a river of 500 miles in length, and flows from that part of the Rocky Mountain range called the Sierra de los Mimbres; the country on its banks, both north and south, is inhabited by Indian tribes, of which nothing is known except their names. How far the Colorado may be ascended by vessels from the gulf, is not known: from some accounts, it seems to be navigable for 300 or 400 miles, while, according to others, obstacles to the passage of vessels occur much nearer to the sea.

The other rivers of California worthy of note, are the

are asare the the hin

dth

h is

r as cept lent cend spedan-The non, xcels by ly at they pri!, nd at

nette es on e 44° n the rants tth, is uses; ist to l and ar the and illties a few Sacramento and San Joaquin, both of which flow into the Bay of San Francisco, or Bay of Sir Francis Drake. The Sacramento rises in Oregon Territory, near the sources of the Fall river, a branch of the Columbia. It flows nearly south, draining the fine valley which lies between the Sierra Nevada and the coast range of mountains: after a course of 400 miles, it enters San Fran. cisco Bay, nearly opposite to the mouth of the San Joaquin. It is supposed to be navigable for vessels of some burthen about 200 miles. On the Rio de los Americanos, (or river of the Americans.) one of its branches, is Nueva Helvetia, a recently founded American settlement. The San Joaquin flows from the south into San Francisco Bay; it is a smaller river than the Sacramento, and drains the southern part of the same valley; it rises also in the Sierra Nevada, and is in extent about 220 miles; during the annual overflow of the rivers in this quarter, it is connected with the Tule lakes, further south, but at other times the connecting stream is dried up, and ceases to flow. The inhabitants on the banks of these rivers, except a few American settlers on the Sacramento, are mostly Indians.

The Rio San Buenaventura is of less importance than either of the foregoing; it rises in the coast range, and flows nearly parallel with the shore of the Pacific, and at a distance of only 30 miles from it. It has a northwest course of about 130 miles, and falls into the Bay of Monterey. The other streams along the sea coast are mere rivulets, and the general infrequency of rivers and springs is the chief defect of the country, though water may be obtained in most places by digging.

The interior rivers of California are of little note, and are almost unknown. The Bear river is the chief feeder of the Great Salt lake, situated in the north-eastern part of California. It enters on the east side of the lake, and has a tortuous course of 250 or 260 miles, chiefly among high rugged mountains. Sevier river is a recent discovery, and was first described by Captain Fremont; its precise course is unknown; it flows probably into the

into rake. r the . It 1 lies noun-Frane San els of le los of its merisouth an the same in exof the e Tule lecting hitants nerican

ce than ge, and fic, and northho Bay a coast f rivers though g. ote, and ef feeder ern part ake, and y among at discoiont; its into the Colorado. Mary's river is described by emigrants to California as flowing, for about 250 miles, along the northern edge of the Great Interior Desert, or Basin of California; it terminates in a small lake, or sink-hole, not far from the eastern base of the Sierra Nevada.

The regions on the Pacific side of North America differ in climate from those east of the Rocky Mountains, in the same latitudes. In the countries on the west side, of corresponding parallels with Wisconsin, Michigan, Canada, Nova Scotia, and Newfoundland, the ground is rarely covered with snow for more than three or four weeks in each year, and it often remains unfrozen throughout the winter. In those opposite to Virginia and Carolina, the winter is merely a wet season, no rain falling at any other time; and in the Californian peninsula, which is included between the same parallels as Georgia and Florida, the temperature is as high as in any tropical region, and many years pass by without a shower or even a cloud.

Two of the largest islands of the north-west coast, Quadra and Vancouver's, and Queen Charlotte's, or Washington Island, lie off the coast of Oregon. The first named is 280 miles long, with 50 of average breadth, and is about equal in area to the states of Massachusetts and Connecticut. It is separated from the main land by the Gulf of Georgia. The other is much smaller and is farther from the continent: it is 180 long and about 30 in average breadth. It is probably about equal in surface to the state of Connecticut. These two islands, with those called Prince of Wales' and Sitcha Island, with the many smaller islands around them, have been termed the North West Archipelago.

The coasts of the larger islands, like that of Oregon, are indented with numerous bays and gulfs, and fringed with towering forests. The ground is wholly uncultivated, but it yields spontaneously an abundance of berries, onions, and other roots. The chief supplies are derived from the sea, which abounds with numerous species of excellent fish. Each tribe inhabits a particular 3* cove or island, and is ruled by a chief who maintains some degree of savage pomp. One of the earlier navigators found a chief occupying a house, consisting of one large apartment, in which his whole household of 800 persons sat, ate and slept. The door-posts and the rafters were supported by gigantic wooden images, rudely carved and painted, and the whole apartment was studiously adorned with festoons of human skulls. The chief's family occupied a raised platform at one end, on which were placed chests, containing their most valuable effects. Their repasts consisted of enormous quantities of blubber, fish-oil, and fish-soup.



Man and Woman of Quadra and Vancouver's Island.

The people have the usual Indian features, with complexions tolerably fair; but these they studiously disfigure by stripes of red ochre, and streams of fish-oil, mingled sometimes with a species of glittering black sand. Some of the tribes display extreme ferocity, and there is too much reason to believe that they are addicted to the horrid practice of cannibalism, human heads and hands being both displayed as trophies, and offered for sale. Yet, when a friendly intercourse was once established, their manners were found peculiarly mild, courteous, and engaging. intains r naviing of old of and the mages, artment skulls. at one pir most cormous



sland.

with comously disof fish-oil, ing black ocity, and they arc im, human phies, and course was peculiarly

OREGON TERRITORY.

OREGON is the name usually applied to that part of North America which is watered chiefly by the Columbia or Oregon river and its branches. Its political boundaries have not as yet been fixed by agreement between the parties claiming possession of it. The government of the United States considers them as embracing the whole territory west of the Rocky Mountains from the latitude of 42 degrees north to that of 54 degrees 40 minutes. The British government has, however, refused to acknowledge the right of the Americans to any portion north of the Columbia river.

This territory is bounded on the north and east as far south as the 49th degree of latitude by British America, and southward of the 49th degree on the east by Missouri territory, south by Mexico, and west by the Pacific Ocean. It is in length about 880 miles, with an average breadth of 550, and an area of 420,000 square miles. It is divided into three belts or sections separated by ranges of mountains running very nearly parallel with the shores of the Pacific Ocean. The first or western section lies between the sea and the Cascade or President's range. The second or middle section is between the Cascade and the Blue Mountains. The third or eastern section is between the Blue and the Rocky Mountains. These sections have a distinction of soil, climate and productions:

The first or Cascade range of mountains is continuous through the whole extent of Oregon, at a distance of from 80 to 140 miles inland; some of its peaks are from 12,000 to 14,000 feet above the level of the sea; and two of them, viz: Mount St. Helens and Mount Rainier, are said to be volcances. They are all several thousand feet (31)

above the line of perpetual snow. The Blue Mountains, the second range, are irregular in their course, and occasionally interrupted by wide passes or gaps. Their distance from the coast varies from 250 to 330 miles. Eastward are the Rocky Mountains, which form the eastern boundary of the territory. The intervening valley is rocky, broken and barren, and but little suited for cultivation. Timber is generally scarce on the south side of the Columbia, but on the northern it is more plentiful. In its most elevated districts snow covers the ground all the year. It rarely rains here, and no dew falls. There is a great difference in the temperature between the days and nights, especially in the summer, when the thermometer varies from 30 to 50 degrees in the course of a few hours. In the whole of this section subsistence is difficult, and the Indians sometimes die of hunger.

The country westward of the Blue Mountains consists for the most part of a light sandy loam; in the valleys a rich alluvion, and barren on the hills. It is well adapted for cattle and horses, as grass, either green or dry, may be always found. Wood is also scarce in this section, except at some distance north of the Columbia river. In the coast district westward of the Cascade range, the soil and climate are well suited for American emigrants. The valley of the Willamette is the finest part of Oregon, and is said to improve on going south towards California. Its wheat is superior, and all the other grains raised in the United States grow well, except corn, the growth of which is somewhat uncertain. Potatoes and all kinds of culinary vegetables flourish. It is also well wooded. Pine, fir, oak of different kinds, ash, maple, poplar, &c., are abundant.

One of the most remarkable trees of this region is a species of pine, the most noble of its genus, and probably the finest specimen of American vegetation. It reaches the amazing height of from 250 to 300 feet, with a trunk 25 to 50 feet in circumference. Its cones are from 12 to 18 inches long, and 10 inches in circumfer-

OREGON TERRITORY.

ence in the thickest part. This gigantic timber renders the land on which it grows difficult to clear.

The climate here is mild throughout the year, neither presenting the severe cold of winter nor heat of summer. The mean temperature of the Willamette valley is about 54° of Fahrenheit. The winter lasts from December until February. The rains begin to fall in November and continue till March. Snow also falls, but seldom lies longer than a few days. The nights are cool, and affect Indian-corn so far that it will not ripen. Fruit trees blossom early in April at Vancouver and Nisqually, at which latter place peas were a foot high early in May, strawberries were in full blossom, and salad had gone to seed.

In Oregon, as well as in all the other regions over which the Hudson's Bay Company extend their operations, wild animals are becoming scarce. The buffalo was once found on the upper waters of the Columbia, but it is now extinct in that quarter. The sea otter, so valuable for its fur, was found not long since on the Columbia river, but now it is said that none are to be seen.



hs,

bc-

eir

es.

the

ing

ted

uth

ore

the

dew

ture

mer.

es in

tion

s die

isists

eys a

apted

may

ction,

r. In

ne soil

rants.

regon,

ornia.

sed in

wth of

kinds

ooded.

r, &c.,

on is a

proba-

on. It

et, with

nes are

cumfer-

Black Bear.

Bears of three different varieties are found in Oregon, viz: the grizzly, brown and black. The first is a most formidable animal; its strength and ferocity are such that the hunters use the utmost precaution in attacking it. When adult it is reported to attain sometimes a weight of

33

800 pounds, and its strength is in proportion. The cubs of the grizzly bear can climb trees, but when full-grown cannot do so. The hunter may thus escape, but the infuriated animal will sometimes keep watch below and confine its enemy for many hours. The black and

OREGON TERRITORY.

brown bear are not so ferocious; they are nearly of the same size, but are only about half the weight of the grizzly bear; they are nearly similar in habits; the former lives more upon vegetable food, and is much esteemed by the hunters for its pure, black, well-coated skin.



The elk is sometimes met in Oregon, but is not so plentiful as on the cast side of the Rocky Mountains. Deer of three different species abound, the red, the blacktailed, and the common American kind. The deer west of the Rocky Mountains are more lean, and the flesh is less inviting, than those on the other side. The pronghorned antelope is peculiar to Oregon, and is found on the plains of the Columbia. It frequents open prairies and low hills interspersed with clumps of wood; but it is not met with in any of the thickly wooded districts. The horns from which the animal derives its name are singular. They have an anterior branch and a prolonged posterior point turned down into a hook. These animals are exceedingly swift, and live in small families.

The Big Horn or Rocky Mountain sheep and Rocky Mountain goat, are animals peculiar to the western continent. They are found chiefly among the lofty mountains, from which they derive their name, and se-

34

e

C

ľı

d

re ed

ls

y n

y

2.

lect the most rugged and precipitous spots where grass can be had. The habitat of these animals among the Rocky Mountains is believed to range from latitude 40° northward for nearly 1800 miles, and reaching from California nearly to the Arctic Ocean. The flesh of both these animals is highly prized by the hunters as food. The Big Horn is also found in the Sicrra Nevada of California and in the Cascade range of Oregon. Some of the other animals found in Oregon are the panther, the tiger-cat and the lynx. The panther is but rarely seen west of the Rocky Mountains. It is equally ferocious and similar in its habits with the same species found in other parts of America. There are also wolves of five and foxes of three different kinds, besides the beaver, the raccoon, martin, marmot, &c.



White Traders and Indians bartering with each other.

The Oregon Indians are said to be less warlike and savage than those on the eastern side of the Rocky Mountains. They are disposed generally to cultivate friendly relations with the American settlers, and are not averse to the habits and pursuits of a civilized people. The tribes found along the coast are the Clalams, Chickalees, Kilamukes, Chinnooks, Cowlitzes, Umpquas,

35

and some others. Except a few individuals living in the vicinity of the American settlements and the British posts, who have begun to cultivate the ground to a small extent and to raise cattle, those tribes derive their subsistence chiefly from hunting and fishing; the latter they practise with some dexterity; their boats are formed out of a single tree, and are from 12 to 30 feet in length. Their wealth is estimated by the number of their wives, slaves and eanoes. The skins and furs which they collect are exchanged with the traders for guns, copper kettles, knives, tobacco, and other articles, besides blue and white beads.

These tribes, however rude, studiously seek to embellish their persons, but in a most fantastic and preposterous manner, by keeping the forehead compressed in infancy with boards and bandages, which causes a straight line to run from the crown of the head to the top of the nose. With this form, and with a thick coating of grease, a young female becomes one of the most hideous objects in existence. Yet when adorned with bear's claws, copper bracelets, and white and blue beads, she is regarded as an object of especial attraction.

East of the Cascade range are the Wallawallas, Nezperces, Flatheads, Cayuses, Kootanics, &c. These all resemble each other closely in language, customs and character, and are but remotely connected with the lower tribes. Their chief employment is taking salmon and hunting. The latter is, however, a limited resource, buffalo being no longer found on the plains of the Columbia. They have horses in abundance, and are good i riders, both men and women. The name of Flatheads has been given to all the upper tribes, but the custom from which it is derived is practised far more extensively among those on the coast. Immediately after abirth a bandage is fixed to the head of the infant, where it is kept about a year, and has the effect to flatten the Mhead permanently. This practice is universal among othe lower tribes, but above the falls is restricted to the afemales, and even with the latter is now much less common than formerly.

The great southern plain is inhabited by the Shoshonees or Snakes, Boonacks, &c., who are entirely different from the other tribes west of the Rocky Mountains, and appear to have emigrated from the valley of the Mississippi. The Shoshonees, when destitute of salmon or other fish, subsist on the various roots which they obtain by digging, and are hence called Diggers. The Indians, both of Upper and Lower Oregon, have greatly decreased in numbers since Lewis and Clarke's time, and some tribes have become entirely extinct. In the year 1829, whole villages were depopulated by the fever and ague, which appears to have been much more fatal than among the whites, and was rendered still more so by the unskilful manner in which the Indians treated the disease.



Missionary preaching to the Indians.

Among the Indians of this region missionaries of various Christian sects have long been labouring with assiduity, though it is believed as yet with but doubtful success. The Roman Catholics have made the greatest number of converts, if the reception of baptism be assumed as the test of conversion, whole tribes submitting at once on the first summons to the rite. The Methodists

4

n

h

11

)-

r

1.

n

ť

rs

br

s,

b**l-**

r-

in

a he itist th

all nd he on ce, Cood ids

enter

ere the

ng

m-

37

and Presbyterians employ themselves chiefly in imparting a knowledge of the simplest and most useful arts, and have thus induced some of the natives to engage in agricultural pursuits. The last mentioned missionaries also endeavour to convey religious instruction to them through the medium of their own languages, into which books have been translated and printed in the country.

The civilized inhabitants of Oregon consist of citizens of the United States and the servants of the Hudson's Bay Company. The latter body enjoys by special grant from the British government the use of all the territories claimed by Great Britain west of the Rocky Mountains, as well as the protection of British laws in virtue of an act of Parliament; whilst the citizens of the United States, though now outnumbering the others in the proportion of eight or ten to one, remain independent of all extended authority and jurisdiction whatever. They are not subject to British laws, and are under no control, except the temporary regulations into which they have entered for the sake of local order.

The inhabitants of the territory, a country twice the extent of France, do not probably exceed 50,000 in number, of which 40,000 may be Indians, 8,000 or 10,000 Americans, and 1,000 or 1,200 servants of the Hudson's Bay Company. The American is the only part of the population that is gaining ground, every succeeding year adding to its numbers. Any increase of the Company's people is not likely to take place, as their business is about stationary, and has been so for some years past. The Indians, as in all other parts of America, are annually becoming smaller and smaller in number. The American citizens in Oregon some time since organized a provisional government and legislature, established a court, appointed judges and magistrates, and have passed various salutary enactments. Among the latter is one prohibiting the manufacturing, importing or seiling spirituous liquors of any kind, and providing for the seizure and destruction of distillery apparatus, &c. By another act it is provided that negro slavery shall not

be permitted to exist in Oregon, and that the owners of slaves who may bring them into the country shall be allowed two years to remove them, and in default the slaves to be free. The act also prohibits free negroes or mulattoes from settling or remaining in the country, and requires them to leave it in two years.

The principal American settlement is Oregon City. It is on the Willamette or Multnomah river, at the head of navigation; and at the foot of the falls, one of the finest water-powers in the world. It contains from 200 to 300 inhabitants, several stores, machine shops, saw and grist-mills, schools, &c. It is situated about 20 miles south of Fort Vancouver, 30 miles from the Columbia river by the Willamette, and over 100 from Astoria, near the mouth of the Columbia. From the nearest part of the coast it is distant in a direct line about 65 miles. The American emigrants are nearly all settled in the vicinity, and in the valley of the Willamette.

h

ł

-

e

1,

e

e

ì-

0

8

e

g

1-

i-

'8

e

e

d

a

3-

is

g

e

y

١t

The establishments of the Hudson's Bay Company are called forts, but they are more properly trading. houses, and are all fortified sufficiently to repel a sudden attack. With the exception of Fort Vancouver they are mostly small establishments, containing sometimes only half a dozen individuals. They are the depositaries of the goods used in the Indian trade, and of the furs and peltries obtained in barter from the natives. Vancouver, the largest of these forts, is on the north bank of the Columbia river, 120 miles from its mouth; it is a square picketed enclosure, containing the residences of the factors, clerks, &c., of the establishment, besides various stores and work-shops. Near the fort are the hospital and the dwellings of the people attached to it. In the vicinity are an orchard, garden, and a farm of 600 acres. Two miles lower down the river are the dairy and piggeries, with numerous herds of cattle and hogs. Three miles above the fort are the water-mills for grinding grain and sawing lumber. The people attached to the establishment number about 700; one-half are Indians; the remainder consists of British, Canadians, and half-breeds. From Vancouver a direct trade is carried on with Great Britain and also with the Sandwich Islands, which employs several vessels. A small steamhoat plies on the Columbia river and along the coast between the different trading posts. The exports to Britain are furs and peltries, and to the Sandwich Islands wheat, lumber, salmon, &c.

Nearly all the Hudson's Bay Company's establishments are on the Columbia and Frazer's Rivers and their tributaries; three are on the sca coast, and one is on the Umpqua, a few miles above its mouth. Fort George, near the mouth of the Columbia, stands on the site of Astoria, but it is now a place of ne moment or account.

The coast of Oregon was first explored by the Spaniards, who, however, did not penetrate into the interior. In 1792, captain Gray of Boston discovered and entered the Columbia, and named it after his ship. He was the first who established the fact of the existence of this great river; and this gives to the United States the title to the regions drained by its waters, from right of discovery. In 1803-4-5, Messrs. Lewis and Clarke were sent out by the United States' government for the purpose of exploring this country. They navigated the Missouri river to its source, and, crossing the Rocky Mountains, descended the Columbia to the Pacific Ocean. They spent the winter on its shores. In the following spring, they returned by the same river to the mountains, and thence, down the Missouri, home. This exploration of the chief river, the first ever made, constitutes another ground of claim of the American people to Oregon. They have also strong claims by the Louisiana treaty of 1803 with France, and by the treaty of 1819, by which Spain relinquished all her rights on the Pacific north of lat. 42°, and which is considered to have extended as far north as lat. 60°. In the year 1824, by a convention with Russia, it was agreed that the United States should make no establishments on the coasts

d

d

h

st

0

s

1 -

d

s

rt

e

br

£ -

r.

d

e

is

e

5-

e

r.,

e

y

1.

g

1-

)-

8

0

a

١,

С

...

3

d

Э

north of lat. 54° 40", and that the Russians should make none south of the same line. This constitutes the right by which the American government claims that particular boundary.

To the territory of Oregon, therefore, the United States have acquired a very strong title by the discovery of the principal river, and by interior exploration, as well as by treaties with foreign powers. It is, however, contested by Great Britain, who claims, not that the title is in her, but that the region is unappropriated and open to the first comer. She also contends that Mr. Mackenzie, a British subject in 1793, was the first white man who explored any portion of Oregon by land; that Heceta, a Spanish navigator, and not captain Gray, discovered the Columbia river: that the exploration and surveys of Cook and Vancouver give a better title to those parts of the North West Coast in guestion than the claim founded on Gray's discovery of the Columbia; that Spain, in 1790, relinquished part of her rights on the N. W. coast to her; that Louisiana, as claimed by France, extended no further westward than the Rocky Mountains; and that the arrangement with Russia in 1824 was neutralized by a convention in 1825, in which the same parallel of latitude $(54^{\circ} 40')$ was agreed on as the boundary of the Russian and British possessions in that quarter.

By a convention concluded in 1818, to last twelve years, it was agreed between the United States and Cheat Britain, that neither government should take possession of it, or occupy it, to the exclusion of the other, during the period of the convention, which either party might renounce upon giving twelve months' notice. This convention was renewed indefinitely in 1827, or to cease at the option of the contracting parties.

In April, 1846, a joint resolution passed the Congress of the United States in the words following, viz: Recolved, that the President of the United States be, and be is hereby, authorized at his discretion to give to the British government the notice required by its second

1*

article for the abrogation of the said convention of the 6th of August, 1827.

eċ

of

th

to

01

a

tł

T

Although the United States have this strong claim to the whole region of Oregon, from N. lat. 42° to 54° 40', yet the government has several times proposed, from motives of accommodation, to adopt the forty-ninth parallel of latitude as the dividing line, with the free navigation of the Columbia river to the people of both nations, with the exception that in the last proposition (that was made by President Polk), the use of the Columbia river south of the parallel of 49° to British subjects, is rescinded, and in lieu thereof, it is agreed that Great Britain shall have any port or ports on the coast of Quadra and Vancouv sland, south of lat. 49°, she may choose. By this arrangement, the United States would relinquish a territory of about 160,000 square miles, being nearly equal in extent to the whole of the New England and Middle States united. The British have, however, constantly refused to assent to any arrangement which should deprive them of the coast and territories north of the Columbia river. They propose in return the adoption of the 49th parallel of latitude westward from the Rocky Mountains, to the nearest waters of the Columbia (M'Gillivray's river): thence down stream to the ocean, the navigation to be free to the people of both nations. In addition, they offer to cede a small district, nearly equal in extent to the State of Connecticut, bounded by the Pacific, the straits of San Juan de Fuca, Hood's canal and Bulfinch's or Gray's harbour, having Cape Flattery for its north-westernmost point. This scheme would divide Oregon into two very nearly equal districts; each power would receive about 210,000 square miles of territory.

Several attempts were made, by different individuals from the United States, to settle in this territory. In 1808, the Missouri Fur Company established a tradinghouse on Lewis's river, the first ever formed on any of the waters of the Columbia. In 1810, the Pacific Fur Company, under John J. Astor, of New York, was formıe

m

40

d,

th

ee

th

bn

0-

b-

at

st

he

es

re

he

sh

ir-

nd

in

st-

rs

'n

1e

le

)f

n

's

st

y

ıt

8

n

-

f

r

ed; and in 1811, Astoria was established at the mouth of Columbia river. In consequence of the exposure of this post, by the last war with Great Britain, it was sold to the Hudson Bay Company; but was restored to its original proprietors, by order of the British government, at the close of the war, agreeably to the first articles of the treaty of Ghent.

The first emigration from the settled portions of the United States for the purpose of occupying any part of Oregon territory was made in the year 1832. For some years afterwards the number of emigrants was limited; but a better acquaintance with the route and the proper mode of travelling has greatly increased the desire to settle on the shores of the Pacific. In 1843, not less than 1000 individuals emigrated to Oregon. In the following year the number was still greater; and in 1845, there passed Fort Laramie for the Willamette 850 men, 475 women, and 1000 children, driving with them about 7000 head of cattle, 400 horses and mules, and 460 wagons.

All the travelling which has yet taken place between Oregon, California and the United States, has been by land. None of the rivers which flow from the Rocky Mountains eastward across the prairies present any favourable facilities for navigation; and the same may be said of the Columbia river and its branches, except on the lower part of its course from Wallawalla downwards. Emigrants with families generally leave Western Missouri early in April. They should be provided with strong well-made light wagons, with young serviceable oxen, and ought to unite in companies of from 20 to 50 wagons, well armed, and keeping a strict watch after dark so as not to be surprised by the Indians. On encamping at night it is usual to form either a circle or square with the wagons by bringing them close together, and running the tongue of each wagon between the hind wheel and bed of the one before, alternately chaining them together, and thus forming a secure breastwork. Wood for fires, and drinkable water, arc

Pla

M

de

riv

th

is

m

&


se

not to be procured in some places on the Oregon route. It is therefore necessary to carry a supply of the latter in kegs kept for the purpose on those parts of the road known to be deficient in that indispensable article. This seldom occurs for a distance of more than 20 miles at a time.

Where fire-wood cannot be obtained, buffalo dung affords a substitute, and can generally be met with. Hunting the buffalo or other game should not be depended on to any extent for a supply of food. This would retard the progress of the journey materially, and cannot be relied on with certainty. Emigrants should take a good supply of flour and bacon, with tea, coffee, sugar, salt, and such other necessaries as they have convenient carriage for, besides clothing, boots, shoes, ammunition, &c., sufficient to last them through the journey. Those who have the means will find it advantageous to take such articles for barter with the Indians as they are known to prefer; cotton handkerchiefs, cheap red ribbons, moccasin awls, small beads of different colours, &c., will answer the purpose.

The town of Independence in the State of Missouri, near the mouth of Kansas river, is the usual starting point for a journey to Oregon and California, as well as to Santa Fé in New Mexico. The route to Oregon extends about 40 miles from Independence along the Santa Fé trace, thence in a north-west direction to the Kansas river. On crossing that stream, nearly the same direction is pursued until reaching the banks of the Platte or Nebraska; thence to the Forks, and along the south Fork of that river to the crossing-place, it is nearly west; then north-west to the North Fork, up the latter to Fort Laramie, west by north. This fort is a fur-trading post, at the junction of the North Fork of Platte and Laramic creek, and near the entrance of the Black Hills. It is in the Sioux country, about 700 miles from Independence, and double that distance from Oregon City.

From Fort Laramie the Oregon route is north-west to Rock Independence, on the Sweetwater branch of North Platte; then duc-west to the South Pass of the Rocky Mountains. This point is 1000 miles from Independence, and rather more than half-way to the Columbia river at Wallawalla. From the Kansas river and along the Platte to the crossings of the South Fork, the road is mostly through the Pawnee country; thence to the mountains the Sioux will be met with; buffalo, deer, &c., in many parts plentiful, and the Indians will be seen from time to time in pursuit of game.



Indians Hunting Buffalo.

From the Missouri river to the vicinity of Fort Laramie the soil affords tolerable grazing for cattle and horses; but from the latter point to the South Pass, a distance of nearly 300 miles, the country is a desert, almost without grass, and producing little else than the wild sage and a species of the cactus or prickly pear.

The streams immediately westward of the South Pass are all tributary to the Colorado or Red River of the west, which discharges its waters into the Gulf of California. Farther west is the Bear River, the chief feeder of the Great Salt Lake. The latter lies embosomed among lofty mountains, about 70 or 80 miles westward of the emigrant route. On leaving the South Pass, the tra-

ute. tter oad his at a ung hith. de-This ally, hnts tea. have oes, the vanians iefs. difouri, ting las exinta Isas rece or uth est: ort

ort ost, mie t is en-

t to rth veller pursues a south-west direction to the Green river, the head branch of the Colorado; then up Ham and Black's Forks to Bridger's Fort, a fur-trading post; thence to Bear river. This stream he follows nearly northwards to the Beer or Soda Springs; and thence to the valley of the Portneuf, down which he makes his way to Fort Hall, a trading-post of the Hudson's Bay Company, at the confluence of the Snake or Lewis river and the Portneuf.

The route to Fort Hall presents comparatively few difficulties, and is traversed every summer by hundreds of wagons. The remainder of the journey is attended with many inconveniences, some arising from the nature of the ground, which may however be lessened or removed by the application of labour at certain points ; and others from the want of water and grass for eattle. Travellers with wagons generally follow the Snake or Lewis river from Fort Hall to the crossings about 190 miles lower down, and thence go northward to the upper part of the Boisé or Recd's river, through the valley of which they regain the Snake river; thence pass over the country through the beautiful valley called the Grand Ronde to the confluence of the Wallawalla with the main Columbia, almost 550 miles from Fort Hall. Those on foot or on horseback find more direct lines of communication between those two places.

Below the Wallawalla, the obstacles to the passage of wheel-carriages are at present such as to preclude the use of them almost entirely; and the numerous rapids and whirlpools in the Columbia render the voyage down to the Falls of that river exceedingly dangerous. Near the termination of the Cascades or lower falls is Fort Vancouver, distant about 250 miles from Wallawalla, and 125 from the Pacific. Six miles below Vancouver is the mouth of the Willamette, in the valley of which river the American settlements are mostly situated. Oregon City, the principal settlement, is at the falls of Willamette, and about 18 miles distant from Vancouver, 90 miles from the mouth of the Columbia, cr.

lnd

st:

rly to

his

Bay.

ver

few

eds

ded

nad or nts; ttle.

e or

190 oper

y of

over the with Jall. s of

sage lude rous voygerower from alley ostly is at from nbia,

all?

and 2171 miles from Independence by the travelled route, as may be seen from the following itinerary. The journey will last, according to circumstances, from 130 to 150 days; but small unencumbered parties on horseback may accomplish it probably in about a month less time.

Oregon City is in latitude $45^{\circ} 20'$, nearly or about the same parallel as the falls of St. Anthony, the City of Montreal, and St. Johns in New Brunswick. Its longitude is about $45^{\circ} 45'$ west of Washington, making a difference of 3 hours and 3 minutes in time; so that when it is 12 o'clock mer. in Washington, it will want 3 minutes to 9 A. M. in Oregon City.

Emigrant Route to Oregon, with the distances in miles and the courses pursued.

							11/	MAT & N	1 137 100	
m.	Diate Diana					э.	۷۷ .	VV . & I	I. W. 102	000
10	Platte River,	-	-	-	-	•	-		N. W. 223	828
	Forks of Platte,			-	-	-	-	W N		458
	Crossings of the	Sout	h Fo	rk.	•	•	-	-	W. 75	533
	North Fork.	•	-	-	-	-	•	- N	I.W. 20	553
	Scott's Bluff.	-	-		-		-	W. N.	W. 75	628
	Fort Laramie,	-	-	-	-	-		W.N	W. 82	710
	Rock Independe	nce		-		N	w	WES	5, W. 188	898
	South Pass.		-		-				W. 102	1000
	Green River.	_	-	-	-	-	-		S. W. 70	1070
	Bridger's Fort,	-	-	-	-	-	-	S. &		
	Diuger & Fuit,	•	-	-	-	-	-			
	Bear River, -		-	-	-	-	-		N. W. 68	
	Beer or Soda Sr	orings	,	-	-	-	•		N. W. 92	1289
	Fort Hall, -		-	-	-	-	•		N. W. 61	1350
	Fishing or Salm	on Fa	alis,		-	-	•	S. W. 8		1500
	Crossings of Le	wis R	iver.		-	-	-	- P	N. W. 35	1535
	Do. Bos	iee (do. '	-	-	-	•	- N	.W. 70	1605
	Fort Bosiec,		-	-	-	-		W. N	I. W. 45	1650
	Malheur River.	-	-	-	-				. W. 22	1672
	Burnt do.	-	-	-	-		-		N. 52	1724
	Grande Ronde o	F Gro	at C	ircla		-	_	NN	I. W. 64	
	Dr. Whitman's,		-		•	_	_		N.W. 80	1868
	Fort Nezperce o	. 19/.			-	-	-	337 8		
	Fon Mezperce C	אי א	inaw	ana,	,	•	•		. W. 25	1893
	Dalles of the Co	umb	18,	•	•	-	-	- VV - 2	S. W. 158	2051
	Cascades.	-		-	•	-	•	N. W.		2087
	Fort Vancouver	•	-	-		-	•	W. N	.W. 54	2141
	Oregon City,	-	•	-	-	-	•		S. 30	2171

From Independence to the crossings of Kansas river,

UPPER OR NEW CALIFORNIA.

UPPER or New California comprehends that part of North America which lies west of the Rocky Mountain chain (called here the Anahuac Mountains), and extending from north to south from latitude 42° to latitude 32° north. Within these limits it includes the territory discovered by Sir Francis Drake, almost three centuries ago, and called by him New Albion. On the north it is bounded by Oregon, south by Old California and Sonora, west by the Pacific Ocean, and east partly by the United States, and partly by the territory of New Mexico. In dimensions it is almost equal to Oregon, being in extent from north to south about 700, and from east to west from 600 to 800 miles, and having an area of about 400,000 square miles.

Upper, or in Spanish phrase, Alta California, has long formed the north-western province of Mexico; but at length, after several domestic disturbances, the people have declared themselves independent of that power, and will, most probably, be for ever separated from it. The natives dislike the Mexicans; and that circumstance has given rise to sundry revolutions in their government. They must now take measures to become consolidated into an independent state, or be the subjects of some foreign power. Immigration will assist the former, while the attractions of its magnificent harbour of San Francisco may, in a very few years, effect the latter.

Our knowledge of the geography of this part of the Western Continent is still limited, and a large portion of it is unknown. The late expedition of Captain Fremont, U. S. Top. En., has given a more exact view of the interior than has yet been presented. He has determined the position and figure of its noted Salt Lake,

(48)

indicated the probable boundary and extent of its great interior desert, explored its chief mountains, and exhibited the character and condition of some of its interior tribes with more apparent truthfulness than any other traveller. His tour, which occupied 17 months of time, viz., from the month of May, 1843, until August, 1844, and extended upwards of 6400 miles, more than a third of which was in California, is one of the most remarkable and interesting that has yet been performed in America.

A considerable portion of California is reported to be a desert, and unsuitable for cultivation; but the district which extends along the shores of the Pacific, as far inland as the Sierra Nevada, is known to be well calculated for settlement, and will doubtless, at no distant period, contain a large population. The first ridge of hills met with, on passing inland from the sea, is the Coast Range, a continuation of the central chain of Lower California; further inland, is the Sierra Nevada, or Snowy Range, which forms the eastern boundary of the finer portion of the territory, and separates the maritime district from the interior desert.

The Sierra Nevada and the Coast Range run nearly in the direction of the sea-shore; the first at a distance from the Pacific, varying from 100 to 200 miles, and the other at from 40 to 60 miles. The valley interposed between them is the finest part of California; it is not less than 500 miles in length, and from 60 to 140 wide. The Sierra Nevada, or Snowy Range of California, is reported by Captain Fremont to be of greater height than the Rocky Mountains, and is all the time covered with snow. The pass by which that intrepid officer crossed the Sierra was 9338 feet above the sea, and the mountains on either hand rose several thousand feet higher. The Coast Range is of less elevation than the Sierra Nevada; some of its peaks are, however, covered Mount San Benardin and Mount Shaste with snow. are the highest.

The Sierra Nevada has been hitherto very imperfectly

A.

art of untain extendatitude rritory nturies orth it ia and rtly by of New Oregon, ad from in area

as long but at people er, and t. The istance governie conubjects sist the harbour ect the

of the portion in Freview of has det Lake, 18) represented on maps. For its true position the world is indebted to Captain Fremont, who travelled along its base for 1000 miles, during the winter of 1843-44, first for half that distance on the eastern, and the remainder on the western side. The Indians on the former side of the Sierra are adepts in using snow-shoes, on which they pursue their excursions along the snowy and frozen sides of the mountains. The Sierra Nevada is remarkable for a new species of pine, which has been called the nut-pine; it produces an oily and pleasant-tasted nut, which forms an important part of the winter store of the almost famished inhabitants of these regions. The Big-Horn, or mountain sheep, and the Grizzly Bear, both inhabit the Sierra, and the latter is probably the



Grizzly Bear.

northernmost range of that animal. In its descent to the level country, the grizzly bear is sometimes met with in the vicinity of the towns on the coast, terrifying the inhabitants, and occasionally carrying off a sheep, a calf, or an ox.

The chief mountains of Upper California, on the eastern frontier, are the Sierra Anahuac, the Sierra los Mimbres, and the Sierra Madre. These all form a continuous chain, and are a part of the great Rocky Mountain range. They separate the waters of the Colorado from those of the Rio Grande del Norte. The

50

Bear River and Wahsatch Mountains were recently explored by Captain Fremont; they are both of considerable elevation, and form the castern rim of the Great Interior Basin.

The chief lake of Upper California is the Great Salt Lake, which lies in the northern extremity of the territory, and about 70 miles south of Lewis River. It is of an irregular figure, not less than 90 miles long, and from 30 to 40 wide; the surface is 4000 feet above that of the ocean; it has no visible outlet, and its waters are much salter than those of the sea. This lake was explored by Captain Fremont, in the year 1843, when its figure and position were determined with much more accuracy than before. It is doubtless the Lake Timpanogos of the Spanish maps, and has been also known as Lake Bonneville, and Lake Youta. The country in the vicinity of its castern border is reported as being, in many parts, favourable for settlement, and the lake will doubtless be, at some future period, of vast importance, on account of the boundless quantity of salt that may be made from it. Utah, a much smaller, but fresh-water lake, flows into the Great Salt Lake from the south. Mountain, Pyramid, and Mud Lakes, were recently discovered by Captain Fremont, and lie among the lofty ridges of the Sierra Nevada: they contain a species of large and fine flavoured salmon-trout. From the surface of Pyramid Lake a singular shaped rock, nearly as regular in form as the famed pyramids of Egypt, rises to the height of 600 feet: it is visible many miles distant, and from it the lake received its name. The two Tule, or Bulrush Lakes, lie in the valley between the Sierra Nevada and the Coast Range Mountains, and are formed by the waters which flow in them. The lower and largest lake is probably about 80 miles in length, and from 12 to 15 in width. The upper lake is much smaller. During the spring months, when these lakes are filled to overflowing, their waters find a passage into the River San Joaquin, but at other times the connection ccases.

ld is g its first inder side which rozen narkcalled asted store gions. Bear, v the

ent to t with og the cep, a

n the ra los rm a Rocky Colo-The


Nearly the whole of the central part of this region. extending from 400 to 500 miles from north to south, and about the same from east to west, is unexplored. It has been called by Captain Fremont, the "Great Interior Basin of California." On the west it is enclosed by the Sierra Nevada, and on the east by the Bear River and Wahsatch Mountains. It is generally represented as a sandy desert, but it is known to contain, in some quarters, various rivers and lakes, none of whose waters reach the ocean. The mountains by which the whole is surrounded prevent their egress, and the surplus is no doubt absorbed by evaporation, or lost in the sands of the more arid districts. The population consists of a few wandering savages, who live chiefly on insects and seeds, and on the roots which they dig out of the earth; hence their name of "Diggers." The rabbit is the largest animal known here; it supplies a little flesh, and its skin furnishes the scanty raiment of the almost naked inhabitants. The wild sage is the only wood; it grows of large size, being often a foot in diameter, and from six to eight feet high. It serves for fuel, for shelter to the rabbits, and for some sort of covering for the feet and legs of the miscrable inhabitants in cold weather. I' is also the material of which they construct their diminutive wigwams.*

The tract along the southern edge of this desert region travelled by the late exploring party, was found frequently marked by the skeletons of horses that had perished for want of water; and for several hundred miles the surface of the country scened more like an Arabian desert than a portion of North America.

Wild animals are, in some parts of Upper California,

^{*} By information received from Captain Fremout, since he entered California on his second tour of exploration, 1845-46, it appears that he has crossed the Great Interior Basin, or Desert, and found it to be much less sterile and unforbidding in character than he was at first led to believe. He has also discovered a practicable direct pass through the mountain to California, that will greatly shorten the distance, and lessen the fatigues of the emigrants to that country; but the particulars are not yet known.

very numerous. The buffalo, panther, or American tiger, deer, and several other species of quadrupeds, are common. The beaver abound in many of the streams, particularly on the upper tributaries of the Colorado River; but they are much sought after for their skins, and are less numerous than formerly. The rabbit is reported as the only animal to be found in the Great Basin.



Wild Horse.

Captain Fremont encountered, in his late journey through the valley of the San Joaquin, large droves of

clk and wild horses, also wolves and antelopes. He ascertained, also, that the Big Horn, or Mountain Sheep, and the Grizzly Bear, are met with in the Sierra Nevada, as well as among the Rocky Mountains.

The birds of Čalifornia are generally similar to those of the United States. One of the most remarkable of its land birds, is the great Californian Vulture. It builds its nest in the loftiest pine-trees among the mountains. It is from 4 to 4‡ feet long and its quills a



Californian Vulture.

to $4\frac{1}{2}$ feet long, and its quills are so large as to be used 5*

rt reound had idred ie an

rnia,

ce he -46, it lesert, haracered a , that of the ot yet by the hunters as tubes for tobacco-pipes. The food of this species is carrion, or dead fish, for in no instance will they attack any living animal, unless it be wounded or unable to walk. In searching for prey, they soar to a great height, and on discovering a wounded deer, or other animal, they follow its track until it sinks. Although only one bird may be first in possession, it is soon surrounded by great numbers, who all fall upon the carcass, and devour it to a skeleton within an hour, even though it be a horse or a stag.

The wheat of California is of excellent quality; and, except in years when drought prevails, the product is very abundant. Indian corn yields well, also potatoes, beans, peas, &c. The soil is well adapted for grapes; from 3000 to 4000 gallons of wine are made, and about the same amount of brandy; this, however, is quite insufficient for the supply of the country, and large amounts of foreign wines and liquors are imported.

The wealth of this part of the continent consists of live stock. Besides large herds of cattle; sheep, horses, mules, goats, and swine abound. The mutton is of fine flavour, but the wool is inferior, as no attention is paid to that kind of stock. The chief articles of export are hides and tallow: about 150,000 of the former, and 200,000 arrobas of the latter are exported annually. About 2000 beaver, 3000 clk and deer, and 400 or 500 sea-otter skins, the latter worth 30 dollars a-piece, are also exported; besides which, about 12,000 bushels of wheat are shipped annually to the Russian settlements on the Northwest Coast.

At the missions, coarse blankets and wearing apparel for the Indians are manufactured, besides a small amount of soap and leather. There are in the country only two or three water-mills for grinding wheat, which are owned by Americans.

The inhabitants of California consist of whites, halfbreeds, and Indians, and are of very limited amount for the extent of country they occupy. Estimates of their number are usually made in reference to those occupy-

54

ł

1

1

1

e

a a

ti

p v

e k od of tance inded oar to er, or Al-, it is on the hour,

nd, exs very beans, ; from out the insuffinounts

ists of horses, of fine tention cles of former, nually. or 500 ece, are hels of lements

apparel a small country t, which

es, halfount for of their occupying the settlements along the coast, and the country lying between the Pacific and the Sierra Nevada. The remainder of the territory is so vaguely known that no estimate, even of the probable number, could be relied on. Within the limits above specified, the Aborigines are estimated at 12,000, one half being converted Indians; the remainder reside mostly on the Sacramento River, and on the coast. The whites amount to about 8000, and the half-breeds to 2000, making the whole population about 22,000 souls.

The white population consists of Californians and Americans; the former are similar to the inhabitants of the other parts of Mexico, who are of Spanish origin. They are much addicted to gambling; are proud and indolent, and look upon all manual labour as degrading. Games of cards and dice are equally in favour with men and women. Cock-fighting, bull and bear-baiting, and dancing, are the chief amusements. The women seldom receive any kind of education, and are consequently very ignorant, and are the slaves of their hus-They dress expensively where they have the bands. means; are fond of gaudy colours, and wear a profusion of jewelry. The females of the better class are often very handsome; engaging and amiable in their manners, and have, in some instances, become the wives of Americans and other foreigners.

The people of California have horses in abundance, and are all fearless and expert riders; and in this respect the women are almost equal with the men. The latter use the lasso with great skill; and with it they catch wild cattle and horses very dexterously.

The number of American citizens in Upper California is already considerable, and is daily increasing, particularly in the region lying north of the Bay of San Francisco, formerly occupied to some extent by the Russians. Some are engaged in farming, some in trade, others are building ships, houses, mills, &c. Their superior enterprise and industry have already placed nearly all of them in comfortable circumstances, and should they continue to emigrate to any extent, will, in a short time, materially improve the condition of the country. The Americans seem to be on very good terms with the Californians, and have hitherto given themselves but little concern about the Mexican government; of the unfriendly feeling of which towards them, they have been often reminded by the decrees passed from time to time for their expulsion. These decrees the different governors of the territory have contented themselves with merely proclaiming, as it would be sheer folly to attempt enforcing them, whilst the Californians are obliged to depend almost wholly on the Americans to suppress the incursions of the predatory Indians.

The aborigines of Upper California are for the most part indolent and pusillanimous, and destitute of the boldness and energy displayed by many of their race in other quarters. Excepting those that have been converted in the missions, the women go nearly and the men entirely naked. They are filthy in their habits live in small miscrable wigwams built of rushes, of which they also construct their rafts, and what clothing they use. In their primitive state they have no agriculture, but subsist on wild herbs, seeds, which the shell-fish on the shores, the products of the chase, and whales' flesh and blubber, whenever that animal is east on the coast, an event which occasions great rejoicings.

The Pah Utah Indians, who inhabit the interior along the south edge of the Great Desert, live mostly by plunder and robbery; their arms are long bows and arrows; the latter are pointed with a very hard stone, a species of opal, and are almost as effective as a rifle or musketball. They often make incursions into the coast-settlements and commit grievous depredations; the horses and mules which they capture are driven to their retreats in the mountains, and are immediately slaughtered for food. In traversing their country, Captain Fremont and his followers were obliged to use the utmost vigilance to prevent a surprise, and one of his best men was killed time, 'The the but the have ne to crent clves lly to are ns to

most f the ce in cond the labits es, of thing agrih the h, the e, and s cast cings. along plunrows; pecies usketsettlehorses treats ed for nt and nce to killed by them. These Indians constantly dogged the party, watching for an opportunity to make an attack, and a stray horse or mule was taken off in a moment.

The Utah Indians are found farther east, partly in California, and partly in New Mexico; they have frequent intercourse with the people of the latter country, and are less savage in their habits. They have horses in abundance, are skilful riders, and have often good rifles. These Indians are robbers of a higher order than those of the desert. They conduct their depredations with form, and under the colour of trade, and as a toll for passing through their country. Instead of attacking and killing, they affect to purchase, taking the horses, &c., they like, and giving something nominal in return.

In the southern part of the territory, and on both sides of the Colorado River, there are various tribes, the Mohahves, Apaches, Moquis, or Monquis, Jumas, &c., of which we know little except the names. Captain Fremont met with a few individuals of the Mohahve or Amachuba tribe; they were armed with bows of unusual length, and had large gourds, strengthened with meshes of cord, in which they carried water. He learned that the tribe raise melons of various kinds, and that individuals sometimes cross the intervening desert to trade with the Sierra Indians, bringing blankets and other articles that are made by the Moquis and some of the neighbouring tribes.

The towns of Upper California are as yet mere villages. Monterey, the capital, has about 1000 inhabitants, but has more trade than would be inferred from its population. In the year 1845, 58 vessels of the burthen of 14,670 tons, and 885 men, entered the port. Of these 27 were Americans, 18 Mexicans, and 6 English; the remainder comprised Germans, French, and Hawaiians, or Sandwich Islanders. The duties collected at Monterey, for the last 7 years, averaged about \$36,000 per annum.

San Diego and Pueblo de los Angelos, the two largest towns, have each a population of from 1200 to 1500 inhabitants. The first is noted for the mildness of its climate, and the other for its vineyards; the grapes grown here are of the finest quality, and the chief part of the wine and brandy manufactured in California is made here. Santa Barbara and San Francisco are the next important. The latter is on the bay of the same name, having the finest harbour, probably, on the western coast of America; it affords perfect security to ships of any burthen, with plentiful supplies of fresh beef, vcgetables, wood, water, &c. It is much visited by American whalers, and other vcssels. The river which flows into this bay waters the finest portion of Upper California, and it is to this quarter that the attention of American emigrants is chiefly directed.

Further north is Bodego Bay, where the Russians, in 1812, founded an establishment of the same name. Still further to the northward was another, called Ross, or Slavinka Ross; at both these places there were small forts, with magazines, stores, &c. There were, also, farms in the vicinity, on which fine wheat was raised, as well as peas, butter, cheese, and other products that the Russians sent to supply their forts on the north-west coast. In the year 1841, the Russians sold all their property in Upper California to an American company, and left the country.

Nueva or New Helvetia is the nucleus of a recent American settlement formed in 1838-39 by Captain Sutter, a citizen of Missouri, who obtained a grant of land from the Mexican government. It is about 50 miles above San Francisco Bay, near the junction of the Sacramento with the Rio de los Americanos, and consists chiefly of a fort built of adobes or sun-dried bricks, mounting 12 pieces of cannon; in the interior are the dwellings and work-shops. About 30 white men and 40 Indians are employed by Captain Sutter, and are mostly engaged in agriculture. Large quantities of excellent wheat are raised, much of which is shipped to the North-West settlements, in vessels belonging to the proprietor. New Helvetia is at a considerable distance from any other of its rapes part hia is e the same stern ps of beef. d by vhich Jpper bn of ns, in lame. Ross. small also. ised. that -west their bany,

Ameter, a n the San nento y of a g 12 s and s are ed in t are West New other settlement, and much energy and industry have been manifested in its establishment. Several American families reside in the vicinity.

The coasts of Upper California were explored as early as 1542, by Cabrillo, a Spanish navigator, who reached the latitude of 38°; but his pilot, Ferrolo, who succeeded to the command of the expedition, on the death of the former, sailed several degrees farther north. In 1578, Sir Francis Drake entered the bay often called by his name, but now generally known as the Bay of San Francisco; he took possession of the country in the name of his sovereign, Queen Elizabeth, called it New Albion, and crected a pillar in commemoration of the event. This name, although often found on English maps and charts, is now generally exploded. On leaving San Francisco Bay, the English navigator sailed further northward, but the precise latitude reached by him is a matter of dispute. For almost 200 years after the time of Drake, California appears to have been seldom visited by navigators, and but little is recorded of it.

The first settlement of the Upper Province took place in 1769, by the establishment of the missions of San Diego and Monterey. From that time until 1776, nineteen missions had been established. One more was founded in 1817, and another in 1823, making 21 in all. These establishments were partly military and partly religious, intended for the conversion of the natives under the direction of the missionaries, as well as for the occupation of the country.

The missions consisted each of a cluster of small houses, usually built in a square, one of which was a church, with a territory of about 15 square miles. They were free from government taxes, and each subordinate to a Franciscan friar, termed a prefect. The Indians brought up at the missions were generally obtained young from their parents by persuasion or by purchase, or in some cases by force, and were never suffered to 1.5turn to their savage friends if it could be prevented. They were all at first treated as children, the nature and hours of their labours, their studies, their meals and their recreations being prescribed by their superintendents; and they were punished when negligent or refractory, though not with severity. After remaining ten years in this state of pupilage they might obtain their liberty and have ground allotted to them, but comparatively few availed themselves of the permission, and those who did so for the most part sunk into sloth and misery, or returned to the wilds and resumed the savage life. In the latter cases the Spaniards employed every means in their power to retake the fugitives, who were indeed often sent back by the barbarians as unworthy of enjoying the privileges of freemen.

In the missions the males were employed in tilling the ground or in the warehouses and workshops; the females were engaged in spinning, grinding corn, and other domestic labours. All were fed and clothed by the friars, to whom they were in fact slaves. In 1831, their number was about 18,000. Since Mexico became independent of Spain, the missions have gradually declined, and may now be considered extinct. The new government neglected paying the remittances accorded by the Spaniards, and the constitution of 1824 declared all the adult civilized Indians freed from submission to the former pastors, and to be citizens of the Republic. The authority of the friars thus dwindled away, most of them left the country, the farms were abandoned, and the Indians for the most part relapsed into barbarism or sunk into idle and vicious habits.

In November, 1836, the people of Monterey and its vicinity rose, attacked and subdued the garrison, expelled the Mexican functionaries and troops, declared California independent, and established a congress of deputies for its future government. But after a time the inhabitants were induced to return under Mexican authority. In the month of October, 1842, Monterey was captured by an American squadron under the command of Commodore Jones, in the belief that war had been declared by Mexico against the United States. But the Commodore, finding that his information had been erroneous, restored the town after holding it for two or three days. Since the date of the last mentioned event, another revolution has occurred.

In January, 1845, independence was again declared in Upper California; and according to report, Captain A. J. Sutter, a citizen lately of St. Louis, Missouri, was placed at the head of the civil and military departments of the northern frontier. This country will no doubt remain hereafter separate from Mexico, the inhabitants being all heartily tired of the government, and the imbecility of its officers. Mexico has at present too much to do at home to think of attempting the re-establishment of her authority over so distant a province, one too that has become strong enough to resist successfully any forces which she can bring against it.

The emigrant route from Missouri to California is identical with that to Oregon as far as Fort Hall, 1350 miles from Independence. On leaving the former, the Californian track extends generally in a south-west direction for about 750 miles to the American settlements on the Rio Sacramento. The scarcity of good water and grass, with the hardships experienced in crossing the Sierra Nevada, a range of mountains said to be 2000 feet higher than the Rocky Mountains, renders this part of the journey much more perilous and fatiguing than the other. At the distance of 100 miles after leaving the Fort, the travellers enter the "Great interior basin of California," as it is called by Captain Fremont, a region which has as yet been only imperfectly explored, but which recent observations would indicate as being less sterile than formerly thought; many of the lakes and ponds are saturated with salts of different kinds, and when dried up, which happens frequently to those of smaller size during the heats of summer, the salt may be seen at the bottom as white as snow.

About 250 miles of the journey is along the banks

and and ten. · reten heir araand and vage very vere rthy ling the and l by 83Ĭ. ame denew ded ared n to The hem

l its exared s of time ican was and been

In-


unk


of Mary's River, a stream reported to flow in a southwestern direction, and to terminate in a sink-hole or lake 40 or 50 miles from the eastern base of the Sierra Nevada, and about 170 or 180 miles from the Sacramento settlements. The inhabitants of this part of the interior, like those scen by Captain Fremont farther to the south, are naked savages, hostile to, and attacking all strangers whenever opportunity occurs. They are armed with bows and arrows, which they use effectively.

Between the months of May and October the Sierra Nevada may be crossed with comparative ease; but after the last named period of the year, the passes are obstructed by deep snow. But little that will serve for food can be obtained, and a journey through them is rendered very hazardous. In crossing these mountains in February, 1844, Captain Fremont and his party wero reduced to such straits that they killed several of their horses and mules as well as a dog for food. When once however on the western side of the Sierra, the fineness of the climate, the fertility of the soil, and the kind hospitality of the settlers, will soon make the traveller forget the dangers of the journey.

THE END.

uth-e or erra cra-the er to ting are ffecerra but are for n is ains vero heir once ness ospi-rget

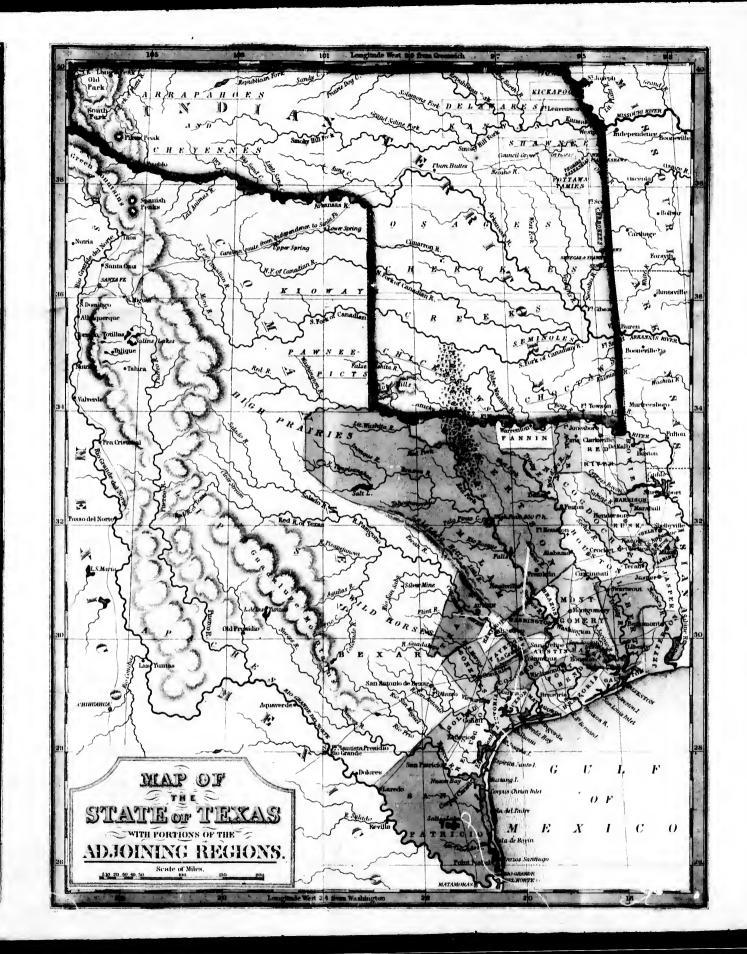












EA.

IA

300

5

