


IMAGE EVALUATION TEST TARGET (MT-3)



Photographic Sciences Corporation

23 WEST MAIN STREET WEBSTER, N.Y. 14580 (716) 872-4503

STATE OF THE STATE

CIHM/ICMH Microfiche Series. CIHM/ICMH Collection de microfiches.



Canadian Institute for Historical Microreproductions / Institut canadian de microreproductions historiques



(C) 1981

# Technical and Bibliographic Notes/Notes techniques et bibliographiques

Th to

The poor

Or be the side of fire side or

Th sh Ti

Middle en be rig

The Institute has attempted to obtain the best original copy available for filming. Features of this copy which may be bibliographically unique, which may alter any of the images in the reproduction, or which may significantly change the usual method of filming, are checked below.					L'Institut a microfilmé le meilleur exemplaire, qu'il lui a été possible de se procurer. Les détails de cet exemplaire qui sont peut-être uniques du point de vue bibliographique, qui peuvent modifier une image reproduite, ou qui peuvent exiger une modification dans la méthode normale de filmage sont indiqués ci-dessous.							
	ed covers/ ture de couleur				Coloured Pages de							
	damaged/ ture endommag	<b>ée</b>			Pages da Pages en	maged/ dommagé	<b>.</b>					
	Covers restored and/or laminated/ Couverture restaurée et/ou pelliculée					Pages restored and/or laminated/ Pages restaurées et/ou pelliculées						
	Cover title missing/ Le titre de couverture manque					Pages discoloured, stained or foxed/ Pages décolorées, tachetées ou piquées						
	ed maps/ géographiques (		Pages detached/ Pages détachées									
	Coloured ink (i.e. other than blue or black)/ Encre de couleur (i.e. autre que bleue ou noire)				Showthrough/ Transparence							
	Coloured plates and/or illustrations/ Planches et/ou illustrations en couleur					Quality of print varies/ Qualité inégale de l'impression						
	Bound with other material/ Relié avec d'autres documents				Includes supplementary material/ Comprend du matériel supplémentaire							
along is La reliudistorti  Blank I appear have bill se pelors d'umais, I	Tight hinding may cause shadows or distortion along interior margin/ La reliure serrée peut causer de l'ombre ou de la distortion le long de la marge intérieure  Blank leaves added during restoration may appear within the text. Whenever possible, these have been omitted from filming/ Il se peut que certaines pages blanches ajoutées lors d'une restauration apparaissent dans le texte, mais, lorsque cela était possible, ces pages n'ont pas été filmées.					Only edition available/ Seule édition disponible  Pages wholly or partially obscured by errata slips, tissues, etc., have been refilmed to ensure the best possible image/ Les pages totalement ou partiellement obscurcles par un feuillet d'errata, une pelure, etc., ont été filmées à nouveau de façon à obtenir la meilleure image possible.						
0	onal comments:, entaires supplér											
This item is	filmed et the re	duction ratio chec	ked below									
Ce documen	t est filmé au te	ux de réduction i		ssous.		264		30X				
10X	14X	18X		22X		26X	T	1				
	2X	16X	20X		24X		28X	10	32X			

The copy filmed here has been reproduced thanks to the generosity of:

Library of the Public Archives of Canada

tails

du odifier

une

mage

to

pelure, n à The images appearing here are the best quality possible considering the condition and legibility of the original copy and in keeping with the filming contract specifications.

Original copies in printed paper covers are filmed beginning with the front cover and ending on the last page with a printed or illustrated impression, or the back cover when appropriate. All other original copies are filmed beginning on the first page with a printed or illustrated impression, and ending on the last page with a printed or illustrated impression.

The last recorded frame on each microfiche shall contain the symbol → (meaning "CONTINUED"), or the symbol ▼ (meaning "END"), whichever applies.

Maps, plates, charts, etc., may be filmed at different reduction ratios. Those too large to be entirely included in one exposure are filmed beginning in the upper left hand corner, left to right and top to bottom, as many frames as required. The following diagrams illustrate the method:

L'exemplaire filmé fut reproduit grâce à la pénérosité de:

La bibliothèque des Archives publiques du Canada

Les images suivantes ',nt été reproduites avec le plus grand soin, com,pte tenu de la condition et de la netteté de l'exemplaire filmé, et en conformité avec les conditions du contrat de filmage.

Les exemplaires originaux dont la couverture en papier est imprimée sont filmés en commençant par le premier plat et en terminant soit par la dernière page qui comporte une empreinte d'impression ou d'illustration, soit par le second plat, selon le cas. Tous les autres exemplaires originaux sont filmés en commençant par la première page qui comporte une empreinte d'impression ou d'illustration et en terminant par la dernière page qui comporte une telle empreinte.

Un des symboles suivants apparaîtra sur la dernière image de chaque microfiche, selon le cas: le symbole → signifie "A SUIVRE", le symbole ▼ signifie "FIN".

Les cartes, planches, tableaux, etc., peuvent être filmés à des taux de réduction différents. Lorsque le document est trop grand pour être reproduit en un seul cliché, il est filmé à partir de l'angle supérieur gauche, de gauche à droite, et de haut en bas, en prenant le nombre d'images nécessaire. Les diagrammes suivants illustrent la méthode.

1	2	3		1
				2
				3
	1	2	3	
		5	6	



### **MEMORANDUM**

# Upon Mr. Blaine's Note to Sir Julian Pauncefote, of December 17th, 1890.

Mr. Blaine joins issue upon the statement made on behalf of Great Britain that the phrase "Pacific Ocean as used in the Treaties" of 1824 and 1825, was intended to include, and does include, the body of water now known as Behring Sea; and he remarks that, that upon this issue the whole question between the two countries depends.

He claims that Behring Sea was understood by the three signatory Powers concerned to be "a separate body of water, and was not included in the phrase 'Pacific Ocean.'" He combats Lord Salisbury's contention that the words "north-west coast" in the correspondence and Conventions include, or included, the whole of that coast

as far as Behring Strait.

Mr. Blaine insists that by long prescription the words
"north-west coast" mean the coast of the Pacific Ocean
between 60 degrees north latitude and 54 degrees 40

O. C. 30th August, The u

The undersigned has already supported, by reference to documents and despatches contemporaneous with the Treaties, Lord Salisbury's construction of these words. Touching the words "north west coast," it may be repeated shortly, that Emperor Paul, in the Ukase of 1799, when delimiting the "north-eastern (sic) coast of America," referred to it as lying at 55th degree to Behring Strait. Emperor Alexander, in 1821, used these words as covering the coast "lying from Behring Straits, &c."

Mr. Adams to Mr. Rush, 22nd July, 1823.

Mr. Adams, in 1823, dealt with the Russian claim as one of exclusive territorial right on the north-west coast of America, extending, he said, from the "northern extremity of the Continent." Articles in the North American Review (Vol. 15, Art. xviii), and Quarterly Review (1821-22, Vol. 26, p. 344), published at the time of the negotiations of 1824-25, so treat the words "north-west coast."

Mr. Adams in his despatch of 22nd July, 1823, referred to Emperor Paul's Ukase as pretending to grant to the American Company the "exclusive possession of the "north-west coast of America, which belonged to Russia "from the 55th degree of north latitude to Behring Strait."

(The italies are those of the undersigned).

After referring to a map (used by Mr. Bancroft, an historian), Mr. Blaine, it is submitted, considerably weakens his argument upon the construction of the words in question, by remarking "the phrase 'north-west coast "of America' has not infrequently been used in another "sense as including the American coast of the Russian "possessions as far northward as the Strait of Behring."

A reference to the original french version of the Auglo-Russian Convention shows most clearly the phrase was

so used there.

Mr. Blaine suggests that the omission of the words "Behring Sea" in the correspondence and Treaties of

American State Papers Foreign Relations, vol. 5, p. 456. 1824-25 was due to the absence of any intention to refer to that sea

In the list of maps appended by Mr. Blaine in support of this, another, and in the opinion of the undersigned better reason for the omission suggests itself, since neither a Russian, English nor American map is found in the list with the name of Behring Sea upon it.

Touching such maps as he has produced, the undersigned has, moreover, to observe that it is not possible in Canada, so far as he is aware, to minutely examine them, but doubtless they will be seen in the British Museum, and there inspected, if it is deemed necessary to enter

further into this line of argument.

It may be observed, however, in passing, that it is probable that the style of printing the words "Kamchatka," or "Behring Sea," "Pacific Ocean," "South Pacific," will show one to have been considered by the geographers as part of the other. In the same manner in various types "England," "Buckinghamshire," "Southampton," are nsed to show subsidiary relationship. Maps show the Atlantic Ocean includes the Bay of Biscay, and the Mediterranean Sea includes the Tyrrhenian and Ionian Seas. It will be seen too that Kamehatka as a sea was marked on a map long before it was known that the American continent was opposite the Peninsula of Kamchatka.

It must not be forgotten that dates appearing on maps often mislead.

The different names in the list of maps are brought forward by Mr. Blaine as though they had been applied to the water now generally known as Behring Sea. "Anadir" or "Anadye," appearing as one of them is however the name of a small river flowing into Behring Sea from Siberia, and the small bay at its mouth is so named, meaning gulf or bay. No evidence is given that the great expanse of water in question was ever so called. "Bassin" de Behring, another name in Mr. Blaine's

list, means Behring Harbour or Haven, not Behring Sea. This probably applied to Anadir Bay or some other haven in that region; similarly "Bacino," which appears in the title of one or more of the early maps listed by Mr. Blaine, is the Italian for "dock or dry dock." It may have been equivalent to the French "Bassin," or one cartographer have thus translated the language of another.

Original plates of maps have been altered from time to time, without any alteration of the date of the first engraving and publication, as, for instance, a chart published by the United States Government exists which professes to have been published before the Portland Channel was surveyed, yet this chart includes all details, soundings, &c., of the Portland Channel.

After commenting on the maps, Mr. Blaine asks: "Is "it possible that with this cloud of witnesses before the "eyes of Mr. Adams and Mr. George Canning, attesting "the existence of the Sea ot Kamchutka, they would " simply include it in the phrase ' Pacific Ocean.' (The

italics are those of the undersigned).

Mr. Blaine adds that he cannot believe that Mr. Canning and Mr. A lams would have omitted a distinct reference to the Sea of Kamchatka, or "a description of "its metes and bounds" He incidentally dwells on the number of lines used to describe the respective titles of Count Nesselrode, of Mr. Canning and Mr. Poletica, and the absence of a word to secure the full freedom of

" Mettre dans le bassin."
" To put (a ship) into a dock."
" Condurre in Bacino."
" To put (a ship) into a Dock."

Марз.



Behring Sea, but he has overlooked the fact that it took less than ten lines to secure the freedom of the Pacific Ocean.

There is admittedly in the Conventions an absence of any attempt to define by metes and bounds the Pacific Ocean.

Appended are ex tracts from authori-ties on this point.

Appendix— Behring Strait. Kamehalaka. Pacific Ocean.

phical Dictionary, vol. 3.

The fair conclusion of Mr. Blaine's argument therefore under this head would be that nothing was effected by the Convention, so far as the Pacific Ocean was concerned, since of the Treaty, using his own language, it can be suid there is "no description of its metes and bounds," and the "deed" does not "recite every fact and feature "necessary for the identification" of the waters involved. The controversy has been carried into dangerous ground for the United States, since every Geography, Encyclopiedia, now or at any time published, shows that the words "Pacific Ocean" mean distinctly the waters bounded on the north by "Behring Strait" and the Arctic Ocean. For instance one of the many definitions of the North Pacific is as follows:—"the North Pacific " Ocean stretches northward through 132 degrees of lat. " to Behring Straits which separate it from the Arctic "Ocean."

Mr. Adams and Mr. Canning were careful therefore in their draft to use words covering the very waters to which the objectionable Ukase applied. It would appear that advantage is now sought to be taken of the departure from the exact delimitation adopted in the Ukase. An examination of the correspondence shows that the general but sufficient description of the water was used in the Convention to lessen the humiliation of Russia's surrender. The phrase "Pacific Ocean" as used in the Treaties was, according to the best authorities, therefore clearly intended to include, and does to this day include the body of water which is now known as " Behring Sea."

In his Memorandum of 30th August, 1890, it may be added, the undersigned had the honour to call attention to the fact that as late as the year 1882 the Russian Government, in a Proclamation covering a portion of Behring Sea, used as descriptive terms the words "Russian waters "in the Pacific," and "our Pacific waters."

Reference was made also to the use of the words "Pacific coast" by the Legislature of the Territory of Washington in 1866, as extending to Behring Strait.

The "Hydrographic Atlas of the Russian Possessions "on the Pacific," by Captain Tahenkow, St. Petersburgh,

published in 1852, includes the waters of Behring Sea.

Professor H. W. Elliott, of the Smithsonian Institute,
who was engaged in the study of the Seal Islands of Alaska for the United States' Government as late as the year 1880, in his official report on the Seal Islands of Alaska remarked, concerning the seals :- "Their range " in the North Pacific is virtually confined to four islands in "Behring Sea, viz., St. Paul and St. George, of the true "Benning sea, viz., st. Fair and St. George, of the Com-"Pribylov Group, and Bering and Copper, of the Com-"mander Islands." (The italies are those of the under-signed). Again, he says: "In the North Atlantic no "suitable territory for their reception exists, or ever did the control of the North Position beyond " exist; and really nothing in the North Pacific beyond "what we have designated in Behring Sea." He also describes the rookeries in Behring Sea as "North Pacific "Rookeries." And also: "Geographically, as well as in " regard to Natural History, Bering Island is one of the "most curious islands in the northern part of the Pucific " Ocean." (The italics are those of the undersigned).

Report on the Seal Islands of Alaska, Washington, 1884.



The only waters connected with the dispute and to which no reference was made in the Conventions were the Straits of Behring.

If Behring Sea was to be left under the ban of the Ukase of 1821, and such was the intention of the negotiators, what is the signification of the following extracts from the despatches:

"With respect to Behring Straits, I am happy to have it "in my power to assure you, on the joint authority of the "Russian Plenipotentiaries, that the Emperor of Russia "has no intention whatever of maintaining any exclusive 

"the north of them. \* \* \* \* \* "

"\* \* The Power which would think of making "the Pacific a mare clausum may not unnaturally be sup-"posed capable of a disposition to apply the same char-"acter to a Struit comprehended between the two shores of which it becomes the undisputable owner. But the "shutting up of Behring Straits, or the power to shut "them hereafter, would be a thing not to be tolerated by "England. Nor could we submit to be excluded from a "Sea in which the skill and science of our seamen have "been, and are still employed in enterprises interesting, "not to this country alone, but to the whole civilized " world."

Mr. Blaine has testified to the astuteness of the two Cannings

With these despatches before him, can Mr. Blaine fairly insist that while Great Britain's representatives would not tolerate the closing of Behring Straits, or of the seas beyond them, they were led to assent by implication or otherwise to the exclusion of British ships from the waters of the only sea by which the Straits and the seas beyond them could be approached?

Mr. Blaine has contended that Russia did not withdraw the operation of the Ukase of 1821 from the waters of the Behring Sea, and that "proof is conclusive that it was "left in full force over" these waters.

It will be seen that by the Ukase "the pursuits of com-"merce, whaling, and fishery," in waters now known as Behring Sea, were granted exclusively to Russian sub-

Mr. John Quiney Adams in his despatch to Mr. Henry Middleton, 22nd July, 1823, said. "From the tenor of the "Ukase, the pretentions of the Imperial Government ex-"tend to an exclusive jurisdiction from the 45th degree "of north latitude, on the Asiatic coast, to the latitude "of 51 north on the western coast of the American con-"tinent; and they assume the right of interdicting the "navigation and the fishery of all other nations to the "extent of one hundred miles from the whole of that

"The United States can admit no part of these claims And the Convention followed.

Writing in 1882 (May 8th-20th), M. de Giers said :-"Referring to the exchange of communications which "has taken place between us on the subject of a notice "published by our Consul a Yokohama relating to fish-"ing, hunting, and to trade in the Russian waters of the "Pacific, and in reply to the note which you addressed "to me, duted March 15-27, I am now in a position to "give you the following information:—
"A notice of the tenor of that annexed to your note of

"the 15th March was, in fact, published by our Consul at

Mr. S. Canning to Rt. Hon. G. Can-ning, 17th Feb., 1825. (March 1st.)

Rt. Hon. (1, Canning to Sir Chas. Bagot, 24th July, 1824.



"Yokohama, and our Consul-General at San Francisco is

"also authorized to publish it.

"This measure refers only to prohibited industries and " to the trade in contraband; the restrictions which it estab-"lished extend strictly to the territorial waters of Russia "only. It was required by the numerous abuses proved " in late years, and which fell with all their weight on the " population of our sen shore and of our islands, whose means of support is by fishing and hunting. These abuses inflicted also a marked injury on the interests of "the company to which the Imperial Government had con-"coded the monoply of fishing and hunting (exportation), in "islands called the 'Commodore' and the 'Seals.'

" Beyond this new regulation, of which the essential " point is the obligation imposed upon captains of vessels, " who desire to fish and to hunt in the Russian waters of "the Pacific to provide themselves at Vladivostok with "the permission or license of the Governor General of "Oriental Siberia, the right of fishing, bunting, and of " trade by foreigners in our territorial waters, is regulated "by Article 560, and those following, of Vol. 12, part 2, "of the Code of Laws. Informing you of the preceeding. "I have the honour, &c.

It is clear that Mr. Adams, in 1823 and the Russian Government in 1882, were not of the opinion that the

Ukase was in full force in Behring Sea

The regulations referred to by Ms. de Giers prove that the extraordinary claim now set up by the United States was long ago abandoned by Russin, so far as Behring Sea is eoncerned. The restrictions upon commerce and fishing are in Behring Sea confined by Russia to islands owned by her, and to the ordinary territorial waters surrounding

Mr. Blaine proceeds to refer to the valuable monopoly which had been conferred by the Russian Government upon the Russian American Company, and he argues that this wealth would not be, and was not "thrown away in a "phrase which merged the Behring Sea in the Pacific "Ocean."

The increase of the wealth of this company hardly proves that the monopoly extended to the waters covered by the Ukase. The ultimate failure and insolvency of the company before 1867, is at any rate, a complete answer to such

a supposition.

Mr. Blaine avers that the Russian American Company could not be called, as it was by the Imperial Council "a monopoly," if Lord Salisbury's construction of the Trenty is correct. He dwells upon the language of the Imperial Conneil, where it says:

"To open our ports to all hunters promisenously would be a death blow to the fur trade." And he adds that

this reference is to Behring Sea ports.

An inspection of the Conventions of 1824-25 certainly disposes of this, since it appears that Russian ports, neither on the main Pacific Ocean nor in its branch, the Behring

Sea, were to be "open to all hunters promisenously."

An extract from Mr. Bancroft's history following immediately after shows, it is true, that the "unonopoly" of the company still existed, but it further states that "the boundary was of course changed in accordance with the English and American treaties."

The conclusion of Mr. Blaine from the statement that the Russian American Company were left almost alone in their operations in Behring Sea, after the treaties of 1824-



25, is not, it is claimed, at all reasonable, even if founded on

Possessed, as this company was, of exclusive territorial privileges in a sea surrounded by Russian possessions, and full of unknown dangers, it is not a matter of wonder that English and American fur-lumters were satisfied at the time with the immense and valuable fur products of the better known and more accessible islands in the southern waters of the Pacific.

Elliott, Report on the Seal Islands of Alaska, Washing-ton, 1884, p. 118,

The "monopoly" dwelt upon by Mr. Blaine was, it may be said, similar to that enjoyed since the acquisition of the Seal Islands by the United States. While the South Shetlands and the Mas-a-fueras afforded facilities for taking seals on the rookeries in enormous numbers, it is not surprising that vessels fitted out in New England and Great Britain for the pursuit of seals neglected to engage in the hunting of these animals in the open waters of the Behring Sea.

The Ukase 1821, so far as the control of 100 Italian miles from the shores in Behring Sea is concerned, existed unimpaired by the Conventions of 1824-25, according to Mr. Blaine, though he deals only with this control so far

as it affects seals and the fur trade.

It would seem that after a protest from Great Britain and the United States against the entire claim set up in the Ukase that any special control of the fur-trade could have been retained only by special reservation in conven-tions which followed. Certainly, without it the pursuits of whaling and fishing, the fur-trade and commerce mentioned in the Ukase, were in the same category. Ukase certainly stood or fell in its entirety as regards all of these interests in Behring Sea. Bancroft informs us that as regards whaling and the Ukase, an unmistakeable decision was given on the part of Russia in 1842. Etholen, a Russian Governor, had complained of the presence of American whalers in Behring Sea and had asked his Government to hold the sea as a mare The Russian Government promptly replied clausum. that the Treaty (between Russia and the United States) gave to American citizens the right to engage in fishing over the whole extent of the Facilic Ocean. (Bancroft,


Alaska, p. 583). The whalers were not molested.

Whales were found at sea. The "monopoly" on the islands in territorial waters gave therefore little advantage to the Russian American Company in this regard, and Mr. Blaine has previously admitted that after 1824-25 English and American whalers followed their pursuit without let or hindrance all over the waters of Behring

Sea and into the Artic Ocean.

In the three years following 1848, when whaling in Behring Sea was actively begun, no less than 250 ships obtained eargoes (Encyclopedia Britannica, "Whales"). These vessels sailed mostly from San Francisco. So completely in fact was the Ukase of 1821 annulled that not one vessel was molested, nor was it suggested as a possibility, by warnings or otherwise, that Russia would interfere with these ships.

Reasons have already been given to explain that whaling vessels confined their operations to whales; sealing vessels not able to enjoy the privilege of taking seals on the Islands of Behring Sea naturally sought them upon Islands where they were found in millions free to all. Mr. Blaine still persists, without giving any substantial ground for his opinion, that while the Ukase was nugatory



as affected rights of navigation and of whale hunting, it was in full force and effect so far as it related to seals, and that "the 100 mile limit was observed for that purpose "by all Maritime nations that sent vessels to Behring "waters".

Unable to deny that "the pursuits of commerce, whaling and the fishery," mentioned in the Ukase, were foilowed in Behring Sea after 1824-25, Mr. Blaine has, as has been stated, repeatedly endeavoured to show recognition by Great Britain of "Russia's power over the seal fisheries." In addition to the arguments already reviewed, he dwells on the absence of any protest against the so-called "Russian monopoly" after the Treaties of 1824-25. Why should a protest have been preferred? The "Monopoly" admittedly existed on the islands and in the ordinary territorial waters. The same monopoly exists under the United States' Administration to-day and Great Britain has not, nor does she now, protest. The protests on this score come from United States' citizens.


It is said that because the Treaties recognized that both the United States and Great Britain had establishments on the "north-west coast" therefore these words meant only the territory south of the Aleutian range, or of 60 degrees north latitude. This conclusion hardly follows. Every establishment on any part of the continent, from the Straits to the territory below the Aleutian range, would be surely on the "north-west coast," if the construction claimed by Great Britain of these words be correct. It does not assist Mr. Blaine to point out the exact position of the establishments, nor to assert that neither country ever claimed territory north of the 60th parallel of latitude. It is submitted, however, that Russia distinctly claimed territory above that parallel of latitude. Mr. Adams was of this opinion.

The reference to the Treaty of 20th October, 1818,

The reference to the Treaty of 20th October, 1818, between the United States and Great Britain, and to the "north-west coast" of America westward of Stony Mountains therein mentioned, which Mr. Blaine considers conclusive, is of a similar character to that just given. A reference to any part of that coast as the "north-west coast" does not, it is submitted, assist in the attempt to limit the use of these words to that part.

Referring to the Memorandum submitted to Count Nesselrode by Mr. Middleton, Mr. Blaine says: "Mr. "Middleton declares that Russia has not the right of dominion' upon the continent of America between the "fiftieth and seventieth degree of north latitude'. Still "less," adds Mr. Blaine, "has she the dominion of the adjacent maritime territory or the sea which washes "these coasts," and citing Mr. Middleton's declarations that Russia has not the "right of exclusion or of admission on these coasts nor in these seas between the "fiftieth and seventieth degrees of north latitude on the body of the continent." (The italies are those of Mr. Blaine.)

This is easy proof, it is said, that the coast, in the Treaty, was the "north-west coast" on the Pacific south of 60 degrees north latitude. Mr. Middleton's Memorandum stated "the right of navigating all the free seas "belongs by natural law to every independent nation, "and even constitutes an essential part of this independence," and Mr. Blaine adds that this was a protest against a Ukase which proposed to extend Russian



sovereignty over the Pacific Ocean as far south as 51 degrees of latitude, and that the double reference to "free seas" would have no meaning if Mr. Middleton did not recognize that freedom on certain seas had been restricted. All seas, adds Mr. Blaine, in that region could not have been regarded as free seas. Even a partial reference, such as the above, to the contention of the United States with Russia, gives Mr. Blaine meagre if any support. It is submitted that in trying to restrict the application of the language from the Memorandum of Mr. Middleton in this instance signal failure is apparent. The language of the Memorandum is not restricted. It expressly treats of the right of dominion between the 50th and 60th degrees of north latitude. The 60th degree of north latitude ents Behring Sea in half and is far north of the Seal Islands.

The sea is referred to as washing these coasts, viz, the coasts above and below the Aleutian Isles. The seas washing them are said to be "free seas." The map shows these "free seas" are, the sea known as Behring Sea, Bristol Bay, and the Gulf of Alaska, all portions of the Pacific Ocean. The seas not "free seas" are admittedly the numerous inner seas and gulfs, almost land-locked in Russian territory and the water within the ordinary coastal

limit of Russian jurisdiction.

When Mr. Blaine endeavours to confine the dispute to the continent not bordering on Behring Sea, and below the 60th degree of north latitude, it seems only necessary to refer him to the memorial of Mr. Middleton, delivered to the Russian Emperor in 1823, wherein the United States stated that Russia "had no right to claim, either "under the title of discovery or of occupation on the continent east or south of Behring Strait about (above) "the 60th degree of north latitude."

It was clearly necessary for Mr. Blaine, in seeking so to construe the memorandum of Mr. Middleton as he has done, to add the words, "on the body of the continent" to the declaration in the memorandum that Russia had no right of exclusion on these coasts, nor "in these seas "which are free seas." These words are not, it will be

found, in the memorandum.


The following language from the Memorial delivered by Mr. Middleton to the Emperor of Russia in 1823 shows an abrupt departure of the United States now from the attitude taken by that country in earlier times:—

the attitude taken by that country in earlier times:—
"The extension of territorial rights to the distance of
"a hundred miles from the coasts upon two opposite
"continents, and the prohibition of approaching to the
"same distance from these coasts or from those of all the
"intervening islands, are innovations in the law of
"nations, and measures unexampled. It must thus be
"imagined that this prohibition, bearing the pains of
"confiscation, applies to a long line of coasts, with the
"intermediate islands, situated in vast seas, where the
"navigation is subject to innumerable and unknown
"difficulties, and where the chief employment, which is
"the whale fishery, cannot be compatible with a regulated
"and well determined course."

In view of Mr. Blaine's persistency in arguing that Mr. Adams, on behalf of the United States' Government, was not concerned in the waters of the Behring Sea, but was actually ready to concede exclusive jurisdiction in Russia over 100 miles of coastal jurisdiction in that sea, it becomes necessary again to refer to a note of Mr. Adams, wherein

he stated :-

American State Papers, Foreign Relations, vol. 5, p. 452.



"From the tenor of the Ukase, the pretentions of the "Imperial Government extend to an exclusive territorial "jurisdiction from the forty-fifth degree of north latitude, on the Asiatic coast, to the latitude of 51 north on the "western coast of the American continent; and they "assume the right of interdicting the navigation and the "fishery of all other nations to the extent of 100 miles "from the whole of the coast.

"The United States can admit no part of these claims. "Their right of navigation and of fishing is perfect, and has been in constant exercise from the earliest times, after the Peace of 1788, throughout the whole extent of the Southern Ocean, subject only to the ordinary exceptions and exclusions of the territorial jurisdictions, which, so far as Russian claims are concerned, are confined to certain islands north of the fifty-fifth degree of latitude, and have no existence on the continent of America."

The "Southern Ocean" admittedly was understood to cover all the waters of the Pacific, since the southerly course was taken by United States and English ships to reach that Ocean. Exclusive jurisdiction of Russia was Mr. Adams, insisted, confined to islands north of the 55th

degree of latitude (in Behring Sea), and had no existence on the continent of America.

Lord Salisbury has dwelt upon Mr. Middleton's declaration on behalf the United States that Russia had no right of exclusion on the coasts of America, between the 50th and 60th degrees of north latitude, nor in the seas that washed these coasts. This latitude, his Lordship observed, strikes straight across Behring Sea, and that sea was therefore not excluded. Mr. Blaine now replies: "The argument of Lord Salisbury on this point is based upon a "geographical impossibility." But to sustain this, it becomes necessary again to supply language not used by Mr. Middleton. Mr. Blaine insists that the reference was to a continuous line of coasts upon the continent between two specified points and over waters washing "that "coast." But Mr. Middleton spoke entirely of "coasts" and "sens" between these points. He spoke, not of a "continuous" coast, though it is submitted the coasts as such of the North America continent is not in this sense broken or interrupted by the headlands or peninsulas projecting from it.

Again an attempt is made to narrow the meaning of the word "coasts" by referring to the statement of Mr. Middleton that upon these coasts below the Aleutian Islands the United States has exercised navigation and

not in Behring Sea.

The full despatches of the time in question dispose of this narrow restriction of the great questions disputed. Mr. Middleton did not, however, allude, as Mr. Blaine supposes, merely to the development of American commerce on this coast, but expressly to the "navigation in "the seas and commerce upon the coasts." The words "navigation in the seas," are read concurrently with the claim elsewhere specifically made by Mr. Adams touching any and every part of the Pacific Ocean.

ing any and every part of the Pacilic Ocean.

The third article of the British Treaty is quoted to show a delimitation of the boundary between British America and the Russian possessions. This is said by Mr. Blaine to be from 54 degrees 40 minutes to the northern terminus of the coast known as the "north-west coast." This construction of the article is not admitted,

Encyclopædia Britannica. " Pacific."



since the line of boundary depends on the southernmost point of Prince of Wales Island as a point of definition, or monument, the latitude being subsidiary. Passing that over, it is a sufficient to say this article dealt with no other than a question of territorial and conventional boundary on the continent of America. This was, as is well known, to facilitate the retreat of Russia as to maritime jurisdiction. Mr. G. Canning writes (Dec. 8, 1824): "We negotiate about territory to cover the

" remonstrance on principle."

When Mr. Blaine argues that because by the Trenty Great Britinin obtained under Article 7 a right for ten years to frequent "all the inland seas, gulfs, havens, and creeks," the strip of land conceded to Russin between British America and the sea "for the purpose of fishing and trading with the natives," that therefore British Subjects were not granted right of frequenting the Behring Sea, it appears only necessary to point out that if his construction of these articles be correct his conclusion cannot possibly go further than to say that these privileges were not accorded to British subjects in Behring Sea in such "inland seas, gulfs, havens and creeks," which, under the law of nations, were exclusively enjoyed by the nation owning them. It is not required therefore to follow Mr. Blaine when he refers to the alleged intricacies of Lord Salisbury's language. It may, however, be remarked that no intricacy will be found if Mr. Blaine reads the words "coast" and "north-west coast" with the meaning they generally imply.

A special point is put forward upon the fact that Articles III and IV of the Russian American Convention are represented by four articles differently expressed in the British-Russian Convention. Mr. Blaine argues that Russia feared that in the Trenty with the United States Behring Sea might be considered as included, and that when dealing with Great Britain caution was observed to prevent that Sea being thrown open to fishermen. This supposition is based upon no records cited by Mr. Blaine, nor known to the undersigned. In reply it may be said that a comparison of the articles and a recollection that Russia and Britain made an actual territorial delimitation, which, in the case of the United States and Russia, a mere definition of vague "spheres

"of influence" was necessary.

That it was the intention of Britain to accept any terms less favourable than those obtained by the United States by the Convention of 1824 is negatived by the action of Mr. S. Canning with reference to a proposed limit of two marine leagues quoted by Mr. Blaine. That it was not the intention of Russia to exclude Behring Sea from the action of the Convention of 1825 is equally clear on account of the omission of any definite claim to the control of that sea, such as was contained in the explanatory note filed with the United States in the previous year. A diary of Mr. Adams is brought forward, in which it is stated that the Russian Government did not understand that the Convention 'would give "liberty to the citizens of the United States to trade on "the coast of Siberia and the Alentian Islands. The other "(note) was to propose a modification of the Convention by "which our vessels should be prohibited from trading on "the north-west coast north of latitude 57 degrees."

It will be seen in the first place that this reference, and the note of Baron Tuyl in accordance with it, quoted by



Mr. Blaine, refute the pretensions which he at the outset

of his argument set up.

After the consummation of a Treaty which it has been contended excluded any reference, express or implied to waters in Behring Sea, or above the 60th degree of north latitude on the body of the continent, Mr. Blaine supplies the evidence :-

(1.) That Russia rend the Treaty as possibly applying

to the coasts of Siberia.

(2.) That under its terms might be included the right to trade, hunt and fish, in the Alcutian Islands, coasts of Siberia and Russian possessions in general on the northwest coast of America to 59 degrees 30 minutes :

(3.) The Aleutain Islands are washed by the Sea of

Kamchatka, or Northern Ocean.

(4.) It was not the intention of Russia to secure more than the right beyond 59 degs. 30 mins, to exclude foreign vessels from approaching her coasts and her islands, and from fishing within a distance of two marine leagues. (It will be remembered that Mr. Blaine now insists that the prohibition in the Ukase was left intact

within the waters of Behring Seu).

Notwithstanding a polite conversation recorded in the diary of Mr. Adams, the United States would not and did not yield one point desired by Buron Tuyl, and gave no pledge to obstain from the enjoyment of all rights accorded by the Trenty. The Trenty as it then stood was afterwards ratified and proclaimed. Baron Tuyl's action signifies, if it means anything, that the Russian-America Company understood that the Convention did interata open up Behring Sea. The attempt was doubtless at their suggestion to repudiate this part of the Convention. It is seen that it failed. The assurance given by Mr. Adams was wholy illusory and not observed. Bancroft, whom Mr. Blaine has brought forward, supplies the information (Alaska, pp. 583-4).
That in 1842 large numbers of American whalers were

then entering Behring Sea and landing on the Aleutian Islands for the purpose of trying out blubber. Bancroft long before had reported of an early navigator that "at "every point custward of Kodiak, where he had endeny-"onred to open up trade, he had found himself forstalled by English or American ships." (Bancroft, p. 384).

Having supplied this answer to his main point, Mr. Blaine next attempts to explain away Baron Tnyl's reference to the words "beyond 59 degs. 30 mins." as meaning "down to 59 degs. 30 mins.," and he asserts that "Northern Ocean" were words used in contradistinction

to South Sea or Pacific Ocean.

The reference to the "two marine leagues" in the last note is unfortunate, since Mr. Blaine admits, notwith-standing Baron Tuyl's Memorandum: "The protocols, "however, show that Great Britain was willing to agree "to two marine leagues, but the United States was not; "and after the concession was made to the United States "Mr. S. Canning insisted upon its being made to Great "Britain also."

Further references to despatches alluding to "territorial "rights on the north-west coast of America, bordering "on the Pacific Ocean," are made by Mr. Blaine, but they carry him no farther in his argument as to the waters covered by words "Pacific Ocean." The note of Mr. Blaine then reverts to the argument that when the strip of land on the north-west coast is referred to in the



papers this is proof that the discussions were confined to that part of the Pacific Ocean, &c. There is nothing, however, additional in this reference to what has already been argued.

Mr. Blaine alludes to Mr. S. Canning's letter of 1st

March, wherein he said :

"With respect to Behring Straits, I am happy to have "it in my power to assure you, on the joint authority of the Russian plenipotentiaries, that the Emperor of Russia has no intention whatever of maintaining any "enclusive claim to the navigntion of those Straits, or of

"the sens to the north of them."

Mr. Blaine treats this as evidence that Great Britain sought a favour in this respect, since her vessels were, as he argues, allowed to navigate Behring Sen outside of the distance of 100 miles from land. The despatches quoted by the undersigned give no colour to this conten-tion. As a right, Great Britain issisted on navigating this Strait and the sens beyond them. The Convention dealt with the Pacific, which every geographer describes as beginning at Behring Straits; no mention of the Straits was made, since it was definitely ascertained that Russin had no intention of maintaining any exclusive elaim to their navigation.

Mr. Blaine's estimate of the ustuteness of the Cannings is doubtful, when he says that after the despatches, the arguments and the instructions so fully reviewed in these papers, Grent Britain tolerated the existence of a Ukase pretending that Russia could exclude her ships from all the waters within 100 miles of Russian territory in Behring Sea, including the Straits of Behring as well. If the Ukase was valid and onststanding in this respect it applied to Behring Straits and closed the entrance from the Pacific Ocean to the seas beyond it; yet the Cannings did

not seeme the qualification

When met by Wharton and Kent upon the general question of a nation's jurisdiction over the sea, Mr. Blaine answers that in time past Great Britain has not uniformly recognized the principle laid down "by these most eminent publicists" of the United States. His illustration is, however, not a fortunate one. He cites the case of Napoleon and St. Helena, as a case where Great Britain assumed absolute control over a considerable section of the

Atlantic Ocean.

An examination of history shows that this action on the part of Great Britain can in no way be construed as similar or applicable to the Behring Sen case.

By Convention between all of the Great Powers of the day, Great Britain, Austria, Prussia and Russia, signed at Paris on the 2nd August, 1815, the custody of Napoleon was specially given to Great Britain. The choice of place and the means of detention were reserved to His Britannie Majesty.

56 Geo. HI, chap. 22.


vol. 3, p. 200.

British State Papers, vol. 3, p. 361.

Heatish State Papers,

It was enacted by Parliament as necessary for the tranquility of Europe that Napoleon Buonaparte be detained and kept in safe custody, and that he be dealt with as a prisoner of war, and provisions were made for the punishment of any person aiding his escape.

A statement of these facts signally illustrates the highhanded and unprecedented action of the United States in asserting an exclusive control over an ocean without the concurrence or approval of an eminent publicist living or dead, within its own borders, and in the absence of the sanction of any nation in the world.



Even under the extraordinary and singular circumstances detailed, the action of Great Britain in the case of St. Helena was resented by the United States according to Mr. Blaine. The resentment was apparently not provol. 3, p. 796. Lord Bathurst gave notice from the Foreign Office to all friendly Powers that in conjunction with the Allied Sovereigns, St. Helena had been selected for the retention of Napoleon and that vessels were excluded from approaching it, and that President Madison accepted and signed the Treaty of Commerce, to which Mr. Blaine refers, with the United States that ships would be excluded from communication with or approach to the Island.

British State Papers vol. 3, pp. 78 and 82. American State Papers, Foreign Relations, vol. 4,

Letters and despatches of Castle-reagh, vol. xi, p. 9.

British State Papers, vol. 3, p. 82.

It does appear, it is true, that Mr. Adams on another oceasion did offer a formal protest against the exclusion of American vessels from St. Helena.


But inasmuch as the Treaty was accepted by the United States, with this very clear official notification of exclusion specially mentioned in the President's Message, it is obvious that the United States' Government did not take the same line as their Envoy. Yet in a case such as detailed, Mr. Blaine asks: "Is this Government to under-"stand that Lord Salisbury maintains the right of "England, at her will and pleasure, to obstruct the high-" way of commerce in mid-ocean, and that she will at the "same time interpose objections to the United States "exercising her jurisdiction beyond the three-mile limit, "in a remote and unused sea, for the sole purpose of pre-"serving the most valuable fur-seal fishery in the world " from remediless destruction?"

Mr. Blaine professes to see only one answer to the alleged precedent he has given, viz. that it is remote! He then repeats another alleged precedent which he cited in a previous note, the pearl fisheries of Ceylon. Mr. Blaine has already been informed that Great Britain has never pretended to control the actions or conduct of foreign citizens when engaged in any part of the pearl tis heries, outside of the three-mile limit.

It never occurred to urge these cases as precedents in 1824-25. The facts relating to Napoleon and St. Helena and to the pearl fisheries were then well known. It is possible that, being well known, they were not deemed pertinent to the claim of jurisdiction either over an ocean or to secure the monopoly of the pursuit of seals when in coastal waters within 100 miles from shore.

Finally, Mr. Blaine declares that the United States assert that they make no pretension that the Behring Sea is a mare clausum.

Kent and other wr.ters on the law of Nations will be searched in vain for any other theory upon which to base the claim set up in the Ukase of Alexander, which Mr. Blaine asserts to be in full force, so far as regards the pursuit of seals within one hundred miles of the islands and coasts in Behring Sea.



#### APPENDIX.

## BOUNDARIES OF NORTH PACIFIC OCEAN.

M'Culloch's "Geo-

"Stretches northward through 132 degrees of latitude M'Cattoris "Geo- Streetenes normward offorgat to to Screetenes normward offorgat to to Separate it from the Aretic ary. Vol. III, Eng. Ocean."

Blackie's "Imperial Gazetteer," vol. II. English work.

"Boreal or North extending from Behring Strait or the vol. II. Arctic Circle to the Tropic of Cancer." \* the North the Pacific gradually contracts in width; the Continents of America and Asia stretching out and approximating, so as to leave the comparatively narrow channel of Behring Strait as the only communication between the Pacific and Artic Oceans. Between the Strait on the north, the Aleutian Islands on the south, and the remarkable peninsulas of Alaska on the east and Kamchatka on the west, one of the largest and best defined branches of the Pacific is the Sea of Behring."

Harper's "Univer. "Extends from the Artic to the Amarche Oncie, sal Gazetteer," 127 degress of latitude." \* \* \* "It marrows Happer's "Chiver" "Extends from the Artic to the Antarctic Circle, through sal Gazetteer." 127 degress of latitude." \* \* \* "It narrows American work, especially towards the north where it communicates with "Dictionary of tien-the Artic Ocean by Behring Strait." graphy. "English "Extends from the Arctic to the Antarctic Circle, Johnston's "Gene, through 126 degrees of latitude." \* \* \* "It narrows sall articles."

ralliazetteer." Eng especially towards the north where it communicates with the Arctic Ocean by Behring Strait."

"Belving Island, the most westerly of the Aleuvan tannica." Ninth Edigroup in the North Pacific, in 55 degrees 22 minutes tion. New York, morth latitude, 166 degrees east longitude. It is rocky and dosolate, and is only remarkable as being the place where the navigator, Behring, was wrecked and died in 1741. Population 2,500."

"Encyclopedia Britannica." Nethring Strait, the narrow sea between the north-tunnica. Nunth Edit of Asia and the north-west part of North 1878, Vol. 111, p. America, connecting the North Pacific with the Arctic 569. Ocean."


The "English Encyclopedia."

"Behring Strait which connects the Pacific with the Aretic \* \* \*

"Behring Island is situated in the North Pacific

"Kamehatka, a peninsula projecting from the northegatorn part of Asia into the Pacific Ocean," i. e., into Behring Sea.

"Encyclopedia Bri: "Extent.—The Pacific Ocean, formerly called the South tion. Edinburch. Sea, and sometimes still so named by the French and 1885. Vol. XVIII. whom, however, La Mer (Cocan) Pacific Cocan) with whom, however, La Mer (l'Ocean) Pacifique, and Grosser Ocean, or Stilles Meer, are the more usual designations, is bounded on the north by Behring Strait and the coasts of Russia and Alaska; on the east by the west coasts of North and South America; on the south the imaginary line of the Antarctic Circle divides it from the Antarctic Ocean, while its westerly boundary is the east coast of Australia, the Malay Archipelago separating it from the Indian Ocean and the custern coasts of the Chinese Empire. Some modern geographers place the southern limit of the Atlantic, Pacific and Indian Oceans at the 40th parallel, and name the body of water which surounds the earth between that latitude and the Anturctic Circle the Southern Ocean.



"Although differing from the Atlantic in its general form, being more nearly land-locked to the north, the Pacific Ocean resembles it, in being open to the south, forming, in fact, a great projection northwards of that vast Southern Ocean of which the Atlantic is another

"The Pacific is the largest expanse of water in the

world, covering more than a quarter of its superficies, and comprising fully one-half of its water surface.

"It extends through 132 degrees of latitude—in other words, it measures 9,000 miles from north to south. From east to west its breadth varies from about 40 miles at Behring Strait, where Asia and America come within sight of each other, to 8,500 miles from California and China, on the Tropic of Cancer, and to more than 10,000 miles on the Equator, between Quito and the Molucens, where the ocean is the widest. The area has been variously estimated at from 50,000,000 to 100,000,000 square miles; but defining its boundaries as above, Keith Johnston, from careful measurement, estimated it, with probably a near approach to the truth, at 67,810,000 square miles."

### Behring Sea.

"That part of North Pacific Ocean between Alentian "Dic-Johnston's tionary of Geogra- Islands and Behring Strait.'

himary of torgan Islands and Pacific Ocean Phy."

Imperial Gazata "Islands and Behring Strait."
Gazetter Vol I. Harber's "Universal between the Aleutian Islands and Behring Strait."
Gazetter of the World." Scotch work. Gives same

Definition of "Ocean." "Is that portion of the North Pacific Ocean lying

"Webster's Interna-tional Dictionary." "The whole body of salt water which covers more than three-fifths of the surface of the Globe-called also the sea, or great sea.
"One of the large bodies of water into which the

great ocean is regarded as divided, as the Atlantic, Pacific, &c., Oceans.

"An immense expanse; any vast space or quantity without apparent limits; as the boundless ocean of eternity; an ocean of affairs.
"Of or pertaining to the main or great sea; as the

ocean waves; an ocean steamer."

" Worcester's Dic-

"The vast body of salt water which surrounds the Continents and is the receptacle of their running waters; the main; the great sea; an immense expanse; those boundless oceans of eternity and immensity. Relating to the ocean."

"Richardson's Dietionary." Vol. II. as the main sea." "The main sea; anything wide, extended, or immense.

