CIHM Microfiche Series (Monographs)

ICMH
Collection de
microfiches
(monographies)



Canadian Institute for Historical Microreproductions / Institut canadian de microreproductions historiques

(C) 1995

## Technical and Bibliographic Notes / Notes technique et bibliographiques

L'Institut a microfilmé le meilleur examplaire qu'il lui a

été possible de se procurer. Les détails de cet exem-

plaire qui sont peut-être uniques du point de vue bibli-

ographique, qui peuvent modifier une image reproduite,

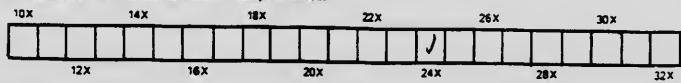
ou qui peuvent exiger une modifications dans la méth-

ode normale de filmage sont indiqués ci-dessous.

The Institute has attempted to obtain the best original copy available for filming. Features of this copy which may be bibliographically unique, which may elter any of the imeges in the reproduction, or which mey significantly change the usual method of filming are checked below.

17	Coloured covers /	<u> </u>	Coloured server / Daniel de la Livie
	Couverture de couleur		Coloured pages / Pages de couleur
	Covers demaged /		Peges damaged / Peges endommagées
ш	Couverture endommegée		Pages restored and/or leminated /
$\Box$	Covers restored and/or leminated /	نــا	Peges restaurées et/ou pelliculées
ш	Couverture restaurée et/ou pelliculée		Peges discoloured =tained or foxed /
	Cover title missing / Le titre de couverture manque	الحا	Pages décolorées, tachetées ou piquées
$\Box$	Coloured maps / Certes géographiques en couleur		Peges detached / Pages détechées
	Coloured Ink (i.e. other then blue or bleck) /		Showthrough / Transparence
	Encre de couleur (i.e. autre que bleue ou noire)	$\Box$	Quality of print varies /
	Coloured plates and/or illustrations /	<u> </u>	Qualité inégale de l'impression
ш	Planches et/ou illustrations en couleur		Includes supplementary material /
	Bound with other meterial /		Comprend du matériel supplémentaire
ш	Relié avec d'autres documents		Peges wholly or partially obscured by errat
	Only edition available /		slips, tissues, etc., heve been refilmed to
Ш	Seule édition disponible		ensure the best possible imege / Les peges totalement ou partiellement obscurcies par un
	Tight binding may cause shedows or distortion		feuillet d'errata, une pelure, etc., ont été filmées
ш	elong Interior mergin / Le rellure serrée peut causer de l'ombre ou de la distorsion le long de		à nouveau de feçon à obtenir le mellleure Imege possible.
	la merge Intérieure.		Opposing pages with wanter and
			Opposing peges with verying colouration o discolourations ere filmed twice to ensure the
	Blank leaves added during restorations may appear within the text. Whenever possible, these heve		best possible imege / Les peges s'opposan
	been omitted from filming / II se peut que certaines		eyent des coloretions veriables ou des décol
	pages blanches ajoutées lors d'une restauration		oretions sont filmées deux fois efin d'obtenir la meilleur image possible.
	apparaissent dans le texte, mais, lorsque cela était possible, ces pages n'ont pas été filmées.		and an analysis personal.
	Additional comments /		
	Commentaires supplémentaires:		

This item is filmed at the reduction ratio checked below/ Ce document est filmé au taux de réduction indiqué ci-dessous.



The copy filmed here has been reproduced thanks to the generosity of:

British Columbia Archives and Records Service.

The images appearing here are the best quality possible considering the condition end legibility of the original copy and in keeping with the filming contract specifications.

Original copies in printed paper covers are filmed beginning with the front cover and ending on the last page with a printed or illustrated impression, or the back cover when appropriete. All other original copies are filmed beginning on the first page with a printed or illustrated impression, and ending on the last page with a printed or illustrated impression.

The last recorded frame on each microfiche shall contain the symbol — (meaning "CONTINUEO"), or the symbol  $\nabla$  (meaning "END"), whichever applies.

Maps, plates, charts, etc., may be filmed at different reduction ratios. Those too large to be entirely included in one exposure are filmed beginning in the upper left hend corner, left to right and top to bottom, as many frames as required. The following diagrams illustrate the method:

L'exemplaire filmé fut reproduit grâce à le générosité de:

British Columbia Archives and Records Service.

Les images suivantes ont été reproduites avec le plus grand soin, compte tenu de la condition et de la netteté de l'exemplaire filmé, et en conformité avec les conditions du contrat de filmage.

Les exemplaires origineux dont la couverture en pepler est imprimée sont filmés en commençant par le premier plat et en terminant soit par la dernière page qui comporte une empreinte d'impression ou d'illustration, soit par le second plat, selon le cas. Tous les autres exemplaires originaux sont filmés en commençant par la première page qui comporte une empreinte d'impression ou d'illustration et en terminant par la dernière page qui comporte une telle empreinte.

Un des symboles suivants apparaîtra sur la dernière image de chaque microfiche, selon le cas: le symbole -- signifie "A SUIVRE", le symbole V signifie "FIN".

Les cartes, planches, tebleaux, etc., peuvent étra filmés à des taux de réduction différents. Lorsque le document est trop grand pour être reproduit en un seul cilché, il est filmé à pertir de l'engle supérieur gauche, de gauche à droite, et de haut en bas, en prenant le nombre d'images nécessaire. Les diagrammes suivents illustrent la méthode.


1	2	3

1	
2	
3	

1	2	3
4	5	6

#### MICROCOPY RESOLUTION TEST CHART

(ANSI and ISO TEST CHART No. 2)





### APPLIED IMAGE Inc

1653 East Main Street Rochester, Nee York 14609 USA (716) 482 - 0300 - Phone (716) 288 - 5983 - Fax

## REPORT

ON THE

## QUEEN MINES SALMO, B. C.

--- RV---

ALEXANDER SHARP
MINING ENGINEER

## REPORT ON QUEEN MINES

SHEEP CREEK, SALMO, B.C.

## Synopsis-Queen Mines

Situated in Sheep Creek Camp, Kootenay District,
British Columbia

Free Gold Proposition.

Fully one millions dollars produced to date.

\$511,761.04 since present owners bought mine, 51/2 years ago.

399.26 acres of Mineral Claims.

Queen Vein where ore mined averages at least 9 feet wide.


Developed to a depth of 800 feet from surface.

A 20 stamp mill driven by water power.

Company owns valuable timber for mining purposes and saw mill.

Operating Plant, Buildings, etc., cost value, \$100,000.00.

And very valuable water power rights.



## REPORT ON QUEEN MINES

SALMO, B. C.

5

## ALEXANDER SHARP

Mining Engineer

(All rights herein reserved to Smith Curtis)

Vancouver, B. C., 1st December, 1913.

To SMITH CURTIS, Esq.,

Vancouver, B. C.

## PRINCIPAL DATA ON WITICH THIS REPORT IS BASED

- 1. Re of topographical and geological survey of surface and underground sixing by myself.
- Plan of claims and underground workings supplied by E. V. Buckley, Manager Queen Mines.
- 3. Samples of ore taken by myself and records of ore shipped, supplied by Mr. Buckley.
- 4. Assays of above named samples by E. W. Widdowson, Chemist, Nelson, B.C.

## SITUATION OF PROPERTY

The property is situated at the Junction of Sheep 1 Wolf Creeks, 12 miles East of Salmo, B. C., a town on the Nelson and Fo. Shepherd branch of the Great Northern Railway, Sheep Creek Mining Camp, Nelson Mining Division, British Columbia.

## **TOPOGRAPHY**

The topograph of the Sheep Creek District is that typical of the Kontenay Mining Country, regged and mountainous, thickly covered with large timber, much underbrush. In the valleys there is a thick dark red soil. The mountain peaks are bare and more or less rounded, the slopes are covered with drift and wash, while the lower hillsides and valleys are full of large beautiful timbers. Prospecting for mineral is difficult, except on the mountain tops and creeks.

The maximum range in altitude above the Salmon River Valley at Salmo (2200 feet above the sea) is ahout 3,500 feet. The immediate district around the property is drained by the Wolf and Sheep Creeks, which join together at the property (3200 feet elevation above sea level) forming the main Sheep Creek which empties its waters into Salmon River near Salmo and so flows on into Pend d'Oreille River, a tributary of the Columbia River.

During winter there is considerable snow on the mountains. Temperature seldom falls below zero. The summer bright and cool. Rainfall is light.

## EXTENT OF PROPERTY AND TITLE THERETO

The mining property consists of fifteen claims held in fee simple from the Crown, having an aggregate area of 399.26 acres. They are located as shown by Map No. 2, the area of each claim being as under:—

Argyle	.29.06	acres,	being	Lot	No.	10155
Wolfe		**		**		3856
Malwaaz	. 13.00	**	**	**	**	3652
Yellowstone	. 50.08		**	**	**	3651
Burlington Fra	. 15.50	**	**	**	**	1079
Mat	. 3.17	**	**	**	**	3857
Pat	. 19.41	**	**	**	**	5706
Hide Away	. 28.07	**	**		**	5625
Queen	. 34.45	**	**	**	**	1076
Alexandra	.51.37	**	**	**	**	9078
Edward VII	. 18.22	**	**	44	**	9077
Bullion	. 50.74	**	**	**	**	8325
Niagara	. 24.77	**	**	**	**	1077
Lewiston	.31.09	**	4.6	6.6	**	1078
Placer Fraction	. 7.73	**	**	**	**	9079

## WATER AND TIMBER RIGHTS ON THE PROPERTY

The Queen Company own the first rights to (400) four hundred miner's inches of water from Sheep Creek, and to four hundred (400) miner's inches of water from Wolf Creek, and has by a dam reservoired water in a lake near the head of Wolf Creek, having an area of 23 acres. It owns the timber on the claims and the surface rights for mining purposes, and can acquire at any time at \$5 per acre from the Government the full surface rights for all purposes including townsite. There is a large amount of timber on the claims available for mining purposes.

## **GEOLOGICAL FEATURES**

The rock underlying the claims is a more or less altered felsitic slaty schist, quartzite, and igneous dykes. The planes of the formation have a strike from S 20° W (Magnetic) to S 45° W, dip from 65° towards North to as much as the perpendicular.

### **VEINS**

There is a number of veins on the property (which are indic. I hy lines on Map No. 2) which have a general trend of S. W. and N. E. a.p towards the North from 46° to the perpendicular. The Queen, Yellowstone and Alexandra veins are the principal ones opened out so far. These veins will be fully described under the heading of "Mining and Work Done." There does not appear to have ever been any particular effort made to find veins not clearly exposed on the surface, which is mostly covered by wash, etc., and the chances of other veins being found by systematic explorations on the surface and by underground cross-cut I consider very good

The veins are true fissure in the schist. The schiet has been replaced by Quartz, the Quartz forming the veins. Scattered irregularly in small and variable quantities throughout the Quartz are the following metallic minerals: Iron sulphides, galena, and tungstite. Gold in its free state is found in the Quartz and

the minerals.

The foot and hanging walls or sides are of quartzite, which contains some mineral, but generally the minerals fade away in the direction of the schist or country rock. The veins appear to be more fully mineralized and richer in precious metal when the wall rocks of quartzite are strong and thick. Everything would indicate that the enrichments occurred from an ascending solution.

## **HISTORY**

ago. For three years mining was done intermittently on the "Yellowstone" by lease-holders, who did little development. Thereafter, good surface ore being opened on the "Queen", mining has ever since been confined to it and more systematic mining has be done. The mines so far have produced to 30th Sept., 1913, according to Comment returns, \$1,030,914 in Gold after deduction of freight and treatment larges; about 53% of this amount was saved by amalgamation at the mine mint; the balance from concentrates, which were shipped to Trail Smelter where \$5.40 per ton was deducted for freight and treatment.

## MINING AND OTHER WORK, AND RESULTS OBTAINED

The Queen mines are the most important mining property in the Sheep Creek District, and are situated on Wolf Creek, the hundred yards above the forks of Wolf and Sheep Creeks (see Map No. 1). The mines are what is known as a free gold proposition, have extensive development, which consists of three adit tunnels driven on the vein (No. 1, No. 2 and No. 3). No. 3 is the lowest tunnel, its portal is 50 feet above the creek and has been extended in for a distance of 900 feet. All these tunnels are connected by raises or stopes. All the ore from the mine is taken out by No. 3. Three chutes or chimneys of ore were mined from this level, having a length of from 100 to 200 feet. From No. 3 level a double compartment winze or shaft has been sunk to a depth of 500 feet. From this shaft No. 4, No. 5 and No. 6 levels (No. 6 level being 400 feet below No. 3 level), have been run, each for a distance of fully 700 feet, while No. 7 level is at present being opened out from the shaft bottom. The mine has been developed entirely on the vein laterally for a distance of fully 1000 feet, and the bottom of the winze or shaft is 800 feet vertically below the surface. Sketch Map No. 3 illustrates these underground workings. It will thereon be noticed that levels No. 5 and No. 6 have

been extended under the portal of No. 3 tunnel and Wolf Creek, towards the "Yellowstone" claim; here another important chute of ore fully 150 feet long, and from 11 feet to 26 feet wide, is being mined, and the present output of the mine is being obtained. It would be difficult to overstate the strength and regularity, at this place, of the vein with its well defined vertical walls and showing its greatest width at the greatest depth stoping has been done in the mine, with ore and values still in the face of the drift. There is great chance of this vein being developed into the Yellowstone property and an important mine being opened out there.

#### VEIN

The strike of the vein is S 36° W (Magnetic). Its width has varied from 2 to 26 feet wide. These minimum and maximum widths have been for short distances only, the most of the vein showing ore from 7 to 16 feet wide and averaging, I estimate, about 9 or 10 feet. The ore is a coarse grained quartz. The mineralization consists of free gold, iron sulphides carrying gold, galena and some little tungstite, the mineralization averaging about 7%. The hanging and foot walls are strong, hard quartzite, the formation slaty schist. The largest amount of mineral is found in proximity to igneous dyke rock that cuts into the quartz. Above No. 5 level (see Map No. 3) the most of the ore has been stoped out, while under the some level there is much unstoped ground requiring further exploration. The shaft at No. 7 level (lowest point reached) is in quartz and should be opened up in an east and west direction. The Queen vein would appear to be a most important one because of its width and continuity, and the values in gold, produced to dote, from \$9 to \$12 per ton, fully one million dollors gross.

The tonnage mined and milled by present owners during the past five years is 61,427 tons, and recovered \$511,761.04 in gold, average recovery \$8.33 per ton. From the best estimate I can form from all the information I can gather, the loss in tailings has been 20% to 30%, or \$2.00 to \$4.00, which would give average gold values in the ore milled of \$10.80 to \$16.00 per ton. In another mine in the immediate vicinity, equipped with stamps, tube mill and cyanide plant, and a skilled experienced manager, the ores treated are, I am told on excellent authority, showing a gold recovery most of the time about 98%, or a loss of only 20 to 30 cents per ton.

There is no geological reason why, if this vein were explored further, both laterally and in depth, the Queen Mine should not become one of the great mines in the North-west. Hitherto, the management has for some reason been contented to work this mine in a very small way. No doubt this was partly due to the lack of milling capacity; and it must not be forgotten that the mines have been operated for the past twelve years under first one ownership and then another, by an owner or co-owner who never had had any previous knowledge of mining whatever, and it is a remarkable fact that in spite of want of technical knowledge and previous experience they have obtained such successful results, and these, too, with a milling plant not in a high state of efficiency and without tube mill and cyanide plant. No assayer is kept to prevent ore here and there too low in grade from being broken down and milled, thereby lowering the average value of ore treated, and mine map of the workings has not been added to for four years.

During the past history of the mine, mining costs, I believe, averaged \$4.11 per ton, milling \$1.90 per ton. There is no doubt with a larger output, new additions of latest designed plant, and highly skilled superintendence, these could be materially reduced.

### MINE RECORD

Mr. E. V. Buckley, the Manager of the mine, furnished me with figures showing that since his company took hold of the mine five (5) years ago, the mine has produced in gold bullion and concentrates \$511,761.04, a very fine record for a mine working in a small way, with only from 20 to 30 men, and unnecessarily lesing for want of an up-to-date plant so large values in the tailings. At present the mine is producing about 45 to 50 tons per day; owing to labor troubles the mine has worked short-handed during the whole of this year, and only stoped some 7,000 tons of ore, which was ready to hand, without doing any development.

### MILL AND MILLING

The mill is situated near the junction of Wolf and Sheep Creeks, about 300 yards from the mine and connected to the mine by a level tram road, over which the ore is carried in cars, having a capacity of about 1½ tons. The milling plant consists of four batteries of five stamps each, and four Wilfley concentrating tables of the Overstrom-Wilfley type, and a jaw crusher.

The ore is crushed by jaw crusher and batteries to about 50 mesh screen, then passed over the amalgam plates, where about 53% of the recovered value is collected in gold bullion, the remainder is obtained in concentrates, consisting of iron pyrites, galena, and some zinc blende, carrying about  $2\frac{1}{2}$  ounces of gold to the ton. The concentrates are shipped by wagon to Salmo, thence by railway to Trail Smelter. The freight and smelter treatment rate is \$5.40 per ton. My sampling of the tailings showed a loss at the mill of \$1.20 per ton of ore treated, the ore being, I infer from my sampling in the stope, lower than the average grade. but I understand the general loss is from \$1.00 to \$4.00, and occasionally as high as \$6.00 per ton. The mill has a capacity of 60 tons per day.

The power obtained to operate the mill and other machinery at the mine is developed by a Pelton Wheel, under two heads of water from Sheep and Wolf Creeks, of 350 to 480 feet, served by a flume on each creek, about one mile in length, 24 inches by 30 inches. A Rand 10 drill compressor furnishes air for the mine drills, machine and blacksmith shops, hoisting engine and pumps. A smaller compressor is at times brought into use when greater air power is required.

To operate this machinery 250 to 300 horse-power are required, derived from about 300 miner's inches of water of the 800 inches owned by the mine company. There is water enough in the creeks six months of the year to develop from 3,000 to 5,000 horse-power. In the case of any shortage of water during the dry seasons, the 23 acres of lake referred to could be utilized. It will thus be seen there is plenty of power for an increase of the mine and mill output.

The intrinsic value of this water power should not be overlooked. With an ore output of 150 tons per day, 750 horse-power produced from the 800 miner's inches (=22.4 cubic feet per second) would be required. Were this power produced by steam, the cost would be not less than \$60 or \$70 per year per horse-power, or \$45,000 to \$50,000, and the timber along the mountain slopes now protecting the water supply would be rapidly used up; or if electric power were brought in from the City of Nelson, a guaranteed contract for a period of years would first have to be entered into to get power delivered at \$42.50 per horse-power per year, or a yearly charge for 750 horse-power of over \$30,000, or 10%

yearly (to cover 6% interest and 4% sinking fund) on a capitalization of \$300,000. This very large cheap power which no other mining property in the vicinity possesses to any such extent, will always make many good adjoining properties subservient to the Queen Reduction Works either for ore treatment at a good profit, or to enable the Queen owners to acquire them when desired or required at a much lower valuation than they would have, had they equal power costs.

### YELLOWSTONE MINE

The Yellowstone Mine, owned by the Queen Mines, opporated, is situated on the steep hillside 400 feet above the Queen Mine mill. The formation and grade of ore are the same as those of the Queen Mine. It is been developed by two tunnels on the strike of the vein for a distance of 900 feet. The vein is from 3 feet to 8 feet wide. Government returns show the mine has produced gross \$124,331 worth of ore. The present company has not operated this mine, owing, I believe, to the mill not being able to handle the ore. I was not able to see this mine, some of the drift and stopes are caved in somewhat, but I understand from a sketch of the mine furnished me, there is considerable ore in the stopes ready for milling. (Map No. 5).

## ALEXANDRA CLAIM

The Alexandra vein is also on the Queen property. The amount of snow on the mountains prevented me from seeing this prospect which has been opened out under the present management. A 100 foot drift has been driven in on the vein, and a winze sunk 40 feet. The vein is from two feet to four feet wide and Mr. Buckley informs me, assays as high as \$278 in gold obtained.

## SAMPLING AND ASSAYING


I made a sampling of the working stope of the Queen Mine and some of the old drifts. Results as follows:

The number of assays are marked on sketch map No. 3, indicating what part of the mine the samples were taken from.

The first ten were from the Buckley stope.

Assays were made for gold only and the value is computed at \$20 per ounce.

Buckley	Stope	No. 1	\$13.20
**		" 2	7.20
44		<b>"</b> 3	11.60
**	**	" 4	1.20
44	44	<b>"</b> 5	1.80
44	44	" 6	3.20
44	44	" 7	4.00
**	44		
**	44	" 8	3.60
**		" <u>9</u>	4.00
-		<u>"10</u>	15.00
	bottom of shaft	<u>"11</u>	.60
	No. 6 East drift	<b>"12</b>	2.80
	t No. 6 drift	<b>"13</b>	.40
	Station No. 6	<b>" 14</b>	.40
Face No	o. 3 drift	<b>"</b> 15	Trace

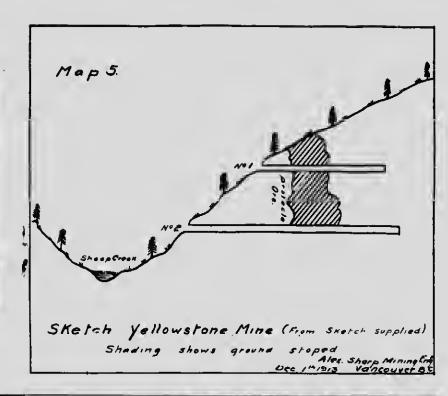




20-STAMP MILL, QUEEN MINE, SHEEP CREEK, B.C.



LOOKING UP SHEEP CREEK PROM QUEEN M





ROM QUEEN MINE AT MOUTH OF WOLF CREEK



The most of these samples were taken from places outside the ore chutes. The ten samples taken from the wide Buckley Stope show that there are good big bodies of pay ore there, but there are parts being mined that careful assaying would show should be left untouched, while the grade of ore milled is being unfairly reduced with corresponding loss of profits.

The other samples were taken in what were known to be more or less barren parts of the vein, so that I might know what kind of ore was left untouched. The assay No. 12 would indicate that values are coming in and that a pay shnot is likely near in East Drift of No. 6 Tunnel.

### MINE AND SURFACE IMPROVEMENTS

In addition to the mill plant, compressor, machinery, etc., already described, the mine is well equipped with mine air drills, pumps, hoisting engine and a saw-mill, besides an electric lighting plant.

Store Room Stables

Air Pipe Lines, etc.

The mine equipment plant is worth about (\$100,000) One hundred thousand dollars. It must have cost all of that to install it.

#### SUMMARY

The Queen Mine is in the best free gold belt in British Columbia and in the vicinity of other well-known free gold mines, narrely, The Kootenay Bell, Nugget, Mother Lode, Vancouver, etc. It embraces level of the creek and is well situated for deep tunnel mining. There are fc known veins on the property and doubtless the Kootenay Bell veins run into the Yellowstone. I made an examination of the Kootenay Bell mine three years ago and came to that conclusion. The Vancouver vein may extend into the Alexandra claim. It is my opinion that further development on the Queen Mine, laterally and in depth, will open up new ore bodies on the proven veins and if these veins persist in their present known direction to the boundaries of the mine property, the distance yet to be explored longitudinally will be nearly four times the distance already opened up. Studying the mine sectionally, I came to that conclusion. The four chutes of ore may be traced to run into each other. The west chute is by far the strongest of the four and carries pay ore continuously from the outcrop to between No 6 and No. 7 levels, while the east or Buckley chute is strong, wide and well defire I with pay ore on No. 6 floor. A winze sunk in the floor (see X Map 3) here and drifts run from it on the vein would, if the ore persists in depth, and the vein in its present width of from 11 to 26 feet, as they are likely to do, very cheaply and quickly open up very large reserves of ore. An upraise (see XY Map 3) through the ore to the surface on the east side of Wolf Creek would open up more ore, give ventilation, and the installation of the

ore hoist here would greatly shorten the route of ore from stope to mill. On No. 6 level, there is some slight igneous intrusion, but as has been explained, this has hitherto enriched the vein. Therefore I see no reason why it should not continue to do so. \$50,000 to \$75,000 spent in further opening up the Queen vein, Yellowstone and Alexandra, would likely open up enough of pay ore to pay dividends on a fair capitalization for many years.

It will be noticed. I have made no attempt to estimate the quantity of ore in sight. Ore at the Queen has been so easily got that it has never been the policy to block out much ore, but to work out one chute before another was opened out. The Buckley Chute, which is at present being mined, will keep the mill running for some considerable time.

Attached hereto are "sketch" plans and maps.

Respectfully submitted.

alexander Phay

2526, Seventh Avenue West, Vancouver, B. C. Mining Engineer.

## Extract from Pages 18 and 19, Summary Report of Canadian Geological Survey for year 1908

## SHEEP CREEK CAMP

Dr. R. W. Brook, Director of the Geological Survey of Canada, reports:—
"A few days were spent examining the developments on Sheep Creek, near Salmo. A reconnaisance survey had of this district been made in 1897 by Mr. R. G. McConnell, assisted by the writer, who drew the attention of prospectors, who had been confining themselves to silver-lead and iron caps, to the promising quartz veins. A number of quartz claims were staked and a few developed with more or less success, notably the Yellowstone, on which a 10 stamp mill was erected, and the Queen, but only recently has any marked interest been taken in this camp. About \$250,000 will be recovered from the limited operations of this year, and it gives promise of receiving vigorous development.

#### **GEOLOGY**

"The veins at present being worked occur in a band of quartzites, slates and schists, which extend northward from about Lost Mountains across Sheep Creek, at the forks of Sheep and Wolf Creeks, and up the ridge between Sheep Creek and Fawn Creek. To the west is a wide band of crystalline limestone. Some granitic and aplitic dykes are intruded into the formation and also some basic mica dikes. The general strike of the rocks is about N 12 degrees E with a dip of 50 degrees to the east. The veins are fissure veins cutting the formation, usually the quartzite.

## QUEEN MINE

"The Queen vein on the south side of Wolf Creek, near the forks, is a well marked quartz vein from 6 to 11 feet in width, probably averaging about 7 feet in the workings. It is very regular and has usually clean-cut walls, with seams

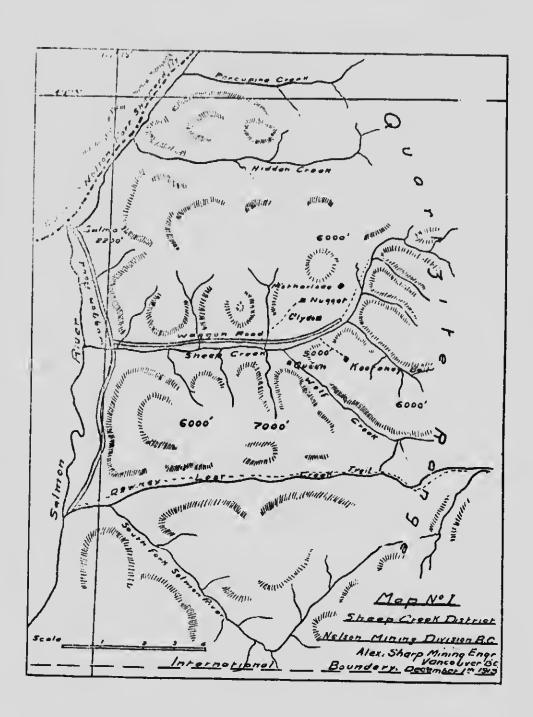
traversing it parallel to the walls.

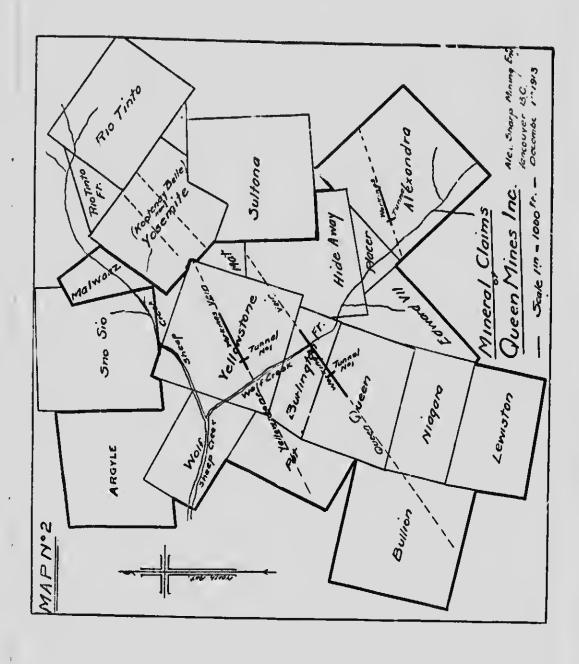
"The country rock is white quartzite, with micaceous partings striking about north, and dipping eastward at an angle of 50 degrees. The vein, which is about vertical, strikes in a south-westerly direction, thus angling across the formation, but stringers from the vein may take off parallel to the quartzite. A few mica dykes cut the vein, the largest being about 25 feet wide. While the walls are usually clean-cut, in places the quartzite may be mineralized to some extent, in which case it is difficult to distinguish the vein matter from the white quartzite, except by the bedding planes of the latter, which differ in direction from the parting planes of the vein.

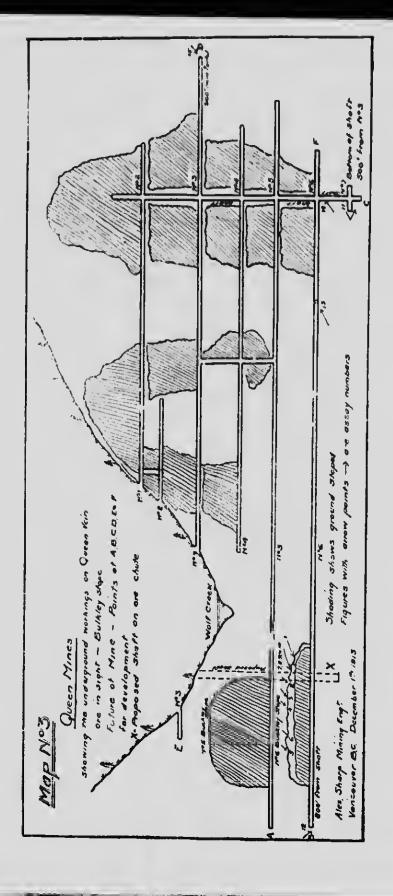
"The ore is white, milky quartz, with pyrite and pyrrhotite in about equal proportions developed in it. There is also some galena, and a sprinkling of blende and chalcopyrite. These sulphides constitute about 8% of the ore. The values are chiefly in gold, more than 50% of which is saved on the plates. The concentrates are said to run \$48 to \$70 per ton. The gold is reported to increase with the percentage of galena present suggesting a relationship between the two.


"The main tunnel has been driven 900 feet in on the vein. At 575 feet a 200 foot shaft has been sunk and a second level started from the shaft. All the workings are said to be in ore, which, in the bottom level, is reported to run higher than in the upper level. The ore as milied is reported to run from \$10 to \$18.

"The ore is treated in the Yellowstone mill, run by water power. About 55 tons of concentrates are produced. The Yellowstone lies between the forks of Sheep and Wolf Creeks, and was the banner claim, but work at present is confined to the Queen. I was informed by the manager that in all 30,000 tons of ore had been treated in the Yellowstone mill, producing about \$370,000."







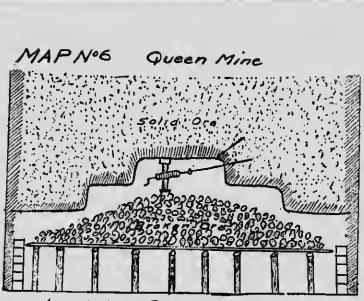


# Sketch Showing Queen Vein




Numbers 1. 2.3. 4.5.6 7 position of Levels

'Alex. Sharp Mining Eng? Vancouver. B.C. Dec. 14 1913 MAPNO Queen Mine



Buckley Stope



EVANG & MASTINGS LTD., PRINTERS

