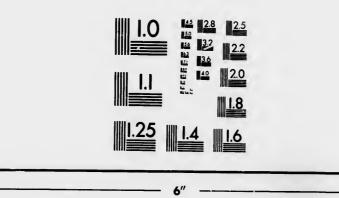


IMAGE EVALUATION TEST TARGET (MT-3)



Photographic Sciences Corporation

23 WEST MAIN STREET WEBSTER, N.Y. 14580 (716) 872-4503 STATE OF THE STATE

CIHM Microfiche Series (Monographs)

ICMH
Collection de
microfiches
(monographies)



Canadian Institute for Historical Microreproductions / Institut canadian de microreproductions historiques



(C) 1993

# Technical and Bibliographic Notes / Notes techniques et bibliographiques

T

Ti pi of fil

ot fir sic

or

12X 16X 20X	24X 28X 323		
10X 14X 18X	22X 26X 30X		
Ce document est filmé au taux de réduction indiqué ci-dessous.			
This item is filmed at the reduction ratio checked below/			
Commentaires supplémentaires:			
Additional comments:/	contrigue (periodiques) de la livraison		
	Masthead/ Générique (périodiques) de la livraison		
pas été filmées.			
mais, lorsque cela était possible, ces pages n'ont	Caption of issue/ Titre de départ de la livraison		
Il se peut que certaines pages blanches ajoutées lurs d'une restauration apparaissent dans le texte,			
been omitted from filming/	Page de titre de la livraison		
within the text. Whenever possible, these have	Title page of issue/		
Blank leaves added during restoration may appear	Le titre de l'en-tête provient:		
distorsion le long de la marge intérieure	Title on header taken from:/		
La reliure serrée peut causer de l'onibre ou de la	Comprend un (des) index		
Tight binding may cause shadows or distortion along interior margin/	Includes index(es)/		
Total Control	Pagination continue		
Reliè avec d'autres documents	Continuous pagination/		
Bound with other material/			
Planches et/ou illustrations en couleur	Qualité inégale de l'impression		
Coloured plates and/or illustrations/	Quality of print varies/		
Encre de couleur (i.e. autre que bleue ou noire)	Transparence		
Coloured ink (i.e. other than blue or black)/	Showthrough/		
Cartes geographinques en couleur	Pages détachées		
Coloured maps/ Cartes géographiques en couleur	Pages detached/		
Le titre de couverture manque	Pages discoloured, stained or foxed/ Pages décolorées, tachetées ou piquées		
Cover title missing/	Pages dissolated and the		
Couverture restaurée et/ou pelliculée	Pages restaurées et/ou pelliculées		
Covers restored and/or laminated/	Pages restored and/or laminated/		
	L Pages endommagées		
Covers damaged/ Couverture endommagée	Pages damaged/		
Course donner 1/			
Couverture de couleur	Coloured pages/ Pages de couleur		
Coloured covers/	Colours		
	ci-dessous.		
checked below.	reproduite, ou qui peuvent exiger une modification dans la méthode normale de filmage sont indiqués		
of the images in the reproduction, or which may significantly change the usual method of filming, are	bibliographique, qui peuvent modifier une image		
may be bibliographically unique, which may alter any	lui a été possible de se procurer. Les détails de c exemplaire qui sont peut-être uniques du point c		
copy available for filming. Features of this copy which	lui a été possible de se procurer. Les déscrits de		
The Institute has attempted to obtain the best original	L'Institut a microfilmé le meilleur exemplaire qu'il		

The copy filmed here has been reproduced thanks to the generosity of:

**National Library of Canada** 

The images appearing here are the best quality possible considering the condition and legibility of the original copy and in keeping with the filming contract specifications.

Original copies in printed paper covers are filmed beginning with the front cover and ending on the last page with a printed or illustrated impression, or the back cover when appropriate. All other original copies are filmed beginning on the first page with a printed or illustrated impression, and ending on the last page with a printed or illustrated impression.

The last recorded frame on each microfiche shall contain the symbol → (meaning "CONTINUED"), or the symbol ▼ (meaning "END"), whichever applies.

Maps, p'ates, charts, etc., may be filmed at different reduction ratios. Those too large to be entirely included in one exposure are filmed beginning in the upper left hand corner, left to right and top to bottom, as meny frames as required. The following diagrams illustrate the method:

L'exemplaire filmé fut reproduit grâce à la générosité de:

Bibliothèque nationale du Canada

Les images suivantes ont été reproduites avec le plus grand soin, compte tenu de le condition et de la netteté de l'exemplaire filmé, et en conformité avec les conditions du contrat de filmage.

Les exemplaires originaux dont la couverture en papier est imprimée sont filmés en commerçant par le premier plat et en terminant soit par la dernière page qui comporte une empreinte d'impression ou d'illustration, soit par le second plat, selon le cas. Tous les autres exemplaires originaux sont filmés en commençant par la première page qui comporte une empreinte d'impression ou d'illustration et en terminant par la dernière page qui comporte une telle empreinte.

Un des symboles suivants apparaîtra sur la dernière image de chaque microfiche, selon le cas: le symbole → signifie "A SUIVRE", le symbole ▼ signifie "FIN".

Les cartes, planches, tableaux, etc., peuvent être filmés à des taux de réduction différents.
Lorsque le document est trop grand pour être reproduit en un seul cliché, il est filmé à partir de l'angle supérieur gauche, de gauche à droite, et de haut en bas, en prenant le nombre d'images nécessaire. Les diagrammes suivants illustrent la méthode.

1	2	3
---	---	---

1	
2	
3	

1	2.	3
4	5	6

u'il

cet de vue

tion

és

32 X

A. Bell

### THE ONTARIO

# MINERAL LANDS COMPANY.

LIST OF LANDS BOUGHT

FROM THI

MONTREAL MINING COMPANY;

WITH AN ABSTRACT OF THE TITLES, &c.

TORONTO:

COPP, CLARK & CO., PRINTERS, 67 & 69 COLBORNE STREET.

1873

The Intarist . It then Land

THE

# ONTARIO MINERAL LANDS COMPANY.

#### LIST OF LANDS BOUGHT

FROM THE

## MONTREAL MINING COMPANY;


WITH AN ABSTRACT OF THE TITLES, &c.

TORONTO:
COPP, CLARK & CO., PRINTERS, 67 & 69 COLBORNE STREET.
1873.

PRINTED AT THE STEAM PRESS OF COPP, CLARE & CO., 67 & 69 COLBORNE STREET.

### INDEX.

D	35	251 1	~		~ ~		AGE.
		_			_		5
"	"	"	66	" near	Саре М	[amainse	6
"	"	46	"	McGill's	locatio	n	8
"	"	66	"	Turner's	"		9
"	"	"	"	Harrison's	"		10
"	"	"	"	Ferrier's	"		12
"	"	"	"	Lyman's	"		13
"	"	"	"	Merritt's	"		15
"	44	"	"	Bagg's	"		16
"	"	"	"	Ewart's	"		18
"	**	"	"	Derbeshire	s "		19
"	"	"	"	Wood's	"		20
"	"	"	"	Wilson's	"		22
"	"	66	"	Hopkirk's	"		4.6
"	"	66	"	Jarvis Isla	nd "		24
"	"	"	"	Stewart's	"		26
"	"	**	"	Ottertail L	ake "		28
"	"	"	66	Ryan	"		29
Deed M	ontreal M	ining C	ompany to	A. H. Sible	y and	others, of	
		•	• •		•	·	31
Act inco							41
				•	•		45
	" " " " " " " " " " " " " " " " " " "	" " " " " " " " " " " " " " " " " " " "	" " " " " " " " " " " " " " " " " " "	" " " " " " " " " " " " " " " " " " "	" " " " " " " " " " " " " " " " " " "	" " " " " " " near Cape M " " " " " McGill's locatio " " " " " Turner's " " " " " Harrison's " " " " Lyman's " " " " Merritt's " " " " Bagg's " " " " Bagg's " " " " Derbeshire's " " " " Wood's " " " " Wilson's " " " " " Wilson's " " " " " Hopkirk's " " " " " " Stewart's " " " " " " Stewart's " " " " " " Ottertail Lake " Ryan " Deed Montreal Mining Company to A. H. Sibley and these lands	Preent to Montreal Mining Company of location at Cape Mamainse           """" """ """ """ """ """ """ """ """ "



EDMUND HEAD.

VICTORIA, by the grace of God, of the United Kingdom of Great Britain and Ireland, Queen, Defender of the Faith.

To all to whom these presents shall come, Greeting:

WHEREAS the Montreal Mining Company hath contracted and agreed to and with Our Commissioner for the sale of Our Crown Lands, duly authorized by Us in this behalf, for the absolute purchase, at and for the price and sum of six hundred and forty pounds of lawful money of Our said Province, of the lands and tenements hereinafter mentioned and described, of which We are seized in right of Our Crown.

Now know ye, that in consideration of the said sum of six hundred and forty pounds by the said Montreal Mining Company to Our said Commissioner of Crown Lands in hand well and truly paid to Our use, at or before the sealing of these Our Letters Patent, We have granted, sold, aliened, conveyed and assured, and by these presents do grant, sell, alien, convey and assure unto the said Montreal Mining Company and assigns for ever, all those parcels or tracts of land, situate, lying and being at Cape Mamainse, on the east shore of Lake Superior, in Our said Province, containing by admeasurement six thousand four hundred acres, be the same more or less, of which said parcel or tract of land the front angles have been marked and established by Provincial Surveyor Albert Pellew Salter, and the boundaries of which are as follows: that is to say: commencing where a post has been planted by the said Provincial Surveyor, Albert Pellew Salter, at the water's edge of the east shore of Lake Superior, in or near the parallel of north latitude fortyseven degrees two minutes fifty seconds, and west longitude eighty-five degrees by Captain Bayfield's chart of the said Lake: thence north seventythree degrees east three hundred and five chains thirteen links, more or less, so as to include with the two islands nearest to the shore and in front of the tract an area of ten square miles: thence south seventeen degrees east one hundred and sixty chains: thence south seventy-three degrees west four hundred and thirty-five chains twenty-seven links, more or less, to where a post has been planted by the aforesaid Surveyor at the water's edge of Lake Superior: thence northerly, following the same to the place of beginning, together with the two islands in front of the said tract hereby granted, nearest to the shore, containing six thousand four hundred acres, more or less, reserving free access to the shore of the Lake

for all vessels, boats and persons, and subject to the further reservation and condition that any roads deemed necessary may be, under the authority and direction of the Executive Government, laid out, opened and dedicated to and for the use of Her Majesty's subjects, over and

across the lands hereby granted.

To have and to hold the said parcel or tract of land hereby granted, conveyed and assured, unto the said Montreal Mining Company and assigns for ever; saving, excepting and reserving, nevertheless, unto Us, Our heirs and successors, the tree uses, passage and enjoyment of, in, over and upon all navigable waters that shall or may be hereafter found on or under, or be flowing through or upon any part of the said parcel or tract of land hereby granted as aforesaid.

Given under the great seal of Our Province of Canada: Witness Our trusty and well-beloved Sir Edmund Walker Head, Baronet, Governor-General of British North America, and Captain-General and Governorin-Chief in and over Our Provinces of Canada, Nova Scotia, New Brunswick, and the Island of Prince Edward, and Vice-Admiral of the same, &c. &c., at Toronto, this thirteenth day of September, in the year of our Lord one thousand eight hundred and fifty-six, and in the twentieth year of Our reign.

By command of His Excellency in Conneil.

E. A. MEREDITH,

JOSEPH CAUCHON,

Assistant Secretary. Des. No. 19, Mining.

Commissioner of Crown Lands.

H. J. J.

#### [L. S.]

# PROVINCE OF CANADA.

EDMUND HEAD.

VICTORIA, by the grace of God, of the United Kingdom of Great Britain and Ireland, Queen, Defender of the Faith.

To all to whom these presents shall come, Greeting:

WHEREAS the Montreal Mining Company have contracted and agreed to and with Our Commissioner for the sale of Our Crown Lands, duly authorized by Us in this behalf, for the absolute purchase, at and for the price and sum of four hundred and eighty pounds of lawful money of Our said Province, of the lands and tenements hereinafter mentioned and described, of which We are seized in right of Our Crown.

Now know ye, that in consideration of the said sum of four hundred and eighty pounds, by the said Montreal Mining Company to Our said Commissioner of Crown Lands in hand well and truly paid to Our use, at or before the sealing of these Our Letters Patent, We have granted, sold, aliened, conveyed and assured, and by these presents do grant, sell, alien,

convey and assure unto the said Montreal Mining Company and assigns ider the for ever all that parcel or tract of land situate, lying and being on the , opened east shore of Lake Superior, near Cape Mamainse, in Our said Province, ver and containing by admeasurement four thousand eight hundred acres, be the same more or less; which said parcel or tract of land may be otherwise granted. known as follows: that is to say: being composed of all that parcel of ny and land situate near Cape Mamainse, on the east shore of Lake Superior, one nto Us. of the front angles of which has been marked and e-tablished by Provincial in, over Surveyor Albert Pellew Salter, and the boundaries of which are as follows: d on or that is to say: commencing where a post has been planted by the aforesaid or tract Provincial Surveyor, Albert Pellew Salter, at the water's edge of the east shore of Lake Superior, in or near the parallel of north latitude fortyss Our seven degrees fifty seconds, and west longitude eighty-five degrees, by vernor-Captain Bayfield's chart of the said lake; thence north, seventy-three rernordegrees east, two hundred chains; thence south, seventeen degrees east, two hundred and eighty-five chains, more or less, to the water's edge of Lake Superior; thence westerly and north-westerly, following the same, to the place of beginning: reserving free access to the shore of Lake Superior for all vessels, boats and persons, and subject to the further reservation and condition, that any roads deemed necessary may be, under the authority and direction of the Executive Government, laid out, opened

> To have and to hold the said parcel or tract of land hereby granted, conveyed and assured, unto the said Montreal Mining Company and their assigns for ever; saving, excepting and reserving, nevertheless, unto Us, Onr heirs and successors, the free uses, passage and enjoyment of, in, over and upon all navigable waters that shall or may be hereafter found on or under or be flowing through or upon any part of the said parcel or tract

> and dedicated to and for the use of Her Majesty's subjects, over and across

of land hereby granted as aforesaid.

the lands hereby granted.

Given under the Great Seal of Our Province of Canada: Witness Our trusty and well-beloved Sir Edmund Walker Head, Baronet, Governor-General of British North America, and Captain-General and Governorin-Chief in and over Our Provinces of Canada, Nova Scotia, New Brunswick and the Island of Prince Edward, and Vice-Admiral of the same, &c. &c. &c., at Toronto, this tenth day of October, in the year of our Lord one thousand eight hundred and fifty-six, and in the twentieth year of Our reign.

By command of His Excellency in Council.

E. A. MEREDITH, Assistant Secretary. JOSEPH CAUCHON,

Commissioner of Crown Lands.

Ref. No. 1.-Des. No. 20. H. J. J.

aid at ld,

ervation

New.

of the

in the

n the

Lands.

itain

reed

luly

the

Our

ind

red

'n,

#### [L. s.] PROVINCE OF CANADA.

EDMUND HEAD.

VICTORIA, by the grace of God, of the United Kingdom of Great Britain and Ireland, Queen, Defender of the Faith.

To all to whom these presents shall come, Greeting:

Whereas the Montreal Mining Company hath contracted and agreed to and with Our Commissioner for the sale of Our Crown Lands, duly authorized by Us in this behalf, for the absolute purchase, at and for the price and sum of six hundred and forty pounds of lawful money of Our said Prevince, of the lands and tenements hereinafter mentioned and described, of which We are seized in right of Our Crown.

Now know ye, that in consideration of the said sum of six hundred and forty pounds, by the said Montreal Mining Company to Our said Commissioner of Crown Lands in hand well and truly paid to Our use, at or before the sealing of these Our Letters Patent, We have granted, sold, aliened, conveyed and assured, and by these presents do grant, sell, alien, convey and assure unto the said Montreal Mining Company and assigns for ever, all those parcels or tracts of land situate, lying and being on the Simpson's Island in Lake Superior, in Our said Province, containing by admeasurement six thousand four hundred acres, be the same more or less, which said parcel or tract of land may be otherwise known as follows: that is to say: being composed of part of Simpson's Island in Lake Superior, being the south part of the said Island, that is to say: commencing at a cedar post with a pile of stones around it, placed by Provincial Surveyor John MacNaughton on the western coast of the Island aforesaid, in north latitude forty-eight degrees forty-six minutes seventeen seconds, and west longitude eighty-seven degrees fifty-six minutes forty seconds: thence running east, astronomically, three hundred and eighty-two chains fifty links, to the water's edge of Lake Superior on the east coast of the said island: thence along the same south-easterly, westerly, north-westerly and north-easterly to the place of beginning, together with the small islands adjacent, as shown in Mr. MacNaughton's plan of survey of record in the Department of Crown Lands, reserving free access to the shore of the Lake for all vessels, boats and persons; and subject to the further reservation and condition that any roads deemed necessary may be, under the authority and direction of the Executive Government, laid out, opened and dedicated to and for the use of Her Majesty's subjects, over and across the lands hereby granted.

To have and to hold the said parcel or tract of land hereby granted, conveyed and assured, unto the said Montreal Mining Company and assigns for ever; saving, excepting and reserving, nevertheless, unto Us, Our heirs and successors, the free uses, passage and enjoyment of, in, over

reat Britain

and agreed Lands, duly and for the ney of Our tioned and

x hundred Our said Our use, at nted, sold, sell, alien, ad assigns ng on the aining by more or mown as Island in s to say: laced by

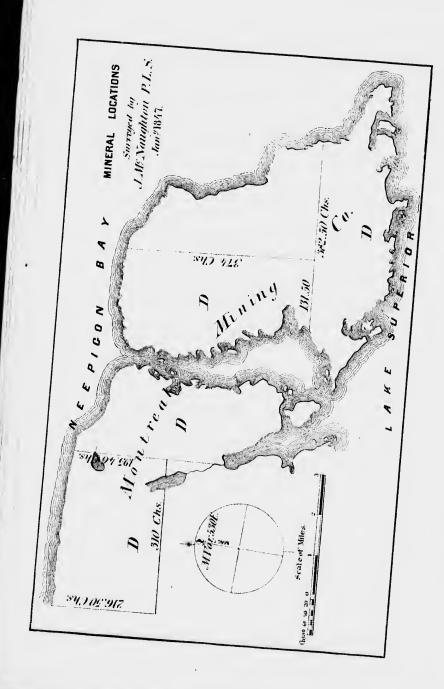
fifty-six undred erior on easterly, ginning, ghton's serving

st of the minutes

ersons; roads of the

or the anted. anted, y and

to Us,



and upon all navigable waters that shall or may be hereafter found on or under, or be flowing through or upon any part of the said parcel or tract

of land hereby granted as aforesaid.

Given under the Great Seal of our Province of Canada: Witness Onr trusty and well-beloved Sir Edmund Walker Head, Baronet, Governor-General of British North America, and Captain-General and Governor-in-Chief in and over Our Provinces of Canada, Nova Scotia, New Brunswick and the Island of Prince Edward, and Vice-Admiral of the same, &c. &c., at Toronto, this thirteenth day of September, in the year of our Lord one thousand eight hundred and fifty-six, and in the twentieth year of Our reign.

By command of His Excellency in Council.

E. A. MEREDITH,

JOSEPH CAUCHON,

Assistant Secretary.

Commissioner of Crown Lands.

Des. No. 16, Mining. H. J. J.

[L. S.]

#### PROVINCE OF CANADA.

EDMUND HEAD.

VICTORIA, by the grace of God, of the United Kingdom of Great Britain and Ireland, Queen, Defender of the Faith.

To all to whom these presents shall come, Greeting:

Whereas the Montreal Mining Company hath contracted and agreed to and with Our Commissioner for the sale of Crown Lands, duly authorized by Us in this behalf, for the absolute purchase, at and for the price and sum of six hundred and forty pounds of lawful money of Our said Province, of the lands and tenements hereinafter mentioned and described, of which We are seized in right of Our Crown.

Now know ye, that in consideration of the said sum of six hundred and forty pounds, by the said Montreal Mining Company to Our said Commissioner of Crown Lands in hand well and truly paid to Our use, at or before the sealing of these Our Letters Patent, We have granted, sold, aliened, conveyed and assured, and by these presents do grant, sell, alien, convey and assure unto the said Montreal Mining Company and assigns for ever, all that parcel or tract of land situate, lying and being on the Simpson Island, in Lake Superior, in Our said Province, containing by admeasurement six thousand four hundred acres, be the same more or less; which said parcel or tract of land may be otherwise known as follows: that is to say: being composed of the north-west part of Simpson's Island, in Lake Superior: that is to say: commencing at a cedar post with a pile of stones around it, placed by Provincial Surveyor John NacNaughton on the western coast of the said Island, in north latitude forty-eight degrees six-

aı pı

d€

fo

sic

co fo Is

le

th

St

by

M

m

sa 80 to

M

th

to

m

co ลท

U

on

teen minutes seventeen seconds, and west longitude eighty-seven degrees fifty-six minutes forty seconds; thence running east, astronomically, one hundred and thirty-one chains fifty links; thence north three hundred and seventy-four chains, more or less, to the water's edge of Neepigon Bay; thence westerly and southerly, along the water's edge of the said bay, and of the strait running between Simpson's Island and Isle St. Ignace to the place of beginning; together with the small islands adjacent, as shown in Mr. MacNaughton's plan of survey of record in the Crown Land Department: reserving free access to the shores of the bay and straits aforesaid for all vessels, boats and persons; and subject to the further reservation and condition, that any roads deemed necessary may be, under the authority and direction of the Executive Government, laid out, opened and dedicated to and for the use of Her Majesty's subjects, over and across

To have and to hold the said parcel or tract of land hereby granted, conveyed and assured unto the said Montreal Mining Company and assigns for ever; saving, excepting and reserving, nevertheless, unto Us, Our heirs and successors, the free uses, passage and enjoyment of, in, over and upon all navigable waters that shall or may be hereafter found on or under or be flowing through or upon any part of the said parcel or tract of land hereby granted as aforesaid.

Given under the Great Seal of Our Province of Canada: Witness Our trusty and well-beloved Sir Edmund Walker Head, Baronet, Governor-General of British North America, and Captain-General and Governorin-Chief in and over our Provinces of Canada, Nova Scotia, New Brunswick and the Island of Prince Edward, and Vice-Admiral of the same, &c. &c. &c., at Toronto, this thirteenth day of September, in the year of our Lord one thousand eight hundred and fifty-six, and in the

By command of His Excellency in Council.

E. A. MEREDITH, Assistant Secretary. Des. No. 17, Mining. H. J. J.

JOSEPH CAUCHON, Commissioner of Crown Lands.

[L. S.] PROVINCE OF CANADA. EDMUND HEAD.

VICTORIA, by the grace of God, of the United Kingdom of Great Britain and Ireland, Queen, Defender of the Faith. To all to whom these presents shall come, Greeting:

WHEREAS the Montreal Mining Company hath contracted and agreed to and with Our Commissioner for the sale of Our Crown Lands, duly

ghty-seven degrees stronomically, one three hundred and of Neepigon Bay; the said bay, and St. Ignace to the cent, as shown in vn Land Departstraits aforesaid ther reservation be, under the aid out, opened

ereby granted, Company and cless, unto Us, ent of, in, over er found on or arcel or tract

over and across

Witness Our et, Governor-d Governor-Scotia, New miral of the aber, in the and in the

Crown Lands.

t Britain

l agreed ds, duly authorized by Us in this behalf, for the absolute purchase, at and for the price and sum of six hundred and forty pounds of lawful money of Our said Province, of the lands and tenements hereinafter mentioned and described, of which we are seized in right of Our Crown.

Now know ye, that in consideration of the said sum of six hundred and forty pounds, by the said Montreal Mining Company to Our said Commissioner of Crown Lands in hand well and truly paid to Our use at or before the sealing of these Our Letters Patent, We have granted, sold, aliened, conveyed and assured, and by these presents do grant, sell, alien, convey and assure unto the said Montreal Mining Company and assigns for ever, all those parcels or tracts of land situate, lying and being on the Island of St. Ignace, in Lake Superior, in Our said Province, containing by admeasurement six thousand four hundred acres, be the same more or less, which said pareel or tract of land may be otherwise known as follows: that is to say: being composed of the easterly part of the said Island of St. Ignace, the front angles of which have been marked and established by Provincial Surveyor MacNaughton, and the boundaries whereof are as follows, that is to say: eommencing at a cedar post, about six inches square, with a pile of stones around it, placed by Provincial Surveyor MacNaughton, near the northern extremity of a large bay of the shore of the Isle St. Ignace, in north latitude forty-eight degrees forty-seven minutes forty seconds, and west longitude eighty-eight degrees two minutes: thence running north, astronomically, three hundred and fifteen chains forty-six links to the water's edge of the north coast of the said Isle St. Ignace: thence along the water's edge thereof in an easterly, sontherly, westerly and northerly direction to the place of beginning; together with the small islands in front of the location, as shown in Mr. MacNaughton's plan of survey of record in the Department of Crown Lands; reserving free access to the shore of the land above described and the islands in front thereof for all vessels, boats and persons, and subject to the further reservation and condition, that any roads deemed necessary may be, under the authority and direction of the Executive Government, laid out, opened and dedicated to and for the use of Her Majesty's subjects over and across the lands hereby granted.

To have and to hold the said parcel or tract of land hereby granted, conveyed and assured unto the said Montreal Mining Company, heirs, and assigns for ever; saving, excepting and reserving, nevertheless, unto Us, Our heirs and successors, the free uses, passage and enjoyment of, in, over and upon all navigable waters that shall or may be hereafter found on or under, or be flowing through or upon any part of the said parcel or tract of land hereby granted as aforesaid.

Given under the Great Seal of Our Province of Canada: Witness Our trusty and well-beloved Sir Edmund Walker Head, Baronet, Governor-

General of British North America, and Captain-General and Governorin-Chief in and over Our Provinces of Canada, Nova Scotia, New Brunswick and the Island of Prince Edward, and Vice-Admiral of the same, &c. &c. &c., at Toronto, this thirteenth day of September, in the year of our Lord one thousand eight hundred and fitty-six, and in the

By command of His Excellency in Conneil.

E. A. MEREDITH, Assistant Secretary.

JOSEPH CAUCHON,

Des. No. 9, Mining.

II. J. J.

Commissioner of Crown Lands.

[L. S.]

# PROVINCE OF CANADA.

EDMUND HEAD.

VICTORIA, by the grace of God, of the United Kingdom of Great Britain and Ireland, Queen, Defender of the Faith.

To all to whom these presents shall come, Greeting:

Whereas the Montreal Mining Company hath contracted and agreed to and with Our Commissioner for the sale of Our Crown Lands, duly authorized by Us in this behalf, for the absolute purchase, at and for the price and sum of six hundred and forty pounds of lawful money of Our said Province, of the lands and tenements hereinafter mentioned and described, of which We are seized in right of Our Crown.

Now know ye, that in consideration of the said sum of six hundred and forty pounds, by the said Montreal Mining Company to Our said Commissioner of Crown Lands in hand well and truly paid to Our use, at or before the sealing of these Our Letters Patent, We have granted, sold, aliened, conveyed and assured, and by these presents do grant, sell, alien, convey and assure, unto the said Montreal Mining Company and assigns, for ever, all that parcel or tract of land, situate, lying and being, on the Island of St. Ignace, in Lake Superior, in Our said Province, containing by admeasurement six thousand four hundred acres, be the same more or less, of which said parcel or tract of land may be otherwise known as follows: that is to say: the front angles have been marked and established by Provincial Surveyor John MacNaughton, and the boundaries whereof are as follows: that is to say: commencing at a cedar post, with a pile of stones about it, placed by the aforesaid Provincial Surveyor, at the south-east angle of the tract or parcel of land hereby granted, in north latitude forty-eight degrees forty-nine minutes, and west longitude eighty-eight degrees two minutes, by Captain Bayfield's chart: thence running west, astronomically, three hundred and ten chains, more or less, so as to include an area of ten square miles; thence north

eneral and Governor-Nova Scotia, New Vice-Admiral of the of September, in the fifty-six, and in the

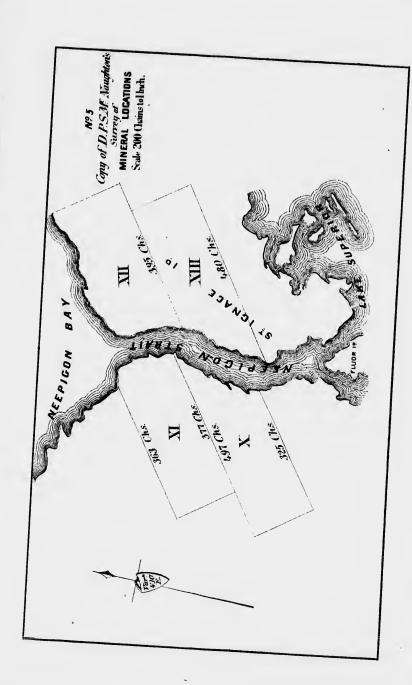
ncil. Cauchon, nissioner of Crown Lands.

ı of Great Britain th.

neted and agreed Dwn Lands, duly ie, at and for the il money of Our mentioned and

of six hundred ny to Our said aid to Our use, have granted, do grant, sell, Company and ng and being, said Province, acres, be the be otherwise marked and nd the boung at a cedar l Provincial land hereby inutes, and n Bayfield's ten chains,

ence north .



of ear of per ro.

co an Us ov on or

tru
Go
inwie
&c
our
yea

[L.

to autipric said des

two hundred and sixteen chains fifty links, more or less, to Neepigon Bay; thence easterly, along the water's edge thereof, to the western limit of the lands granted to the said Montreal Mining Company, at the easterly part of the said Isle of St. Ignace; thence south, astronomically, one hundred and ninety-five chains forty links, more or less, to the place of beginning; reserving free access to the shore for all vessels, boats and persons, and subject to the further reservation and condition, that any roads deemed necessary may be, under the authority and direction of the Executive Government, laid out, opened and dedicated to and for the use of Her Majesty's subjects, over and across the lands hereby granted.

To have and to hold the said parcel or tract of land hereby granted, conveyed and assured, unto the said Montreal Mining Company, heirs and assigns, for ever, saving, excepting and reserving, nevertheless, unto Us, Our heirs and successors, the free uses, passage and enjoyment of, in, over and upon, all navigable waters that shall or may be hereafter found on or under, or be flowing through or upon, any part of the said parcel

or tract of land hereby granted as aforesaid.

Given under the Great Seal of Our Province of Canada: Witness Our trusty and well-beloved Sir Edmund Walker Head, Baronet, Governor-General of British North America, and Captain-General and Governor-in-Chief in and over Our Provinces of Canada, Nova Scotia, New Brunswick, and the Island of Prince Edward, and Vice-Admiral of the same, &c. &c. &c., at Toronto, this thirteenth day of September, in the year of our Lord one thousand eight hundred and fifty-six, and in the twentieth year of Our reign.

By command of His Excellency in Council.

E. A. MEREDITH,

Assistant Secretary.

Joseph Cauchon,

Commissioner of Crown Lands.

Des. No. 10, Mining. H. J. J.

### [L. s.] PROVINCE OF ONTARIO.

EDMUND HEAD.

VICTORIA, by the grace of God, of the United Kingdom of Great Britain and Ireland, Queen, Defender of the Faith.

To all to whom these presents shall come, Greeting:

Whereas the Montreal Mining Company hath contracted and agreed to and with Our Commissioner for the sale of Our Crown Lands, duly authorized by us in this behalf, for the absolute purchase, at and for the price and sum of six hundred and forty pounds of lawful money of Our said Province, of the lands and tenements hereinafter mentioned and described, of which We are seized in right of Our vn.

I

C

1

fc

вi

tl

aı

al

88

th

th

wi

de

lo C٤

Now know ye, that in consideration of the said sum of six hundred and forty pounds, by the said Montreal Mining Company to Our said Commissioner of Crown Lands in hand well and truly paid to Our use, at or before the sealing of these Our Letters Patent, We have granted, sold, aliened, conveyed and assured, and by these presents do grant, sell, alien, convey and assure unto the said Montreal Mining Company, and assigns for ever, all that parcel or tract of land, situate, lying and being on the Island of St. Ignace, in Lake Superior, in Our said Province, containing by admeasurement six thousand four hundred acres, be the same more or less; which said parcel or tract of land may be otherwise known as follows: that is to say: being composed of part of the Island of St. Ignace, in Luke Superior, the front angles of which have been marked and established by Provincial Surveyor John MacNaughton, and the boundaries whereof are as follows: that is to say: commencing at a cedar post about eight inches square, with three angular pieces of black rock around it, placed by the aforesaid Provincial Surveyor, on the north-east shore of Neepigon Strait, in north latitude forty-eight degrees forty-six minutes thirty-seconds, and west longitude eighty-eight degrees eighteen minutes thirty-five seconds, by Captain Bayfield's chart: thence running north fifty-five degrees east, astronomically, three hundred and twentyfour chains, more or less, so as to include an area of ten square miles: thence south thirty-five degrees east one hundred and sixty chains: thence south fifty-five degrees west four hundred and eighty chains, more or less, to the water's edge of Neepigon Straits, at a cedar post about five inches in diameter, with some stones piled around it, placed by the said Provincial Surveyor MacNaughton: thence northerly, along the water's edge, to the place of beginning, as shown in Mr. MacNaughton's plan of survey of record in the Crown Land Department; reserving free access to the shore for all vessels, boats and persons, and subject to the further reservation and condition, that any roads deemed necessary may be, under the authority and direction of the Executive Government, laid out, opened and dedicated to the use of Her Majesty's subjects, over and across the lands hereby granted.

To have and to hold the said parcel or tract of land, hereby granted, conveyed and assured unto the said Montreal Mining Company, and assigns for ever, saving, excepting and reserving, nevertheless, unto Us, Our heirs and successors, the free uses, passage and enjoyment of, in, over and upon all navigable waters that shall or may be hereafter found on or under, or be flowing through or upon any part of the said parcel or tract of land hereby granted as aforesaid.

Given under the Great Seal of Our Province of Canada: Witness Our trusty and well-beloved Sir Edmund Walker Head, Baronet, Governor-General of British North America, and Captain-General and Governorsum of six hundred ompany to Our said y paid to Our use, at e have granted, sold, do grant, sell, alien, ompany, and assigns ig and being on the Province, containing bo the same more therwise known as the Island of St. have been marked laughton, and the nencing at a cedar ces of black rock on the north-east degrees forty-six degrees eighteen thence running

l eighty chains, at a cedar post ound it, placed once northerly, shown in Mr.
Land Departs and persons, hat any roads ection of the he use of Her l.

red and twenty-

en square miles:

d sixty chains:

reby granted, ompany, and ess, unto Us, at of, in, over found on or reel or tract

Vitness Our Governor-Governorin-Chief in and over Our Provinces of Canada, Nova Scotia, New Brunswick and the Island of Prince Edward, and Vice-Admiral of the same, &c. &c. &c., at Toronto, this thirteenth day of September, in the year of our Lord one thousand eight hundred and fifty-six, and in the twentieth year of Our reign.

By command of His Excellency in Council.

E. A. MEREDITH,

Assistant Secretary.

JOSEPH CAUCHON, Commissioner of Crown Lande.

Des. No. 13, Mining. II, J. J.

#### [L. S.] PROVINCE OF CANADA.

EDMUND HEAD.

VICTORIA, by the grace of God, of the United Kingdom of Great Britain and Ireland, Queen, Defender of the Faith.

To all to whom these presents shall come, Greeting:

Whereas the Montreal Mining Company hath contracted and agreed to and with Our Commissioner for the sale of Our Crown Lands, duly authorized by us in this behalf, for the absolute purchase, at and for the price and sum of six hundred and forty pounds of lawful money of Our said Province, of the lands and tenements hereinafter mentioned and described, of which We are seized in right of Our Crown.

Now know ye, that in consideration of the said sum of six hundred and forty pounds, by the said Montreal Mining Company to Our said Commissioner of Crown Lands in hand well and truly paid to Our use, at or before the sealing of these Our Letters Patent, We have granted, sold, aliened, conveyed and assured, and by these presents do grant, sell, alien, convey and assure unto the said Montreal Mining Company and assigns for ever, all that parcel or tract of land situate, lying and being on the Island of St. Ignace, in Lake Superior, in Our said Province, containing by admeasurement six thousand tour hundred acres, be the same more or less; which said parcel or tract of land may be otherwise known as follows: that is to say: being composed of part of the Island of St. Ignace, in Lake Superior, the front angles of which have been marked and established by Provincial Surveyor John Mac Naughton, and the boundaries whereof are as follows: that is to say: commencing at a cedar post about eight inches square, with three angular pieces of black rock around it, placed by the aforesaid deputy surveyor, on the north-east shore of Neepigon Straits, in north latitude forty-eight degrees forty-six minutes thirty seconds, and west longitude eighty-eight degrees eighteen minutes thirty-five seconds, by Captain Bayfield's chart: thence running north fifty-five degrees east, astronomically, three hundred and ninety-five chains more or less, so as to

include an area of ten square miles; thence north, thirty-five degrees west, one han 'red and ninety chains, more or less, to the southerly shore of Neepigon Bay; thence south-westerly, along the water's edge of the said Bay and Strait, to the place of beginning, as shown on Mr. MacNaughton's plam of survey of record in the Crown Land Department; reserving free access to the shore for all vessels, bonts and persons; and subject to the further reservation and condition, that any roads deemed necessary may be, under the authority and direction of the Executive Government, laid out, opened and dedicated to and for the use of Her Majesty's subjects, over and across the lands hereby granted.

To have and to hold the said parcel or tract of land hereby granted, conveyed and assured unto the Montreal Mining Company and assigns for ever; saving, excepting and reserving, nevertheless, unto Us, Our heirs and successors, the free uses, passage and enjoyment of, in, over and upon all navigable waters that shall or may be hereafter found on or under or be flowing through or upon any part of the said parcel or tract of land hereby granted as aforesaid.

Given under the Great Seal of Our Province of Canada: Witness, Our the Sty and well-beloved Sir Edmund Walker Head, Baronet, Governor-General of British North America, and Captain-General and Governor-in-Chief in and over Our Provinces of Canada, Nova Scotia, New Brunswick and the Island of Prince Edward, and Vice-Admiral of the same, &c. &c., at Toronto, this thirteenth day of September, in the year of our Lord one thousand eight hundred and fifty-six, and in the twentieth year of Our reign.

By command of His Excellency in Council.

E. A. MEREDITH,

Assistant Secretary.

JOSEPH CAUCHON,

Commissioner of Crown Lands.

ŀ

c

f

11

8

16

11

tl

e

tl

tl

d

n

tl

fi

tl

in S

aı

M

re

SU

no G

M

ve

fo

an

up

ur

of

tri

in Br

Des. No. 14, Mining. H. J. J.

#### [L. s.]

## PROVINCE OF CANADA.

EDMUND HEAD.

VICTORIA, by the grace of God of the United Kingdom of Great Britain and Ireland, Queen, Defender of the Faith.

To all to whom these presents shall come, Greeting:

WHEREAS the Mon and Mining Company hath contracted and agreed to and with Our Company hath contracted and agreed authorized by Us in this behalf for the absolute purchase, at and for the price and sum of six hands and forty pounds of lawful money of Our said Province, of the lands and tenements hereinafter mentioned and described, of which We are seized in right of Our Crown.

ty-five degrees contherly shore r's edge of the hown on Mr. Land Departs and persons; roads deemed the Executive he use of Her

reby granted,
y and assigns
Us, Our heirs
ver and upon
n or under or
tract of land

Witness, Our t, Governor-Governor-inv Brunswick e same, &c. year of our entieth year

Crown Lands.

at Britain

and agreed ands, duly and for the ey of Our oned and

Now know ye, that in consideration of the said sum of six hundred and forty pounds, by the said Montreal Mining Company to Our said Commissioner of Crown Lands in hand well and truly paid to Our use, at or before the sealing of these Our Letters Patent, We have granted, sold, aliened, conveyed and assured, and by these presents do grant, sell, alien, convey and assure unto the said Montreal Mining Company and assigns for ever, all that parcel or tract of land situate, lying and being on the northern shore of Lake Superior, in Our said Province, containing by admeasurement six thousand four hundred neres, be the same more or less; of which said parcel or tract of land the front angles have been marked and established by Provincial Surveyor John MacNaughton, and the boundaries whereof are as follows: that is to say: commencing at a cedar post about seven inches square, with three boulders around it, placed by the Provincial Surveyor aforesaid on the western shore of Neepigon Strait, in north latitude forty-eight degrees forty-six minutes thirty seconds, and west longitude eighty-eight degrees nineteen minutes thirty seconds, by Captain Bayfield's chart: thence running south fifty-five degrees west, astronomically, three hundred and seventy-seven chains, more or less, so as to include an area of ten square miles: thence north thirty-five degrees west one hundred and sixty chains: thence north fiftyfive degrees east three hundred and sixty-three chains, more or less, to the south-west shore of Neepigon Bay, at a spruce post about eight inches square, supported by a pile of stones placed by the said Provincial Surveyor MacNanghton: thence along the water's edge of the said Bay and Strait south-easterly to the place of beginning, as shown by Mr. MacNaughton's plan of survey of record in the Crown Land Department; reserving free access to the shore for all vessels, boats and persons; and subject to the further reservation and condition, that any roads deemed necessary may be, under the authority and direction of the Executive Government, laid out, opened and dedicated to and for the use of Her Majesty's subjects, over and across the lands hereby granted.

To have and to hold the said parcel or tract of land, hereby granted, conveyed and assured unto the said Montreal Mining Company and assigns for ever; saving, excepting and reserving, nevertheless, unto Us, Our heirs and successors, the free uses, passage and enjoyment of, in, over and upon all navigable waters, that shall or may be hereafter found on or under, or be flowing through or upon any part of the said parcel or tract

of land hereby granted as aforesaid.

Given under the Great Seal of Our Province of Canada: Witness Our trusty and well-beloved Sir Edmund Walker Head, Baronet, Governor-General of British North America, and Captain General and Governor in Chief in and over Our Provinces of Canada, Nova Scotia, New Brunswick and the Island of Prince Edward, and Vice-Admiral of the

same, &c. &c. &c., at Toronto, this thirteenth day of September, in the year of our Lord one thousand eight hundred and fifty-six, and in the twentieth year of Our reign.

By command of His Excellency in Council.

E. A. MEREDITH, Assistant Secretary.

JOSEPH CAUCHON, Commissioner of Crown Lands.

Des. No. 11, Mining. H. J. J.

[L. S.]

### PROVINCE OF CANADA.

EDMUND HEAD.

VICTORIA, by the grace of God, of the United Kingdom of Great Britain and Ireland, Queen, Defender of the Faith.

To all to whom these presents shall come, Greeting:

WHEREAS the Montreal Mining Company hath contracted and agreed to and with Our Commissioner for the sale of Our Crown Lands, duly authorized by Us in this behalf, for the absolute purchase, at and for the price and sum of six hundred and forty pounds of lawful money of Our said Province, of the lands and tenements hereinafter mentioned and described, of which We are seized in right of Our Crown.

Now know ye, that in consideration of the said sum of six hundred and forty pounds, by the said Montreal Mining Company to Our said Commissioner of Crown Lands in hand well and truly paid to Our use, at or before the sealing of these Our Letters Patent, We have granted, sold, aliened, conveyed and assured, and by these presents do grant, sell, alien, convey and assure, unto the said Montreal Mining Company and assigns, for ever, all that parcel or fract of land, situate, lying and being, on the northern shore of Lake Superior, in Our said Province, containing by admeasurement six thousand four hundred acres, be the same more or less; of which said parcel or tract of land, the front angles have been marked and established by Provincial Surveyor MacNaughton, and the boundaries whereof are as follows: that is to say: commencing at a cedar post about seven inches square, with three boulders round it, placed by the aforesaid Provincial Surveyor on the western shore of Neepigon Strait, in north latitude forty-eight degrees forty-six minutes thirty-five seconds, and west longitude eighty-eight degrees nineteen minutes thirty seconds, by Captain Bayfield's chart; thence running south fifty-five degrees west, astronomically, four hundred and ninety-seven chains, more or less, so as to include an area of ten square miles; thence south thirty-five degrees east one hundred and sixty chains; thence north fifty-five degrees east three hundred and twenty-five chains, more or less, to the water's edge of Neepigon Strait, at a cedar post supported by a pile of stones,

eptember, in the

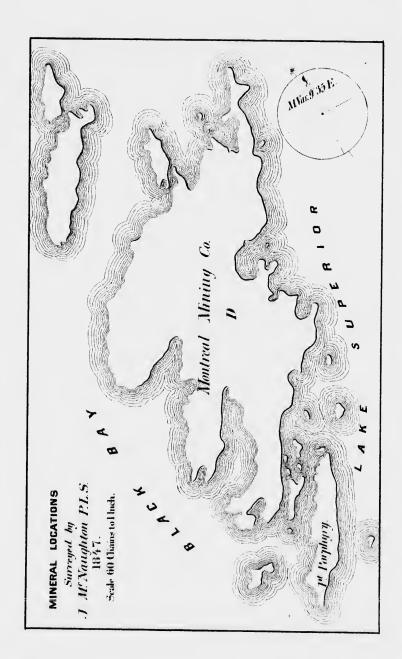
N, of Crown Lands.

Great Britain

ed and agreed a Lands, duly at and for the aoney of Our entioned and

six hundred to Our said o Our use, at ranted, sold, t, sell, alien, and assigns, eing, on the ntaining by me more or have been on, and the g at a cedar placed by Neepigon s thirty-five nutes thirty five degrees ore or less, thirty-five ive degrees the water's

of stones,



I

to a p or a

a

placed by the said Provincial Surveyor MacNaughton; thence northerly, along the water's edge, to the place of beginning, as shown by Mr. MacNaughton's plan of survey of record in the Crown Land Department; reserving free access to the shore for all vessels, boats and persons; and subject to the further reservation and condition, that any roads deemed necessary may be, under the authority and direction of the Executive Government, laid out, opened and dedicated to and for the use of Her Majesty's subjects, over and across the lands hereby granted.

To have and to hold the said parcel or tract of land hereby granted, eonveyed and assured, unto the said Montreal Mining Company and assigns, for ever; saving, excepting and reserving, nevertheless, unto Us, Our heirs and successors, the free uses, passage and enjoyment of, in, over and upon, all navigable waters that shall or may be hereafter found on or mader, or be flowing through or upon, any part of the said parcel or

tract of land hereby granted as aforesaid.

Given under the Great Seal of Our Province of Canada: Witness Our trusty and well-beloved Sir Edmund Walker Head, Baronet, Governor-General of British North America, and Captain-General and Governor, in-Chief in and over Our Provinces of Canada, Nova Scotia, New Brunswick and the Island of Prince Edward, and Vice-Admiral of the same, &c. &c. &c., at Toronto, this thirteenth day of September, in the year of our Lord one thousand eight hundred and fifty-six, and in the twentieth year of Our reign.

By command of his Excellency in Council.

E. A. MEREDITH,
Assistant Secretary.

JOSEPH CAUCHON,

Des. No. 12, Mining. H. J. J. Commissioner of Crown Lands,

#### [L. s.]

#### PROVINCE OF CANADA.

EDMUND HEAD.

VICTORIA, by the grace of God, of the United Kingdom of Great Britain and Ireland, Queen, Defender of the Faith.

To all to whom these presents shall come, Greeting:

WHEREAS the Montreal Mining Company hath contracted and agreed to and with Our Commissioner for the sale of Our Crown Lands, duly authorized by Us in this behalf, for the absolute purchase, at and for the price and sum of five hundred and twenty-three pounds of lawful money of Our said Province, of the lands and tenements hereinafter mentioned and described, of which We are seized in right of Our Crown.

Now know ye, that in consideration of the said sum of five hundred and twenty-three pounds, by the said Montreal Mining Company to Our said Commissioner of Crown Lands in hand well and truly paid to Our

use, at or before the sealing of these Our Letters Patent, We have granted, sold, aliened, conveyed and assured, and by these presents do grant. sell, alien, convey and assure unto the said Montreal Mining Company and assigns for ever, all those parcels or tracts of land situate, lying and being in Lake Superior, in Our said Province, containing by admeasurement five thousand two hundred and thirty acres, be the same more or less; which said parcel or tract of land may be otherwise known as follows: that is to say: being composed of a group of islands lying at the entrance of Black Bay in Lake Superior, between forty-eight degrees twenty minutes thirty seconds and forty-eight degrees twenty-six minutes fifty seconds north latitude, and eighty-eight degrees forty-seven minutes and eighty-eight degrees fifty-two minutes west longitude, by Captain Bayfield's chart, as shown on Licensed Provincial Surveyor John MacNanghton's plan of survey of record in the Crown Land Department, reserving free access to the shores of the said islands for all vessels, boats and persons.

To have and to hold the said parcel or tract of land hereby granted, conveyed and assured unto the said Montreal Mining Company, heirs and assigns for ever; saving, excepting and reserving, nevertheless, unto Us, Our heirs and successors, the free uses, passage and enjoyment of, in, over and upon all navigable waters that shall or may be hereafter found on or under, or be flowing through or upon any part of the said parcel or tract of land hereby granted as aforesaid.

Given under the Great Seal of Our Province of Canada: Witness Our trusty and well-beloved Sir Edmund Walker Head, Baronet, Governor-General of British North America, and Captain-General and Governor-in-Chief in and over Our Province of Canada, Nova Scotia, New Brunswick, and the Island of Prince Edward, and Vice-Admiral of the same, &c. &c., at Toronto, this thirteenth day of September, in the year of our Lord one thousand eight hundred and fifty-six, and in the twentieth year of Our reign.

By command of His Excellency in Council.

E. A. MEREDITH,

Assistant Secretary.

JOSEPH CAUCHON,

Commissioner of Crown Lands.

Des. No. 6, Mining. H. J. J.

[L.s.]

#### PROVINCE OF CANADA.

EDMUND HEAD.

VICTORIA, by the grace of God, of the United Kingdom of Great Britain and Ireland, Queen, Defender of the Faith.

To all to whom these presents shall come, Greeting:

WHEREAS the Montreal Mining Company hath contracted and agreed to and with Our Commissioner for the sale of Our Crown Lands, duly

we have granted, presents do grant, Mining Company situate, lying and hing by admeasure-the same more or herwise known as islands lying at the forty-eight degrees twenty-six minutes orty-seven minutes itude, by Captain I Surveyor John win Land Departands for all vessels,

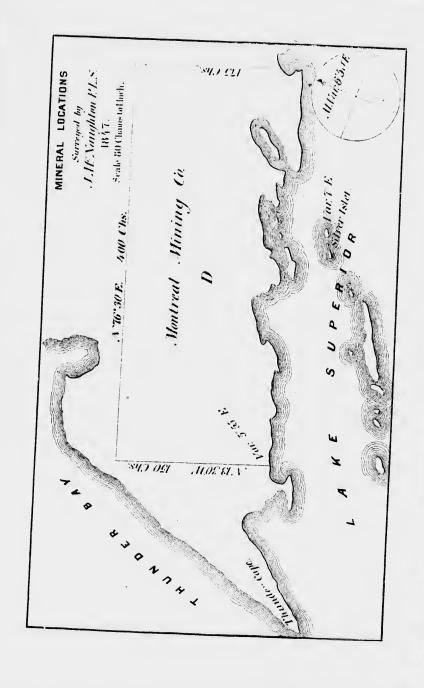
d hereby granted, g Company, heirs nevertheless, unto l enjoyment of, in, be hereafter found? the said parcel or

ada: Witness Our faronet, Governorral and Governortotia, New Brunsniral of the same, ther, in the year of l in the twentieth

UCHON, ssioner of Crown Lands.

n of Great Britai**n** .ith.

tracted and agreed Frown Lands, duly



is a control of the c

as O

authorized by Us in this behalf, for the absolute purchase, at and for the price and sum of six hundred and forty pounds of lawful money of Our said Province, of the lands and tenements hereinafter mentioned and

described, of which We are seized in right of Our Crown.

Now know ye, that in consideration of the said sum of six hundred and forty pounds, by the said Montreal Mining Company to Our said Commissioner of Crown Lands in hand well and truly paid to Our use, at or before the scaling of these Our Letters Patent, We have granted, sold, aliened, conveyed and assured, and by these presents do grant, sell, alien, convey and assure unto the said Montreal Mining Company and assigns for ever, all those parcels or tracts of land situate, lying and being on the northern shore of Lake Superior, in Our said Province, containing by admeasurement six thousand four hundred acres, be the same more or less; of which said parcel or tract of land the front angles have been marked and established by Provincial Surveyor John MacNaughton, and the boundaries whereof are as follows: that is to say: commencing at a cedar post about five inches square, supported by three syenite boulders, placed by Provincial Surveyor MacNaughton, on the north-west shore of Lake Superior, in north latitude forty-eight degrees nineteen minutes forty-eight seconds, and west longitude eighty-nine degrees seven minutes, by Captain Bayfield's chart; theuce north thirteen degrees thirty minutes west, astronomically, one hundred and fifty-four chains, more or less, so with the small islands in front of the lands herein described as shown on Mr. MacNaughton's plan of survey of record in the Department of Crown Lands to include an area of ten square miles; thence north seventysix degrees thirty minutes east four hundred chains; thence south thirteen degrees thirty minutes east one hundred and seventy-five chains, more or less, to a cedar post about six inches square, with a pile of stones around it, placed by Mr. MacNaughton on the north shore of Lake Superior; thence along the water's edge thereof to the place of beginning: together with the islands in front thereof as above described, and as shown in the before mentioned plan of Provincial Surveyor MacNaughton; reserving free access to the shore of the lake both main land and islands for all vessels, boats, and persons; and subject to the further reservation and condition, that any roads deemed necessary may be, under the authority and direction of the Executive Government, laid out, opened and dedicated to and for the use of Her Majesty's subjects, over and across the lands hereby granted.

To have and to hold the said parcel or tract of land hereby granted, conveyed and assured unto the said Montreal Mining Company and assigns for ever; saving, excepting and reserving, nevertheless, unto Us, Our heirs and successors, the free uses, passage and enjoyment of, in, over and upon all navigable waters that shall or may be hereafter found on or under, or be flowing through or upon any part of the said parcel or tract

of land hereby granted as aforesuid

Given under the Great Seal of Our Province of Canada: Witness Our trusty and well beloved Sir Edmund Walker Head, Baronet, Governor General of British North America, and Captain-General and Governor-in-Chief in and over Our Provinces of Canada, Nova Scotia, New Brunswick and the Island of Prince Edward, and Vice-Admiral of the same, &c. &c. &c., at Toronto, this tenth day of September, in the year of our Lord, one thousand eight hundred and fifty-six, and in the twentieth year of

By command of His Excellency in Council.

E. A. MEREDITH,

JOSEPH CAUCHON,

Commissioner of Crown Lands.

Assistant Secretary. Des. No. 7, Mining. H. J. J.

[L. s.] PROVINCE OF CANADA.

EDMUND HEAD.

VICTORIA, by the grace of God, of the United Kingdom of Great Britain and Ireland, Queen, Defender of the Faith.

To all to whom these presents shall come, Greeting:

WHEREAS the Montreal Mining Company hath contracted and agreed to and with Our Cemmissioner for the sale of Our Crown Lands, duly authorized by Us, in this behalf, for the absolute purchase, at and for the price and sum of seven hundred and twenty pounds of lawful money of Our said Province, of the lands and tenements hereafter mentioned and described, of which We are seized in right of Our Crown.

Now know ye, that in consideration of the said sum of seven hundred and twenty pounds, by the said Montreal Mining Company to Our said Commissioner of Crown Lands in hand well and truly paid to Our use, at or before the sealing of these Our Letters Patent, We have granted, sold, aliened, conveyed and assured, and by these presents do grant, sell, alien, convey and assure unto the said Montreal Mining Company and assigns for ever, all those parcels or tracts of land, situate, lying and being in Lake Superior, in Our said Province, containing by admeasurement seven thousand two hundred acres, be the same more or less; which said parcels or tracts of land may be otherwise known as follows: that is to say: being composed of a group of islands in Lake Superior, to the east of the Island of St. Ignace, situate between Turtle Island and the Vein Islands, as shown on Provincial Surveyor John MacNaughton's plan of survey of record in the Crown Land Department, and lying between forty-eight degrees forty-four minutes twenty-five seconds and forty-eight

aid parcel or tract

da: Witness Our aronet, Governor and Governor-in-, New Brunswick of the same, &c. year of our Lord, wentieth year of

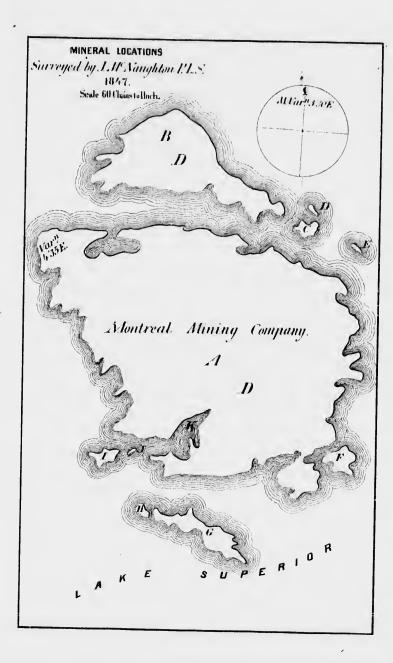
HON, mer of Crown Lands.

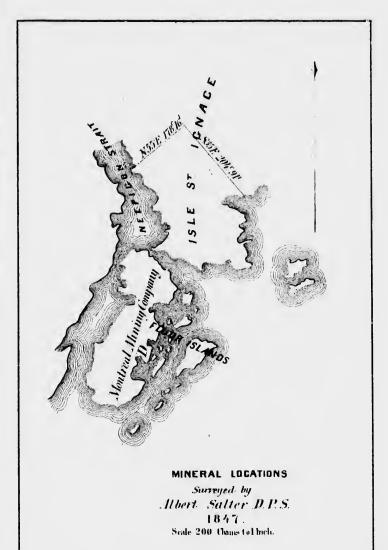
f Great Britain


ted and agreed vn Lands, duly at and for the wful money of mentioned and

seven hundred by to Our said to Our use, at granted, sold, ant, sell, alien, by and assigns and being in arement seven which said ws: that is to or, to the east and the Vein aton's plan of

ing between d forty-eight







degrees forty-nine minutes north latitude, and eighty-seven degrees thirtynine minutes and eighty-seven degrees forty-four minutes eighteen seconds west longitude; reserving free access to the shores of the islands above

described for all vessels, boats and persons.

To have and to hold the said parcel or tract of land hereby granted, conveyed and assured unto the said Montreal Mining Company and assigns for ever; saving, excepting and reserving, nevertheless, unto Us, Our heirs and successors, the free uses, passage and enjoyment of, in, over and upon all navigable waters that shall or may be hereafter found on or under, or be flowing through or upon any part of the said parcel or tract of land hereby granted as aforesaid.

Given under the Great Seal of Our Province of Canada: Witness Our trusty and well-beloved Sir Edmund Walker Head, Baronet, Governor-General of British North America, and Captain-General and Governor-in-Chief in and over Our Provinces of Canada, Nova Scotia, New Brunswick and the Island of Prince Edward, and Vice-Admiral of the same, &c. &c., at Toronto, this thirteenth day of September, in the year of our Lord one thousand eight hundred and fifty-six, and in the twentieth year of Our reign.

By command of His Excellency in Council.

E. A. MEREDITH,

JOSEPH CAUCHON,

Assistant Secretary.

Commissioner of Crown Lands.

Des. No. 18, Miniag. H. J. J.

#### [L. S.]

# PROVINCE OF CANADA.

EDMUND HEAD.

VICTORIA, by the grace of God, of the United Kingdom of Great Britain and Ireland, Queen, Defender of the Faith.

To all to whom these presents shall come, Greeting:

Whereas the Montreal Mining Company hath contracted and agreed to and with Our Commissioner for the sale of Our Crown Lands, daily authorized by Us in this behalf, for the absolute purchase, at and for the price and sum of five hundred and forty-six pounds sixteen shillings of lawful money of our said Province, of the lands and tenements hereinafter mentioned and described, of which We are seized in right of Our Crown.

Now know ye, that in consideration of the said sum of five hundred and forty-six pounds sixteen shillings, by the said Montreal Mining Company to our said Commissioner of Crown Lands in hand well and truly paid to Our use, at or before the scaling of these Our Letters Patent, we have granted, sold, aliened, conveyed and assured, and by these presents do grant, sell, alien, convey and assure unto the said Montreal

Mining Company and assigns for ever, all those parcels or tracts of land situate, lying and being in Lake Superior, in Onr said Province, containing by admeasurement five thousand four hundred and sixty-eight acres, be the same more or less; which said parcel or tract of land may be otherwise known as follows: that is to say: being composed of the islands at the southern extremity of Neepigon Straits, lying between forty-eight degrees thirty-seven minutes thirty seconds, and forty-eight degrees fortytwo minutes north latitude, and eighty-eight degrees sixteen minutes and eighty-eight degrees twenty-one minutes west longitude, by Captain Bayfield's chart of Lake Superior, as shown on Licensed Provincial Surveyor Albert Pellew Salter's plan of survey of record in the Department of Crown Lauds, and which islands are designated as the Fluor Islands; reserving free access to the shores of the said islands for all vessels, boats and persons.

To have and to hold the said parcel or tract of land hereby granted, conveyed and assured unto the said Montreal Mining Company, heirs and assigns for ever; saving, excepting and reserving, nevertheless, unto Us, Our heirs and successors, the free uses, passage and enjoyment of, in, over and upon all navigable waters that shall or may be hereafter found on or under, or be flowing through or upon any part of the said purcel or

tract of land hereby granted as aforesaid.

Given under the Great Seal of Our Province of Canada: Witness Our trusty and well-beloved Sir Edmund Walker Head, Baronet, Governor-General of British North America, and Captain-General and Governorin-Chief in and over Our Provinces of Canada, Nova Scotia, New Brunswick and the Island of Prince Edward, and Vice-Admiral of the same, &c. &c. &c., at Toronto, this thirteenth day of September, in the year of our Lord one thousand eight hundred and fifty-six, and in the twentieth year of Our reign.

By command of His Excellency in Council.

E. A. MEREDITH, Assistant Secretary.

Joseph Cauchon,

Commissioner of Crown Lands.

Des. No. 8, Mining.

II. J. J.

#### [L. S.] PROVINCE OF CANADA.

EDMUND HEAD.

VICTORIA, by the grace of God, of the United Kingdom of Great Britain and Ireland, Queen; Defender of the Faith.

To all to whom these presents shall come, Greeting:

WHEREAS the Montreal Mining Company hath contracted and agreed to and with Our Commissioner for the sale of Our Crown Lands, duly authorized by Us in this behalf, for the absolute purchase, at and for the price and sum of six hundred and forty pounds of lawful money of Our said Province, of the lands and tenements hereinafter mentioned and described, of which We are seized in right of Our Crown.

Now know ye, that in consideration of the said sum of six hundred and forty pounds, by the said Montreal Mining Company to Our said Commissioner of Crown Lands in hand well and truly paid to Our use, at or before the sealing of these Our Letters Patent, We have granted, sold, aliened, conveyed and assured, and by these presents do grant, sell, alien, convey and assure unto the said Montreal Mining Company and assigns for ever, all that parcel or tract of land, situate, lying and being on the northern shore of Lake Superior, in Our said Province, containing by admeasurement six thousand four hundred square acres, be the same more or less; of which said parcel or tract of land the front angles have been marked and established by Provincial Surveyor John MacNaughton, and the boundaries whereof are as follows: that is to say: commencing at a spruce tree seventeen inches in diameter, standing on the north-west shore of Lake Superior, ten links back from which Liceused Provincial Surveyor MacNaughton planted a stone of greenish grey colour about three feet long, ten inches broad and two-and-a-half inches thick, with a pile of stones about it, in north latitude forty-eight degrees seven minutes thirty seconds, and west longitude eighty-eight degrees thirty-two minutes thirty-five seconds, by Captain Bayfield's chart: thence running north forty-nine degrees thirty minutes west, astronomically, along the southwestern limit of the mineral location, originally assigned to John Prince, Esquire, three hundred and twenty chains, more or less, so with the islands and parts of islands in front of the lands herein described, and lying within the limits of the lateral lines thereof produced as shown on Mr. MacNaughton's plan of survey on record in the Department of Crown Lands to include an area of ten square miles: thence south forty degrees thirty minutes west one hundred and sixty chains: thence south forty-nine degrees thirty minutes east four hundred and eleven chains, more or less, to the water's edge of Lake Superior: thence along the said water's edge in a northerly direction to the place of beginning, together with all the islands and parts of islands in front of the lands above described, and as shown in the before mentioned plan of Provincial Surveyor MacNaughton; reserving free access to the shores, both on the island and mainland, for all vessels, boats and persons, and subject to the further reservation and condition that any roads deemed necessary may be, under the authority and direction of the Executive Government, laid out, opened and dedicated to and for the use of Her Majesty's subjects, over and across the lands hereby granted.

acts of land o, containing that acres, be ay be othere islands at forty-eight grees fortyninutes and by Captain Provincial the Departthe Fluor ands for all

by granted, bany, heirs deless, unto nent of, in, after found l pareel or

itness Our Governor-Governorotia, New iral of the per, in the and in the

rown Lands.

ıt Britain

d agreed

To have and to hold the said parcel or tract of land, hereby granted, conveyed and assured unto the said Montreal Mining Company and assigns for ever; saving, excepting and reserving, nevertheless, unto Us, Our heirs and successors, the free uses, passage and enjoyment of, in, over and upon all navigable waters that shall or may be hereafter found on or under or be flowing through or upon any part of the said parcel or tract

of land hereby granted as aforesaid.

Given under the Great Seal of Our Province of Canada: Witness Our trusty and well-beloved Sir Edmund Walker Head, Baronet, Governor-General of British North America, and Captain-General and Governorin-Chief in and over Our Provinces of Canada, Nova Scotia, New Brunswick and the Island of Prince Edward, and Vice-Admiral of the same, &c. &c., at Toronto, this ninth day of September, in the year of our Lord one thousand eight hundred and fifty-six, and in the twentieth year of Our reign.

By command of His Excellency in Council.

E. A. MEREDITH, Assistant Secretary.

. Joseph Cauchon, Commissioner of Crown Lands.

Des. No. 5, Mining. H. J. J.

[L. s.]

# PROVINCE OF CANADA.

EDMUND HEAD.

VICTORIA, by the grace of God, of the United Kingdom of Great Britain and Ireland, Queen, Defender of the Faith.

To all to whom these presents shall come, Greeting:

WHEREAS the Montreal Mining Company hath contracted and agreed to and with Our Commissioner for the sale of Our Crown Lands, duly authorized by Us in this behalf, for the absolute purchase, at and for the price and sum of six hundred and forty pounds of lawful money of Our said Province, of the lands and tenements hereinafter mentioned and described, of which We are seized in right of Our Crown.

Now know ye, that in consideration of the said sum of six hundred and forty pounds, by the said Montreal Mining Company to Our said Commissioner of Crown Lands in hand well and truly paid to Our use, at or before the sealing of these Our Letters Patent, We have granted, sold, aliened, conveyed and assured, and by these presents do grant, sell, alien, convey and assure unto the said Montreal Mining Company and assigns for ever, all that parcel or tract of land situate, lying and being on the north-west shore of Lake Superior, in Our said Province, containing by admeasurement six thousand four hundred acres, be the same more or less; which said parcel or tract of land may be otherwise known as follows: that

is to say, the front angles have been marked and established by Provincial Surveyor John MacNaughton, and the boundaries whereof are as follows: that is to say: commencing at a red spruce post with a pile of stones around it, placed by the said Provincial Surveyor near the western extremity of a small bay on the said shore of Lake Superior, in north latitude fortyeight degrees one minute seven seconds, and west longitude eighty-nine degrees forty-six minutes, by Captain Bayfield's chart; thence running north forty-nine degrees thirty minutes west, astronomically, three hundred and seventy chains, more or less, so as to include an area of ten square miles; thence south, forty degrees thirty minutes west, one hundred and seventy-one chains, to the water's edge of the Pigeon River; thence along the said water's edge with the stream to Pigeon Bay; and thence along the water's edge of the said bay, in a northerly and easterly direction, to the place of beginning, as shown in Mr. MacNaughton's plan of survey of record in the Crown Land Department: reserving free access to the shore of Pigeon Bay and River for all vessels, boats and persons; and subject to the further reservation and condition, that any roads deemed necessary may be, under the authority and direction of the Executive Government, laid out, opened and dedicated to and for the use of Her Majesty's subjects, over and across the lands hereby granted.

To have and to hold the said parcel or tract of land hereby granted, conveyed and assured unto the said Montreal Mining Company and assigns for ever; saving, excepting and reserving, nevertheless, unto Us, Our heirs and successors, the free uses, passage and enjoyment of, in, over and upon all navigable waters that shall or may be hereafter found on or under or be flowing through or upon any part of the said parcel or tract of land

hereby granted as aforesaid.

Given under the Great Seal of Our Province of Canada: Witness Our trusty and well-beloved Sir Edmund Walker Head, Baronet, Governor-General of British North America, and Captain-General and Governor-in-Chief in and over Our Provinces of Canada, Nova Scotia, New Brunswick and the Island of Prince Edward, and Vice-Admiral of the same, &c. &c. &c., at Toronto, this thirteenth day of September, in the year of our Lord one thousand eight hundred and fifty-six, and in the twentieth year of Our reign."

By command of His Excellency in Council.

E. A. MEREDITH,

Assistant Secretary.

JOSEPH CAUCHON, Commissioner of Crown Lands.

Ref. No. —.
Des. No. 15, Mining.
H. J. J.

Britain

agreed
s, duly
for the
of Our
ed and

undred
r said
use, at
, sold,
alien,
ssigns
on the
ng by

: that

granted,

unto Us.

f, in, over

and on or

el or tract

tness Our

dovernor-

łovernor-

ia, New al of the

, in the

wn Lands.

### [L. s.]

# PROVINCE OF CANADA.

Monck.

VICTORIA, by the grace of God, of the United Kingdom of Great Buitain and Ireland, Queen, Defender of the Faith, &c. &c. &c.

To all to whom these presents shall come, Greeting:

Whereas the Montreal Mining Company hath contracted and agreed to and with Our Commissioner for the sale of Our Crown Lands, duly authorized by Us in this behalf, for the absolute purchase, at and for the price and sum of six hundred dollars or lawful money of Our said Province, of the lands and tenements hereinafter mentioned and described, of which We are seized in right of Our Crown.

Now know ye, that in consideration of the said sum of six hundred dollars, by them the said Montreal Mining Company to Our said Commissioner of Crown Lands in hand well and truly paid to Our use, at or before the sealing of these Our Letters Patent, We have granted, sold, aliened, conveyed and assured, and by these presents do grant, sell, alien, convey and assure unto the said Montreal Mining Company and assigns for ever, all that parcel or tract of land situate, lying and being in the District of Algoma, in Our said Province, containing by admeasurement twelve hundred acres, be the same more or less; which said parcel or tract of land may be otherwise known as follows: that is to say: being composed of block A, in rear of the Mining Grant, known as the Bruce Mine Tract or Cuthbertson Location: that is to say: commencing at the north-east angle of the said Brnce Mine Tract, heretofore granted by the Crown to the said Montreal Mining Company; thence north, sixty degrees fifty minutes uineteen seconds west, following the northern limit of the tract so granted, one hundred and eighty-three chains fifteen links, to the northwest angle thereof; thence north one hundred and six chains, more or less, to the exploratory line run for road purposes by Provincial Land Surveyor Albert Pellew Salter, in 1859; thence south, sixty-five degrees east, eighty-five chains, more or less, to the water's edge of Ottertail Lake; thence south-easterly, following the said water's edge, to the point of its intersection by the production of the eastern limit of the said Bruce Mine Tract; and thence south, following the said produced limit of the said tract, thirty-six chains, more or less, to the place of beginning.

To have and to hold to the said Montreal Mining Company and their assigns for ever; subject, nevertheless, to the condition of placing an actual settler on each two hundred acres of the land hereby granted,

within five years of the date hereof.

Also to have and to hold the said parcel or tract of land hereby granted, conveyed and assured unto the said Montreal Mining Company and assigns for ever; saving, excepting and reserving, nevertheless, unto us, Our Heirs

and successors, the free uses, passage and enjoyment of, in, over and upon all navigable waters that shall or may be hereafter found on or under or be flowing through or upon any part of the said parcel or tract of land

hereby granted as aforesaid.

Given under the Great Seal of Our Province of Canada: Witness Our right trusty and well-beloved cousin, the Right Honourable Charles Stanley Viscount Monck, Baron Monck of Ballytrammon, in the County of Wexford, Governor-General of British North America, and Captain-General and Governor-in-Chief in and over Our Provinces of Canada, Nova Scotia, New Brunswick and the Island of Prince Edward, and Vice-Admiral of the same, &c. &c. &c., at Quebec, this tenth day of February, in the year of our Lord one thousand eight hundred and sixty-five, and in the twenty-eighth year of Our reign.

By command of His Excellency in Council.

E. A. MEREDIUD, Assistant Secretary. Andrew Russell, Commissioner of Crown Lands.

Ref. No. 91, Mining.

PROVINCE OF CANADA. [L. s.]

J. MICHEL.

VICTORIA, by the grace of God of the United Kingdom of Great Britain and Ireland, Queen, Defender of the Faith, &c. &c. &c.

To all to whom these presents shall come, Greeting:

Whereas the Montreal Mining Company hath contracted and agreed to and with Our Commissioner for the sale of Our Crown Lands, duly authorized by Us in this behalf, for the absolute purchase at and for the price and sum of two thousand five hundred and sixty dollars of lawful money of Our said Province, of the lands and tenements hereinafter mentioned and described of which We are eized in right of Our Crown.

Now know ye, that in consideration of the said sum of two thousand five hundred and sixty dollars by them the said Montreal Mining Company to Our said Commissioner of Crown Lands, in hand well and truly paid to Our Use, at or before the sealing of these Our Letters Patent, We have granted, sold, aliened, conveyed and assured, and by these presents do grant, sell, alien, convey and assure unto the said Montreal Mining Company, their successors and assigns for ever, all that parcel or tract of land, situated, lying and being in the District of Algoma, in our said Province, containing by admeasurement six thousand four hundred acres, be the same more or less; which said parcel or tract of land may be otherwise known as follows: that is to say: being composed of a mineral tract or block of land at Cape Gargantua, north shore of Lake Superior, known as the Ryan Location, according to a plan of survey by Pro-

Britain

l agreed ds, duly for the id Proscribed,

undred ommisbefore liened. convey r ever,

rict of e hunf land sed of Tract

h-east wn to fifty tract iorthre or

Land grees ake; of its Mine said

heir an ted.

ted, gns eirs

vincial Land Surveyor T. W. Herrick, dated December 20th, 1865, and a description by the said Provincial Land Surveyor T. W. Herrick, dated Fort Willian, May 20th, 1866, of record in the Department of Crown Lands: that is to say: beginning at a point about two miles and a half south from the southerly point of Cape Gargantua, on the north shore of Lake Superior, in or near latitude forty-seven degrees thirty-four minutes north, and longitude eighty-five degrees eleven minutes west (per Bayfield) at a post planted one chain from the water's edge: thence north sixty degrees east eighty-seven chains eighty links to a post: thence north thirty degrees west four hundred chains (five miles) to a post: thence south sixty degrees west eighty chains to a post planted one chain from the water's edge of Lake Superior, on the southern bank of a small river which discharges into the lake at the north-eastern extremity of the bay, and thence south-easterly along the shore of the lake to the place of beginning; reserving, nevertheless, an allowance of five per cent. on the acreage of the lands hereby granted for roads; and reserving also the right of the Crown to lay out roads where necessary in accordance with the Order in Council of the 6th August, 1866; also reserving free access to the shore of Lake Superior for all vessels, boats and persons.

To have and to hold the said parcel or tract of land hereby granted, conveyed and assured unto the said Montreal Mining Company, their successors and assigns for ever; saving, excepting and reserving nevertheless, unto Us, Our heirs and successors, the free uses, passage and enjoyment of, in, over and upon all navigable waters that shall or may be hereafter found on or under, or be flowing through or upon any part

of the said parcel or tract of land hereby granted as aforesaid.

Given under the Great Seal of Our Province of Canada: Witness Our trusty and well-beloved Sir John Michel, K. C. B., Administrator of the Government of the Province of Canada, and Lieutenant-General Commanding our Forces therein, &c. &c. &c., at Ottawa, this fourtcenth day of December, in the year of our Lord one thousand eight hundred and sixty-six, and in the thirtieth year of Our reign.

By command of His Excellency in Council.

E. PARENT, Assistant Secretary. Ref. No. 143, Mining.

A. RUSSELL, Assistant Commissioner of Crown Lands. ck, dated
of Crown
and a half
th shore
irty-four
tes west
thence
a post:
a chain
a small
y of the
place of
on the

1865, and

ranted,
r, their
neverge and
or may
ry part

ilso the

e with

of the Comteenth

a**nds.** 

THIS INDENTURE, made the thirteenth day of November, in the year of our Lord one thousand eight hundred and seventy-one, pursuant to the Act respecting short forms of conveyances,

Between the Montreal Mining Company, a body corporate and politic, duly incorporated by Statute of the former Province of Canada, of the First Part: and Alexander Hamilton Sibley, of the city of Detroit, in the State of Michigan, merchant; Eber B. Ward, of the same place, merchant; Edward Learned, of the town of Pittsfield, in the State of Massachusetts, contractor; Peleg Hall, of the eity of New York, merchant; and Charles A. Trowbridge, of the same place, merchant, of the Second Part.

WITNESSETH that, in consideration of the sum of two hundred and twenty-five thousand dollars of lawful money of Canada, in hand paid by the parties of the second part to the party of the first part, at or before the sealing and delivery of these presents (the receipt whereof is hereby acknowledged), the party of the first part doth grant to the parties of the second part, all and singular, the lands, premises and hereditaments following: that is to say, Firstly, all those parcels or tracts of land, situate, lying and being at Cape Mamainse, on the east shore of Lake Superior, in the Province of Ontario, containing by admeasurement six thousand four hundred acres, be the same more or less, of which said parcel or tract of land the front angles have been marked and established by Provincial Surveyor Albert Pellew Salter, and the boundaries of which are as follows: that is to say: commencing where a post has been planted by the said Provincial Surveyor Albert Pellew Salter, at the water's edge of the east shore of Lake Superior, in or near the parallel of north latitude forty-seven degrees two minutes fifty seconds, and west longitude eighty-five degrees, by Captain Bayfield's chart of the said Lake: thence north, seventy-three degrees east three hundred and five chains thirteen links, more or less, so as to include with the two islands nearest to the shore, and in front of the tract, an area of ten square miles: thence south seventeen degrees east one hundred and sixty chains: thence south seventy-three degrees west four hundred and thirty-five chains twenty-seven links, more or less, to where a post has been planted by the aforesaid surveyor at the water's edge of Lake Superior: thence northerly, following the same to the place of beginning, together with the two islands in front of the said tract nearest to the

th

la

in

h

la

of

at

it

ez

la

lo

25

w

a

is

fi

a

F

b

0

n

t]

a

E

la

n

E

a

n

0

t

V

t

li

I

shore, as by the Patent from the Crown will more fully appear. Secondly, all that parcel or tract of land, situate, lying and being on the east shore of Lake Superior, near Cape Mamainse, in the said Province, containing by admeasurement four thousand eight hundred acres, be the same more or less; which said parcel or tract of land may be otherwise known as follows: that is to say, being composed of all that parcel of land situate near Cape Mamainse, on the east shore of Lake Superior, one of the front angles of which has been marked and established by Provincial Surveyor Albert Pellew Salter, and the boundaries of which are as follows: that is to say, commencing where a post has been planted by the aforesaid Provincial Surveyor Albert Pellew Salter, at the water's edge of the east shore of Lake Superior, in or near the parallel of north latitude forty-seven degrees fifty seconds, and west longitude eighty-five degrees by Captain Bayfield's chart of the said Lake: thence northseventy-three degrees east two hundred chains; thence south seventeen degrees east, two hundred and eighty-five chains, more or less, to the water's edge of Lake Superior: thence westerly and north-westerly following the same to the place of beginning. Thirdly, being composed of part of Simpson's Island, in Lake Superior, being the south part of the said Island: that is to say, commencing at a cedar post with a pile of stones around it, placed by Provincial Surveyor John MacNaughton, on the western coast of the island aforesaid, in north latitude forty-eight degrees forty-six minutes seventeen seconds, and west longitude eightyseven degrees fifty-six minutes, forty seconds: thence running east, astronomically, three hundred and eighty-two chains fifty links, to the water's edge of Lake Superior, on the east coast of the said island: thence along the same, south-easterly, westerly, north-westerly and northeasterly, to the place of beginning, together with the small islands adjacent, as shown in Mr. MacNaughton's plan of Survey of Record, in the Department of the Crown Lands. Fourthly, all that parcel or tract of land, situate, lying and being, on the Simpson's Island in Lake Superior, in the said Province, containing by admeasurement six thousand four hundred acres, be the same more or less, which said parcel or tract of land may be otherwise known as follows: that is to say, being composed of the north-west part of Simpson's Island, in Lake Superior: that is to say, commencing at a cedar post, with a pile of stones around it placed by Provincial Surveyor John MacNaughton on the western coast of the said island, in north latitude forty-eight degrees sixteen minutes and seventeen seconds, and west longitude eighty-seven degrees fifty-six minutes forty seconds: thence running east, astronomically, one hundred and thirty-one chains fifty links: thence north three hundred and seventyfour chains, more or less, to the water's edge of Neepigon Bay: thence westerly and southerly, along the water's edge of the said bay and of

33 econdly, the strait running between Simpson's Island and Isle St. Ignace, to the the cast place of beginning, together with the small islands adjacent, as appears in rovince, the Patent thereof from the Crown. Fifthly, all those parcels or tracts of , be the land situate, lying and being, on the Island of St. Ignace, in Lake Superior, herwise in the said Province, containing by admeasurement six thousand four arcel of hundred acres, be the same more or less, which said parcel or tract of aperior, land may be otherwise known as follows: that is to say, being composed hed by of the easterly part of said Island of St. Ignace, the front angles of which which have been marked and established by Provincial Surveyor MacNaughton, planted and the boundaries whereof are as follows: that is to say, commencing water's at a cedar post about six inches square, with a pile of stones around f north it, placed by Provincial Surveyor MacNaughton, near the northern ity-five extremity of a large bay of the shore of the Isle St. Ignace, in north north. latitude forty-eight degrees forty-seven minutes forty-seconds, and west enteen longitude eighty-eight degrees two minutes: thence running north, to the astronomically, three hundred and fifteen chains forty-six links, to the esterly water's edge of the north coast of the said Isle St. Ignace: thence nposed along the water's edge thereof in an easterly, southerly, westerly, and ert of northerly direction to the place of beginning, together with the small pile of islands in front of the said location, as appears in the Patent thereof on, on from the Crown. Sixthly, all that parcel or tract of land, situate, lying -eight and being on the Island of St. Ignace, in Lake Superior, in the said eighty-Province, containing by admeasurement six thousand four hundred acres, east, be the same more or less, of which said parcel or tract of land may be to the otherwise known as follows: that is to say, the front angles have been sland: marked and established by Provincial Surveyor John MacNaughton, and norththe boundaries whereof are as follows: that is to say, commencing at slands a cedar post with a pile of stones about it, placed by the aforesaid rd, in Provincial Surveyor at the south-east angle of the tract or parcel of tract land hereby granted, in north latitude forty-eight degrees forty-nine Lake minutes and west longitude eighty-eight degrees two minutes, by Captain t six Bayfield's chart: thence running west, astronomically, three hundred oarcel and ten chains, more or less, so as to include an area of ten square being miles; thence north two hundred and sixteen chains fifty links, more erior: or less, to Neepigon Bay: thence easterly, along the water's edge ind it thereof, to the western limit of the lands granted to the said Montreal coast Mining Company, as the easterly part of the said Isle St. Ignace: nutes thence south, astronomically, one hundred and ninety-five chains forty ty-six links, more or less, to the place of beginning. Seventhly, all that parcel ıdred or tract of land, situate, lying and being, on the Island of St. Ignace, in enty-Lake Superior, in the said Province, containing by admeasurement six ience thousand four hundred acres, be the same more or less, which said parcel id of

8

or tract of land may be otherwise known as follows: that is to say, being

composed of part of the Island of St. Ignace, in Lake Superior, the front angles of which have been marked and established by Provincial Surveyor John MacNaughton, and the boundaries whereof are as follows: that is to say, commencing at a cedar post about eight inches square, with three angular pieces of black rock around it, placed by the aforesaid Provincial Surveyor on the north-east shore of Neepigon Strait, in north latitude forty-eight degrees forty-six minutes thirty seconds, and west longitude eighty-eight degrees eighteen minutes thirty-five seconds, by Captain Bayfield's chart: thence running north fifty-five degrees east, astronomically, three hundred and twenty-four chains, more or less, so as to include an area of ten square miles: thence south thirty-five degrees east one hundred and sixty chains: thence south fifty-five degrees west four hundred and eighty chains, more or less, to the water's edge of Neepigon Straits, at a cedar post about five inches in diameter, with some stones piled around it, placed by the said Provincial Surveyor MacNaughton: thence northerly, along the water's edge, to the place of beginning. Eighthly, all that parcel or tract of land, situate, lying and being, on the Island of St. Ignace, in Lake Superior, in the said Province, containing by admeasurement six thousand four hundred acres, be the same more or less, which said parcel or tract of land may be otherwise known as follows: that is to say, being composed of part of the Island of St. Ignace, in Lake Superior, the front angles of which have been marked and established by Provincial Surveyor John MacNaughton, and the boundaries whereof are as follows: that is to say, commencing at a cedar post about eight inches square, with three angular pieces of black rock around it, placed by the aforesaid Deputy Surveyor, on the north-east shore of Neepigon Straits, in north latitude forty-eight degrees forty-six minutes thirty seconds, and west longitude eighty-eight degrees eighteen minutes thirtyfive seconds, by Captain Bayfield's chart: thence running north fifty-five degrees east, astronomically, three hundred and ninety-five chains, more or less, so as to include an area of ten square miles: thence north thirtyfive degrees west one hundred and ninety chains, more or less, to the southerly shore of Neepigon Bay: thence north-westerly, along the water's edge of the said bay and strait, to the place of beginning. Ninthly, all that parcel or tract of land, situate, lying and being, on the northern shore of Lake Superior, in the said Province, containing by admeasurement six thousand four hundred acres, be the same more or less, of which said parcel or tract of land the front angles have been marked and established by Provincial Surveyor John MacNaughton, and the boundaries whereof are as follows: that is to say, commencing at a cedar post about seven inches square, with three boulders around it, placed by the Provincial Surveyor aforesaid on the western shore of Neepigon Strait, in north latitude forty-eight degrees forty-six minutes

thirty seconds, and west longitude eighty-eight degrees nineteen minutes he front thirty seconds, by Captain Bayfield's chart: thence running south fifty-five Surveyor degrees west, astronomically, three hundred and seventy-seven chains, that is more or less, so as to include an area of ten square miles: thence north th three thirty-five degrees west one hundred and sixty chains; thence north ovincial fifty-five degrees east three hundred and sixty-three chains, more or less, latitude to the south-west shore of Neepigon Bay, at a spruce post, about eight ngitude inches square, supported by a pile of stones placed by the said Provincial ıin Ba**y**-Surveyor MacNaughton: thence along the water's edge of the said bay mically, and strait, south-easterly, to the place of beginning. Tenthly, all that lude an pareel or tract of land, situate, lying and being, on the north shore of ne hun-Lake Superior, in the said Province, containing by admeasurement six undrod thousand four hundred acres, be the same more or less, of which said Straits. parcel or tract of land the front angles have been marked and established s piled by Provincial Surveyor MacNaughton, and the boundaries whereof are thence as follows: that is to say, commencing at a cedar post about seven inches ghthly, square, with three boulders around it, placed by the aforesaid Provincial land of Surveyor on the western shore of Neepigon Strait, in north latitude fortyadmeaeight degrees forty-six minutes thirty-five seconds, and west longitude or less, eighty-eight degrees nineteen minutes thirty seconds, by Captain Bayfield's ollows: chart: thence running south fifty-five degrees west, astronomically, four n Lake hundred and ninety-seven chains, more or less, so as to include an area hed by of ten square miles: thence south thirty-five degree east one hundred and hereof sixty chains: thence north fifty-five degrees east three hundred and eight twenty-five chains, more or less, to the water's edge of Neepigon Strait, placed at a cedar post, supported by a pile of stones, placed by the said Provinepigon cial Surveyor MacNaughton: thence northerly, along the water's edge, thirty to the place of beginning. Eleventhly, all those parcels or tracts of land thirtysituate, lying and being in Lake Superior, in the said Province, conty-five taining by admeasurement five thousand two hundred and thirty acres, be more the same more or less, which said parcels or tracts of land may be otherthirtywise known as follows: that is to say, being composed of a group of to the islands, lying at the entrance of Black Bay, in Lake Superior, between g the forty-eight degrees twenty minutes thirty seconds and forty-eight degrees ming. twenty-six minutes fifty seconds north latitude, and eighty-eight degrees on the forty-seven minutes and eighty-eight degrees fifty-two minutes west ng by longitude, by Captain Bayfield's chart. Twelfthly, all those parcels or ore or tracts of land situate, lying and being in Lake Superior, containing by been admeasurement seven thousand two hundred acres, be the same more ı, and or less, which said pareels or tracts of land may be otherwise known as gata follows: that is to say, being composed of a group of islands in Lake nd it, Superior, to the east of the Island of St. Ignace, situated between re of Turtle Island and the Vein Islands, as shown on Provincial Surveyor

nutes

John MacNaughton's Plan of Survey of Record in the Crown Land Department, and lying between forty-eight degrees forty-four minutes twenty-five seconds and forty-eight degrees forty-nine minutes north latitude and eighty-seven degrees thirty-nine minutes, and eightyseven degrees forty-four minutes eighteen seconds west longitude. Thirteenthly, all those parcels or tracts of land, situate, lying and being in Lake Superior, in the said Province, containing by admeasurement five thousand four hundred and sixty-eight acres, be the same more er less; which said pareel or tract of land may be otherwise known as follows: that is to say, being composed of the islands at the southern extremity of Neepigon Straits, lying between forty-eight degrees thirtyseven minutes thirty seconds and forty-eight degrees forty-two minutes north latitude, and eighty-eight degrees sixteen minutes and eighty-eight degrees twenty-one minutes west longitude; which said islands are designated as the Fluor Islands. Fourteenthly, all that parcel or tract of land situate, lying and being on the northern shore of Lake Superior, containing by admeasurement six thousand four hundred square acres, be the same more or less, of which said parcel or tract of land the front angles have been marked and established by Provincial Surveyor John MacNaughton, and the boundaries whereof are as follows: that is to say, commencing at a spruce tree, seventeen inches in diameter, standing on the north-west shore of Lake Superior, ten links back from which Licensed Provincial Surveyor MacNaughton planted a stone of greenishgrey colour, about three feet long, ten inches broad, and two-and-a-half inches thick, with a pile of stones about it, in north latitude fortyeight degrees seven minutes thirty seconds, and west longitude eightyeight degrees thirty-two minutes thirty-five seconds, by Captain Bayfield's chart: thence running north forty-nine degrees thirty minutes west, astronomically, along the south-western limit of the mineral location originally assigned to John Prince, Esquire, three hundred and twenty chains, more or less; so as, with the islands and parts of islands in front of the lands herein described, and lying within the limits of the lateral lines thereof produced, as shown on MacNaughton's Plan of Survey on record in the Department of Crown Lands, to include an area of ten square miles: thence south forty degrees thirty minutes west, one hundred and sixty chains: thence south forty-nine degrees, thirty minutes east, four hundred and eleven chains, more or less, to the water's edge of Lake Superior: thence along the said water's edge, in a northerly direction to the place of beginning, together with all the islands and parts of islands in front of the lands above described, as will appear by reference to the Patent thereof from the Crown. Fifteenthly, all that parcel or tract of land, situate, lying and being on the north-west shore of Lake Superior, in the said Province, containing by admeasurement six

thousand four hundred acres, be the same more or less, which said parcel or tract of land may be otherwise known as follows: that is to say, the front angles have been marked and established by Provincial Surveyor John MacNaughton, and the boundaries whereof are as follows: that is to say, commencing at a red sprace post, with a pile of stones around it, placed by the said Provincial Surveyor, near the western extremity of a small bay on the said shore of Lake Superior, in north latitude forty-eight degrees one minute seven seconds, and west longitude eighty-nine degrees forty-six minutes, by Captain Bayfield's chart: thence running north fortynine degrees thirty minutes west, astronomically, three hundred and seventy chains, more or less, so as to include an area of ten square miles: thence south forty degrees thirty minutes west one hundred and seventyone chains, to the water's edge of the Pigeon River: thence along the said water's edge, with the stream, to Pigeon Bay, and thence along the water's edge of the said bay in a northerly and easterly direction to the place of beginning. Sixteenthly, all that parcel or tract of land, situate, lying and being in the District of Algoma, in the said Province, containing by admeasurement twelve hundred acres, be the same more or less, which said parcel or tract of land may be known as follows: that is to say, being composed of block A, in rear of the mining grant known as the Bruce Mine Truct, or Cuthbertson Location, that to say, commencing at the north-east angle of the said Bruce Mine Tract heretofore granted by the Crown to the said Montreal Mining Company: thence north sixty degrees fifty minutes nineteen seconds west, following the northern limit of the tract so granted one hundred and eighty-three chains fifteen links to the north-west angle thereof: thence north one hundred and six chains, more or less, to the exploratory line run for road purposes by Provincial Land Surveyor Albert Pellew Salter, in one thousand eight hundred and fiftynine: thence south sixty-five degrees east eighty-five chains, more or less, to the water's edge of Otter Tail Lake: thence south-easterly, following the said water's edge, to the point of its intersection by the production of the eastern limit of the said Bruce Mine Tract, and thence south, following the said produced limit of the said tract thirty-six chains, more or less, to the place of beginning. Seventeenthly, all that parcel or tract of land, situate, lying and being in the said Province, containing by admeasurement six thousand four hundred acres, be the same more or less, which said parcel or tract of land may be otherwise known as follows: that is to say, being composed of a mineral tract or block of land at Cape Gargantua, north shore of Lake Superior, known as the Ryan Location, according to a plan of survey by Provincial Land Surveyor, T. W. Herrick, dated December 20th, 1865, and a description by the said Provincial Land Surveyor T. W. Herrick, dated Fort William, May 20th, 1866, of record in the Department of Crown Lands: that is

n Land ninutes north eightygitude. I being rement

own as outhern thirty-ninutes y-eight ds are r tract perior,

acres, e front John to say, ng on which eenisha-half fortyightytield's

west, cation wenty front ateral ey on of ten andred cast, gre of

ge of therly and ar by that

shore nt six

to say, beginning at a point about two miles and a half south from the southerly point of Cape Gargantua, on the north shore of Lake Superior, in or near latitude forty-seven degrees thirty-four minutes north and longitude eighty-five degrees eleven minutes west (per Bayfield), at a post planted one chain from the water's edge: thence north sixty degrees east eighty-seven chains eighty links to a post: thence north thirty degrees west four hundred chains (five miles) to a post: thence sonth sixty degrees west eighty chains to a post planted one chain from the water's edge of Lake Superior, on the southern bank of a small river which discharges into the lake at the north-eastern extremity of the bay, and thence south-easterly, along the shore of the lake, to the place of beginning. Eighteenthly, all those parcels or tracts of land, situate, lying and being on the northern shore of Lake Superior, in the said Province, containing by admeasurement six thousand four hundred acres, be the same more or less, of which said parcel or tract of land the front angles have been marked and established by the Provincial Surveyor, John MacNaughton, and the boundaries whereof are as follows: that is to say, commencing at a cedar post about five inches square, supported by three syenite boulders, placed by Provincial Surveyor MacNaughton, on the north-west shore of Lake Superior, in north latitude forty-eight degrees nineteen minutes forty-eight seconds, and west longitude eighty-nine degrees and seven minutes, by Captain Bayfield's chart: thence north thirteen degrees thirty minntes west, astronomically, one hundred and fiftyfour chains, more or less, so as, with the small islands in front of the lands herein described, as shown on Mr. MacNaughton's plan of survey of record in the Department of Crown Lands, to include an area of ten square iniles: thence north seventy-six degrees thirty ininutes east four hundred chains; thence south thirteen degrees thirty minutes east one hundred and seventy-five chains, more or less, to a cedar post about six inches square, with a pile of stones around it, placed by Mr. MaeNaughton, on the north shore of Lake Superior: thence along the water's edge thereof to the place of beginning, together with the islands in front thereof, as above described, and as shown in the before mentioned plan of Provincial Surveyor MacNaughton, including the island known as Silver Islet.

To Hold the lands, premises and hereditaments hereby intended to be conveyed unto and to the use of the parties of the Second Part, their heirs and assigns, as joint tenants and not as tenants in common, for ever.

Subject to the reservations contained in the original grant thereof from the Crown.

In TRUST, nevertheless, for the benefit of the parties interested, under a certain Indenture made between the said Alexander Hamilton Sibley, of the First Part, and the said parties hereto of the Second Part, bearing

date the second day of November, in the year of our Lord one thousand

eight hundred and seventy.

And the party of the First Part Covenants with the parties of the Second Part that it has the right to convey the said lands in manner and form aforesaid, and that the parties of the Second Part shall hold the said lands free from incumbrances, and the party of the First Part shall execute such further assurances of the said lands as may be requisite.

As Witness the corporate seal of the party of the First Part, in pursuance of the resolution of a Special General Meeting of the proprietors of the said Company, held on the nineteenth day of September, in the year of our Lord one thousand eight hundred and seventy; and of the resolution of the Board of Directors of the said Company, held on the third day of October, one thousand eight hundred and seventy-one.

Signed, Sealed and Delivered, in the presence of

[L.S. of the Montreal Mining Company.]

A. H. Lunn,

Advocate, of Montreal.

ROBT. ANDERSON,

President.

ROBERT GEE, Clerk to Messrs. Cross & Lunn, N. J. HANDYSIDE, Secretary.

Clerk to Messrs. Cross & Lunn,
Advocates, Montreal.

.

RECEIVED, on the day of the date of this Indenture, from the within named parties of the Second Part, the sum of two hundred and twenty-five thousand dollars, being the full consideration money within mentioned (\$225,000.)

Witnesses,

A. H. LUNN. ROBERT GEE. ROBT. ANDERSON,

President.

N. J. HANDYSIDE,

Secretary.

to be their ever. ereof

rom the

uperior.

rth and

l), at a

degrees

thirty

e south

om the

ll river

he bay,

lace of

e, lying

ovince, be the

angles

, John

to say,

y three

on the

legrees ty-nine th thi**r-**

l fifty-

of the

survey

of ten

t four

st one

ut six

ghton, edge front plan wn as

inder ibley, aring

d sal plob opd blt tvloao

T p s d C si o i i i t e p i d e a p

#### AN ACT TO INCORPORATE

### "THE ONTARIO MINERAL LANDS' COMPANY."

Whereas, under and by virtue of a certain deed of Conveyance Preamble. dated the thirteenth day of November, one thousand eight hundred and seventy-one, between the Montreal Mining Company of the one part, and Alexander Hamilton Sibley, Eber B. Ward, Edward Learned, Peleg Hall, and C. A. Trowbridge, therein described, of the second part, the last named persons became seized in fee of the several mining locations, land and premises, therein mentioned or referred to, and being situate on Lakes Huron and Superior, and within the Districts of Algoma and Thunder Bay, when the trusts therein mentioned, and particularly declared in a cer' i.e.d of Trust bearing date the second day of November, one the second eight hundred and seventy, made between Alexander Hamilton Sibley of the one part, and Eber B. Ward, Edward Learned, Peleg Hall, C. A. Trowbridge, and A. H. Sibley of the other part, and have paid the purchase money therefor in full; and whereas the said Alexander Hamilton Sibley, Eber B. Ward, Edward Learned, Peleg Hall and C. A. Trowbridge, have petitioned for an Act of Incorporation, for the purpose of carrying on mining operations, and otherwise carrying out the objects contemplated by the said deed of trust; and it is expedient so to grant:

Therefore Her Majesty, by and with the advice and consent of the Legislative Assembly of the Province of Ontario, enacts as follows:

1. The said Eber B. Ward, Edward Learned, Peleg Hall, C. A. Corporation Trowbridge and Alexander Hamilton Sibley, and such other person or persons, bodies corporate or politic as are or may become holders of shares in the company hereby incorporated, are hereby constituted and declared to be a body corporate and politic under the name of "The Ontario Mineral Lands Company."

2. The capital stock of the said Company shall be one hundred and Capital. sixty thousand dollars paid up stock, divided into sixteen hundred shares of one hundred dollars each, and the said Company shall have power to increase the same by the issue of new stock, as hereinafter mentioned, in shares of the same amount to an extent not exceeding eight hundred thousand dollars.

- 3. All the persons who at the time of the passing of this Act are Allotmentor entitled to any interest under the said deed of trust, are declared to be Stock. possessed of the capital stock of the said Company fully paid up according to their respective interests in the apportionment made in the said deed of trust between the beneficiaries therein mentioned; and shall be entitled to have their respective shares or interests allotted to them, and to demand and receive certificates therefor upon the said Company's perfecting its organization under this Act.
- 4. The said Company shall be at liberty to issue further stock to the Issue of furextent of eight hundred thousand dollars in shares of one hundred the stock.

dollars: and the holders of paid up stock, mentioned or referred to in the second section of this  $\Lambda c'$  shall have the right of subscribing for such further issue or issues of stock, or for any part thereof, at par, in proportion to their respective interests in such paid up stock as afore-said: and the said Company shall be at liberty to fix a premium on such stock when the same shall be opened to subscription by the public.

ar

hy

of

 $^{\mathrm{th}}$ 

do si

cc

of

aı

tl

in

m

 $\mathbf{c}$ 

w

Sa

h

b

ai

 $\mathbf{f}$ 

0

n

e.

W

T

a

g

n

c

o

е

0

t

ť

a

0

a

t

8

r

Provisional Directors, 5. The said Alexander Hamilton Sibley, Eber B. Ward, Edward Learned, Peleg Hall and Charles A. Trowbridge are hereby constituted a board of Provisional Directors of the said Company, and shall hold office as such until directors are appointed by the shareholders of the said Company.

Property covered by the trust Deed to be vested in the Company.

Liability of

6. All the estate real and personal, of whatever kind or description, at the time of the passing of this Act vested in the said Alexander Hamilton Sibley, Eber B. Ward, Edward Learned, Peleg Hall and Charles A. Trowbridge, or which they may then be entitled to hold under or subject to the trusts of the said recited deed of the second of November, one thousand eight hundred and seventy, is hereby vested in the said Company; and the said Company shall in like manner be liable to all contracts and obligations entered into or incurred by the said Alexander Hamilton Sibley, Eber B. Wood, Edward Learned, Peleg Hall and Charles A. Trowbridge under the said deed of trust or in relation to the provisions thereof: Provided always that no part of the said lands so vested in the said corporation in excess of two thousand acres, shall be held for a longer period than ten years from the passing of this Act; and within such period such lands shall be absolutely sold and disposed of by the said corporation, so that it shall not thereafter retain any interest in any of the said lands in excess of two thousand acres, and all such lands in excess of two thousand acres which may not, within the said period, have been so disposed of, shall revert to Her Majesty, her successors and assigns.

Powers to

7. It shall be lawful for the said Company to sell, lease or otherwise dispose of the said estate, real and personal.

wer to explore mines, &c.

8. The said Company may engage in exploring for minerals, in mining, in smelting, and in the manufacturing and disposing of minerals and materials, belonging as well to the said Company as to other persons; and shall have power to do all lawful acts that may be necessary or convenient for or in connection with these purposes.

To accept stock, &c., in other Companies in making sales, &c. 9. It shall also be lawful for the said Company, upon making sales or leases of real or personal property, or mining or manufacturing arrangements with any bodies corporate or politic, to take in consideration therefor stock and debentures or bonds in such bodies corporate or politic.

Power to

10. The directors of the said Company, after the sanction of the share-holders shall have been first obtained at a general meeting to be called from time to time for such purpose, shall have powers to borrow from time to time for the purposes of the Company, hereby incorporated, either in this Province or elsewhere, such sums of money as may be expedient for carrying out the objects of the said incorporation, and at such rates of interest as they may deem proper; and to issue bonds, debentures or other securities for the sums so borrowed, and to make the same payable either in currency or sterling, and at such place or places within the Province or elsewhere, as may be deemed advisable;

and to sell the same at such prices as may be deemed expedient; and to hypothecate, mortgage, or pledge, the lands, revenues, and other property of the Company, for the due payment of the said sums, and the interest thereon, but no such debentures shall be for a less sum than one hundred dollars; and such bonds, debentures and securities shall be made and signed by the president or vice-president of the said Company, and countersigned by the secretary of the said Company, and under the scal of the said Company; provided that the said Company shall not be authorized to borrow a sum exceeding the amount of the capital stock then paid up.

11. The shareholders of the said Company shall consist of the persons who shall in the third paragraph hereof referred to, and of such other persons as he share may subscribe to any stock that may be hereafter issued by the said Company who shall have fully paid up all calls upon said shares, together with the amount of any premium on stock that may be fixed as aforesaid; and every shareholder shall be entitled to a vote for every share which he shall hold.

12. The shares or stock of the said Company shall be deemed personal Shares and property, and shall be transferable in the form set out in schedule A, fer. hereto annexed. The transfer shall be registered in a book to be kept by the Company for that purpose, which shall be open to the public; and upon such registration the Company shall issue certificates in the form prescribed in schedule B, hereto annexed.

13. The affairs of the said Company shall be managed by five directors, Directors, of whom three shall form a quorum. Such directors shall be holders of eatin, election tess than twenty-five shares in the said Company, and shall be too and nowers. elected annually at an annual general meeting of the shareholders, of which fourteen days' notice shall be given by circular or advertisement. The directors shall elect from among themselves a president and vice-president of the said Company, and shall appoint a secretary and treasurer; they shall make by-laws for the government of said Company and submit the same to a meeting of the shareholders on giving due notice; and shall make calls on stock and prescribe the manner in which the same shall be made; and shall have power to cancel any stock on which calls may remain unpaid for three months on giving reasonable notice; and to declare the same forfeited; and to employ agents or servants for any purposes connected with the said Company; and shall declare dividends whenever the profits of the Company shall amount to the sum of one hundred thousand dollars or to a less amount if they see fit; and to appoint times and places for the annual general meeting or other meetings of the Company; and to appoint persons to fill the places of any directors who may die, resign, or become incapable of acting in the interval between their appointment and the next annual general meeting.

14. It shall be incumbent on persons subscribing or who may have Persons subsubscribed for stock in the said Company to furnish to the secretary of scribing for stock shall the said Company an address in writing to which all notices shall be furnish their sent: and it shall be sufficient to send to that address all notices addresses. relating to calls and forfeiture or cancellation of stock and all other notices; and if such address be not given such notices shall be deemed sufficiently served if inserted three times in the Ontario Gazette, and once in each week for three weeks in a daily newspaper published in the city of Toronto.

sharecalled v from orated, nay be and at bonds. make ace or sable;

red to in

ibing for

t par, in

as afore-

mium on

e public.

Edward

ustituted

all hold

rs of the

cription.

lexander

Iall and

to hold

second

y vested

nner be by the

∍earned,

trust or

part of vo thou-

om the

be absoall not

of two s which

revert

herwise

rals, in

inerals

ersons:

sary or

ales or

rrange-

eration

ate or

Establishment of offices. 15. The directors shall have authority to establish places or offices for the business of the Company in such places as to them shall seem proper, and to have books at such places for the subscription and transfer of shares and for the transaction of any business of the Company thereat, including shareholders' meetings, if the shareholders themselves shall so approve, and to employ agents for that purpose; the principal office of the Company shall be within the Province of Ontario.

Books to be kept at Toronto.

16. The directors shall also keep at some convenient place in the city of Toronto, in the Province of Ontario, a book or books containing a true and correct copy of the subscriptions and transfers of stock, with uch addresses as aforesaid collated from the various subscription and transfer books of the said Company; and the same shall be open to inspection by the public at all reasonable times; such books shall also show what amounts have been paid on stock or what amounts remain unpaid thereon; and notice of the place so appointed shall be given in the Ontario Gazette and a daily newspaper published in the city of Toronto, once a week for four weeks.

Service of Process. 17. Service of process in any action, suit, matter or proceeding may be made by leaving a copy thereof at the place referred to in the last preceding section, or personally on any one of the directors.

Right of alien stockholders.

18. Aliens may be shareholders and directors and officers of the said company.

Liability of Sibley et al.

19. Nothing in this Act contained shall relieve the said Alexander Hamilton Sibley, Eber B. Ward, Edward Learned, Peleg Hall and C. A. Trowbridge, or any of them, from any liability existing at the time of the passing of this Act under the said doed of trust.

## SCHEDULE A.

of in consideration of the sum dollars paid to me by do hereby bargain, sell and transfer and assigns, or sucl. persons as by law may become entitled to his or their personal property, shares in "The Ontario on the same conditions that I held the same immediately before the execution hereof.

And I the said do hereby accept of the said shares subject to the same rules, orders

As witness our hands this

day of

A. D. 18

(1)

(3)

## SCHEDULE B.

This to is certify that is a holder of shares in "The Ontario Mineral Lands Company" of the par value of upon which the sum of has

Given under the hands of the president and secretary, and under the seal of the said Company, this day of or offices hall seem btion and the Comreholders purpose; vince of

the city taining a ock, with tion and open to hall also s remain given in city of

ng may be last

the said

exander all and at the

he sum

ransfer trators his or Intarious, and ore the

of the orders

value has

under

## ABSTRACT OF TITLE.

The title to the foregoing lands is as follows:

- (1) All these lands were patented by the Crown to the Montreal Mining Company.
- (2) The Montreal Company conveyed them by the foregoing deed to Sibley and others.
- (3) By the act incorporating the Ontatio Mineral Lands Company (chapter 96 of 35 Victoria, Province of Ontario), these lands, excepting the Jarvis location and Wood's location, which had been previously sold, were vested in that Company in which the title now is.
- (4) There are no incumbrances of any kind.

