CIHM Microfiche Series (Monographs)

ICMH Collection de microfiches (monographies)



Canadian Institute for Historical Microreproductions / Institut canadien de microreproductions historiques



# Technical and Bibliographic Notes / Notes techniques et bibliographiques

L'Institut a microfilmé le meilleur exemplaire qu'il lui a

été possible de se procurer. Les détails de cet exem-

plaire qui sont peut-être uniques du point de vue bibli-

ographique, qui peuvent modifier une image reproduite,

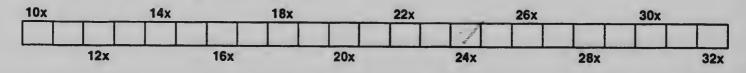
ou qui peuvent exiger une modification dans la métho-

de normale de filmage sont indiqués cl-dessous.

The Institute has attempted to obtain the best original copy available for filming. Features of this copy which may be bibliographically unique, which may alter any of the images in the reproduction, or which may significantly change the usual method of filming are checked below.

	Coloured covers /		Coloured pages / Pages de couleur
	Couverture de couleur		Pages damaged / Pages endommagées
	Covers damaged /		rages damaged / rages endominagees
	Couverture endommagée		Pages restored and/or laminated /
			Pages restaurées et/ou pelliculées
	Covers restored and/or laminated /		
	Couverture restaurée et/ou pelliculée		Pages discoloured, stained or foxed /
	Cover title missing / Le titre de couverture manque		Pages décolorées, tachetées ou piquées
	over the missing / Le the de couvertore manque		Pages detached / Pages détachées
	Coloured maps / Cartes géographiques en couleur		ages detached / r ages detachees
			Showthrough / Transparence
	Coloured ink (i.e. other than blue or black) /	Ľ	
	Encre de couleur (i.e. autre que bleue ou noire)		Quality of print varies /
			Qualité inégale de l'impression
	Colcured platers and/or illustrations / Planches et de illustrations en couleur		Includes an element of the second state
	Plandaes of Califiustrations en couleur		Includes supplementary material / Comprend du matériel supplémentaire
[7]	Bound with other material /		Comprend du materier supprementaire
	Relié avec a autres documents		Pages wholly or partially obscured by errata slips,
			tissues, etc., have been refilmed to ensure the best
	Only edition available /		possible image / Les pages totalement ou
	Seule édition disponible		partiellement obscurcies par un feuillet d'errata, une
ct.	Tight binding may cause shadows or distortion along		pelure, etc., ont été filmées à nouveau de façon à
	interior margin / La reliure serrée peut causer de		obtenir la meilleure image possible.
	l'ombre ou de la distorsion le long de la marge		Opposing pages with varying colouration or
	intérieure.		discolourations are filmed twice to ensure the best
			possible image / Les pages s'opposant ayant des
	Blank leaves added during restorations may appear		colorations variables ou des décolorations sont
	within the text. Whenever possible, these have been omitted from filming / II se peut que certaines pages		filmées deux fois afin d'obtenir la meilleure image
	blanches ajoutées lors d'une restauration		possible.
	apparaissent dans le texte, mais, lorsque cela était		
	possible, ces pages n'ont pas été filmées.		
	Additional comments / Commentaires supplémentaires:		
	commentaires supplementaires.		

This Item is filmed at the reduction ratio checked below / C:: document est filmé au taux de réduction indiqué ci-dessous.



The copy filmed hera hes bean reproduced thanks to the genarosity of:

National Library of Canada

The images eppeering here ere the best quelity possible considering the condition end lagibility of the original copy and in keeping with the filming contract specifications.

Original copies in printed paper covers are filmed beginning with the front cover end ending on the lest pege with e printed or illustreted impression, or the back cover when appropriete. All other originel copies are filmed beginning on the first page with e printed or illustrated imprassion, and ending on the last page with a printed or illustrated impression.

The last recorded frame on each microfiche shall contain the symbol  $\longrightarrow$  (meaning "CON-TINUED"), or the symbol  $\nabla$  (meaning "END"), whichever applies.

Meps. pletes, cherts, etc., may be filmed et different reduction retios. Those too lerge to be entirely included in one exposure are filmed beginning in the upper left hand corner, left to right and top to bottom, es many frames es required. The following diagrams illustreta the method: L'axempleire filmé fut reproduit grâce à la générosité de:


Bibliothèque nationale du Canada


Les images suivantes ont été reproduites avec le plus grand soin, compte tanu de la condition et de la natteté de l'exemplaire filmé, et an conformité avec las conditions du contret de filmege.

Las exemplaires originaux dont le couverture en pepiar est imprimée sont filmés en commençent par le premier plat et en terminent soit par la darnièra pege qui comporta une empreinte d'impression ou d'illustretion, soit per le second plat, selon le cas. Tous les autres exemplaires origineux sont filmés en commençant per le pramièra pege qui comporte une empreinte d'impression ou d'illustretion et en terminent par le darnière pege qui comporte une telle ampreinte.

Un des symboles suivants appareitre sur la darnière imege de chaque microfiche, selon le cas: le symbole → signifie "A SUIVRE", le symbole V signifie "FIN".

Las certes, plenches, tebleeux, etc., peuvent être filmés à des teux de réduction différents. Lorsque le document est trop grand pour être reproduit en un seul cliché, il est filmé à pertir de l'angle supérieur gauche, de gauche à droite, et de heut en bes, en prenent le nombre d'imeges nécessaire. Les diegremmes suivents illustrent le méthode.





1	2	3
4	5	6

O. H. M. S.

Gerald

Deputy Minister.


LABORA'TORY

OF THE

# INLAND REVENUE DEPARTMENT OTTAWA, CANADA.

BULLETIN No. 149

THE INSPECTION OF DOMESTIC WELLS



## LABORATORY

#### OF THE

# INLAND REVENUE DEPARTMENT

### OTTAWA, CANADA

#### **BULLETIN No. 149**

### THE INSPECTION OF DOMESTIC WELLS

#### OTTAWA, March 23, 1908.

W. J. GERALD Esq.,

Deputy Minister of Inland Revenue.

SIR,-Two established facts regarding typhoid fever, and enteric fevers generally, are the following :- 1st, the contagion of these fevers is essentially water-borne ; 2nd, they are characteristic of the Country rather than the City.

It is true that, when one case of typhoid fever originates in a city, we may generally expect to find it not a solitary case ; indeed, a more or less extended epidemic is the usual history. In country places, it is on the contrary, quite usual to find the malady restricted to individual families; and most physicians, having large country practice, are acquainted with households in which a more or less continuous succession of fever patients are found from one year's end to another.

It requires no great ingenuity to explain these phenomena. They are just what one might expect, who is at all well acquainted with the conditions of domestic water supply.

The procuring of a satisfactory supply of water; the maintenance of such supply in a state of purity ; and the more or less frequent inspection of the article, to ascertain its character, are matters which must chiefly interest the localities concerned. When, as in the case of most cities and towns, the municipal supply is obtained

from a single source, the problem of inspection becomes a comparatively simple one.

It is otherwise with smaller towns and villages, and with farms, where wells, usually the property of individuals are in use.

It is true that the widespread danger to health and life which results from the pollution of the single supply, in the case of a city or town, does not obtain in the case of wells. Excepting the wells of public schools, hotels, and a few of more or less public character, the danger is usually restricted to a single family. But wells supplying lodging houses, eating houses, factories, and especially bakeries, breweries and creameries, must not be forgotten.

While it is practicable and sometimes not difficult to effectively protect from pollution the river. lake, or other source of city supply, the protection of well supplies is much less easy. This is partly due to their great number, partly to their usually being placed in close proximity to the house, stables, privy, &c., and chiefly to the ignorance and thoughtlessness of those who use them.

The chief danger of water pollution lies in the readiness with which sewage may find entrance to an otherwise satisfactory supply.

203-11

The term Seurage has primary reference to the waste water carried by the sewers of towns having systematic drainage. It is applied generally to water rendered impure by having dissolved in it, the soluble matter from manure, privies, or household waste. It is characterized by both organic and inorganic impurities. The organic matter in sewage is partly living (microbial), and partly non-living (albumin, urea, &c.).

newage is partly living (microbial), and partly non-living (albumin, urea, &c.). These contents of sewage are not necessarily poisonous, in the strict sense; but, among the bacteris there may be those of specific disease (typhoid, diphtheria, &c.) In any case, sewage is an objectionable and disgusting constituent of water intended to be used for drinking and cooking, and it is dangerous, even if not actually toxic.

The organic matters of sewage are changed in character, and may even be completely destroyed, by filtration through sand or gravel, charged with such bacteria as are always found in what we may call normal conditions.

The characteristic feature of the most objectionable component of sewage, is its nitrogen. In whatever form this may originally have been present (area, albumin or other proteid, &c.) it turns up under the influence of efficient filtration, as nitrie acid, or may be completely removed, by the agency of plant life.

The inorganic impurities of sowage may be in part removed (phosphates, sulphates) but the chlorides remain.

Common salt (chloride of sodium) is the most characteristic and constant inorganic ingredient of sewage. It is present in most human food, is fed to cattle, horses, &e, as such; and in consequence of this, it finds its way into the urine and facces, and into dish water and general household slops. It persists in sewage, even after this has been, as already described, purified by filtration. Hence the presence of chlorides in drinking water cannot be taken as a conclusive proof that such water is until for food. We may go so far as to say indeed, that no naturally occurring water is free from chlorides.

It remains true, however, that the ground water of every locality is characterized by a certain limit of chlorine (in chlorides), and any considerable increase in this normal limit, especially if it is a fugitive or temporary increase, must be held to indicate pollution by sewage, unless other explanation can be furnished.

The reasonableness of this statement will appear if we make a brief study of the conditions of well supplies.

In March, 1900, the writer presented this subject in an address to the Ontario Provincial Health Association, and may be permitted to make some quotations from that address.

"When rain fails to the earth it is either absorbed by soakage, or it flows along the surface to lower levels. Usually both flow and absorption take place, but the ratio between the quantity earried off by surface flow, and that absorbed, varies with the nature of the soil, the degree of slope, and other conditions.

When the surface is nearly level, and porous, as is the case with ordinary arable land, most of the water will disappear by soakage, and if the rainfall is heavy, the ground will be wetted to a great depth.




Fig. 1.

(clay), represented by short lines, and underneath this again is a layer of rock-R. The rain which falls on the surface A, will gradually sink through the porous soil till it reaches the impermeable clay; and shortly after the rain ceases, we may have the state of things represented at the right hand side of the diagram, which shows the porous soil thoroughly souxed from the surface of the ciay up to the level B. This last is the socalled ground-water level ; and it is evident that the depth of the ground-water level, below the surface level, will vary with the rainfall, and with the thickness of the stratum S: will be highest " " heavy rain, and lowest after prolonged drought.

For every regu average may be struck, which is known as the mean annual ground-water level, and we may suppose B to represent this mean level for the area under consideration. If now, a well be sunk, as at W, to the clay, this well will contain water to the depth of the average ground water of the locality. If the well be carried iower, i.e., into the clay, the real t will not be to change the character of the water, but merely to enlarge the storage capacity of the well. Extensive areas of level iand, as in prairle regions, beaver meadows, etc., answer to the conditions described ; but certain other characteristics of ground-water must be considered.

Ground-water is never stagnant, but is moving more or iess rapidly towards some line of lower level, where a brook or river, or lake will generally be found. In Fig. 3, D represents a section of a stream, whose waters will evidently rise and fall with the level of the ground water, which supplies them ; and we must discriminate between this rise and fall, which is always gradual, and that sudden rise, of short duration, which results from the surface flow immediately following heavy rain.

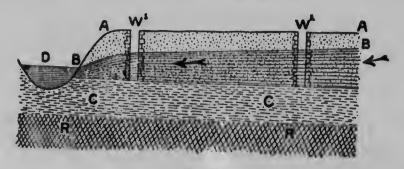


Fig. 2.

The flow of the ground-water will be in the direction indicated by the arrows, i.e., at right angles to the comme of the stream, and the line B B, will be a gradually sloping one, so that the well W ========= contain less water than W<sup>2</sup> at the same time, although the

It must not. how described, is at all com resulted essentially from which produced it, but may lie hune from the attrition of rock masses fields of Southern and Eastern Or

meth, and penetrate identical strata of sand, gravel, etc. supposed that stratification of so simple a type as I have Soil, by which I mean everything that is not rock, has operation of chemical and mee unical forces upon solid rock. The chief of these es have been, (1) the freezing of water in the pores of the rock, thus breaking it up, 3) the action of rain ; (3) the alternate expansion and contraction by heat and cold ; - attrition of stone upon stone at the bottom of rivers and iakes; (5) the movement of ege ice masses (glaciers); (6) solution of certain rock components, with the consequent falling apart of the residue ; (7) action of the roots of plants, which action is both mainteal and chemical; (8) chemical action by oxidation, formation of carbonates, etc. of these changes have taken place under water, and every part of the earth's sume has again and again been the bottom of lake or sea, so that soil formed by the mean ribed, does not necessarily remain on the spot -iles way. Thus, soils which have resulted about Algoma, now cover the of thing has happened the world

over ; and the carriers of these immense masses of clay, sand, gravel and boulders, have been ocean and river currents ; but above all gle sers and jeebergs.

An iceberg is not a large block of clean, p.re ice, but a section of a glacier, broken off by the lifting power of the ocean when the moving mass has been so far thrust into its waters that their buoyancy overcame the strength of the ice, and a huge mass anapped off, rose to the surface, and was carried out to see. This ice mountain contains, frosen into it, perhaps thousands of tons of rock detritus. It floats out to see, and wherever it melts, this soil-forming material is deposited, perhaps forming a heap or hill, perhaps being strewed along the course of the floating bergs. After a period of submergence, which may be hundreds of thousands of years in duration, subterranean forces cause, what was so long sea bottom, to become dry land ; and we can imagine the condition of things described without too much difficulty, since a little observation of regions quite accessible to us, s' ows us very marked traces of the period itself. Of course the influence of new 'orces comes into play on what is now dry land. Atmospheric effects, vegetable and animal life, sunshine and storm play their part in altering the surface; and in the end tims comes to be just what we find it, the very ground upon which we build our houses and in which we dig our wells.

In Fig. 3 we have a comewhat more complex section diagrammed, representing a state of things much more usual than the very simple conditions de cribed in Figs. 1 and 2.



Fig. ?.

Here we have the rocky substratum R, model or less contorted throughout, and upheaved as a mountainous ridge at R<sup>3</sup>. Conformable to the surface of the rock, but of varying thickness, we have a stratum of gravel, G, which crops out on the surface between 1 and 2. Lying on this gravel is a layer of clay, C, which varies in thickness, and comes to the surface at 2. Overlying this, is the soil, S. The line B<sup>1</sup>B<sup>2</sup>, represents, as before, the mean level of ground water, with a gentle slope towards the drainage stream D. The rain, which falls on the region 2 to 3, supplies this ground water, which is tapped by the wells, W<sup>1</sup>, W<sup>2</sup>, W<sup>3</sup>. It is at once evident why a well at W<sup>4</sup> remains dry, or only contains water when the season is abnormally wet. The rainfall on the rocky surface to the right of 1, is of course not absorbed to any great extent, but flows down to the gravelly surface between 1 and 2, and together with the rain falling on this surface, is absorbed by the gravel, and finds storage in it between the rock (R) and the clay (C). Here it accumulates in a second and lower water-bearing stratum, and the normal level for this water supply may be represented by the line N. Now it is evident that if any of the wells W<sup>1</sup> to W<sup>4</sup> be continued through the clay, they will obtain a water supply from this lower gravel ; and the well W<sup>4</sup> can get a permanent supply from no other source. W<sup>4</sup> then becomes an illustration of a so called 'deep well,' and in wet seasons, when the level rises above the normal N, say as high as N<sup>1</sup>, this well will overflow, or becomes what is called a 'flowing well,' on the principle that water rises to the same height in all tubes connected with a common reservoir.


If I have succeeded in making my subject understood, we are now prepared to begin the special enquiry that I wish to propose for your consideration. Up to this point, I have merely defined and illustrated certain terms that I = 0 is have to use repeate illy in the sequel. To recapitulate i riefly, I have spoken of three classes of wells, viz. : those fed from the normal groundwater, those fed from a deep or secondary water supply, and those so-called surface wells, which, like W<sup>4</sup> in Fig. 3, receive soakage water only, and contain a supply only when the ground in the immediate vicinity is wet, as in Spring and Autumn. All the ground-water wells diagrammed, are represented as dug down to subjacent clay ; but this is not a necessary condition. W<sup>3</sup> for example, would be none the less a ground-water well, had it been made no deeper than W<sup>1</sup> and W<sup>2</sup>. We have now to consider the character of the water which fills these three types of wells.

Rain water is not the chemically pure substance which it is often described as being. In the later stages of a prolonged rainfall, it is indeed very nearly pure, but the first portions of every shower wash out from the air, not only the gaseous impurities, which are the products of animal and vegetable decay-(Ammonia, compound or organic ammonias, suphuretted hydrogen, etc.)-but also those solid particles, rich in microbial life, which form the dust of the air, and are partly organic and partly inc ganic In character. This rainwater, failing upon the surface of the ground, flows along this surface, or soaks into it, taking momentarily into solution more and more of the soluble matters with which it comes into contact. These are partly inorganic saits, chlorides, sulphates, carbonates, silicates, etc. -- and partly organic matters of more or less complex nature, the products of the decay of vegetable and animal matter. If, for example, in Fig. 3, the region 2 to 3 is a cultivated farming country, somewhat sparsely inhabited, the organic impurities will chiefly be of a vegetable kind-rotting vegetation, the manure of the fields, etc.; but if it be a viliage or town, the organic matters will be more largely of animal, and especially of human origin. To these waste products the term sewage is properly applied. The ground-water of this region may be, therefore, much iess pure than was the rain water that feli on the surface gathering-ground. I say may be, for reasons which will be presently given.

We may dismiss the *inorganic* impurities with a word, by saying that, unless they are present so largely as to give a distinct taste to the ground-water, they are rarely of a kind to be dangerous to health. The *organic* matters must be more carefully considered. If they have originated in normal decay, they may be harmless from the point of view of health, even though far from appetizing when we remember their origin; but if they come from those conditions of decay which we call disease, they may be actively poisonous, and may contain the living germs of specific diseases, such as fevers, diphtheria, cholera, etc.

Percolation, through a fully scrated soil, has, however, the effect of bringing about purification of such water by the process of oxidation, a process by which organic matter is changed and microbial life destroyed. That this should be effective, the water must filter through several feet of sand or gravei; and although it is impossible to fix a definite minimum limit to the depth of such a natural filter, it is safe to say that we should insist on ten feet, at least, and prefer as much more as we can get. To this end it is necessary that the upper ten feet of the wall of a well should be made quite impervious to water, and the accompanying diagram shows how such a construction can

A well should be so constructed that no water could find entrance to it without fitration through a depth of soil, at least equal to the vertical distance between the ground level, and the lowest level of ground-water. To insure this it is necessary to have the mouth of the well raised a foot or more above the surface of the surrounding soil, and to have the brick (or stone) lining of the well backed up by a layer of puddled clay, a foot or more in thickness, and extending continuously from the level of the ground water quite up to the mouth of the well. DIAGRAM of well: showing a backing of puddled clay or other impermeable material between the brickwork and the porous strata through which the well is dug.



#### FIG. 4.

A-porous strata, such as sand, gravel, loam, shale, etc. B-impervious stratum, such as clay, rock without flaws, etc.

The accompanying diagram will serve to explain what is meant. By this construction surface water is prevented, by the impermeable clay backing, from getting entrance to the well until it has percolated through the earth to the line of level of the ground-water.

It will be quite clear that no one of the wells in Fig. 3 can be free from unfiltered, and consequently dangerous water, unless this precaution is taken, since even those which reach the ground-water may be polluted by the soakage of unfiltered surface water.

If now we study the gathering ground 1 to 2 in Fig. 3, we have a wild, rocky, and probably unsettled tract of land, free from animal impurity, and comparatively free from vegetable decay. Moreover, its distance from the point at which the water collected on it is used ( $W^3$ ), ensures thorough filtration, and we can see at once why the water of this deep stratum should be eminently pure and wholesome. Such water is, for obvious reasons, apt to contain more mineral matter in solution, and may even conform to the type of a true mineral water. Unless this be the case, it is evidently a very desirable domestic supply, and wells like  $W^3$  are always to be preferred when attainable. Even these, however, must be protected against soakage contamination, to which they are just as liable as those of any other type. This study has shown us that shallow wells, obtaining as they do, their supply from unfiltered soakage can never be safe for douestic use, although favorable circumstances may prevent them from becoming actively disease-producing; that ground-water wells, if properly protected from local contamination by soakage, are generally safe; while deep water wells, guarded from local soakage, are safest of all.

This study of well-water, in its origin, makes it quite easy to understand why the water contained in one well may be so different from that contained in other, and per-

Large towns and cities, as a rule obtain their water supplies from some single source, so that each family in a city of say 5,000 families is sup, lied with water of the same kind as the rest. It consequently becomes a matter of small cost to each family, to take care of this common source of supply, to have it examined from time to time, chemically and otherwise. There is generally a Board of Water Commissioners appointed to look after the matter, and an engineer whose special duty it is to see to the protection of the supply and its proper distribution.

Compare this with the case of 5,000 families resident in the country. It is probable that these obtain their supply from 5,000 different wells, each having its own peculiarities of situation and protection, and each well having a special interest only to the particular family drawing water from it. If the owner of one of these wells desires to have it examined with a view to determining its purity, the total cost of such examination falls upon himself, and any opinion procured hy him, has no value for his neighbours, and does not help them to a conclusion as to the purity of their wells.

Can no way be devised wherehy useful information regarding the safety of country wells may be obtained, which will be comparatively inexpensive, and therefore practicable? This is the question which I seek to answer affirmatively.

In the first place we may conclude that normal ground-water is a safe source of supply. Owing, however, to the fact, that the soil and sub-soil of one locality differs from that of another locality in nature of constituent materials, their depth, compactness or porosity; contiguity to neighbouring heights of land, or to swamp; as well as in amount of annual rainfall, we cannot expect ground-water to have the same characters everywhere. What we may expect is that in a given geological and topographical area, the ground-water will have a certain definite character. If the soil consist largely of limestone debris, we shall find hi-carbonate of lime in the water, if gypsum characterize the soil of the locality, we shall find sulphate of lime in the water, if chlorides be present in the soil, then chlorides will be found in the water, and so on. In a neighbouring area, separated, say, by a ridge of granite from the first, and having a soil resulting chiefly from the weathering and disintegration of granite, we shall find a ground-water much softer than the first, and having small quantities of silicates, and other products of the disintegration of granite in solution. Now all the wells, and there may be hundreds of them, which are dug into this ground-water, will fall into a class by themselves, and exhibit common characters, provided that local soakage is prevented and the water they contain be the uncontaminated ground-water of that region. How then will an individual well be affected, in whose case sewage finds entrance ? Organic matter will increase, and especially will this be true of nitrogenous organic matter : phosphates and chlorides will be increased, nitrates and nitrites may be found in it, and a bacteriological examination may reveal the presence of the colon bacillus. To determine all this, a full analysis is of course needed. What I propose to do, is to confine attention to some one characteristic, and to select that one which is most surely and certainly determined. This I find to be the Chlorine in Chloridee.

The determination of chlorine, in chlorides, is one of the simplest and most definite estimations that a chemist can be called upon to make. Owing to the presence of common salt (chloride of sodium) in human food, and its use by domestic animals, it is always found in sewage, so that any notable admixture of sewage with a well water, at once raises the chlorine percentage.

Chlorine is, however, invariably present in normal ground-water, and the question arises for each region : "How much chlorine is normally present in the ground-water of this locality ?" Of course the answer can only be given after analysis of normal samples,

203-2

but once it is known, any marked variation from that standard, stamps a well of that region as suspicious, and justifies discontinuance of its use until fuller examination can be made. It must not, however, be forgotten that contiguous wells, like  $W^2$  and  $W^5$  in Fig. 3, may obtain their water from entirely different sources, so that it becomes necessary to take depth, and other factors into consideration. The lower or second water-bearing stratum may have a very different normal content of chlorine from the first, or ground-water proper; but its number will also be a fixed one, and if once known, it will be as easy to detect any sewage contamination in this kind of well as in the other.

It is also to be noted that the normal chlcrine number for a given area, will vary from month to month, and will be especially affected, by unusually heavy rainfall, or by prolonged drought. But experience shows that variations, due to these causes, are insignificant in comparison with those resulting from sewage contamination.

For many years past I have endeavoured to put this method to the test of experiment, and for that purpose I have collected personally and by deputy, over 730 samples of well water, chiefly within the drainage area of the Ottawa Valley. The difficulties which lie in the way of any single individual's accomplishment of so gigantic a task as this, are almost insurmountable; and I can only hope to illustrate the subject in a very imperfect way from the data in my possession. The first difficulty is to obtain samples which represent the normal ground-water, and the normal deep water supply or supplies. Very few country wells are protected against surface soakage by the method indicated in Fig. 4, and I may say here, that I think the Provincial governments might profitably entrust to certain of their officials whose work takes them to different parts of the country, as in the case of the Road Inspectors, the Board of Health Officers, &c., the additional duty of seeing that new wells are properly protected from surface drainage. It costs very little more to properly protect the well by tamping clay behind the stones when the well is being made, or by using concrete, than to finish it in the unscientific way in which we find this important matter usually performed, and I am sure that it is ignorance rather than any wish to save a few dollars at the risk of health, which explains the unsatisfactory condition of nearly all the wells which I have visited.

If, in each topographical area, we could find a few thoroughly protected wells, of known depths, and of whose history a full record had been kept, we should possess the data which we require, and which we cannot now obtain with any such certainty as would give a sure basis for the illustration of the scheme I have suggested.

It is by so much the more important that new wells should be constructed in such a way as to fulfil these conditions.

On 13th October, 1899, I personally visited forty-three wells, chiefly on farms, in the district between Kinburn and Packenham, in the county of Lanark. This is an extensive clay region, fairly level, except quite near Packenham, where the land dips towards the Mississippi river. The Mississippi rises in a series of small lakes, about eighty miles west of Packenham, in the townships of Abingdon, Barrie and Clarendon, in Addington county. These townships are very thinly settled, and the whole course of the river is through a region but little affected by human habitation. With the exception of the towns of Perth and Almonte, it may be said to be quite as nature left it, and a purer gathering ground could not be wished. This is proved by the fact that a sample of the river water taken at Pakenham gave only two parts of chlorine per million. No doubt, this small content of chlorine is chiefly derived from sewage, for, although the organic inatter of sewage may change by oxidation as already explained, the chlorine remains, to tell the tale of past sewage pollution. In the case before us, the amount is too small to give any concern for the purity of the river water. No doubt there are points on the river, (e.g. just below the town of Perth) where locally, a higher chlorine figure would be found, pointing to local and serious sewage contamination. But the volume of the river is so large, that by the time the sewage has distributed itself uniformly throughout it, the figure 2 per million, for chlorine, has been reached, and the organic impurities have been fully oxidized.

The following numbers were obtained for seven wells in the region referred to, the wells having a depth of less than 10 feet, and being of the kind called surface wells :---

Well.	Depth.	Chlorine per million.	Well.	Depth.	Chlorine per million.
· · · · · · · · · · · · · · · · · · ·	9	10	5 6 7	8 feet	

Why are these numbers so much higher than the river water gave? There is but one answer—the wells are dug in soil which is more or less saturated with sewage. Not one of these wells, so far as I could learn, was protected by a clay backing (see Fig. 4) from soakage, and consequently. most of them are contaminated with sewage which has undergone no such amelioration by soil-filtration as would have resulted from proper construction. Not one of them is certainly a safe well, while No. 7 cannot but be a most dangerous supply.

In the following table I have placed the numbers resulting from examination of 21 wells, varying from 10 to 20 feet in depth. These samples were taken on the same day, and from the same region :---

Well.	Depth. 20	Chlorine.   Well. 4   12	Depth.	Chlorine,
23 3 5 6 7 8 9	12	$\begin{array}{cccccccccccccccccccccccccccccccccccc$		54 58 59 50 50 50 50 50 50 50 50 50 50

It is quite likely that most of these wells derive the main portion of their supply from the ground-water of the locality, but it is very certain that most of them are contaminated with soakage water. The first four are among the deepest of these wells, and as likely to be true ground-water wells as any, yet their chlorine content is not high, in fact, the very highest chlorine numbers in this list correspond to decidedly shallow wells, whose contamination by sewage is heyond a doubt.

The following six wells are examples of deep wells, and should give pure water; if properly protected from soa's age of surface water. This they are not, however, and I cannot feel sure that the chlorine they contain is not, at least in part, due to sewage.

Deep well.	Depth.	Chlorine.	Deep well.	Depth." Chlo	rine.
-	. 25			25	
	35 . 46	56 58 (in rock)		$25\ldots$ $25\ldots$	

Two wells in this region answer to the type of mineral springs. They contain respectively 3775 and 3700 parts of chlorine per million. It is quite evident that this chlorine has a mineral, and not a sewage, origin, and I mention them to show how marked a distinction exists between such wells, and the ordinary domestic well.

Later in October, I collected, partly in person, and partly by deputy, seventy symples of well waters along the Montreal road, through the villages of St. Joseph, Blackburn and Cyrville, and the adjacent country. Of the wells less than ten fe t deep, eight contain less than eight parts chlorine per million and thirteen others gave chlorine varying from 16 to 250 parts, six wells yielding more than 100 parts per million. Most of these wells were so evidently unprotected that I was prepared to find them dangerously contaminated, as the result showed them to be. Of hirty one wells having a depth between ten and twenty feet, only two gave less than 10 parts of chlorine; fourteen gave more than 100 parts, and five more than 200. There can be no doubt whatever, that most of this chlorine has a sewage origin.

Of deep wells the following is the record :--

Deep wells.	Depth.	Chlorine.	Deep wells.	Depth.	Chlorine,
1		2	6	. 22	86
2	. 21	6	7	1	. 110
3	. 26	26	8	. 27	280
4	. 30	52	9	23	670
ð	96	52	10	155	830

It is noteworthy that the increase in chlorine corresponds to an increase in depth, if we omit the numbers six, eight and nine in this list. Number six is in a hotel yard, and the well is not properly protected; number eight is twenty-five years old, has no pump, and shows every sign of neglect in its surroundings, and number nin is eighted years old, not protected from soakage, and dug in soil which has been used as a garden and otherwise from immemorable tin e.

I have made, at different times similar collections of well-water complete com-Peterboro, near Hamilton, and at several places nearer Ottiwa. The analytical data have a special interest for the neighbourhood in question; but for such a general study as we are now making, it seems scarcely worth while to quote them. They emphasize the point to which I have already alluded, viz.; the difficulty of a certaining the true chlorine value of normal ground water. If any considerable number of properly protected wells existed in a given locality, there would be no difficulty about this matt r, or at least, the difficulty would be much lessened.

As already pointed out, this work is properly the dity of township and village municipalities. During the eight years which have elapsed since I brought it to the notice of the Provincial Board of Health of Ortario, no attempt has been made by any municipality, so far as I know, to carry out the plan then outlined.

Because I am impressed with the importance of the subject, I have asked and obtained your permission to make some further investigations; and the subjoined report upon inspection of wells in the towns of Oakville, Weston and Richmond Hill, .'orms a second attempt to demonstrate the usefulness of the method of testing well supplies, which I have just described.

I may explain that I do not consider the subject as one properly belonging to this Department of the Public Service; and it is rather as an object lesson, than with any view to its further prosecution, by the Department of Inland Revenue, that I have recommended the undertaking of the work now reported. The municipalities immediately concerned are the proper agents in the matter. They are best acquainted with the details necessary to give maximum value to the investigation. It will be seen that the information obtainable in a hurried visit to distant towns, is far from complete or satisfactory. The depth of the wells, their age, the frequency with which they are cleaned, their protection, construction and other features; the depth of water which they contain at different seasons of the year; the nature of the strata which they penetrate, and many other details, are either quite unknown, or very imperfectly known to me. It would be a matter of no great expense for each municipality interested to obtain and record this information; and such a record would be of immense value to the chemist in forming his opinion.

The work recorded in the accompanying tables has been done upon 32 wells in each of the towns of Weston and Richmond Hill, and 64 wells in Oakville Ont.

The information obtainable in regard to the wells was so very limited that I have sought to secure a basis for interpretation of analytical results, by doing a much greater amount of work upon these samples than is contemplated by the plan already described. Thus, in addition to determining the chlorine values, I have determined the aikalinity, and the temporary and permanent hardness. This is done in order to ascertain whether the water supplied hy neighbouring wells, of similar depth, is derived from the same ground water. The information thus obtained is far from satisfactory. Where a well is walled up with limestone, the hardness of the water will be much affected by this fact, and further influenced by the length of time that the water lies in contact with the stone.

By much the best way to get the information needed for interpreting results of analysis, is to have it at first hand, from the well-digger. The date of sinking, the depth, the nature of the soil, the protection of the well, the extent of flow, the variation of level with the season, frequency of cleaning, &c., these are the important facts needed, and they could easily be ascertained by local endeavour. A stranger visiting the town for a day or two, is fortunate if he secures the water itself, and a chance hint or two regarding the well.

The depth of the well, as given in the tables, is, in most cases mere guess work; an approximation made by the man employed as a guide.

The time of the year is favorable to the protection of wells from fresh sewage; so that much would be learned in regard to the safety of these wells, if a comparison could be instituted between their chlorine value as here recorded, and that found in April or May, when the frost is ont of the ground.

Such conclusions as I think can safely be reached, are noted in the tables The number designating each well, enables its location in regard no other wells, to be seen by reference to the accompanying diagram.

The o der in which the well's appear in each table is chosen so as to put contiguous wells together, as far as possible. Where a considerable distance is known to separate wells, a line is left blank in the table. It will not do, however, to interpret juxtaposition of numbers in the table, as indicating juxta-position in the wells. The linear distance between one well and the next, is unknown to me. In some cases it may not exceed 100 feet; in other cases it may be a quarter of a mile. It is evident that exact knowledge on this point, while easily attainable by the local authorities, would require the expenditure of much time and labour on the part of a visiting inspector.

All other information needed to make the tables useful, is contained in the column headed 'R marks.'

Finally I would draw attention to the fact that the results contained in these tables cannot be expected to greatly interest others than the residents of Weston, Richmond Hill and Oakville, except in so far as they throw light upon the application of the method of inspection which I have already described.

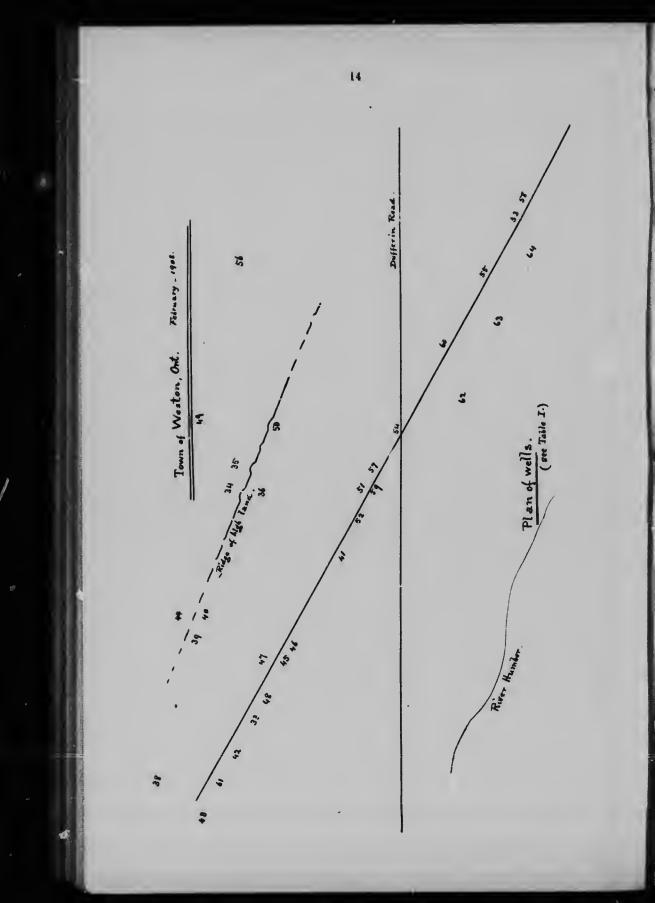
Even to the municipalities named, they only serve as the beginning of an investigation, which if completed at all, must be completed by themselves. The town of Oakville, probably contains over 500 wells. Thus it will be seen that the sampling of sixty-four, selected almost at random, and examined only once, cannot be regarded as more than a very superficial treatment of the question. I trust that we shall hear further of the matter.

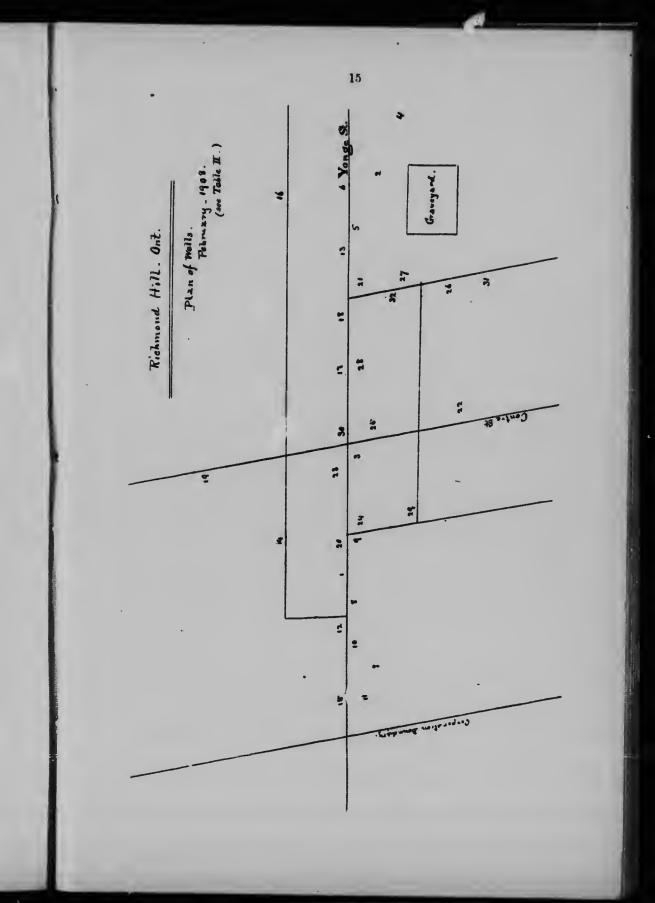
This is not alone a subject of interest to country and village dwellers. Very large numbers of city people spend their summers in the conntry, and make use of well-water. Every autumn finds them bringing back to town a certain amount of typhoid fever, contracted doubtless, through the use of impure well-water. This is an aspect of the case which may reasonably appeal to city dwellers.

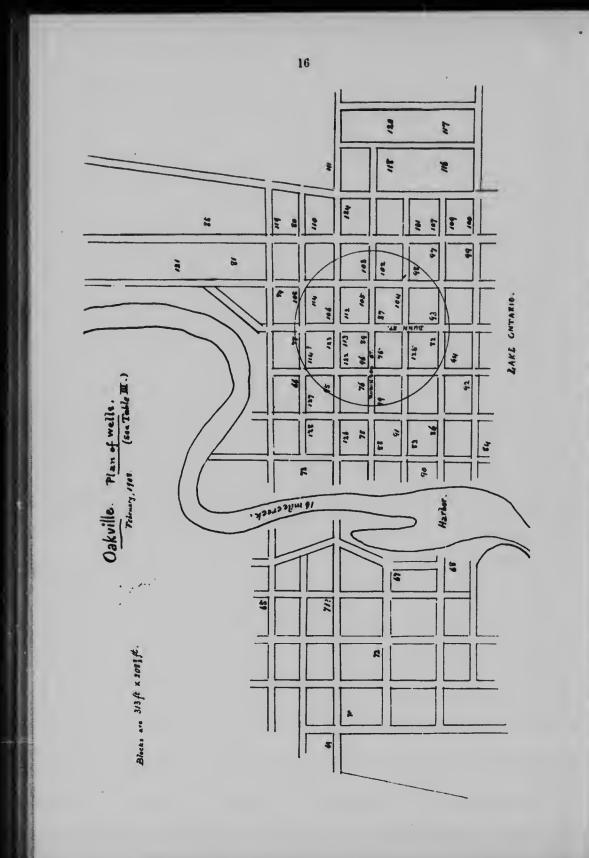
I beg to recommend the publication of this report as Bulletin No. 149.

I have the honour to be, sir, Your obedient servant,

> A. McGILL, Chief Analyst.







# TABLE I.-WELL WATERS-TOWN OF WESTON, ONT., FEB., 1908.

			[illion.		H	ARDN	E85,	
Number.	Depth in Feet.	Description.	Chlorine per Million	Alkalinity.	'i'otal.	Permanent.	Temporary.	Remarks.
43	22	Old, brick, iron pump	24	120		84	1 123	
61 42	12		28				1	
37		strainer. New, stone, iron pump	20 202	106 129	157 291	60 173		
33	1 1	Brick, wood pump	40	112		175	118	This may be mineral chlorine.
48	1	Old, stone, wood nump	162	140	246	118		
45	15	LEON DOMEST	62	260	342	73		
46	Shallow,	Brick, from pump.	64	207	302	151		
47	14	Brick, wood pump	122	109	268	162		These high chlorides suggest sewage.
41	10	Old well, wood pump.	34	151	190	34	156	anene men amorides auffices scatties
52	16	Stope, wood pump	14.	115	123	0		
01	17	Old, brick, wooden pump	94	168	269	112		Is suspicious.
57 59	30 25	Iron pump, brick.	302	339	420	89	331	This should be looked into.
54	20	NR7	56	154	.35	90		
60	19	Wood pump, brick	36	168	211	90		
62	15		42	120	235	140	95	
55	10	······	16	87	64	0	64	The low chlorides in these wells
63	30	Iron pump, brick	8	88	106	11	95	proof that the normal ground wate
53	30	Wood pump, brick	18	154 112	185 151	28 28	157 123	> in the East end of Weston doe
58	2		16	129	146	11	123	not contain mineral chlorine
64	20	Iron pump, brick	20	106	134	28	106	except in traces.
38	102	Iron tump, new well	18	190	84	23	61	,
39		Old well, brick	46	126	196	56	140	
40	20	Old well, brick	106	129	280	179		Very suspicious.
44	30	Old, wood pump.	76	146	151	28	123	tory adoptoroun.
34	20	Wood pump, brick	14	95	140	39	101	
33	1	11 11 11 11 11			174	95		Why are these wells higher in chlor-
36	20	Iron pump, brick			190	75	115	ine than is No. 34 ?
49 50	30 22	11 11	34	92	118	50	68	)
00	22	Brick, cement, top, iron pump,		1				These are isolated wells, and no
56	20	13 years in use			213	95	118	comparisons are possible.
00	20	Iron pump, brick.	32	160	207	78	126	)

NOTE.-Alkalinity, is an expression, in terms of CaO, for the total bases existing as Carbonates. Hardness, is an expression, in terms of CaO, for the total alkaline earth bases (essentially lime and magnesia) present in solution. Hardness is known as 'permanent' when these bases are in combination as Sulphates or Chlorides, and as 'temporary' when they exist as Carbonates. When the Alkalinity is notably in excess of the temporary hardness, this is due to the presence of Sodium Carbonate in the water.

# TABLE II.--WELL WATERS, TOWN OF RICHMOND HILL, ONT.-FEB. 1908.

			lillion.		Нл	DNR	HN.	
Number.	Depth in feet.	Description.	Chlorine per Million	Alkalinity.	Total.	Pernauent.	Temporary.	Remarks.
15		Stoned, wood pump	80	123	235	112	123 129	
11 7		Brick, wood pump Iron pump, wind driven	84 92	$\frac{156}{207}$	146 302	101	201	j ides. This is suspicious.
10	20	Old well, wood pump	46 68	199, 207	263 235	67: 28	196	Water of similar character.
12 8	20 20	Iron pump, brick Old well, wood pump	148	232	392	208		The high permanent hardness is note- worthy also high chlorine. Compare with No. 9.
1	20	Iron pump, stoned	80	224	252	84	168	WINE I'V W
20 9	20 23	Iron pump, brick	56 110	$\frac{224}{168}$	246 297	$\frac{22}{129}$	224 168	
24	20	Brick, old wood pump	60	157	202	45	157	
23	15	Wood pump, cement top, sp- rings from quicksand	22	162	196	28	168	
3	38	Brick, wood pump	36	151	213	45	168	
30 25	33 20	Iron pump, brick, water salty Old well, bricked, wood pump	570 94	356 132	342 280	11 168		A 'mineral 'water ?
17 28	25 20	Brick, iron pump Brick, iron pump	48 46	216 148		0 28	224 151	
18	30	Wood pump, brick	780	216	414	218	196	Is this mineral chlorine? Is of sus- picious character.
21	30	Brick, wood pump	52	174		50	174	pre total estimate estim
32 27	30 80	Wood pump, bad platform Wind mill pump, water from	178	194	386	185	201	Suggestion of past sewage pollution.
21	00	sand	164	<b>2</b> 35	409	234	175	
26 31		Brick, cleaned 4 mos. ago Flowing well	40 26	137 132		28 0		
13 5	<b>30</b> 20	Stone, wood pump Wood pump, bricked	52 10	168 150				
6	26	Brick	98	160	274	129	140	
2	30	Iron pump	32	143	162	22	140	
- 4	?	Wood punip	22	160	162	0	162	
16	40		136	174	240	123	123	Chlorine is suspiciously high.
14	20	Brick, wood pump	76	179	224	62	16:	
19	15	Brick, wood pump	48	140	174	45	129	
29	20	Brick, new well	56	126	123	11	11:	2
22	20	35 year≈old, brick, wood pump	132	13	30	168	3 140	Chlorine is high, but may have a mineral origin, as the permanent hardness suggests.

TABLE III.—WELL W	ATERS, TO	OWN OF (	AKVILLE	ONTFEB.	1908.
-------------------	-----------	----------	---------	---------	-------

				fillion		ARDS	ER:	_
Number.	Depth in feet.	Description.	Chlorine per Mullion	Alkalinity.	Total.	Permanent.	Temporary	Kemarks.
77 114 96 123 106 122	15 15 16 ? 10 12		60 530 56	148 381 171	129 190 392	22 28 50 50 101	140 342 140	a square of about 16 blocks, would form an interesting study if they had the same depth, or if their in- disidual depths were accurately known,
113 112 76 96 89 105	13 15 15 15 38	both with well and cistern. Iron pump, stoned Stone, iron pump, sand Open well, stoned, low ground Iron pump, stoned Open well, stoned Stoned, iron pump.	86 36 970 160 74	-		118 62 168 140 112	813 179	fi chlorine content should appar- be less than 100 parts per what en is the meaning of the num es found for No. 76, 96, 102
103 79 75 87 102 104 125	16 18 13 14 15 14 ?	Tiled, iron pimp. Iron pump, stoned Open well, stoned Open well Iron pump, stoned Open well Iron pump, stoned	24 10 70 16 170 92		235 202	6 11 01 151 123 123	14 101 129 137 135 135 112 118	low choice content. Why so high chloring in the remaining wells of the group? These questions can only be answered by further exam- inations. But they should be dis- quieting to residents of this part
82 93 96 97	15 15 12 ?	Stoned, no pump	25 36 36	Ĩ		140 56 5	140 1-14 1-14 1-14	of the test The hardnee in Nos. 123, 76 and 96; also 102 and 2° implies that these ay 1 feet from a distinct source, So title is known about the wells of
101 107 109 100 99	9 9 15	No pump, No pump, stoned. Iron pump. No pump, stoned.	1: 10.	1489 	2412 78 112 3102 112	1	1282 1282 1282 1282 1282 1282 1282 1282	= group, that no certain inference possible. If Nos. 107 and 109 fix the chlorine of the region, the othern should be further examined.
92 94	18 20	Open well, stoned		224 185			New	
83 86	? 18	Iron pump, stoned	78 56	188 148	l k		10.9	
88 91	? 14	Iron pump, stoned Open well, stoned	144 58	151 126	1111 1111		-	
78 1 <b>26</b>	14	Open, stoned	24 190	92 231	101 188	, 0		V t used for cooking, &c. Why has tins well a bad reputation ?
66 127 128	7	Open well, stoned Iron pump Iron pump, stoned	58 80 34		246 213 78	2		
74 108	? 13	Iron pump, tiled	64 32	146 87	202 84	112 6	9k 78	1
80 119 110	36 15 14	Open well, stoned Stoned, iron pump	64 30 64	140 120 179	140 118 224	17 0 84	123 118 140	
118 120	15 20	Open well, stoned Iron pump, cement platform,	52	157	185		112	
116 117	16	stoned. In shed, iron pump. Iron pump, Artesian, 53 feet in rock.			140 252 146	56 50 0	84 202 146	Said to have "sulphur" su ell at times.

			lillion		31	ARD	N KRB.	_	
Number.	Depth in feet.	Description.	in Description.	Alkalinity.	Total	Permanent.	Temporary.	Remarks.	
124	2	Stoned, iron pump	1 78	123	185	84	101		
65	12	Open well, stored	80	133	363	129	134		
66	15	п н	58	154	246	112	134		
67	15	Stone, wood pump	co	182	238	67	171		
68	. 16	Stone, iron pump	16	160	179	28	151		
69	7	Stoned, iron pump, in shed	248	137	358	210	148	Of doubtful character.	
70		Stoned, iron pursp			1			1	
71	?		98	92	252	151	:101		
72	15	Open well, stone, cement platform	42	115	179	67	112		
73	16	tron pump, stoned	40	115	146	28	118		
81	30	19 18	64	199	286	112	174		
84	13	19 19 ·····	242	266	498	263	,235	Should be further examined	
85	15	Open well, stoned	12	165	168		157		
121	13	.4 44	56	129	196	73	123		
90	15	Iron pump. stoned	50	165	224	50	174		
111	2	Stoned, Iron punip	34	126	157	28	129		
15			164	132	286	151	135	11	

### TABLE III-WELL WATERS, TOWN OF OAKVILLE, ONT.-FEB. 1908-Concluded.

Note.—Judging by the number of wells in Oakville which shew less than 50 parts of chlorine, there is no apparent reason why any of these wells should contain more than this. The higher numbers are easily explained on the assumption that the gathering ground (the surface soil of the town) is more or less saturated with animal waste. It should be quite easy to demonstrate the correctness or otherwise of this

### APPENDIX.

I have been asked to describe apparatus, solutions, etc., needed to carry out the method of testing for Chlorine.

The following are needed :

#### Apparatus.

1	Burrette, 50 cc. graduated in 1-10	82.00 1.00
1	vlass funnel (2 inch.) stirrer	0.10
	(White saucers will do.)	
1	10 cc. pipette 50 cc. graduate flesk	0.20 0.20
		84.15

#### Reugents.

1. Distilled water.

is ily ess his 2. Solution of Nitrate of silver, 4.7887 grammes of the crystals to 1 litre.

Each 1 cc. of this solution corresponds to 1 milligramme of Chlorine, (in chlorides.)

3. Chromate of Potash, a 5 per cent. solution.

4. Solution of Sodium Chloride, 1.648 grammes per litre.

Each 1 cc. contains 1 milligramme of Chlorine.

The method of working is so simple that it may easily be learnt by any one having an elementary knowledge of chemistry, in a few hours. It is fully described in Sutton's Volumetric Analysis, (published by J. and A. Churchill, London) and in other similar works. Best, however, by personal instruction. The sum of the su

Exceptional samples of water may require preliminery treatment; but these are so rarely met as to be negligible, or they may be sent to properly qualified analysts for an opinion.

