CIHM Microfiche Series (Monographs) ICMH
Collection de
microfiches
(monographies)



Canadian Institute for Historical Microreproductions / Institut canadian de microreproductions historiques

0 1995

Technical and Bibliographic Notes / Notes techniques et bibliographiques

The Institute has attempt copy available for filming may be bibliographically of the images in the represignificantly change the echecked below.	 Feetures of t unique, which sduction, or wi 	this copy wh may after an nich may	ich Y		lul a été p sxemplair bibliograp reproduite	ossible de e qui sont hique, qu e, ou qui p ithode no	imé la meilleu se procurer. I peut-être uni i peuvent moi peuvent axige rmala de film:	Les détails d iques du poin difier une im- r une modifie	e cet it de vue ige cation
Coloured covers/				Г	Colo	ured page	15/		
Couverture de coul	PUF			Į		s de coule			
Covers damaged/						s damaged	.,		
Couverture endome	nagée			Ĺ		s endomn			
Covers restored and	/or laminated/					restored	and/or lamin		
Couverture restauré	e et/ou pellicul	ée .	•	L			s et/ou pellic		
Cover title missing/				г	/ Page	discolou	red, stained o	s famout (
Le titre de couvertu	re manque			Ľ	Pager	décoloré	es, tachetées d	ou piquées	
Coloured maps/				Г	Pages	detached	1/		
Cartes géographique	s en couleur			L.		détachée			
Coloured ink (I.a. of	ther than blue o	or black!/		_	Cham				
Encre de couleur (i.				ŀ		through/ parence			
Coloured plates and				_	- Ouali	ty of prin	t uspice/		
Pianches et/ou illust	rations en coule	eur		L			de l'impressio	n	
Sound with other m				_	Conti	nuous pag	ination/		
Ralié avec d'autres d	locuments			L		tion cont			
Tight binding may co	puse shadows o	r distortion		_	In aluc	les index(es)/		
La reliure serrée peu				L	Comp	rend un (e	des) Index		
distorsion la long de	la maces intéris	ibre ou de la							
` = _	- marga arter a						taken from:/		
Blank loaves added d	uring restoration	n may appea	ır		Ca tra	A G6 1,911-1	tëte provient:		
within the text. Who	mever possible,	these have			Title p	age of iss	ue/		
been omitted from fi Il se peut que certain		,	-	L.			la livraison		
lors d'une restauretion	os pagas etanen	dess la tente							
mais, lorsque cela éta	it possible, ces	pees n'ent	•			n of issua	•		
pas été filmées.						e gepart (de la livraison		
					Mosthe	red/			
				L.	Généri	que (pério	odiques) de la	livraison	
Additional comments	v-1								
Commentaires supplé									
75 gs									
This item is filmed at the re Ce document est filmé au to	duction ratio d	hecked below	W/						
10X 14X			wessous.						
C see		18X		22X		26>	(30×	
		,				V			
12X	16X		20X	*	24X		28×		32×

The copy filmed here has been reproduced thanks to the generosity of:

Special Collections Division
University of British Columbia Library

The images appearing here are the best quality possible considering the condition and legibility of the original copy and in keeping with the filming contract specifications.

Original copies in printed paper covers are filmed beginning with the front cover and ending on the lest page with a printed or illustrated impression, or the back cover when appropriate. All other original copies are filmed beginning on the first page with a printed or illustrated impression, and ending on the lest page with a printed or illustrated impression.

The last recorded frame on each microfichs shall contain the symbol → (meaning "CONTINUED"), or the symbol ▼ (meaning "END"), whichever applies.

Mape, plates, cherts, etc., may be filmed at different reduction ratios. Those too large to be entirely included in one exposure are filmed beginning in the upper left hand corner, left to right and top to bottom, as many frames as required. The following diagrams illustrate the method:

L'exampleire filmé fut reproduit grèce è la générosité de:

Special Collections Division
University of British Columbia Library

Les imeges suivantes ont été reproduites evec le plus grand soin, compte tenu de le condition et de la netteté de l'examplaire filmè, et en conformité avec les conditions du contrat de filmega.

Les examplaires originaux dont la couverture en papier est imprimée sont filmés en commençant par le premier plat et an terminant solt per le dernière page qui comporte une ampreinte d'impression ou d'illustretion, soit per le second plat, selon le ces. Tous les autres examplaires originaux sont filmés en commençant per le première page oui comporte une empreinte d'impression ou d'illustration et en tarminent par la dernière page qui comporte une telle empreinte.

Un des symboles suivents sppereitre sur le dernière image de chaque microfiche, seion le cas: la symbole → signifie "A SUIVRE", la symbole ▼ signifie "FIN".

Les cartes, planches, tableeux, etc., peuvent être filmés é des taux de réduction différents. Lorsque le document est trop grend pour être reproduit an un seul cliché, il est filmé à pertir de l'engle supériaur geuche, de gauche à droite, at de haut en bas, en prenant la nombre d'images nécessaire. Les diagrammes suivents lilustrent la mèthode.


1	2	3

1	
2	
3	

1	2	3
4	5	6

MICROCOPY RESOLUTION TOT CHART

(ANSI and ISO TEST CHART No. 2)





PPLIED IMAGE

1653 East Main Street Rochester, New York 14609 USA (716) 482 - 0300 - Phone

(716) 286 - 5989 - Fox

BENCEM COLUMNIA

YA POU

CONSULTING COMMITTEE AND SPECIAL CONTRIBUTORS



HON. RICHARD McBRIDE, PresidentVictor.
B. T. ROGERS
DR. M. S. WADE
RICHARD H. ALEXANOER
MARK BATE
WILLIAM C. MORESBY
His Honour John A. Forin
CAPT. J. W. TROUP
Hon. C. A. SEMLIN
F. C. WADE, K. C
AMES COOPER KEITH
ROBT. E. MCKECHNIE, M. D., C. M Vancouver Author of Chapter on Medical Profession.
WILLIAM BURNS, B. A



Copyright, Canada, Nov. 2, 1911, R. W. Lemb.

BRITISH COLUMBIA

FROM THE EARLIEST TIMES TO THE PRESENT



BY

HIS HONOUR, F. W. HOWAY

JUDGE OF COUNTY COURT OF WESTMINSTER PRESIDENT OF ART, HISTORICAL AND SCIENTIFIC SOCIETY

AND

E. O. S. SCHOLEFIELD

PROVINCIAL LIBRARIAN AND ARCHIVIST

PROFUSELY ILLUSTRATED

THE S. J. CLARKE PUBLISHING COMPANY VANCOUVER PORTLANO SAN FRANCISCO CHICAGO WINNIPEG



152.368 HK F5210.1 336H8

BRITISH COLUMBIA

FROM THE EARLIEST TIMES TO THE PRESENT

A PROPHECY

"I do believe that the day will coma, and that many now present will live to see it, when, a portion at least of the lands on the other side of the Rocky Mountains being also brought into colonization and guarded by free institutions, one direct line of railway communication will unite the Pacific to the Atlantic."—Edward, Lord Lytton, July 8, 1858.

AUTHOR'S FOREWORD




THAS BEEN a trite saying that the history of British Columbia has yet to be written. While there are a number of histories of this Province in existence, they are in every case partial and incomplete. Many phases of the subject have never yet been even touched upon. Much new material has, in the past

few years, been brought to light; so that the time has now arrived when a comprehensive history can be prepared.

The authors have in their possession a large number of very rarc pamphlets and scarce volumes, some of which are in Spanish and Italian, that have hitherto escaped attention. They have had access to extensive collections of original letters and diaries—the real sources of history—which throw a new light upon the past. All these will be laid under contribution.

Already the people of this country have begun to realize the necessity for the preservation of this fascinating story. Only a few of the brave men who were among the first actors in the drama of this western wilderness are now with us. The records and journals left by those who have gone before are disappearing one by one. The destruction, within the past six months, of the valuable collection of material gathered together by the Pioneer Society in Victoria and the Native Sons strongly accents the necessity for multiplying these



FIRST SPANISH CHART OF STRAIT OF JUAN DE FUCA, 1790 From original manuscript in Provincial Archives.



EARLY VIEW OF NANAIMO, SHOWING OLD BLOCK-HOUSE.

records so that they will be preserved. In this way they will also be more accessible to the public. Many of these first-hand sources of information now are gone forever.


Merely to state the facts of history is not difficult for one possessed of the information; but to give a correct impression of the conditions existing in the early days, to give what is called the "local colour," necessitates personal contact with original sources. The authors have for many years made it a point at every opportunity to interview the pioneers, many of whom are now gone, and they have received at first hand the stories of the lives of those who took part in the stirring events of pioneer days.

And this, after all, is but another proof that history, properly so called and properly written, must find its basis in the biographies of the actors in the scene. In the beginning our Province lay so far removed from its natural sources of supply that none but the more daring and intrepid had courage to face the difficulties of a journey of thousands of miles from home and civilization into an unknown wilderness, there to lay the foundations of a great empire on the Pacific slope. And this statement holds good even to the present time; for it requires to-day the same energy, ability and disregard of personal comfort to pioneer the unknown, uninhabited and almost inaccessible portions of the Province that characterized the brave men and women who originally came here.

There is no page of history more replete with varied incident than that which contains the stories of the pioneers of this country—not alone those who came with the gold rushes, but those who, in later years, developed the almost unknown interior of the Province, who laid the foundations of the industries of the interior and built up the great cities of the coast.

"It is a tale half told and hardly understood A tale it is of lands of gold That lay toward the sun."

The whole story—most romantic and interesting—from prehistoric times to the present day will be given in this work. The apocryphal voyages of Sir Francis Drake, the story of Juan de Fuca, the progress of Russian and Spanish discoveries, the coming of Captain Cook, the maritime fur trade, including details of the work of Captains Gray and Kendrick, the overland advance, the Nootka, Oregon and San Juan boundary disputes, the explorations of Vancouver, the journeys of Fraser, Thompson and other fur traders, the Astoria venture, the regime of the Hudson's Bay Company, the origin of the Colony of



No. 1.—HIS EXCELLENCY RICHARD BLANSHARD—First Governor of Vancouver Island.

No. 2.—HIS EXCELLENCY ARTHUR E. KENNEDY—Governor Vancouvar Island, 1864-1868.

No. 3.—HIS EXCELLENCY SIR ANTHONY MUSGRAVE—Governor of British Columbia, 1865-1871.


No. 4.—SIR JAMES DOUGLAS, K. C. M. G.—Govarnor of Vancouvar Island 1851-1884 and of tha Mainland, 1858-1884.

Vancouver Island, Cariboo and the great gold excitement, the Indian troubles, the formation of the Colony of British Columbia and the life of Governor Douglas, the union of the two colonies, confederation and railway difficulties, the growth and development of the Province, and the later political history will be fully dealt with.

To make the history complete and worthy of a place in every student's library, it is intended to include as an appendix the principal Acts, Treaties, Agreements, Charters and Conveyances which are connected with the subject. At present these valuable documents are practically inaccessible to the general reader. This collection will add greatly to the value of the work and will render it indispensable to anyone who wishes to be familiar with the story.

THE HISTORICAL ILLUSTRATIONS

Among the historical works of the Province, the proposed history will be the first to be profusely illustrated with engravings of the pioneers and their institutions. Instead of the common stock illustrations, it will contain a great many historical pictures which have never before been reproduced, as well as a representative collection of views of present-day interest. The plans as at present outlined involve the expenditure of a large amount on this novel feature of the work, which will make it unique among Provincial histories. The illustrations will represent the most advanced development of the photo-engraver's art. Those shown in this prospectus are but a sample of the large number of engravings which will depict every stage of British Columbia's growth—religious, educational and commercial,—its founders and builders and its institutions.



OLD GOVERNMENT BUILDINGS, VICTORIA.

Familiarly called "The Bird Cages."



ENGLISH BAY BEACH, VANCOUVER.

SOME OF THE CHAPTER HEADINGS

The following outline, which is far from complete, is intended to show only in a general way the ground to be covered. The limits of this space will not permit of a complete table of contents, nor is it practical to attempt to name in advance every topic which will receive attention. It is to be expected that as the work of research and writing progresses, additional topics will be suggested and modifications will be made in the division and arrangement of the chapters. Suffice it to say that all of the subjects here mentioned, and many others, will be treated in the proposed history.

The Approach

Fusang and the Buddhist explorer, Hoei-Shin, A. D. 499. Search for the North-west Passage—DeFuca, DeFonte, Maldonado. From the East: The Russian expedition, Bering's three yoyages, Tchirikoff. The advance northwest from Mexico—its reasons: Juan Perez, Heceta, Bodega, Maurelle. Extracts from the diaries of Crespi and Peña.

The Discovery

Cook's last voyage, 1778, resulted in founding the maritime fur trade. Hanna, Lowrie, Guise, Portlock, Dixon, Colnett and Duncan. The advent of Meares. Captains Gray and Kendrick and the American vessels, Columbia and Washington. Circumnavigation of Vancouver Island. The later Spanish voyages: Quimper. Haro, Elisa, Galiano and Valdez. The coming and mysterious disappearance of LaPerouse.

Result of the Fur Trade

The Nootka difficulty. Spain's claim. The seizure of Meares's vessels. The Spanish armament. The Nootka convention. Spanish settlements on the coast.

Vancouver and His Work

His survey of the coast. His unsuccessful controversy with Quadra. Vancouver's return and the Convention of Madrid. The repossession of Nootka.

The Hudson's Bay Company and the North-West Company

Their respective origins and their rivalry. The voyage of Alexander Mackenzie.

The North-West Company Takes Possession

The exploits of McLeod, Fraser, Stuart, Harmon and Thompson, and the first trading posts on the Fraser and Columbia. Recently discovered information on the work of Thompson.

Other Trading Ventures

The Astoria venture, the outgrowth of the Lewis and Clark Expedition, 1804-06. Its forts along the lower Columbia. Its trials and difficulties lead to its absorption by the North-West Company. The foundation of Kamloops.

Experiences and Adventures of the Fur Traders

Loss of the Boston. Captivity of Jewett. Tonquin disaster. Sketch of maritime fur traders.

Union of the Hudson's Bay Company and the North-West Company

Causes leading to it. Massacre of Seven Oaks. License of exclusive trade. Life of Dr. John McLoughlin. Governor Simpson, his life, work and travels.

Beginning of the Oregon Dispute

Treaty of 1818 and 1827, with diplomatic and international discussions. Warre and Vavasour's secret mission—facts now published for the first time. Great immigration, 1840-1843. Last days of McLoughlin.

Extension of the Hudson's Bay Company's Operations

Forts McLoughlin, Simpson, Taku, Alexandria and Langley. The Llama, the Beaver, the Cadboro, Fort Yale, Fort Hope, with sketch of Peter Skene Ogden and other fur traders.

Beginnings of Vancouver Island

Removal of the Hudson's Bay Company's headquarters. Selection and foundation of Victoria. Discovery of coal. Formation of Colony of Vancouver Island. Richard Blanshard, the first Governor. His provisional council. The germ of Esqui. lalt Naval Station. Coal mines at Nanaimo.

Representative Government on Vancouver Island

First Legislative Assembly, 1856-1860. First supply bill. Sketches of early legislators. Parliamentary investigation into conduct of the Hudson's Bay Company.

Gold

Discovery in Queen Charlotte Islands, 1852; on mainland, 1856. Great rush, 1858. Indian war of 1858.

Formation of Colony of British Columbia

Selection of its name by Queen Victoria. Inaugural formalities. First Governor, Douglas. Coming of the Royal Engineers. Ned McGowan wr. Judge Begbie.

Governor Douglas, 1854-1864

His constructive policies. Road construction: Lillooet and Cariboo roads. Fiscal policy. Land and mining regulations. Gold escort. Sketch of his legislation.

Advance into the Interior

Discovery of gold in Quesnelle River. Gold-bearing creeks of Cariboo. Second great rush, 1862. Overland parties. Big Bend excitement.

Vancouver Island, 1858-1863

Its social life. Effects of gold excitement. MacDonald's bank. Legislature of 1860. Free trade.

Legislative Council

Its formation, members, work. Agitation for separate Governors. Seymour, Governor of mainland; an estimate of him. Chilcotin war.

The Boundary Line and San Juan

The international commission. The survey. The disputes of the commissioners. Cutler's historic pig. General Harney lands on San Juan. Preparation for war. Visit of General Winfield Scott. Temporary arrangement for joint occupancy.

Vancouver Island as a Separate Colony

Arthur Kennedy, Governor; an appreciation of him. His troubles with the Legislative Assembly. Decrease in production of gold. Temporary decline. Agitation for union of the two colonies, 1866.

United Colony of British Columbia

Governor Seymour, 1866-1869. Governor Kennedy retires. Removal of capital to Victoria. Agitation for confederation. Yale Convention, its genesis, work, results.

Confederation

Death of Governor Seymour. Governor Musgrave ordered to bring about confederation. The proposed terms. Their discussion in the Legislative Council. Terms finally adopted.

First Ministries

McCreight administration, 1871-1872; its defeat and reason therefor. DeCosmos government. Texada scandal. Duel representation.

Railway Difficulties

Early surveys, Palliser and Hector, 1859-60. Moberley's explorations. Work of other survey parties. Dissatisfaction at non-commencement. Walkem's mission to England. The Carnarvon terms. Secession talk. Lord Dufferin's visit. The Elliott government.

Walkem Government, 1878-1882

The railway question again. Secession resolution, 1878. Government dock scandal. Settlement of railway difficulty.

Completion of C. P. R.

Beaven government, 1882-1883. Defeated but retains office. Want of confidence resolution. Smithe government. The last spike in the C. P. R. Its extension to Vancouver. Squatter's claims and adjustment.

Continuation of Smithe Government

A. E. B. Davie government. Robson Government; his life, character and work. Redistribution bills. The Theodore Davie government. New Parliament buildings. Davie appointed Chief Justice. Turner government; its dismissal by Governor McInnis. Financial difficulties.

Development of the Kootenay Mining Region

The LeRoi mines and Rossland. The Hall mines and the Nelson. Atlin excitement. The bountary country. Grand Forks and Granby. Coal mining. Growth and development of fishing and lumber industries. The Crows Nest Pass Railway and coal fields.

The Semlin-Cotton-Martin Government

Its inherent weakness. Mr. Martin's resignation demanded. His dismissal. The dismissal of the Semlin-Cotton-Martin government by Governor McInnis. Martin forms government; shortest lived in our history. Martin government defeated at the polls. The Dunsmuir government. Governor McInnis himself dismissed. Hon. Richard McBride, Minister of Mines. His resignation and his reasons. The Prior government. Chimney Creek scandal results in dismissal of Prior government. Settlement of Alaskan boundary 'ispute.

Hon. Richard McBride Becomes Premier

Retained power by majority of one. Grand Trunk Pacific agreement. Kaien Island investigation. Change effected in finances. Era of surpluses commences. Canadian Northern Railway agreement and Hon. Mr. McBride's railway policy. Conservation of public domain. Better terms.

While such a work as is here proposed will, necessarily, contain, for completeness and for reference, a certain amount of material of an informational kind, the history proper will be a brilliant and fascinating narrative that all will read as they read a novel—with unabated interest.

Dates and 'tatistics constitute the dry bones of history. It will be the ambition of the authors so to clothe this skeleton of a distant past that it shall, as far as possible, exhibit to those who live and work here one hundred years hence, not only the life of those working here fifty years ago, but also the rushing life of those working here to-day.

The authors promise to treat every city, town and locality with equal justice and impartiality. Distant and sparsely populated parts

of the Province will not be overlooked to give undue consideration to the larger cities and commercial centers; but every element of historical interest and pioneer settlement will receive due consideration. And, as far as the limits of the work will permit, those who have laboured for the upbuilding of the Pacific Province and the uplift of society will receive that recognition which their unselfish labours deserve.

With the hope that this work will receive the consideration and encouragement its importance deserves this is respectfully submitted.

Historray ED. Scholieu.




PUBLISHER'S ANNOUNCEMENT

The people of British Columbia are to be congratulated that the work of writing the proposed history has been undertaken by the two persons best fitted to do it—Mr. E. O. S. Scholcfield, the Provincial Librarian and Archivist, and His Honour Jr. & Howay. This work will be the fruition of years of research and special preparation. On all sides both men are acknowledged to hold the highest rank as authorities on local history, and the work which they are to write will he, without doubt, the last word on the subject.

There are some topics that cannot consistently be treated at length in the narrative form of the History as outlined in the preceding pages. These will be covered in separate chapters, and the publishers take pleasure in announcing the following writers and their special topics: Dr. Robt. E. McKechnie, the Medical Profession; William Buras, B. A., Principal of the Provincial Normal School, Education; James Cooper Keith, one of the early bankers of the Province, Banks and Banking. The names of these writers is sufficient assurance that the special chapters will be on the same high plane as the rest of the work.

Should the citizens of this Province give us sufficient encouragement to complete such a work as is here contemplated, it will be published within a reasonable time. The number of copies issued will be limited to the number of orders taken in advance of publication, and orders taken are not subject to countermand. The history will be in three royal octavo volumes, printed on fine book paper and handsomely and substantially bound in English buckram.



KAMLOOPS-Showing Grade of C. P. R.



GRANVILLE STREET-Looking north from Dunamuir Street, Vencouver.



TOP PICTURE—Earliest view of Govarnment Street, Victoria, showing old Bastion of Hudson's Bay Company's Fort.

MIDDLE PICTURE—Haids Indiana in Canoe—From contemporary drawing, dated 1793.

BOTTOM PICTURE—Interior view of Fort Victoria.




NORTH VANCOUVER FROM FERRY WHARF.



HASTINGS STREET, VANCOUVER-Looking west from Richards Street.





No. 1.—CAPT. JAMES COOK, R. N.—Femous Circumnevigetor. Discovered Nootka Sound, 1778.

No. 3.—CAPT. GEORGE VANCOUVER, R. N.

No. 3.—SIR ALEXANDER MACKENZIE—First white men to reach shore of the Pecific overland.

Arrived July, 1793.

No. 4.—DAVID DOUGLAS—Noted Botenist. Dougles Pine wee nemed in his honor.

No. 5.—SIR HARRY BURRARD NEALE, R. N.—Burrerd Inlet was nemed efter him.



VIEW OF VANCOUVER HARBOR AND SHIPPING.



EARLY VIEW OF COLUMBIA STREET, NEW WESTMINSTER.






J. W. HORNE'S REAL ESTATE OFFICE-After the Vancouver Fire,



MEARES' LONG BOAT ENTERING THE STRAIT OF JUAN DE FUCA-From an old engraving.



HASTINGS STREET WEST FROM CAMBIE STREET.



JUDGE NEEDHAM AND PARTY AT DR. CARRALL'S CARIBOO OFFICE-Settlement of "Grouse Creek War."



OX-TEAM AT CLINTON HOTEL WITH FREIGHT FOR THE CARIBOO IN THE SIXTIES.



BIRD'S-EYE VIEW OF VICTORIA IN 1878.



VIEW OF VICTORIA IN 1860.



VIEW OF SPANISH FORT, NOOTKA SOUND, FROM CONTEMPORARY DRAWING DATED 1703
Original in Provincial Archives. Never before published.





).ARLY VIRW OF GOVERNMENT STRRET, VICTORIA-Looking south from "Brown Jug Corner."



Spizure of Captain Colnett of the British Ship Argonaut, by Don Esteban Martines, Spanish Commandant,



No. 1.—DR. THE HON. JOHN SEBASTIAN HELMCKEN—Speaker of Colonial Legislature, Vancouver Island, 1836-1866. The Doyen of British Columbia Pioneers.

No. 2.—DR. W. F. TOLMIE—A distinguished officer of the Hudson's Bay Company, for many years in charge of Fort Niaqually. Buil—e first stone and concrete residence in Victoria.

No. 3.—HON. RODERICX FINLAYSC:—Chief Factor of Hudson's Bay Company, with Sir James Douglas built Fort Victoria.

No. 4.—ALEXANDER CAULFIELD ANDERSON—A noted Chief Factor of Hudson's Bay Company. An explorer; blased Hope Trail; Collector of Customs at Victoria under Sir James Douglas.



VIEW OF NATURAL GALLERY ON GALIANO ISLAND-From an old Spanish drawing, made about 1792.





CELEBRATION IN HONOR OF THE COMING OF AGE OF THE DAUGHTER OF THE PAMOUS NOOTKA CHIEF, MAGUINNA, ABOUT 1793-From an old Spanish engraving.



GOVERNMENT HOUSE, NEW WESTMINSTER



BARKERVILLE, WILLIAMS CREEK, CARIBOO, BEFORE THE FIRE.




BRITISH CAMP ON SAN JUAN ISLAND DURING PERIOD OF DUAL OCCUPATION—The United States maintained a post at the other end of the island.



SCENE ON OLD CARIBOO ROAD.



EARLY VIEW OF YALE, THE OATEWAY TO CARIBOO, ON FRASER RIVER.



No. 1.—SIR MATTHEW BAILLIE BEGBIE, 1858-1894.—The great Chief Justice of British Columbia.

No. 2.—THE HON. MR. CHIEF JUSTICE DAVID CAMERON—First Chief Justice, Vanconver Island,
No. 3.—THE HON. MR. CHIEF JUSTICE NEEDHAM—1865-1870,
No. 4.—THE HON. GEORGE H. CAREY—First Attorney-General.



ENGRAVED BY ANGELL ENGRAVING CO. PRINTED BY EVANS & HASTINGS LTD.

