

CIHM/ICMH Microfiche Series.

б

CIHM/ICMH Collection de microfiches.



Canadian Instituta for Historical Microreproductions / Institut canadian de microreproductions historiques

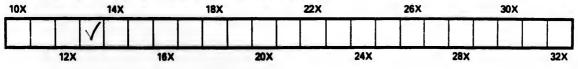


Technical and Bibliographic Notes/Notes techniques et bibliographiques

The Institute has attempted to obtain the best original copy available for filming. Features of this copy which may be bibliographically unique, which may alter any of the images in the reproduction, or which may significantly change the usual method of filming, are checked below. L'Institut a microfilmé le meilleur exemplaire qu'il lui a été possible de se procurer. Les détails de cet exemplaire qui sont peut-être uniques du point de vue bibliographique, qui peuvent modifier une image reproduite, ou qui peuvent exiger une modification dans la méthode normale de filmage sont indiqués ci-dessous.

	Coloured covers/ Couverture de couleur	\checkmark	Coloured pages/ Pages de couleur	C F
	Covers damaged/ Couverture endommagée		Pages damaged/ Pages endommagées	t
	Covers restored and/or laminated/ Couverture restaurée et/ou pelliculée		Pages restored and/or laminated/ Pages restaurées et/ou pelliculées	f a
	Cover title missing/ Le titre de couverture manque		Pages discoloured, stained or foxed/ Pages décolorées, tachetées ou piquées	
	Coloured maps/ Cartes géographiques en couleur		Pages detached/ Pages détachées	ך 1
	Coloured ink (i.e. other than blue or black)/ Encre de couleur (i.e. autre que bleue ou noire)	V	Showthrough/ Transparence	Ň
	Coloured plates and/or illustrations/ Planches et/ou illustrations en couleur		Quality of print varies/ Qualité inégale de l'impression	e
	Bound with other material/ Relié avec d'autres documents		Includes supplementary material/ Comprend du matériel supplémentaire	r
Y	Tight binding may cause shadows or distortion along interior margin/ Lare liure serrée peut causer de l'ombre ou de la		Only edition available/ Seule édition disponible	
	distortion le long de la marge intérieure Blank leaves added during restoration may appear within the text. Whenever possible, these have been omitted from filming/ Il se peut que certaines pages blanches ajoutées lors d'une restauration apparaissent dans le texte, mais, lorsque cela était possible, ces pages n'ont pas été filmées.		Pages wholly or partially obscured by errata slips, tissues, etc., have been refilmed to ensure the best possible image/ Les pages totalement ou partiellement obscurcies par un feuillet d'errata, une pelure, etc., ont été filmées à nouveau de façon à obtenir la meilleure image possible.	
	Additional comments:/ Commentaires supplémentaires:			

This item is filmed at the reduction ratio checked below/ Ce document est filmé au taux de réduction indiqué ci-dessous.



The co to the

The im possibl of the filming

Origina beginn the las sion, o other o first pa sion, a or illus

The las shall co TINUE whiche

Maps, different entirely beginn right and require method aire détails ues du t modifier ger une filmage

/ Iées

re

y errata ed to

nt ne pelure, içon à

32X

The copy filmed here has been reproduced thanks to the generosity of:

Matropolitan Toronto Library Canadian History Department

The images appearing here are the best quality possible considering the condition and legibility of the original copy and in keeping with the filming contract specifications.

Original copies in printed paper covers are filmed beginning with the front cover and ending on the last page with a printed or illustrated impression, or the back cover when appropriate. All other original copies are filmed beginning on the first page with a printed or illustrated impression, and ending on the last page with a printed or illustrated impression.

The last recorded frame on each microfiche shall contain the symbol \longrightarrow (meaning "CON-TINUED"), or the symbol ∇ (meaning "END"), whichever applies.

Maps, plates, charts, etc., may be filmed at different reduction ratios. Those too large to be entirely included in one exposure are filmed beginning in the upper left hand corner, left to right and top to bottom, as many frames as required. The following diagrams illustrate the method:

2

1

L'exemplaire filmé fut reproduit grâce à la générosité de:


Metropolitan Toronto Library Canadian History Department

Les images suivantes ont été reproduites avec le plus grand soin, compte tenu de la condition et de la netteté de l'exemplaire filmé, et en conformité avec les conditions du contrat de filmage.

Les exemplaires originaux dont la couverture en papier est imprimée sont filmés en commençant par le premier plat et en terminant soit par la dernière page qui comporte une empreinte d'impression ou d'illustration, soit par le second plat, selon le cas. Tous les autres exemplaires originaux sont filmés en commençant par la première page qui comporte une empreinte d'impression ou d'illustration et en terminant par la dernière page qui comporte une telle empreinte.

Un des symboles suivants apparaîtra sur la dernière image de chaque microfiche, selon le cas: le symbole \longrightarrow signifie "A SUIVRE", le symbole ∇ signifie "FIN".

Les cartes, planches, tableaux, etc., peuvent être filmés à des taux de réduction différents. Lorsque le document est trop grand pour être reproduit en un seul cliché, il est filmé à partir de l'angle supérieur gauche, de gauche à droite, et de haut en bas, en prenant le nombre d'images nécesseire. Les diagrammes suivants illustrent la méthode.



1	2	3
4	5	6

REET DIRECTORY

RONTO

11-1-14

Containing a Complete List of the Streets of the City, with their Location; the remodelled Street Railway Routes; the Fire Alarm Boxes, etc.

PRICE, 10 CENTS.

TORONTO: Competition, 200 Yonge Street.

1892.

JUBILEE --- TEMPERANCE HOTEL -56 Louisa, and 60, 62 & 64 Teraulay Sts. TORONTO, CANADA.

LUCAS HOUSE

Near the new Municipal and County Buildings, and within a block of Yonge of Queen Street Cars. Being in the very centre of the City, and easy of access to Business, the Wharves and Railway Depots, the public Halls and Churches, —visitors will End a convenient and comfortable home during their stay in Toronto, and at moderate prices.

The weekly Boarding Department is carefully con-

Haversterray

ducted, intoxicants being completely excluded from the house, and quietness fully maintained. Prices from \$5.50 to \$4.00 per week, strictly in advance.

STREET DIRECTORY

Containing a Complete List of the Streets of the City, with their Location; the remodelled Street Railway Routes; the Fire Alarm Boxes, etc.


ing to

en To

PRICE, - 10 CENTS.

TORONTO : BUTCHABT & GOODFELLOW, 288 YONGE STREET.

1892.



A.

- 12- 14

f

FC

 $\begin{array}{c} \mathbf{A} = \left\{ \begin{array}{c} \mathbf{A} & \mathbf{A} \\ \mathbf{A} & \mathbf{A} \\ \mathbf{A} & \mathbf{A} \\ \mathbf{A} \\ \mathbf{A} \\ \mathbf{A} \end{array} \right\} = \left\{ \begin{array}{c} \mathbf{A} & \mathbf{A} \\ \mathbf{$

THE REPORT

NHUHHO CALL

TORONTO

STREET DIRECTORY.

The following are a few of the principal thoroughfares of the City, each having a street railway.

Yonge Street runs north from the Bay, and is the Dividing Line between the East and West portions of the City.

King Street runs east and west from bet. 71-73 Yonge. Queen Street runs east and west from bet. 171-173

Yonge to City limits.

Spadina Ave. runs north from Front west opp. Queen's Wharf to Bloor.

Dundas Street runs north from bet. 1004-1006 Queen w. Bloor Street runs from bet. 794-796 Yonge east to Sher-

bourne and west to City limits.

Sherbourne Street rans north from Esplanade cast, third east of Jarvis.

Parliament Street runs north from the Bay to Howard, fourth east of Sherbourne.

Broadview Ave. runs north from Eastern Ave., first east of Harris, east of the Don.

College Street runs west from bet. 448-450 Yonge to City limits.

Church Street runs north from Esplanade east to Bloor, second east of Yonge.

Carlton Street runs east from bet. 441-443 Yonge to Don River.

McCaul, runs north from bet. 222-224 Queen west to College.

2

The Ontario Mutual Life Assurance Co.

is, with one exception, the oldest Canadian Life Assurance Company.

The Ontario Mutual Life

has paid the largest ratio of cash profits to policy-holders of any Life company doing business in Canada.

The Ontario Mutual Life

is a HOME COMPANY, so that while we support it we support the country that supports ourselves. Its funds remain in the hands of our own people, and are not exported to enter into the commerce of any foreign country.

The Ontario Mutual Life

does its business on a CASH BASIS; the policy-holders are not liable to any assessments.

The Policy-Holders

of the ONTARIO MUTUAL LIFE own all its funds and control its management through a Board of Directors, whom they elect from among themselves.

Assets, - over \$2,000,000 Assurance in Force, - \$15,000,000

HEAD OFFICE, - WATERLOO, ONT. TORONTO OFFICE, - 32 CHURCH ST. J. L. TROY, City Agent.

8

Abbey Lane, runs east from bet. 35-87 Sherbourne. Abbs, runs west from bet. 14-16 Brockton road. Abell, runs north from King west, first west of Asylum grounds.

Addison Ave., runs west from Perth, first south of C.P. R. track.

Adelaide East, ruus east from bet. 109-111 Yonge. Adelaide West, runs west from bet. 116-118 Yonge. Adelaide Place, runs south from 511 Adelaide west. Admiral Road, runs north from opp. 71 Lowther ave. Agnes, runs west from bet. 300-302 Yonge. Albert. runs west from bet. 218-220 Yonge. Albert Ave., runs north from allace ave. Alexander, runs east from 1 93-495 Yonge. Alhambra Ave. runs north from Boustead ave. Alice, runs west from bet. 278-280 Yonge. Allen Ave., runs east from bet. 261-263 Broadview ave. Alma Ave., runs west from bet. 78-80 Gladstone ave. Alpha Ave., runs west from the top of Sackville. Amelia, runs east from opp. 560 Parliament. Anderson, runs west from 137 College ave. Anderson Lane, runs west from bet. 172-174 Simcoe. Anne, runs east from bet. 429-431 Yonge. Argyle, runs west from bet. 192-194 Shaw. Argyle Place, runs north from 24 Bruce. Armstrong Ave., runs west from Dufferin, second north of Bloor west.

Armour, runs north from King west, first west of Shaw. Army Terrace, runs south from a lane that runs bet. 87-39 McMurrich.

Arnold Ave., runs south from opp. Fire Hall, Wilton

Arthur, runs west from bet. 344-346 Bathurst.

Ashby Place, runs north from 498 King east.

Atlantic Ave., runs south from King west, first west of Pacific ave.

Augusta Ave., runs north from 182 St. Patrick.

88nir-

ders

supands ex.

are

conors,

00

00

ST

BOOKS! NEW AND SECOND-HAND. The Dominion Book Store

is situated opposite Wilton Avenue, on the west side of Yonge Street, Nos. **286** and **288**. Books, new and second hand, are bought, sold or exchanged by

SUTHERLANDS,

at the above address.

PRINTING Neatly and Promptly Executed.

THE CENTRAL TRACT DEPOT. Tracts and Pamphlets Printed.

MRS. W. S. HAMBLY

918 Dundas St., Toronio.

FANCY GOODS, SCHOOL SUPPLIES, ETC.

MILLINERY and DRESSMAKING, Latest American Styles. Real Art Stamping and Indian Work a Specialty.

D. SUTHERLAND,

288 Yonge Street.

- Austin Ave., runs east from Pape ave., seventh north of Queen east.
- Avenue, runs west from Elizabeth, second north of Hayter.
- Avenue Lane, runs west from bet. 240-242 Elizabeth.
- Avenue Place, runs west from bet. 99-104 Hazleton ave. Avenue Road, runs north from Bloor west, opp. Queen's Park.
- Badgerow Ave., runs east from Pape ave., sixth north of Queen east.
- Bain Ave., runs east from Broadview ave., first north of Withrow ave.
- Baldwin, runs west from bet. 174-182 McCaul.
- Balmoral Ave., runs west from Avenue road, second north of Cottingham.
- Balmuto, runs north from opp. 19 Czar.

Vest

d or

ess.

ted.

P!

ty.

- Balsam, runs west from Charlotte, first south of Ade-
- Bank, runs west from bet. 554-558 Dufferin.
- Barrett Ave., runs north from Soho, first east of Wil-
- Bartlett Ave., runs north from Bloor west, second east of Dufferin.
- Barton Ave., runs west from Bathurst, second north of Bloor west.
- Baseball Place, runs south from 665 Queen east.
- Bathurst, runs north from Front west, opp. C.P.R.
- Battye Ave., runs east from Broadview ave., first south of Danforth ave.
- Baxter, runs east from bet. 925-927 Yonge.

West.

- Bay, runs north from Esplanade west, first west of
- Beachell, runs north from Mill to Front east, opp. Don
- Beaconsfield Ave., runs north from bet. 1152-1154 Queen

The first the second of the second second

Bear, runs north from bet. 238-240 St. Patrick.

Beaty Ave., runs north from King, first west of Dowling ave.

Beau, runs north from Elm ave, first east of Glen road. Bedford Road, runs north from Bloor west, second east of St. George.

Beatrice Ave., runs north from Arthur, second west of Bellwoods ave.

Bell, runs east from bet. 195-197 River.

6

Bellair, runs north from bet. 82-84 Bloor west.

Bellevue Ave., runs north from Bellevue Place, first west of Augusta ave.

Bellevue Place, runs west from bet. 24 Augusta ave. and Denison Square.

Bellefair Ave., runs north from Queen east, second west of Lee ave.

Bellford, runs north from G.T.R. track, second east of Pape ave.

Bellwoods Ave., runs north from bet. 766-768 Queen w. Bellwoods Place, runs west from bet. 126-128 Claremont. Belmont, runs west from bet. 980-982 Yonge.

Berkeley, runs north from Esplanade east, first west of Parliament.

Bernard Ave., runs west from bet. 124-128 Avenue road. Berryman, runs west from bet. 95-97 Davenport road. Berti, runs north from bet. 58-62 Richmond cast.

Best Place, runs east from a lane off Bruce, first west of Shaw.

Beverley, runs north from bet. 270-272 Queen west.

Bin Scarth Road, runs east from foot of McPherson ave east.

Birch Ave., runs west from Yonge, first north of railroad.

Birtle Ave., runs west from Jones' ave., bet. Doel and Sproatt aves.

Birtle Ave., runs west from Willoughby ave., first north of Conduit.

owling

road. d east

rest of

t west

e. and

west

ast of

m w. mont.

est of

road.

est of

erson

rail-

and

orth

Bishop, runs west from bet. 103-119 Davenport road. Bismarck Ave., runs east from bet. 773-775 Yonge. Blackburn, runs north from west end of Close. Blackburn Terrace, runs south from Gerrard east, first

east of Blackburn: Blackmore Lane, runs east from bet. 68-70 Davenport

road. Blair, runs east from Abell; first south of Queen west: Blair Ave.; runs north from bet. 82-84 Sydenham. Blake, runs north from G.T.R.; first west of Jones' ave.-Blake Ave., runs west from Christie, first north of Bloor.-Bleecker, runs north from bet. 186-188 Carlton. Blevins' Ave., runs east from bet. 143-145 Sumach. Bloor East, runs east from bet. 735-737 Yonge. Bloor West, runs west from bet. 794-796 Yonge. Bolton Ave., runs north from bet. 44 Queen east and Metropolitan Church.

Booth Ave., runs north from the Bay, first east of St. Carlaw ave.

Borden, runs north from bet. 380-382 College. Boston Ave., runs south from Gerrard east, bet. Carlaw and Pape aves.

Boswell Ave., runs west from bet. 94-100 Avenue road. Boustead Ave., runs west from opp. 850 Dundas. Bowden, runs north from Wilson, first east of Broadview ave.

Brandon Ave., runs north from 534 King east. Brant, runs north from opp. 534 King west. Brant Place, runs south from bet. 445-447 King west. Breadalbane, runs west from bet. 528-530 Yonge. Briggs Ave., runs south from Taylor, first west Sumach. Bright, runs north from bet. the People's Church and 460 King east.

Brighton Ave., runs east from Pape ave., third north of Queen east,

Britain, runs east from 149 George.

Broadview Ave., runs north from Eastern ave., first east of Harris. C

0000 00000

CCC

С

Broadway Place, runs west from 268 Spadina ave.

8

Brock Ave., runs north from Northern Ry., bet. St. Clarens and Dufferin.

Brockton Ave, runs east from Brock ave., first south of Dundas.

Brockton Road, runs north bet. 1362-1364 Queen west. Brookfield, runs north from Queen west, first west of Dundas.

Brooklyn Ave., runs north from near 1092 Queen east. Brown, runs west from opp. 75 Brockton road. Brown Lane, runs east from bet. 97-99 Bathurst.

Bruce, runs west from bet. 149-151 Shaw.

Brunswick Ave., runs north from College opp. Bellevue ave.

Brunswick Place, rnns west from Walmer road, opp. Lowther ave:

Buchanan, runs west from bet. 424-426 Yonge.

Bulwer, runs west from bet. 12-14 Soho.

Burnfield Ave., runs west from 1066 Shaw.

Byron Ave, runs north from Chatham, first west of Greenwood ave.

Cær-Howell, runs west from Queen St. Ave., first north of Anderson.

Cær-Howell Place, runs north from 2 Cær-Howell. Callan Place, runs south from 307 Wilton ave. Callender, runs north from Queen, opp. Wilson ave. Camden, runs west from bet. 124-125 Spadine ave. Cameron, runs north from bet. 406-408 Queen west. Cameron Place, runs west from north end of Cameron. Campbell, runs west from Dufferin, first north of Col-

Campbell Ave, runs west from Parkdale ave., first west of Pearson ave.

Carlaw Ave., runs north from the bay, first cast of Morse.

Carling, runs north from Bloor west, opp. Givens St. Carlisle, runs north from bet. 256-258 St. Patrick. Carlton, runs east from bet. 441-443 Yonge.

Carlton Ave., runs east from bet. 483-487 Ontario.

Carr, runs west from bet. 52-54 Esther.

east

St.

th of

bst.

ast.

evue

opp.

it of

orth

m.

Col-

181

rest

of

st of

Caroline Ave., runs north from Eastern Ave., first east of Pape ave.

Carroll, runs north from bet. 644-650 Queen east.

Catherine, runs west from bet. 130-134 Peter.

Castle Frank Ave., runs north and south across end of Dale ave.

Cawthra Ave., runs east from bet. 538-540 Church. Cecil, runs west from bet. 32-34 Henry.

Central Ave., runs east and west across the head of Willoughby Ave., first south of conduit.

Central Place, runs south from bet. 239-241 Gerrard e.

Central Row, runs south from bet. 19-25 Eastern ave.

Centre, runs north from new Drill Shed, first east of University.

Centre Drive, runs north from South Drive.

Chapel, runs north from bet. 38-40 St. Joseph.

Charles, runs east from bet. 678-675 Ycnge.

Charlotte, runs north from opp. 432 King west.

Chatham, runs west from Greenwood ave, first south of Danforth ave.

Cherry, runs north from the Bay, first east of Trinity. Cherry Ave., runs west from Indian road.

Chestnut, runs north from bet. 114 Queen west and

Osgoode Hall.

Chicors Ave., runs west from Avenue road, first north of Davenport.

Christie, runs north from Bloor west, first east of Shaw. Christopher, runs west from bet. 226-228 Chestnut.

Church, runs north from Esplanade east, second east of Yonge.

Churchill Ave., runs east and west across the end of Lake View ave. Clara, runs south from bet. 25-27 Oak.

Claremont, run north from bet. 780-732 Queen west. Claremont Place, see 170 Claremont Street.

Clarence, runs north from 122 Wellington west.

Clarence Square is situated at the head of Wellington Street west. 0000 00000

0000

Clarendon Ave., runs west from Avenue Road, first north of Cottingham.

Clark. runs east from 25 Grant.

Classic Ave., runs west from bet. 308-310 Huron.

Classic Place, runs east from bet. 301-303 Huron.

Clifford, runs west from north end of Stafford.

Clinton, runs north from bet. 40-42 Mansfield ave.

Clinton Place, runs west from Clinton, first south of Bloor west.

Clyde, runs west from bet. 374-376 Spadina ave. Coatsworth, runs south from bet. 455-457 King east. Coatsworth Lane, runs east from bet. 275-277 Ontario. Cobourg Ave., runs west from rear of Dufferin Driving Park.

Colborne runs east from bet. 61-68 Yonge.

Collahie, runs west from Beaconsfield Ave., first south of Dundas.

College, runs west from bet. 448-450 Yonge.

College Ave., runs north from 185 Queen west.

College Place, runs south from 455 College.

Collier, runs east from north end of Gwynne.

Collins Ave., runs east from Galley ave., first south of Davenport road.

Columbus Ave., runs west from Sorauren ave., first south of Dundas.

Commercial Lane, runs west from bet. 54-56 Jarvis.

Concord Ave., runs north from College, bet. Ossington .and Delaware aves.

Conduit, runs west from Dundas, fourth north of Bloor. Cooper Ave., runs north from Bloor west, second west of Northern Railway.

11

Coolmine Road, runs north from bet. 324-326 Dundas. Cornwall, runs east from bet. 155-157 River. Cottingham; runs west from bet. 1178-1180 Yonge. Court, runs east from bet 11-13 Toronto.

8t.

ngton

first

th of

rio.

ving

outh

h of

first

tton

oor.

vest

Cowan Ave., runs north from railway track, first west of Spencer.

Coxwell Ave., runs north from opp. 1609 Queen east. Crawford, runs north from bet. 886-888 Queen west. Crescent Road, runs north from South Drive, opp.Sherbourne.

Crocker Ave., runs west from rear 30 Manning ave. Cross, runs from Beaconsfield, bet. Saurin and Dundas. Crown, runs south from Cottingham, first west of Yonge. Cumberland, runs west from bet. 824-826 Yonge.

Cumberland Road, ru s north from Bloor west, first east of Dovercourt road.

Cumming, runs east from bet. 118-120 Bolton Ave. Cunningham Ave., runs west from Brockton road, first south of railway track.

Curzon, runs north from bet. 1192-1196 Queen east. Cuttle Lane, runs east from bet. 107-109 Elizabeth. Cypress, runs north from Front east, first west of the Don River.

Cypress Ave., runs east from 421 Broadview ave.

Czar, runs west from bet. 728-734 Yonge.

Dagman Ave., runs east from Pape ave., fifth north of Queen east.

Dale Ave., runs east from Glen road, first north of Iron bridge.

Dalhousie, runs north from bet. 68-72 Queen east.

Danforth Ave., runs east from north end of Broadview

D'Arcy, runs west from opp. 151 McCaul.

Darling Ave., runs north in rear of Ontario.

Dartnell Ave., runs north from C.P.R. track, first east of Borden.

Davenport Road, runs west from bet. 884-886 Yonge.

Davenport Place, runs east from bet. 138-140 Davenport road.

Davies Ave., runs north from 618 Queen east.

Dean, runs north from bet. 282-284 Wilton ave.

Defoe, runs west from McDonnell Square.

Defries, runs north from Radenhurst, first west of Don River.

DeGrassi, runs north from 822 Queen east.

Delaware Ave., runs north from College, first east of Dovercourt road.

Delaney Crescent, runs west and north from bet. 160-164 Brock ave.

Denison Ave., runs north from bet. 484-486 Queen west. Denison Square, runs west from Augusta ave., first north of Bellevue place.

Derby, runs east from bet. 63-69 Parliament.

Dermot Place, runs north from bet. 26-28 Spruce.

Dewson, runs west from Ossington ave., first north of College.

Dickens, runs east from Logan ave., first south of G.T. R. crossing.

Division, runs west from opp. 221 Huron.

Doel Ave., runs east from Jones ave.

Don Mills Road, rans in a north-easterly direction from Winchester St. Bridge.

Dorset, runs north from bet. 248-250 Wellington west.

Douro, runs west from rear of Portland and bet. 50-52 Bathurst.

Devercourt Rose, runs north from Pardee, opp. King struct subway:

Dowling Ave., runs north from lake shore, and crosses King west bet. 1441-1443.

Downey Lane, runs north from bet. 44-46 Louisa. Draper, runs north from bet. 492-512 Front west.

Dresden Ave., runs east from Carlaw ave., second sou th of Danforth ave.

Duchess, runs east from bet. 118-115 Jarvis.

19

Drummond Place, runs north from bet. 326-328 Adelaide west.

Dufferin, runs north from the lake, west of Exhibition grounds.

Duke, runs east from bet. 75-77 Jarvis.

Dunbar Road, runs north from Elm Ave., first east of Sherbourne.

Duncan, runs north from bet. 242-244 Adelaide west. Dundas, runs north from bet. 1004-1006 Queen west. Dunlop Ave., runs west from Manning ave., first south of C.P.R. track.

-Dunn Ave., runs north from lake shore, first west of Cowan.

Dupont Ave., runs east and west from Bathurst, first south of C.P.R. track.

Earl, runs east from foot of Huntley.

Earnbridge, runs west from railway track, second north of Queen west.

East Ave., runs south from 177 First ave.

Eastern Ave., runs east from bet. 91-93 Trinity.

Eden Place, runs east from bet. 217-219 Bathurst.

Edger Ave., runs east from Ritchie Crescent, first north of Bin Scarth Road.

Edith Ave., runs west from Franklin ave., first north of Royce ave.

Edmund, runs north from Royce ave., first east of Dun-

Edward, runs west from bet. 332-334 Yonge.

Edwin Ave., runs north from G.T.R. track, first east of Dundas.

Elgin Ave., runs west from bet. 80-82 Avenue road,

Elizabeth, runs north from bet. 100-102 Queen west. Elliott, runs east from opp. 126 Munro.

Ellis, runs east from Severn Lane.

Elm. runs west from bet. 846-548 Yonge.

Elm Ave., runs east from Glen road, first north of Bloor east.

Don

port

t of 160-

vest. orth

h of

}.T.

rom

t.)-52

ing

ses

a th

Elm Grove, runs north from King west, first west of Gwynne ave. First

Fishe

Fitz

Flore

Fort

Fost

Foxl

Foil

Fran

Fran

Fran

Fra

Free

Frie

Fri

Fro

Fro

Ful

Fu

Gal

Ga

Ga

Ga

Ga

Ga

Ge

Ge

Elmer Ave., runs north from Queen east, second east of Woodbine ave.

Elmsley Place, runs north from 90 St. Joseph.

Elsie Ave., runs north from Ernest ave., first west of Perth ave.

Emily, runs north from 152 Wellington west.

Englewood Lye., runs east from Pape, second south of Danforth ave.

Erie, runs south from 475 Dundas.

14

Erin, runs north from bet. 336-340 Front east.

Ernest Ave., runs west from Symington, first north of Bloor west.

Esplanade East, runs east from the foot of Yonge.

Esplanade West, runs west from the foot of Yonge.

Essex, runs west from Christie, first north of Bloor w.

Esther, runs north from Farley ave., opp. St. Andrew's market.

Ethel Ave., runs west from Franklin ave., second north of Rovce ave.

Euclid Ave., runs north from bet. 684-686 Queen west. Euclid Place, runs cest from 17 Euclid ave.

Evans Ave., runs west from opp. 181 Clinton.

Exhibition Road, runs west from south end of Strachan

Fairmount Ave., runs east from Dufferin, first south of Bloor.

Farley Ave., runs west from bet. 140-146 Spadina ave. Farquhar Lane, runs north from 90 Esplanade east.

Fee's Place, runs east from 57 Sumach.

Fenning, runs north from bet. 1066-1068 Queen west. Fennings, runs east from Jones ave., first south of Danforth ave.

Fermanagh Ave., runs west from Parkdale ave., first north of Wright ave.

Fern Ave., runs west from 194 Macpherson ave.

First Avo., runs east from Broadview ave., first south of Gerrard east.

Fisher, runs west from Dafferin, first north of Dundas. Fitzroy Terrace, runs east from 24 Kensington ave. Florence, runs west from bet. 492-494 Dufferin. Fort Rouille, runs south from Iroquois, first west of

Dufferin.

of

of

of

of.

of

th

n

ЭŤ

Foster Ave., runs east from bet. 91-98 Elizabeth. Foxley, runs west from bet. 154-156 Dundas. Forley Place, runs south from 5 Foxley.

TUNEY LACO, TUNE POUNT HOM O TUNEY.

Francis, runs north from bet. 134-136 King east.

Frankish Ave., runs west from opp. 75 Sheridan.

Franklin Ave., runs north from Ruskin ave., first west of Churchill ave.

Fraser Ave., runs south from King, second east of Dufferin.

Frederick, runs north from bet. 102-108 Esplanade east. Frichot, runs west from 950 Yonge.

Frizzell Ave., runs west from Pape ave., first south of Danforth ave.

Front East, runs east from bet. 21-29 Yonge.

Front West, runs west from bet. 16-18 Yonge.

Fuller, runs north from Queen west, first west of Macdonell ave.

Funston, runs east from bet. 18-15 Sumach.

Galley Ave., runs north from Wallace ave., first west of G.T.B. tracks.

Galt Ave., runs north from Austin ave., first west of Jones ave.

Gange Ave., runs north from 22 Cottingham.

Garden Ave., runs west from opp. 169 Macdonell ave. Garden Place, runs east from Pape ave., first north of Queen east.

Carnet Ave., runs west from 202 Christie.

Geoffrey, runs west from Roncesvalles ave., first south of College.

George, runs north from 155 Esplanade east.

Gerrard East, runs east from bet. 395-397 Yonge. Gerrard Place, runs north from bet. 310-312 Gerrard e.

Gerrard West, runs west from bet. 380-382 Yonge.

Gerrard Ave., runs south from 333 Gerrard east.

Gifford, runs north from 58 Spruce.

Gildersleeve Ave., runs east from Sumach, bet. Carlton and Spruce.

Gilead Place, runs north from 18 Eastern ave.

Givens, runs north from Queen west, first east of Dundas.

Gladstone Ave., runs north from bet. 1214-1216 Queen w. Gladstone Place, runs east from Gladstone ave., first north of Dundas.

Glen Road, runs north from opp. 27 Howard.

Glenbailie, runs west from 332 Spadina ave.

Glendale Ave., runs east from Yonge, first south of Roxborough.

Glenholme Place, runs east from George, first south of Gerrard.

Gloucester, runs east from bet. 599-601 Yonge.

Gordon, runs west from bet. 526-528 Dufferin.

Gore Vale Ave., runs north from 190 Arthur.

Gould, runs east from bet. 339-341 Yonge.

Goulding, runs west from Markham, first north of Queen west.

Grace, runs north from Arthur, first west of Bellwoods ave.

Gratton Place, runs east from Roncesvalles ave., first north of Queen west.

Graham Place, runs east from McGee.

Grand Ave., runs north from G.T.R. track, first west of Dunn ave.

Grand Trunk Place, runs west from 80 Beverley, first south of St. Petrick:

Grange Ave., runs west from bet. 60-82 Beverley. Grange Road, runs west from bet. 52-54 McCaul. Grant, runs north from bet. 742-744 Queen cast.

Army and Navy Grocery Store!

ard e.

Carlton

of Dun-

ueen w. e., first

of Rox.

outh of

Queen

lwoods

.. first

est of

7, first

S. RUTHVEN & CO.,

Groceries and Provisions. Teas and Coffees a specialty.

FAMILY and PASTRY FLOUR and BREAKFAST CEREALS.

NOTED FOR CHOICE

TO AD MERS

& FOREIGN FRIMM

GREAMERY ARD DAIRY BUTTER.

377 PARLIAMENT STREET, Telephone 2002. TORONTO.

All Goods of Best Quality at Lowest Prices.

WALSH & COMP

Wholesale and Retail Dealers in

FLOUR AND FEED,

Hay, Oats, Feas, Cracked Wheat, and Choicest Brands of Family and Pastry Flour.

An order solicited, and satisfaction guaranteed.

673 YONGE STREET, cor. CHARLES, TORONTO. Telephone 3 131.

Metropolitan Laundry,

HEAD OFFICE, -65 Daudas Street.

BRANCH OFFICES : Gilles' Fancy Store, 1426 Queen west. Miles' Tailoring Estab., 994 Queen w.

BEST WORK done at LOWEST POSSIBLE PRICES.

Goods Galled for and Promptly Deliverad to all parts of the City.

Specially Low Rates to Families and Hotels.

SMITH BROS., Proprietors.

17

Greenwood Ave., runs north from opp. 1867 Queen east. Greig Ave., runs west from 166 Bolton ave.

Grenville, runs west from bet. 470-472 Yonge.

Grimsby, runs east from bet. 1121-1129 Yonge.

Grosvenor, runs west from bet. 494-496 Yonge.

cest

eed.

TO.

Grove Ave., runs north from Foxley, bet. Dundas and Dovercourt road.

Guelph Ave., runs east from Carlaw ave., first north of G.T.R. track.

Gwynne, runs north from bet. 48-50 Bloor east.

Gwynne Ave., runs north from King west, opp. Tyndaf

Hackney, runs north from bet. 522-524 Queen west. Hagarman, runs east from bet. 73-75 Elizabeth.

Hallam, runs west from Ossington ave., third north of Bloor west.

Halton, runs west from bet, 232-284 Shaw.

Hamburg, runs north from Bloor west, first east of Dufferin.

Hamilton, runs north from opp. 18 Paul.

Hammersmith Ave., runs north from 2246 Queen cast. Hampton Ave., runs north from Sparkhall ave., first east of Winchester drive.

Hanover Fince, runs south from bet. 95-97 Sydenham. Harbord, runs west from bet. 82-84 St. George.

Harcourt Ave., runs cast from Carlaw ave., first south of Danforth ave.

Harman Ave., runs south from Bloor west, first east of Dufferin.

Harrold Ave., runs west from Christie, first north of Bloor west.

Harriet, runs east from bet. 48-45 Liesne.

Harris, runs north from bet. 680-682 Queen east.

Harrison, runs west from 56 Ossington ave.

Harvard Ave., runs east from Roncesvalles ave., first

Hastings Ave., runs south from Harriet

Havelock, runs north from College, second east of Dufferin. Ho Ho

Ho

Ho

Ho

Hu

Hu

He

Hu

Hu

Ind

In

In

Ir

Ir

la It

I

Hayden, runs east from bet. 707-709 Yonge.

Havter, runs west from bet. 400-402 Yonge.

Hazleton Ave., runs north from bet. 106-116 Yorkville ave.

Hazlewood Ave., runs east from Pape ave., first south of Danforth ave.

Henderson Ave., runs west from bet. 327-329 Manning

Henry, runs north from bet. 26-28 Baldwin.

Hepbourne, runs west from Ossington ave., first south of Bloor west.

Herbert, runs west from Edmund, first north of Norman, Herbert Ave., runs north from Queen east, first east of Woodbine ave.

Herbert Place, runs west from 146 Sherbourne.

Herrick, runs west from 195 Borden.

Heward Ave., runs north from Eastern ave, first east of Carlaw ave.

Hewitt, runs west from Roncesvalles ave., first north of High Park road.

Hickory, runs north from bet. 224-226 St. Patrick.

Hickson, runs east from St. Clarens, first south of Dundas.

High Park Ave., runs west from Dundas, third south of Bloor.

High Park Road, runs west from Roncesvalles ave., fourth south of Bloor.

Hill, runs east and south-east from junction of South Drive and Crescent road.

Highland Ave., runs east from Logan ave., first north of: Withrow ave.

Hillside Ave., runs east from Yonge, first north of Summerhill ave.

Hioga Ave., runs north from 110 Oak.

Homewood Ave., runs north from bet. 152-154 Carlton.

19

Howard, runs east from 603 Sherbourne.

Duf-

ville

th of

ning

hof

an.

of

of

rth

m.

of

Bij

h

of:

Howard Park Ave., runs west from Dundas, first south of High Park ave.

Howie Ave., runs north from Clark, first west of Bolton

Howland Ave., runs north from Bloor west, second east of Bathurst.

Howland Road, runs north from opp. 749 Gerrard east. Hugo Ave., runs west from 82 Dundas.

Humbert Ave., runs west from bet. 82-84 Dundas.

Hunter, runs east from Jones ave., first south of Dan-

Huntley, runs north from head of Earl.

Huron, runs north from bet. 26-28 Phoebe.

Indian Road, runs north from lake shore, first west of Roncesvalles ave.

Ingham Ave., runs south from Wilson, first east of Broadview ave:

Inkerman, runs west from St. Nicholas, bet. Irwin ave. and St. Mary.

Irving Ave., runs west from Victoria ave., second north of Bloor.

Irwin Ave., runs west from bet. 644-646 Yonge.

Isabella, runs east from bet. 637-639 Yonge.

Isabella Place, runs south from opp. 172 St. Patrick. Ivy Ave., runs east from bet. 435-487 Leslie.

James, runs north from bet. 80-32 Queen west.

Jarvis, runs north from Esplanade east, fourth east of Yonge.

Jefferson Ave., runs west from Indian Road.

Jefferson Ave., runs south from King west, first west of Atlantic ave.

Jemima, runs west from Logan ave., second north of Queen east. Jersey Ave., runs north from rear of 272 Clinton.

Lake

Lam

Lan

Lapp

Larc

Leur

Law

Lead

Lee

Lenn

Leon

Leop

Lesl

Lew

Libe

Lim

Lin

Lip

Lis

Lob

Lo

Lo

Lo

Lo

Lo

Lo

20

John, runs north from bet. 282-284 Front west. Johnson, runs north from 28 King west. Johnston Ave., runs west from Bathurst, third north of

Bloor. Jones Ave., runs north from 1164 Queen east. Jordan, runs north from bet. 14-16 Wellington west. Jubilee Ave., runs north from Wallace ave., second west

of Dufferin. Kenilworth, runs north from the Bay, second east of Woodbine ave.

Kensington Ave. rnns north from bet. 158-160 St. Patrick.

Kensington Crescent, runs south and east from Parkroad, first south-west of South Drive.

Kensington Place, runs north from rear of 40 Kensington ave.

Kent, runs north from Durham, first east of Shaw: Kersteman, runs west from Dundas, first north of Tilley. Ketchum Ave., runs north from bet. 58-60 Soelland: Kew Beach, runs east from foot of Waverley road. King East, runs east from bet. 71-73 Yonge: King West., runs west from bet. 74-76 Yonge: Kingsley Ave., runs east and west across Gooper attenues first north of C.P.R.

first north of C.P.R. Kintyre Ave., runs east from Broadview, ave., second) north of Queen cast.

Knot, runs east from Roncesvalles ave., third south of Dundas.

Kobe Ave., runs north and south across ends of College and Hioga ave.

Laing, runs north from the Bay, first east of Lenlie. Lake, runs north from the Bay, first east of Lening. Lake View Awa, runs north from bet. 258-260 Dundan. Lambton, runs south from Bloor west, first, west of Clinton.

21

Lake Shore Road, runs west from junction of King west, Queen west, and Roncesvalles ave.

Lamport Ave., runs east from Crescent road, first north of Hill.

Langley Ave., runs east from 441 Broadview ave. Lansdowne Ave., runs north from 1466 Queen west. Lappin Ave., runs west from Dufferin, first north of Millicent.

Larch, runs north from bet. 70-74 Grange ave.

Laurier Ave., runs north from 326 Dufferin.

orth of

d west

ast of

10 St.

Park

using:

lilley.

ELENDY :

Dia al

SCOPE

of

lege

- of

Lawlor Ave., runs east from Dufferin, second south of Bloor.

Leader Lane, runs north from bet. 34-36 Wellington e. Lee Ave., runs north from Ashbridges Bay, third east of Woodbine.

Lennox, runs west from bet. 274-276 Borden. Leonard Ave., runs north from bet. 68-70 Bellevue Pl. Leopold,runs west from Jameson ave., first north of King. Leslie, runs north from the Bay, first west of Laing. Lewis, runs north from Eastern ave., first east of Broadview avo.

Liberty Ave., runs west from Pacific ave., first north of G.T.R. track.

Lima Place, runs east from bet. 165-167 Parliament. Linden, runs east from bet. 43-47 Huntley.

Lindsay Ave., runs west from Havelock, first north on College

Lippincott, runs north from bet. 132-184 Nassau. Lisgar, runs north from bet. 1122-1124 Queen west. Lobb Ave., runs west from bet. 176-178 Crawford. Logan Ave., runs north from bet. 904-910 Queen east. Logie Place, runs west from 109 Shaw.

Lombard, runs east from bet. 15-17 Victoria. London, runs west from Bathurst, first north of Bloor. Longfellow Ave., runs east from Campbell ave., first south of Royce.

Lorne, runs north from Esplanade, bet. Bay and York.

Lott Avo., runs north from Simpson ave., bet. Carlaw and Pape. M

M

M

M

M

M

M

M

M

M

Louisa, runs west from bet. 242-244 Yonge. Lovatt Place, runs east from bet. 121-123 Sumach. Lowther Ave., runs west from bet. 58-60 Avenue road. Lucas, runs west from opp. 259 Parkdale ave. Lynd Ave., runs from opp. 882 Dundas to Roncesvalles. Lytton Ave., runs east from Galley ave., second north of C.P.K.

McCaul, runs north from bet. 222-224 Queen west. McCauley Ave., runs west from Perth, first north of Ernest.

McDonnell Square, runs west from bet. 130-140 Bathurst. McDougall Lane, runs north from bet. 44-46 Farley ave. McGee, runs north from Front east, first east of Strange. McGill, runs east from bet. 415-417 Yonge.

McKenzie Ave., runs north from Bloor west, third east of Dundas.

McKenzie Crescent, runs west from 220 Dovercourt road. McMillan, runs north from rear of 86 Carlton.

McMurrich, runs north from bet. 30-32 Davenport road. Macdone.id, runs north from G.T.R. track, first east of Pape ave.

Macdonnell Ave., runs north from 1490 Queen west. Maclear Place, runs east from 235 Mutual.

MecMaster Ave., runs west from Avenue road, first north of Macpherson ave. w.

Macpherson Ave. East, runs east from 1085 Yonge.

Macpherson Ave. West, runs west from Yonge, first north of Belmont.

Maderia Place, runs east from bet. 871-878 Parliament. Madison Ave., runs north from Bloor west, first east of Spadina ave.

Main, runs west from Ossington ave., first north of C. P.R. track.

Maitland, runs east from bet. 525-527 Yonge. Maitland Place, runs west from bet. 70-72 Homewood av.

Major, runs north from bet. 328-330 College.

rlaw

d.

lles.

orth

a of

brst.

ave.

nge.

3ast

bad.

ad.

of

rth

rst

t.

of

C.

Val.

Mallon Ave., runs south from Bloor west, first west of G.T.R. track.

Manchester Ave., runs west from 978 Shaw.

Manning Arcade, is located bet. 20-30 King west.

Manning Ave., runs north from bet. 706-708 Queen west. Mansfield Ave., runs west from bet. 308-305 Manning ave.

Maple, runs north from bet. 328-330 Carlton.

Maple Ave., runs south-east from the junction of Sherbourne and Elm ave.

Maple Grove, runs west from 36 Brockton road.

Maple Row, runs north from 104 Oak.

Maplewood Ave., runs east from Pape ave., third south of Danforth ave.

Maplewood Place, runs north from bet. 548-550 Front west.

Marguerita, runs north from bet. 627-629 Dundas. Marion, runs west from O'Hara ave., first north of Queen west.

Marjory Ave., runs north and south across Gerrard east, second west of Jones ave.

Mark, runs east from bet. 105-113 River.

Mark Lane, runs east from bet. 23-25 Church. Markham, runs north from bet. 614-616 Queen west. Markham Place, runs west from bet. 138-144 Markham. Marlborough Ave., runs west from bet. 1142-1146 Yonge, Marshall, runs west from Sheridan ave., first north of Frankish.

Massey, runs north from head of Wellington ave. Matilda, runs east from end of Davies ave., second north of Queen east.

Maud, runs north from opp. 463 Adelaide west. Maud Ave., runs west from Perth, second north of Bloor west.

May, runs north from Hill, bet. Glen and Crescent

Mui

Mur

Muz

Mut

My

My

Nan

Nar

Nas

Nat

Nel

Nev

Nev

Nis

No

No

No

No

No

No

No

No

No

N

0

0

00000

Maynard Ave., runs north from opp. 1443 King west. Mechanics Ave., runs north from 16 Delaney Crescent. Melady Lane, runs north from bet. 54-56 Sydenham. Melbourne Ave., runs west from bet. 338-342 Dufferin. Melbourne Place, runs north from 10 Melbourne. Melinda, runs west from bet. 62-64 Yonge. Melville Ave., runs west from Christie, sixth north of Bloor. Mercer, runs west from opp. 63 John:

Metcalf, runs north from bet. 270-272 Carlton.

Middleton Ave., runs from bet. 34-42 Sheridan.

Midland Place, runs north from 338 Wilton ave.

Milan, runs north from opp. 5 Ramsay Lane.

Mill, runs east from 7 Parliament.

Millicent, runs west from Dufferin, first north of Armstrong ave.

Millstone Lane, runs east from 79 York.

Milton Ave., runs east from Campbell ave., first north of Wallace ave.

Mincing Lane, runs north from 52 Wellington west.

Mission Ave., runs north from 86 Gerrard west.

Mississauga, runs west from Dufferin, second south of King west.

Mitchell Ave., runs west from opp. 129 Tecumseth. Monck, runs west from 204 Bathurst.

Montague Place, runs west from 26 Homewood ave.

Morris, runs west from 863 Huron.

Morrison, runs north from rear of King west, bet. Grant and Portland.

Morrow, runs north from 872 Dundas.

Morse, runs north from Ashbridges bay, first east of Blong.

Mount Stephen, runs east from Blackburn, first south of Gerrard east.

Moutray, runs west from 695 Dufferin.

Mowat Ave., runs south from King west, first east of Dufferin.

25

Muir Ave., runs west from Dufferin, 2nd n. of College, Munro, runs north from bet. 660-668 Queen east. Murray, runs north from bet. 24-26 Cor-Howell. Mutual, runs north from bet. 82-90 Queen east. Myrtle, runs west bet. Clinton and Shaw, first south of

Bloor west.

Myrtle Ave., runs east from Jones ave., first south of G.T.R. track.

Nanton Crescent, runs east from Elm ave

Napier, runs west from bet. 40-42 Munro.

Nassau, runs west from bet. 398-400 Spadina ave.,

Natalie, runs east from G.T.R. track, first north of Queen east.

Nelson, runs west from bet. 184-186 Simcoe. New, runs west from bet. 133-135 Davenport, road. New Fort and Garrison, on Garrison Common, south of Exhibition ave.

Niagara, runs west and north from opp. 35 Portland. Noble, runs east from bet. 13-15 Brockton road. Norfolk, runs north from opp. 18 Shirley.

Norfolk Ave., runs east from Pape ave., second north of Queen east.

North, runs north from 32 St. Mary.

North Drive, runs south from Roxborough, first east of Yonge.

North Sherbourne, see Sherbourne north of ravine. North View Terrace, runs east from 142 Davenport rd. Northcote Ave., runs north from bet.1182-1184 Queen w. Northern Place, runs north from Northern railway, bet.

St. Clarens and Lansdowne.

Northumberland, runs west from 500 Ossington ave. O'Hara Ave., runs north from bet. 1400-1402 Queen w. Oak, runs east from bet. 851-859 Parliament. Old Fort and Garrison, foot of Bathurst. Old Post Office Lane, runs west from 8 Toronto. Olive Ave., runs west from 992 Bathurst.

Ontario, runs north from bet. 214-216 Front east.

Pe

Pel

Pe

Fe

Pe

Pe

Pe

Pe

Pe Ph

Ph

Pio Pio

Pi

Pŀ

Po

Po

Po

Po Po

Pr

Pı

Pi Pi Pi

 \mathbf{P}_{1}

PPP

Ontario Place, runs west from 100 Ontario. Orchard Terrace, commences at 5 Peter. Orde, runs west from College ave., first north of Ander-

23

son. Orford Ave., runs east from bet. 333-335 Parliament. Osborne Crescent, runs north from Wells. Ossington Ave., runs porth from Dundas, first west of

Givens.

Ossington Place, runs west from bet. 16-18 Ossington ave.

Ottawa, runs north from 84 Shaftesbury ave.

Oxford, runs west from bet. 430-432 Spadina ave.

Pacific Ave., runs south from King, first west of Central Prison Grounds.

Palace, runs east from Don River, first south of Eastern ave.

Palmerston Ave., runs north from bet. 650-652 Queen west.

Pape Ave., runs north from Eastern ave, first east of Carlaw ave.

Pardee Ave., runs north from opp. Exhibition buildings. Park Road, runs east from bet. 805-807 Yonge.

Park View Ave, runs north from Wellesley, first east of Sumach.

Parkdale Ave., runs north from 1534 Queen west.

Parliament, runs north from the Esplanade, first east of Berkeley.

Paterson Place, runs south from bet. 79-81 Sydenham. Paton, runs west from McKenzie ave., second north of Bloor west.

Paul, runs east from bet. 57-59 Munro.

Pearce, runs west from near 170 St. Helen ave.

Pearl, runs west from bet. 110-114 Bay.

Pears Ave., runs east from Avenue road, first north of Davenport road.

Pearson Ave., runs west from opp. 105 Macdonnell ave. Pearson Chambers, 17 Adelaide east.

Peel Ave., runs west from bet. 50-52 Gladstone ave. Pelham Place, runs south-east from Bin Scarth road, first west of Glen road.

Pembroke, runs north from bet. 136-138 Shuter. Fembroke Place, runs east from bet. 37-39 Homewood

Ave.

Pendrith Ave., runs west from 146 Christie.
Percy, runs south from bet. 549-551 King east.
Perry Lané, runs east from bet. 155-157 Spadina ave.
Perth, runs north and south across Bloor west, first east of Dundas.
Peter, runs north from bet. 350-352 Front west.
Phipps, runs west from 17 St. Nicholas.
Phœbe, runs west from bet. 34-40 Beverley.
Pine Terrace, runs north from rear of 650 Parliament.
Pioneer Ave., runs south from 661 Queen east.
Piper, runs west from bet. 48-50 Bay.
Plymouth Ave., runs west from 228 Manning ave.

Poplar Plains Road, runs north from Davenport, second east of Huron: Portland, runs north from bet. 532-534 Front west. Poucher, runs north from G.T.R., first cast of Pape ave.

Power, runs north from bet. 352-354 King east. Powell, runs north from Dale Ave., first east of Glen rd. Preston Ave. (Concord ave.),runs north from Bloor west, first west of Ossington ave.

Price, runs east from bet. 1098-1095 Yonge. Price Lane, runs north from bet. 82-84 Edward. Pridham Place, runs west from 108 Shaw. Prince Arthur Ave., runs west from bet. 28-30 Avenue road.

Princess, runs north from Esplanade east, first east of Sherbourne.

Produce Exchange Buildings, 34-41 Scott. Prospect, runs east from bet. 555-557 Ontarie. Prospect Ave., runs north from the lake, bet. Dunn and Jameson.

Quebec Bank Chambers, 2 Toronto street. Queen East, runs east from bet. 171-173 Yonge. Queen West, runs west from bet. 178-180 Yonge, Queen's Park, a continuation of Queen st. ave., north of College.

hi

NA

be

pc

m

if

M

Radenhurst, runs east from bet. 79-87 River. Radenhurst, runs east from bet. 79-87 River. Radford, runs west from Alhambra, first north of Boustead ave.

Boustead ave. Remsey Lane, runs east from bet. 131-135 Ontario. Rathnelly Ave., runs north from Macpherson ave., first west of Avenue road.

Rathnelly Crescent, runs west from Avenue road, first north of Cottingham.

Bay Lane, runs cast from bet. 89-91 Sackville. Rebecca, runs west from bet. 18-20 Givens. Regent, runs north from bet. 70-72 Sydenham. Reid, runs, cast from bet. 809-811 Sackville. Benfrew Place, runs west from rear of 224 Queen east. Reynolds, runs north from 31 Park road. Reynold's Place, runs east from end of Ellis. Richmond East, runs cast from bet. 155-157 Yonge. Richmond West, runs west from bet. 158-160 Yonge. Richmond West, runs west from 94 Lippincett. Richie Orescent, runs north from Bin Scarth road, second west of Glen road.

River, runs north from bet. 552-554 King east. Riverdale Ave., runs west from Broadview ave., first north of Gerrard east.

Robert, runs north from bet. 302-304 College. Robert Place, runs west from opp. 21 Trefann. Robertson Lane, runs west from Dorset, first south of King west.

Robinson, runs west from bet. 228-230 Bethurst, Roden Place, runs west from Serah, first south of Bel-

Rolyat, runs west from bet. 192-194 Dundas.

very Toronto Citizen .

Who contemplates insuring his life for the protection of his family, should see and examine a copy of the ORDI-NARY LIFE POLICY issued by

Temperance & General Life Assurance Company,

before placing his risk. It is the safest and fairest policy in existence, and commends itself to all thinking men. You can see the policy and learn its advantages

without being canvassed,

if you will call at the Head Office of the Company, in Manning Arcade,

No. 22-28 KING STREET WEST, TORONTO.

HON. G. W. ROSS,

President.

H. SUTHERLAND,

Manager

Policies issued on all the most approved plans-Tontine

and non-Tontine.

CORRESPONDENCE SOLICITED. ACENTS WANTED.

Cowling's Celebrated English Pills

HAVE BEEN IN USE FOR OVER

FIFTY YEARS,

and we can safely say have no equal in their cure of

INDIGESTION, HEADACHE & GENERAL DEBILITY

Sold by all Druggists at 25c. a Box.

BILT EDGE DAIRY

451 Parliament Street, Toronto... G. PLUMB,

Wholesale and Retail Dealer in

Pure Country Milk, Green, Skimmilk and Buttermilk.

FRESH CREAM DALLY.

The best place in the city to get a pure article.

ALL ORDERS PROMPTLY ATTENDED TO.

the the second be

Rose Rose Rose Rosli Ross Roxb Roxb

Rush Rush Russ Russ

Sack Sack Sack Sale

Salin Sara Saul

> Sau Schi Scol

Sau

Scot Scot

Roncesvalles ave., runs north from junction of King and Queen west.

Rose Ave., runs north from opp. 27 Winchester. Rosedale Road, runs north from Park road, first east of Gwynne.

Rosenberg Place, runs south from 63 York.

Roslin Ave., runs west from 66 River.

Ross, runs north from bet, 26-30 Cecil.

Roxborough, runs east from 1085 Yonge.

Roxborough Ave., runs west from opp. 1065 Yonge.

Royce Ave., runs west from Northern Ry., first south of O.P.R.

Rush Lane, runs west from 8 Esther.

Rusholme:Road, runs north from Dundas, first west of Coolmine ave.

Russell, runs west from 48 St. George.

Russell Place, runs north from 934 Queen east.

Russett Ave., runs north from Bloor west, first west of Dufferin.

Sackville, runs north from bet. 56-58 Eastern ave. Sackville Place, runs east from opp. 411 Sackville. Sackville Terrace, runs north from 2 Sackville Place. Salem Ave., runs north from Bloor west, third east of Dufferin.

Salisbury Ave., runs east from 67 Metcalf. Surah, runs south from Belmont, first west of Yonge. Saulter, runs north from Eastern Ave., first east of Lewis.

Saunders Ave., runs west from rear of Fuller, first north of Queen west.

Saurin, runs west from opp. 216 Lisgar. Schmidt Place, runs north from 144 Eastern ave. Scollard, runs west from bet. 878-880 Yonge. Scott, runs north from bet. 19-21 Esplanade east. Scott Ave., runs east from Campbell ave., first south of C.P.R.

Scott St. Lane, runs east from bet. 19-21 Yonge.

Sou

Spa

Spa

Spa

Spe

Spri

Spre

Spr

St.

St. 1

St.

St.

St.

St.

St.

St.

St.

St.

8t.

St.

St.

St.

St.

St.

St.

Sear, runs east from Laing, first south of Queen
Seaton, runs north from bet. 254-256 Queen east.
Selby, runs east from bet. 65-67 Huntley,
Severn, runs east from bet. 835-847 Yonge.
Severn Lane, runs north from bet. 8-10 Park road.
Shaftesbury Ave., runs east from Yonge, first north of C.P.R.

Shanley, runs west from 894 Delaware ave. Shannon, runs west from 136 Oesington ave. Shaw, runs north from King west, second west of Massey.

Shedden, runs west from Roncesvalles, second north of Queen.

Sheppard, runs north from bet. 64-96 Adelaide west. Sheppard Lane, runs west from bet. 190-192 Bathurst. Sherbourne, runs north from Esplanade east, third east of Jarvis.

Sherbourne Place, runs north from a lane off Sherbourne, bet. 67-69.

Sheridan Ave., runs north from opp. 31 Florence. Shirley, runs west from 234 Brock ave.

Shudell Ave., runs east from Jones ave., first north of Hunter.

Shuter, runs east from bet. 221-228 Yonge. Simcoe, runs north from Esplanade, first west of York. Simcoe Terrace, runs sonth from bet. 175-177 King west. Simpson Ave., runs east from Broadview, first north of Gerrard east.

Smith, runs cist from 469 Broadview ave. Soho, runs north from bet. 298-300 Queen west. Soho Ave., runs west from Dundas, second north of Bloor.

Soho Place, runs east from 11 Soho. Somerses Place, runs north and west from Oak, first west of River.

South Drive, runs east from junction of Park road and Woodland ave.



South Ave., runs east from West ave.

Spadina Ave., runs north from 398 Front west.

Spadina Road, runs, north from Bloor, continuation of Spadina ave.

Spadina Place, runs north from opp. 69 Cecil.

Sparkhall Ave., runs east from 383 Broadview ave.

Spencer Ave., runs north from lake shore, first west of Dufferin.

Springhurst Ave., runs west from Dufferin, first south of King.

Sproatt Ave., runs east from Jones ave., first north of Doel.

Spruce, runs east from bet. 443-453 Parliament.

St. Alban, runs west from bet. 568-570 Yonge.

St. Andrew, runs west from bet. 348-350 Spadina ave.

St. Andrew's Arcade, entrance to St. Andrew's market.

St. Andrew's Market, south side of Farley ave., opp. Esther.

St. Ann's Road, runs west from Dovercourt road, first north of Dundas.

St. Catherine's Terrace, commences at 220 Wellington west.

St. Clarens, runs north from Northern Ry., bet. Lansdowne and Brock aves.

St. David, runs east from bet. 271-278 Parliament.

St. David Place, runs north from bet. 108-110 St. David.

St. Enoch Square, runs south from 11 Shuter.

St. George, runs north from opp. 216 College.

St. Helen Ave., runs north from east end of Brockton Bridge, first west of Lansdowne.

St. James' Ave., runs east from opp. 656 Ontario.

St. Sames' Square, is located bet. Church, Gould, Gerrard and Victoria.

St. Joseph, runs west from bet. 618-620 Yonge.

St. Lawrence, runs north from 166 Eastern ave.

St. Lawrence Market, runs cast from West Market to Jarvis, bet. King east and Front cast.

St. Mary, runs west from bet. 700-702 Yonge.

82

- St. Matthias Place, runs north from 120 Robinson.
- St. Nicholas, runs north from bet. 16-18 St. Alban.
- St. Patrick, runs west from 122 McCaul.
- St. Patrick's Market, runs north from bet. 234-240 Queen west.
- St. Patrick's Square, rung north from bet. 234-240 Queen west.
- St. Paul, runs north from bet. 440-442 King east.
- St. Paul's Lane, runs south from Ray Lane, bet. Sackville and St. Paul.
- St. Thomas, runs north from bet. 78-80 Czar.
- St. Vincent, runs north from bet. 36-40 Grenville.
- Stafford, runs north from Wellington ave., bet. Walnut and Strachan aves.
- Stapley Crescent, commences at 25 St. Vincent.
- Starr Ave., runs west from Dunn ave., first north of the lake.

Steiner, runs north from opp. 17 Matilda.

- Stephanie Place, runs west from bet. 38-40 McCaul.
- Stewart, runs west from opp. 71 Portland.
- Stone Cutter Lane, runs north from 80 Duchess.
- Strachan Ave., runs north from Exhibition ave.
- Strange, runs north from Eastern ave., first east of and the state of the state of the Saulter.
- Suffolk Place, runs west from bet. 52-54 Homewood ave. Sullivan, runs west from 70 Beverley.
- Sully Crescent, runs west from Gore Vale ave., first south of College.
- Sultan, runs west from east of St. Thomas, first south of Beverley.
- Sumach, runs north from bet. 98-102 Eastern ave. Sumach Place, runs east from 265 Sumach.
- Summerhill Ave., runs east from Yonge, second north of and the will be the the state of the state o C.P.B. track.
- Sunnyside Ave., runs north from 1724 Queen west. Surrey Place, runs north from 78 Grenville.

Swor Syder Syde Sylva Syme Tacor Tate. Taylo Taylo

Susse

Temp Tenn Tera Thea Thom

Tecu

2

Thor Tiller

Tinni Toroi

Toroi

Trafs Tran Trefa

Trefd Tren

Trill

Trin

Sussex Ave., runs west from bet. 140-142 St. George. Sword, runs north from bet. 456-458 Gerrard east. Sydenham, runs east from opp. 182 Ontario. Sydenham Lang runs north from Ramsay lane. Sylvan Ave., runs west from Havelock, first north of

Lindsay ave: Symes Place, runs east from rear of 27 Gifford. Tacoma Ave., runs north from 62 Shaftesbury ave. Tate, runs east from rear of 53 Cherry. Taylor, runs east from bet. 217-219 Sumach. Taylor Place, runs east from 25 Trefann. Tecumseth, runs north from G. T. Ry., bet. 98-100 Ni-

agara. Temperance, runs west from ,bet. 138-142 Yonge. Tennyson Ave., runs east from Campbell ave., second north of Wallace.

Teraplay, runs north from bet. 66-68 Queen west. Theatre Lane, runs east from rear of 85 King west. Thompson, runs west from Davies ave., first north of Queen east.

Thorold Ave., runs west from Alhambra, first south of Bloor.

Tilley, runs east from Roncesvalles, ave., second south of Dundas.

Tinning's Row, runs east from 29 York. Toronto, runs north from bet. 50-54 King east. Toronto Arcade, runs east from bet. 133-137 Yonge. Trafalgar Ave., runs west from 128 Gladstone ave: Tranby Ave., runs west from 108 Avenue road. Trefann, runs north from bet. 886-388 Queen east. Treford Place, runs west from 51 Claremont. Trenton Terrace, runs west from Cowan ave., first north of Springhurst ave.

Triller Ave., runs north from Queen west, first west of Callender.

Trinity, runs north from the Bay, first east of Parliament.

Trinity Place, runs north from near Eastern ave., first east of Trinity.

W

W

W

W

W

W

W

W

W

W

W

N

N.

N

W

W

N

M

W

W

W

Trinity Square, runs west from bet. 258-260 Yonge.

Turner Ave., runs west from 90 Tecumseth.

Tundall Ave., runs north from Springhurst ave., first west of Dufferin.

Ulster, runs west from 90 Major.

34

Ulster Ave., runs north from 396 College.

Union, runs west from Lansdowne ave., first south of railway track.

University, runs north from opp. 175 Queen west.

University Crescent, runs north from opp. 179 College.

Vanaulay, runs north from bet. 430-432 Queen west.

Van Horne Ave., runs west from Ossington ave., first south of C.P.R. track.

Vankoughnet, runs west from 60 Borden.

Vermont Ave., runs west from Bathurst, second south of C.P.R.

Verral Ave., runs north from bet. 954-956 Queen east. Victor Ave., runs east from bet. 429-433 Broadview.

Tisteria marth from Of King out

Victoria, runs north from 26 King east.

Victoria Ave., runs east from Pape ave., fourth north of Queen east.

Victoria Ave., runs north from Wallace ave., first west of Dufferin.

Victoria Crescent, runs west from head of Mississauga, first south of railway track.

Victoria Lane, runs north from 12 Shuter.

Victoria Place, runs south from 815 Gerrard east.

Victoria Square, is located bet. Stewart, Niagara, Portland and Bathurst Streets.

Victoria Street Lane, runs north from 86 Queen east.

Vine, runs north from bet. 500-508 Front east.

Virgin Place, runs south from bet. 508-505 King east.

Virtue, runs east from 51 Parkdale ave.

Walker Ave., runs west from 1986 Yonge.

Walker Lane, runs north from 100 Duchess.

35

Wallace Ave., runs west from 1160 Dufferin.

Walmer Road, runs north from 482 Bloor west.

Walnut Ave., runs north from Wellington ave., bet. Niagara and Stafford.

Walter, runs west from bet. 40-42 McMurrich. Walton, runs west from bet. 370-372 Yonge. Wardell, runs north from opp. 52 DeGrassi. Wascana Ave., runs east from 103 Sumach.

Washington Ave., runs west from bet. 408-410 Huron. Water, runs north from bet. 160-162 Mill.

Waterloo Ave., runs west from bat. 106-108 Gladstone ave.

Waterloo Terrace, runs west from rear of 618 King w. Waverley Road, runs south from Queen east, second east

of Woodbine Race Course.

Way Place, runs north from 4 Robinson.

Wellesley, runs east from bet. 555-557 Yonge.

Wellesley Ave., runs north from bet. 422-428 Wellesley.

Wellesley Cottages, runs north and west from bet. 354-856 Wellesley.

Wellesley Place, runs north from Wellesle7, bet. Jarvis and Sherbourne.

Wellington Ave. (a continuation of Douro), runs west from 167 Niagara.

Wellington East, runs east from bet. 47-49 Yonge.

Wellington West, runs west from bet. 46-48 Yonge.

Wellington Lane, runs north from 92 Wellington ave.

Wellington Place, runs. west from Spadina ave., opp. Clarence Square.

Wells, runs east and west across Brunswick ave., second north of Bloor west.

West Ave., runs south from 151 First ave.

rond.

West Lodge Ave., runs north from 1488 Queen west. West Market, runs north from Esplanade east, third east of Yonge.

Western Ave., runs west and north from end of Indian

Westmoreland Ave., runs north from Bloor west, fourth east of Dufferin.

Wheeler Ave., runs north from Queen east, first west of Lee Ave.

White's Place, runs south from 81 uke.

36

Whiteside Place, runs west from 181 Sumach.

Whitney Ave., runs north from 303 Danforth ave.

Wickson Ave., runs west from bet. 1218-1220 Yonge.

Widmer, runs north from bet. 358-?60 King west.

Wilkin Ave., runs north from bet. 398-400 King east.

Wilcox, runs west from bet. 90-92 St. George.

William, runs north from bet. 196-198 Queen west. Williamson Place, runs north from 126 Eastern ave. Wilmot Ave., runs west from bet. 272-274 Sackville.

Wilson, runs east from Broadview ave., first south of Danforth ave.

Wilson Ave., runs south from King west, second west of -

Wilton Ave., runs east from bet. 283-285 Yonge.

Wilton Crescent, see Wilton ave., bet. George and Sherbourne.

Winchester, runs east from bet. 511-513 Ontario.

Winchester Ave., runs west from 534 Parliament.

Winchester Drive, runs south-east from west of Ingham ave., first south of Wilson.

Windsor, runs north from bet. 304-314 Front west. Windsor Place, runs east from 5 Windsor.

Winton Chambers, see 23 Adelaide east.

Withrow Ave., runs east from 483 Broadview ave.

Wcod, runs east from bet. 469-471 Yonge.

Wood Green Place, runs south from bet. 785-787 Queen east.

Woodbine Aye., runs north from the Bay, first east of Woodbine Race Course.

Woodland Ave., runs north from junction of South Drive and Park road.

Woodley Place, runs north from 318 Carlton.

Woo Woo Wor Wrig Wya Wya

Woo

Yon Yon Yon

York

Yarı

Yorl

87

Woodlawn Ave., runs west from Yonge, first north of Walker ave.

Woolfrey Ave., runs east from 683 Broadview ave. Woolsey Ave., runs west from bet. 22-24 Esther. Worts Ave., runs east from 108 Cherry. Wright Ave., runs west from 230 McDonnell. Wyatt Ave., runs east from 183 Sumach. Wyndham, runs west from 208 Brock ave. Yarmouth Road, runs west from Manning ave., first south of railway track.

Yonge, runs north from the Bay, and is the dividing line between the east and west portions of the city.

Yonge St. Lane, runs north from bet. 6-8 Albert. Yonge St. Market, cor. Yonge and Gerrard streets. York, runs north from Esplanade west, third west of Yonge.

Yorkville Ave., runs west from bet. 850-852 Yonge.

State Barrier A State State State State

Antes Albert (Albert

na state and the state of the s

Pa

W

Ca

B

D

N

Y

H

Q

8

8

Toronto Street Railway.

The franchise and plant of the Toronto Street Railway was acquired in the summer of 1891 by The Kiley, Everett Co., and at once the service began to improve. Cheaper tickets were issued during the hours of the early morning and at the close of the day; transfers were granted from one line to another; the routes were remodelled and improved; more cars were put on; and to add to the comfort of the passengers, stoves were placed in the cars when the cold weather arrived. Electric motor promises soon to take the place of the horses now used, and in the near future Toronto will have one of the best street railway services in the country.

The following are the remodelled lines :

ONE HORSE CAR LINES.

Church (blue light)—From cor. Front and York Streets via Front and Church to Bloor.

Woodbine to Dufferin (red light)—From Woodbine via Queen and King to Dufferin.

Lee Avenue to Dufferin (yellow light)-From Lee ave. via Queen and King to Dufferin.

Danforth Avc. via Union Station to Dufferin (red light) —From Danforth ave. via Broadview ave., Queen east, Yonge, Front, York, Queen west, McCaul and - College to Dufferin.

- Parliament to Davenport via King and Bathurst (white light)—From cor. Gerrard and River streets via Gerrard, Parliament, Queen, Sherbourne, King and Bathurst to Davenport.
- Winchester to Davenport (green and red light)—From cor. Winchester and River via Winchester, Parliament, Carlton, Sherbourne, King and Bathurst to Davenport.
- Carlton and College, (white light)--From cor. College and Bathurst via College, Carlton, Parliament and Gerrard to River St.
- Bloor (---- light) From cor. Front and Yonge via Yonge, Queen, Spadina and Bloor to Dufferin.
- Dovercourt via McCaul (green light)—From cor. Front and Frederick via King, Yonge, Qeeen, McCaul, College and Dovercourt to Bloor.

TWO-HORSE CAR LINES.

- North Toronto and Union Station (red light)—From cor. Front and York via Front and Yonge to North Toronto.
- Yonge (red light)-From Market via King and Yonge to North Toronto.
- High Park via Queen (white light)-From Market via King, Nonge and Queen to west of city.
- Queen and Brockton (green light)—From Markst via King, Yonge, Queen and Dundar to Brockton. Sherbourne, Bloor, Spadina, King (red light)—The Belt Line, running around the block.

;)

D

đ

Spadina, Bloor, Sherbourne, King (red light) The Belt Line, running ground the block.

Toronto Fire Alarm Boxes.

4 Front and Church. 5 Front and Yonge. 6 Bay and Esplanade. 7 Front and York. 8 Parliament Buildings. 9 Simcoe and Esplanade. 12 King and Bay. 13 King and York. 14 King and John. 15 King and Brock. 16 King and Bathurst. 17 Front and Bathurst. 18 Front and Brock. 19 Front and John. 21 King and Yonge. 28 King and Church. 24 King and Jarvis. 25 Esplanade and West Market. 26 Front and Frederick. Factory. 28 King and Sherbourne. 29 King and Berkeley. 31 Yonge and Adelaide. 32 Yonge and Queen. 34 Yonge and Shuter. 35 Bond and Wilton ave. **36 Yonge and Gould.** 87 Yonge and McGill. 88 Yonge and Wood. 41 Queen and Elizabeth. 42 Queen and Simcce. 48 Queen and Beverley. 45 Queen and Brock.

46 Queen and Portland. 47 Queen and Bathurst. 48 Queen and Claremont. 49 Trinity College. 51 Queen and Church. 52 Queen and Jarvis. 53 Queen and Sherbourne. 54 Jarvis and Wilton ave. 56 Gerrard and Church. 57 Gerrard and Sherbourne 61 Jarvis and Carlton. 62 Jarvis and Wellesley. 63 Sherbourne and Wells'ly 64 Sherb'rne and Isabella. 65 Charles and Jarvis. 67 Charles and Church. 71 Bay and Richmond. 72 Louisa and Teraulay. 73 Agnes and Elizabeth. 74 Teraulay and Havter. 27 Christie, Brown & Co.'s 75 Hospital for Sick Chil'n 76 Christop'r and Chestnut 81 Simcoe and Car Howell 82 Beverley and D'Arcy. 83 Beverley and College. 84 Harbord and Huron. 85 Bloor and Walmer Road 86 Bloor and Palmerston avenue. 91 Grosvenor and St. Vincent. 92 St. Alban and St. Vincent. 93 Yonge and Wellesley.

9

12

12

12

12

12

12

12

18

13

13!

13 187

141

149

14

14

14

147

148

14

152

153

154

156

94 Czar and North.

FIRE ALARM BOXES-(Continued).

- 95 Yonge and Isabella. 123 Yonge and Bloor. 124 Yonge, opp. St. Paul's Hall. 125 Bloo:, opp. St, Paul's 163 Queen and Lisgar. Church. 126 Cumberl'nd and Bellair 165 Dundas and Brock Ave. 127 Scollard and Hazleton 167 Dovercourt and avenue. 128 Avenue Rd. and Bloor. 129 Bloor and St. George. 132 Avenue Road and Elgin 173 Wellington and Stra'n avenue. 134 Davenport Road and 174 Bridge Manufac'ng Co. Belmont. 135 Yonge and Belmont. 136 Yonge and Cottingham 137 Rosedale and Woodla'd avenue. 141 Knox College. 142 St.Patrickand Spadina 185 Bloor and Dufferin. avenue. 143 College and Spadina. 145 Brunswick Avenue and Harbord. 146 Bathurst and College. 147 College and Clinton. 148 College and Ossington 214 Front and Trinity. avenue. 149 College and Dufferin. 152 Denison Ave.and High. 153 St.Patrick and Bath'rst 231 House of Providence. 154 Bellevue Avenue and 234 Parliament and Queen. 8-888-U.
 - 157 Dundas and Ossington.

- 158 Arthur and Gore Vale avenue.
- 162 Queen and Dundas.
- 164 Dufferin and Florence.

 - St. Ann's Road.
- 168 Brock Av. and Florence
- 172 Niagara and Tecumseth
- avenues.
- 175 Mercer Reformatory.
- 176 Exhibition Buildings.
- 182 Dundas and Sorauren avenue.
- 183 Bloor and Doverc't Rd.
- 184 Bloor and Symington.
- 192 Bathurst and Olive Av.
- 193 Christie and St. Thomas avenue.
- 212 Berkeley and Esplana'e
- 213 Gooderham and Worts' Distillery.
- 215 Front and Beachall.
- 216 King and Sumach.
- 217 Queen and River.
- 235 Sydenham and Ontario.
- 156 Euclid Ave.and Arthur 236 Seaton and Wilton Av.

FIRE ALARM BOXES-(Continued).

rd. ve.

nd

ell


th. ve.

lee

237 Parliament and Oak.	264 DeGrassi and Cur
241 Parliament and Carlt'n	mings.
242 Jail.	265 Morse and Eastern A
243 Parliam't and Amelia. 245 Winchester and Sack-	
ville.	274 Pape Ave.and Gerran
246 Lamb's Factory and	812 Queen and Brock Av
Amelia.	814 Rubber Works, We
247 Gerrard and River.	Lodge Ave.
248 Broadview and Elliott.	315 Lansdowne Avenue a
251 Gerrard and Sackville.	Marion.
252 General Hospital.	326 Queen and McDonn
253 Sumach and Wilton Av	Avenue.
254 Queen and Broadview.	317 Sorauren Avenue.
256 Queen and G.T.Railw'y	318 Sorauren Av.and Rut
Crossing.	321 King and Gwynne Av
261 Gooderham's Cattle Sheds.	
263 Broadview Avenue and	326 Queen and Roncesval
Gerrard.	Avenue.

The Population of Toronto in 1891.

The most accurate census of the city that has ever been taken was the enumeration by the police on November 1st, 1891. To secure the most accurate results a card was left at each house, upon which the inmates marked the number of "persons who slept in the house" on the night of November 1. These cards were then collected and the figures counted, showing the population of the city to be 188,942.



TELEGRAPHIC INSTITUTE, Express Buildings, 55 Yonge Street, Toronto.

AND

Established in connection with

BRYANT & STRATTON'S,

CHAIN OF NATIONAL

MERCANTILE COLLEGES.

And embraces in its course of instruction a complete

COMMERCIAL EDUCATION.

The course of Business, and is the result of fourteen years' experience of the Business and is the result of fourteen years' experience

It embridge Both Reeping is all its departments and applications, Commercial Arithmetic, Penmanship, Composition, Analysis, Correspondence, English Grammar, Spelling, &c. Actual business is here introduced by the day of Banks and other

offices, as in Business Houses. The Bank is furnished with a circulating ospital of \$500,000, and each student deposits his maney, draws his checks, drafts, do, and keeps a pass-book, so in actual business. Scholarships good during the life of the holder, and entitles him to tuition in any other of the 46 colleges of the chain.

Por second and the biggs Aldathir daileing

- News ' Printinc:

TE,

oronto.

ies,

D. Gdell

oce to the

xperience

Heations.

. Corres-

and other

reulating

draws his

es him to

Reing

te

N.

OB, BOOK,

AND

nc

R

GOODEELLON

Butchart

Yon will find our office at 288 Yonge Street, TORONTO. (

We will be glad to have you

call and see us.

We are commentant . . . business and would solicit . . . an order from you .

Our prices are as . reasonable . . . as good material and neat work will permit

Goodfellow

PRINTING OF FINE MEMORIAL - GARDS

A SPECIALTY.

