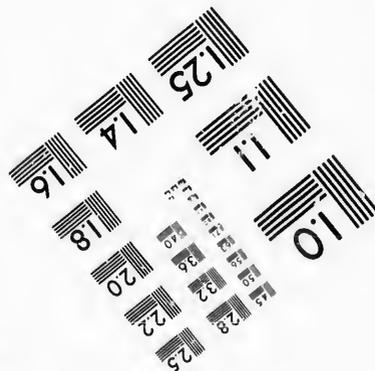
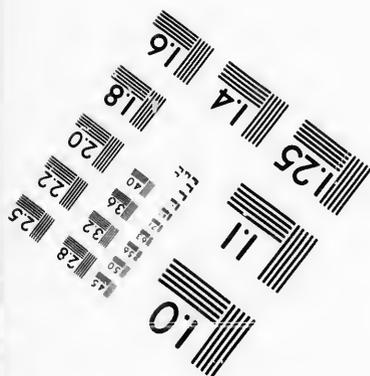




**IMAGE EVALUATION
TEST TARGET (MT-3)**



**Photographic
Sciences
Corporation**

23 WEST MAIN STREET
WEBSTER, N.Y. 14580
(716) 872-4503

Car

**CIHM/ICMH
Microfiche
Series.**

**CIHM/ICMH
Collection de
microfiches.**



Canadian Institute for Historical Microreproductions / Institut canadien de microreproductions historiques

© 1987

Technical and Bibliographic Notes/Notes techniques et bibliographiques

The Institute has attempted to obtain the best original copy available for filming. Features of this copy which may be bibliographically unique, which may alter any of the images in the reproduction, or which may significantly change the usual method of filming, are checked below.

L'Institut a microfilmé le meilleur exemplaire qu'il lui a été possible de se procurer. Les détails de cet exemplaire qui sont peut-être uniques du point de vue bibliographique, qui peuvent modifier une image reproduite, ou qui peuvent exiger une modification dans la méthode normale de filmage sont indiqués ci-dessous.

- | | |
|--|--|
| <input checked="" type="checkbox"/> Coloured covers/
Couverture de couleur | <input type="checkbox"/> Coloured pages/
Pages de couleur |
| <input type="checkbox"/> Covers damaged/
Couverture endommagée | <input type="checkbox"/> Pages damaged/
Pages endommagées |
| <input type="checkbox"/> Covers restored and/or laminated/
Couverture restaurée et/ou pelliculée | <input type="checkbox"/> Pages restored and/or laminated/
Pages restaurées et/ou pelliculées |
| <input type="checkbox"/> Cover title missing/
Le titre de couverture manque | <input checked="" type="checkbox"/> Pages discoloured, stained or foxed/
Pages décolorées, tachetées ou piquées |
| <input type="checkbox"/> Coloured maps/
Cartes géographiques en couleur | <input type="checkbox"/> Pages detached/
Pages détachées |
| <input type="checkbox"/> Coloured ink (i.e. other than blue or black)/
Encre de couleur (i.e. autre que bleue ou noire) | <input checked="" type="checkbox"/> Showthrough/
Transparence |
| <input type="checkbox"/> Coloured plates and/or illustrations/
Planches et/ou illustrations en couleur | <input type="checkbox"/> Quality of print varies/
Qualité inégale de l'impression |
| <input checked="" type="checkbox"/> Bound with other material/
Relié avec d'autres documents | <input type="checkbox"/> Includes supplementary material/
Comprend du matériel supplémentaire |
| <input type="checkbox"/> Tight binding may cause shadows or distortion
along interior margin/
La reliure serrée peut causer de l'ombre ou de la
distorsion le long de la marge intérieure | <input type="checkbox"/> Only edition available/
Seule édition disponible |
| <input type="checkbox"/> Blank leaves added during restoration may
appear within the text. Whenever possible, these
have been omitted from filming/
Il se peut que certaines pages blanches ajoutées
lors d'une restauration apparaissent dans le texte,
mais, lorsque cela était possible, ces pages n'ont
pas été filmées. | <input type="checkbox"/> Pages wholly or partially obscured by errata
slips, tissues, etc., have been refilmed to
ensure the best possible image/
Les pages totalement ou partiellement
obscurcies par un feuillet d'errata, une pelure,
etc., ont été filmées à nouveau de façon à
obtenir la meilleure image possible. |
| <input type="checkbox"/> Additional comments:/
Commentaires supplémentaires: | |

This item is filmed at the reduction ratio checked below/
Ce document est filmé au taux de réduction indiqué ci-dessous.

10X	12X	14X	16X	18X	20X	22X	24X	26X	28X	30X	32X
					/						

The copy filmed here has been reproduced thanks to the generosity of:

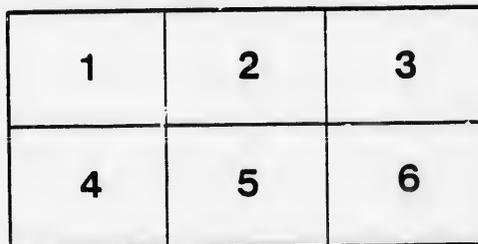
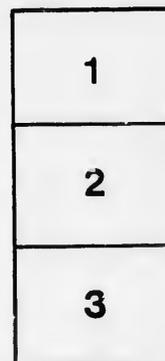
D. B. Weldon Library
University of Western Ontario
(Regional History Room)

The images appearing here are the best quality possible considering the condition and legibility of the original copy and in keeping with the filming contract specifications.

Original copies in printed paper covers are filmed beginning with the front cover and ending on the last page with a printed or illustrated impression, or the back cover when appropriate. All other original copies are filmed beginning on the first page with a printed or illustrated impression, and ending on the last page with a printed or illustrated impression.

The last recorded frame on each microfiche shall contain the symbol \rightarrow (meaning "CONTINUED"), or the symbol ∇ (meaning "END"), whichever applies.

Maps, plates, charts, etc., may be filmed at different reduction ratios. Those too large to be entirely included in one exposure are filmed beginning in the upper left hand corner, left to right and top to bottom, as many frames as required. The following diagrams illustrate the method:



L'exemplaire filmé fut reproduit grâce à la générosité de:

D. B. Weldon Library
University of Western Ontario
(Regional History Room)

Les images suivantes ont été reproduites avec le plus grand soin, compte tenu de la condition et de la netteté de l'exemplaire filmé, et en conformité avec les conditions du contrat de filmage.

Les exemplaires originaux dont la couverture en papier est imprimée sont filmés en commençant par le premier plat et en terminant soit par la dernière page qui comporte une empreinte d'impression ou d'illustration, soit par le second plat, selon le cas. Tous les autres exemplaires originaux sont filmés en commençant par la première page qui comporte une empreinte d'impression ou d'illustration et en terminant par la dernière page qui comporte une telle empreinte.

Un des symboles suivants apparaîtra sur la dernière image de chaque microfiche, selon le cas: le symbole \rightarrow signifie "A SUIVRE", le symbole ∇ signifie "FIN".

Les cartes, planches, tableaux, etc., peuvent être filmés à des taux de réduction différents. Lorsque le document est trop grand pour être reproduit en un seul cliché, il est filmé à partir de l'angle supérieur gauche, de gauche à droite, et de haut en bas, en prenant le nombre d'images nécessaire. Les diagrammes suivants illustrent la méthode.

Vote Tax

LIST OF VOTERS,

— FOR THE —

TOWN *of* STRATHROY

— FOR THE —

— YEAR 1881 —

R

STRATHROY, ONT. :

THE "DISPATCH" JOB PRINTING OFFICE, FRANK ST.

—
1881.



LIST OF VOTERS,

— FOR THE —



SCHEDULE OF POST OFFICES

TOWN of STRATHROY

11. MORAY	1. STRATHROY
12. ARKON	2. ADELPHI
13. HERBORN	3. ZEPHER
14. BRANTFORD	4. LOZDOX
15. BORDO	5. PETROL
16. SHERIDAN	6. EXETER
17. WOOD	7. THOROLD
18. WATSON	8. INGERSON

~~YEAR 1881~~

10. JOHN

ST. CHARLES

STRATHROY, ONT. :

THE "DISPATCH" JOB PRINTING OFFICE, FRANK-ST.

1881.

VOTERS' LIST, 1881,

MUNICIPALITY OF THE TOWN OF STRATHROY.

POLLING SUB-DIVISION NO. 1,

Comprising all that part of the said Town lying West of McKellar street, Richmond street, Maria street, and the Side-road between Lots 21 and 22 on the 4th conl, Adelaide, lying North of the point of intersection by Maria street.

Jurors	No. on Roll.	NAME.	Street or Con- cession.	Number of Lot or Part Lot.	Other descrip- tion.	P.O.
J	31	Ashwell, George.....		28, J & W survey.....	owner....	1
	27	Armstrong, W H.....	4.....	Part 20.....	owner....	1
J	18	Auld, Adam.....	s Albert.....	23.....	owner....	1
J	24	Alison, B H.....	s North.....	s half 7 & 8, Reid's survey	owner....	1
J	739	Armstrong, John W.....		13 & 14, Sydenham place..	owner....	1
J	20	Aberncathy, James....	Con 4.....	Part of 21.....	tenant....	1
J	28	Armstrong, R W.....	Con 4 & 5....	do.....	owner....	1
J	29	Armstrong, W A.....	Con 4 & 5....	do.....	owner....	1
	13	Andrews, Rev A.....	5.....	Part 20.....	owner....	1
	262	Alison, B H.....	n Front.....	12.....	owner....	1
	19	Auld, Adam.....	Hymen survey.	15 to 18.....	owner....	1
J	873	Bentley, William.....	10.....	7 & 8, S & K survey.....	owner....	1
J	37	Beer, Jacob.....	10.....	13, S & K survey.....	owner....	1
J	46	Bundy, William H.....	e Milner.....	Lot 1 and 25.....	owner....	1
	557	Buttery, William.....	s Albert.....	3.....	owner....	1
	706	Brett, James.....	s North.....	9.....	owner....	12
J	60	Bowley, Jas D.....	J & W survey	40, 41, 42.....	owner....	1
J	43	Berdan, John.....	w McKellar....	2.....	tenant....	1
J	68	Baker, William.....	s Albert.....	Part 25.....	tenant....	1
J	110	Bowley, James.....	J & W survey	43, 44, and 14.....	owner....	1
J	61	Baskerville, J W.....	Crealey survey	5 & 6.....	owner....	1
J	42	Buck, Thomas.....	Armstrong s'y	5 & 6.....	tenant....	1
J	44	Barclay, Wm.....	w McKellar....	2.....	tenant....	1
J	62	Baskerville, Thos.....	con 4.....	con 4.....	tenant....	1
J	161	Clark, John R.....	s North.....	n half 7 & 8, Reid's survey	owner....	1
J	196	Creally, Trueman.....	4.....	w half e half 20.....	owner....	1

POLLING SUB-DIVISION NO. 1.

Jurors	No. on Roll.	NAME.	Street or Concession.	Number of Lot or Part Lot.	Other description.	P.O.
J	304	Fullerton, James.....	s Albert	1	owner	1
J	309	Frank, John.....	80 to 33, Athol and John...	owner	1
J	213	Ferguson, James.....	3 and 4, Corneil survey...	owner	1
		Frank, Zacharias.....	s Albert	part 25.....	tenant	1
J	291	Frank, Richard.....	s Albert	part 24.....	tenant	1
	399	Frank, H G.....	J & W survey	34, 50, 51.....	owner	4
	280	Fletcher, Benj.....	w McKellar... 7	tenant	7
	287	Frazer, Alexander.....	Saulsbury s'y... 9	owner	1
J	297	Fuller, H P.....	Armstrong s'y... 27, 28, 29, 30	owner	1
	348	Fawcett, W F.....	n Front	17, 16.....	owner	1
J	319	Gilzean, G D.....	10	s w part 10.....	owner	1
	343	Goodwin, Abraham.....	w Oxford..... 6	and part 7.....	owner	1
J	351	Gott, William.....	n North.....	cen part 2, Reid's survey...	owner	1
J	334	German, G G.....	4	part 21.....	tenant	1
J	338	Gooden, Charles.....	Rapley survey. 15	owner	1
J	452	Gilzean, J T A.....	s Albert	20, 21 and 22.....	owner	1
J	326	Greenaway, Charles . . .	Rapley survey. 5	owner	1
J	348	Gibson, David.....	n Front..... 17	owner	1
J	359	Grist, Charles.....	Saulsbury s'y... 1	owner	1
J	328	Guill, Nicholas.....	4	22.....	tenant	1
J	239	Glover, Augustus.....	n North.....	e part 2.....	tenant	1
J	414	Hanley, J H.....	n North..... 13	owner	1
	504	Hinchcliffe, George.....	1, 2, 3,	owner	1
J	389	Humphries, Samuel.....	6, T & L	owner	1
	449	Hawkins, David.....	s North..... 5	and 6	owner	18
	351	Hilton, Friend.....	n Albert	37	owner	1
J	385	Hilton, Alexander.....	s North.....	pt 5 and 6, Reid's survey...	owner	1
	850	Hull, W W.....	J & W survey	10, 11.....	owner	1
	378	Henderson, Gregg.....	e Oxford	2	owner	1
J	832	Healey, James.....	con 4	s w part 20.....	owner	1
	446	Hunt, C.....	Sydenh'm place 12	owner	1
J	369	Harris, William.....	Saulsbury s'y... part 3	owner	7
J	399	Hoskin, F T.....	J & W survey	34, 50, 51.....	tenant	1
J	370	Holden, Henry.....	Rapley survey. 7, 8	tenant	1
J	376	Humphries, Arthur.....	Corneil survey. 6	tenant	1
J	377	Henderson, Rev W C.....	Corneil survey. 7	tenant	1
J	379	Hoagg, W A.....	s Albert..... 25	tenant	1
	382	Henry, W H.....	s North..... 4	tenant	1
	405	Holmes, John.....	w McKellar..... 4, 5	tenant	1
J	433	Iverson, J A.....	Sydenh'm place 15	owner	1
J	436	Ivor, John.....	4	part 22.....	tenant	1
	437	Johnston, Alexander....	w Oak avenue. 4, 5, 8, 9, 20, 21	owner	1
	141	Janes, William.....	Saulsbury s'y... 11	tenant	8

ROLLING SUB-DIVISION NO. 1.

Jurors	No. on Roll.	NAME.	Street or Con-cession.	Number of Lot or Part Lot.	Other descrip-tion.	P.O.
J	449	Kinder, Edward	s North	part 5 and 6	tenant	1
J	442	Keyes, John	e Milner	30	owner	1
J	250	Kirtledge, A H	10	20, 21, 22	owner	1
J	218	Kilby, J. H.	10, 11	15, 16, 17	owner	1
	453	Krause, Adolphe	Rapley survey	9	tenant	1
	446	Kerr, Robert	Sydenh'm place	12	tenant	1
	452	Ketchum, H. E.	s Albert	20, 21, and 22	tenant	1
J	475	Lee, Andrew		Lot 3, Rapley survey	owner	1
J	476	Lee, A T		Lot 3, Rapley survey	owner	1
J	467	Linsley, George		20, e Oak avenue	owner	1
J	472	Lenfestey, Thomas	5	Part 21	owner	1
J	43	Lemon, George	w McKellar	part lot 2	owner	1
J	494	Lenfestey, John	s Front	9 & 10	owner	1
J	481	Leonard, Michael	s Front	part 12	owner	1
J	219	Leonard, Michael	n Centra	part 39	owner	1
J	471	Lamont, James	5	part 21	tenant	1
	249	Lucas, J. W.	Armstrong s'y	25 & 26	owner	1
	473	Lenfestey, James	J & W survey	53, 54	owner	1
	480	Lee, J. H.	e Oxford	17	tenant	1
	465	Lightfoot, George	w McKellar	2	owner	1
	486	Lamon, George	w Milner	47 to 54	owner	1
	539	Munroe, David W.	Saulsbury s'y	south part 26	owner	1
J	537	McIntyre, Peter		13, 14, Saulsbury survey	owner	1
J	513	McLarty, Robert	Hymah's s'y	1	owner	1
J	606	McIntosh, Gilbert		55, 56, 57, 58, J & W s'y	owner	1
J	607	Murray, W. H.	Oxford	4, 5, 6, 7, corner Maitland	owner	1
J	536	Main, Henry	J & W survey	52	tenant	1
J	622	Moore, Isaac	Rapley survey	1, 2, 3, 4	owner	1
J	580	Meek, W. H.	s Albert	2	owner	1
J	610	McColl, Hugh	Saulsbury s'y	17, 18	owner	1
J	624	Manson, James		s pt park lot-2, Reid's s'y	owner	1
J	582	McBride, William	s North	13, 14	owner	1
J	291	McIntyre, Hugh	s Albert	24	owner	1
J	280	McLean, Angus	w McKellar	7	owner	1
J	507	Martin, Samuel	w McKellar	2	tenant	1
J	504	McKenzie, Daniel	Armstrong s'y	1, 2, 3, 4	owner	1
J	376	McLarty, R.	Rapley survey	7, 8	owner	1
J	330	Manson, J.	s Front	part 8	tenant	1
J	557	Munro, W.	s Albert	3	owner	1
J	506	Merrick, Alex.	Armstrong s'y	7, 8, 9, 10	tenant	1
J	625	Mackintosh, F P.	n Front	14	tenant	1
J	627	McKellar, John	w McKellar	6 to 15	owner	1
J	535	Murphy, Robt.	J & W survey	29	owner	1
J	505	Mann, Noah	Armstrong s'y	18, 19	tenant	1
J	508	McDade, Wm.	w McKellar	4 & 5	tenant	1
J	522	McIntyre, Archibald	Rapley survey	8, 9	owner	1
J	601	Macrault, John S.	n Front	16	tenant	1
J	442	Morgan, John	e Milner	30	owner	2
	640	Noble, James		between Oxford and side road	owner	1

Jurors	No. on Roll
J	26
J	63
J	64
J	64
J	63
J	64
J	64
J	65
J	65
J	56
J	36
J	10
J	69
J	60
J	72
J	4
J	69
J	71
J	72
J	72
J	70
J	69
J	70
J	71
J	76
J	76
J	77
J	50
J	74
J	80
J	74
J	74
J	79
J	76
J	79
J	78
J	32
J	80
J	77
J	79
J	79

POLLING SUBDIVISION NO. 1.

Other description.	P.O.	Jurors	No. on Roll.	NAME.	Street or Con-cession.	Number of Lot.	or part of Lot.	Other description.	P.O.
ant	1	J	261	Nicholson, Henry	Rapley survey	4 & 5		owner	1
ner	1	J	632	Neil, G. H.	w McKellar	18		owner	1
ner	1		642	Nugent, Edmund	J & W survey	58 to 61		owner	1
ner	1		642	Nugent, E. W.	J. & W. survey	58 to 61		owner	1
ant	1		635	Nichol, Peter	Con 5	part 20		owner	1
ant	1								
ant	1								
		J	646	Orchard, George	Saulsbury s'y	1		owner	1
		J	644	Owens, Henry	n Barns	1, 2		owner	1
		J	651	O'Dwyer, Michael		5, Trust and Loan survey		owner	1
		J	659	O'Dwyer, Patrick	s Front	part 13		tenant	1
			536	Ogden, J	J & W survey	52		owner	1
			665	Phillips, William		block B, Saulsbury s'y		owner	1
		J	660	Park, Edward	e Millar	south park lot 1		owner	1
		J	605	Porter, George	Armstrong s'y	13, 19		owner	13
			604	Petch, Francis	Saulsbury s'y	17		owner	1
		J	676	Poace, Stephen	4	Part 21		owner	1
			728	Rowland, Edward	n North	part 2		owner	1
		J	42	Riley, Richard		5 and 6, Armstrong s'y		owner	1
			697	Richards, Robert	5	Part 21		tenant	1
			725	Rapley, Lorenzo F.	s Front	Part 13		tenant	1
		J	713	Richardson, Thomas	s Front	11		owner	1
		J	723	Ray, Samuel	w McKellar	5, 6		owner	1
		J	724	Rapley, William	Rapley survey	park lot 2		owner	1
		J	707	Rason, Johnson	4	part 21		tenant	1
			698	Riddell, Andrew	J & W survey	39		owner	1
			706	Rohlin, David	s North	9		tenant	1
			715	Sells, David	13, 14	e Oak avenue		owner	1
		J	766	Shepherd, William	4	part 20		owner	1
		J	767	Sael, Wm. H.	4	part 20		owner	1
		J	773	Smith, J. W.	J. & W. survey	62, 63		owner	1
			506	Stevenson, Robert	T & U survey	part 7		tenant	1
		J	740	Snell, Thomas	5	part 21		owner	1
			803	Sellers, William		6, Rapley's survey		owner	1
		J	749	Smith, Henry		16, 18, 19, e Oak avenue		owner	1
		J	744	Steer, George	10	part 11		owner	1
		J	792	Springer, Menno	s Albert	5		owner	1
		J	765	Shields, John	Hyman survey	part 1		owner	1
		J	798	Scott, C. G.	4	part 21		owner	1
		J	785	Sutherland, Robert	s North	cen pt 5, 6, Reid survey		owner	1
		J	805	Smith, Richard P.		10, 11, 12, Rapley's survey		owner	1
			328	Stevenson, Judge	4	part 21		owner	1
		J	782	Smith, Thomas	n North	part 14		tenant	1
			772	Shepherd, Richard	w Oxford	8		tenant	1
			794	Snell, W F.	n Albert	11, 10		owner	1
			795	Snell, O. T.	n Albert	11, 10		owner	1

POLLING SUB-DIVISION NO. 2.

Jurors	No. on Roll.	NAME.	Street or Con- cession.	Number of Lot or part Lot.	Other descrip- tion.	P.O.
J	268	Crispin, Thomas	s Front	parts 21, 22	owner	1
J	837	Cooper, J C	s Centre	part 74	tenant	4
J	166	Cooper, Charles	n James	parts of S and T	tenant	1
J	75	Celcer, Charles	s Centre	69, 70	owner	1
J	182	Cameron, William	n Front	69 and part 70	owner	1
J	183	Cameron, D M	n Front	part W	owner	1
J	107	Cbalmers, James	n Front	part 7	owner	1
J	173	Cox, James	s Front	south part 24	owner	1
J	191	Cummins, William	n Front	part 5	tenant	1
J	198	Cleverdon, Lawrence	s Front	16, 17	owner	1
J	428	Campbell, D A	n Centre	parts S 1 U	owner	1
J	163	Courtney, Richard	n James	109, 110	owner	1
J	160	Campbell, Thomas	s Centre	72	tenant	1
J	171	Cain &	n Centre	43, 49	tenant	1
J	172	Barry	n Centre	48, 49	tenant	1
J	197	Cameron, John		Income		1
J	169	Campbell, N B	n Front	part U	tenant	1
J	190	Colter, Charles	n Front	part road lot	tenant	1
J	192	Campbell, T M	n Front	part east half 6	tenant	1
J	239	Dumbrill & Co	n Front	part U	tenant	1
J	233	Diprose, Robert	n Front	part X	tenant	1
J	237	Dyas, W J	s Front	part T	tenant	1
J	220	Duhois, Joseph	n Centre	part 43	owner	1
J	221	Delamar, Thomas	s Centre	part 72 and 74	owner	1
J	245	Dickenson, Richard	s Front	part Arcade	tenant	1
J	217	Degroat, James	n North	west part 8	owner	1
J	216	Donley, John	n North	east part 8	tenant	1
J	241	Diggins, J C	n Front	part T	tenant	1
J	242	Cross, William	n Front	part T	tenant	1
J	246	Dawson, William	n Front	parts 1, 2	tenant	1
J	231	Dewar, William	4	pt 22, Kittredge survey	tenant	1
J	227	Dingman, A	n Centre	parts 48, 49	tenant	1
J	228	Dingman, W S	n Centre	parts 48, 49	tenant	1
J	229	Dingman, A	n North	part 12	tenant	1
J	243	Diggins, J C		Corneil survey. part 7	tenant	1
J	267	Ewer, W H	s Front	part V	tenant	1
J	270	English, John	n Front	part X	owner	1
J	271	English, James H	n Front	part X	owner	1
J	268	Evoy, George	s Front	part 21	tenant	1
J	302	Francis, G M	s Front	part U	owner	1
J	309	Frank, John	n Front	parts 1 and 2	owner	1
J	301	Fillmore, William	s Front	part 8	tenant	1
J	303	Ferguson, Dugald	s Front	part U	tenant	1
J	231	Fawcett, William	4	part 22, Kittredge survey	owner	1
J	305	Fawcett, W F		Kittrdige ave. 13 to 18	owner	1

Jurors	No. on Roll.
J	344
J	344
J	350
J	333
J	341
J	340
J	341
J	342
J	342
J	344
J	348
J	348
J	349
J	351
J	411
J	796
J	411
J	96
J	40
J	385
J	386
J	387
J	396
J	401
J	433
J	422
J	437
J	427
J	434
J	401
J	452
J	448
J	454
J	491
J	88
J	482
J	490
J	493
J	492
J	638
J	26
J	453
J	458
J	489

Other description.	P.O.	Jurors	No. on Roll.	NAME.	Street or Con-cession.	Number of Lot, or Part Lot.	Other description.	P.O.
owner	1	J	344	Grant, W H.		part Arcade Block,	tenant	1
tenant	4	J	343	Goodwin, A.	s Front.	part 26.	tenant	1
tenant	1	J	350	Grist, Charles.	s Front.	part 23.	owner	1
owner	1	J	332	Goodsen, Charles.	n James.	part S and T.	tenant	1
owner	1		340	Graham, Dougald.	n Centre.	48, 49.	tenant	1
owner	1		341	Sharp, Thomas.	n Centre.	48, 49.	tenant	1
owner	1		342	Graham, D.	s Albert.	28.	tenant	1
owner	1		345	Geddes, William.	s Front.	part U.	tenant	1
tenant	1		346	Geddes, James R.	s Front.	part U.	tenant	1
owner	1	J	348	Gibson, David.	n Front.	part T.	tenant	1
owner	1		349	Graham, George.	n Front.	east part 6.	tenant	1
owner	1		351	Gott, William.	s Front.	part 21.	tenant	1
tenant	1							
tenant	1							
tenant	1							
tenant	1	J	411	Harrison, F L.	n Front.	east part 3.	tenant	1
tenant	1		796	Howard, G.	s Front.	part of U.	owner	13
tenant	1	J	413	Howe, Hamilton.	n Front.	part 4.	tenant	1
tenant	1		90	Harvey, William.	n Centre.	part 77, 78.	owner	13
		J	409	Hoskins, F G.	n James.	109.	tenant	1
			389	Hambly, John jr.	s Centre.	part 74.	owner	1
			386	Hungerford, Beecher.	s Centre.	part 71.	tenant	1
tenant	1		387	Higman, Andrew.	n Centre.	44.	tenant	1
tenant	1		390	Hand, Thomas.	n Centre.	part S and T.	tenant	1
owner	1	J	401	Hand, Charles.	n Centre.	8 of 50.	tenant	1
owner	1							
owner	1							
owner	1							
owner	1							
owner	1	J	435	Ivor, David.	s Front.	Part 23.	tenant	1
tenant	1							
tenant	1							
tenant	1							
tenant	1	J	428	Johnson, John.	n Centre.	part S and T U.	owner	1
tenant	1		437	Johnston, Alexander.	s Front.	part 22.	owner	1
tenant	1	J	427	Jay, Charles C.	n Centre.	east part 46.	tenant	1
tenant	1	J	434	Johnston, W. J.	n Front.	parts 1 and X.	tenant	1
tenant	1							
tenant	1							
tenant	1							
tenant	1							
tenant	1	J	401	Kittredge, A H.	n Centre.	8 of 50.	owner	1
tenant	1	J	452	Ketchum, H E.	n Albert.	101, 102, 103.	owner	1
owner	1	J	448	Koppelberger, H B.	s Centre.	70.	owner	1
owner	1		454	Keeter, Thos A.	n Front.	part 1, 2.	tenant	1
tenant	1							
owner	1	J	491	Lenfestey, John jr.	n James.	part of S and T.	owner	1
owner	1		89	Lamon, George	s Centre.	79 and 80.	owner	1
tenant	1	J	482	Large, Henry.	n North.	11, 12.	tenant	1
tenant	1	J	490	Lauler, Jacob	s Front.	20.	owner	1
owner	1		493	Lindsay, W B.	n Front.	11.	owner	1
owner	1	J	492	Legallee, Thomas.	s North.	part 7.	owner	1
tenant	1		638	Learoyd, Rev J.	n Front.	part V.	owner	1
tenant	1		26	Lindsay, W B.	s Centre.	part S.	owner	1
owner	1		483	Lamont, Nathaniel.	n Centre.	part 15.	tenant	1
owner	1		488	Len, William.	s Front.	part T.	tenant	1
owner	1		489	Laird, W. P.	s Centre.	V and 31.	tenant	1

POLLING SUB-DIVISION NO. 2.

Jurors	No. on Roll.	NAME.	Street or Con-cession.	Number of Lot or Part Lot.	Other Description.	P.O.
	411	McIntyre, Hugh.	n Front.	e part 3	owner	1
	615	Mann, S E.	s Front.	9 of 24 and 50.	owner	1
J	598	McLaren, Andrew.	s Front.	part V.	tenant	1
	569	Mallon, John.	s Centre.	74	owner	1
	627	McKellar, John.	n Centre.	50, 51.	owner	1
J	570	McKellar, Malcolm.	n Centre.	75.	owner	1
	710	Morgan, Richard.	n James.	U.	owner	1
	624	Manson, James.	n Front.	part 1.	owner	1
J	190	Mansfield, George.	n Front.	road lot.	owner	1
J	238	Moore, W C.	n Front.	part of X and W.	owner	1
	605	Murray, W H.	n Front.	part of 1.	owner	1
	559	McIntyre, Patrick.	n North.	9	owner	1
J	267	Meekison, A.	s Front.	part of V.	owner	1
J	597	Morrison, Peter.	s Front.	part of V.	(see d 3)	1
	613	Meekison, A.	n Front.	e part of V.	owner	1
	574	Mitchell, John.	s Centre.	e part of T.	owner	1
J	612	McKay, M C.	n Front.	part 26.	tenant	1
	871	Manning, John.	n Centre.	e part of V.	owner	1
	622	Moore, Isaac.	s Front.	19.	tenant	1
J	599	Macraut, John.	s Front.	Arcade.	owner	15
	303	Moore, W C & }	s Front.	U.	owner	15
	303	Warren Bros.	s Front.	U.	owner	15
	191	McLarty, Robert.	n Front.	parts 4 and 5.	owner	1
J	585	Meek, F W.	s Front.	11 of 24.	tenant	1
	611	Matthews, Phillip H.	n Front.	parts 1 and X.	tenant	1
	8	Marshall, John.	n Centre.	e part of 46.	owner	18
	568	Miller, Robert.	n Centre.	part 44.	tenant	1
	422	Moore, W C.	n Front.	part X.	owner	1
	593	McGarvey, John.	n Centre.	U and T.	tenant	1
J	615	Mann, G A.	n Front.	part T.	tenant	1
	625	McIntosh, Fred.	n Front.	part 14.	tenant	1
J	573	McEwen, George.	n Centre.	S.	tenant	1
J	618	McNeil, David.	n Front.	part 6.	tenant	1
	77	McPherson, Jno.	n Centre.	part 41.	owner	1
	565	McVenn, A G.	s Front.	part 14.	tenant	1
	568	Meekison, A.	s Front.	part 44.	owner	1
	621	McKay, John.	s Front.	part 18.	tenant	1
J	638	Noble, James.	n Front.	part of V.	tenant	1
J	639	Noble, D C.	n Front.	part of V.	tenant	1
J	636	Nichols, Thomas.	n James.	part of V.	owner	1
J	643	Napper, Charles.	n Front.	part of 6.	tenant	1
J	332	Nicholson, Robert.	n James.	part of T and S.	owner	1
J	635	Nichol, Peter.	e Maria.	part 22.	tenant	1
	655	Nichol, Peter.	4	part 22.	tenant	1
J	237	Orchard, George.	s Front.	part of T.	owner	1
	649	O'Keefe, Patrick.	n Front.	part of 2.	owner	1
	650	O'Dwyer, Patrick.	n Front.	part 1, 2.	tenant	1
J	648	Orr, James.	s Centre.	part T.	tenant	1

POLLING SUB-DIVISION NO. 2.

Other description.	P.O.	Jurors	No. on Roll.	NAME.	Street or Concession.	Number of Lot or part	Other description.	P.O.
owner	1							
owner	1							
tenant	1	J	663	Parker, James W.	s Front	Arcade	tenant	1
owner	1	J	169	Poole, Irving	n Front	e part of V	owner	1
owner	1	J	685	Parker, Charles W.	n Front	part of 6	tenant	1
owner	1	J	657	Plank, Levi	s Centre	part 73	see div 4	1
owner	1	J	673	Praungley, George	n James	part of 109, 110	owner	1
owner	1	J	192	Parker, Harvey	n Front	part of 6	owner	1
owner	1	J	415	Patterson, Samuel	s Front	west half of 15	owner	1
owner	1	J	675	Paine, Benjamin	s Front	part T	tenant	1
owner	1	J	676	Paine, John	s Front	part T	tenant	1
owner	1	J	674	Parsons, Edward	n James	109, 110	tenant	1
owner	1		681	Parker, J W	n Centre	part 42	tenant	1
(see d 3)	1		670	Pluxton, Albert	n Centre	part S and T	tenant	1
owner	1		793	Rothwell, Thomas		4, part 22, lot 22	owner	1
tenant	1	J	724	Reid, John	s Front	part of V	tenant	1
owner	1		725	Rosa, G W	n Front	part W	o, (see 3)	1
tenant	1	J	710	Rapley, Henry	n James	U	tenant	1
owner	15		725	Rapley, Lorenzo	s Front	13	tenant	1
owner	15	J	729	Rowland, Ed & Co.	n Front	7	tenants	1
owner	1	J	726	Rutherford, James	n Front	part W	tenant	1
tenant	1		722	Ray, Samuel	s Front	26	tenant	1
owner	18		724	Rapley, William & Co.	n Front	part 1	tenant	1
tenant	1		708	Raymond, John	n North	11	tenant	1
owner	1		708	Raymond, John	n Front	part 11	tenant	1
tenant	1		711	Reefer, Joseph	n Centre	part S and T	tenant	1
tenant	1		731	Robertson, John	n Front	part 22	tenant	1
tenant	1		798	Scott, C G	n Front	part of V	owner	1
owner	1		648	Scott, John	s Centre	part T	owner	2
tenant	1	J	792	Springer, Menno	s Front	part of 25	tenant	1
owner	1		785	Sutherland, Robert	n Centre	part of 48, 49	tenant	1
tenant	1	J	794	Snell, William F.	s Front	part of U	tenant	1
owner	1		795	Snell, O F.	s Front	part of U	tenant	1
owner	1		811	Stevenson, R A.	n Front	Income		1
tenant	1	J	793	Smith, W T.	n Front	part of 7	tenant	1
tenant	1	J	784	Spurr, R V	s Centre	79	owner	1
owner	1	J	796	Small, J S.	s Front	part U	tenant	1
tenant	1		779	Scobie, Rev R.	s Albert	27	tenant	1
owner	1		789	Saul, J S.	McK & McR's y	8, 9, 10	owner	1
tenant	1	J	799	Scatcherd, E W.	Kittredge ave.	13, 14, 15, 17, 18	tenant	1
tenant	1		386	Scott, C G.	s Centre	71	owner	1
owner	1		776	Smith, C W.	e Maria	con 4	tenant	1
owner	1		791	Steele, Frederick	s Front	part T	tenant	1
owner	1		797	Sands, H H	n Front	part X	tenant	1
owner	1		801	Stevenson, Alexander	n Front	w part 6	owner	1
owner	1		212	Thompson, James	n North	part of 8	owner	4
tenant	1		814	Tucker, Ttna.	s Front	part S	tenant	1
tenant	1		815	Tinkler, William	4	part 22	tenant	1

ROLLING SUB-DIVISION NO. 7.

Jurors	No. on Roll.	NAME.	Street or Con- cession.	Number of Lot or Part Lot.	Other description.	P.O.
	816	Thompson, Archibald	n Metcalfe	205, 206	owner	1
	847	Tomlinson, G W	s Centre	74	tenant	1
J	900	Vary, D W	n Front	8	owner	1
	899	Vennor, John	s Front	part V	tenant	1
	108	Vary, D W	s Front	15	owner	1
J	865	Waite, David	s North	12	owner	1
J	879	Wright, James	s Front	part of T	owner	1
	878	Worthington, A I	s Front	part S	tenant	1
	87	Winters, Thos B	n James	109, 110	owner	1
J	884	Woodbury, Edwin	s Front	Part 24	tenant	1
	110	Williams, M	s Front	part 17, 13	owner	1
	871	Whitehead, J P	n Centre	part of V	tenant	1

Comp
f

Jurors
No. on

J
J

J
8
5
5

J
J

J
2
1
1
1
1
4
1

J

POLLING SUB-DIVISION NO. 3,

Comprising all that part of the said town lying South of James Street, East of the before named boundary line and West of Ceradoc Street.

Jurers	No. on Roll.	NAME.	Street or Con- cession.	Number of Lot or Part Lot.	Other descrip- tion.	P.O.
J	4	Alison, Peter J.....		67, 68, S & K survey....	owner	1
J	25	Armstrong, Thomas L..	s James.....	U.....	owner	1
	54	Barnet, Edward.....	S & K survey...	84.....	tenant	1
	22	Adair, Benj.....	S & K survey...	84.....	tenant	1
	16	Anderson, W J.....	do	part 107.....	tenant	1
	55	Brown, John.....		part 15, Reid's s'y, S R R	owner	1
	79	Bicknell, Benj.....	R survey.....	part 6, S R R.....	tenant	1
	54	Barnet, Edward.....	Reid survey...	n part 13.....	tenant	1
	50	Buck, William.....	do	139, 140.....	tenant	1
	52	Brown, James.....	do	29.....	tenant	1
J	869	Black, J V.....	s James.....	205, 206.....	owner	1
	556	Bell, James.....	S R R Reid's s'y	n half 7.....	tenant	1
	556	Bell, Richard.....	s Albert.....	32.....	owner	1
	80	Bateman, T H.....	s Albert.....	33.....	tenant	1
J	51	Brown, J W.....	S & K survey...	60.....	owner	1
	566	Buck, Willham.....	s Centre.....	70.....	owner	1
J	50	Bradt, Sylvester.....	S & K survey...	139, 140.....	tenant	1
	99	Billington, George.....	do	28.....	tenant	1
	56	Brown, John.....	do, 73...	J and W survey, 22.....	owner	1
J	200	Carruthers, Andrew....	e Frank.....	90, 91, S & K survey....	owner	1
	137	Cawthorp, Thomas.....	10.....	part 11.....	owner	1
	164	Crone, Wm.....	s Albert.....	34.....	owner	1
	136	Cutler, Jacob.....	Reid's survey...	6, S R R.....	owner	1
	152	Carson, J S.....	n Metcalfe	part of U.....	tenant	1
J	134	Campbell, James.....	S & K survey	36, 37.....	o, see d 2	1
	445	Currie, William.....	Reid survey...	S R R, part 8.....	owner	1
	161	Campbell, John.....	S R R.....	n half 8, Reid's survey...	owner	1
	165	Connts, Robert.....	s James.....	e half T.....	tenant	1
	347	Cawthorp, Thomas.....	n Metcalfe	1.....	owner	1
	135	Clark, W S.....	Reid survey...	S R R, part 7.....	owner	1
	156	Connechy, J.....	S & K survey...	120, 121.....	owner	1
	160	Campbell, Thomas.....	do	141.....	owner	1
	479	Cawthorp, Thomas.....	s Metcalfe...	5.....	owner	1
	205	Donnelly, Patrick.....	s McKellar....	96, 4 and 5.....	owner	1

Other description. P.O.
owner 1
tenant 1

owner 1
tenant 1
owner 1

owner 1
owner 1
tenant 1
owner 1
tenant 1
owner 1
tenant 1

POLLING SUB-DIVISION NO. 3.

Jurors	No. on Roll.	NAME.	Street or Concession.	Number of Lot or Part Lot.	Other description.	P.O.
J	206	Donnelly, James.....	e McKellar.....	96, 4 and 5	owner	1
	208	Dudley, George.....		part Reid survey, S R R.	owner	1
	321	Dickson, John.....	S & K survey...	144.....	owner	1
	864	Daniels, Win.....	s Albert.....	33, 39.....	owner	1
	210	Dubois, Joseph.....	s Metcalfe.....	part 3.....	tenant	1
POLLING SUB-DIVISION NO. 3						
	272	English, J H.....		292, granary, RR grounds	tenant	1
	260	English, John.....	S & K survey...	95.....	owner	1
J	255	Elliott, J B.....	do	65, 70.....	owner	1
	282	Foe, Amos	S & K survey...	39, 41	owner	1
J	293	Frank, Charles G.....	Beattie's s'y....	6 to 17, 22 and 35.....	owner	1
	283	Folks, Francis.....	Reid's survey...	S R R, part 5.....	owner	1
	285	Fry, George.....	J & W survey...	w half 5.....	owner	1
J	281	Ferris, W Y.....	McK & McR's'y	B 6, 7.....	owner	1
J	299	Fletcher, W D.....	Reid's'y, S R R	part 5.....	tenant	1
	696	Gaskill, John.....	S & K survey...	S and K survey.....	owner	1
J	323	Gordon, Thomas.....	S & K survey...	S and K survey.....	owner	1
	321	Gallaher, Owen.....	S & K survey...	144.....	tenant	1
	324	Gibbons, W H.....	J & W survey...	51 & 32.....	tenant	1
	332	Goodson, Charles.....	n James.....	part S and T.....	tenant	1
J	60	Harris, James.....	S & K survey...	123, 125	owner	1
	639	Harris, W.....	do	119, 111, 112.....	owner	1
	429	Hipkins, Edward.....	do	77.....	owner	1
	763	Henry, Richard.....	16	J and W survey.....	owner	1
J	165	Haldane, Robert.....	s James.....	T.....	owner	1
J	362	Hill, Thomas D.....	S & K survey...	142.....	owner	1
J	375	Hurd, Erlense.....	n Metcalfe.....	V and 294.....	tenant	1
	414	Harvey, J H.....	s Metcalfe.....	part 55.....	tenant	1
	361	Hulse, E.....	S & K survey...	e part 107.....	tenant	1
	363	Hardy, William.....	do	25.....	tenant	1
	364	Horning, Wu.....	Reid's survey...	S R R 4	tenant	1
	407	Hennessey, Arthur.....	do	part 10.....	tenant	1
	422	Irving, Samuel.....	Reid survey...	s half 13	tenant	1
	421	Irvine, Thomas.....	10.....	part 14. Reid survey.....	owner	1
J	421	Jeffery, David.....	S & K survey...	107, 108	tenant	1
	426	Johnston, H D.....		Ipsome.....	1	1
	687	Johnston, A.....	Reid survey...	S R R.....	1	1

POLLING SUB-DIVISION NO. 3.

Other description.	P.O.	Jurors	No. on Roll.	NAME.	Street or Con-cession.	Number of Lot or Part Lot.	Other description.	P.O.
owner	1		445	King, William	Reid's survey	s half 8	tenant	1
owner	1		908	Kittredge, A H	S and K survey	22, 23, 75, 123 and pt 88	tenant	1
owner	1	J	448	Kent, David	do	49	owner	1
owner	1		451	Knight, Benjamin	do	77	owner	1
tenant	1		487	Lowrie, Rev M	s Metcalfe	part 57	tenant	1
owner	1		470	Lighthouse, Lanson	s Metcalfe	3	tenant	1
owner	1	J	577	McBride, John	n Metcalfe	S	owner	1
owner	1		555	McBride, Samuel	do	U	tenant	1
owner	1	J	361	McNeice, Thomas jr	S and K survey	29 and 107	owner	1
owner	1	J	587	McNeice, Thomas	do	104, 105, 130, 143	owner	1
owner	1	J	512	McVicar, Daniel		102, 103, S and K survey	owner	1
owner	1	J	521	McBeth, George		61, 62, S and K survey	owner	1
owner	1	J	511	McNeice, James		65, 66, S and K survey	owner	1
tenant	1	J	517	McGowan, Robert	79	S and K survey	tenant	1
		J	532	McIntyre, John		3, Reid's survey, S R R	owner	1
		J	523	McIntyre, Peter H	10	pt 11, 5	owner	1
owner	1		275	Mihell, George	McK & McR s'y	B 6, 7	owner	1
owner	1	J	553	Mole, Charles	s Metcalfe	57	tenant	1
tenant	1	J	520	McPhail, Donald	S and K survey	74	owner	1
tenant	1		597	Morrison, Peter	do	153, 154	see div 2	
tenant	1		407	Morden, Rev J P	Reid's s'y, SRR	10	owner	1
			526	Miles, DW	do	7	owner	1
			513	Moore, Dugald	S and K survey	101	owner	1
			518	McEwen, Robert	do	78	tenant	1
			528	McLachlan, William	do	6 and 5	owner	1
owner	1		566	McIntosh, J H	s Centre	70	tenant	1
owner	1		587	McNeice, Thomas R	S and K survey	42	owner	1
owner	1		581	McPherson, Hugh	do	129	owner	1
owner	1		363	McKellar, Archy	do	25	owner	10
owner	1		615	Mann, G A	Reid survey	S R R 6	owner	1
owner	1		421	McMartin, W	McK & McR s'y	3, 4, 5,	owner	15
tenant	1		487	McTaggart, J M	s Metcalfe	part 5, 7,	owner	1
tenant	1	J	516	Moore, W H	S and K survey	33	tenant	1
tenant	1	J	522	McIntyre, Archibald	do	132	tenant	1
tenant	1		525	Matheson, Samuel	Reid survey	S R R 8	tenant	1
tenant	1		534	McKegan, J ha	s Metcalfe	3	tenant	1
			79	Nichols, Edward		pt 6, Reid's survey, S R R	owner	1
tenant	1	J	637	Nicholson, Robert	s Metcalfe	50, 51, 53, 54, 55, 56	owner	1
owner	1	J	633	Noble, John	S and K survey	110, 111, 112	tenant	1
			518	Napper, Charles	do	78	owner	1
tenant	1	J	752	O'Dwyer, Edward	o McKellar	1 and 2 C	owner	1
			16	Orr, A	S and K survey	w half 107	owner	1
		J	645	Orden, John	s Metcalfe	2	owner	1
			16	Orr, A	S and K survey	w half 107	owner	1

Other description. P.O.

owner 1
owner 1
owner 1
owner 1

owner 1
owner 1
o, (see 2) 1
owner 1
owner 1
owner 1
owner 1
owner 1
tenant 1
tenant 1
owner 1
tenant 1
owner 1

owner 1
owner 3
tenant 1
owner 1
tenant 1
owner 1
owner 1
tenant 1
owner 1
owner 1
tenant 1

tenant 1

owner 1

owner 1
tenant 1
owner 1
owner 1
owner 1
owner 1
owner 1
owner 1
tenant 1
tenant 1
owner 1

POLLING SUB-DIVISION NO. 4,

Comprising all that part of the said town lying East of Caradoc Street, and North of the Sarnia Branch of the Great Western Railway.

Jurors	No. on Roll.	NAME.	Street or Con- cession.	Number of Lot or Part Lot.	Other description.	P.O.
J	30	Ayre, Joshua.....	s Front.....	e half K.....	owner	1
J	3	Alexander, Joseph.....	s Front.....	part Q.....	tenant	1
	1	Allen, R G.....	s Front.....	w part N.....	tenant	1
	2	Allen, D S.....	s Front.....	w part N.....	tenant	1
	23	Allen, David S.....	A & K survey.	71.....	tenant	1
J	659	Bravner, Robert.....	9, 10, 14.....	Munn's survey.....	owner	1
J	63	Banghart, James.....	s Metcalfe.....	parts 38, 39, A and K s'y.	owner	1
J	85	Barnes, John.....	e Caradoc.....	part 2 and 6.....	owner	1
J	112	Bond, John.....	e Caradoc.....	parts 10, 11.....	owner	1
J	333	Brown, John.....	s Front.....	part 1.....	owner	1
J	1	Baskerville, James.....	s Front.....	part N.....	tenant	1
J	2	Baskerville, J W.....	s Front.....	part N.....	owner	1
	97	Bowlen, Isaac.....	e Colborne.....	2, Blackburn survey.....	owner	1
	86	Baker, J L.....	e Colborne.....	part lot.....	tenant	1
	41	Brown, Thomas.....	Blackburn s'y.....	s half 9, 10.....	tenant	1
	86	Barnes, John.....	e Caradoc.....	part 45.....	owner	1
	117	Bateman, T H.....	A & K survey.....	32.....	tenant	1
	712	Bravner, R.....	e Caradoc.....	10.....	owner	1
J	85	Barnes, John.....	s Metcalfe.....	2.....	owner	1
J	9	Banghart, John.....	s Front.....	part G.....	tenant	1
J	92	Banks, Thomas.....	s Front.....	part H.....	tenant	1
J	83	Brown, John.....	e Caradoc.....	1 and Reid's survey, S R K	owner	1
J	65	Best, Jacob.....	A & K survey.....	38, 39.....	tenant	1
J	82	Bishop, William.....	w Colborne.....	N half 3.....	tenant	1
J	84	Bennett, A M.....	e Caradoc.....	2.....	tenant	1
	39	Beattie, John.....		24, Blackburn survey.....	tenant	1
	40	Barron, Isaac.....	Blackburn s'y.....	15.....	owner	1
J	44	Baillie, Hugh.....	A & K survey.....	68.....	owner	1
	91	Baker, Charles.....	s Front.....	part J.....	tenant	1
J	94	Baskerville, James.....	A & K survey.....	62.....	owner	1
	96	Burkholder, Henry.....	n Front.....	part G.....	tenant	1
J	103	Bixel, Cyrus.....	n Front.....	part S.....	tenant	1
	112	Bond, John.....	n Front.....	part S.....	tenant	1
J	116	Black, A N C.....	con 4.....	part 22, 23.....	owner	1

POLLING SUB-DIVISION NO. 4.

Jurors	No. on Roll.	NAME.	Street or Con- cession.	Number of Lot or Part Lot.	Other descrip- tion.	P.O.
J	4	Cameron, Allan	A & K survey..	71	tenant	1
	147	Clark, Samuel	do	52, 63	tenant	1
J	126	Carr, Duncan A.	Blackburn s'y.	31 and 32	tenant	1
	149	Carr, Isaac	w Blackburn's'y	part Block	owner	1
J	173	Cox, James	s Metcalfe.	4, 8	tenant	1
J	160	Craig, F J.	w Head.	1 and 2 part 5.	owner	1
	583	Cummer, A E.	e Head.	1 and part 2.	owner	1
	177	Carson, Samuel	n Front.	part K.	owner	1
	167	Coy, Richard	e Caradoc.	9	owner	1
	195	Clark, W G	s Front.	part R.	tenant	1
	189	Callaghan, John	s Front.	part R.	owner	8
	150	Climinegg, A.	n Canaan.	16 to 18	owner	1
	146	Collins, Thomas	A & K survey.	50	tenant	1
	148	Collins, Edward	w Arthur.	4, 8	tenant	1
J	867	Cawrae, Charles	s Concord.	13.	owner	1
	148	Corkindale, Laughlin	pt lot W Blackburn survey		tenant	1
J	175	Campbell, Finlay F.	s Front.	M	owner	1
J	125	Cockburn, A.	Blackburn s'y.	27	tenant	4
J	179	Craig, W E.	w Head.	4	owner	1
J	180	Craig, J C.	w Head.	4	owner	1
	149	Calcut, Thomas	A & K survey.	52	tenant	1
J	188	Craig, Alexander	n Front.	w half Q.	tenant	1
J	148	Collins, Edward	w Arthur.	3, 4, 5	tenant	1
	41	Castle, Joseph	Blackburn s'y.	9, 10	owner	1
	156	Climinegg, John	n Canaan.	16, 17, 13.	owner	1
	171	Cutler, Joseph	s Front.	part K.	tenant	1
J	187	Chapman, Harry	s Front.	part R.	tenant	1
	195	Clark, W G.	Blackburn s'y.	1	owner	1
J	786	Dewar, William	n Front.	D E F	tenant	1
J	290	Davidson, Roderick	A & K survey.	33, 34	owner	1
J	181	Daniels, William	e Head.	6	owner	1
	240	Dunbrill, Richard	e Head.	8, 9, 10	owner	1
J	238	Diprose, Robert	s Metcalfe.	1	tenant	1
J	86	Dell, Solomon	e Colborne.	n school	owner	1
J	235	Dumas, Nicholas	A & K survey.	69	owner	1
J	831	Dempster, James	4	part 22	owner	2
J	223	Davis, John	e Caradoc.	part 1	tenant	1
	212	Dale, James	s Concord.	10	tenant	1
	223	Davis, John	e Caradoc.	part 1	tenant	1
	233	Dumas, N &	s Front.	part R.	tenant	1
	234	Baskerville, James	s Front.	part R.	tenant	1
J	258	Emmons, Robert	A and K s'y.	35, 36	owner	1
J	264	Evely, Wm	n Front.	part K.	owner	1
	176	Ellwood, Charles	s Front	w half K.	tenant	1
	248	Elwick, George	Munn's survey	15	tenant	1
	248	Elwick, Thomas	Munn's survey	15	owner	1
	259	Evans, John H.	s Concord.	12	owner	1
	289	Fitzpatrick, James	w Arthur	n half 3.	tenant	1

Jurors	No. on Roll.	
J	296	
J	300	
J	290	
J	305	
	809	
	298	
J	295	
	306	
J	315	
	331	
	336	
J	90	
J	716	
	327	
	329	
J	335	
J	333	
	335	
	334	
	368	
J	396	
	374	
J	395	
J	392	
	148	
J	358	
	393	
J	409	
	397	
J	399	
J	398	
	502	
J	373	
	408	
	668	
J	432	
J	434	
J	429	
	908	
J	440	

POLLING DISTRICT NO. 1.

Other description.	P.O.	Jurat.	No. on Roll.	NAME.	Street or Con- cession.	Number of Lot or Part Lot.	Other description.	P.O.
tenant	1	J	296	Fitzpatrick, Peter.	w Colborne.	6	owner	1
tenant	1	J	300	Frank, Francis W.	e Caradoc.	parts 8 and 9.	owner	1
tenant	1	J	290	Fraser, William.	Blackburn s'y.	6	owner	1
owner	1	J	305	Fawcett, William.	s Canaan.	19 to 22 inclusive.	owner	1
tenant	1	J	309	Frank, John.	4	part 13.	owner	1
owner	1	J	298	Finlay, James.	n Front.	part P.	tenant	1
owner	1	J	295	Fitzpatrick, Thomas.	n Front.	e part R.	tenant	1
owner	1	J	306	Fawcett, Charles.	s Canaan.	26.	tenant	1
tenant	1							
owner	8							
owner	1	J	315	Gibson, John W.		36, 37, 38, Blackburn s'y.	owner	1
tenant	1	J	331	Groves, James.		29, 30, 41, Blackburn s'y.	tenant	20
tenant	1	J	336	Geary, William.	u Front.	part M.	owner	1
owner	1	J	90	Gallivan, T.	10.	part 13.	owner	1
tenant	1	J	716	Gowrie, John.	Blackburn s'y.	34, 35	owner	4
owner	1	J	327	Galloway, James.	4	part 22.	owner	1
tenant	4	J	329	Gooderham, Henry.		part 11.	tenant	1
owner	1	J	335	Grant, W H.	e Caradoc.	3	owner	1
owner	1	J	333	Gordon, George.	e Caradoc.	part 1.	tenant	1
tenant	1	J	335	Gant, William.	s Front.	part L.	tenant	1
tenant	1							
tenant	1							
owner	1							
owner	1							
tenant	1	J	394	Hoare, W W.	e Caradoc.	6 and 7.	tenant	1
tenant	1	J	368	Hull, William.		4 part 23.	owner	1
tenant	1	J	396	Hull, W W.		4 part 22.	owner	1
owner	1	J	374	Hunter, George.	n Canaan.	13, 14.	tenant	1
owner	1	J	395	Hill, Robert S.	w Colborne.	s half 3.	tenant	1
tenant	1	J	392	Heard, John.	e Caradoc.	part 7.	owner	1
owner	1	J	148	Humphries, Samuel.	w Arthur.	3, 4, 5.	owner	1
owner	1	J	358	Hamilton, John.	Blackburn s'y.	39, 40.	owner	1
owner	1	J	393	Heard & Co.	e Canaan.	5	owner	1
owner	1	J	409	Hurd, C N.	u Front.	e half S.	tenant	1
tenant	1	J	397	Hill, Rev A C.	w Head.	church lot	tenant	1
owner	1	J	399	Hodgkinson, William.	e Caradoc.	part R.	tenant	1
owner	1	J	398	Hagarty, Edward.	e Head.	2, 3.	tenant	1
owner	1	J	502	Hughes, James.	Blackburn s'y.	16	owner	1
owner	2	J	373	Hanna, John.	Blackburn s'y.	5	owner	1
tenant	1	J	408	Hutchinson, Ed.	s Front.	part P.	tenant	1
tenant	1	J	668	Haight, Samuel.	A & K survey.	63.	owner	1
tenant	1	J	432	Irvin, Thomas.	u Front.	part S.	owner	1
owner	1	J	434	Johnson, Alexander.	w Colborne.	3	owner	1
tenant	1	J	429	Johnson, William J.	u Canaan.	14, 15.	owner	1
tenant	1	J	429	Johnson, P H.	w Colborne.	2	tenant	1
owner	1	J	908	Kittredge, A H.		10 part 14.	owner	1
tenant	1	J	440	Kion, John.	Blackburn s'y.	9 and 10.	tenant	1

POLLING SUB-DIVISION NO. 4.

Jurors	No. on Roll.	NAME.	Street or Concession.	Number of Lot or Part Lot.	Other description.	P.O.
	508	Keefer, F H.....	w Colborne.....	9, 10.....	owner	1
	398	Lindsay, James.....	e Head.....	parts 2, 3.....	owner	16
J	485	Large, William.....	e Head.....	parts 3, 4.....	owner	1
	125	Leys, F B.....	Blackburn s'y.	27.....	owner	4
	344	Lamou, George.....	Blackburn s'y.	13, 14.....	owner	1
	477	Lynn, A.....	4.....	part 22.....	owner	1
J	478	Lafamme, James.....	s Metcalfe.....	part lot.....	tenant	1
	484	Lawson, Fred.....	4.....	part 22.....	owner	1
	497	Moore, James.....		7, Munn's survey.....	owner	1
	92	Merrils, Thomas.....	s Front.....	H.....	owner	1
	626	Martyn, Joseph T.....	4.....	part 23.....	owner	1
J	591	Malon, William.....	s Front.....	part J.....	owner	1
J	576	Milner, William.....	n Metcalfe.....	11.....	owner	1
	594	McMillan, Josiah.....	s Front.....	part O.....	owner	1
	610	McCull, Hugh.....	s Front.....	part P.....	tenant	1
J	593	McGarvey, John.....	n Front.....	N O and part P.....	tenant	1
	126	Moore, W C.....	Blackburn s'y.	31, 32.....	owner	1
J	617	Moore, Wm C.....		3, 4, Blackburn survey.....	owner	1
	394	Mahon, J T.....	e Caradoc.....	6 and 7.....	owner	4
J	578	Mann, Shadrack.....	e Colborne.....	n half 5.....	owner	1
J	604	Maitland, Edward.....	e Colborne.....		tenant	1
	588	McNeil, John.....	n Front.....	L.....	owner	1
	592	Molphy, Rev J P.....	s Front.....	D E F.....	tenant	1
	544	McKellar, John.....	A & K survey.	44.....	tenant	1
	502	Morrow, William.....	Blackburn s'y.	16.....	tenant	1
J	609	McCormack, John.....	A & K survey.	72.....	tenant	1
J	575	McCabe, James.....	e Caradoc.....	4.....	tenant	1
J	550	Milner, Ed.....	n Concord.....	n half 5.....	owner	1
J	608	Merrils, Thos.....	A & K survey.	44.....	tenant	1
	546	Mallon, Thomas.....	n Metcalfe.....	9.....	tenant	1
	583	Mitchell, Alex.....	e Head.....	1 and 2.....	tenant	1
	552	Manstfield, George.....	s Metcalfe.....	3.....	owner	1
	542	McKenzie, Andrew.....	4.....	part 22.....	tenant	1
	581	McFarlane, Joseph.....	e Caradoc.....	n half 8.....	tenant	1
	617	Moore, W C.....	10.....	w half 15.....	owner	1
J	238	Nicholson, Henry.....	s Metcalfe.....	1.....	owner	1
	84	O'Keefe, Patrick.....	e Caradoc.....	2.....	owner	1
J	647	O'Neil, J H.....	4.....	parts 22, 23.....	tenant	1
	657	Plank, Levi.....	10.....	part 13.....	o, (see 2)	1
J	655	Plank, Francis.....		10 part 12.....	owner	1
J	659	Plank, Samuel.....		10 part 12.....	tenant	1

Jurors	No. on Roll.
	542
	740
J	671
J	680
	650
	687
J	684
J	668
	39
	679
J	699
	691
J	718
J	716
	721
	714
J	730
	717
	727
J	712
J	719
	726
	716
	740
J	3
J	789
J	733
	736
J	737
J	741
	646
	768
J	769
	787
	788
J	804
	609
J	838
	813
J	829
J	831
	839
	719

POLLING SUB-DIVISION NO. 4.

23

Other description.	P.O.	Jurors	No. on Roll.	NAME.	Street or Con-cession.	Number of Lot or Part Lot.	Other descrip-tion.	P.O.
owner	1		542	Pannell, William	4	part 22	owner	1
		J	740	Phillips, J C		45, Blackburn survey	owner	1
		J	671	Poole, Irvine	e Colborne	2, 3	owner	1
owner	16		680	Pike, Charles	n Front	part P Q	owner	1
owner	1		656	Plank, Sylvester	concession 10	part 13	owner	1
owner	4	J	687	Pincombe, Richard	4	part 23, 24	owner	1
owner	1	J	684	Price, John	s Concord	11	owner	1
owner	1	J	668	Pike, J H	A & K survey	63	tenant	1
owner	1		39	Pike, Charles	Blackburn s'y	24	owner	1
tenant	1		679	Pike, William	n Front	part L	tenant	1
owner	1	J	699	Richardson, Robert		10 part 12	owner	1
owner	1	J	691	Robinson, Frank		43, 44, Blackburn survey	owner	1
owner	1	J	718	Richardson, William	s Front	parts A and B	owner	1
owner	1	J	716	Richardson, L R	4	23	owner	1
owner	1		721	Reid, John	e Colborne	part 5, & 6	owner	1
owner	1	J	714	Rundle, William	e Colborne	parts 6 and 7	owner	1
owner	1	J	730	Robertson, Donald	n Concord	part 5	tenant	1
tenant	1		717	Rowles, William	n Front	e half L	owner	1
tenant	1		727	Roe, Robert	10	part 15	tenant	1
owner	1	J	712	Remily, Jacob	e Caradoc	10	tenant	1
owner	1	J	719	Rothwell, Charles	s Front	part P	tenant	1
owner	4		726	Rutherford, James	e Caradoc	R and S	tenant	1
owner	1		716	Richardson, H L	4	part 23	owner	1
tenant	1							
tenant	1							
tenant	1							
tenant	1							
tenant	1	J	740	Snider, Andrew	Blackburn s'y	Blackburn survey	tenant	1
tenant	1	J	3	Seaton, John	s Front	part Q	owner	1
tenant	1	J	789	Saul, John S	s Front	part Q	tenant	1
tenant	1	J	733	Scott, Benjamin		19, 20, 27, Munn's survey	owner	1
owner	1		736	Shepherd, G H		4 part 24	owner	1
tenant	1	J	737	Steadman, William		parts 1 & 3, Gregory s'y	owner	1
tenant	1	J	741	Stonehouse, R		33, Blackburn survey	owner	1
owner	1		646	Saxton, J	A and K s'y	50	owner	1
owner	1		768	Siekles, John		47, 48, 49, A and K s'y	owner	1
tenant	1	J	769	Siekles, George	w Arthur	5, 6	tenant	1
tenant	1		787	Statham, Enoch	s Front	part P	tenant	1
owner	1	J	788	Statham, Silas	s Front	part P	tenant	1
		J	804	Simpson, William	e Colborne	part 1	tenant	1
				Stokoe, Bartholomew	n Metcalfe	U	owner	1
owner	1		609	Siekles, John	A & K survey	72	owner	1
		J	838	Thompson, William	n Me'calfe	10 and 11	owner	1
owner	1	J	813	Talbot, Benjamin	Munn's survey	11	owner	1
tenant	1	J	829	Thompson, Andrew	4	part 23	owner	1
		J	831	Thompson, John	4	part 22	tenant	1
			839	Taylor, Hugh	n Front	S	tenant	1
o, (see 2)	1							
owner	1							
tenant	1		719	Urquhart, H	s Front	part P	tenant	1

POLLING SUB-DIVISION NO. 4

Jurors	No. on Roll.	NAME.	Street or Con-cession.	Number of Lot or part Lot.	Other descrip-tion.	P.O.
J	890	Upton, Francis.....		part 13.....	tenant	1
J	894	Vrooiman, David.....	w Colborne.....	7.....	owner	1
	897	Vokes, J T.....	s Front.....	part R.....	tenant	1
J	840	Wilkinson, Reuben.....	Munn's survey	1, 2, 3.....	owner	1
J	876	Woodward, Frank.....		12, 16, Munn's survey....	owner	1
J	857	Wilkinson, Isaac.....	w Arthur.....	7 and 8.....	owner	1
	855	Winlow, J B.....	w Colborne.....	4.....	owner	1
J	860	Welch, William.....	e Concord.....		owner	1
	434	Wright & Durand.....	w Colborne.....	parts N and O.....	owner	4
J	855	Walton, George.....	n Metcalfe.....	part 10.....	tenant	1
J	478	Woods, Charles.....	s Metcalfe.....	plot.....	owner	1
	874	Wray, William.....	w Head.....	4.....	tenant	1
	786	Watson, James.....	n Front.....	D E F.....	owner	15
	880	Wright, James.....	n Front.....	G H J.....	owner	1
	881	Wright, Charles.....	n Front.....	G H J.....	owner	1
	884	Woodbury, Edwin.....	10.....	part 13.....	tenant	1
	844	Wright, Edward.....	Blackburn s'y.	13, 14.....	tenant	1
	867	Wilton, John.....	s Concord.....	13.....	tenant	1
	882	Williams, Roger.....	A & K survey..	64 to 67.....	owner	1
J	905	Zavitz, David.....	e Head.....	part 6.....	tenant	1
J	906	Zavitz, Edward.....		pts 21 and 22, A & K s'y.	owner	1
J	907	Zavitz, Thomas.....	concession 4...	part of 22.....	owner	1
	727	Zavitz, Edward.....	10.....	part 14.....	owner	1

Jurors	No. on Roll.
J	2
	15
	43
	11
	14
	15
J	7
J	37
J	38
J	35
	355
	418
J	823
	120
	121
	124
	355
	15
	237
J	222
	631
	416
	269
	275
J	274
	276
	848
J	310
J	314
	313
	531
	337

POLLING SUB-DIVISION NO. 5.

Jurors	No. on Roll.	NAME.	Street or Concession.	Number of Lot or Part Lot.	Other descrip. tion.	P.C.
J	404	Haldane, Robert.....		10, part 13.....	owner	1
	337	Harris, Adam.....	s English.....	5	owner	1
J	356	Hart, John		11.....	tenant	1
	355	Harwood, Abm.....	n English.....	6, 7.....	tenant	1
	353	Harris, Adam.....	w Ellor.....	part 19.....	owner	1
	416	Hodgkinson, William...	10	part 13.....	tenant	1
	419	James, Joseph.....		10, part 13.....	owner	1
	423	James, Philip.....	s English.....	1	tenant	1
	418	Jones, Daniel	10	part 13.....	tenant	1
	439	Kion, William.....	n English.....	13.....	tenant	1
J	456	Lynham, John.....	e Ellor.....	part 10	owner	1
	457	Lapage	e Ellor.....	9	tenant	1
J	462	Loynes, Samuel	n English.....	1	owner	1
J	460	Loynes, Jchn.....	s English.....	2, 3.....	owner	1
	819	Laird, W P.....		10, part 12.....	owner	1
	463	Leitch, D L	n English.....	10	tenant	1
	468	Lamont, Norman.....	e Ellor.....	10.....	owner	1
J	461	Loynes, James	n English.....	3	owner	1
	459	Loynes & McLellan.....	n English.....	2, 3.....	tenant	1
	531	McEllan, Archibald...	e Caradoc.....	2.....	tenant	1
J	463	Mann, John.....	n English.....	10.....	owner	1
	459	Mann, George.....	n English.....	2, 3.....	owner	1
J	843	McCrimmon, John.....	s English.....	7	owner	1
	13	Morrow, James.....	n English.....	11, 12.....	owner	1
J	524	Mihill, James	10.....	part 12, 39, Kittredge's s'y	owner	1
	500	Mawhinney, James.....	n Henry.....	12, 13	owner	1
	14	Morrow, James.....	n English.....	e half 8.....	owner	1
	617	Moore, W C.....	10.....	w half 15.....	owner	1
	35	Moore, Archibald.....	10	w half 13.....	owner	1
	887	Mothersill, Dr.....	w Ellor.....	w half 20.....	owner	4
J	459	McLellan, James.....	10.....	w half 15.....	tenant	1
	498	McKellar, Alexander...	con. 10.....	part 12.....	tenant	1
	499	McKellar, Donald.....	con. 10.....	part 12.....	tenant	1
	121	Nell, Thomas.....	w Ellor.....	18	owner	1
J	628	Newton, John.....	e Ellor.....	14.....	owner	1
	631	Norman, Thomas	n English.....	6	tenant	1
J	629	Norris, George.....	n Henry.....	1, 2	owner	1
	755	Norman, Charles.....	10	part 13.....	owner	1
J	667	Patterson, William.....		10, part 14.....	owner	1

Jurors	No. on Roll.
J	6
J	69
J	83
J	80
J	75
J	80
J	81
J	81
J	83
J	83
J	886
J	887
J	499
J	842
J	841
J	848
J	843

POLLING SUB-DIVISION NO. 5.

Jurors	No. on Roll.	NAME.	Street or Con- cession.	Number of Lot or Part Lot.	Other descrip- tion.	P.O.
J	658	Peters, Calvin.....	w Ellor.....	14.....	tenant	1
J	690	Reid, Alexander.	s Henry.....	5 and 6.....	owner	1
J	835	Robertson, Peter.....	10, part 14.....	owner	1
J	802	Sinclair, D B.....	10.....	part 13.....	owner	1
J	755	Schram, Levi.....	10.....	part 13.....	tenant	1
J	802	Sinclair, D B.....	10.....	part 13.....	owner	1
J	819	Thody, Elijah.....	Laird's survey.	A B.....	tenant	1
J	816	Thompson, Archibald..	w Ellor.....	16, 17.....	owner	1
J	834	Thompson, George.....	10.....	part 14.....	tenant	1
J	835	Thompson, Thomas.....	10.....	part 14.....	tenant	1
	886	Urquhart, George.....	w Ellor.....	5.....	owner	1
	887	Urquhart, William.....	w Ellor.....	n half 20.....	tenant	1
	499	Vail, G W.....	con 10.....	part 12.....	owner	1
J	842	Watson, W C.....	e Ellor.....	5.....	owner	1
J	841	Wendle, James.....	10.....	part 13.....	owner	1
J	848	Watson, J B.....	e Caradoc.....	4.....	tenant	1
J	843	Wilson, George.....	s English.....	7.....	tenant	1

CLERK'S CERTIFICATE

I, JACOB B. WINLOW, Clerk of the Municipality of the Town of Strathroy, in the County of Middlesex, do hereby certify that the within constitutes a correct list for the year 1881, of all persons appearing by the last revised Assessment Roll of the said Municipality, to be entitled to vote at Elections for Members of the Legislative Assembly, and at Municipal Elections in said Municipality; and I hereby call upon all electors to examine the said list, and if any omissions or other errors are perceived therein, to take immediate proceedings to have the said errors corrected according to law.

Dated this Twenty-second Day of August, 1881.

JACOB B. WINLOW,

Clerk of the Town of Strathroy,
STRATHROY P. C.

