CIHM Microfiche Series (Monographs) ICMH
Collection de
microfiches
(monographies)



Canaulan Institute for Historical Microreproductions / Institut canadien de microreproductions historiques



## Technical and Bibliographic Notes / Notes techniques et bibliographiques

The Institute has attempted to obtain the best original copy available for filming. Features of this copy which may be bibliographically unique, which may alter any of the Images In the reproduction, or which may significantly change the usual method of filming are checked below.	L'Institut a microfilmé le meilleur exemplaire qu'il lui a été possible de se procurer. Les détails de cet exemplaire qui sont peut-être uniques du point de vue bibliographique, qui peuvent modifier une image reproduite, ou qui peuvent exiger une modification dans la méthode normale de filmage sont indiqués ci-dessous.
Coloured covers / Couverture de couleur  Covers damaged /	Coloured pages / Pages de couleur  Pages damaged / Pages endommagées
Couverture endommagée	Pages restored and/or laminated / Pages restaurées et/ou pelliculées
Covers restored and/or laminated / Couverture restaurée et/ou pelliculée	Pages discoloured, stalned or foxed / Pages décolorées, tachetées ou piquées
Cover title missing / Le titre de couverture manque  Coloured maps / Cartes géographiques en couleur	Pages detached / Pages détachées
Coloured ink (i.e. other than blue or black) /	Showthrough / Transparence
Encre de couleur (l.e. autre que bleue ou noire)  Coloured plates and/or illustrations /	Quality of print varies / Qualité Inégale de l'impression
Planches et/ou illustrations en couleur  Bound with other material /	Includes supplementary material / Comprend du matériel supplémentaire
Relié avec d'autres documents	Pages wholly or partially obscured by errata slips, tissues, etc., have been refilmed to ensure the best
Only edition available / Seule édition disponible  Tight binding may cause shadows or distortion along interior margin / La reliure serrée peut causer de	possible image / Les pages totalement ou partiellement obscurcies par un feuillet d'errata, une pelure, etc., ont été filmées à nouveau de façon à obtenir la mellleure image possible.
l'ombre ou de la distorsion le long de la marge intérieure.	Opposing pages with varying colouration or discolourations are filmed twice to ensure the best possible image / Les pages s'opposant ayant des
Blank leaves added during restorations may appear within the text. Whenever possible, these have been omitted from filming / Il se peut que certaines pages blanches ajoutées lors d'une restauration apparaissent dans le texte, mais, lorsque cela était possible, ces pages n'ont pas été filmées.	colorations variables ou des décolorations sont filmées deux fols afin d'obtenir la meilleure image possible.
Additional comments / Commentaires supplémentaires:	
This Item is filmed at the reduction ratio checked below / Ce document est filmé au taux de réduction indiqué ci-dessous.	
10x 14x 18x	22x 26x 30x

The copy filmed here has been reproduced thanks to the generosity of:

National Library of Canada

The images appearing here are the best quality possible considering the condition and legibility of the original copy and in keeping with the filming contract specifications.

Original copies in printed paper covers are filmed beginning with the front cover and ending on the last page with a printed or illustrated impression, or the back cover when appropriete. All other original copies are filmed beginning on the first page with a printed or illustrated impression, and ending on the last page with a printed or illustrated impression.

The lest recorded frame on each microfiche shall contain the symbol — (maening "CONTINUED"), or the symbol V (meening "END"), whichever epplies.

Meps, plates, cherts, etc., may be filmed et different reduction ratios. Those too lerge to be entirely included in one exposure ere filmed beginning in the upper left hand corner, left to right end top to bottom, as many frames as required. The following diagrems illustrate the mathod:

L'examplaire filmé fut raproduit grâce à la générosité de:

Bibliothèque nationale du Canada

Les images suivantes ont été reproduites avec le plus grand soin, compte tenu de le condition et de le netteté da l'exemplaire filmé, at an conformité evec les conditions du Contret de filmega.

Les examplaires originaux dont le couverture en papier est imprimée sont filmés en commançant par le premier plet et en terminant soit par la dernière page qui comporte une empreinte d'impression ou d'illustretion, soit per le second plet, selon le ces. Tous les eutres examplaires originaux sont filmés en commençant par la première page qui comporte une empreinte d'impression ou d'illustration et en terminent par le dernière page qui comporte une telle empreinte.

Un des symboles suivants apparaîtra sur la dernière imega de chaque microfiche, salon le ces: le symbole → signifia "A SUIVRE", le symbola ▼ signifie "FIN".

Les certes, plenches, tableaux, etc., peuvent être filmés à des taux de réduction différents.
Lorsque le document est trop grand pour êtra reproduit en un seul cliché, il est filmé à pertir de l'angle supérieur gauche, de geuche à droite, et de heut en bes, en prensnt le nombre d'images nécessaire. Les diagrammes suivants illustrant le méthode.


1 2 3	
-------	--

1	
2	
3	

1	2	3
4	5	6

#### MICROCOPY RESOLUTION TEST CHART

(ANSI and ISO TEST CHART No. 2)





#### APPLIED IMAGE Inc

1653 East Main Street Rochester, New York 14609 USA (716) 482 - 0300 - Phone

(716) 288 - 5989 - Fax

## Canada Department of Mines

Hon. LOUIS CODE,2 & E., Minister, R. W. BROCK, Deputy Minister

Geological Survey

## Museum Bulletin No. 4

GEOLOGICAL SERIES, No. 20

**NOVEMBER 19, 1914** 

THE CROWSNEST VOLCANICS

by

J. D. MacKenzie

ACAMAD Y PRI JAMOITAM BJAMOITAM BLOSHIO JELB

OVERNMENT PUBLICATIONS

COLLECTION

DES

PUBL. ATT NS DU GOUVENNEMENT

OFTAWA GOVERNMENT PRINTING BUREAU 1914

No. 1459

#### CONTENTS

	PAGE
INTRODUCTION	1
GENERAL GEOLOGY	4
Stratigraphy of the Crowsnest volcanics	4
Conditions of deposition	10
Petrography	14
Petrography	1.4
Preliminary statement	
Summary of Knight's results	. 14
Primary rock types	
Secondary rock types	. 28
DISCUSSION	. 31
SUMMARY AND CONCLUSIONS	. 33

# Canada Geological Survey Museum Bulletin No. 4 GEOLOGICAL SERIES, No. 20.

The Crowsnest Volcanics.

By J. D. MACKENZIE.

#### INTRODUCTION.

#### GENERAL STATEMENT.

The Crowsnest volcanics are a series of tuffs and agglomerates, with a ceptionally occurring flow rocks, that are found in the ear. Rocky mountains of Alberta, in the general vicinity the Crowsnest pass.

l ing the summer of 1912, the writer was engaged in the geologic mapping of the southern extension of the Frank-Blairmore-Coleman coal fields, in southwest Alberta, and had frequent opportunities to study the field relations of these volcanics. Specimens of the more typical varieties of the rocks were collected, and have since been studied petrographically, the results forming a part of this paper.

Person. Observation has been confined to the valley of the Southfork river and adjacent exposures, and visits to some outcrops on York creek, near Blairmore. The following observations and remarks thus apply more pare larly to the southern exposures of the formation; but deseptions of the more northern occurrences by Leach and Dawson show that the characteristics of the volcanics are essentially as described below. Owing to the press of other matters in the field not as much time could be devoted to the study of these pyroclastic rocks as is desirable, but the facts that have been gained are

perhaps deserving of record at this time, though the formation would repay a more detailed and careful study.

In the preparation of this paper the writer was helped by advice and criticism from the late W. W. Leach, and from Dr. C. H. Warren and Dr. H. W. Shimer. The work in connexion with this paper was prepared in the geological laboratories of the Massachusetts Institute of Technology.

#### HISTORICAL.

In 1886 G. M. Dawson published some brief descriptions of these volcanics, and listed some localities where he had observed them.1 He states (p. 69 B) that they were first observed in 1881 (by himself?) in the Crowsnest pass. In 1902 W. W. Leach of the Geological Survey of Canada mapped and made a report on the Blairmore-Frank coal fields.2 He makes note of the usefulness of the volcanics as a horizon marker. Specimens of the tuffs and agglomerates collected by Mr. Leach have been examined petrographically by C. W. Knight<sup>3</sup> and further reference will be made to his work. Leach, in his detailed examination, in 1912, of the Blairmore map-area, gives measurements of the volcanics.4

So far as is known to the present writer, the references noted above form the only literature in regard to these rocks published to date.

#### LOCATION.

The district underlain by the Crowsnest volcanics comprises a portion of the eastern Rocky mountains and their foothills, in couthwest Alberta. The southernmost outcrops are in about latitude 49°25' north, and they extend nearly due north some forty-eight miles to about latitude 50°05' north. The southern boundary of the formation is not far south of the South Branch

Dawson, G. M., Geol. and Nat. Hist. Survey of Canad. Part B, Ann. Rept.,

<sup>1885,</sup> pp. 57B, 69B, 88B.

Leach, W. W., Ann. Rept., Geol. Survey, Canada, vol. XV, p. 171 A.

Knight, C. W., Canadian Record of Science, Montreal, vol. 5, 1905 pp. 265-278. Leach, W. W., Summary Rept. Geol. Survey, Canada, 1911, p. 197.

rmation

lped by rom Dr. nnexion ories of

riptions had obbserved W. W. d made tes note ecimens th have further detailed neasure-

ferences se rocks

mprises pothills, n about h some puthern Branch

n. Kept.,

5, 171 A. 5, 1905

197.

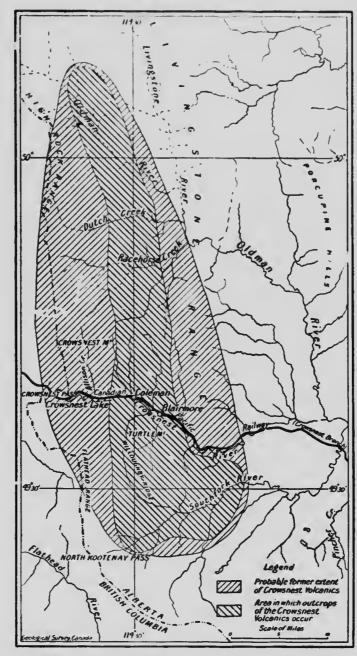


Figure 1. Diagram showing location of the Crowsnest volcanics.

South Fork Oldman river (commonly called the Southfork river), and the most northern outcrops noted by Dawson are on the Northwest Branch North Fork Oldman river. On the Southfork river, the width of the area underlain by these rocks is some fourteen miles; this width narrowing somewhat to the north, where the volcanic area lies wholly between the Livingstone range on the east, and the main range of the Rockies on the west. The area in which outcrops occur at the present time is about 500 square miles, and from considerations to be mentioned later (see p. 10) it is thought that a somewhat larger area was originally subjected to the deposition of the volcanic material.

The most accessible outcrops of these tuffs at the present time are on York creek, about two miles west of Blairmore, Alberta, where several varieties may be seen; and about a mile west of Coleman, Alberta, where other very massive types are well exposed on the main highway through the pass.

#### GENERAL GEOLOGY.

#### STRATIGRAPHY OF THE CROWSNEST VOLCANICS.

#### Stratigraphic Position.

The stratigraphic position of the volcanics is shown in the following section of the measures in the eastern foothills where the volcanics are found.

#### Superficial Deposits.

#### Pleistocene and Recent.

#### (Unconformity)

Allison formation (Belly River)+ Benton formation  CROWSNEST VOLCANICS	2700 " -1150 " 2500 "	Upper Cretaceous
Kootenay formation		ceous.
Fernie formation	600 "	Jurassic

<sup>&</sup>lt;sup>1</sup>Thicknesses approximate.

#### (Disconformity?)

Devonian and Car-Turtle Mountain Group..... boniferous

This section is conformable throughout, with perhaps a slight disconformity at the base of the Dakota, indicated by a very persistent twenty-five foot bed of cherty conglomerate.

The beds of the Turtle Mountain group are light to dark grey, massive cherty limestones; the Fernie and the lower Kootenay are dark grey to black carbonaceous shales, and the upper Kootenay is composed of more arenaceous beds with several coal seams, which are extensively mined in the Crowsnest pass. The Dakota beds are mostly fine to medium quartzose sandstones of a striking green colour, alternating with more shaly beds. Near the top are several bands of soft, bright red ferruginous clay shales. The Benton measures are almost wholly fine-grained, dark grey fissile clay shales, and the Allison beds are typically soft, light grey, cross-bedded sandstones.

For further information in regard to the stratigraphy and structure of this region see the reports already referred to and also the Summary Report of the Geological Survey of Canada for 1912.1

#### Relations to the Underlying Dakota.

The contact between the upper Dakota measures and the volcanic rocks is a gradational one. On approaching the horizon of the volcanics the Dakota beds as a rule become coarser, and distinctly tufaceous material becomes noticeable. beds often pass gradually from greenish sandstones and shales into well stratified tufaceous rocks, and the exact contact can often not be placed at any given horizon.

The character of the sediments at the top of the Dakota indicates shallow fresh-water or terrestrial conditions. Layers of bright claret coloured ferruginous shales are common, and mudcracks and rather indistinct ripple-marks have been observed.

rmore, a mile pes are

thfork on are

r. On

these

iewhat

en the

lockies

resent

to be

iewhat

he vol-

oresent

in the icre the

ceous reta-

ıssic

<sup>&</sup>lt;sup>1</sup>MacKenzie, J. D., Summary Rept. Geol. Survey, Canada, 1912, pp. 235-246.

It is worthy of note that a thin bed of tuff occurs interstratified in the Dakota, near the middle of the formation on Ma butte, northeast of Crowsnest mountain.<sup>1</sup> The following section across the lower beds of the volcanics was observed on Jackson creek, in the Southfork valley.

Measures	Thickness
Massive beds of coarsely fragmental agglomerate.	
Coarsely fragmental orthoclase agglomerate.	10 ft.
Black carbonaceous seam, full of rounded sand	
grains but clearly of a coaly nature.2	4 in. to 8 in.
Hard, light purplish tuff.	0 ft. 8 in.
Soft green, fine-grained tuff.	2 ft. 0 in.
Hard, coarse to medium, dark green tuff, frag-	
mental orthoclase up to ½ inch.	8 ft. 0 in.
Conformable on fine, dark green (tufaceous) s	sandstones of
he upper Dakota.	

#### Relations of the Volcanics to the overlying Benton.

Here again is a gradational relationship. Owing to the soft character of the Benton shales this contact is usually obscured by detritus, and was only actually observed in one locality, where a prospect trench had been dug across it; but as the volcanics are usually finer and thinner bedded toward the top, the transitional relationship had been inferred before it was actually seen. The trench above mentioned is on the south bank of the Southfork river, just below the junction of its west and south branches. The following section was observed, in descending order:—

<sup>&</sup>lt;sup>1</sup>Leach, W. W., Summ Rept. Geol. Survey, Canada, 1911, p. 196.

<sup>2</sup>This is the only occurrence of the kind noted by the writer. Dawson speaks of having seen plant remains in the volcanics elsewhere in the Southfork valley.

Dawson, G. M. Ann. Rept. Geol. Survey, Canada, 1885, Part B, p. 57B.

intertion on llowing ved on kness ft. 8 in. in. ) in. in. ones of he soft scured where ics are sitional . The third anches. Dawson outhfork

o. 57B.

	THE CROWSNEST VOLCANI	CS.	7
grain acec with ectl	Measures  Dark grey, fissile shales Dark bluish grey, very hard, cherty conglomerate, with rounded pebbles up to 1 inch, in a siliceous matrix  Concealed Conglomerate similar to above Dark greenish grey concentric weathering fine clay shale Below here the beds, though fine ned and well stratified, are of a turous appearance, and are to be classed the volcanics. The contact is pery conformable and gradational, but is placed at this horizon where distinctly ceous material begins.	1 ft. 6. in. 4 ft. 0 ft. 10 in.	Benton
	Measures  Dark green homogeneous, coarse tu- faceous shales		Formation Crowsnest volcanics
	Dark green, concentric weathering fine clay shale	0 ft. 6 in.	"
	Greenish, weathered, soft, angularly fragmental, medium-grained tuff Light rusty-greenish, fine-grained	0 ft. 6. in.	44
	The same of the sa		44

Greenish, weathered, soft, angularly		
fragmental, medium-grained tuff	0 ft. 6. in.	44
Light rusty-greenish, fine-grained		
tuff	3 ft. 0 in.	44
Purplish green, soft tuff, not all ex-		
posed	2 ft. 0 in.	44
Concealed	5 ft.	44
Dark greyish green, fine, hard, com-		
pact tuff	2 ft. 0 in	4.4
Green, rusty weathering, fine tuffs	3 ft. 0 in.	4.6
Dark greenish, medium-grained,		
laminated tuffs	5 ft.	44
Concealed below here		
Benton exposed	7 ft. 2 in.	
Tuffs exposed	27 ft. 7 in.	
Total section	34 ft. 9 in.	

Similar sections are to be seen in the South Branch Southfork river, within a half mile west of here, where the beds are repeated by folding.

It has been noted that the Benton measures are virtually, wholly fine shales, indicating deep water conditions, while the Dakota beds are characteristic of more shallow zones of sedimentation. This relationship indicates a considerable and immediate subsidence after the volcanic activity in the region, and in fact even during the period of eruptions. The association of volcanic action with a sinking terrane is mentioned by Geikie.

#### Internal Stratigraphy and Structure.

The volcanics as a whole are thoroughly stratified and, in nearly all cases, clearly water laid deposits. Thin beds are the rule, and it is rare that individual strata over ten feet thick are found. Irregular bedding is not uncommon. Layers of fine-grained, highly feldspathic tuffs are frequently seen near the base, and are scarcely to be distinguished from sandstones in the field. Some of these finer and more homogeneous tuffs are so dense and hard that they outwardly resemble lavas. Many varieties of tuff and agglonierate are present, from the types just mentioned, composed of angular fragments of feldspar in a finer ash matrix, to very coarse heterogeneous breccias of explosive ejecta. Some beds are characterized by rectangular crystals of red and white or glassy feldspar up to an inch in size, embedded in a more or less homogeneous fine tufaceous matrix, and these rocks are easily confused with porphyries in the field. Again, distinctly water worn pebbles of varying sizes and proportions occur in a tuff matrix and these by increasing size of fragments pass into agglomerates. No regularity in regard to sequence of strata has been observed in different repeated sections of the volcanics, and it is evident that the various beds are of a

Geikie, Archibald. Volcanoes of Great Britain, vol. 2, p. 470. He concludes his remarks by saying, .....there can be no question that with the one solitary exception of the Tertiary volcanoes, which were terrestrial and not submarine, all the British vents were carried down and eventually buried under aqueous sediments. Even the Tertiary lava fields have in many cases sunk down below sea level since their eruptions ceased.'

outhfork repeated rirtually, thile the

while the sedimenmediate in fact of volcie.1

and, in eds are et thick ayers of en near ndstones ous tuffs e lavas. rom the feldspar as of extangular ı in size, matrix, he field. proporof fragequence tions of are of a

question nich were down and ava fields ceased.'' lenticular nature. Ellipsoidal lavas (pillow lavas) or amygdaloids have not been recognized. Indeed, lava flows or injected volcanic rocks are of very exceptional occurrence. The late W. W. Leach in a personal communication stated that he had seen evidences of small flows a short distance north of the town of Coleman, and also on Ma butte, northeast of Crowsnest mountain.

#### Thickness and Volume.

The maximum thickness of the volcanics seen by the writer is about 1000 feet. Leach1 gives the thickness west of Coleman as 1150 feet, and states that "it appears that the volcanics reach their greatest thickness about two miles east of Crowsnest mountain, thinning out rapidly to the eastward." This maximum observed thickness occurs in the westernmost band of tuffs that are exposed. West of this band, the rocks are of the overlying Benton and Allison formations until the great overthrust bringing up the Palæozoic measures on top of the Cretaceous is reached. There is no good reason for supposing that the former areal extent of the volcanics was not greater in a westerly direction, and that they are not now concealed on account of the overthrusting. It is possible that the greatest observed thickness of 1150 feet is not the true maximum for the tuffs, and they may have been thicker to the westward. The horizon of these rocks is not exposed in the Crowsnest basin to the west, so definite data is lacking as to their extension in that direction. However, it is the writer's opinion, and with this statement Mr. Leach agreed, that the former extension was not over ten miles west of Crowsnest mountain, and that their maximum thickness is not far from that observed. In any event, they show a constant decrease in thickness from the vicinity of Crowsnest mountain towards the north, south, and more rapidly, towards the east.

The total present areal extent of the volcanics as represented on Dawson's map of the Rocky mountains,<sup>2</sup> and on Leach's

<sup>&</sup>lt;sup>1</sup>Leach, W. W. Summ. Rept. Geol. Survey, Canada, 1911, p. 197.

Accompanying Part B, Ann. Rept. Geol. Survey, Canada, 1885.

map of the Blairmore-Frank Coal Fields, supplemented data obtained by the writer in the country south of that so on Leach's map, is about 550 square miles. Shortenithe width of the formation due to faulting has been all for when information in regard to it was available.

Supposing a former extension westward of ten miles be their present width, the area originally subjected to the detion of volcanic sediment may be conservatively placed a square miles, with a maximum length of fifty miles from to south, and a width of about fifteen miles. Assigning a imum thickness to the formation of 1000 feet (a moderate estimand supposing them to thin out gradually to nothing tow the north, south, and east (neglecting for a moment their pable former extension westward from the longitude of Crowsnest mountain) we arrive at a volume for the volca of about thirty-five cubic miles. The inferred westward tension of the formation is wholly uncertain as regards quatative data, but it seems probable that there should assigned a total volume for the volcanics of about fifty of miles.

#### CONDITIONS OF DEPOSITION.

#### Summary.

It is evident from the stratified nature of the depot and their conformability with and gradation into both the unlying Dakota and the superincumbent Benton that the canics are very largely of subaqueous origin. Furtherm the large number of water worn fragments of considerable in many beds, the frequent false bedding, and the occurre of coal in at least one locality indicate that the formation plargely deposited in shallow water. The unsorted character of numerous individual layers, and their lenticular national supports the same conclusion; and it is possible that so beds are subaërial in origin, laid down where transporting a classifying currents did not sort the material.

<sup>&</sup>lt;sup>1</sup>Accompanying Part A, Ann. Rept. Geol. Survey, Canada, vol. XV, 19

Conditions Preceding Eruption.

During the late Jurassic, Lower Cretaceous, and early Upper Cretaceous periods, this area was the scene of sedimentation of an extensive scale, forming part of the great Rocky Mountain geosynclina prism. Immediately preceding the volcanic out-burst, 2,500 feet of Dakota measures had been accumulated. In general, they were laid down in relatively shallow water, and the red beds, ripple marks, and mud-cracks near the top of the formation indicate terrestrial and probably fresh-water conditions at the time immediately preceding the volcanic eruptions. The occurrence cathin tuff beds within the Dakota formation shows that the approach of the main period of vulcanism was heralded by minor out-bursts at an earlier date.

#### Probable Magnitude of Eruptions.

It has been shown that volcanic ejecta accumulated to a maximum depth of at least 1,000 feet and occupied an area of 700 square miles, and it is interesting to compare the scale of this out-burst with some of those in historic times.

Martin, in his description of the eruption of Mount Katmai, Alaska, gives some facts regarding modern volcanic explosions. He states that dust from Krakatoa fell to a depth of eighteen inches in twenty-four hours at a distance of sixty-six miles, and the depth of ash from Katmai was about twelve inches at a distance of 100 miles. Tomboro, on the island of Sumbawa, east of Java, caused the accumulation of over two feet of ash more than 850 miles from the scene of eruption. These distances are all greater than the total length of the area over which the Crowsnest volcano distributed material, supposing it to occur at one end of the volcanic area, which it very probably did not. On the other hand, the sizes of the material at present composing the Crowsnest volcanics are generally larger than "ash" or "dust." Fragments up to the feet in diameter have been seen and larger probably occur. In this connexion it may

plemented by of that shown Shortening of been allowed

miles beyond to the deposiplaced at 700 es from north gning a maxrate estimate) hing towards at their probitude of the the volcanics vestward exgards quantie should be at fifty cubic

he deposits, h the underat the volurthermore, derable size occurrence mation was d character alar nature that some porting and

ol. XV, 1903.

<sup>&</sup>lt;sup>1</sup>Martin, G. C. The Recent Eruption of Katmai Volcano in Alaska, National Geographic Magazine, vol. 24, 1913, pp. 131-181.

be noted that Martin (p. 174) speaks of a fragment the sa brick having travelled through the air to a distance of miles from the volcano. Doubtless much of the finer as dust from the Crowsnest eruptions were carried out of the of deposition of larger fragments by air and water curren

The volume of material ejected from Katmai is (p. 167) as 4.9 cubic miles, extending over an area of thousand square miles, as against the fifty cubic miles of Crowsnest tuffs and breccias spread over 700 square at Tomboro is supposed by some (p. 165) to have ejected cubic miles of material in a single eruption, again spread thousands of square miles. A more conservative estigives twenty-eight cubic miles.

Even allowing for ash carried away by currents, it is probable that a much greater area than is now represented volcanic sediment was originally effected by the out-burst instead, it would appear that a large volume of materic comparison to the area involved, was deposited. The thin of individual beds, and their alternation in character indicated that the formation was built up by successive eruptions of which were of very great magnitude. The absence of or sills shows that the eruptions were dominantly of the explictation.

It thus seems apparent that the individual eruptions not of great violence, and that a preliminary explosion during bakota time fore-shadowed the approach of the Crows epoch, during which continual explosions on a moderate took place. The time of eruption was probably short, reasofrom the amount of material sent out during a single out-tof modern volcanoes. The explosive period ceased abruland was followed by a rather rapid subsidence, as has alrebeen pointed out.

#### Location of Vents.

No recognizable volcanic vents have been observed in of the outcrops studied. This is not altogether surprising w it is remembered that only a small portion of the formatio ent the size of ance of fifteen finer ash and out of the zone r currents.

I mai is given area of many miles of the square miles.

ejected fifty a spread over tive estimate

ents, it is not epresented by out-burst, but f material in The thinness ter indicates uptions none ence of flows the explosive

uptions were losion during e Crowsnest oderate scale ort, reasoning gle out-burst ed abruptly, has already

erved in any prising when formation is exposed at the surface, and of the exposed part, only occasional localities were visited. However, it has been stated that the greatest thickness of the beds is in the vicinity of the Crowsnest mountain, and also that it is probable that the thickness there is about the maximum, so that the main centre of eruption may safely be considered to have been in that vicinity. There is no evidence to show that there was more than one vent, unless the elongate form of the deposit may be considered as such. However, this may be due to current action in distributing the sediments and further and more detailed study might throw light on this subject.

It is the writer's opinion that there was a linear arrangement of several vents in a north and south direction about the meridian of Coleman, Alberta.<sup>1</sup>

#### Conclusions.

At the time when the deposition of the Crowsnest volcanics began, the area they now cover was occupied by a shallow sea probably of fresh water, containing low marshy islands. There is no recognized evidence to show whether the vents emptied into the air, or were submarine; any cones that may have been built up above sea-level would naturally be destroyed during the incursion of the sea in Benton time. The thickness of the deposits in relation to their lateral extent seems to indicate that the beds are due to the simultaneous effect of several small volcanoes of moderate activity, rather than to the action of one large vent. The eruptions were of the explosive type, unaccompanied by flows except very locally, and took place in continual sequence during a relatively short period of time. By far the greater part of the ejected material fell into the sea, and there was deposited in more or less well stratified beds.

<sup>&</sup>lt;sup>1</sup>This statement was written in April 1913, and in September of the same year, Dr. C. H. Clapp informed the writer that he had found a probable volcanic neck at Coleman. It is not improbable that still others may be discovered.

#### PETROGRAPHY.

#### PRELIMINARY STATEMENT.

The following description of the petrography of the Creek volcanics comprises: a summary of the results of the done by C. W. Knight in describing these rocks; descrip of the primary rock types found in the breccias by the properties, with one analysis; descriptions of the present type pyroclastic rocks not; a discussion, summary, and conclusin regard to the petrology of the volcanics.

#### SUMMARY OF KNIGHT'S RESULTS.

The specimens studied by Mr. Knight were collected 1902 by Mr. W. W. Leach, and belong to the collection of Geological Survey of Canada. He notes the following types: augite trachyte, tinguaite, andesite, and analcite trach The last type is represented by an analcite-orthoclase which he names blairmorite-tuff, after the town of Blairm Alberta, near where some outcrops of the rocks occur. suggests the name blairmorite for a rock, the probable fine of which he predicts, and which will contain icositetrahe phenocrysts of analcite. He also describes a rock fragm of this type consisting of (loc. cit. p. 275) "......phenocr of orthoclase and analcite less than 1 mm. in diameter sea groundmass of feldspar a the (a few of which have twinning lamellae of the plagioclases) and a few smaller a cites. Some titanite is also present......"

The following minerals were noted by Knight in the sp

mens loc. cit. p. 207:-

"Orthoclase, sanidine, analcite, augite, ægerite-aug ægirite, acmite, diopside, titanite, microcline, anorthocl andesine, nephelite, hornblende, apatite, biotite, garnet, m netite, and various secondary minerals, such as chlorite, limon calcite, etc. Sodalite is probably present in small quantit

<sup>&</sup>lt;sup>1</sup>Knight, C. W. Can. Rec. Sci., Montreal, vol. 9, 1905, pp. 265-278.

and possibly leucite." He comments on the amount of analcite in the tuffs, and discusses the primary origin of the mineral. Analyses of analcite, and of blairmorite-tuff accompany his paper, and will be referred to later.

#### PRIMARY ROCK TYPES.

#### Introduction.

The mineral composition of a pyroclastic rock may or may not closely represent the composition of the pyrogenetic rock or magma from which it was derived. In proportion as the component minerals differ in specific gravity, original size, degree of comminution and reassortment, the resulting tuff or agglomerate will tend to differ from its parent magma. In drawing conclusions as to the constitution of a magma from its representation as tuffs or agglomerates, these and other facts should be borne in mind. Stress should be laid on primary rock types occurring as fragments in breccias, and on mineral associations constantly recurring in the clastic rocks. Occasionally pyroclastic rocks may simulate the appearance and composition of their parent pyrogenetic rocks very closely, and one or two instances of this kind have been noted in the present suite of specimens.

The primary rock types represented either by hand specimens of fragments from the agglomerates, or by smaller fragments recognized in thin sections, may be classified in the order of their abundance as trachytes; analcite-bearing rocks for which the name blairmorite is adopted, and latite. The tinguaite of Knight has not been noted by the present writer, while the latite was not described by the former author. The minerals noted in the specimens include those mentioned by Knight with the excep ion of acmite, anorthoclase, diopside, and hornblende. Beside these, soda orthoclase (anorthoclase of Knight?) magnetite, and oligoclase have been noted, and also secondary quartz.

<sup>1</sup>Knight's description of it is added for completeness. See p. 19.

of the Crowss of the work
c descriptions
y the present
sent types of
d conclusions

collected in ection of the ection of the ection of the ection of the ection collected to collected to collected to collected to collected to collected ection ectio

n the speci-

erite-augite, northoclase, arnet, magte, limonite, quantities,

265-278.

A reddish zeolite, which is almost certainly heu forms druses on some of the joint planes, and occurs veinlets in some of the tuffs.

#### Trachytes-Ægirite-augite trachyte.

This specimen was taken from a boulder about the in diameter, which was not found in place. Other resimilar appearance are of frequent occurrence in the voso it may be that the trachyte occurs as a flow in this partistrict. However, microscopic study shows the specimens that were collected to be pyroclastics, but of strikingly similar appearance to this primary type that the not distinguished as secondary in the field. There is doubt that a magma of this nature furnished material to a considerable position of the volcanics.

The hand specimen (field number 35), shows deep rectangular, and quadratic phenocrysts of feldspar up to a long, averaging about half an inch, forming about 20 per the rock, somewhat irregularly distributed in a green finely crystalline groundmass which is speckled with black phenocrysts of pyroxene up to 2 or 3 mm. long.

In thin section the feldspar phenocrysts resemble clase, except that inclined extinctions on 010 up to 14 degree been observed. This, in connexion with the absence of tw and the low index of refraction, indicates that the min soda orthoclase. They are slightly altered, and show k zation in cloudy reticulate bands, often obscuring most section

The phenocrysts of pyroxene are idiomorphic or to pointed individuals from 0.3 mm. to 1.0 mm. long, showing binations of the prism and pinacoids in cross section. extinction angles of  $C \land c=74$  degrees, the grass green contained and the green to yellow pleochroism determine the mine againtte-augite. Zonal banding is occasionally seen, the configuration of some crystals giving a higher extinction than the Twinning parallel to the elongation has been noted mineral is remarkably fresh, and the outlines are sharp.

nly heulandite, occurs also as

Other rocks of the volcanics, this part of the ws the other, but of such a that they were There is little aterial to form

ows deep pink, or up to an inch at 20 per cent of a green, very d with shiny, ong.

14 degrees have ace of twinning the mineral is show kaolining most of the

nic or tabular, showing comsection. The section of the section, the mineral as n, the centres nan the sides. noted. The sharp. Titanite occurs as phenocrysts in characteristic lozenge shaped, twinned individuals, up to 0.7 mm. long.

The groundmass in apparently not completely crystalline. About 20 per cent of it consists of well-shaped rods of green ægirite-augite up to 0.1 mm. long, embedded in a mass of highly irregular interlocking feldspar grains, somewhat decomposed.

#### Melanite Bearing Trachyte.

A hand specimen (field number 5) of a breccia of well rounded rock fragments in a tufaceous, green matrix (collected from a bedded series of tuffs and breccias near the base of the volcanics on the West Branch Southfork river, just above Lost creek) shows several pieces of a trachyte containing roughly 40 per cent of tabular red orthoclase phenocrysts, up to half an inch long, embedded in a dense green matrix containing a number of shiny black, dodecahedral melanite phenocrysts. This type of trachyte is frequently observed as fragments in the breccias, and several varieties have been noted.

These rocks are characterized in thin section by large phenocrysts of orthoclase, (in part sanidine) with smaller onesofægiriteaugite, garnet, and titanite, in a groundmass which varies in different specimens, but is characterized by laths of feldspar, doubtless orthoclase, ægirite-augites, and magnetite.

The orthoclase phenocrysts are usually somewhat altered, often show Carlsbad twins, and form up to 40 per cent of the rock.

The pyroxene is up to 0.5 mm. in size, grass green in colour, with a grass green and yellow pleochroism, and occurs as eight-sided idiomorphic crystals. Extinction angles C \( \script{\chi} \) c of 75 degrees have been noted. In some rocks the ægirite-augite is altered to pseudomorphs of matted green scales, mostly chlorite, but is frequently found quite unchanged.

Melanite is usually under two millimetres in diameter, typically idiomorphic and of a yellow to deep brown colour. It commonly has beautiful zonal banding, and occasionally holds small inclusions of aegirite-augite. It is always fresh. The relations of the melanite to the groundmass and to the other

中山田村 一 一日 日本

phenocrysts, and its manner of occurrence in several typrocks leaves no reason to doubt its primary origin.

Titanite is a constantly occurring mineral of the trach in fresh, twinned diamond-shaped and rectangular sections a millimetre long.

In one fragment a few small phenocrysts of colourless a were noted. The groundmass of these rocks nearly always a highly developed flow structure, sometimes in complic whorls, more often in parallel and sub-parallel arrangement the minerals. Sometimes the matrix is only partially or minutely crystallized. No wholly glassy groundmass was not a second generation of orthoclase laths is the dominant min with more or less ægirite-augite, often altered to chlorite, occasional magnetite.

Many trachyte fragments seen only in thin section, con no phenocrysts, and may or may not represent non-porphy varieties. They exhibit several varieties of fine-grained structures. As no large fragments of non-porphyritic rocks heen discovered, it is probable that these pieces are from matrix of a porphyry.

#### Latite.

This rock (field number 25) is represented by a hand spenden enclosing a portion of a rounded fragment about the size a man's fist, in a green, tufaceous matrix. It contains probability tabular feldspar phenocrysts, occasionally up to an inch leave raging about is of an inch, forming about 40 per cent the rock, in a dull green matrix containing small black melaphenocrysts.

Under the microscope the phenocrysts are seen to be ort clase and andesine, with smaller titanite and melanite, in very fine-grained groundmass.

The orthoclase phenocrysts vary from 3 to 10 mm. in section, and are considerably altered. The andesine phenocry are up to 3 mm. in size, also altered, and show albite twinn with narrow lamellæ, as well as Carlsbad twins. Extinct measurements indicate a value of Ab<sub>65</sub>An<sub>35</sub> for this andesi Melanite and titanite occur sparingly, the former up to 1 m in size, the latter up to 0·3 mm.

eral types of

the trachytes, sections up to

ourless augite
y always has
complicated
angements of
ially or very
ss was noted.
nant mineral,
chlorite, and

tion, contain n-porphyritic grained flow ic rocks have are from the

hand specite the size of entains pink i inch long, per cent of tek melanite

to be ortholanite, in a

mm. in the phenocrysts te twinning Extinction s andesine.

The groundmass is made up of about 50 per cent lath shaped untwinned feldspar, probably orthoclase, the remainder being a formless, isotropic, green substance, perhaps ægiriteaugite glass. This latite is an alkaline variety, and clearly related to the rocks with which it is found.

Some small fragments in the thin section cut from field specimen 7, contained small phenocrysts of plagioclase with sharp albite twinning, which seems to be oligoclase, about Ab<sub>70</sub>An<sub>40</sub>. The groundmass consists of rods of feldspar up to 0.07 mm. long, and a greenish mineral, probably ægirite-augite. Single crystals of oligoclase and andesine occasionally occur in the tuffs, and Knight remarks:—1

"From this it may be inferred that parts of the magma from which these clastic rocks were derived had the composition of andesite. The type is quite insignificant, the series as a whole being characteristically trachytic."

The assumption that parts of this magma were as basic as andesite does not seem quite justified by the evidence in hand.

#### Tinguaite.

Although this variety of rock was not noted by the writer, the description given by Knight<sup>2</sup> is added for completeness:—

"It is a holocrystalline porphyritic rock with phenocrysts of orthoclase (over an inch in diameter) and augite set in a groundmass of orthoclase laths, nephelite, and many ægirite prisms and needles."

### Analcite-bearing Rocks.

At least three distinct varieties of these peculiar rocks have been recognized, and others doubtless remain to be discovered. Knight (loc. cit. p. 275) predicted the finding of volcanic rocks of this type, containing analcite phenocrysts, and his suggested locality name, blairmorite, has been adopted for the group.

Blairmorite; Variety A. This extraordinary rock (field specimen 31) was found as a rounded water worn fragment about two feet in diameter, one of a few similar but smaller

<sup>&</sup>lt;sup>1</sup>Knight, C. W. Can. Rec. Sci., vol. 9, No. 5, 1905, p. 275. <sup>2</sup>Idem. p. 274.

. 111

151

boulders in a three-foot stratum of analcite breccia. The rin which the boulders are embedded (field specimen composed of about 40 per cent bright flesh red analcite in it trahedral crystals up to an inch in diameter, usually fully regular in their crystal form, though often broken. crystals are worn nearly to a spherical shape, doubtless by action. These analcites are embedded in a fine-grained green matrix containing also a number of small dodecal melanite crystals. This tufaceous rock has probably a milar composition to the magma from which it was de which magma is represented by the primary rock fragmow to be described.

Blairmorite, variety A, consists of bright flesh red persysts of analcite up to an inch in diameter, evenly district throughout a dark olive green matrix, phenocrysts and neach forming half the volume of the rock. Rarely a light phenocryst of glassy sanidine is to be observed, and occas small melanites are present.

The red analcite greatly resembles garnet in the specimen, and can be distinguished from that mineral only difficulty without microscopic or chemical tests.

In thin section the rock is seen to be composed of p crysts of analcite in a finely crystalline groundmass cons of a second generation of analcite, ægirite-augite, nepl sanidine, and melanite, which are in turn embedded in a resolvable matrix, which may be incipiently crystallized anaægirite-augite, etc. Calcite, and perhaps chlorite are the secondary minerals noted.

The large analcite phenocrysts are faintly pink, h geneous, and quite isotropic. Cubic cleavage is well develous and faint, dust-like inclusions are seen along cleavage or Narrow rims of clear analcite border most of the phenocrand this feature is described later under Variety B. Alter of these large phenocrysts is frequent, and consists of a rement by calcite, this replacement starting along clear cracks and continuing until in some instances the winneral is replaced.

a. The matrix ecimen 32) is leite in icosite-sually beauti-oroken. Some otless by water e-grained, dull dodecahedral oably a rather was derived,

sh red phenoily distributed ts and matrix a light pink and occasional

ock fragments

in the hand eral only with

sed of phenoass consisting te, nephelite, led in an unlized analcite, are the only

pink, homoell developed, avage cracks. phenocrysts, 3. Alteration s of a replaceong cleavage s the whole The second generation of analcites are much smaller, and rarely exceed 0.3 mm. in diameter. They are yellowish or pinkish, and idiomorphic as a rule, in eight sided or rounded sections, but the edges are not always sharp.

Ægirite-augite occurs sparingly as tabular idiomorphic individuals up to 0.75 mm. long. Some sections exhibit zonal banding and ægirite rims are occasionally found. The ægirite-augite is usually quite fresh.

Nephelite is found in rectangular individuals up to 0.5

mm. long, and is also quite unaltered.

A fresh, clear feldspar with a very small axial angle occurs very rarely, and is thought to be sanidine. Carlsbad twins, up to 0.5 mm. long, have been seen.

Melanite is rare in occurrence, and is of the usual type

seen so frequently in these rocks.

There were three rather distinct periods of crystallization during the solidification of this blain orite. The large analcites grew first to their unusual size on account of the great excess of this material in the magma, and are of intratelluric origin. The second generath of phenocrysts then formed, probably rather rapidly and more or less simultaneously, although relative perfection of outline hints that ægirite-augite, melanite, sanidine, analcite, and nephelite may have been the order. The third crystallization stage was the forming of the matrix, which is only incipiently crystalline.

This blairmorite is remarkable for the large percentage of primary analcite it contains. The size of the larger phenocrysts allowed a measurement of the relative amounts of analcite of the first generation and the groundmass to be made without difficulty. It was found by determinations on several specimens that the surface areas of the larger phenocrysts and matrix were almost exactly equal, so it was concluded that the volume relations were in the same proportion. The matrix, on measurement by the Rosiwal method, was found to contain 50 per cent of recognizable analcite by volume<sup>1</sup>. This gave

<sup>&</sup>lt;sup>1</sup>The precision of the determination of the proportion of the larger phenocrysts is about 1 per cent; that of the analcite in the matrix probably between 1 and 2 per cent.

a total of 75 per cent by volume for the rock. The gravity of the analcite was taken at 2.25, and that of determined to be 2.388. A simple calculation gives 71 as the proportion of analcite by weight recognizable in the

This amount of primary analcite is very exception marks the rock as an extraordinary type. Percentages cite up to 40 are not uncommon in analcite-tinguaites and bers of the monchiquite family, and Coleman has dea dyke of heronite from Heron bay, Ontario, which can be the control of the canalcite.

Up to the present, so far as the writer is aware, the highest percentage of primary analcite found in an irrock.

Using the 71 per cent of analcite as a guide, the recomposition of the rock was calculated from the analysi the following result:—

Analcite71	1 nor cont
Ægirite-augite14	i per cent
Nephelite	<del>.</del> 5 4
Sanidine	1 "
Melanite	. "
Titanite	1.5 4
Hematite 1	,
Calcite (secondary)	) "
Water (free)	. 5 4
	•

100

These values are not to be regarded as exact; the probably, for instance, more analcite than given above, as represents only the visible, crystallized mineral. The also some free secondary silica, which was left out of coeration and may amount to 1 or 2 per cent.

The chemical analysis of the blairmorite, as well as a analcite phenocrysts are given below. For these analyse writer is indebted to Mr. M. F. Connor, of the Departme Mines, Canada. The analysis of the blairmorite was a

<sup>&</sup>lt;sup>1</sup>Coleman, A. P., Journal Geology, vol. 7, 1899, pp. 431-436.

from a fresh fragment weighing about 800 grams, all of which was powdered and sampled. For comparison the analysis of blairmorite-tuff given by Knight is introduced here, as well as analyses of other rocks high in analcite.

Analyses of Blairmorite, Blairmorite-tuff, etc.

	I	11	111	IV	V
SiO <sub>2</sub>	54·04 0·20 18·86	54·95 0·42 18·64	56·75 0·30 20·69	54·07 0·15 21·67	52·73 20·05
Fe <sub>2</sub> O <sub>2</sub> FeO	3·30 0·76 0·08 0·70	4.75 1.55 0.34 0.60	3·52 0·59 trace 0·11	3·55  0·36	3·43 0·99 0·17
CaO Na <sub>2</sub> O K <sub>2</sub> O H <sub>2</sub> O+	2·32 9·77 2·26	2·27 4·91 7·65 3·35	0·37 11·45 2·90 3·18	0·36 8·91 4 76 5·44	3·35 7·94 4·77 4·85
H <sub>2</sub> O –	( 7.40 0.30 	0.90	0.04		0.69 0.93 trace
Sp. G	100·09 2·388	100 · 51	99.92	99 · 27	99.90

- I. Blairmorite, variety A, Collector J. D. MacKenzie, Analyst M. F. Connor.
- II. Blairmorite-tuff, Collector W. W. Leach, Analyst C. W. Dickson, Canadian Record of Science, Montreal, vol. 9, No. 5, 1905, p. 276.
- III. Analcite tinguaite, Pickards point, Manchester, Mass. H. S. Washington, Am. Jour. Sci., 4th Ser., vol. 7, 1898, p. 185.
- IV. Ægirite tinguaite, Hot Springs, Ark., J. F. Williams, Ark. Geol. Surv. 1890, vol. II, p. 370. W. A. Noyes, Analyst.
- V. Heronite, Heron Bay, Ontario. A. P. Coleman, Jour. Geol. vol. 7, 1899, p. 435. Analyst, H. W. Charlton.

exceptional, and entages of analnaites and memhas described which contains

k. The specific

that of the rock

ives 71 per cent

aware, this was d in an igneous

de, the mineral analysis, with

r cent "
"
"
"
"
"
"

act; there is

well as of the analyses the epartment of e was made

36.

al. There is

out of consid-

The analysis of the tuff, column II, resembles that primary blairmorite, column I, in a marked degree, did virtually only in the water content, and in the propositive of the alkalies. The difference almost certainly is cause relatively more orthoclase in the tuff than in the primary. This close agreement in composition is another instance esimilarity obtaining between some of the pyroclastic in this suite, and their parents, a fact which has been reto before.

The other analyses given bear a marked resemblan that of the blairmorite.

The results of the calculation of the analysis of the morite according to the Quantitative System is given below

Class, persalane; order, lendofelic, russare; rang, p kalic, miaskase; subrang, dosodic near persodic, miaskose

The analysis of the analcite phenocrysts, which were enobtained free from the enclosing matrix, is given below in co I with some other determinations of the composition of cite for comparison.

#### Analyses of Analcite.

	I	II	III	IV	
SiO <sub>2</sub> . TiO <sub>2</sub> . Al <sub>2</sub> O <sub>3</sub> . Fe <sub>3</sub> O <sub>5</sub> . FeO MnO MgO CaO Na <sub>2</sub> O K <sub>1</sub> O H <sub>2</sub> O+ H <sub>2</sub> O+ CO <sub>2</sub> .	54·16 0·15 22·35 0·92 0·06 trace 0·25 0·60 12·49 0·59 8·50	54·39 22·08 2·85  0·27 0·29 11·75 1·03 7·97 0·55	54·85 22·59  0·89 12·58 9·06	57·06 21·48 0·13  0·16 12·20  8·38 0·58	54 23 14 8
	100 · 37	101-18	99.97	99.99	100

es that of the gree, differing the proportions is caused by primary rock. Instance of the polastic rocks, been referred

semblance to

of the blairen below: rang, peralniaskose. th were easily ow in column

ition of anal-

	v
)6	54.55
8	23:18
6	14.09
8	8 · 18
9	100.00

 Analcite phenocrysts from blairmorite, variety A, Collector, J. D. MacKenzie, Analyst, M F. Connor.

 Analcite from tuff in railway cut west of Coleman, Alberta. Collector W. W. Leach, Analyst C. W. Knight, Canadian Record of Science, Vol. 9, 1905, p. 271.

III. Crofthead, Dana, System of Mineralogy, p. 597.

IV. Secondary analcite, Wassons Bluff, N. S., U.S.G.S. Bull. 207, p. 8.

V. Theoretic composition.

The lime and carbondioxide in the analcite are due to slight replacements of calcite, and are virtually molecularly equivalent. The potassium may be from small inclusions of sanidine, the titanium from inclusions of titanite, and the magnesia from ægirite-augite. The ferric iron is clearly due to hematite, and this causes the red colour of the mineral.

The analysis by Knight, in column II, is almost identical with the one now published for the first time in column I.

The properties of the analcite that have been determined may be briefly summarized here. The colour is flesh red, and the lustre slightly vitreous; cleavage is fair in the hand specimen, and very well shown in thin section. The mineral is soluble in hydrochloric acid, and on evaporation gelatinous silica results. Before the blowpipe it fuses to a slightly opaque glass, and gives much water in the closed tube. By the immersion method, the index of refraction was found to be greater than 1.466 and less than 1.495, perhaps about 1.48.

Blairmorite, Variety B. This rock is represented by a rather weathered sample (field specimen 21) which was picked up on a ledge of the volcanics, and probably is a portion of a fragment from the breccias. It consists of about 50 per cent pinkish buff analcite phenocrysts, in regular icositetrahedrons up to one-quarter of an inch in diameter, but a stly about one-tenth of an inch. These are embedded in a dull green aphanitic matrix containing occasional phenocrystic specks of dark green pyroxene and black garnet.

111

The thin section contains symmetrical sections of ar phenocrysts up to 4 mm. in diameter, mostly between 2 mm., and some as small as 0.5 mm. Cubic cleavage is l developed. These phenocrysts are evidently slightly al and now show rounded and polygonal light buff areas surr ed by varying sized veins and patches of lighter coloured and the arrangement giving a variegated appearance to the mi The deeper buff patches are faintly but distinctly doubly re ing, and the veining is arranged in rectangular directions, gesting slight alteration (perhaps recrystallization) governe cleavage directions. Bordering parts of some phenocrys a distinct rim up to 0.05 mm. wide of clear, faintly doubl fracting analcite. This rim is in some cases fastened direct the phenocrysts, in other places being separated by a fil groundmass material; occasionally minerals of the ground project into the rim, so its outer boundary is in part gradation This rim probably represents the groundmass stage of crystal tion, during which analcite from the groundmass was adde that already in phenocryst form.

The buff colour of the analcite is due to numerous minute, dust-like inclusions, which are less numerous in lighter veining and do not appear in the clear analcite rims.

Some of the phenocrysts are broken, and the fragments placed by groundmass material.

Besides the analcite, subordinate phenocrysts of ægir augite, orthoclase, titanite, and melanite are found.

Ægirite-augite occurs as idiomorphic tabular forms up 1 mm. long, twinned in some cases, and quite fresh. It resemægirite-augites previously described.

Orthoclase is found sparingly as tabular crystals up to 0.6 m long. They show Carlsbad twinning, and are clear and unal ed. Along the sides, for a distance of 0.03 mm. inside crystal are microlites of augite and apatite(?) orientated para to the sides of the crystal. They give the appearance of sessive stages in crystal growth, and are probably analogous the rims on the analcite phenocrysts.

The melanite phenocrysts are about 0.3 mm. in diamet and are similar to the other occurrences of the mineral, exhibit irregular cleavage, zonal banding, etc.

Titanite occurs as typically lozenge shape and also tabular twinned crystals up to 0.75 mm. long.

The groundmass is very fine grained, and consists of laths of orthoclase, up to  $0\cdot 1$  mm. long, the larger showing Carlsbad twins. These laths are diversely or fluxionally arranged, often subparallel to the outlines of the phenocrysts, and make up about 40 per cent of the groundmass. Ægirite-augite, also about 40 per cent of the matrix, forms small, irregular grains up to  $0\cdot 03$  mm. and interstitial to the orthoclase. Analcite forms the major part of the remaining 20 per cent of the groundmass, in shapeless grains up to  $0\cdot 03$  mm. in diameter. The groundmass contains numerous microlites in the shape of colourless rods up to  $0\cdot 2$  mm. long, which are probably apatite. A measurement of the amount of analcite in this rock has not been made. It is estimated at about 60 per cent. Analyses of this rock are not available.

Blairmorite, Other Varieties. Besides the two distinct varieties of blairmorite just described, other specimens occur as fragments recognized only in thin section as analcite bearing rocks. They are all fine-grained rocks and may be portions from the matrix of porphyritic types, as A and B. The mineral associations are analcite, orthoclase (or sanidine) ægirite-augite, melanite, titanite, etc. No hand specimens of these rocks have been collected. It is to this variety of analcite trachyte that the name blairmorite was applied by Knight. The individuality of varieties A and B almost renders them worthy of distinctive names, but the rarity of the type, and their assured variation, in spite of their unique family resemblance, together with the vagueness of Knight's definition, decided the writer to adopt the name blairmorite for these analcite-bearing rocks.

Blairmorite may be redefined as a primary porphyritic volcanic rock, characterized by dominant phenocrysts of analcite in a matrix composed of analcite, alkali feldspar, and alkalipyroxene, with titanite, melanite, and nephelite, not all of these groundmass minerals being necessarily present, and possibly others occurring. The rock on account of its ultra-alkaline nature will show numerous variations in texture and in proportions of component minerals, and the above definition has not been made more rigid on that account.

ns of analcite ween 2 and 3 vage is highly ghtly altered, eas surroundoured analcite, the mineral. oubly refractrections, suggoverned by henocrysts is ly doubly reed directly to by a film of groundmass gradational. of crystalliza-

merous very erous in the ite rims. agments dis-

vas added to

of ægirite-

orms up to It resembles

o to 0.6 mm. and unalterinside the ited parallel ince of sucnalogous to

diameter, , exhibiting Alteration. These primary rocks are very slightly altered. Much of the feldspar is kaolinized, but not to any great extent, and a large amount of clear glassy sanidine and orthoclase is found. Ægirite-augite is usually quite unaltered, though some of it is changed to chlorite. The analcite is slightly changed in some specimens, and a replacement of this mineral by calcite occurs in varying degrees up to completion. Alteration of melanite has not been observed. Such changes as have taken place are those characteristic of the zones of weathering and oxidation, and no secondary minerals characteristic of the deeper zones are present.

## SECONDARY ROCK TYPES. (PYROCLASTICS).

#### Preliminary Statement.

The scope of the present paper does not admit of a detailed description of the many varieties of agglomerate and tuff studied in thin section. Certain types are peculiar, or are repeatedly found, and these merit a word of description.

The lithologic terms used here in describing the pyroclastic rocks should perhaps be defined, as there seems to be some disagreement as to the exact meaning of the words tuff, agglomerate, and breccia. Tuff in this paper denotes a stratified deposit of the finer volcanic ejecta, of the general size of grain of sandstones. The coarser varieties are termed agglomerates. Breccia is used only to mean "broken rock," as it is a term of too general application to be applied to a single class of deposits without some qualifying adjective. Even in the latter case it is not necessarily definitive, as a wide variety of pyroclastic rocks, of differing textures and origins, may properly be spoken of as volcanic breccias.

As in the case of sandstones and conglomerates, there is an intimate gradation between tuffs and agglomerates, and the varying proportions of fragments of different sizes precludes the possibility of rigid definition. In this paper, stratified pyroclastic rocks having fifty per cent or more of their fragments great than six millimetres (one-fourth inch) are termed agglom-

erates, and rocks of finer grain than this are termed tuffs. The definition is arbitrary, and the dividing line of size may not be agreed to by all, but the reader will at least know the general textural appearance of the rock from the name applied to it. It will be recognized that tuffs as here defined are rocks much in appearance like sandstones, while agglomerates, with their coarser grain, simulate conglomerates texturally. A rock like specimen 39, described below, containing several fragments of feldspar up to an inch in diameter, embedded in a fine tufaceous matrix, is here called a tuff, owing to the predominance of very fine material. Its analogue in the detrital sediments may be taken as a pebbly sandstone, but there are objections to the term "pebbly tuff."

#### Orthoclase Tuff.

Constantly recurring in the exposures of the volcanics are rocks in appearance greatly simulating porphyries, and at first mistaken for flows in the field. They are alike in containing rectangular crystals and broken fragments of orthoclase (sometimes soda orthoclase and sanidine) up to an inch long, embedded in a fine tufaceous matrix, whose clastic character is sometimes only certainly determined by the microscope. The resemblance between specimen 39, a soda orthoclase tuff, and specimen 35, an ægirite-augite trachyte, is particularly striking, in colour, size, and, to a great extent, shape, of the phenocrysts, and also in the colour and texture of the matrix. Specimen 87, a sanidine tuff, is also remarkably like a porphyry in the hand specimen, and numerous other cases have been observed in the field.

In the case of the two rocks just mentioned, it is thought that the ægirite-augite trachyte magma, on explosion gave rise to the soda orthoclase tuff. The question may be raised as to why the pyroclastic rock is not called ægirite-augite tuff, in conformity with its parent primary type. In the case of the trachyte, ægirite-augite is the definitive mineral, distinguishing it from other trachytes, while in the case of the tuff, soda orthoclase is the distinctive mineral of the rock.

#### Sanidine Tuffs.

These are usually fine, even-grained, light greyish green to dark green rocks, in many cases indistinguishable from sandstone (and even from traps) in the field. Occasionally specks of glassy feldspar or melanite are seen, and even of fine-grained rock fragments.

In thin section the rocks are characterized by a large amount of sanidine, mostly less than 1 mm. in diameter, and quite angular. The matrix is very fine, not clearly resolved by the microscope, and probably consists of finely comminuted feldspar, pyroxene, analcite, etc.

#### Blairmorite-Agglomerate.

This is another instance of a pyroclastic rock closely simulating the crystallized representation of its parent magma. Forming the matrix in which the large fragments of blairmorite (variety A) were found, is a clastic volcanic rock, consisting of about 40 per cent of analcite crystals and fragments, wholly separated from their groundmass, which are embedded in a greenish fine to medium tufaceous matrix composed of small fragments of dense greenish rock, with other pieces of white orthoclase and many black garnets (melanite). Some portions of this agglomerate are strikingly like the blairmorite in appearance, owing to the size and proportion of the bright red analcite crystals and fragments.

An analysis of the blairmorite tuff described by Knight is quoted on p. 23. There is, of course, no very exact similarity among the various blairmorite pyroclastics in regard to ultimate composition.

Tuffs and agglomerates of various other sorts are found, but all are characterized by different association and proportions of the rocks or minerals already described. Many of the pyroclastic rocks are largely replaced by calcite, and the various stages of replacement are very interesting.

#### DISCUSSION.

Aside from their exceptional petrographical composition these volcanics are interesting from other standpoints. They are only one of the few post-Cambrian bodies of igneous rock in the great geosyncline of the Rocky Mountain system in Canada. Igneous rocks, abundant in the more western Cordillera, have been found so rarely in the Rocky mountains of Canada as to excite particular interest. Farther south, in Montana, volcanic rocks, also of alkaline types, occur, intruding strata of late Cretaceous age<sup>1</sup>.

In the Ice River district, British Columbia, are found ultra alkalic igneous types also, here consisting of a complex of plutonic rocks in the form of an asymmetrical laccolith.<sup>2</sup> The age of this intrusion is placed as post-Cretaceous, on structural and correlation evidence.

These instances of plutonic and hypabyssal rocks of post-Cretaceous date, of similar highly alkaline types, are significant when correlated with the mid-Cretaceous Crowsnest alkaline volcanics.

In the well known "Petrographic Province of Central Montana" described by Pirsson, the rocks are characterized by equal amounts of soda and potash in the most siliceous types, with potash increasing in the less siliceous types. Although only one analysis of the Albertarocks is available, the petrography leaves are question that soda in this area greatly dominates over the potash. As the Crowsnest volcanics form only a single occurrence in a localized area, they cannot be considered as forming a petrographic province by themselves. Taken in connexion with the numerous other alkaline occurrences in the Rocky mountains of the United States, many of which are referred to in Pirsson's paper, they serve to extend the alkalic

1912, p. 4, etc.

<sup>a</sup>Pirsson. L. V. American Journal of Science, 4th ser., vol. 20, 1905, pp.35-

4Loc. cit. p. 36.

en to sandpecks ained

large quite y the spar,

simugma, orite ig of holly in a mall white ions bearanal-

rity nate

ind, ions yroious

<sup>&</sup>lt;sup>1</sup>Pirsson, L. V. Bull, U. S. Geol. Survey No. 237, p. 199, and map, p. 20. 
<sup>2</sup>Allan, J. A. Geology of the Ice River district, B. C.: Abstract of a thesis presented to the faculty of the Massachusetts Institute of Technology in partial fulfilment of the requirements for the degree of Doctor of Philosophy, 1912, p. 4, etc.

It is suggested that this international area characterized by alkalic rocks of widely varying types, from the nalsic blairmorite to the mafic analcite basalts, for instance, be termed the Rocky Mountain Petrographic Province.

This large area, characterized on the whole by alkaline rocks, and containing subdivisions which form smaller petrographic provinces, illustrates the idea that the regional progression of types, first mentioned by Pirsson¹ by which he means the varying relative distribution of types among different localities in the same province, may be extended to include the "regional progression of petrographic provinces." Just as any individual province is characterized from place to place by varying related individual rock types, so the larger petrographic provinces may be characterized by varying related individual provinces. Iddings states virtually this same idea in the form of a question in volume two of his work on "Igneous Rocks."<sup>2</sup>

It is perhaps worth reiterating that the Rocky Mountain alkaline province is in shart contrast with the even more extensive subalkaline province of the northern Coast ranges of the Cordillera.

The earlier age of the volcanic rocks which are here described is compatible with the generally accepted sequence of igneous action; first volcanic, then plutonic, and lastly dyke phases. Pirsson, infers that the time of igneous activity in the Highwood mountains was coincident with the general geologic disturbance at the close of the Cretaceous and in the early Tertiary.

The stratigraphic position of the Crowsnest volcanics may be evidence that the first tectonic disturbances of the Laramide revolution took place in Alberta in mid-Cretaceous time. After these first uneasy stirrings of the earth's crust, a period of subsidence and quiet ensued, before the final upheaval began, that culminated in the folding and uplift of the Rocky Mountain

<sup>a</sup>Pirsson, L. V. Bull. U. S. Geol. Survey No. 237, p. 199.

<sup>&</sup>lt;sup>1</sup>Loc. cit p. 48. <sup>2</sup>Iddings, J. P. Igneous Rocks, Vol. 2, John Wiley & Sons inc., N. Y., 1913, p. 467.

geosyncline. During this revolution, the Highwood laccoliths, and the Ice River laccolith were intruded.

#### SUMMARY AND CONCLUSIONS.

The Crowsnest volcanics consist of fragmental stratified pyroclastic rocks which exhibit several primary types or unring as fragments. These are, in order of abundance, trathytes, blairmorites, and latites. Tinguaite has been described by C. W. Knight<sup>1</sup> as also occuring. The trachytes are soda-rich varieties, and ægirite-augite trachyte, and melanite trachyte have been recognized as separate types. The blairmorites are unusual rocks, ultra alkaline, soda-rich porphyries characterized by primary analcite in large quantities up to 71 per cent. The primary types have been altered only slightly.

The fragmental volcanic rocks consist of both mineral and rock fragments of varying sizes and associations, characterized by minerals typical of alkaline rocks, orthoclase, sanidine, soda orthoclase, ægirite-augite, analcite, melanite, titanite, etc.

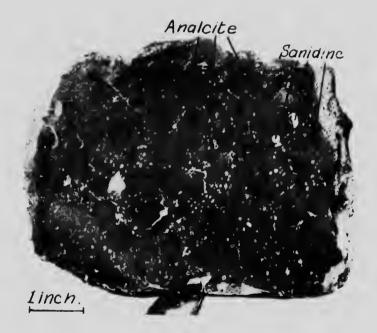
This occurrence of alkaline rocks between the well-known Montana alkaline localities, and the ultra alkaline intrusive mass of Ice river, B. C., forms a link in the chain of alkaline rock bodies occurring in the front ranges of the Rocky mountains, and the rocks of general region are considered to form a related group to which the name of the Rocky Mountain Petrographic Province is given. Inside of this large province, the relations of the individual provinces are compared to the relation of single types in any given province.

<sup>&</sup>lt;sup>1</sup>Knight, C. W. Canadian Record of Science: vol. 9, No. 5, 1905, p. 274.

I wild to come you

EXPLANATION OF PLATE I.

Blairmorite, variety A.



 $\Gamma^{1}=-\arctan$  are the M sc. Butterm was consided,  $\Omega=-\Omega$  ,  $\Delta=-I$ 

The following articles of the Goodegical Series at Museum R. He mis have

11. The contains in Ornaw origons, W. R. Billings, by I. A. Bather, Near on Alexandria, Without by I. A. Bather. The contains man of Helpifert mother Roche Microscopic vacuum, Alberta, J. M. L. ando.

Notes on the lockstoods s. b., P. L., Raymond Notes on the convenience dell field resimpling Victoria Memoral Moscop, or, P. L., Raymond

Prescription of some new Asaphi (a. b. P. L. Raymon)
Iwo new species of Lett office. L. P. L. Raymono
Revision of the species will be have been referred to the genus Bachyones
recline many paners, by P. L. Raymond
A tow Prochiqued from the loss of the Union, by A. L. Wilson
A new genus or cheatyle ton as plans from the Territors of K. L. vever,
British (Color doi: 10.50). W. L. Wilson
A new genus of cheatyle ton as plans from the Territors of K. L. vever,
British (Color doi: 10.50).

A new species of Lepide Growns, by M. J. Wilson.

Prelimite trans Adams so and Admiralry infer, Butter island, Frenklin, Ly R. A. Admirate The longin of granite is icrobe, which in the Purcell sills, by S. I.

 $\sim$  bediebel

Colemna structure in limestone, by E. M. Kindle

Supposed evidence of subsidence of the exist of New Brianswick within coolern time, by J. W. Goldaliwaii

The Pre Cambrian Beltian rocks at sentherstern British Columbia and and their correlations by \$1.8 hofield Larly Cambrian strengther of the North American Cordillera, with discussion of the Alberteilla color lated from as, by Lamaster D. Barling A problem in any study of the variations of the plications of Parastrophic benefits at Italy by Alice I. Wilson.

The Archive of Land Computer Mark Miller and the Columbia and Cambridge and

The Anticosti Island faunas, by W. H. Iwenhotel

