Mistoric. :
Amberstburg



1812 1837-38 1866 OLD FORT MALDEN

A SOUVENIR ISSUED ON THE OCCASION OF A VISIT OF

THE ONTARIO HISTORICAL SOCIETY

JUNE 2ND. 1904

con fannary care. The measurement was put up at the subjects of the control of th

FC3699 R1/3 D53 1964 P444



THIS MONUMENT
IS ERECTED BY THE INHABITANTS
OF AMHERSTBURG
IN MEMORY OF
THOMAS MCCARTAN, SAMUEL HOLMES,
EDWARD MILLER AND THOMAS SYMONDS,
OF H. M., 32ND REGT. OF FOOT,
AND OF THOMAS PARISH,
OF THE ST. THOMAS VOLUNTEER CAVALRY
WHO GLORIOUSLY FELL IN REPELLING
A BAND OF BRIGANDS
FROM PELEE ISLAND
ON THE THIRD DAY OF MARCH, MDCCCXXXVIII.
MONUMENT IN CHRIST GRURCH CEMETERY.



SOME CLD GUNS

These guns were mounted in front of the Amherstburg Municipal Builling in 1887, by a Citizens' Committee, in commemoration of the Queen Victoria Jubilee. The short gun is an Old Fort Malden gun, the other a Schooner Ann gun taken at Elliott's Point, on January 9th 1837.



THE NORTHWEST BASTION.


The Moat on the north side and the northwest Bastion of Fort Malden are in a splendid state of preservation. There was a sally-port located where the depression shows midway of the moat embankment.





BARRACKS.

This building was part of the Barracks at Fort Malden. Two other similar buildings, one of them a brick structure, completed the barrack-room accommodation. These were afterward used for Asylum purposes, 1866 to 1872. The structure shown stands at right angles with the Officers' Quarters. The other large frame building was moved in sections to Richmond street and fitted up as a modern livery barn.



AN OLD FORT BUILDING

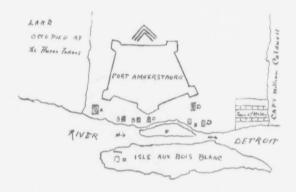
Officers' Quarters within The Fort enclosure, still in a very well preserved condition.

The Powder Magazine that stood close by this building has been torn down.

F



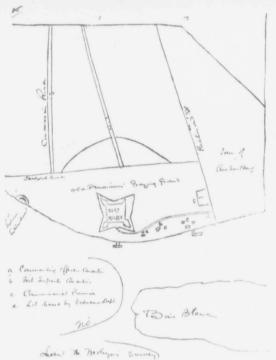
Plan, dated 1797, showing the site of the Military Post of Amherstburg and the land originally reserved for Government use. The unnumbered lot, north of the present Alma Street, was acquired in 1800 from the Indians and is marked on the several old plans as a well-defined old Indian Encampment.



Q.311-2 Colomae This Reems Fage 410"

## THE NEXT OLDEST MAP.

This Map would go to show that the first name given to the Fort was Amherstburg. The popular name, and from a very early date the official name, was Fort Malden.



This map is more modern and true to fact in the matter of locations,



BOIS BLANC LIGHTHOUSE ERECTED IN 1030






THE OLD ELLIOTT MANSION

Remains of the old building on the Elliott Farm, at the Point. The Headquarters of the Indian Department in 1812, from whence the distribution of presents to the Indians was made. Col. Elliott and Tecumseh were fast friends. The latter was invariably entertained at the Colonel's house on the occasions of his visits here. Tecumseh refused to sleep in this house but occupied a little stone building in the rear.



BOIS BLANC ISLAND BLOCK HOUSE

This view of the South Block House on Bois Blanc Park, shows the Bois Blanc Light House on Dominion Government property, erected in 1838. This light has been in the hands of the Hackett family from the time it was established in the days of Captain Hackett, whose sailing ship helped to transport the British troops to Penetanguishene.





AN OLD-TIME LANDMARK AT ELLIOTT'S POINT.



ALL THAT'S LEFT OF THE FLAG STAFF OF OLD FORT MALDEN.





THE NORTH BLOCK HOUSE.

This Block House was destroyed by fire about twenty-five years ago. The middle Block House, on the west side of Bois Blanc, was built into the residence and still stands.



THE TECUMSEH STONE

On Mr. Simon Fraser's lawn. It was from this stone the wily chief used to harangue his warriors. From it also he scored the retreating British General Proctor whom he deemed a coward for not awaiting the inevitable onset of the pursuing General Harrison.





THE CHURCH OF ENGLAND

The property upon which Christ church is built and the cemetery ground adjoining was given by the late Col.Wm Caldwell early in the nineteenth century. The western portion of the church was built in the year 1858, the brick was donated by Robert Reynolds, of Commissiral Department, the eastern addition and chancel, added in 1873 and the interior renovated in the year 1856. The oldest grave stone in the church yard was creeted to the memory of Alexander Duff, J. P., and bears the date of his death, June, 1809. In addition to the monument creeted by the citizens in this cemetery to the memory of the soldiers who fell on Pelec Island, there is a well preserved stone inscribed: "Sacretia to the memory of Captain William Mills, a native of Blyton, in Lincolnshire. England, who died at Amhersburg on the 10th of December, 1813, aged 52 years. A worthy man and a zealous citizen. This monument was erected by the desire of his affectionate brother." Many other military interments were made here, a fact referred to by Major John Richardson in his "War of 1812." It is said the north end of the cemetery, on Gore street, has from one to five graves deep, all Protestant denominations using it to bury their dead until the new cemetery was opened. Adjoining the cemetery on the east, and opposite Sinnece street, was the first Roman Catholic church and cemetery. This is a Crown Rectory and still receives the benefit of funds invested from the sale





ST. JOHN BAPTIST CHURCH.

Brock street, 1842. The first Roman Catholic Mission was established on Bois Blanc Island in 1742.




WESLEY CHURCH.

Corner of Richmond and Bathurst Sts. The original Methodist Church dates back to 1803.



ST. ANDREWS CHURCH.

Which recently celebrated its Three-Quarter Century.





One of the oldest School Buildings in Western Canada, from which many men holding prominent positions as Clergymen, Physicians, Lawyers, Teachers, Business Men and Mariners graduated.





PUBLIC SCHOOL, KING ST



SEPARATE SCHOOL, Between Richmond and Murray Sts.



PUBLIC SCHOOL, RICHMOND ST.





## CIVIC WATER-WORKS AND ELECTRIC LIGHT STATION

Occupying the site of the 'Old Red Queen's Warchouse," some of the foundation cribs of which remain. The dressed stone trimming at bottom of brick-work of water tower was taken from the Strong Box defence in the old Commissarial Building.



## MUNICIPAL BUILDING

Erected in 1885-6 Destroyed by fire, and rebuilt 1889. The original Town Hall and Market Square were on Dalhousic Street, at foot of Murray street. The lot was a gift to the citizens of Amherstburg from the Crown, including the Murray street dock property.





DOMINION GOVERNMENT BUILDING.

The present Post Office and Customs House, on corner of Dalhousie and Richmond Streets.

This site was formerly a part of the old Military Reserve.





VIEW OF BOIS BLANC ISLAND TO-DAY.

