


IMAGE EVALUATION TEST TARGET (MT-3)





CIHM/ICMH Microfiche Series.

0

CIHM/ICMH Collection de microfiches.



Canadian Institute for Historical Microreproductions / Institut canadian de microreproductions historiques

Technical and Bibliographic Notes/Notes techniques et bibliographiques

The institute has attempted to obtain the best original copy available for filming. Features of this copy which may be bibliographically unique, which may alter any of the images in the reproduction, or which may significantly change the usual method of filming, are checked below.

L'Institut a microfilmé le meilleur exemplaire qu'il lui a été possible de se procurer. Les détails de cet exemplaire qui sont peut-être uniques du point de vue bibliographique, qui peuvent modifier une image reproduite, ou qui peuvent exiger une modification dans la méthode normale de filmage sont indiqués ci-dessous.

Th to

The post of t film

Ori beg the sion oth firs sion

or

The TIN wh

Ma diff ent beg tgh req me

	Coloured covers/ Couverture de couleur	Coloured pages/ Pages de couleur
	Covers damaged/ Couverture endommagée	Pages damaged/ Pages endommagées
	Covers restored and/or laminated/ Couverture restaurée et/ou pelliculée	Pages restored and/or laminated/ Pages restaurées et/ou pelliculées
	Cover title missing/ Le titre de couverture manque	Pages discoloured, stained or foxed/ Pages décolorées, tachetées ou piquées
	Coloured.mape/ Cartes géographiques en couleur	Pages detached/ Pages détachées
	Coloured ink (i.e. other than blue or black)/ Encre de couleur (i.e. autre que bleue ou noire)	Showthrough/ Transparence
\checkmark	Coloured plates and/or illustrations/ Planches et/ou illustrations en couleur	Quality of print varies/ Qualité inégale de l'impression
	Bound with other material/ Relié avec d'autres documents	Includes supplementary material/ Comprend du matériel supplémentaire
\square	Tight binding may cause shadows or distortion along interior margin/	Only edition available/ Seule édition disponible
	La re liure serrée peut causer de l'ombre ou de la distortion le long de la marge intérieure Blank leaves added during restoration may appear within the text. Whenever possible, these have been omitted from filming/ il se peut que certaines pages blanches ajoutées lors d'une restauration apparaissent dans le texte, mais, lorsque cela était possible, ces pages n'ont pas été filmées.	Pages wholly or partially obscured by erreta slips, tissues, etc., have been refilmed to ensure the best possible image/ Les pages totalement ou partiellement obscurcies par un feuillet d'errata, une pelure, etc., ont été filmées à nouveau de façon à obtenir la meilleure image possible.
	Additional commenta:/	

Ce document est filmé au taux de réduction indiqué ci-dessous. 10X 22X 26X 30X 14X 18X 12X 16X 24X 20X

This item is filmed at the reduction ratio checked below/

The copy filmed here has been reproduced thanks to the generosity of:


Brock University St. Cetharines

The images appearing here are the best quality possible considering the condition and legibility of the original copy and in keeping with the filming contract specifications.

Original copies in printed paper covers are filmed beginning with the front cover and ending on the last page with a printed or illustrated impresaion, or the back cover when appropriate. All other original copies are filmed beginning on the first page with a printed or illustrated impression, and ending on the last page with a printed or illustrated impression.

The last recorded frame on each microfiche shall contain the symbol \longrightarrow (meaning "CON-TINUED"), or the symbol ∇ (meaning "END"), whichever applies.

Maps, plates, charts, etc., may be filmed at a different reduction ratios. Those too large to be entirely included in one exposure are filmed beginning in the upper left hand corner, left to right and top to bottom, as many frames as required. The following diagrams illustrate the method:



L'exemplaire filmé fut reproduit grâce à la générosité de:

Brock University St. Catharines

Les images suivantes ont été reproduites avec le plus grand soin, compte tenu de la condition et de la netteté de l'exemplaire filmé, et en conformité avec les conditions du contrat de filmage.

Les exemplaires originaux dont la couverture en papier est imprimée sont filmés en commençant par le premier plat et en terminant soit par la dernière page qui comporte une empreinte d'Impression ou d'Illustration, soit par le second plat, selon le cas. Tous les autres exemplaires originaux sont filmés en commençant par la première page qui comporte une empreinte d'impression ou d'Illustration et en terminant par la dernière page qui comporte une telle empreinte.

Un des symboles suivants apparaître sur la dernière image de chaque microfiche, selon le cas: le symbole — signifie "A SUIVRE", le symbole V signifie "FIN".

Les cartes, planches, tableaux, etc., peuvent être filmés à des taux de réduction différents. Lorsque le document est trop grand pour être reproduit en un seul cliché, il est filmé à partir de l'angle supérieur gauche, de gauche à droite, et de haut en bas, en prenant le nombre d'Images nécessaire. Les diagrammes suivants illustrent la méthode.



1	2	3
4	5	6

du du odifier une mage

rrata 10

pelure, 1 à

32X



THE FALLS OF NIAGARA:

BEING

A COMPLETE GUIDE TO ALL THE POINTS OF INTEREST AROUND AND IN THE IMMEDIATE NEIGHBOURHOOD OF THE GREAT CATARACT.

WITH

VIEWS TAKEN FROM SKETCHES BY WASHINGTON FRIEND, ESQ., AND FROM PHOTOGRAPHS.

T. NELSON AND SONS, 42 BLEECKER STREET, NEW YORK.

TORONTO: JAMES CAMPBELL AND SON.



INDEX.

ABBOT, FRANCIS, THE HERM	IT OF THE	ALLS.		•••	21	CHAPIN ISLAND,		••	••	••	9
AMERICAN FALL, SIZE OF,			••		10	CHIPPEWA		••	••	••	23
AMERICAN FALL, NIEW FROM					10	CLIFTON HOUSE.		••	••		17
AMERICAN FALL, CANADIAN					17	DEVIL'S HOLE,		••	••	••	30
					-9					••	6
BATH ISLAND,					18			••	••	••	10
-					30			••	••	••	18
BATTLE OF CHIPPEWA,						GOAT OR IRIS ISLAND, HEAD			••	••	23
DIDDANO GARRANO, TT					32	GRAND ISLAND,			••		32
Ban On Noon,	•••		••			GULL ISLAND,				••	16
	• ••					HERMIT'S CASCADE,				••	23
BLOODY RUN,			••		7	HERMIT OF THE FALLS,					21
BRIDGE OVER THE RAPIDS,					27	HORSE-SHOE FALL,					13
BRIDGE, NEW SUSPENSION,				••		HORSE-SHOE FALL, FROM BE					22
BRIDGE, NIAGARA SUSPENSI		••	••	••							7
BROCK'S MONUMENT,	• • • •		••	••		HOTELS,					33
BUFFALO,	•• ••	••	••	••			•• ••				31
BURNING SPRING,	•• ••	••	••	••			•• ••				19
CAROLINE, BURNING OF THI	٤,	••	••	••			•• ••		••		10
CAVE OF THE WINDS,		••	••	••			•• ••		••		00
CENTRE FALL,		••	••	••	19	LUNDY'S LANE BATTLE GROU	UND,	••	••	••	

(17)

INDEX.

announced the state and an announced

MAID OF THE MIST,		••		••		13	QUEENSTON,				
MASSASAUGA, FORT,		••			••	32	RAILROAD, ERIE AND ONT				
MINERAL SPRINGS,		••			••	30	RAILROAD, BUFFALO, NIA	GARA FA	LLS, AND	LEWISTO	N,
MOSS ISLAND,	••	••	••	••	••	23	SAM PATCH'S LEAPS,				
MUSEUM,			••	••	••	16	SOHLOSSER, FORT,				
NAVY ISLAND,	••		••	••	••	33	SOLAR BOW,				
NIAGARA FALLS, SIZ	E OF,	•	••	••	••	5, 10	STATISTICS,	••			
MIAGARA FALLS, DIS	COVERS	or,		••	••	6	TABLE ROCK,			••	
NIAGARA FALLS FRO	M POIN	T VIEW	γ,	••	••	9	TERRAPIN TOWER,				
NIAGARA, FORT,				••	••	32	THREE SISTERS,				
NIAGARA RIVER ABO	VE THE	FALL	3,		••	32	TONAWANDA,			••	
NIAGARA RIVER BEL	OW THE	FALL	8,	••	••	17	WATERLOO VILLAGE,			••	
NIAGARA BY MOONLI	онт,		••			25	WHIRLPOOL, THE,	••			
NIAGARA IN WINTER	,	••		••		24	WHITE CANOE-LEGEND,				
NIAGARA TOWN,					••	81					
BJECTS OF INTERES	IN NE	IGHBO	URHO	OD,	••	26	GEOLOGY OF NIAGARA.			• •	
PROSPECT HOUSE,			••		•••	14	DESCRIPTIVE PIECES.				

.

.

THE F wondc and th known covery thither cst sole adore t exhibit stapen In t travell the Fa to the

iv

9. 2

INTRODUCTION.

THE Falls of Niagara may justly be classed among the wonders of the world. They are the pride of America, and their grandeur, magnitude, and magnificence are well known to all the civilized world. Kver since the discovery of this wonderful cataract, millions have flocked thither from all countries to gaze with feelings of the deepest solemnity on the tumultuous fall of waters, and to adore the power and majesty of the Almighty as these are exhibited and realized amid the sublime scenery of this stupendous waterfall.

In the following pages we shall attempt to guide the traveller to the various points whence the finest views of the Falls may be obtained, and, thereafter, conduct him to the spots of peculiar interest in their neighbourhood. The great lakes of North America—Superior, Michigan, Huron, and Erie—pour the flood of their accumulated waters into Lake Ontario through a channel of about 36 miles in length. This channel is named the Niagara River, and is part of the boundary between Canada and the State of New York. Twenty-two miles below its commencement at Lake Erie occur the famous Falls of Niagara. These Falls are divided into two by Iris or Goat Island. The American Falls are 900 feet wide, by 164 feet high. The Horse-Shoe or Canadian Fall is 2000 feet wide, and 153 feet high. The origin of the name is uncertain, but it is supposed to be of Iroquois extraction, and to signify the "Thunder of Waters." The roar of the Falls is sometimes heard at a great dis-

.. 17 ON, 81

20 82

.. 19 .. 6 .. 11 .. 20 .. 15

.. 32

.. 80

.. 25

. 84

tance, but of course it is constantly modified by the direction and strength of the wind. Over this magnificent precipice the irresistible tide rushes at the rate of 100 million tons of water every hour! It is computed that the precipice is worn away by the friction of the water at the rate of about one foot a year, and it is believed that the Falls have gradually receded from Queenston, seven miles below, to their present position. The river above the Falls is studded with islands of all sizes, amounting to 37 in number. The width of the stream varies from several hundred yards to three miles. At the Falls it is about three-quarters of a mile wide. The total descent from Lake Erie to Ontario is 334 feet. So much for statistics.

The Falls of Niagara were first seen by a white man nearly two hundred years ago. *Father Hennepin*, a French Jesuit missionary, first saw them when on an expedition of discovery in the year 1678.

The spots of interest to be visited, besides the great Fall itself, are :--The ground where the memorable Battle of Lundy's Lane was fought; the Whirlpool below the Falls; the Suspension Bridges; the Devil's Hole and the Bloody Run; the Queenston Heights, General Brock's Monument. Burning Spring, &c. We think it right to say that the Engravings with which our work is embellished may be depended on as being minutely correct, the most of them having been copied from photographs, and others taken from drawings made on the spot by Washington Friend, Esq., whose beautiful and cleverly executed Panorama of American Scenery is so well known to the public.

Let us suppose, then, reader, that you have reached the Falls on the American side; that you have just alighted from the train in the Village of the Falls, and the thunder of Niagara is sounding in your ears. It were superfluous to give you minute directions how to proceed. Follow the crowd, and you cannot go wrong; there are also numerous ready and efficient guides, and, were these lacking, the roar of the great cataract would of itself be sufficient.

The Village of the Falls, through which you pass, lies on the east side of the river, in the immediate vicinity of the grand cataract, 22 miles by rail from the city of Buffalo on Lake Erie, and 300 by rail from Albany. Being a fashionable place of resort during summer and

autur spects to soj chief Hotel house The Street parlo 60. w Rapid consid Conve all par linger past t the ri

> Hen to awa ing on bridge

(17)

avings with nded on as having been on drawings Esq., whose f American

ave reached u have just e Falls, and ars. It were w to proceed. g; there are l, were these l of itself be

te vicinity of the city of com Albany. summer and autumn, the Hotels at this village are excellent in all respects, and most agreeable abodes for those who intend to sojourn for a time within sound of the Falls. The chief of them are the Cataract House, the International Hotel, Spencer House (opposite Depôt); three magnificent houses, in which every comfort is combined with elegance. The Cataract House is situated at the head of Main Street, overlooking the American Rapids. From the parlours of this famous hotel, one of which is 40 feet by 60, with a 22 feet ceiling, a fine view is had of the Rapids, Goat Island, the Bridge, and the Canada shores. considered among the principal features of Niagara. Conveyances may be had from any of the above hotels to all parts of Niagara. But we are too near the Falls to linger here. Pushing forward down the street leading past the hotels just mentioned, we come into full view of the river at the point where it is spanned by the

CAST-IRON BRIDGE OVER THE RAPIDS.

Here the first perceptions of power and grandeur begin to awaken in our minds. The noble river is seen hurrying on towards its final leap; and, as we stand upon the bridge looking down upon the gushing flood of water, that (17)

seems as if it would sweep away our frail standingground and hurl us over the dread precipice whose rounded edge is but a few yards further down, we begin,



THE RAPIDS ABOVE THE FALLS.

though feebly as yet, to realize the immensity of this farfamed cataract. This is the finest point of view from

which to observe the *Rapids above the Falls*. The fall of the river from the head of the rapids (a mile above the Falls) to the edge of the precipice is nearly 60 feet; and the tumultuous madness of the waters, hurling and foaming in wayward billows and breakers down this descent, as if fretting with impatience, is a fine contrast to the uniform magnificent sweep with which at length they gush into the thundering flood below.

At the other end of the bridge, as seen in our Engraving, is Bath Island, connected with Iris or Goat Island by another bridge; and beyond Goat Island there are a few scattered rocks, which are connected with it by means of a third bridge. These rocks lie on the very brink of the precipice, between the American Falls and the Horse-Shoe Fall, and on them stands a tower named the Terrapin Tower, which commands a magnificent view of Niagara. But there are finer points of view than this. Moreover, we shall afterwards have to conduct our reader to various points of great interest on and around these islands, which, however, no one will feel disposed to visit until he has given his undivided attention to the wonderful Falls from the most striking points of view. We therefore recommend him not to cross over to Goat Island in the first instance, but, after having stood upon the bridge over the rapids above described, retrace his steps and hasten down the banks of the river a few hundred yards, to a spot named *Point View*.

Before proceeding thither, however, we may say a word or two in reference to the bridge we are about to leave. The elegant and substantial structure that now spans the river at this point, was erected by the Messrs. Porter, the proprietors of Goat Island. It is made of iron, on the plan of Whipple's iron-arched bridge, and is 360 feet long, having 4 arches of 90 feet span each. The width is 27 feet, embracing a double carriage-way of 161 feet, and two foot-paths of 51 feet each, with iron railings. All the materials used in its construction are of the best quality, and the strength of all the parts is much beyond what is considered necessary.

Visitors may cross and recross this bridge as often as they wish for 50 cents per day, or for one dollar for the whole season.

The first bridge that was thrown over these turbulent waters was constructed at the head of Goat Island in 1817. It was carried away by ice in the following spring, and was succeeded by another, which was built in 1818,

after having e described, of the river View.


y say a word ut to leave. ow spans the ssrs. Porter, of iron, on d is 360 feet The width of 163 feet, on railings. of the best nuch beyond

as often as llar for the

se turbulent t Island in ving spring, ilt in 1818,



NIAGARA FALLS FROM POINT PROSPECT



on the site of the present structure. The difficulties attending its construction were overcome in the following manner :-- A massive abutment of timber was built at the water's edge, from which were projected enormously long and heavy beams of timber. These beams were secured on the land side by heavy loads of stone, and their outer ends were rendered steady by means of stilts or legs let down from them and thrust into the bottom of the river. A platform was thrown over this projection, along which heavy masses of stone were carried and dropped into the river. This operation was continued until the heap appeared above water, and then a strong frame-work of timber, filled solidly with stone, was built upon it. To this pier the first permanent portion of the bridge was fixed, and then, commencing from the extremity, beams were run out and a second pier similarly formed, and so on till the bridge was completed. It was built by the Messrs. Porter-extensive proprietors in this neighbourhood-and was repaired in 1839 and again in 1849.

In the former year one of the workmen, named Chapin, fell from the bridge into the river; fortunately the current carried him to the first of the two small islets below. He was rescued from his perilous position by Mr. J. R. Robinson, who has more than once bravely rescued fellow-creatures from this dangerous river; and the island was named after him—Chapin Island.

9

In July 1853 another accident occurred near this point. Two Germans took a boat, and set out for a pleasure sail on the river above the Falls. Nothing more was heard of them until next morning, when one of them, named Joseph Avery, was observed clinging to a log sticking in the midst of the rapids, near the bridge between Bath Island and the mainland. Thousands of people assembled to render the poor man assistance, and during the day various attempts were made to resue him from his perilous position, but without success. At length a boat was lowered down the rapids toward the log to which he clung. It neared him, and he attempted to spring towards it; but his strength was gone, and he fell into the stream. In another moment he was swept over the Falls. His body was never found.

NIAGARA FALLS FROM POINT VIEW.

This is indeed a sight worth coming many hundred miles to see. Walking through the Grove, we emerge

(17)

upon the Point in front of an establishment where thousands of visitors are photographed annually in connection with the Falls. Here, at one wide sweep, we behold Niagara stretching from the American to the Canadian side in magnificent perspective. Just at our feet the smooth deep masses of the American Falls undulate convulsively as they hurl over the precipice, and dash, in a never-ending succession of what we may term passionate bursts, upon the rugged rocks beneath. Beyond, and a little to the left, is Goat Island, richly clothed with trees, its drooping end seeming as if it too were plunging, like the mighty river, into the seething abyss. Just off the Point is seen the Terrapin Tower, and right in front of us is the great Horse-Shoe Fall, uttering its deep, deafening roar of endless melody, as it plunges majestically into that curdling sea, from which the white cloud of mist rises high in air and partially conceals the background of Canada from view. Far down in the river below, the ferry-boats are seen dancing on the angry waters. It is a solemnizing prospect, and we should suppose that few could gaze upon it for the first time without feeling that they had attained to a higher conception of the awful power and might of the

Eternal. This point was the last residence of Francis Abbot, the young Hermit of Niagara.

The American Fall, on the brink of which we stand, is 164 feet in perpendicular height, and 660 feet wide from the mainland to *Luna* Island. The smaller Fall, betweeu Luna and Goat Island, is 100 feet wide. Within a short distance of the spot where we stand is the

FERRY-HOUSE.

Here there is a curious inclined plane, down which we descend in cars, which are worked by means of a water wheel and a rope; there is also a stair connected with this, at the foot of which the ferry-boat waits to convey us over to the Canadian side, whither we intend to proceed, because one of the finest views of Niagara is had from *Table Rock*. Ten minutes will suffice to convey us over, and the passage is quite safe. The charge is 25 cents; but before going, let us hasten to the foot of the *American Falls*, and view them *from below*.

Mr. Charles Dickens, writing of this scene, says: "The bank is very steep, and was slippery with rain and half-melted ice. I hardly know how I got down, but I was soon at the bottom, and, climbing with two English

10

(17)

ce of Francis

h we stand, is eet wide from Fall, between Vithin a short

own which we ins of a water nnected with aits to convey intend to proiagars is had to convey us charge is 25 ne foot of the

scene, says : with rain and down, but I two English



AMERICAN FALLS.



officers, who were crossing and had joined me, over some broken rocks, deafened by the noise, half-blinded by the spray, and wet to the skin, we were at the foot of the American Fall. I could see an immense torrent of water tearing headlong down from some great height, but had no idea of shape or situation, or anything but vague immensity."

Seating ourselves in the ferry-boat, we are soon dancing on the agitated waters, and gazing in profound silence and admiration at the Falls, which from this point of view are seen to great advantage. A few minutes, and we are standing on the soil of Canada. Here carriages are ready to convey us to Table Rock, little more than a mile distant. Clifton House, not far from the landing, and several other objects of interest, claim our attention; but we are too full of the Great Cataract just now to turn aside, and as we shall pass this way again in descending the river, we will hasten on to behold the sublime view of Niagara from Table Rock.

TABLE ROCK.

In alluding to this view, the graphic writer above quoted says :--- "It was not till I came on Table Rock, (17) and looked ou the fall of bright green water, that it came upon me in its full might and majesty. The Niagara was for ever stamped upon my heart, an image of beauty, to remain there, changeless and indelible, until its pulses cease to beat for ever.

"Oh, how the strife and trouble of daily life receded from my view and lessened in the distance, during the ten memorable days we passed on that enchanted ground ! What voices spoke from out the thundering water ! what faces, faded from the earth, looked out upon me from its gleaming depths ! what heavenly promise glistened in those angels' tears, the drops of many hues, that showered around, and twined themselves about the gorgeous arches which the changing rainbows made ! . . . To wander to and fro all day, and see the cataract from all points of view ; to stand upon the edge of the great Horse-Shoe Fall, marking the hurried water gathering strength as it approached the verge, yet seeming, too, to pause before it shot into the gulf below ; to gaze from the river's level up at the torrent as it came streaming down ; to climb the neighbouring heights and watch it through the trees, and see the wreathing water in the rapids hurrying on to take its fearful plunge : to linger in the shadow of the

solemn rocks three miles below, watching the river as, stirred by no visible cause, it heaved and eddied, and awoke the echoes, being troubled yet, far down beneath the surface, by its giant leap; to have Niagara before me, lighted by the sun and by the moon, red in the day's decline and gray as evening slowly fell upon it; to look upon it every day, and wake up in the night and hear its ceaseless voice: this was enough.


"I think in every quiet season now, Still do those waters roll and leap, and roar and tumble all day long; still are the rainbows spanning them a hundred feet below; still, when the sun is on them, do they shine and glow like molten gold; still, when the day is gloomy, do they fall like snow, or seem to crumble away like the front of a great chalk cliff, or roll down the rock like dense white smoke. But always does the mighty stream appear to die as it comes down, and always from its unfathomable grave arises that tremendous ghost of spray and mist which is never laid; which has haunted this place with the same dread solemnity since darkness brooded on the deep, and that first flood before the Deluge—light—came rushing on creation at the word of God."

But no words, however appropriate—no combination of ideas, however felicitous, can do justice to Niagara; and those who are wending their way thither will need no description : yet it is satisfactory to know the feelings and thoughts of those who have gone before us.

Table Rock is no longer the extensive platform that it once was, large portions of it having fallen from time to time. It overhangs the terrible caldron close to the Horse-Shoe Fall, and the view from it. as already described. is most sublime. In 1818, a mass of 160 feet long and 40 feet wide broke off and fell into the boiling flood; and in 1828 three immense masses fell with a shock like an earthquake. Again, in 1829, another fragment fell, and in 1850 a portion of about 200 feet in length and 100 feet thick. On one of those occasions, some forty or fifty persons had been standing on the rock a few minutes before it fell ! The work of demolition still goes on, for another portion of Table Rock fell in 1857. In 1867, a large crack or seam having formed around it near the road, it was deemed unsafe, and the Canadian Government caused it to be blasted away, and now all that remains of the once famous Table Rock is a huge mass of rock at the edge of the river below the bank.

no combination ice to Niagara; aither will need now the feelings ore us.

platform that it en from time to on close to the ready described. feet long and 40 ng flood; and in ck like an earthent fell, and in th and 100 feet orty or fifty perminutes before on, for another a 1867, a large hear the road, it ernment caused remains of the of rock at the



HORSE SHOE FALL.



THE MAID OF THE MIST.

At one time a little steamer was wont to start from the landing, close to the Suspension Bridge, two miles below Niagara, and, ascending the river, passed the American Falls, and penetrated boldly into the dense cloud of mist close to the foot of the Horse-Shoe Fall. The spectator standing on the verge of Table Rock, and looking down, might then have seen the little steamer baffling with the stormy waters. So completely was she enveloped in the mist, that waterproof garments were provided for those who chose to remain on her deck. The steamer was built expressly for this brief voyage, and is an excellent boat of 170 tons burden, with an engine of above 100 horse-power.

The owners of this little steamer having found her an unprofitable speculation, she was sold to a Montreal firm with the condition that she should be safely navigated through the rapids and the whirlpool (see p. 30). This dangerous experiment was undertaken by J. R. Robinson, with but two assistants. The danger was considered so great that the brave men who undertook it could not get any office to insure their lives for a cent. It was, however, accomplished in safety, with no other injury to the vessel than the falling of her funnel on the deck, which occurred just before entering the whirlpool, at the river's narrowest point, where it is estimated that the torrent rushes at a speed of twenty-five miles an hour. It was a wonderful feat of navigation, and created intense excitement for miles around.

THE HORSE-SHOE FALL.

The view here is awfully grand. As we gaze upwards at the frowning cliff that seems tottering to its fall, and pass under the thick curtain of water—so near that it seems as if we could touch it—and hear the hissing spray, and are stunned by the deafening roar that issues from the misty vortex at our feet, an indescribable feeling of awe steals over us, and we are more than ever impressed with the tremendous magnificence of Niagara. Behind our narrow footpath the precipice of the Horse-Shoe Fall rises perpendicularly to a height of 90 feet; at our feet the cliff descends about 70 feet into a turmoil of bursting foam; in front is the liquid curtain which, though ever passing onward, never unveils this wildest of Nature's caverns.

(17)



VIEW BELOW TABLE BOCK.

We do not run much danger in going under the Falls if we are moderately careful, and hundreds of ladies do so every year. But accidents have happened more than once to reckless travellers. To the nervous and the timid we would say, Go under the Falls by all means, and fear not. To the daring and the bold we would say, Go, but be ware. At the same time it is right to mention that portions of Table Rock are still expected to fall every year, so that those who go under the Falls must run the risk of this.

The volume of water that gushes over the Horse-Shoe Fall is enormous. It is estimated that the sheet is fully 20 feet thick in the centre, an estimate which was corroborated in a singular manner in 1829. A ship named the *Detroit*, having been condemned, was bought and sent over the Falls. On board were put a live bear, a deer, a buffalo, and several smaller animals. The vessel was almost knocked to pieces in the rapids, but a large portion of her hull went over entire. She drew 18 feet water, but did not strike the cliff as she took the awful plunge.


PROSPECT HOUSE

Stands in the rear of Table Rock. The view from the summit of this building is magnificent.

(17)

der the Falls of ladies do ed more than and the timid ans, and fear y, Go, but bethat portions year, so that risk of this. e Horse-Shoe sheet is fully ch was corroship named bought and a live bear, a The vessel s, but a large drew 18 feet ok the awful

iew from the



THREE SISTERS & COAT ISLAND FROM GANADA SIDE



A few hundred yards above Prospect House there is a point from which we obtain a fine view of the rapids and the islands named

THE THREE SISTERS.

They are seen in the distance lying close together at the head of Goat Island. These hitherto inaccessible islands are now connected by substantial foot bridges, from which the grandest view of the rapids is to be obtained.

From one of these Sisters a gentleman named Allen was rescued by the gallant Mr. J. R. Robinson in the summer of 1841. Mr. Allen had started alone in his boat for the village of Chippewa, and in the middle of the river broke one of his cars. Being unable to gain the shore, he endeavoured with the remaining car to steer for the head of Goat Island, but the rapid current swept him past this point. As he approached the outer island of the Three Sisters, he steered with the cool energy of despair toward it and leaped ashore, while his boat sprang like a lightening flash down the rapid and over the Horse-Shoe Fall. For two days Mr. Allen remained on the island, and then, fortunately, succeeded in making a fire with some matches he happened to have in his pocket.



Crowds of people assembled to assist in and witness the rescue, which was accomplished by Robinson, who, having managed to pass a rope from island to island, reached him with a skiff.

(17)

Another narrow escape was made here by a father and son in the year 1850. The son, a boy of ten years of age. was paddling his father-who was drunk at the timeover to their home on Grand Island. The father was unable to guide the frail canoe, which was carried into the rapids, and descended with fearful rapidity towards the Falls. The wretched father could do nothing to save himself; but the gallant boy struggled with the energy of a hero, and succeeded in forcing the canoe between Goat Island and the Three Sisters. Here they were in imminent danger of passing over the little cascade between these Islands, but, providentially, as they neared it a wave upset the canoe and left them struggling in the water. The place was shallow, the boy gained a footing, and seizing his father by the collar, dragged him to the shore, where hundreds of anxious spectators received them with shouts of joy.

Gull Island is a small island just above the Horse-Shoe Fall. It has never been trodden by man.

About two miles higher up the river is

THE BURNING SPRING.

This curious spring is very interesting. The water, (17)

being charged with sulphuretted hydrogen gas, takes fire when a light is applied to it, and burns with a pale bluish flame.

The Battle cf Chippewa was fought in this neighbourhood on the 5th July 1814.

In order to gratify the visitor's natural desire to see Niagara from the most striking points of view, we have hurried him somewhat abruptly to the Canada side. We will now retrace our steps to the ferry, and crossing over, visit Goat Island and its neighbourhood.

The first object that claims our attention as we return down the left bank of the river is

THE MUSEUM,

Which stands at the top of the bank near to Table Rock, and is well worth visiting. It is arranged so as to represent a forest scene, and contains a fine collection of birds, beasts, and fishes, besides a camera-obscura. Charge for admission, 25 cents.

A short distance below this house a terrible accident occurred in 1844. A lady named Miss Martha K. Rugg fell over the bank, and descending a depth of 115 feet, was dashed on the sharp rocks below. She was

takes fire th a pale

eighbour-

re to see , we have side. We sing over,

ve return

ble Rock, to repreof birds, harge for

e accident artha K. th of 115 She was



NIAGANA RIVER BELOW THE FALLS



alive when picked up, but expired a few hours afterwards.

Our Engraving of the

AMERICAN FALLS

Exhibits the view as seen from the Canadian side directly opposite. Behind the Falls are seen the splendid American Hotels, the Cataract House, the International, &c., with the woods extending towards Point View. On the right are the Centre Fall and the wooden stairs leading to the Cave of the Winds.

From this position we have also a fine prospect of

NIAGARA RIVER BELOW THE FALLS.

Our Engraving, taken from a photograph, gives an excellent and correct representation of this view. The swollen and agitated stream hurries onward, after its mighty leap, between steep cliffs, clothed on the summit with wood. On the left of the Picture we see the road winding along the top of the bank towards the splendid hotel named Clifton House; groups of pilgrims to the shrine of the mighty Cataract of the West enliven the scene; and perchance the ferry-boat shoots out from its moorings as we pass, and dances like a cork upon the troubled waters.

A walk of about half an hour along the bank of the river brings us to *Clifton House*, a magnificent hotel, in the immediate vicinity of which is the ground where the *Battle of Landy Lane* was fought. It occupies a commanding position on the top of the bank, at a short distance from the Ferry Landing-Place. The view of the American and Horse-Shoe Falls from this hotel is exceedingly fine, and the accommodation is excellent. The gardens around it are a great improvement, and it has concert rooms and large public saloons. The Erie and Ontario Railroad, which passes close to it, connects at Chippewa, a village about three miles up the river, with the steamer to Buffalo, and runs down the river to the village of Niagara, at its mouth, whence the Lake Ontario steamers convey passengers to the River St. Lawrence.

Having thus cast a rapid glance at the salient points on the Canada side, we may either continue our walk for a mile further, to the Snspension Bridge, or recross the Ferry to inspect the Falls more narrowly. Choosing the latter course, we cross in the boat, re-ascend the inclined-plane railway, hurry through the Grove, and cross the bridge to—

(17)

BATH ISLAND.

Here was a bathing establishment, but it is not now in operation. Here may be purchased any amount of Indian curiosities. The largest paper-mill in the United States is on this island. It belongs to L. C. Woodruff, of Buffalo. A little higher up are two smaller islets named *Ship* and *Brig* Islands. The former is also named *Lovers' Retreat*, and was connected with Bath Island by a slender bridge, which was washed away by ice and high water. Looking down the river, we see several small islets, most of which are more or less connected with thrilling incidents of danger, escape, or death; for graphic details of which we refer the traveller to the guides, who are learned in local tradition.

Crossing the bridge at the other end of Bath Island, we reach

GOAT OR IRIS ISLAND

This island is half a mile long, by a quarter broad, and contains about 70 acres. It divides the Falls, is 330 yards wide, and is heavily wooded. In 1770 a man of the name of Stedman placed some goats here to pasture:

hence the name. Its other name, Iris, is derived from the number of beautiful rainbows that are so frequently seen near it. It is the property of the Porter family, and to them the public are indebted for the facilities which are afforded them in visiting the Falls. Goat Island was visited long before the bridges were constructed, but the visitors were not numerons, the risk being very great. The dates 1771, 1772, 1779, under the names of several strangers, were found cut in a beechtree near the Horse-Shoe Fall.

Three paths diverge from the house on your left, in which Indian curiosities are sold; the one to the left leads to the head of the island; the centre road cuts right across it; and that on the right conducts to the Falls. Let us follow the last mentioned through the trees that line the margin of the rapids. In a few minutes we reach a spot named *Hog's Back*, from which we have a good view of the Central and American Falls and the river below, rushing on as if in exultation after its terrific leap. Dr. Hungerford of West Troy was killed just under this point in 1839, by the falling of a portion of the cliff.

Three Profiles, formed by the Falls in this neighbour-

18

(17)

om tly ly, ies oat on-isk the chin eft ıts he he ew ch lls er 8.8 8 r.



NIAGARA RIVER LOOKING TOWARDS LAKE ONTARIO.



hood, are pointed out, but they exist chiefly in the imagination !

That small island to our right, on the verge of the Falls, is

LUNA ISLAND;

So called because it is the best point from which to view the beautiful *lunar bow*. A narrow bridge connects this island with Goat Island.

The *lunar bow* is only seen for a short time in the month, when the moon is full and sufficiently high in the heavens.

The solar bow is always visible when the sun shines on the Falls.

It is said by some that Luna Island trembles; which is not improbable.

A very melancholy accident occurred at the northern extremity of this island in the year 1849. The family of Mr. Deforest of Buffalo visited the Falls on the 21st June of that year, along with a young man named Charles Addington. They were about to leave this island when Mr. Addington playfully seized Annette, the little daughter of Mr. Deforest, in his arms, and held her over the edge of the bank, exclaiming, "I am going to

throw you in." A sudden impulse of fear caused the child to bound from his grasp and fall into the rushing stream. With a loud cry of horror the young man sprang in to save her, and ere the stricken parents could utter a cry, they both went over the Falls! The next day the mangled remains of the child were discovered in the Cave of the Winds, but Addington's body was not found for several days afterwards.

THE CENTRE FALL,

Over which we pass in our return to Goat Island, although a mere ribbon of white water when seen from a short distance in contrast with the Great Falls, is by no means unworthy of notice. It is 100 feet wide, and is a very graceful sheet of water. Proceeding along the road a short distance, we come to

BIDDLE'S STAIRS.

These were erected in 1829 by Mr. Biddle, president of the United States Bank, for the purpose of enabling visitors to descend the perpendicular precipice. The stairs are firmly secured to the cliff, and are said to be quite safe. They are 80 feet high. The total descent from the top of the bank to the bottom is 185 feet.

(17)

Between this point and the Centre Fall is the spot where the celebrated Sam Patch made his famous leaps. Sam made two leaps in 1829. A long ladder was placed at the foot of the rock and fastened with ropes in such a manner that the top projected over the water. A platform was then laid from the top of the ladder to the edge of the bank above. Hundreds of thousands of spectators crowded every point within sight of the place on both shores, eager to behold the extraordinary spectacle of a man "jumping over the Falls." Sam walked along the giddy platform, made his bow, and went down, feet first, 97 feet into the river.

Not content with this achievement, Sam Patch afterwards made a higher leap at the Genesee Falls. Again, at the same place, he made another jump, from the height of 125 feet! That was his last. The poor fellow never rose again, and his body has never been found.

It is frequently asked by visitors where the intrepid Blondin crossed the river on his rope. In 1859 his rope was stretched from bank to bank about one mile below the Falls. The length of rope at this place was about 1200 feet. In 1860 he removed his rope to a point about 200 feet below the Old Suspension Bridge. The width here was 900 feet. It was at this point he performed his wonderful feats before the Prince of Wales. Since then two persons, Favini and Harry Leslie, have performed similar feats.

Before descending Biddle's Stairs, let us pass on until we reach the extremity of the island, and cross the bridge to the

TERRAPIN TOWER.

This tower occupies a singular and awful position. A few scattered masses of rock lie on the very brink of the Great Fall, seeming as if unable to maintain their position against the tremendous rush of water. Upon these rocks the tower is built! It was erected in 1833 by Judge Porter; and from the summit we obtain the most magnificent view that can be conceived—the rapids above rolling tumultuously towards you—the green water of the mighty Falls at your feet—below you the hissing caldron of spray, and the river with its steep banks beyond—in fact, the whole range of the Falls themselves, and the world of raging waters around them, are seen from this commanding point of view. The tower is 45 feet high.

The bridge leading to this tower is usually wet with



TERRAPIN TOWER & HORSE SHOE FALL FROM GOAT ISLAND



spray, so that we must be careful in crossing. In 1852 a gentleman fell from this bridge, and was carried to the edge of the Fall; fortunately he stuck between two rocks, and was rescued by two Americans, who threw lines towards him, which he fastened round his body, and was thus drawn ashore.

A timber formerly projecting over the dread abyas was the usual evening promenade of the eccentric Francis Abbot. In 1852 two enormous pieces of the precipice here, reaching from the top to the bottom, broke off and fell with a crash like thunder.

While gazing at the sublime sight here, and taking in at a single sweep the whole scene of the glorious Falls of Niagara, let us pause a while and reflect upon the sad fate of

FRANCIS ABBOT,

THE HERMIT OF THE FALLS.

In the month of June 1829 a tall, gentlemanly, but haggard-looking young man, made his appearance at the village of the Falls. He brought with him a large portfolio and several books and musical instruments. For a few weeks he paid daily and nightly visits to the most interesting points of Niagara, and at length became so fascinated with the beauty and sublimity of the scene, that he resolved to take up his abode there altogether ! No one knew whence the young stranger came. Those who conversed with him asserted that he was talented and engaging in his manners and address; but he was not communicative, and shunned the company of man. At the end of a few weeks he applied for permission to build for himself a cottage on one of the Three Sisters: but circumstances preventing this, he took up his residence in an old cottage on Goat Island. Here the young hermit spent his days and nights in solitary contemplation of the great cataract; and when winter came, the dwellers on the mainland saw the twinkle of his wood fire, and listened wonderingly to the sweet tones of music that floated over the troubled waters and mingled with the thunder of the Falls.

This wonderful recluse seemed never to rest. At all hours of day and night he might be seen wandering round the object of his adoration. Not content with gazing at the rapids, he regularly bathed in the turbulent waters, and the bathing-place of Francis Abbot is still pointed out to visitors. At the Terrapin Bridge there is a single beam of timber which projected its tremulous

(17)

eud about ten feet over the roaring flood. Along this the hermit was in the habit of walking. He did so without the smallest sign of fear—with a firm, bold step, proceeding to the very end, turning on his heel and walking back again. One day in June 1831 he went to bathe in the river below the Falls. Not long afterwards his clothes were found still lying on the bank, but Francis Abbot was gone. The waters which he had so recklessly dared had claimed him as their own at last. His body was found ten days afterwards at the mouth of the river, whence it was conveyed to Niagara and buried close to the thundering Fall he loved so well.

Returning to Biddle's Stairs, let us descend, and taking the road to the left, go view the

HORSE-SHOE FALL FROM BELOW GOAT ISLAND.

The sight is terrific. The frowning cliff seems about to fall on us, and we are stunned by the roar of the water as it falls headlong on the broken rocks, bursts into white foam, and re-ascends in clouds of spray. Terrapin Bridge and Tower, now diminished by distance, seem about to be swept over the Fall, above the edge of which we see the trees of Canada. Portions of the rock fall here occasionally, so that the passage is not altogether unattended with danger.

a

pi It

ne

b

di

in

ro

m

an

the M na

Al

rea

Al

Po

Returning to the foot of the stairs, we follow the road to the right until we reach the famous

CAVE OF THE WINDS.

It is situated at the foot of the rock between Goat and Luna Islands, and is considered by some to be one of the finest and most wonderful sights on the American side. Here it is necessary to put on waterproof dresses and obtain a guide-both of which are at all times at our command. The cave has been formed by the action or the water on the soft substratum of the precipice, which has been washed away and the limestone rock left arching overhead 30 feet beyond the base. In front the transparent Falls form a beautiful curtain. In consequence of the tremendous pressure on the atmosphere, this cave is filled with perpetual storms, and the war of conflicting elements is quite chaotic. A beautiful rainbow, quite circular in form, quivers amid the driving spray when the sun shines. The cave is 100 feet wide, 130 feet high, and upwards of 30 feet deep. Along the floor of this remarkable cavern the spray is hurled with considerable

22

violence, so that it strikes the walls and curls upwards along the roof, thus causing the rough turmoll which has procured for this place its title of the Cave of the Winds. It is much visited by ladies as well as gentlemen, and a neat building has been erected on the top of the high bank at the approach to the Biddle Stairs, which is divided into dressing-rooms for persons visiting the cave.

HEAD OF GOAT ISLAND

The road runs quite round it. Turning to the right, in the direction of Terrapin Bridge, we observe that the rock is wearing away fast here. In 1843 an enormous mass fell from the precipice with a tremendous crash, and the rock lies near the foot of the stairs.

Passing on along the edge of the rapids, we come to the *Three Sisters* (already described); and here, between *Moss Island* and the shore, is a small but beautiful Fall, named the *Hermit's Cascade*. Hither the unfortunate Abbot was wont to repair daily to enjoy a shower-bath of Nature's own constructing. Proceeding onward, we reach the head of Iris Island, and the cottage in which Abbot lived before removing to his last residence, at Point View.

In June of 1854 Mr. Robinson performed a daring feat bere. A sand-scow, or flat-bottomed barge, having broken loose from its moorings, lodged on the rocks near the head of the island. There was property on board which Mr. Robinson offered to save. Embarking with his son in a skiff, he shot out into the rapid, and was carried with terrible swiftness down towards the scow. upon which the son sprang as they flew past, and very cleverly fastened the skiff to it. Having obtained the goods for which they ran so great risk, the fearless pair pushed off once more, and flew like an arrow on the surging billows towards the Three Sisters. Every one thought their doom was sealed, for they were flying towards the small cascade, to go over which would have been certain death. But on its very verge they swept adroitly into an eddy, and succeeded in gaining the second Sister. Here they carried their skiff to the foot of the island, where they launched it, and, plying their cars with vigour, made a bold sweep down the rapids, and gained the shore of Gcat Island in safety.

The view from the head of Goat Island is very fine, the wild river and its environs being scen for a considerable distance. Navy Island, celebrated in the history of

(17)

ther

road

t and f the side. and t our ion of which archtransnence s cave licting quite when high. of this erable Border warfare; the site of old Fort Schlosser on the American side; the town of Chippewa on the Canada shore; Grand Island, &c., are all visible from this point. As we gaze at the wild rapid, we wonder at the hardihood of those who ventured to descend to the spot on which we now stand, before the bridge was built. Yet this was occasionally done, at bruch risk, in Indian canoes. It is said that any one who falls into the rapids a mile above the Falls is hurried to almost certain destruction; and there are many melancholy instances of the kind.

A few years ago an Indian attempted, while in a state of partial intoxication, to cross the river in his cance. He was drawn into the rapids, and, despite his utmost efforts, failed to reach the shore. Knowing that his doom was fixed, he took a draught of spirits, and then, lying down at full length in the cance, was hurled over the Falls into eternity !

In proceeding down the island we pass a spot where there are several graves, out of which human remains have been dug. They were found in a sitting position, and it is supposed they were those of the ancient Indian warriors who first owned the land around the Falls,

NIAGARA IN WINTER.

In all its phases this wondrous cataract is sublime, but in winter, when its dark-green waters contrast with the pure white snow, and its frosty vapour spouts up into the chill atmosphere from a perfect chaos of ice and foam, there is a perfection of savage grandeur about it which cannot be realized in the green months of summer.

At this season Ice is the ruling genius of the spot. The spray which bursts from the thundering cataract encrusts every object with a coat of purest dazzling white. The trees bend gracefully under its weight, as if in silent homage to the Spirit of the Falls. Every twig is covered, every bough is laden; and those parts of the rocks and trees on which the delicate frost-work will not lie, stand out in bold contrast. At the foot of the Falls block rises on block in wild confusion, and the cold, dismal-looking water, hurries its green floods over the brink, and roars hoarsely as it rushes into the vortex of dazzling white below. The trees on Goat Island seem partially buried; the bushes around have almost disappeared; the houses seem to sink under their ponderous coverings of white; every rail is edged with it, every point and pinnacle is

04



NIFGARA IN WINTER FROM CANADA SIDE.

me, but vith the up into d foam, t which r. t. The encrusts e. The n silent covered, cks and e, stand ock rises -looking d roars g white buried; e houses white; nacle is



capped with it; and the dark form of the Ferrapin Tower stands like a lone sentinel guarding this scene of	scene. Every one knows the peculiar softness and the
magnificent desolation.	sweet influence of moonlight shed over a lovely scene. Let not the traveller fail to visit Goat Island when the
When the sun shines, all becomes radiant with glitter-	moon shines high and clear, and view Niagara by her
ing gens; and the mind is almost overwhelmed with the combined effects of excessive brilliancy and excessive	pale, mysterious light.
grandeur. But such a scene cannot be described.	LEGEND OF THE WHITE CANOE.
"From age to age—in winter's frost, or summer's sultry	In days of old, long before the deep solitudes of the
beam,	West were disturbed by white men, it was the custom of the Indian warriors of the forest to assemble at the
By day, by night, without a pause—thy waves with loud acclaim.	Great Cataract and offer a human sacrifice to the Spirit
In ceaseless sounds, have still proclaimed the great Eternal's name."	of the Falls. The offering consisted of a white canoe
Our View is taken from the Canadian side, a short dis-	full of ripe fruits and blooming flowers; which was paddled over the terrible cliff by the fairest girl of the
tance above Prospect House.	tribe who had just arrived at the age of womanhood. It
During the winter immense masses of ice descend the	was counted an honour by the tribe to whose lot it fell to
river from Lake Erie, and form an Ice Bridge between	make the costly sacrifice; and even the doomed maiden
the Falls and New Iris Bridge. Hundreds of foot pas- sengers cross this bridge during the months of February	deemed it a high compliment to be selected to guide the white cance over the Falls. But in the stoical heart of
and March.	the red man there are tender feelings which cannot be
	subdued, and cords which snap if strained too roughly.
NIAGARA BY MOONLIGHT.	The only daughter of a chief of the Seneca Indians was
Is zero vain to attempt a description of this magical	chosen as a sacrificial offering to the Spirit of Niagara.
(27)	0

Her mother had been slain by a hostile tribe. Her father was the bravest among the warriors, and his stern brow seldom relaxed save to his blooming child, who was now the only joy to which he clung on earth. When the lot fell on his fair child, no symptom of feeling crossed his countenance. In the pride of Indian endurance he crushed down the feelings that tore his bosom, and no tear trembled in his dark eve as the preparations for the sacrifice went forward. At length the day arrived ; it faded into night as the savage festivities and rejoicing proceeded ; then the moon arose and silvered the cloud of mist that rose from out the turmoil of Niagara; and now the white cance, laden with its precions freight, glided from the bank and swept out into the dread rapid from which escape is hopeless. The young girl calmly steered her tiny bark towards the centre of the stream, while frantic yells and shouts arose from the forest. Suddenly another white cance shot forth upon the stream, and, under the powerful impulse of the Seneca chief, flew like an arrow to destruction. It overtook the first ; the eves of father and child met in one last gaze of love, and then they plunged together over the thundering cataract into eternity !

OBJECTS OF INTEREST IN THE NEIGHBOURHOOD OF THE FALLS.

T Falls of Niagara will doubtless occupy nearly all the time and engross all the interest of visitors; neverthele, ..., reseveral objects in the vicinity which are worthy of special attention. In enumerating these, we will adopt the plan of beginning at the Cataract and descending to Lake Ontario; afterwards we will describe the river from Lake Erie to the Falls. The first object of interest below the Cataract is

THE NIAGARA SUSPENSION BRIDGE,

Which spans the river about two miles below the Falls. We may mention, in passing, that there are two caves— *Catlin's Cave* and the *Giant's Cave*, between the Bridge and the Falls, on the American side; and *Bender's Cave* on the Canada side. They are, however, 'ardly worthy of notice.

The Suspension Bridge is a noble and stupendous structure. It is the work of Mr. John A. Roebling of Trenton, New Jersey, and was begun in 1852. Formerly the bridge here was of much smaller dimensions. It was

y all everh are b, we and cribe bject

Falls. ves— Bridge Cave orthy

ndous ing of merly [t was





begun in 1849 by Mr. Charles Elliot, who first crossed it in an iron basket, slung under a single cable of iron wire. Afterwards many people crossed in this way, being let down the incline and drawn up on the opposite side by a windlass. While six workmen were employed on the foot-path of this bridge, a terrific gale burst upon them, tore the planks away, and left four of their number clinging to two thin wires, which swung fearfully to and fro, while the whirling rapids raged beneath them. The other two escaped on fragments of board to the shore. A brave comrade descended in the basket, during a lull in the gale, and by means of a ladder rescued his companions from their awful position. The basket is still to be seen on the Canada side.

The present bridge is of enormous strength, and forms a communication between Canada and the States, over which the carriages of the Great Western and the New York Central Railroads, and cars of every description, run without causing the slightest vibration. The cost of its construction was \$500,000 (more than £100,000 sterling); and steam carriages first crossed it on the 8th March 1855. The road for carriages is suspended 28 feet below the railway line. The following statistics of this enormous bridge will be interesting :--The height of the towers on the American side is 88 feet; those on the Canada side are 78 feet high. Length of bridge is 800 feet; width, 24 feet; height above the river, 250 feet. There are four enormous wire cables of about 10 inches diameter, which contain about 4000 miles of wire; and the ultimate capacity of the four cables is about 12,400 tons. The total weight of the bridge is 800 tons; and it combines, in an eminent degree, strength with elegance of structure. Our Engraving is from a photograph.

NEW SUSPENSION BRIDGE AT NIAGARA FALLS.

The New Suspension Bridge over the Niagara River, now about being completed (November 1868), is located in full view of the Great Cataract, and will take rank with any similar structure in the world for the engineering skill and commercial enterprise exhibited in its construction. It is designed more especially for foot passengers and light carriages, and will be found eminently serviceable in facilitating the sight-seeing which attracts such throngs of visitors to the Falls at all seasons—but chiefly during the summer and the two first months of

(17)

autumn. Heretofore the means of access to the Canada side from the village of Niagara Falls in the State of New York, has been by conveyance in hacks across the Railroad Bridge two miles below, involving a long and somewhat expensive ride. The New Bridge offers a passage from the American to the opposite shore in a walk of ten minutes from the principal hotels, with an opportunity for views of the Falls and the surrounding scenery of the most wonderful and charming description.

The elements of this new and splendid work may be gathered from the following details :--

The bridge is supported upon timber towers, having a quadrilateral base of 28 feet, and converging to a square of 4 feet at the top, firmly bolted and braced, and standing upon the solid rock. The American tower is 100 feet in height; the Canadian, 105. The space from centre to centre of the towers measures 1268 feet 4 inches. It is 1190 feet from one wall of the river to the other. The suspended roadway is 1240 feet in length. The distance between the anchorages is 1828 feet; and from one anchor to the other 1888 feet. This shows it to be the longest suspension bridge in the world. The elevation of the bridge at the centre above the surface of the Niagara

River is from 175 to 190 feet, according to the general level of the lakes; the depth of water in the channel being 250 feet.

The two cables from which the bridge is suspended have an extreme length, as already stated, of nearly 1900 feet. They are composed of wire ropes, in number seven, each rope consisting of seven strands, and embracing 133 No. 9 wires. The cables thus consist of 931 wires. The ropes weigh 54 pounds per furlong of 6 feet. The cables are securely embedded at the extremities-on the American side 18 feet below the surface in heavy masonry. and on the other side in an excavation quarried out of the solid rock. Each of the ropes is capable of sustaining a weight of 120 tons, and their united strength is equal to 1680 tons. The over-floor stays, 48 in number, also passing over the towers and fastened in the common anchorages, will sustain an additional weight of 1320 tons. The combined strength of the cables and stays is thus found to be equal to the support of a load of 3000 tons, or 6,000,000 pounds. The weight of the bridge and its appurtenances is estimated at 250 tons-less than one-twelfth of the sustaining power depending from the towers; 3000 people may be at once distributed over the

neral annel

nded `` 1900 even, cing ires. The 1 the nry, f the ng a al to also mon 1320 ys is 3000 idge than the the



SUSPENSION BRIDGE & RAPIDS ABOVE THE FALLS



bridge, without in the slightest degree affecting its supporting capability.

The roadway of this bridge is composed of two stringers or chords, 10 feet apart, upon which are laid the cross ties, or needle-beams, 5 feet apart. The chords are further strengthened by channel bars of iron running the whole length on the under side, and so attached as to form a continuous plate. In addition, a stiff railing, 5 feet high, is erected at the sides, and so bolted to the chords and floor-beams as to serve as a protection against casualties, as well as to resist any strain from the wind, or to the transit of vehicles. The flooring consists of a double course of Norway pine, each an inch and a half thick. The roadway is 10 feet in width, sufficient to admit of the transit of foot passengers without obstruction from the passage of carriages in one direction-the latter alternating from each side of the river at periods of fifteen minutes.

A very fine view of the bridge—its cables, stays, nine hundred suspenders and suspender rods, and lofty towers—will be afforded from points of observation below, on the American side; and above, on the Canadian. Its great length, symmetrical form, graceful curve, and obvi-

ous strength, cannot fail to strike every beholder with equal surprise and pleasure. Whilst this structure will increase the facilities for the inspection and study of the great natural wonders displayed here in such grandeur and magnificence, it will become of itself an object of curious interest, and add still another to the attractions which fill the minds of all observers with admiration.

Tolls.-50 cents for two-horse carriages, including the driver; 35 cents for one-horse carriage; 25 cents for each passenger in carriage or on foot.

LUNDY'S LANE BATTLE-GROUND

Is about a mile and a balf from the Falls, near to Clifton House. This great battle between the Americans and the British was fought on the 25th July 1814. The number of killed and wounded on both sides was about equal, and both parties, as a matter of course, claim the victory l

Drummondville, in the immediate vicinity, is named after General Drummond, then commander of the British forces.

Niagara City stands on either side of the Suspension Bridge, but it is not as yet deserving of the title of a city.

THE WHIRLPOOL.

About three miles below the Falls the river takes an abrupt turn, and shoots with great violence against the cliff on the Canada side, forming what is called the Whirlpool. Our Engraving is from a drawing by the graphic pencil of Mr. Friend. The set ary around this caldron is exceedingly wild.

A short distance further on are the Mineral Springs, sometimes called the Belle Vue Fountain.

The Rapids just below the Whirlpool are very fine.

Less than half a mile further down the river, on the American side, is

THE DEVIL'S HOLE,

A terribly gloomy and savage chasm in the bank of the river, between one and two hundred feet deep. Overhanging this dark cavern is a perpendicular precipice, from the top of which falls a small stream named *The Bloody Run.* The stream obtained its name from the following tragical incident:--

During the French war in 1763, a detachment of British soldiers (consisting of, some say one hundred, some

fifty men), was forwarded with a large supply of provisions from Fort Niagara to Fort Schlosser. The Seneca Indians, then in the pay of the French, resolved to lay an ambuscade for them. and chose this dark spot for their enterprise. The savages, who were numerous, scattered themselves along the hill-sides, and lav concealed among the bushes until the British came up and had passed the precipice; then, uttering a terrific yell, they descended like a whirlwind, and, before the soldiers had time to form, poured into their confused ranks a withering volley of bullets. The little stream ran red with blood, and the whole party-soldiers, waggons, horses, and drivers-were hurled over the cliff into the yawning gulf below, and dashed to pieces on the rocks. Only two escaped to tell the tale ; the one a soldier, who returned during the night to Fort Niagara; the other a Mr. Stedman, who dashed his horse through the ranks of his enemies, and escaped amid a shower of bullets.

BROCK'S MONUMENT,

Stands on the Queenston Heights, Canada side, just above the village of that name. This monument was raised in commemoration of the British general, Sir

30





Isaac Brock, who fell in the sanguinary action fought on this spot on the 13th October 1812. His remains, and those of his aid-de-camp, Colonel John M'Donald, who died of wounds received in the same battle, are buried here.

The first monument was completed in 1826, and was blown up in 1840 by a person named Lett, who was afterwards imprisoned for this dastardly act. The present handsome shaft was erected in 1853. Its height is 185 feet; the base is 40 feet square by 30 feet high; the shaft is of freestone, fluted, 75 feet high and 30 feet in circumference, surmounted by a Corinthian capital, on which stands a statue of the gallant general.

The view from this monument is most gorgeous. The eyc wanders with untiring delight over the richest imaginable scene of woodland and water. Just below is the village of Queenston, and on the opposite shore is Lewiston. In the midst flows the now tranquil River Niagara—calm and majestic in its recovered serenity. In the far distance, on either side, stretches the richlywooded landscape, speckled with villas and cottages. At the mouth of the river are the town of *Niagara* on the Canadian side, and *Youngston* on the American. Its

(17)

entrance is guarded on the latter side by *Fort Niagara*, and on the former by *Fort Massasauga*. The whole view is terminated by the magnificent sheet of Lake Ontario, which stretches away like a flood of light to the horizon.

QUEENSTON

Is a small picturesque town, and worthy of notice chiefly on account of the memorable battle that took place on the neighbouring heights.

LEWISTON,

Just opposite Queenston is a beautifully situated town, about seven miles from the Falls. It is a place of some importance, and stands at the head of the navigation on the river : it contains several excellent hotels and public buildings. The Buffalo, Niagara Falls, and Lewiston Railroad Terminus, is here. There is a village of Tuscarora Indians three miles from this. Lewiston was destroyed by the British in 1813, and rebuilt at the termination of the war.

NIAGARA TOWN

Stands on the Canada shore, opposite Youngston, on the site of Newark, which was burnt in 1813 by General

FALLS OF NIAGARA.

M'Clure. Its prosperity has been injured somewhat by the Welland Canal. A short distance above the town are the remains of *Fort George*, which was taken by the Americans in 1818, afterwards destroyed by the British, and left in rulus.

Fort Niagara, on the American side, has many historical associations, which we have not space to touch upon. The English General Prideaux fell here in the battle of 24th July 1759, and the French garrison afterwards surrendered to Sir William Johnson.

Fort Massasauga, at the mouth of the river, opposite Fort Niagara, is a little below the town of Niagara, and is garrisoned by British soldiers.

NIAGARA RIVER ABOVE THE FALLS.

Having now traced this noble river from the Falls to its mouth, let us proceed to its source at Lake Krie, and give it a rapid glance as we follow its course to the Great Cataract.

Buffalo, at its commencement, stands guard at the outlet of Lake Erie. This is a great commercial city, from which trains leave daily for all parts of the States and Canada. Railway direct to the Falls, which are distant about 22 miles. The terminus of this railway is at Lewiston, and it connects with the Great Western Railway of Canada at the Suspension Bridge. Just opposite is old *Fort Erie*, belonging to the British.

Black Rock, now part of Buffalo, once rivalled the city in importance. Here a steam-ferry crosses over to Waterloo, a village on the Canada shore.

Tonawanda is 12 miles from Buffalo, at the widest part of Niagara River.

Grand Island, on which is a little hamlet named White Haven, divides the river into two branches. On the site of White Haven was intended to be built a "city of refuge for the Jews;" but the aspiring and sanguine projector failed in carrying out his intention.

Fort Schlosser is 9 miles further down the river, on the American side. It was at the old landing here that the burning of the Caroline took place, during the Canadian rebellion of 1837.

The insurgents had taken up a position on Navy Island, and the Caroline steamer was charged by the British with carrying provisions to the rebels. The vessel was therefore seized by Colonel M'Nabb, cut lcose from her moorings, set on fire, and sent, like a faming meteor.

32

down the wild rapids and over the Falls of Niagara. There was no one on board when this vessel took her awful leap into the roaring gulf. Opposite Schlosser is the village of *Chippewa* (24 miles above the Falls), from which a railway runs to Queenston and the mouth of the river. Steamers ply between Buffalo and this village, below which vessels dare not venture.

THE ISLANDS

Above the rapids are very numerous. Indeed the river is studded with them, from Lake Erie all the way down to the Falls. There are 37 of them, if we may be permitted to count those that are little more than large rocks. *Grand Island* is the largest, being 12 miles long and 7 broad. It divides the stream into two branches. *Navy Island* is just below it. Here the French built their ships of war in 1759. This island was the resort of the rebel leaders in 1837. It has an area of 304 acres. Our space forbids further notice of these islands, which

are exquisitely beautiful. Some are large, and others are small; some lie in quiet water, clearly reflected in the surrounding mirror; while others stand in the midst of the raging current, looking black in the white turmoin of surrounding foam, and seeming as if they would fain check the angry waters in their headlong rush towards the Falls.

There is a fascination about this mighty cataract which seems to chain us to the spot, and, when we seek to leave it, draws us irresistibly back again. Even in describing it, however inadequately the task may be accomplished, we are loath to lay down the pen and tear ourselves away. The Almighty has invested Niagara with a power which none can resist; and those who gaze upon it for the first time have a new era in their existonce opened up—new thoughts and impressions stamped indelibly on their hearts, which will haunt them in after years and linger on their memories till time shall be swallowed up in eternity.

(17)

1-

te

÷ ۴

to

est

ned

On

city

line

the

the

Vavy the ressel from eteor,

THE geological features of the district around Niagara are very remarkable, and the Falls afford a tine example of the power of water to form an excavation of great depth and considerable length in the solid rock. The country over which the river flows is a flat table-land, elevated about 330 feet above Lake Ontario. Lake Erie, situated in a depression of this platform, is about 36 miles distant from Ontario, lying to the south-west. This table-land extends towards Queenston, where it terminates suddenly in an abrupt line of cliff, or escarpment, facing towards the north. The land then continues on a lower level to Lake Ontario.

The descent of the River Niagara—which, let it be borne in remembrance, flows *northward*—is only about fifteen feet in the first fifteen miles from Lake Erie, and the country around is almost on a level with the river's banks. At this part the Niagara varies from one to

three miles in width, has a tranquil current, and is lake .. like in appearance, being interspersed with low, wooded islands. At the head of the rapids it assumes a totally different appearance, and descends about fifty feet in less than a mile, over an uneven bed of limestone, and, after being divided into two sheets by Goat Island, plunges down about 164 feet perpendicular at the Falls. Just below the Falls the river narrows abruptly, and flows rapidly through a deep gorge, varying from 200 to 400 yards wide, and 300 feet deep. This gorge, or chasm, extends from the Falls to the escarpment above referred to, near Queenston, a distance of seven miles; in the course of which the river descends 100 feet, and then emerges on the low, level land lying between the Queenston Heights and Lake Ontario-a further distance of seven miles. The descent here is only about four feet altogether, and the flow of the river is placid. The chasm

is winding in form, and, about the centre of its course, makes a turn nearly at right angles, forming the wellknown whirlpool.

Such are the various appearances and peculiarities presented by the River and Falls of Niagara, the causes of which we shall endeavour to explain.

The escarpment at Queenston, and the sides of the great ravine, have enabled us in the most satisfactory manner to ascertain the geological formations of the district, and to account for the present position of the Falls, as well as to form, on good grounds, an opinion as to the probable working of this mighty cataract in the future. It has long been supposed that the Falls originally plunged over the cliff at Queenston, and that they have gradually caten their way back, a distance of seven miles, to their present position. It is further conjectured that they will continue to cut their way back, in the course of ages, to Lake Erie, and that an extensive inundation will be caused by the waters of the lake thus set free. Recent investigation has shown, however, that this result is highly improbable, we may almost say impossible; that the peculiar quality and position of the strata over which the river flows are such, that the Falls will be diminished in height as they recede, and their recession be altogether checked at a certain point.

It has been ascertained beyond all doubt that the Falls do recede; but the rate of this retrograde movement is very uncertain, and, indeed, we have every reason to believe that the rate of recession must of necessity in time past have been irregular. The cause of this irregularity becomes apparent on considering the formations presented to view at the escarpment and in the chasm. Here we find that the strata are nearly horizontal, as indeed they are throughout the whole region, having a very slight dip towards the south of twenty-five feet in a mile. They all consist of different members of the Silurian series. and vary considerably in thickness and density. In consequence of the slight dip in the strata above referred to, the different groups of rock crop out from beneath each other, and thus appear on the surface in parallel zones or belts; and the Falls, in their retrograde movement, after cutting through one of these zones, would meet with another of a totally different character; having cut through which, a third would succeed, and so on.

In all probability Niagara originally flowed through a shallow valley, similar to that above the Falls, all the

(17)

ske. . ded ally less fter nges Just lows 400 asm, rred the then ieence of feet hasm

way across the table-land to the Queenston Heights or escarpment. On this point Sir C. Lyell writes: "I obtained geological evidence of the former existence of an old river-bed, which. I have no doubt, indicates the original channel through which the waters once flowed from the Falls to Queenston, at the height of nearly 300 feet above the bottom of the present gorge. The geological monuments alluded to consist of patches of sand and gravel forty feet thick, containing fluviatile shells of the genera Unio, Cyclas, Melania, &c., such as now inhabit the waters of the Niagara above the Falls. The identity of these fossil species with the recent is unquestionable. and these fresh-water deposits occur at the edge of the cliffs bounding the ravine, so that they prove the former extension of an elevated shallow valley. four miles below the Falls-a distinct prolongation of that now occupied by the Niagara in the elevated region between Lake Erie and the Falls."

At the escarpment the cataract thundered over a precipice twice the height of the present one, to the lower level. This lower level, as shown by Hall's Report on the Geology of New York, is composed of red shaly sandstone and marl. The formations incumbent upon this,

exhibited on the face of the escarpment, are as follows : 1. Gray quartzose sandstone; 2. Red shaly sandstone, similar to that of the low level, with thin courses of sandstone near the top; 3. Gray mottled sandstone; 4. A thin bed of green shale: 5. Compact gray limestone; 6. A thick stratum of soft argillo-calcareous shale, similar to that which now lies at the base of the Falls; 7. A thick stratum of limestone, compact and geodiferous, similar to the limestone rock which forms the upper part of the Falls. This is all that we have presented to us in the escarpment; but we may observe, parenthetically, that if we proceed backwards towards Lake Erie, we cross the zone of limestone, and at the Falls discover another stratum of thin-bedded limestone overlapping it, in consequence of the southerly dip before referred to. Further back still we find the Onondaga salt group, which extends, superficially, almost to Lake Erie, where another limestone formation appears.

Now, had there been no dip in the strata of the tableland between Lake Erie and Queenston, it is probable that the Falls would have continued to recede *regularly*, having always the same formations to cut through, and the same foundation to fall upon and excavate. But in

36

consequence of the gentle inclination of the strata to the south, the surface presented to the action of the Falls has continually varied, and the process of recession has been as follows:—

First, the river, rolling over the upper formation of hard limestone, to the escarpment, thundered down a height about double that of the present Falls, and struck upon the red shalv sandstone of the plain below. This being soft, was rapidly worn away by the action of the water and spray, while the more compact rocks above, comparatively unaffected, projected over the caldron, and at length fell in masses from time to time as the undermining process went on. But as the Falls receded, the belt of red sandstone was gradually crossed, and the gray quartzose sandstone became the foundation of the group, and the recipient of Niagara's tremendous blows. This rock is extremely hard; here, therefore, the retrograde movement was probably retarded for ages; and here, just at the point where the Falls intersected this thin stratum of quartzose sandstone, the whirlpool is now situated.

The next formation on which the Falls operated was the red shaly sandstone, similar to the first; which, being soft, accelerated the recession. This went on at increased

speed until the atratum was cut through, and the third formation was reached. Here again an alteration in speed occurred as before. The last that has been cut through is the fifth stratum, compact gray limestone, on which the cataract now falls.

The formation now reached, and that on which Niagarn is operating at the present day, is the soft argillo-calcareous shale. It extends from the bottom of the precipice over which the water plunges, to nearly half-way up, and is about eighty feet thick. Above it lies the compact refractory limestone, which forms the upper formation at this point. This also is about eighty feet thick; and here we see the process of excavation progressing rapidly. The lower stratum, being soft, is disintegrated by the violent action of the water and spray, aided in winter by frost; and portions of the incumbent rock, being thus left unsupported, fall down from time to time. The huge masses of undermined limestone that fell in the years 1818 and 1828, shook the country, it is said, like an earthquake.

This process is continually altering the appearance of the Falls. Sir Charles Lyell, in his geological treatise on this region, says: "According to the statement of

(17)

8:

ie,

d-

in

۸

to

ick

r to

lls.

rp-

we

tone

tum

ence

back

nds.

ime-

able-

bable

arly.

, and

ut in

our guide in 1841 (Samuel Hooker), an indentation of about forty feet has been produced in the middle of the ledge of limestone at the lesser Fall since the year 1815, so that it has begun to assume the shape of a crescent; while within the same period the Horse-Shoe Fall has been altered so as less to deserve its name. Goat Island has lost several acres in area in the last four years; and I have no doubt that this waste neither is, nor has been, a mere temporary accident, since I found that the same receasion was in progress in various other waterfalls which I visited with Mr. Hall in the State of New York."

The rate at which the Falls now recede is a point of dispute. Mr. Bakewell calculated that, in the forty years preceding 1830, Niagara had been going back at the rate of about a yard annually. Sir Charles Lyell, on the other hand, is of opinion that one foot per annum is a much more probable conjecture. As we have already explained, this rapid rate of recession has, in all likelihood, not been uniform, but that in many parts of its course Niagara has remained almost stationary for ages.

That the Falls will ever reach Lake Erie is rendered extremely improbable from the following facts: Owing to the formation of the land, they are gradually losing in height, and, therefore, in power, as they retreat. Moreover we know that, in consequence of the southerly dip of the strata, they will have cut through the bed of soft shale after travelling two miles further back; thus the massive limestone which is now at the top will then be at the bottom of the precipice, while, at the same time, the Falls will be only half their present height. This latter hypothesis has been advanced by Mr. Hall, who, in his survey, has demonstrated that there is a diminution of forty feet in the perpendicular height of the Falls for every mile that they recede southward : and this conclusion is based upon two facts-namely, that the slope of the river-channel, in its course northward, is fifteen fect in a mile, and that the dip of the strata in an opposite, or southerly direction, is about twenty-five feet in a mile.

Ľ

From this it seems probable that, in the course of between ten and eleven thousand years, the Falls of Niagara, having the thick and hard limestone at their base, and having diminished to half their present height, will be effectually retarded in their retrograde progress, if not previously checked by the fall of large masses of the rock from the cliff above. Should they

38

still recede, however, beyond this point, in the course of future ages they will have to intersect entirely different strata from that over which they now fall, and will be so diminished in height as to be almost lost before reaching Lake Erie.

The question as to the origin of the Falls—the manner in which they commenced, and the geological period at which they first came into existence—is one of great interest; but want of space forbids our discussing that question here. We can make but one or two brief remarks in regard to it.

Sir Charles Lyell is of opinion that originally the whole country was beneath the surface of the ocean, at a very remote geological period; that it emerged slowly from the sea, and was again submerged at a comparatively modern period, when shells then inhabiting the ocean belonged almost without exception to species still living in high northern latitudes, and some of them in temperate latitudes. The next great change was the slow and gradual re-emergence of this country.

As soon as the table-land between Lakes Erie and Ontario emerged, the River Niagara came into existence; and at the same moment there was a cascade of moderate height at Queenston, which fell directly into the sea. The cataract then commenced its retrograde movement. As the land slowly emerged, and the hard beds were exposed, another Fall would be formed; and then probably a third, when the quartzose sandstone appeared. The recession of the uppermost Fall must have been retarded by the thick limestone bed through which it had to cut; the second Fall, not being exposed to the same hindrance, overtook it; and thus the three ultimately came to be joined in one.

The successive ages that must have rolled on during the evolution of these events are beyond the power of the human intellect to appreciate, and belong to those "deep things" of the great Creator, whose ways are infinitely above our finite comprehension. It is roughly calculated that the Falls must have taken at least 35,000 years to cut their way from the escarpment of Queenston to their present position; yet this period, great though it is in comparison with the years to which the annals of the human race are limited, is as nothing when compared with the previous ages whose extent is indicated by the geological formations in the region around Nisgara.

(17)

lip

oft

the

be

ne, his

ho.

inu-

alls

this

the

l, is

n an

feet

se of

lls cf

their

esent

grade

large

they

TO NIAGARA

WRITTEN AT THE FIRST SIGHT OF ITS FALLS,

August 13, 1837.

HAIL! Sovereign of the world of floods! whose majesty and might

First dazzles, then enraptures, then o'erawes the aching sight: The pomp of kings and emperors, in every clime and zone, Grows dim beneath the splendour of thy glorious watery throne.

No fleets can stop thy progress, no armies bid thee stay, But onward—onward—thy march still holds its way:

The rising mists that vell thee as thy heralds go before, And the music that proclaims thee is the thund'ring cat'ract's roar! Thy diadem's an emerald, of the clearest, purest hue,

Set round with waves of snow-white foam, and spray of feathery dew;

While tresses of the brightest pearls float o'er thine ample sheet,

And the rainbow lays its gorgeous gems in tribute at thy feet.

Thy reign is from 'he ancient days, thy sceptre from on high, Thy birth was when the distant stars first lit the glowing sky; The sun, the moon, and all the orbs that shine upon thee now, Beheld the wreath of glory which first bound thine infant brow.

And from *hat hour to this, in which I gaze upon thy stream.

From age to age-in winter's frost or summer's sultry beam--

By day, by night, without a pause, thy waves, with loud acclaim,	But though Thy power is far more vast than finite mind can scan,
In ceaseless sounds have still proclaimed the great Eternal's	Thy mercy is still greater shown to weak, dependent man :
name.	For him thou cloth'st the fertile earth with herbs, and fruit, and seed;
For whether, on thy forest-banks, the Indian of the wood,	For him the seas, the lakes, the streams, supply his hourly
Or, since his day, the red man's foe on his fatherland has stood:	need.
Whoe'er has seen thine incense rise, or heard thy torrents	Around, on high, or far, or near, the universal whole
roar.	Proclaims Thy glory, as the orbs in their fixed courses roll;
Must have knelt before the God of all to worship and adore.	And from Creation's grateful voice the hymn ascends above, While Heaven re-echoes back to Earth the chorus—" God is
Accept, then, O Supremely Great ! O Infinite ! O God !	love!" J. S. BUOKINGHAM.
From this primeval altar, the green and virgin sod,	
The humble homage that my soul in gratitude would pay	THE FALLS OF NIAGARA.
To Thee whose shield has guarded me through all my wan-	THERE'S nothing great or bright, thou glorious Fall!
dering way.	Thou mayst not to the fancy's sense recall-
	The thunder-riven cloud, the lightning's leap,
For if the ocean be as nought in the hollow of Thine hand,	The stirrings of the chambers of the deep;
And the stars of the bright firmament in Thy balance grains of	Earth's emerald green and many-tinted dyes,
sand;	The fleecy whiteness of the upper skles;
If Niagara's rolling flood seem great to us who humbly bow,	The tread of armies, thickening as they come,
Oh, Great Creator of the Whole, how passing great art Thou! (17)	The boom of cannon and the best of drum;

y of mple feet.

high, g sky; e now, infaut

on thy sultry

The brow of beauty and the form of grace, The passion and the prowess of our race; The song of Homer in its loftiest hour, The unresisting sweep of Roman power; Britannia's trident on the azure sea, America's young shout of liberty!

Oh, may the wars that madden on these deeps, There spend their rage, nor climb the encircling steeps; And till the conflict of their surges cease, The nations on thy banks repose in peace! LORD WORPETH.

NIAGARA.

FLow on for ever, in thy glorious robe Of terror and of beauty. Yea, flow on, Unfathomed and resistless. God hath set His rainbow on thy forehead, and the cloud Mantled around thy feet. And He doth give Thy voice of thunder power to speak of Him Eternally—bidding the lip of man Keep silence, and upon thine altar pour Incense of awe-struck praise. (17)

Earth fears to lift

The insect trump that tells her trifling joys Or fleeting triumphs, 'mid the peal sublime Of thy tremendous hymn. Proud Ocean shrinks Back from thy brotherhood, and all his waves Retire abashed. For he hath need to sleep. Sometimes, like a spent labourer, calling home His boisterous billows, from their vexing play, To a long dreary calm : but thy strong tide Faints not, nor e'er with failing hearts forgets Its everlasting lesson, night nor day. The morning stars, that hailed Creation's birth, Heard thy hoarse anthem mixing with their song Jehovah's name : and the dissolving fires. That wait the mandate of the day of doom To wreck the Earth, shall find it deep inscribed Upon thy rocky ecroll.

Lo ! yon birds.

How bold ! they venture near, dipping their wing In all thy mist and foam. Perchance 'tis meet For them to touch thy garment's hem, or stir Thy diamond wreath, who sport upon the cloud

Unblamed, or warble at the gate of heaven Without reproof. But as for us, it seems Scarce lawful with our erring lips to talk Familiarly of thee. Methinks, to trace Thine awful features with our pencil's point Were but to press on Sinai.

Thou dost speak

Alone of God, who poured thee as a drop From His right hand—bidding the soul that looks Upon thy fearful majesty be still, Be humbly wrapped in its own nothingness, And lose itself in Him.

SIGOURNEY.

THE FALLS OF NIAGARA.

THE thoughts are strange that crowd into my brain While I look upward to thee. It would seem As if God poured thee from His "hollow hand," And hung His bow upon thine awful front, And spoke in that loud voice which seemed to him Who dwelt in Patmos for his Saviour's sake, "The sound of many waters;" and had bade (17) Thy flood to chronicle the ages back, And notch the centuries in the eternal rocks. Deep calleth unto deep. And what are we, That hear the question of that voice sublime ? Oh ! what are all the notes that ever rung From War's vain trumpet, by thy thundering side ? Yea, what is all the riot that man makes In his short life, to thy unceasing roar ? And yet, bold babbler, what art thou to Him Who drowned a world, and heaped the waters far Above its loftlest mountains?—a light wave That breaks and whispers of its Maker's might ! BRAINARD.

VISIT OF THE PRINCE OF WALES TO NIAGARA

In September 1860.

ABRIDGED FROM "THE TIMES."

"His Royal Highness may almost be said to be here in private. He rides of walks about without a mob at his heels, and can sit and watch for hours the tremendous majesty of the scene around hlm. It is just as well, perhaps, that state is dropped before Niagara. The shout of a mob, or the little

tinsel of a procession, would look poorly beside this great altar of Nature, where a misty incense is always rising to heaven, and the eternity of waters speaks only of ONE. In this scene, princes, powers, and dominations are all forgotten, as you stand before the Falls of Niagara, which pour down with such a majesty of power, that you can only gase with solemn awe upon the grandest and most terrible of all God's works in nature. It is a scene which poets and authors have tried for years, but always failed to tell. Artists have studied here, poets have drawn their inspiration from its huge green billows, and some of the ablest penmen of the Old World have written less what they saw, perhaps, than what they thought of these mighty cataracts. But Niagars is still, and must always be, unpainted and unsung. You miss, in all the best attempts, its might, its ever-changing play of colour, its hideous rush-its roar. Words, in fact, are powerless before the stupendous force and terror of this cataract, and all the wealth of language would be exhausted before one could tell how the great hill of waters which drops from the monstrous cliff so smooth, so green, so deep, changes, ere one can mark its rush, into millions of columns of spray, which, dariing out like white fire-works, shoot down and down, till lost in the clouds of mist which always wrap the Falls in dim and grand obscurity. Let the visitor gaze from the Suspension Bridge down the stream. There is enough to occupy the attention, as the masses of deep blue water rush madly through the gorge below him, checked here and there by a sunken rock, over which they storm and rave, and seem to turn upon their hidden enemies in a circle of dreadful whirlpools, the ring of angry froth in which shows the vortex where beams, and trees, and logs of timber are dragged beneath. and hurried down for miles and miles, till they emerge at last in the quiet, solemn-looking waters of Lake Ontario. Who that has ever gazed from this bridge can wonder at the bellef of the Indians, that an evil spirit resided beneath these dreadful waters? For ever and anon, ont of the least angry spots, a huge green wave will suddenly upheave, and seem to choke and struggle with the rest. For an instant it spreads. dark and terribie, from cliff to cliff, as though it strove for room ; then, tumbling forward, is carried off with a rush like the sweep of destiny. As you gaze on the rush of waters from above, you feel a horrid yearning in your heart to plunge in and join the mad whirl, and see the mystery out. Yet, even with this thought at the strongest, you shrink instinctively from the dreadful brink, where the very waters seem hurrying to destruction. Faster and faster, and wilder and

nsion v the madly by a em to whirlwhere neath. at last Who at the h these t angry seem to preads, ove for nsh like waters Dlunge t. Yet, instinc-TS Seem der and wilder, it pours with every minute, bent into crooked channels in the stones, but always rushing on, as if the river were mad. Trees tumbled over trees, their wet branches out of water, as if they strove for help against their enemy, and clung for one brief instant to the banks, to be whirled down the next more rapidly than ever. At last, near Goat Ialand, where the great rapids commence, the waves 'headlong plunge and writhe in agony,'—a perfect 'hell of waters,'—the Charybdis of the Western World. It is here that the resistless might of the Great Falls can be best appreciated, a: you note the tumbling waters sathering strength for that great avalanche of waves, where, racing and struggling on the cliff, they fall at last, and a mighty river is dashed into bells of foem.

"Let the traveller pass the frail wooden bridge which stretches from rock to rock on the very verge of the Great Fall. The idol of all the worshippers of Nature, the goal and object of Western travel, the cataract of all the cataracts of the world is before you, and you pause with devotional sadness, as 'deep calleth unto deep' with thundering roar, and the great amphithestre of green waters ponring down in sullen majesty, is lost for ever in the clouds which rise so dense beneath them. Here words are powerless, guides are useless, and he who wishes to see and feel Niagara, must watch it for himself. He must watch it hour by hour, as the deep green mass always keeps nearing the edge, and, flowing smooth as oll nearer and nearer, comes slowly and solemnly over the cliff like a green curtain, and, with one stately massive plunge, pours down and down, till the eye loses its rush, and the bright emerald hill shades into darsling white, and, broken at last in its long fall, it parts into spray and disappears in the mist below.

"Niagara has flowed from all time as it thunders now, yet in its mighty rush frosh beauties may be seen every hour, though its eternal waters never alter in their bulk for summer suns or the melting of Canadian snows."

