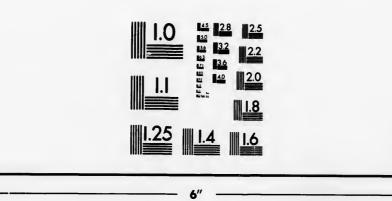
M1.25 M1.4 M1.60

IMAGE EVALUATION TEST TARGET (MT-3)



Photographic Sciences Corporation

23 WEST MAIN STREET WEBSTER, N.Y. 14580 (716) 872-4503

SIM STATE OF THE S

Le Res

CIHM Microfiche Series (Monographs) ICMH
Collection de
microfiches
(monographies)



Canadian Institute for Historical Microreproductions / Institut canadian de microreproductions historiques



(C) 1993

Technical and Bibliographic Notes / Notes techniques et bibliographiques

	12X	16 X	20 X		24X		28X		32 X
0x	ent est filme au ta		n indiqué ci-dessous 18X	22 X		26 X		30 x	
nis item i	is filmed at the re	duction ratio cl	hecked below/						
Com	nmentaires supplé	mentaires:							
Add	ditional comments	s:/							
						ad/ Jue (périodiqu	es) de la liv	raison	
has	o.a illinices.			۲	Masthe	ad/			
lors d'une restauration apparaissent dans le texte, mais, lorsque cela était possible, ces pages n'ont pas été filmées.			L	Titre de	e départ de la	livraison			
			Г	Caption	of issue/				
II se	e peut que certain	es pages blanch		L	rage de	titre de la liv	raison		
	thin the text. Who		these have			age of issue/			
Bla	ink leaves added d	luring restoratio	n may appear						
	antonion to tong at the marge interlease				Title on header taken from:/ Le titre de l'en-tête provient:				
	reliure serrée peu torsion le long de				Tial	n hand.			
	ng interior margir			L	Comprend un (des) index				
1/1	ght binding may c		distortion	Г	Include	es index(es)/			
✓ Rel	lié avec d'autres d	locuments		L		tion continue			
	und with other m	•		Г	Contin	uous paginati	Gn/		
Pla	anches et/ou illust	rations en coule	eur	L		é inégale de l'i			
• /	loured plates and			Г	Qualit	y of print vari	es/		
En	ncre de couleur (i.	e. autre que blei	ue ou noire)	L	Transp	arence			
	Coloured ink (i.e. other than blue or black)/			ſ	Showthrough/				
	n res Aeodrabuidae	s en couleur		· ·	Pages	détachées			
1/1	oloured maps/ n tes géographique	e en couleur		1		detached/			
						accolorces, te	rue rees on	hidneez	
	titre de couvertu				Pages	discoloured, s décolorées, ta	tained or fo chetées ou	oxed/	
Co	over title missing/				n	diameter			
Co	ouverture restauré	e et/ou pellicul	te			restaurées et/			
Co	overs restored and	/or laminated/			Pages	restored and/	or laminate	d/	
Co	ouverture endomr	nagée			Pages	endommagées			
} I	overs damaged/	4.			Pages	damaged/			
<u></u> co	ouverture de coul	eur			Pages	de couleur			
1./1	oloured covers/				Colou	red pages/			
					ci-dessous,				
checked	checked below.			dans la méthode normale de filmage sont indiqués				ués	
significantly change the usual method of filming, are				bibliographique, qui peuvent modifier une image reproduite, ou qui peuvent exiger une modification					
may be bibliographically unique, which may alter any of the images in the reproduction, or which may				exemplaire qui sont peut-être uniques du point de vue					
may he								- nergii2 G6	
					exemplaire	qui sont peut	-6	tre uniqu	curer. Les détails de être uniques du point

Th to

The post of film

Ori beg the sion oth firs sion or i

The she TIN whi

Mag diffe enti begi righ requ met The copy filmed here has been reproduced thanks to the generosity of:

D.B. Weldon Library **University of Wastern Ontario**

The images appearing here are the best quality possible considering the condition and legibility of the original copy and in keeping with the filming contract specifications.

Original copies in printed paper covers are filmed beginning with the front cover and anding on the last page with a printed or illustrated impression, or the back cover when appropriate. All other original copies are filmed beginning on the first page with a printed or illustrated impression, and ending on the last page with a printed or illustrated impression.

The last recorded frame on each microfiche shall contain the symbol - (meaning "CON-TINUED"), or the symbol ▼ (meaning "END"), whichever applies.

Maps, plates, charts, etc., may be filmed at different reduction ratios. Those too large to be entirely included in one exposure are filmed beginning in the upper left hand corner, left to right and top to bottom, as many frames as required. The following diagrams illustrate the method:

L'exemplaire filmé fut reproduit grâce à la générosité de:

> D.B. Weldon Library University of Western Ontario

Les images tuivantes ont été reproduites avec le plus grand soin, compte tenu de la condition et de la netteté de l'exemplaire filmé, et en conformité avec les conditions du contrat de filmage.

Les exemplaires originaux dont la couverture en pepier est imprimée sont filmés en commençant per le premier plat et en terminant soit par la dernière page qui comporte une empreinte d'Impression ou d'illustration, soit par le second plat, selon le cas. Tous les autres exemplaires originaux sont filmés en commençant par la première page qui comporte une empreinte d'impression ou d'illustration et en terminant par la dernière page qui comporte une telle empreinte.

Un des symboles suivants apparaîtra sur la dernière image de chaque microfiche, selon le cas: le symbole -- signifie "A SUIVRE", le symbole ♥ signifie "FIN".

Les cartes, planches, tableaux, etc., peuvent être filmés à des taux de réduction différents. Lorsque le document est trop grand pour être reproduit en un seul cliché, il est filmé à partir de l'angle supérieur gauche, de gauche à droite, et de haut en bas, en prenant le nombre d'images nécessair Les diagrammes suivants illustrent la méthode.

1	2	3
---	---	---

1	
2	
3	

1	2	3
4	5	6

au'il

cet de vue

tion

ués

COMP

THE STATE OF THE S

BAL

1:

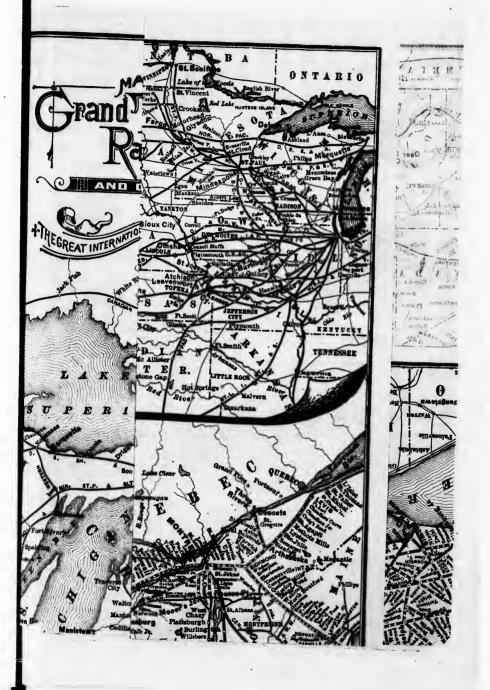
COMPLIMENTS OF THE RUNK RAILWAY

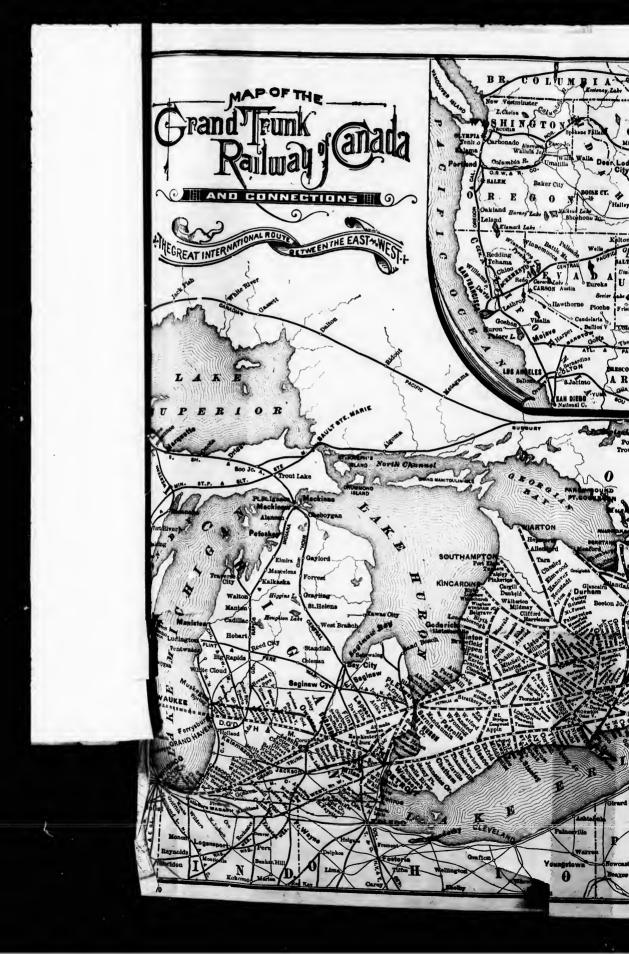
BALA FALLS

77

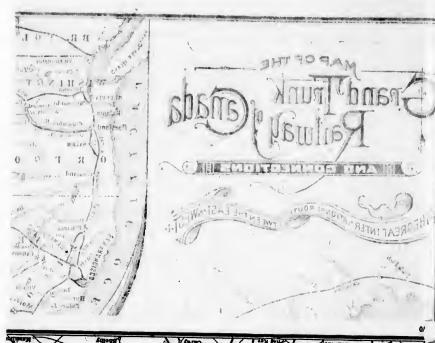
BARCLAY, CLARK & CO LITT

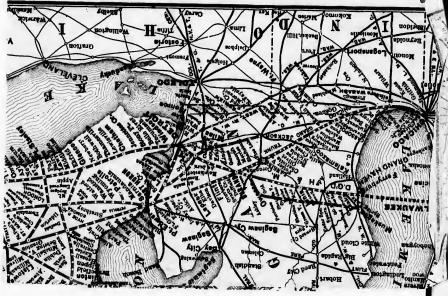

















NIAG

SUMMER RESORTS

REACHED BY THE

GRAND TRUNK RAILWAY

AND ITS

CONNECTIONS

INCLUDING

NIAGARA FALLS, PARRY SOUND, GEORGIAN BAY, MUSKOKA LAKES, LAKES SIMCOE AND COUCHICHING, MACKINAC ISLAND, MID.

LAND DISTRICT LAKES, THE THOUSAND ISLANDS,
RAPIDS OF THE ST. LAWRENCE RIVER, THE
WHITE MOUNTAINS, MONTREAL,
QUEBEC, THE SAGUENAY RIVER, RANGELEY LAKES.
AND THE SEA-SHORE.

ILLUSTRATED

PUBLISHED BY

A. H. DIXON & SON

TORONTO, CANADA.



MONTREAL STATION.

larg rich

ing

cou

recr of fi

in n

that find

Cana

find :

and

Cont

cars.

trip your

follor

grip

sumn

TO THE READER.



HIS work is especially designed to aid in the selection of a route for a summer tour in America, giving such descriptions as will show the avenues of approach, and what is to be seen and enjoyed at the principal pleasure resorts in a journey over the Grand Trunk Rallway and its connections.

Information as to Tickets and Fares can be obtained at Office of the Grand Trunk Railway, Dashwood House, No. 9 New Broad Street, London, E.C., Messrs. E. H. Wood & Co., Agents, Grand Trunk Railway, No. 24 North John Street, Liverpool, and at the offices of the Canadian Steamship Lines in Great Britain and throughout Europe.



OPERING WORDS.

ERY season thousands of Englishmen, Scotchmen and Irishmen are asking the question: "Where shall I spend my summer vacation?" They have gone year after year to the same old haunts in France, Italy, Austria, Switzerland, Turkey, and even way out on the plains of Palestine and Judea, and are tired of the same old scenes and attractions, and are seeking for progress fresh and new. If we told them that the

scenery of the new Dominion was .astly more beautiful than any they could find in the Old World, that the mountains were grander and loftier, that there were larger rivers and prettier lakes, that the climate was healthier and the sunsets richer and more beautiful than even in Italy, that there was finer fishing and hunting; and in short that there were greater facilities for real pleasure and solid enjoyment in this new Canada of ours, they would be inclined to turn up their noses and cry "chestnuts." But it is even so, as hundreds who have visited this country within the last few years can abundantly testify. Therefore we tell the tourist who contemplates spending a few weeks or a few months seeking rest and recreation amid new scenes on foreign shores to come to Canada, and with a view of finding out what are the boundless resources of this great country, we invite them to consult the pages of this small volume. Read the descriptions, which are in no way overdrawn, and examine the illustrations, and you will agree with us that in no part of the Old World, or of the New World for that matter, will you find such magnificent scenery and innumerable attractions as are to be found in Canada. And we may say further, in no other part of the world will the traveller find such excellent accommodations as are furnished by the Grand Trunk Railway and its connections. The Grand Trunk Railway has the finest road-bed on the Continent, the most comfortable and luxurious day coaches and palace sleeping cars. Every effort is made by the servants of the Company to make the tourist's trip pleasant and enjoyable. Before deciding, therefore, where you will spend your summer holidays, we invite you to examine the information contained in the following pages, feeling certain if you do so carefully, you will at once pack your grip and buy your ticket for Quebec if you want to reach America during the summer or fall season, or for Portland if during the winter or early spring.

id in the selecur in America, ow the avenues en and enjoyed a journey over its connections.

v Broad Street, and Trunk Raile offices of the aghout Europe.

SUMMER TRAVEL.

THE readers of these pages, should they be asked to name the most popular pleasure resorts of America, the first, on which there would doubtless be entire unanimity, would be the great Cataract which attracts visitors, not only from all parts of America, but from over the Atlantic, to gaze on the majestic waterfall, the sight of which has inspired the pen of many a poet, and the pencil of multitudes of artists, but to which neither pen nor pencil can do more than faint justice. inspiring though the sight of its mighty waters may be

Following Niagara, with greater or less accord in giving them precedence, would come the White Mountains, the Thousand Islands and the Rapids of the St. Lawrence, Saratoga, Lake George, the Adirondacks, the sea-side resorts of the New England coast, or the beautiful lakes and islands of the Muskoka and Parry Sound districts, which during the past few years have gained a continental reputation. For cities of spe-cial interest to summer tourists, those of Canada are deservedly prominent. Toronto, the bustling city by the lake; Ottawa, the Dominion Capital; Montreal, its commercial metropolis; quaint old Quebec, with its mediæval air, its fortified walls and foreign surroundings; these all come to mind in connection with this subject, as delightful places to visit in a summer tour, either from the salubrity of their climate, the charm of their situation and surroundings, or the associations connected with their history.

In considering this long list of summer resorts, if the reader's attention has not already been called to the subject, he may be surprised to learn that nearly all of them

are located on, or reached by,

THE GRAND TRUNK RAILWAY.

with its numerous divisions and immediate connections. This great highway of travel, reaching from the Atlantic coast to the great lakes, crossing and re-crossing the Canadian border, and serving alike the commercial and business interests of the United States and British America, has justly acquired the title of "The Great International Route." To this appellation it is fast adding, and with equal propriety that of in

na ci

su is

so

tra

ab

of

ald

on pra

rot

tha

the

Tr

Bo

eit

mo

and Hu

the

Poi

De

cit

Fre

tra:

way wit

ous

Sus

con

ern

Cer

with

tial

F

"THE GREAT TOURIST ROUTE OF AMERICA."

The diversified character of the country through which it passes, the many points of interest which it reaches, and the excellent facilities it offers to the travelling public in its superior equipment, through coaches, and sleeping and dining-car service, all conspire to give to this line an enviable reputa-tion, and make it a desirable route for the travelling public in general, and to the summer tourist in particular.

The diversity of scenery, already referred to, is strikingly manifest in considering the topography of the country it traverses. Probably no line of railroad on the American continent embraces in its route so great a variety. From the wave-washed Atlantic coast to the mighty inland seas whose waters swell the volume of the majestic St. Lawrence, a charming panorama of mountain, lake and river scenery passes in pleasing variety before the vision of the tourist, with the picture occasionally enlivened by charming villages and flourishing cities, or per-chance by a peaceful rural scene, its quiet repose only for the moment awakened as the rapidly moving train quickens its pulse from its usual beat, then leaves it to resume its peaceful stillness

Another interesting feature of this route is the fact that it lies partly in Canada and partly in the States, thus serving not only to add variety to the scenery, but facilitating an interchange of acquaintance between the citizens of the Union and the Canadian subjects of the Queen, the result of which can-

not fail to be mutually beneficial. The people of the Dominion, while pre-

senting less diversity of nationality than those of the States, are much less cosmopolitan, preserving their national characteristics in a more marked degree. This is especially true of the older and more conservative sections.

For illustration: The visitor from the States will find in the comparatively young City of Toronto beach to remind him of bustling Yankeedom. In the older City of Montreal one section is most decidedly English, another thoroughly French, both in people and architecture, while between is a homogeneous intermingling of other nationalities similar to that of American cities.

The ancient City of Quebec presents a still stronger contrast, it being thoroughly French to all intents and purposes, while its suburbs, where scarcely a word of English is to be heard, are strongly suggestive of

some foreign land.
Going still further from the border, the traveller meets with an Acadian simplicity absolutely refreshing, and the keen student of human nature will find in this feature alone of his visit to Canada an attraction

which no other trip could afford.

Whether this little work may meet the eye of the prospective summer tourist, whether on the golden coast of California, the broad prairies of the west, the "sunny south," or in the Eastern or Middle States, no better route for a vacation trip can suggest itself than to some of the localities described in the following pages.

In planning your summer journey, be sure that some portion of it is by the Grand Trunk Railway. You may reach it from Boston and other New England points, either at Portland, cr by the Central Vermont line at Montreal. From the Middle and South Atlantic States, taking in the Hudson River, Saratoga and Lake George, the Grand Trunk may be reached at Rouse's Point or St. John's. From the west, Chicago Detroit or Milwankee may be the inception of your tour by this line. From the former city a choice of several routes is presented. From the new Dearborn Station, the through trains of the Chicago and Grand Trunk Railway make close connections at Port Huron, with quick service, through coaches, sleeping-cars and dining-cars, forming a continuous through car line between Chicago and Suspension Bridge, New York and Boston. From the same station the trains of the 'Niagara Falls Short Line' make close connections with the Southern (Great Western) Division at Detroit. The Michigan Central also makes connection at Detroit with the Grand Trunk systems.

with the Grand Trunk system.

From Milwaukee a delightful trip may be made across Lake Michigan by the palatial steamer, "City of Milwaukee," to Grand Haven, thence by the Detroit, Grand Haven & Milwaukee Railway to Detroit, or,

if preferred, to Durand, there connecting with the

CHICAGO & GRAND TRUNK.

From Detroit, the tourist has the choice of going via Windsor and the Southern (Great Western) Division, or by the Detroit Division to Port Huron, and there connecting directly with the main line.

It will thus be seen that the Grand Trunk system is not only very extensive in itself, but is accessible from all parts of the country, its direct connection being the most important railway lines of America.

"THE NIAGARA FALLS ROUTE."

Under this name the Great Western Division (now termed the Southern Division) of the Grand Trunk has an international reputation. Extending from Windsor, opposite Detroit, and from Sarnia, opposite Port Huron, to the world-famous Cataract, it forms an important link in the great railway chain across the continent.

A trip through Canada by this line is one of interest and novelty. The long, level stretches of country, with easy grades and few curves, permit the making of fast time, and thus add materially to the comfort of the journey. Nor is the scenery devoid of interest. Flourishing towns and villages indicate the prosperity of the inhabitants, while many fine farms add to the attractiveness of the scene. In some sections the views to be obtained from the car windows are absolutely picturesque. This is particularly true of some bits of fine scenery near Dundas, approaching Hamilton. To avoid heavy grades the railway is built on the side of the mountain, which towers up in grandeur on the one hand, while on the other side you may gaze upon a charming valley far below, in which nestles the town, the whole forming a picture which becomes a genuine surprise to those who have formed the erroneous opinion that the scenery of this part of Canada is monotonous, from having travelled through it by some other route than the favorite Great Western.

This is also a DINING CAR LINE, and meals are served on the through express trains, east and west, in a style to suit the most fasticious.

During the season of navigation the "Empress of India," a first-class steamer, running between Toronto and Port Dalhousie, makes connection with Grand Trunk trains to and from Niagara Falls.

national Route."
fast adding, and
f
T ROUTE OF

of the country emany points of and the excellent velling public in arough coaches, service, all conenviable reputable route for the ral, and to the


already referred considering the traverses. Pron the American route so great a washed Atlantic eas whose waters ajestic St. Lawna of mountain, sses in pleasing the tourist, with vened by charmg cities, or per-scene, its quiet awakened as the ns its pulse from it to resume its

re of this route in Canada and ving not only to but facilitating nce between the e Canadian subtle of which canficial.

nion, while pre-

nion, while prelationality than uch less cosmoional characterlegree. This is and more con-

isitor from the



easi Rais sula Bay sett was Free stro has and hann samm water pure thesse minu Long reach water be error and sammater water be error water be

the C Atlan and a roo m Monta

SUMMER RESORTS.

The City of Portland.

Portland, in the State of Maine, the eastern terminal point of the Grand Trunk Railway, is beautifully situated on the peninsula in the south-western extremity of Casco Bay. It was first named Falmouth, was settled by an English colony in 1632, and was three times burnt in the wars with the French and Indians, while, in 1866, a fire destroyed \$10,000,000 worth of property. It has a population of some 40,000 inhabitants, and possesses broad, shaded streets and handsome public and private edifices, at the same time forming a centre to the numerous watering-places within reach, where the purest of sea air can be enjoyed. Among these are Old Orchard, Pine Point and Biddeford Pool, all of which are within a few minutes' ride by rail, while Peak's Island, Long Island and Chebeague Island can be reached several times daily by the steamers which ply in the bay. To those fond of the water, capital boating and yachting can here be enjoyed.

"The lonely shepherd's i.ve is still
To bask beneath a shady hill,
The herdsman roams the vale;
With both their fancies I agree
But mine the awelling, scooping sea
That is both hill and dale.

"Oh I who can tell that brave delight
To see the hissing wave in might,
Come rampant like a snake,
To leap his horrid crest and feast
One's eyes upon the briny beast,
Left Couchant in the wake."

The drives from Portland to Cape Cottage, the Ocean House, the Kirkwood and the Atlantic House cannot be excelled for roads and scenery. Portland is distant about 100 miles from Boston, and 300 miles from Montreal.

The White Mountains,

VIA GORHAM, ON THE G. T. R'Y.

The White Mountains—a mountainous chain of New England—commence in Maine and extend nearly across New Hampshire, where it has twenty bold peaks, with deep, narrow gorges, wild valleys, beautiful lakes, lofty cascades and torrents, being aprly designated the "Switzerland of America."

The discovery of these mountains is accredited to Darby Field, 1642; he found many crystals upon them which he mistook for diamonds, and for a long time the chain was called "The Crystal Hills." The Indians bore a great reverence for the mountains, believing them to be the abode of the Great Spirit, and rarely ascended the higher peaks, for it was reported among them that no one who scaled the sacred heights returned alive. The first settlement among the mountains was made in 1792 by a hunter and guide; the first bridle path to the summit of Mt. Washington was cut in 1819; in the following year a small party of gentlemen slept upon the summit of this mountain and named the different peaks.

Gorham, 90 miles from Portland, and the entrance to the mountains, offers the most striking views. The grandeur and beauty of the mountain scenery, and of the romantic, richly-wooded glens, through which, in an endless variety of silvery cascades and silent pools, run the rivers Androscoggin and Peabody, with their attendant brooks, delight all beholders. The drive by stage from Gorham to the Glen House is exceedingly pleasant, the scenery all around being grand in the extreme. For several years the summit of Mount Washington has been occupied during the winter as a station of the Meteorological Department of the

United States Army. In severe seasons the wind has been known to attain a velocity of roo miles an hour, and the thermometer has sunk to 59 degrees below zero. The mountains are becoming more and more popular as a summer resort, on account of their delightful temperature and wild and beautiful scenery.

Mountain, Bei

FRANKENSTEIN TRESTLE.

Mount Washington, 6,288 feet, is the highest peak east of the Rockies; an hotel at the top furnishes meals and lodging to tourists who desire to spend the night on the mountain. A newspaper is also published here, and the ride up the mountain, with its ever changing views, as the road winds, is one never to be forgotten. There are in these mountains many waterfalls,

some of there of great beauty, the most famous being the falls of Ammonosuc, descending more than 5,000 feet, in a course of 30 miles.

From the base of Mount Washington an ordinary railway brings us to Fabyans, from which excursions may be made to Twin Mountain, Bethlehem, or Franconia Notch,

the latter celebrated as the home of "The Old Man of the Mountain." This gigantic profile is seen from a point of observation down the Notch from the Profile House, and is strikingly suggestive in its grimness of the enduring inflexibility of the granite hills of which it forms a part.

In this vicinity are also Eagle Cliff, Echo Lake, Mount Lafayette, and the Flume, in which was formerly suspended the great boulder, since fallen in a spring flood.

The ascent of Mount Lafayette, which is the highest peak of the Franconia range, may be made on foot, but preferably on horseback, a bridle path extending from near the Profile House to the summit. The view from the crest of the mountain is very fine, second only to that from Mt. Washington.

Of the other attractions, Echo Lake claims a large share of attention. The little valley in which it is

situated has remarkable acoustic properties, and as the visitor sails over the surface of the lake, his voice is returned in oft-repeated echoes, finally dying among the more distant cliffs, with an effect surprisingly beautiful.

Hark! how the gentle echo from her cell
Talks through the cliffs and murmuring o'er the
stream

Repeats the accents we-shall-part-no-more.

du the bes on the lak firs the tur ser Atl 1 imp on o plac on t the enst Her casc its w As reac stand scen

ra

tri

op

boun mour avala fearficomp men, were remain unhanced.

the s

and p

knov

here

feet.

hmmonousue, defeet, in a course

t Washington an to Fabyans, from a made to Twin Franconia Notch, celebrated as the The Old Man of Jain." This gigans is seen from a observation down from the Profile and is strikingly in its grimness during inflexibility granite hills of orms a part.

vicinity are also iff, Echo Lake, afayette, and the which was formended the great since fallen in a od.

ent of Mount Lahich is the highof the Franconia ay be made on preferably on , a bridle path from near the ouse to the sumview from the the mountain is second, only to Mt. Washington. other attractions, e claims a large attention. The y in which it is oustic properties, er the surface of ed in oft-repeated the more distant isingly beautiful.

o from her cell surmuring o'er the

part-no-more.

THE CRAWFORD NOTCH.

This famous mountain pass is reached by a five-mile ride from Fabyans, either by rail or stage, as may be preferred, and the trip through it may be made by rail, in the open or Observation Cars, which are in use during the season of summer travel.

Near the "gateway" of the Notch stands the Crawford House, one of the oldest and best known of the mountain hotels, situated on a level plateau, about 2,000 feet above the sea level. Near the house is a little lake, from which rises the Saco River, at first a tiny stream, but as it goes on down the Notch, receiving accessions from brooks and cascades, it becomes an engine of energy, turning the busy spindles and rendering good service to mankind, until it loses itself in the Atlantic.

The scenery of the Notch is grand and impressive. The frowning walls tower up on either hand, in some places to the height of 2,000 feet. The railroad is built in some places on the side of the mountain, in others on trestle work, far above the valley below, the most lofty and extended being the Frankenstein trestle, shown in our illustration. Here and there a dashing waterfall or lovely cascade greets the visitor, as the train winds its way along the mountain side.

As the pass gradually widens, we soon reach the base of Willey Mountain, where stands the celebrated Willey House, the scene of the disaster of August 28, 1826, known as the Willey Slide. The mountain here towers above the house about 2,000 feet, and the sides are very precipitous. A terible storm raged on that fatal night, and the mountain streams overleaped their bounds. The soil and rocks on the steep mountain side became loosened, and an avalanche followed, crashing down with a fearful roar. The inmates of the house, comprising the Willey family and two hired men, nine in all, fled from the house, and were overwhelmed and perished. Had they remained in the house they would have been unharmed, as a huge rock in the rear divided the slide, which left the house untouched and passed by on either side. The scarred

path of the avalanche is pointed out from the train.

Opposite Mount Willey is Mount Webster, on the side of which is the lovely Silver Cascade, and the Flume; and near its summit is a cave, called the Devil's Den.

RANGELEY LAKES.

The Rangeley Lakes constitute a series of lakes in north-west Maine, in the great lumber region of Franklin and Oxford Counties, forming a portion of the most picturesque scenery on the American Continent. The chain consists of a number of distinct bodies of water, connected by small streams, and are best reached by the Grand Trunk lines from Portland, Quebec, or Montreal, to Bethel, thence by stage and steamer. The most remote, Oquossuc, or Rangeley Lake, 1,511 feet above the level of the sea, is thus connected with Uinbagog, partly in New Hampshire, 1,256 feet above the level of the sea, making a distance of nearly 50 miles, comprising a water surface of 80 square miles. The lakes abound in salmon and other delicate fish; two species of trout, weighing ten pounds, being found in these waters only, and secured with little trouble. This region is unrivalled for hunting and fishing grounds in the size, beauty and abundance of game, of which every variety is represented; while the charming climate and health-giving influences attract thousands of persons annually, who, after a first visit, become devoted, enthusiastic patrons; in fact, there is no more favorite resort for artists, tourists and sportsmen.

The Androscoggin is a river in Maine and New Hampshire, which rises in Umbagog Lake, running a course of some 160 miles, about half of it in each State. There is some beautiful scenery along this route, which is best reached by the line of the Grand Trunk Railway, via Berlin Falls. A favorite trip is up the Magalloway River to Parmachenee Lake, a perfect paradise for the lover of sport, provided with a romantic, rustic, and comfortable hotel, situated almost in the centre of the lake.

From Berlin Falls the best and most varied route is along the Androscoggin

River, over a fine stage road, to Chandler's Hotel, the nearest point to several small lakes called Millsfield Ponds. From this point Umbagog Lake is fourteen miles distant, where the steamer may be taken across the lake, and a short drive will land the tourist at Richardson Lake, the first of the Rangeley chain of lakes. There are pleasant trips by steamer up the Magalloway River,

a point of special interest in that connection being the Aziscohos Falls, surrounded by the grandest of scenery, while old Aziscohos Mountain has no rival except the famous White Mountain peaks in the New England States. Lake Winnepesaukee is also usually visited on the way to or from the Mountains, and may be approached from different directions. It lies in the Counties of Carroll and Belknap, is very irregular,

in form and is about twenty-five miles long.
Guides can be obtained at reasonable
rates, and the lover of the rod or gun will
always be insured the best of sport.

Quebec.

There is no city in America more famous in the annals of history than Quebec, and few on the Continent of Europe more picturesquely situated. Whilst the surrounding scenery reminds one of the unrivalled views of the Bosphorus, the airy site of the citadel and town calls to mind Innspruck and Edinburgh. Quebec has been well termed the "Gibraltar of America," and is the only walled city on the continent. The scenic beauty of Quebec has been the subject of general eulogy. The majestic appearance of Cape Diamond and the fortifications—

the cupolas and minarets, like those of an Eastern city, blazing and sparkling in the sun-the loveliness of the panorama-the noble basin, like a sheet of purest silver, in which might ride with safety a hundred sail of the line the graceful meandering of the River St. Charles, - the numerous village spires on each side of the St. Lawrence. -the fertile fields, dotted with innumerable cottages. the abodes of a rich and mora peasantry-the



WOLFE'S MONUMENT.

distant Falls of Montmorency—the parklike scenery of Point Levis—the beautcous Isle of Orleans—and, more distant still, the frowning Cape Tourmente, and the lofty range of purple mountains of the most picturesque forms which bound the prospect, unite to form a conp d'ail, which, without exaggeration, is scarcely to be surpassed in any part of the world. Few cities offer so many striking contrasts as Quebec. A fortress and a commercial city together, built

The beauty the tor Falls

upo

an e

wri

the

tutio

bina

men

and

by t

the

with

succ

sout

hype

that

reso

the c

calm

of th

earn

Plair

grap

langi

w

upon the summit of a rock, like the nest of an eagle, while her vessels are everywhere wrinkling the face of the ocean; a city of the middle ages by most of its ancient institutions, while it is subject to all the combinations of modern constitutional government; a European city by its civilization and its habits of refinement, and still close by the remnants of the Indian tribes and the barren mountains of the north; a city with about the same latitude as Paris, while successively combining the torrid climate of southern regions with the severities of a hyperborean winter.

nrivalled views

e of the citadel

ruck and Edin-

ell termed the

id is the only

t. The scenic

the subject of

tic appearance

fortifications-

the cupolas and

minarets, like

those of an

Eastern city,

blazing and

sparkling in the

sun-the love-

liness of the

panorama-the

noble basin,

like a sheet of

purest silver,

in which might

ride with safety

a hundred sail

of the line -

the graceful

meandering of

the River St.

Charles, - the

numerous vil-

lage spires on

each side of the

St. Lawrence.

-the fertile

fields, dotted

with innumer-

able cottages.

the abodes of a

rich and mora peasantry—the

cy-the park-

-the beauteous

listant still, the

and the lofty

i the prospect,

which, without

e surpassed in

cities offer so

uebec. A fort-

together, built

Who is there on the American continent that would not wish to see Quebec? The resolute Champlain, the haughty Frontenac, the devoted Laval and the chivalrous Montcalm repose here, resting amid the scenes of their labours, after the turmoil of their earnest lives, while a monument on the Plains of Abraham bears the inscription, as graphic and expressive as any in the English language, "Here died Wolfe, victorious,"



WOLFE'S COVE.

The surrounding district is famed for its beauty, and is filled with objects of interest to the tourist. One of the principal drives is to Falls of Montmorency, eight miles from the



the garden and market their products, the old cottage where Montcalm had his head. quarters, near the scene of the first struggle for the possession of the city-until we reach the Montmorency River, with its "Natural Steps" and the Falls, 50 feet wide and 250 feet high. A solid mass of water falls, like a gossamer veil of beauty, into the stream below and disappears in the St. Lawrence; small streams on each side, parted strands of light, follow the rocky seams, in a delightful tangle, down the chasm. No drive of the same distance, anywhere in the world, affords so much pleasure to the tourist as does this eightmile drive to the famous Falls of Montmorency. The charming and romantic Falls of Lorette should also be visited; of them a writer says: "The Lorette cascade would give fame and fortune to any spot in England or France."

THE SAGUENAY.

From Quebec, by the palatial steamers of the Richelieu & Ontario Navigation Co., which run in connection with the Grand Trunk, some most enchanting trips on the Lower St. Lawrence may be made.

The Saguenay is unquestionably one of

the most remarkable rivers on the continent; it is the outlet of the great Lake St. John, into which eleven rivers fall. The Saguenay is not properly a river. It is a tremendous

leagues of distance, have made the Saguenay unique amongst rivers, and it is yearly visited by thousands of tourists as one of the chief curiosities of the Western World.

The Saguenay

is 142 miles

down the St.

Lawrence

from Quebec,



TADOUSAC, AT MOUTH OF SAGUENAY RIVER.

chasm, like that of the Jordan Valley and the Dead Sea, cleft for 60 miles through the heart of a mountain wilderness. The bed of the river is 100 fathoms lower than that of the St. Lawrence. The shores were stripped of their forests by a great fire in 1810, but there are large numbers of hemand in the run down the Island of Orleans is passed, and 70 miles below Quebec are the celebrated Falls of St. Anne. Five miles below this again is met with sad memories as the resting place of some 6,000 Irish

ries as the resting place of some 6,000 Irish emigrants. Ninety miles down stream is Murray Bay, a favorite watering-place of the St. Lawrence River, picturesquely situated amid frowning hills and wild scenery.

Riviere du Loup passed, a couple of hours

conveys the expectant traveller to Tadousac, at the mouth of the Saguenay; the scenery of the landward environs is described in the name, which means, in the English language, knobs or mamelons. The original name



HA-HA BAY, SAGUENAY RIVER.

lock and birch trees in the neighbouring glens. The awful majesty of its unbroken mountain shores, the profound depth of its waters, the absence of life through many of the Saguenay was Chicoutimi, which signifies "deep water," and was so called by the Northern Indians, who here first encountered the profound depths of the was f space charg as if back crash and c treme 68-por volley hoars lowing

"S

tho

mai

hei

1,00

Car

Bay

dee

and

or b

asce

and

solitue mouni intrus le the Saguenay river; the present name is a corruption of d it is yearly "St. Jean Nez." The water of the river, rists as one of though crystal in its clearness, appears in Vestern World. many places black as midnight from the The Saguenay height of the awful cliffs which rise sheer to is 142 miles 1,000 and even 2,000 feet above the water. down the St. Cape Eternity, at the entrance to Trinity Lawrence Bay, springs 2,000 feet upwards, and the from Quebec, river at its feet is more than 600 fathoms and in the deep. The echo in the bay is wonderful. run down the and is usually tested by discharging a gun Island of or blowing a whistle. When the Flying Fish Orleans is ascended the river with the Prince of Wales passed, and and his suite, one of the heavy 68-pounders 70 miles below Quebec are the celebrated Falls of St. Anne. Five miles below this again is met ith sad memo-

ome 6,000 Irish
own stream is
tering-place of
uresquely situl wild scenery.
couple of hours
conveys the
expectant traveller to Tadousac, at the
mouth of the
Saguenay;

the scenery of the landward

environs is

described in

the name,

which means,

in the Eng.

lish language,

knobs or ma-

melons. The

original name

outimi, which


was so called

vho here first

depths of the

Seven miles from the Saguenay is "Ha-Ha Bay," which is ascended between lofty and serrated ridges, bristling with sturdy and stunted trees. So broad and stately is this inlet, that it is said that the early French explorers ascended it in the belief that it was the main river, and the name originated from their exclamations on reaching the end, either of amusement at their mistake, or of pleasure at the beautiful appearance of the meadows.

Twenty miles further up is Chicoutimi an interesting village situated on the junction of the Chicoutimi River with the Sa-



CAPES ETERNITY AND TRINITY,

was fired oft near Cape Trinity. "For the space of half a minute or so after the discharge there was a dead silence, and then, as if the report and concussion were hurled back upon the decks, the echoes came down crash upon crash. It seemed as if the rocks and crags had all sprung into life under the tremendous din, and as if each was firing 68-pounders full upon us, in sharp, crashing volleys, till at last they grew hoarser and hoarser in their anger, and retreated, bellowing slowly, carrying the tale of invaded solitude from hill to hill, till all the distant mountains seem to war and groan at the intrusion."

guenay. The Saguenay is navigable for a few miles further up before it is broken by rapids. The Chicoutimi River runs a short but violent course of ten miles from Lake Kenogami, broken by almost continuous rapids and falls.

THE LAKE ST. JOHN REGION.

Chicoutimi is no longer the most northern point reached by civilization, or frequented by the tourist. Some 60 miles above Chicoutimi, the majestic Saguenay flows out of the great Lake St. John, the largest lake in the Province of Quebec, 30 by 25 miles in extent, surrounded by the most fertile lands in Lower Canada, and which have resulted in the construction of the Quebec & St. John kalway. Lake St. John is a magnificent sheet all water, abounding in fish, such as the ouraniche (land-locked salmon), pike, dace, and other smaller kinds, which afford the disciple of Izaak Walton excellent sport, Only on a very fine day can the other side of the lake be seen; at all other times it conveys the impression of an inland sea. On a calm day its bosom is like a mirror; but let a stiff north breeze blow for a couple of days, and white caps will be seen everywhere, while breakers roll on its shores which would do credit to the Atlantic. Folthree hundred miles, while the Mistassimi is traversed for a distance of 20 miles, by 2 steamboat recently built, capable of carrying 300 persons. The whole of this northern region abounds with lakes, all of them literally stocked with fish, especially the spotted trout, some of which have been caught weighing from 10 to 14 pounds. The region is remarkably healthy, the air cool, the soil dry and hard, and on many a lake a campfire has never been lit. In short, the tourist can spend a month in this district with perfect enjoyment. The Adirondacks are not more famous than these woods and waters of the north will soon be.

Lake Edward, about midway between



LAKE ST. JOHN.

lowing up the west shore of the lake, the scenery is very fine. A distant blue point, hardly visible at first, gradually resolves itself into a long coast line, dotted with farms, villages and churches, reminding one of the St. Lawrence below Montreal. The eye never tires of the beautiful landscape, so varied and full of interest. Lake St. John is distant from Quebec 190 miles, and trains ru. saily. This line opens up a most interestin, and unique section of country to the summer can't and sportsman, being characterized to great natural beauty, covered with magnificent forests, and penetrated in all directions by many and great rivers. The Paribouc, which empties itself into Lake St. John, is navigable to canoes nearly Quebec and Lake St. John, is a lovely lake, twenty-one miles in length, swarming with large trout of a kind peculiar to this lake, having a dark red thish.

Among other points that be mentioned Lake St. Joseph, surrounded by mountains, the very base of which is almost touched by the little steamer plying on its waters.

The Eastern Townships.

The Eastern Townships comprise a portion of the Province of Quebec south of the River St. Lawrence and adjoining the frontier of the United States, and call for particular mention. The chief town is Sherbrooke, with a population of some 8,000, at

e Mistassimi 20 miles, by a able of carrythis northern of them literly the spotted been caught . The region cool, the soil lake a camp-rt, the tourist rict with per lacks are not ls and waters

way between




a lovely lake, varming with to this lake,

e mentioned by mountains, st touched by waters.

nsbips.

mprise a porbec south of adjoining the and call for town is Sherome 8,000, at



the junction of the Magog and St. Francis rivers.

Compton is the centre of a rich farming and stock-raising country. Here is the celebrated establishment of the Honorable Senator Cochrane, known to all stock-raisers in the United States and Great Britain; in fact, the choicest and most valuable cattle are here.

Montreal.

Montreal, the commercial capital of the Dominion of Canada, and the "Queen of



VICTORIA BRIDGE.

the St. Lawrence," is one of the most beautiful cities on the continent. It is situated on an island, at the confluence of the Ottawa and St. Lawrence rivers, containing close on 200 square miles, and which, from its fertility, has been called the "Garden of Canada." Montreal is distant from Quebec 172 miles, from Toronto 333 miles, and from Ottawa 120 miles.

The river front is lined for over a mile with lofty and massive walls, quays and terraces of gray limestone, unequalled elsewhere in the world, except at Liverpool, Paris and St. Petersburg.

Montreal was founded in 1640, or the site of an Indian village, called Hochelaga, which was visited by French Jesuit mission-

aries in 1542, nearly a hundred years before a permanent settlement was made. Mount Royal, from which the city derives its name, rises 700 feet above the river level, and on the high ground around it are many elegant private residences, and a fashionable drive extends around the mountain, bordered by gardens and ornamental enclosures, and affording fine views in all directions. Its ecclesiastical buildings are well worthy of notice. The new Roman Catholic Cathedral of St. Peter, built in imitation of St. Peter's at Rome, is a noble structure, crowned by five domes, one of them 250 feet high. I hough smaller than the former Cathedral, the Church of Notre Dame is one of the finest churches on the Continent of America; the view from one of the towers, in which hangs "Gros Bourdon," the great bell, is very extensive and interesting. Christ Church Cathedral is the best representative of English Gothic architecture in America.

By means of the Grand Trunk Railway, Montreal is connected with the Western Provinces, and with Chicago and the Western States. On the south it connects, at Rouse's Point, with the railways for New York City, for Ogdensburg, and the whole system of roads in Western and Southern New York. At St. John's it connects with the roads to Boston and New England; at Quebec it connects with the Intercolonial Railway, and thus with the Maritime Provinces; and is in reality, as well as in name, the Grand Trunk Railway of Canada. The new Bonaventure Station accommodates, in addition to the Grand Trunk trains, those of the Central Vermont, and Delaware and Hudson Canal Company.

The Victoria Bridge, which crosses the St. Lawrence at Montreal, is one of the greatest engineering works of the world. It is the longest tubular bridge ever erected, and was completed in 1859 at a cost of \$6,300,000; its length is 9,184 feet; 3,000,000 cubic feet of masonry were used in its construction; 8,250 tons of iron were used in tubes, and the force of men employed was over 3,000. The tubes rest on twenty-four piers, the main tubes being sixty feet above the summer level of the river.

St. Mont by the frequence sesses the C Ottaw bridge are fluoreten from the control of the contro

Soon We'll Re Th Ottaw Shall Saint

Fain

Our .

one of in the visit rapid healthful above to the Grand the land and sible, the between

of delight orating a boating the vicin ties for a hotel, de rock, cor adjacent of the hotel of the hotel the the rock to the hotel the h

visit this

ST. ANNE.

red years before

s made. Mount

derives its name,

er level, and on

ire many elegant

ashionable drive

ain, bordered by

enclosures, and

directions. Its

well worthy of

Catholic Cathe-

imitation of St.

noble structure,

ne of them 250

than the former

Notre Dame is

on the Continent

one of the towers, irdon," the great

iteresting. Christ

est representative

ture in America.

Trunk Railway.

ith the Western

go and the West-

it connects, at ailways for New

g, and the whole

rn and Southern

it connects with

New England; at

the Intercolonial

Maritime Prov-

well as in name,

of Canada. The

accommodates, in

unk trains, those

nd Delaware and

ich crosses the St.

one of the greatest

world. It is the

r erected, and was

ost of \$6,300,000;

,000,000 cubic feet

its construction;

sed in tubes, and

d was over 3,000.

our piers, the main

bove the summer

St. Anne (Bout de l'Isles) is 21 miles from Montreal, and may be reached in an hour by the Grand Trunk Railway. It is much frequented in the summer season, and possesses an ancient church much revered by the Canadian boatmen and voyageurs. The Ottawa is here crossed by a fine railway bridge, and the famous rapids of St. Anne are flanked by a canal. Here Tom Moore wrote his Canadian boat song, beginning:

Faintly as tolls the evening chime,
Our voices keep tune, and our oars keep time.
Soon as the woods on the shore look dim
We'll sing at St. Anne's our parting hymn.
Row, brothers, row; the stream runs fast,
The Rapids are near, and the daylight's past.

Ottawa's tide! this trembling moon
Shall see us float o'er thy surges soon.
Saint of this green isle! hear our prayers;
O, grant us cool heavens and favoring airs!
Blow, breezes, blow; the stream runs fast,
The Rapids are near, and the daylight's past.

BELŒIL MOUNTAINS.

One of the most attractive summer resorts in the vicinity of Montreal, and one which is rapidly growing in Fopularity, is the healthful and elevated plateau known by the above title. It is reached by the trains of the Grand Trunk Railway to St. Hilaire, and the frequent train service on the Portland and Quebec line makes it very accessible, there being five daily trains each way between Montreal and St. Hilaire.

This resort, in addition to the attractions of delightful scenery and a healthful, invigorating atmosphere, affords excellent fishing, boating and bathing, a magnificent lake in the vicinity furnishing abundant opportunities for these recreations. There is a fine hotel, delightfully located on a high table rock, commanding a beautiful view of the adjacent country. There are also delightful promenades, secluded groves, and, what is of the highest importance at a summer resort, the purest of spring water and perfect drainage.

The summer tourist may conveniently visit this locality by stopping off in the

journey between the east and the west, or may make it a side trip from Montreal, as desired.

Montreal to New York.


The route to New York City from Montreal lies among some of the most celebrated scenery of America. It embraces Lake Champlain, Fort Ticonderoga, the Adirondacks, Lake George, Saratoga Springs, the Catskills, and the magnificent scenery of the Hudson River. Leaving Montreal by the Grand Trunk Railway, and crossing the St. Lawrence by the famous Victoria Bridge, connection is made at Rouse's Point with the Delaware & Hudson Line. From this point the journey southward may be pursued entirely by rail, or partly by steamer, as desired. If the latter, the tourist may enjoy a delightful trip from Plattsburg to Ticonderoga, over the waters of the beautiful Lake Champlain, among the scenery made memorable by the annals of history.

ROUSE'S POINT.

Rouse's Point is picturesquely situated on historic Lake Champlain, between the Adirondacks and Green Mountains, whose lofty peaks form a picture of enchanting beauty, as, like majestic sentinels, they stand guard over the placid and cooling waters of beautiful Champlain. Fort Montgomery is located here, on the site of old "Fort Blunder," which name was given from the fact that it was built on Canadian soil, thereby laying the foundation of the famous Ashburton Treaty.

It was at Rouse's Point, also, that the lake was entered at the time of its discovery, July 4, 1609, by Champlain, after whom it was named.

It is one of the pleasantest and healthiest spots in Northern New York, and added to the beautiful location, the cool nights and balmy days, and honored historical waters, there are health and life-giving waters, and also a valuable sulphur spring. Excellent fishing is to be obtained here, black bass, pike, pickerel, mascalonge and yellow being



abun is ev

Th New prese touris lization journ verita

VICTORIA SQUARE, MONTREAL.

abundant; while the hotel accommodation is everything that could be desired.

THE ADIRONDACKS.

The mountain region of North-western New York, known as the Adirondacks, presents many attractions to the summer tourist. Surrounded on all sides by civilization, the traveller has only to pursue his journey a few miles to find himself in a veritable wilderness. Once fairly beyond

the haunts of men he reaches the forest fastness, and is alone with Nature and her children. The atmosphere is charged with the balsamic odor of the pine and spruce, and the clear waters of mountain streams lend their health-giving properties to make the region a delightful retreat for the invalid or the toil-worn seeker for recreation and variety.

The celebrated Au Sable Chasm is reached by the Delaware & Hudson Road from Plattsburg, or by stage from Port Kent, and is well worthy of a visit.

Lake George is a long, narrow body of water, dotted with beautiful islands, and surrounded by attractive mountain scenery. It is one of the most fashionable summer resorts of America, its proximity to Saratoga bringing the two into natural association by pleasure-seekers. The summer houses of wealthy New Yorkers are numerous on its shores, and elegant hotels and superior boarding-houses are found at Caldwell, the fashionable centre for this locality.

Mount Marcy, 5.337 feet in height; sexceeded in this part of the country only by Mount Washington. The peaks of the Adirondacks are conical, the slopes abrupt, and the scenery is wild and grand. The rivers Saranac and Au Sable flow from them north-east, and the Hudson, Cedar, and

Boreas to the south. In the tract are many ponds and lakes; Racquette Lake, very irregular in outline, being the

largest. The Adirondack region once abounded in caribou, moose, deer, bear, panther, beaver, otter, and smaller game; it is still a favorite hunting country, and is famous for salmon, trout, pike and other game fish. It is now one of the most popular summer resorts for those who desire life in camp, or wild scenery.

SARATOGA SPRINGS.

Lying in the direct highway of pleasure travel, and with an established reputation, the Saratoga Springs may well be



KATTERSKILL FALLS.

VICTORIA SQUARE, MONTREAL.



MONTREAL TO NEW YORK VIA DELAWARE AND HUDSON ROUTE.

rea 28 mi H mi Th fro vis ho of сa son Fo vill Lal the dri and Sar ing are car and pre nes iror ch a min Sa

inc

De M

great Indiffrant built eral in the built and lish School

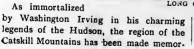
by leger Cats

included as a stopping place between Montreal and New York. These famous springs, 28 in number, are situated on a plateau 10

able to all readers of American fiction. The tide of summer travel has made them scarcely less conspicuous in modern lore

miles west of the Hudson, and 32 miles from Albany. There are annually from 40,000 to 50,000 visitors, while the hotels, which are of great magnitude, can accommodate some 20,000 people. Four miles from the village is Saratoga Lake, reached by the Boulevard, a drive 100 feet wide, and lined with trees. Six of the springs of Saratoga are sprouting springs; and all are charged with carbonic acid gas, and variously impregnated with magnesia, sulphur and iron; some are chalybeate. The mineral springs of Saratoga were greatly used by the Indians. The first frame house was built there by General Philip Schuyler in 1784; the large hotels have been built since 1815; and here the English under Peter Schuyler defeated the French under De Manteth in 1693.







LONG GALLERY, AU SABLE CHASM.

so delightful are they to the visitor, not only for their intrinsic attractions, but from the legends associated with the various localities



SCENES ALONG THE OTTAWA.

Sweet flowery place, I first did learn of thee;

Ah! If I were my own, my dear resorts
I would not change with princes' stately courts,—Drummon

wher with game An are a only point and sever, beaut tains Point, Hudschool Clove, This rihead tapoint forms a rushes ther do of 40 a around and beauther with the control of the control o

ottav
minion
situated
with th
scenery
tiful in t
tains w
north ar
chain of
house o
not easil
the hills
diere wh
pile of
form a m
diere Fa
are consi
portance
Niagara,
enough to
of the In

where, according to Irving, Rip Van Winkle, with dog and gun, wandered in search of game, and slept his memorable long nap.

An immense number of summer boarders are accommodated through this region, not only in hotels, which are excellently appointed, but also in countless farm houses and village homes. The views from the several peaks are wonderfully varied and beautiful, reaching from the Green Mountains in Vermont to the Highlands at West Point, and taking in nearly 100 miles of the Hudson River and valley. The highest point is the top of Overlook, 3,800 feet; other prominent elevations are Hunter Mountain, High Peak, and Round Top. One of the sights of the region is "The Clove," or ravine, and the falls therein. This ravine is about five miles long; at its head two rivulets unite and flow rapidly to a point where the mountain divides and forms a deep hollow, into which the brook rushes over a cascade of 180 feet; and further down are other falls, one 80 and another of 40 feet. The ice formation in winter around the highest fall is particularly grand and beautiful.

Ottawa.

Ottawa, the political capital of the Dominion of Canada, is most picturesquely situated at the junction of the Rideau River with the Ottawa. Next to Quebec, the scenery around Ottawa is the most beautiful in the Dominion. The range of mountains which closes in the horizon to the north and east is the last of the picturesque chain of the Laurentides; from the summer house on Parliament Hill the view is one not easily forgotten. The broad river below the hills glowing in the sunset, the Chaudiere white with spray, and the magnificent pile of public buildings, all contribute to form a most striking landscape. The Chaudiere Falls, a pleasant drive from Ottawa, are considered by many to rank next in importance, beauty and grandeur to those of Niagara, and the cataract is remarkable enough to have impressed even the stolidity of the Indians; for in old days they always

threw a little tobacco into the Chaudiere (the name signifying a caldron) before commencing the portage to the quiet above. Close at hand are the timber "slides," by which the lumber from the upper river passes down without damage to the navigable water below. To go down these slides upon a crib of timber is a unique experience a visitor should endeavor to make; for, while it is unattended with danger, the novelty and excitement are most absorbing. Close to the city are also the Rideau Falls and the Rideau Canal, connecting the Ottawa and St. Lawrence rivers, excavated at the base of a ravine 150 feet below the roadway. The great sight at Ottawa is, however, her magnificent pile of Government buildings. They cover an area of four acres, and occupy a very commanding site on the river bank; they are built in the Italian-Gothic style, and were erected at a cost of \$3,000,000. The library is the most architecturally beautiful building for the purpose in America. It is polygonal in shape, with a buttress at each of its 16 angles, upon which are flying buttresses, which support the dome. The library contains over 100,000 volumes. Rideau Hall, the residence of the Governor-General, is during the session of Parliament the scene of much gayety and hospitality.

The Thousand Islands.

In descending the St. Lawrence from Kingston by the Richelien and Ontario Navigation Steamers the far-famed Thonsand Islands are reached. There are in reality some 1,800 of them, packed in a river stretch of 40 miles, and there is no more favored summer resort in America than

Amid the thousand isles that seem The joy and glory of the stream.

The width of the river is here about seven miles, the rocky wood-clad group of islets separating the deep, strong-running channels. Imagine a vast English park, with its massive trees, its hills and slopes, and its laps of verdure. Replace its green turf with water, blue, transparent and crystalline. Over an area twelve leagues long and

SCENES ALONG THE OTTAWA.

Sweet flowery place, I first did learn of thee;

Ah! if I were my own, my dear resorts
I would not change with princes' stately courta,—Drumm

two or three wide, on whichever side you turn your eyes you see nothing but islands of every kind and form-some raising their pyramidal heads boldly above the water, others lying just above the level of the river as if bowed to receive its blessing as it passed. Some are bristling with firs and pines, others lie open and level like a field awaiting the husbandman's care. Some are but an arid rock, as wild and picturesque as those seen among the Faroe Islands; others have a group of trees or a solitary pine, and others bear a crown of flowers, or a little hillock of verdure like a dome of malachite. among which the river slowly glides, embracing with equal fondness the great and

5.5Hg

THE THOUSAND ISLANDS.

the small, now receding afar and now retracing its course, like the good patriarch visiting his domains, or like the god Proteus counting his snowy flocks. In the old Indian days this beautiful extent of the river was called Manatoana, or Garden of the Great Spirit, and well might the islands, when covered with thick forests, the deer swimming from wooded isle to wooded isle, and each little lily-padded bay nestling in among the hills and bluffs of the island, and teeming with water-fowl, seem to the Indian, in his halfpoetic mood, like some beautiful region dedicated to his Supreme Deity. In the bays and by the sides of the islands is excellent fishing, bass and pickerel being the principal fish, but the famous maskalonge is sufficiently numerous to warrant the fisherman in expecting an electric bite from him at any moment which will test both his strength and skill.

The Thousand Islands may be also reached from Gananoque, a thriving and enterprising town on the St. Lawrence, by steamer, while the finely equipped vessels of the Richelieu & Ontario Navigation Company pass here in daylight from Toronto to points east, and also make the exciting passage of the Lachine Rapids.

THOUSAND ISLAND PARK.

More widely known, perhaps, than any of the other St. Lawrence resorts, is the great camp-meeting park of the Methodist denom-

ination bearing the above title. It is located at the upper end of Wells' Island, and has rapidly grown to large proportions, combining, as it does, the religious, social and pleasure-seeking elements, often united in the same individuals. It has a large village of permanent c. rages, which is greatly increased in the summer by the "cotton houses" of those who come for a brief stay either in attendance upon the religious services or for a short respite from business in camp life. It has a post office, public buildings, stores, and the conveniences of town life,

together with boat-houses, landings, dockroom, etc., and being in the main channel of the river, it is readily accessible to visitors, as the boats make it one of their important landings.

Westminster Park is on the lower portion of Wells Island, and is also under the control of a religious association, being owned by, a regularly chartered society called the Westminster Park Association. The park comprises about five hundred acres, occupying an irregular neck of upland, rising in some places to a commanding height, overlooking the scene for miles in extent. Tasteful cottages occupy the building lots into which a large portion of the park has been divided. Directly opposite from this park, on the New York shore, and well worthy of a visit, is

La ent pop sur dio up and for pur bea of s with by h com is ne of t Cast

So

calle blan are ada York oppo

Re

Broc

a pr

land

St. L
in its
ment
churc
dor,
pecul
seen i
are c
reman
dryne

cities, each of The for gatchi Lawre foliage th his strength

be also reached, and enterprising a steamer, while f the Richelieu pany pass here points east, and e of the Lachine

PARK.

aps, than any of rts, is the great ethodist denomabove title. It er end of Wells' oidly grown to ombining, as it ocial and pleats, often united uals. It has a anent c rages, creased in the tton houses" of r a brief stay upon the relia short respite mp life. It has uildings, stores, es of town life, landings, docke main channel ssible to visitors, their important

ne lower portion to under the conon, being owned the conon, being owned the ciety called the ciety called the ciety. The park ared acres, occupland, rising in ng height, overnextent. Tastecilding lots into a park has been from this park, and well worthy

ALEXANDRIA BAY.

Sometimes called the "Saratoga of the St. Lawrence." As a summer resort it is fairly entitled to the name, being one of the most popular watering places in America. Its summer hotels are among the most commodious and attractive to be found anywhere, while private cottages and villas have sprung up on every available site, both on the shore and on all the islands near. The facilities for fishing and boating, combined with the pure and invigorating atmosphere, and the beautiful scenery, attract to the place a tide of summer visitors ever increasing in volume with each succeeding year. The approach by boat is charming, as the pretty cottages come in view all along the shore, succeeded by the imposing hotel fronts as the harbor is neared. Among the handsome villas, that of the late Dr. J. G. Holland, "Bonnie Castle," is a conspicuous object, occupying a promontory which projects just below the landing.

The last of the Thousand Islands are called the Three Sisters, from their resemblance and proximity to each other. They are nearly opposite Brockville on the Canada shore, and Morristown on the New York side, the two towns being directly opposite each other.

BROCKVILLE, named in honor of General Brock, is called the "Queen City of the St. Lawrence," and there is something regal in its appearance to warrant the bestowment of the title. Its glittering towers and church spires give an appearance of splendor, which the tourist will observe is a peculiarity of the Canadian cities to be seen in his trip, the metal with which they are covered retaining its brightness in a remarkable degree, owing to the purity and dryness of the atmosphere.

OGDENSBURG AND PRESCOTT.—These two cities, like those last mentioned, are opposite each other, and are both important points. The former lies on both sides of the Oswegatchie River, at its junction with the St. Lawrence. On account of its beautiful foliage, it has been appropriately entitled

Maple City. Its extensive river front, with its railroad facilities, gives it a decided advantage as a grain port. Large elevators and warehouses, for the transhipment of grain and other freight from the lake steamers, are among the important enterprises of the place. Prescott, on the Canadian shore, has in its vicinity several places of historical interest, among them being "Windmill Point" and "Chimney Island." Here, also, the tourist may resume the journey by rail, if satiated with steamboating; but those who have never made the trip through the rapids will desire to remain on the boat to the finish at Montreal. A perceptible increase in the velocity of the current now begins to awaken interest among the passengers, and the boat is soon in the famous

LACHINE RAPIDS.

Lachine is nine miles from Montreal, and is a deservedly favorite summer resort; it was so named by Champlain in 1613, because



SHOOTING LACHINE RAPIDS.

he believed that beyond the rapids the river led to China (La Chine). The passage of these rapids, the most interesting on the St. Lawrence, is thus graphically described: "Suddenly a scene of wild grandeur burst upon the eye. Waves are lashed into spray and into breakers of a thousand forms by the submerged rocks, which they are dashed against in the headlong impetuosity of the river. Whirlpools, a storm-lashed sea, the chasm below Niagara, all mingle their sublimity in a single rapid. Now passing with lightning speed within a few yards of rocks,

which, did your vessel but touch them, would reduce her to an utter wreck before the crash could sound upon the ear; did she even diverge in the least from her course-if her head were not kept straight with the course of the rapid-she would be instantly submerged and rolled over and over. Before us is an absolute precipice of waters; on every side of it breakers, like dense avalanches, are thrown high into the air. Ere we can take a glance at the scene. the boat descends the wall of waves and foam like a bird, and in a second afterwards you are floating on the calm, unruffled bosom of 'below the rapids.'" An experienced Indian pilot, who knows each rock and eddy, has guided the steamers which make the "shoot" for years, and no accident of any consequence has ever happened, nor has a single life been lost.

Kingston.

Kingston is a city which has played an important role in Canadian history, and was first settled in 1673 by the Count de Frontenac. It is one of the pleasantest of Canada's towns, and enjoys a cool summer temperature, from its neighbourhood to the lake and river. Its old importance, both as a military post and as a political centrefor it was once a capital,-has now passed away; but the country around is so pleasant that it will always be a favorite residence. Picturesque martello towers rise from the water, and are posted along the environs of the town to where Fort Henry, on the hill to the southward, dominates the landscape. The traces of the old French fort built by Frontenac are still visible.

Toronto—the "Queen City."

The town which Governor Simcoe founded in 1794, he called York, and it was not till 1834, when the city was incorporated, that the musical Iroquois word, "Toronto," was adopted. At that time it had a population of 9,254, which has now grown to over 170,000. Unlike Montreal and Quebec, Toronto owes little, except the security of its

harbor and the excellent sanitary results from its graded terrace of site, to nature. It has been made what it is by the enterprise and energy of its inhabitants. Much of the prosperity of the city has been caused by the foresight which at an early date centred a complete railway system here. Owing to the influence of Lake Ontario, which bounds it on the south, the cliniate is remarkably pleasant and salubrious. It is highly favored in parks and squares, and its public buildings are handsome, massive structures, which add greatly to the architectural beauty of the "Creen City." Toronto has sometimes been called the "City of Churches," and the number and beauty of its sacred edifices would anywhere attract attention. 'St. Andrew's Presbyterian Church is the finest piece of Norman architecture in America. Toronto is the political, commercial, legal, religious, literary and educational centre of Ontario. Large numbers of Americans visit this city annually, and the best hotel accommodation can be secured at most reasonable rates. In the summer season the bay is alive with ferry boats and small craft of all kinds, plying between the city and Hanlan's Island. and there are daily pleasant excursions by water in all directions.

Miagara Falls.

The Falls of Niagara, the grandest specimen of Nature's handiwork in the world, are equally magnificent at all seasons and under all circumstances; whether viewed by moonlight or sunlight, or the dazzling glare of the electric light, winter or summer, their wonderful proportions are always sublime.

The whirling floods, the unvarying thunderous roar, the vast sheets of spray and mist that are caught in their liquid depths by sunbeams and formed into radiant rainbows—all seem as if homage were paid by the skies to Creation's greatest contract—a temple not made by hands.

The Niagara Falls received their name from the Indians, in whose language the word Niagara means "the thunder of water." The Niagara River receives the a num snow mer,

affect perpet that al

waters of all the upper lakes-the Erie, St. Clair, Huron, Michigan, Superior, and

a gradual rise and fall, which is attributed to some undiscovered disturbance that affects



NIAGARA FALLS.

a number of smaller iones, and neither the | Lake Erie. The great maelstrom, called the snows of winter nor the evaporation of sum- Whirlpool, some distance below the Falls,

mer, neither rains nor drought materially | excites much interest. Its depths are un-



GOAT ISLAND BRIDGE.

affect it. Its waters flow on full and clear, / known; a 1,000 foot cord was found too short perpetually [the same, with the exception

to reach its bottom. There are three disthat about once every seven years they have tinct cataracts - the Horseshoe Fall, so

ole rates. In is alive with ll kinds, plyilan's Island, xcursions by

itary results

e, to nature. by the enterants. Much been caused rly date cenhere. Owing tario, which limate is rerious. It is squares, and ome, massive to the archiusen City." called the number and would anyidrew's Presest piece of ca. Toronto gal, religious. e of Ontario. visit this city commodation

andest specia the world, seasons and er viewed by azzling glare ummer, their

ays sublime. arying thunof spray and liquid depths radiant rainwere paid by contract-a

their name anguage the thunder of receives the called from its crescent shape, is by far the largest, being 2,000 feet wide and 154 feet high; the American Fall is 600 feet wide, and the Central Fall 243 feet, each having

to the energies of Lord Dufferin, then Governor-General of Canada, and Governor Robinson of New York, parks on either side have been opened up free to the public.



SUSPENSION BRIDG

a fall of 163 feet. The two latter are separated from each other and the former by Goat Island. The aggregate width is thus 2,900 feet, and the water discharged is computed to be 1,000,000 tons per hour. Thanks

The Suspension Bridge, which is crossed by the Southern (Great Western) Division of the Grand Trunk, is one of the engineering triumphs of the age. It has a span of 1,230 feet from tower to tower, and the floor is There Niagara Dickens style, s America torrent

256 f

was e


struc

purp botto in, then Govnd Governor on either side ne public.

SUSPENSION BRIDGE.

h is crossed rn) Division he engineers a span of d'the floor is a56 feet above the water level. This bridge was opened Jan, 1, 1869; it is a two-storied structure, the upper story being used for the purposes of the Grand Trunk Ry., and the bottom story for foot and passenger traffic.

from some immense height, but had no idea of shape or situation, or anything but vague immensity. When we were seated in the little ferry-boat, and were crossing the swollen river, immediately before both cat-



There is no more graphic description of Niagara Falls than that of Mr. Charles Dickens, who thus, in his own characteristic style, says: "We were at the foot of the American Falls; I could see an immense torrent of water tearing headlong down

aracts, I began to feel what it was; but I was in a measure stunned and unable to comprehend the vastness of the scene. It was not until I came on Table Rock and looked—Great Heaven! on what alifall of bright-green water!—that it came upon me

in its full might and majesty. Then, when I felt how near to my Creator I was standing, the first effect and the enduring one—instant and lasting—of the tremendous spectacle, was peace. Peace of mind, tranquility, calm recollections of the dead, great thoughts of eternal rest and happiness; nothing of gloom and terror. Niagara was at once stamped upon my heart, an image of beauty, to remain there, changeless and indelible, until its pulses cease to beat forever." In short, the whole line of the Grand Trunk opens up a fruitful field to those who are open to the sweet influences of Nature, and who with the poet can

Tread this wondrous world:

See all its store of inland waters hurled
In one vast volume down Niagara's steep,
Or calm behold them, in transparent sleep,
Where the blue hills of old Toronto shed
Their evening shadows o'er Ontario's bed;
Should trace the grand Cataraqui, and glide
Down the white rapids of his lordly tide.
Through mossy woods, 'mid islets flowering fair,
And blooming glades, where the first sinful pair
For consolation might have, weeping, trod,
When banished from the garden of their God.

The Midland Lakes.

The Midland Division of the Grand Trunk Railway takes the tourist through some of the most picturesque and varied scenery—a pleasant, and everchanging panorama, while, at the same time, it is a perfect sportsman's paradise.

The Midland has four terminal stations, Toronto, Whitby, Port Hope, and Belleville. and from all these the chief points are easily and speedily reached. Toronto has already been amply described. Whitby, once a Seneca village, and early settled by the French, is 30 miles east, bordering on Lake Ontario. Port Hope, formerly the Ganeraske of the Indians, is one of the pleasantest of the lakeside towns. It boasts of a capital harbor, and during the season of navigation the large steamer Norseman plies regularly between this place and Rochester, many sportsmen choosing this route to reach the famous hunting-grounds of Midland, Ontario; reduced fares being made for fishermen and shooters. Belleville is an incor-

porated city, beautifully situated on the Bay of Quinté. The River Moira passes through the city, and furnishes water-power for the numerous manufacturing industries of the place. In the summer time steamers leave daily for different ports along the bay and River St. Lawrence. Massassauga Point. on this bay, is quite a resort, and excellent fishing is to be had here. Among the winding and romantic shores of this bay the more destructive form of enterprise has happily stayed its hand, so that much of the primitive beauty survives. Then, too, the charm of this famous bay is in no slight measure due to cloud effects and the changeful humor of the sun, while the inlets and wooded headlands, and the waving barley-fields beyond-for the barley of the Bay of Quinté is far famed,-all add to the beauty of the surrounding scenery.

One of the first places to be visited in this district is the charming Trent River, which may be reached from either Trenton or Campbellford. It is navigable for canoes, with one or two short portages, some picturesque falls are met with, and its waters teem with maskalonge and black bass. In the summer of 1883 the American Canoe Association met here, and so charmed were they with the delightful scenery and places they visited, that in the following year their visit was renewed. As numerous tourists now seek a summer outing in a canoe, it may not be uninteresting to follow the members of the Association in their trip, who, with their friends and families, numbered some four hundred. Passing up the Trent River, Rice Lake was reached, one of the prettiest of the inland waters, and which is specially reserved by Government for fish. ing purposes, a permit being granted to applicants at a nominal cost. This lake was most appropriately named, for as the early pilgrims approached this water they found it deeply fringed with wild rice, over which hovered clouds of wild fowl - beautiful wood-duck, with summer glistening in their plumage; also fall and winter duck, just returned from the north. Throughout this lake are scattered conical islets, wooded with maples, whose bright leaves at times

aptl for v of I My f The ! Who Have The f Until And t They Steep Towa And n We ca We se We sc

fall

ship

On the c settler watha after Ojibbe logy, v fellow taliz melodi may s the or guage (beway, of fin and p often in words America so happi of this Vale of rice of th and "th sighing, have "M and not fa of the " tentous s ing some fish song Hiawatha

Still ret

fall on the water like flakes of fire. A township on the lower edge of Rice Lake has been aptly named Asphodel—no unfit designation for well-watered meadows, where the shades of Indian heroes may still linger!

My footsteps press where centuries ago
The Red Men fought and conquered; lost and won.
Whole tribes and races, gone like last year's snow,
Have found the Eternal Hunting Grounds and run
The fiery gauntlet of their active days,
Until few are left to tell the mournful tale;
And these inspire us with such wild amaze,
They seem like spectres passing down a vale
Steeped in uncertain moonlight, on their way
Towards some bourne where darkness blinds the day,
And night is wrapped in mystery profound.
We cannot lift the mantle of the past;
We seem to wander over hallowed ground:
We scan the trail of thought, but all is overcast.

On Rice Lake the chief Indian settlement is Hiawatha — n a m e d after the hero of Ojibbeway mythology, whom Longfellow has immortalized in his melodious trochaics. Here you may still find, in the ordinary language of the Ojibbeway, fragments of fine imagery and picture-talk. often in the very words which the American poet has

ted on the Bay

passes through

-power for the

dustries of the

steamers leave

ig the bay and

assauga Point,

, and excellent

nong the wind-

is bay the more

se has happily

of the primi-

too, the charm

slight measure

angeful humor

and wooded

barley-fields

Bay of Quinté

beauty of the

visited in this

t River, which

r Trenton or

le for canoes,

ges, some pic-

and its waters

lack bass. In

erican Canoe

charmed were

ry and places

ing year their

erous tourists

n a canoe, it

llow the mem-

eir trip, who,

es, numbered

up the Trent

d, one of the

and which is

nent for fish-

g granted to

This lake was

r as the early

er they found

e, over which

wl — beautiful

ening in their

er duck, just

roughout this

slets, wooded

aves at times

so happily woven together, while the scenery of this Trent Valley reproduces that of the Vale of Tawasentha. Here are "the wild rice of the river," and "the Indian Village," and "the groves of singing pine trees, ever sighing, ever singing." At Fenelon Falls we have "Minnehaha,"—"Laughing Water,"—and not far below is Sturgeon Lake, the realm of the "Kingly Fishes." Sturgeon of portentous size are yet met with, though falling somewhat short of the comprehensive fish song by Longfellow, which swallowed Hiawatha, canoe and all.

Still revenons a nos moutons, and pursuing

the course of our canoes, the Otonabee-"Mouthwater"-River was next entered, and the journey continued to Lakefield, a station of the Midland Division of the Grand Trunk system. The Otonabee here expands into Lake Ketchewanook, the "Lake of the Rapids;" thence, between bold and rocky banks, it races, rather than flows, to Peterboro', the channel descending 150 feet in nine miles. Clear Lake, where: the overflow of the whole lake chain is: gathered into a crystal funnel, is next entered, and junction made with Stony Lake, which owes its wild beauty to the Laurentian formation, which often abruptly closes the vista with beetling crags of red or gray;



WATCHING FOR DEER.

gneiss, and which here formed the islands which, in the years above alluded to, were whitened by the tents of the Canoe Association.

Birdie Falls, Love-Sick Lake, and Fairy Lake, are all a continuation of this water system, and offer the canoeist an uninterrupted course of some 500 miles through a variety of scenery, which the world can nowhere excel, for natural and picturesque beauty.

If you seek to know how the time of the members of this Association was passed, Emerson can well answer: Ask you, how went the hours ? All day we swept the lake, searched every cove, North from Camp Maple, south to Osprey Bay, Watching when the loud dogs should drive in deer; Or whipping its rough surface for a trout; Or bathers, diving from the rock at noon; Challenging eeho by our guns and cries; Or listening to the laughter of the loon; Or in the evening twilight's latest red, Beholding the procession of the pines; Or, later yet, beneath a lighted jack, In the boat's bows, a silent night-hunter, Stealing with paddle to the feeding grounds Of the red deer, to aim at a square mist. Hark to that muffled roar! A tree in the woods Is fallen; but hush ! it has not scared the buck, Who stands astonished at the meteor light, Then turns to bound away, -is it too late?


readily procured, the season lasting from October 15th to December 15th. Bobcaygeon was founded by the ancestors of Mr. Mossom Boyd. a gentleman resident here, whosegenerous hospitality has been freely granted to many a seeker of sport in his locality. From this place a pleasant excursion, by means of the Trent Valley Navigation Company, may be made to Sturgeon Point, where is located one of the best summer hotels in Canada, with capital fishing near by; thence through Sturgeon Lake and Scugog River to Lindsay.

Lindsay, charmingly situated on the Scugog River, is one of the pleasantest of

the inland towns of Canada. It has a population of upwards of 5,000 inhabitants; is the county seat of Victoria County, contains the county buildings, and several fine churches and schools, while offer many pleasant excursions by water.

North of Lindsay are Fenelon Falls, named after the early French missionary of Canada, who was a brother of the great archbishop. These falls

enlist the admiration of all who see them. They are picturesquely situated where Lake Cameron empties itself into the Fenelon River; and the Government have erected locks here to complete this chain of inland communication. Progressing in a northerly direction Haliburton is reached, by a branch of the Grand Trunk formerly known as the Victoria Railway. Here are to be found the great lumber regions of the English Colonization Company, where are numerous lakes and streams; where lovers of the gentle art can meet with the best of sport, while there is no section of country where



PORT PERRY.

By the Trent Valley Canal the charming and romantic village of Bobcaygeon is reached. The steamer Beaubocage, which plies between Lindsay and Bobcaygeon, would evidently associate the name with the French explorers, and to their outspoken admiration of the "lovely woodlands" on these waters. Without doubt, the fishing in this neighborhood is the very finest to be had in the country. The village is surrounded by water on all sides, and the ripples of the falls can be plainly heard. There is excellent hunting to be had in these parts; deer abound, and guides are

assured.
its pione
healthful
towns; we
reeking w
black flie
Now all
Peterbore
Robinson
emigrants
of some c
the village

handsome

commoda

deer :

stone

may l

South

situat

the S

the to

miles

town

the d

and de

Thi

n lasting from deer are more plentiful. There are important th. Bobcaygeon stone quarries here, while Mount Snowden ors of Mr. Mosmay be regarded as a solid mountain of iron. ent here, whose South of Lindsay is Port Perry, a prettily n freely granted situated town of some 3,000 inhabitants, on in his locality. the Scugog, possessing many attractions to t excursion, by the tourist. lavigation Com-Sturgeon Point,

e best summer

tal fishing near

eon Lake and

ited on the Scupleasantest of inland towns of ada. It has a lation of upds of 5,000 intants; is the ity seat of Vic-County, cons the county dings, and sevfine churches schools, while river facilities many plescant irsions by water. orth of Lindsay Fenelon Falls, med after the y French misary of Canada, was a brother the great arch-

op. These falls l who see them.

ated where Lake

ito the Fenelon

nt have erected

chain of inland

ng in a northerly

hed, by a branch

rly known as the

are to be found

of the English

ere are numerous

e lovers of the

he best of sport,

of country where

Thirty miles east of Port Hope, and 90 miles north-east of Toronto, is the thriving town of Peterboro', which is now entering the dignity of a city, and whose growth and development have been rapid and well

and no one making a tour in Midland Ontario should neglect a visit to this place.

Further east, and a terminal point of the line, is Madoc, which can also be reached from Belleville, a distance of some 30 miles. To the miner and metallurgist, Madoc township became in the fall of 1866 an object of the keenest interest, from the discovery of gold on the upper course of the Moira. Iron mining in this district has long been associated with the township of Marmora. This region affords some splendid scenery; there



ISLAND ON STONY LAKE,

assured. No part of Canada owes more to its pioneers than this charming and most healthful lake-land. Some of the finest towns were, two generations ago, jungles reeking with malaria, and infested by wolves, black flies, black snakes, and black bears. Now all is transformed. The history of Peterboro' dates back to 1825, when Peter Robinson led thither his first band of Irish emigrants. The town has now a population of some room inhabitants, and is joined to the village of Ashburnham, opposite, by a handsome bridge. There is good hotel accommodation, excellent fishing in the river.

is capital hunting and good hotels, while Lake Moira, named after an early governor, the Earl of Moira, is without doubt one of prettiest lakes in the world.

A two hours' trip from Toronto lands the tourist in the beautiful village of Sutton, chiefly populated by old English settlers, and which abounds in points of interest and picturesque scenery. At Jackson's Point, one mile from the village, has been erected, under the auspices of the citizens of Toronto and the residents of Sutton, one of the finest summer hotels in Canada, while capital fishing is to be had here, and from this point

steamers ply across Lake Simcoe to Big Bay Point, thence to Barrie, to Orillia and to Lake Couchiching, all of which interesting places are described further on. Lake Simcoe is one of the most beautiful and favored lakes of Canada, and to those desiring a pleasant and cheap stay on its shores, Jackson's Point is strongly commended as a most charming summer resort.

TORONTO TO BALSAM LAKE.

There are so many pleasant trips to be taken in connection with this Midland route, that only a personal visit can succinctly porto Lindsay. In short, throughout this regio. there is no more ubiquitous system of railroads than this Midland Division of the Grand Trunk.

Another point interesting to the tourist is Chemong Lake, which may be reached from any of the frontier termini, via Peterboro', and a drive of six miles. In succession to this, a pleasant trip is to Stony and Clear lakes, thence to Bobcaygeon, Sturgeon Lake and Lindsay. The Grand Trunk Company are now completing an extension of line from Peterboro' to Bridgeworth, at the head of Chemong Lake, which will obviate all necessity for staging.



VIEW ON LAKE COUCHICHING.

tray the beauties and infinite varieties of this region.

A very popular 'rip is that to Falsam Lake, which may be easily reached from Coboconk, a terminal point of the Midland Division. This lake has many attractions for the tourist, the surrounding scenery must please all, while for fishing and hunting this district is unsurpassed by any. A charming residence in this neighborhood is that of Mr. George Laidlaw, whose hospitality has always been so freely and openly extended to visitors to this neighborhood. A very pleasant steamboat excursion may be made from Coboconk, through Balsam Lake and some small, heavily-wooded streams, to Fenelon Falls, and thence by rail or steamer

The northern terminus of this Division ot the Grand Trunk is at Midland, a thriving and enterprising town, pleasantly situated on the Georgian Bay, and which possesses historical associations of interest, as having been one of the early settlements of Sebastian Cabot. There is an old fort here, the traces of which are yet to be seen, and old muskets and bayonets are often dug up. Strange as it may seem to any one studying the map of Canada, by Midland was the early route from East to West, prior to any knowledge of Lake Ontario, the path taken being by the Ottawa R'er, and thus to the Georgian Bay, from which a Government road led to Lake Simcoe, then by canoes to Beaverton, and by the Yonge Street road to Toronio.

From sing Nav to Parry Byng In afforded to camp thousand islands . which in Thousan mer can this rout islands, f saries, d other req At Hor

> lished ap Dr. Clari

and Cana four or various i cultivated prevent i sporting of grain i duly forw Midland finest in t sels drawi wharves a steam tugs the Grand ment of C largest gra a capacity is the cen being seco being some output of : In short

found the shrines, en

By th

Thos

at this regio. stem of railision of the

the tourist is reached from a Peterboro', succession to my and Clear turgeon Lake nk Company n of line from the head of ate all neces-8 200,

is Division or d, a thriving ntly situated ich possesses est, as having nts of Sebasfort here, the seen, and old ften dug up. one studying was the early to any knowlaken being by the Georgian nt road led to to Beaverton, to Toronio.

From Midland, by the Muskoka & Nipissing Navigation Company, a service is given to Parry Sound, and a tri-weekly service to Byng Inlet. One of the greatest attractions afforded by this line are the facilities granted to camping expeditions. Annually several thousand families are carried to the various islands which dot the Georgian Bay, and which in number and variety surpass the Thousand Isles, and here establish a summer camp, while the steamers which ply this route make a daily call at all inhabited islands, for the purposes of furnishing necessaries, delivering or receiving mails, and other requirements.

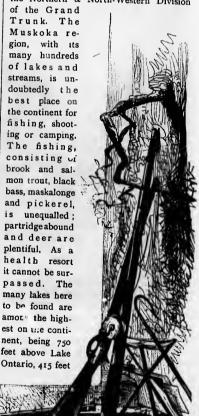
At Honey Harbor, on this route, are established apiaries, under the charge of the Rev. Dr. Clark, in connection with the American and Canadian Bee Association. There are four or five distinct apiaries, located in various islands, where different breeds are cultivated, but sufficiently far apart to prevent intermingling. This is a capital sporting centre, while an immense amount of grain is received here from Chicago, and duly forwarded to the markets of the East Midland harbor is without exception the finest in the Upper Lakes of America; vessels drawing 16 feet can come alongside the wharves and esplanade without pilots or steam tugs. This harbor was jointly made by the Grand Trunk Railway and the Government of Canada. There is here one of the largest grain elevators in the Dominion, with a capacity of 300,000 bushels; while the town is the centre of a large lumber business, being second only to that of Ottawa; there being some 30 lumber mills, with an annual output of 150,000,000 feet.

In short, in this neighborhood will be found the most attractive of Canada's forest shrines, encircled

By the laughing tides that lave Those Edens of the Northern wave.

The Mortbern Lakes.

By their recent acquirement of the Northern & North-Western Railways, the Grand Trunk have added an important connection to their already extended system. There is no portion of Camada which offers so inviting a field to the summer tourist as the varied scenery to be found in the Muskoka district and along the shores of the Georgian Bay, all of which points are reached by the Northern & North-Western Division



above Lake Huron, and 390 feet above Lake Superior.

At Lefroy is seen the first view of Lake Simcoe, the first of the various chains of inland lakes which are now met with in succession. A ferry steamer keeps up constant connection with Roach's Point, a pretty village which is much frequented by tourists

Barrie and this point, making connection with trains from and to Hamilton and Toronto.

At the foot of Lake Couchiching, which is joined to Lake Simcoe by a channel known as the "Narrows," is ORILLIA, a favorite centre of summer travel, and a town which is fast rising in importance. The Indian

nomenclature of Couchiching is especially appropriate and descriptive; here the varying breezes, welcome adjuncts of a summer resort, that fan the surface of the lake, have given the Indian name for " Lake of Many Winds." A pleasant place is Couchiching Park, situated on the point of a narrow promontory projecting a mile and a-half northward into the lake, and surrounded on three sides by water; thus, come from whatever quarter it may, every breeze has play, while the lake on the one side or other, being protected by the point from wind and wave, pleasureboating is safe, and calm waters can at all times be enjoyed.

Strawberry Island, ten miles from Orillia, on Lake Simcoe, is well deserving of a visit. There is here a capital hotel and fine summer cottages. This resort is owned by Captain Chas. McInnis, who has a

first-class steamer, by means of which connection is kept up daily between the Island and Orillia. At Rama, on this lake, is the "reservation" of the last remnants of the Ojibbeways. Splendid brook trout are caught in the streams in the neighborhood, and the finest black bass fishing in America is in these surrounding lakes.

First among the sporting districts of the northern lakes is the Severn River, which,



GRANITE NOTCH.

in summer on account of its excellent boating and fishing. BARRIE, on this lake, is a delightful summer resort, with an excellent fleet of boats and yachts, and with good fishing streams in the neighborhood.

Ten miles from Barrie, on the shores of Lake Simcoe and Kempenfeldt Bay, is Peninsular Park—Big Bay Point—with its summer hotels. This is an excellent and popular resort. Steamers ply regularly between

after whice excel for t ing,

deep shee the ' their rail curv their some front the t to sig rear, the Note ed, a way a na fortu for i by N

Th

distri

as th

land

tario, eight lakes from length ponds occup By me gation conne lakes. Brace derme There Rossea Port S Cockb all of v

of a vi

ent sp

king connection Hamilton and

siching, which is channel known LLIA, a favorite d a town which e. The Indian are of Couchichcially appropriescriptive; here g breezes, welncts of a summer fan the surface have given the ne for "Lake of ds." A pleasant uchiching Park, the point of a romontory promile and a-half into the lake, unded on three ater; thus, come tever quarter it breeze has play, lake on the one ther, being prothe point from wave, pleasuresafe, and calm

erry Island, ten Orillia, on Lake a well deserving. There is here hotel and fine trages. This rened by Captain anis, who has a sof which contween the Island this lake, is the remnants of the rook trout are the neighborhood, hing in America to the Orillia of the

at all times be

districts of the rn'River, which,

after a short run, leads to Sparrow Lake, which has long been celebrated for the excellence of its fishing, but particularly for the deer, duck and ruffled grouse shooting, obtainable in their proper seasons.

After passing the Severn nothing but granite meets the eye; massive in form, deep red in color, and with a micaceous sheen shining through it. Winding through the "divide" the granite rocks raise high their lofty sides, bluff cliffs overhang the

railway as it curves around their bases, in some places the front portion of the train is lost to sight from the rear, but finally the "Granite Notch" is reached, and the railway slips thro' a natural gap, fortunately left for its passage by Nature.

The Muskoka district, known as the "Highlands of Ontario," has some eight hundred lakes of all sizes, from 30 miles in length to mere

ponds, which, with their river connections, occupy no less than one-tenth of the surface. By means ci the Muskoka & Nipissing Navigation Company a fine line of steamers make connection with this interesting chain of lakes. Boats leave Muskoka Wharf for Bracebridge, Beaumaris, Port Carling, Windermere, Rosseau, and intermediate places. There is a tri-weekly service to Bala and Rosseau Falls; daily to Clevelands, Gregory, Port Sandfield, Redwood, Craigielea, Port Cockburn, and semi-weekly to Juddhaven, all of which are places which are well worthy of a visit from the tourist, and where excelent sport can always be had.

At Gravenhurst and Bracebridge railway connections are made with trains of the Northern & North-Western Division of the Grand Trunk Railway to Burk's Falls and other points, thence per steamer Wenonah on the upper Maguetawan waters, and from Midland and Penetanguishene to Parry Sound, Byng Inlet, and French River. To facilitate travel, for business men and others, arrangements have been made for an interchange of tickets between Bracebridge and



FISHING ON LAKE MUSKOKA.

Gravenhurst, and parties purchasing return tickets between these points have the choice of routes, either rail or water.

Lake Muskoka is one of the largest of the lakes comprised under the generic term of the "Lakes of Muskoka," being 22 miles long and 9 miles wide, while it is studded with some 350 islands, and affords splendid fishing.

Bracebridge, the chief town of the Muskoka district, and a station of the Northern & North-Western Division of the Grand Trunk, is agreeably situated on the cliffs of the River Muskoka, and the neighborhood merits a sojourn from the tourist to visit its interesting surroundings. Near by e the High Falls and the Great South I is, the most commanding natural feature a Muskoka. Beaumaris, the southern act of these summer resorts, and which boasts of a large and excellent hotel, is situated on Tondern Island. Here is capital bathing and a sandy beach. Immediately opposite, and on the route which the steamer takes when cross-

this centre. At this point locks connect Lakes Muskoka and Rosseau.

Lake Rosseau is fourteen miles long in its extremest points, and is one of the most interesting and charming of lakes in this region. The scenery is nuch varied, and at one point there is a most remarkable echo. The southern portion of this lake is fairly gemmed with islets, and as they were early

selected for their beauty and admirable situation, more island population has been accumulated in this part than in any other. The lower part of Lake Rosseau is called "Venetia," and it is aptly designated, for not in Venice itself are boats more used or needed.

The Shadow River, one of the most wonderful natural curiosities of the Muskoka region, empties its waters into the bay on the shores of which Port Rosseau stands. In front and behind, the river winds like a silver creek, hemmed in on either side by forest trees, and losing itself in the distant curves. The surface is as motionless as glass, and everything is duplicated in marvellous detail, each leaf and branch having its reflected counterpait, even more distinct than it appears itself.

The fair trees look over, side by side,

And see themselves below.

On a small tributary of the Shadow River are the Bridal Veil Falls, which make silver music in the forest grove, and a visit perchance may give some hesitating, anxious swain an opportunity of freeing from his halting tongue the words which cleave so closely to his heart. The lofty headland of Eagle's Nest is a conspicuous and interesting

Lake Joseph, the third of the series of the

spot on this lake.



HIGH FALLS.

ing to the western side of the lake, is a cluster of small islands, known as the "Kettles," where the very best bass fishing and splendid trolling for salmon trout may be found.

Port Carling is the most central of all the villages on the lakes, being the converging point for all the steamers running to and fro on the three lakes, thus access to all parts can most conveniently be obtained from

mare thou of th that abro rugge the o chari mium lakes and] say v the n more tour i tinent able a are ev

lakes

The
North
Divis
Trunk
has op
most
tourist

train

Utters

line, is in easy one of koka. I with n berries plentifu where o be cho camps. lake, up tion ove is Port kept he made up

ville, a and an Connect lakes, wi west to they are

Progr

locks connect

iles long in its of the most lakes in this varied, and at narkable echo. lake is fairly their beauty ble situation, population has plated in this nyother. The Lake Rosseau metia," and it mated, for not

elf are boats

needed.

w River, one onderful natuof the Musempties its he bay on the ch Port Ros-In front and river winds eek, hemmed side by forest ing itself in urves. The s motionless everything is marvellous if and branch flected counmore distinct

ok over, side by

s itself.

hadow River n make silver a visit pering, anxious ng from his ch cleave so headland of d interesting

series of the

lakes of Muskoka, was for a long time a mare incognitum, except to venturous spirits, though those who have viewed the charms of this lake claim for it a beauty surpassing that of all others. Its islands rise more abruptly, and to higher elevations, and more rugged cliffs line its shores, than do those of the other lakes. All who have visited these charming regions will agree with the enco-

miums paid to these three lakes — Muskoka, Rosseau and Joseph. It is hard to say which of the three is the most beautiful; but no more enchanting summer tour is offered on this continent, while most comfortable and home-like hotels are everywhere to be found.

The extension of this Northern & North-Western Division of the Grand Trunk to Lake Nipissing has opened up a new and most inviting field to the tourist and sportsman.

Twenty-four miles by train from Gravenhurst, Utterson, a station of this line, is reached, where within easy access is Mary Lake, one of the gems of Muskoka. Its surface is studded with many islands, where berries of various kinds are plentiful in the season, and where delightful spots may be chosen for picnics and camps. At the foot of the lake, upon a gentle elevation overlooking its length,

is Port Sydney. A good supply of boats is kept here, and most pleasant trips may be made upon these romantic little lakes.

Progressing further to the north, Huntsville, a rapidly-growing commercial centre, and an important tourist point, is reached. Connection is here made with a new chain of lakes, whose waters may be followed, either west to their source, or east and south, until they are drained by the Muskoka River. From Huntsville a most seductive trip may be made up the lakes, either by steamer or canoe. Throughout these upper waters, and in the tributary streams, there is excellent trout fishing.

Katrine is an important railway point, and is the centre of a splendid lake country; and here connection may be made with the Magnetawan River chain. The railway



GREAT SOUTH FALLS, MUSKOKA RIVER.

continues following the banks for four miles, during which the river is crossed four times, and Burk's Falls is reached. This station again opens up another and entirely new region in steamboat navigation to the tourist and sportsman, who can now reach with comparatively little trouble a district which has hitherto been accessible only to those with ample means and time. This chain of lakes and the Magnetawan River are just

equidistant between the Muskoka and Nipissing chain of waters, and drain a surface of about 4,000 square miles.

A writer in Forest and Farm thus speaks of the Magnetawan: "Now a word about the region. If a man can stand out-door life, and live on venison, trout, bass, partridges, ducks, pork, tea and crackers, there is no better place to go to in America that is as so that they have a chance to grow. Deer can be bagged in great numbers if you choose to do so; with a couple of good hounds magnificent sport could be had in the fall. I have shot partridges with my rifie from the cance while travelling, as they were strutting on the shore, and their 'drumming' was one of the pleasantest, everyday sounds. Do not try to go without

some guide. There are men who know the country, and they should be secured, for if you get in there alone you will have little sport and much trouble. I have no possible interest in noticing this region except that I believe it to be unsurpassed in many ways."

From Burk's Falls a steamer of the Muskoka Navigation Company may be taken. For fifteen miles the river is followed, winding to and fro, as all Mus-

koka rivers seem to do.

After passing through the locks the steamer continues for three miles more in the river, and then enters the lovely Lake Ah-Mic. This is another of the gems of Muskoka; most quaint in form, its arms and elongations form a very maze of interlacings, so their constant vistas of projecting heights, with glimpses of distant waten's and high ridges, with closely-wooded

forests of hardwood trees, give soft, rounded outlines to the distant scenery.

In summer this combination of the rich greens of the maple, oak and birch, is most beautiful, but when in autumn the bright red tints show forth their resplendent colors, it is simply indescribable.

At Callander, 108 miles from Gravenhurst, where the Canadian Pacific Railway is tapped, the first glimpse is obtained of



THE BRIDAL VEIL FALLS.

accessible. A man can go there in July, August, September or October with comfort, if he will go in the right way, and shoot deer and catch trout to his heart's content, June to August for trout, after that for deer. Remember the Magnetawan is as large as the Schuylkill at Philadelphia, or considerably wider and deeper than the Harlem at High Bridge, and that the trout have an unlimited range, and are seldom disturbed,

for This its g are Stur chair Free into after as the into were and

ture

pers

the .

In

Lak

be d man' ters o abou fores shoo fishe: almo game varie duck deer, while of b trout mask upon

conne

stream

on so

Per

the te ern I antly foot o toric s depot, Navy, lie the year in Ont o grow. Deer Lake Nipissing, and here the steamers touch ambers if you for various parts of this interesting lake. ouple of good This lake is about 45 miles in length, and uld be had in its greatest breadth is 28 miles. Its waters idges with my are mostly received from the north by the travelling, as Sturgeon River, which connects it with a hore, and their chain of smaller lakes; the only outlet is ne pleasantest, French River, by which the lake discharges to go without into Georgian Bay. This lake is named There are after an Indian tribe, known now the coun-

ey should be

if you get in

you will have

and much trou-

e no possible

oticing this re-

hat I believe it

assed in many

ırk's Falls a

the Muskoka

Company may

or fifteen miles

ollowed, wind-

co, as all Mus-

ing through the

amer continues

les more in the

hen enters the

Ah-Mic. This

f the gems of

nost quaint in

is and elonga-

very maze of

so their con-

of projecting

h glimpses of

es and high

losely-wooded

e soft, rounded

on of the rich

birch, is most

un the bright

lendent colors,

from Graven-

acific Railway

is obtained of

eem to do.

as the Nipissings, who lived in this district, and who were regarded by Cartier, and other French adventurers, as a peculiarly superstitious race,

In short, the whole of the Muskoka district may be deemed a very sportsman's paradise. The waters of the lakes and streams abound in fish, while the forests afford excellent shooting. The hunter and fisherman is certain to find almost unlimited sport, the game embracing a large variety, from partridge, duck, geese, etc., up to deer, moose and bear; while the waters yield to the angler their treasures of bass, pickerel, brook trout, salmon trout, and maskalonge. Steamers ply upon the lakes, which are connected by rivers and streams, large and small, on some of which are pretty cascades and waterfalls.

Penetanguishene, one of
the termini of the Northern & North-Western Division of the Grand Trunk, is pleasantly situated on a land-locked bay at the
foot of Georgian Bay. It is one of the historic spots of Canada. It was once the naval
depot, on the upper lakes, of the British
Navy, and under the waters of its harbor
lie the remains of four gun-boats. In the
year 1634 the Jesuit Fathers first settled
in Ontario, at Ihonatiria—now Penetang—

in commemoration of which the Jesuits have built a very beautiful church, one of the grandest ecclesiastical structures in America. The channels which dot the entrance to the harbor are excellent for pickerel, maskalonge and bass fishing. The steamer Maxwell runs daily, on arrival of trains from Toronto and Hamilton, between Penetang, Midland and Parry Sound, and



BAGLE'S NEST, LAKE ROSSEAU.

from thence weekly to French River, and semi-weekly to Byng Inlet. The scenery from Penetang to Parry Sound is amongst the most varied and picturesque anywhere to be found, the steamer winding in and out a continuous series of islands of every description, which cannot but enchant the tourist.

From Collingwood, which may be almost termed the terminal point of the Northern and North-Western Division of the Grand Trunk, a line of steamers, the property of the Great Northern Transit Company, which run in connection with the Grand Trunk, make frequent trips through what must rightly be called the most enchanting water scenery of this continent. Every Monday and Thursday, during the season of navigation, the Northern Belle, on the arrival ost trains from Toronto and Hamilton, makes trips to Parry Sound, which place is reached after a few hours' sail through some of the

route, the return journey being made twice a week to Collingwood. Collingwood is a charming, cleanly town, and presents attractions in itself, which awaken a general desire for a further acquaintance, and a few days may be spent here very pleasantly.

Meaford, twenty miles away, is delightfully situated under the shelter of Cape Rich, a bold headland, stretching ten miles out into the bay. The "Big Head" and "Beaver Rivers" near by are celebrated for their brook trout.



SCENE IN MUSKOKA.

most romantic of scenery, passing through a succession of the most beautiful and varied islands, which in their number and variety far surpass the famed Thousand Islands, as it is computed that there are over 20,000 islands in the Georgian Bay, of all sizes, from mere dots to hundreds of acres, with high, towering cliff-like centres. Resting a night at Parry Sound, the steamer the next morning proceeds to Byng Inlet, a famous fishing resort, and thence to French River, another famous resort for lovers of the rod. This is the terminal point of [this line of

MACKINAC AND NORTH SHORE ROUTE.

Possibly the most charming and popular water trip offered on the Continent of America is that from Collingwood, along the North Shore Route, to the far-famed Island of Mackinac. The boats leave every Tuesday, Thursday, and Saturday, on the arrival of morning trains from Toronto and Hamilton, and, calling at Meaford and Wiarton, sail up the Georgian Bay through a succession of varied and picturesque islands to Killarney on the north shore.

Ste alte tou enc and and into the fron birc inte Oth rock trees to th Thu islan glide and rock cipit storr

For steam scene is a lamoda North tourist a ver finish both Beatt point Arthu Gas

itesi: refra

is an an old marks
Canad

count

rapidl

enthu

ng made twice llingwood is a resents attracgeneral desire nd a few days antly.

ay, is delightelter of Cape hing ten miles g Head " and are celebrated



SHORE

and popular Continent of gwood, along the far-famed ts leave every urday, on the from Toronto Meaford and Bay through I picturesque north shore.

Steaming down the North Channel, calling alternately at places of interest on the Manitoulin Island and the mainland, the most enchanting scenery is met with at every turn, and winding, caused by the numerous islands and rocks; opens up new vistas, and brings into view fresh scenes of beauty. Many of the islands are clothed with rich verdure down to the water's edga; lofty pines tower from the cliffs, or the light, delicate-looking birches display their fresh, graceful foliage, interspersed with tamaracks and balsams. Others are sterile and barren patches of rock, save where, perhaps, some few stunted trees cling, with gnarled and contorted roots, to the fissures and clefts in the stony mass. Thus, hour after hour, islands succeed islands in an unbroken continuity as we giide on; islands of every conceivable size and shape-islands barren, wooded, sandy, rocky, columnar, gracefully rounded, precipitous and gently sloping, wind-swept and storm-polished, large, diminutive, and infinitesimal, illustrating the truth of the old refrain that

Bigger fleas have little fleas
Upon their backs to hit em;
And little fleas have r fleas
And so ad infinitum.

For one hundred and seventy miles we steam through this panorama of inland scenery. Gore Bay, on Manitoulin Island, is a lovely spot, with excellent hotel accommodations, while Spanish River, on the North Shore, merits the attention of the tourist. Hilton, on St. Joseph Island, has a very fine Government dock, which was finished last summer. Connection is made both here and at Sault Ste. Marie with the Beatty line of steamers, which run to all points on Lake Superior, Duluth and Port Arthur.

Garden River, at the head of Lake George, is an Indian reserve, and here one must visit an old Jesuit church, one of the early landmarks of the settlement of the French in Canada.

Sault Ste. Marie, or in the language of the country, "The Soo," is a place which is rapidly growing in importance, and a most enthusiastic "boom" is now progressing;

buildings and hotels are rapidly springing up, and capital is being freely invested here.

The Falls of St. Mary have rendered canals necessary, by which communication is kept up between Lakes Huron and Superior. "The Soo" was an important place in old days, then grand councils of Indian nations were convened here, and voyageurs held their revels on their return from the Far West. At this point connection is made with the Duluth, South Shore & Atlantic Rallway; and with all the American lines of steamers for Lake Michigan and the upper lakes, which lead away to the west to that land to which

• • • departed Hiawatha,
Hiawatha the Beloved,
In the glory of the sunset,
In the purple misis of evening,
To the regions of the homewind,
Of the North-west wind Keewaydin.
To the laiands of the Blessed,
To the Kingdom of Ponemah,
To the land of the Hereafter.

MACKINAC ISLAND.

Mackinac Island is the next point made for when leaving Sault Ste. Marie, and all who have ever visited this favored spot of nature are ceaseless in its praise. It is among the grandest and most romantic of islands, and every section of the country sends visitors annually. It is noted as a sanitarium for those suffering from hayfever and bronchial affections. Great numbers visit this region to escape from or get relief of these maladies, while the surrounding country offers endless attractions to the tourist and sportsman. It is the central point of the three great lakes; it knows no land breeze, hence the winds are always cool and refreshing. They no sooner cease blowing from Lake Michigan than they come from Lake Huron, and Lake Superior is never behind. The island comprises 2,221 acres, of which the National Park contains 821, and the military reservation 103 acres. The scenery is unsurpassed, for Nature seems to have exhausted herself in the manifold objects of interest which meet the eye in every direction, while an additional romance is added to this spot as having

been the birth-place of Hiawatha, whom Longfellow has immortalized in verse. Mackinac may well be termed the Parnassus of America, and the Goddess Hygeia might well place her temple here, for it is one of the purest, clearest and most healthgiving of atmospheres. This atmosphere is never sultry or malarious; living streams of pure water, cooled down to the temperature of 44 degrees, gush from the lime rock precipices. Its cool air and pure water are just what are needed to bring back the glow of health to the faded cheek, and send the warm currents of life dancing through the system with youthful vigor. The very best of hotel accommodation can be had here, the "Grand" being a most palatial house.

From Mackinac the return journey is commenced, the whole round trip occupying just seven days. This service is done by three superbly-equipped steamers, the "Pacific," the "Atlantic," and the "Baltic," which rank as A 1, and have accommodation for 150 to 250 passengers.

Bamilton and Vicinity.

Hamilton, the "Ambitious City," forty miles from Toronto, is reached by the Southern Division of the Grand Trunk Railway. The city is built upon one of the steps, or terraces, which surround the lake, and which would appear at one time to have formed the immediate shore. Looking down from the elevation of the " Mountain," its streets slope away towards the lake and diminish in the distant perspective. The form of the harbor, closed in from the open water by the Burlington Beach, is clearly limned, and away to the left stretches the pretty valley, in the midst of which can be seen the spires and chimneys of the little town of Dundas.

Hamilton is the very centre of a remarkable grain-producing country; and the rapid increase of its population is remarkable. In 1841 the population was but 3,500, twenty years later it was under 20,000; while at the present time it exceeds 40,000. To-day the city produces one thirty-fourth in value of all the manufactures in the Dominion of

Canada, and consumes one-fourteenth of all the coal used in the Province of Catario. Dundurn Park, on the heights towards the edge of the bay, is a favorite resort, and there are many pleasant drives in the neighborhood.

bo

of

at

ex

ro

to

thi

a c

ena

hea

mil

rid

ber

Doy

noti

befo

ther

the

beds

little

buts

dwel

drive

form

a " (

last f

enal

weste

whole

Det

oldest

States

Philad

by the

post fo

the ba

river-s

Fu

The City of St. Catharines.

Thirty-three miles to the south of Toronto, and twelve miles from Niagara Falls, is the thriving City of St. Catharines, pleasantly located on the Welland Canal. The surrounding country is very picturesque. The well-known mineral well of St. Catharines, whose water is of great value as a remedial agent, supplies on an average 130,000 gallons a day. Of these waters, a large quantity, partially evaporated, is sent out through the country. A second well, similar to the first, is also in use. St. Catharines has well been called the Saratoga of British North America; and its hotels are equal to any in the Province.

Western Ontario.

Progressing further west the City of London is reached on this line, so-called after its great namesake, and those who sigh for the original will find a lovely river called the Thames, a Hyde Park, a St. Paul's Church, and if low spirits supervene on seeing that these are not quite so dingy as at home, they may cure their spleen by a conscientious course of white sulphur baths, which the metropolis of Great Britain has not. These baths attract many invalids from a distance, and are very highly spoken of. London is a progressive, go-ahead city of some 30,000 to 40,000 inhabitants.

Other points of interest, all termini of various sections of the Grand Trunk system, are Goderich, Kincardine, and Southampton, all pleasantly situated on Lake Huron, and from which charming trips may be made

Within the wilderness Of Huron, clasping those transparent bays, Those deeps of unimagined crystal where The bark canoe seems hung in middie air,

From Sarnia, which is separated from Port Huron by the Rive St. Clair, the

-fourteenth of all ince of Gatario. heights towards favorite resort, ant drives in the

atbarines.

outh of Toronto, ara Falls, is the ines, pleasantly nal. The surviversque. The St. Catharines, e as a remedial 130,000 gallons large quantity, out through the ilar to the first, rines has well British North equal to any in

irio.

e City of Lonso-called after
who sigh for
iver called the
Paul's Church,
on seeing that
as at home,
by a conscienbaths, which
tain has not,
valids from a
y spoken of,
ahead city of
nts.

Il termini of Frunk system, d Southamp-Lake Huron, may be made

vilderness parent bays, tal where uddle air.

arated from t. Clair, the Northern Transportation Company's line of boats run to Sault Ste. Marie and the upper lakes, calling at Port Arthur and Duluth.

Port Dover, a terminal point of a branch of the Grand Trunk, on Lake Erie, annually attracts large numbers on account of its excellent boating facilities and pleasant surroundings. Some of the best duck shooting to be had in the world may be enjoyed in this locality. There is one promontory, twenty miles in length, which juts out into Lake Erie and is called Long Point. This ground has been taken by a club, who have a charter from the Ontario Government, enabling them to preserve the game. The headquarters of the club are situated several miles from the further end of the curious ridge of land and marsh which forms the territory which is the property of the members. It is reached by steamer from Port Dover, and the voyager sees as he starts nothing but the blue horizon of the lake before him. By-and-by dots are seen on the surface of the water, and on nearing them they are seen to be trees standing on the highest ground of Long Point. Far as the eye can see on either hand are great beds of high reeds; among these stands a little village, consisting of the sportmen's huts, placed like the houses of the old lakedwellers, on platforms supported on piles driven into the shallow water. The platforms are connected by wooden causeways.

Further west is St. Thomas, dignified as a "City," and the growth of which in the last few years has been of a highly phenomenal character, indicative of that spirit of western enterprise so observable on the whole of this continent.

The City of Detroit.

Detroit, the chief city of Michigan, the oldest city by far in the west of the United States, and older than either Baltimore or Philadelphia, on the sea-board, was founded by the French of Canada, in 1670, as an outpost for the prosecution of the fur trade, on the bank of the river of its own name. Its river-side location, its miles of well-shaded avenues, its perfectly paved streets, its level

but raised site, and its many modern improvements, are not surpassed by any city on the American Continent, and it is aptly named the "City of the Straits." As late as 1830 the place contained only 2,222 inhabitants; but in 1840 the population had risen to 9,102; in 1850 it was 21,019; in 1870, 79,577, while at the present time it numbers upwards of 150,000.

The view of Detroit from the tower of the City Hall is of such beauty that it will well repay the trouble of climbing to that coign of vantage. Stretching away in the distance, as far as the eye can reach, the various avenues which converge to the hall present the appearance of a vista of trees, interspersed with elegant and costly edifices. The surrounding parks, the river scenery, the opposite shore of Canada, the many sails of the lake craft, the swift rushing hither and thither of a steam flotilla, all these and many other sights combine to form a vivid picture of American enterprise and progress. Fort Wayne, a picturesque military post in the neighborhood, is worthy of a visit, but the greatest charm of all lies in the beauties of Michigan Straits, "the like of which in all the States cannot be found." Belle Isle Park is perfect in its way, and further up the river is Lake St. Clair, "one of the most beautiful bodies of water in the great chain of inland seas." Romantic bits of woodland, pretty villages and handsome villas dot its shores.

St. Clair Flats is a noted duck-shooting locality, at the mouth of the St. Clair River, 27 miles from Detroit. It is an immense sheet of shallow water entirely overgrown with rice grass, through which the cool current of the water is constantly rushing. It is a splendid rendezvous for fish, which remain firm and hard throughout the warm weather. Perch and black bass abound, and pike, pickerel and maskalonge are numerous. The rice grass is also a natural feeding ground for ducks, as well as reed birds and snipe, and after September 1st the shooting is superb.

Star Island is a favorite resort for fishermen. The village of St. Clair, with its mineral springs, Port Huron, standing sentinel at the mouth of Lake Huron, with Sarnia opposite. on the Canadian shore, are all places of interest.

Within two or three hours' sail of Detroit are Orion Orchard and Walled Lake, both charming little inland resorts. The churches of Detroit are numerous, handsome and representative, beantiful edifices having been erected in every style of architecture and devoted to each form of worship.

Chicago.

Chicago, the western terminus of the Grand Trunk system, is the most remarkable city in the world for its rapid growth. The name is of Indian origin, signifying "wild onion," and the place was first settled in 1832, prior to which it was a mere frontier post; in 1832 it contained about a dozen families, besides the officers and soldiers in Fort Dearborn. The town was organized by the election of a board of trustees, Aug. 10, 1833. The estimated population in 1835 was 1,000; in 1845 it was 12,080; in 1855 it was 83,509; in 1865 it was 187,446; in 1875 it was 410,000, while at the present time it is computed to be upwards of 600,000. The city is built on a plain on the western shore of Lake Michigan, at the mouth of the Chicago River, which latter with its two branches divides the city into three parts, called the north, south and west divisions. The city is regularly laid out, the principal avenues running parallel with the lake shore;

the streets are wide and regularly built, and are generally well paved. Few cities boast of finer private residences, and since the fire of October, 1871, which destroyed property to the value of over \$200,000,000, splendid buildings have been erected for business purposes. Chicago is supplied with an abundance of pure water from Lake Michigan by a process which is one of the wonders of modern engineering skill. Two cylindrical brick tunnels, the one 6 feet and the other 7 feet in diameter, starting from the shore at different points extend a distance of two miles under the lake, and meet in an immense crib, inclosing a grated cylinder, through which the water descends into them in a stream as unfailing as the lake itself. These tunnels cost over \$1,500,000, while the water-works altogether have cost more than \$5,000,000.

Chicago is one of the largest grain markets in the world, and is the centre of speculation in that commodity, as well as in hogs and live stock.

Thus on paper we have traversed the chief points of interest reached by the Grand Trunk system, but the reality and enjoyment of these varied scenes paralyze the pen of description, and in order to be fully realized must be personally visited, while the refrain of each and all will be,

I've really had a pleasant visit here, And mean to come again another year.



gularly built, and Few cities boast and since the fire stroyed property coo,coo, splendid ed for business pplied with an om Lake Michie of the wonders Two cylindrical and the other 7 om the shore at listance of two meet in an imrated cylinder, cends into them the lake itself. ,500,000, while have cost more gest grain mar-

the centre of y, as well as in

traversed the d by the Grand ty and enjoyralyze the pen be fully realted, while the

isit here, other year.





