

CIHM Microfiche Series (Monographs)

23 23 20

ICMH Collection de microfiches (monographies)



Canadian Institute for Historical Microreproductions / Institut canadien de microreproductions historiques



Technical and Bibliographic Notes / Notes techniques et bibliographiques

L'Institut a microfilmé le meilleur exemplaire qu'il.

lui a été possible de se procurer. Les détails de cet

reproduite, ou qui peuvent exiger une modification

bibliographique, qui peuvent modifier une image

exemplaire qui sont peut-être uniques du point de vue

The Institute has attempted to obtain the best original copy available for filming. Features of this copy which may be bibliographically unique, which may alter any of the images in the reproduction, or which may significantly change the usual method of filming, are checked below.

checked be	ilow.			ans la méthode norm i-dessous.	ale de filmage	sont indiqués		
			, 0.		./		•	
Colo	ured covers/	· ·	Г	Coloured pages/	1		,	Orig
Couv	erture de couleur		L	Pages de couleur		*		beg
					1 - 1 - 1 - 1 - 1 - 1 - 1 - 1 - 1 - 1 -		•	the
Cove	rs damaged/	.*	Г	Pages damaged/		́х		othe
Couv	erture endommagée			Pages endommag	tées .			first
								sion
Cove	rs restored and/or lam	inated/	Г	Pages restored an	nd/or laminated	•/	•	or il
Couv	erture restaurée et/ou	pelliculée	L	Pages restaurées				
Cove	r title missing/	· · · · · ·	· [Pages discoloured	t stained or fo	wad/		
Le ti	tre de couverture man	que	1	Pages décolorées,	tachetéer ou r			-
					, carcine cees ou p	uidraez		The
Color	ured maps/		–	Pages detached/		1	•	shall
V Carte	s géographiques en co	uleur	н. -	Pages détachées			. '	TINU
-								whic
Color	ured ink (i.e. other the	n blue or black)/	<u>г</u>	Showthrough/				
Encre	e de couleur (i.e. autre	que bleue ou noire)	[1	Transparence				Mep
							* _	diffe
Colou	ured plates and/or illu	strations/	r	Quality of print	Sine /			entir
Planc	hes et/ou illustrations	en couleur	L	Qualité inégale de				begi
		· · ·	,		, impression			right
Boun	d with other material,	1	· –	Continuous pegin	ation/			requ
Relié	avec d'autres docume	nts -	L	Pagination contin				meth
Tight	binding may cause sh	adows or distortion		Jackudes index.(,		
	interior margin/		1	Includes index(es			•	
-	liure serrée peut cause	r de l'ombre ou de la		Comprend un (ge	s) index			
	sion le long de la mar			Title on header ta	kan faam l	4		
				Le titre de l'en-tê				1
Blank	leaves added during r	estoration may appear			te provient.			
within	"the text. Whenever	possible, these have	`] Title page of issue				
	omitted from filming/			Page de titre de la	•			
li se p	eut que certaines pag	es blanches ajoutées						
		raissent dans le texte,	r-	Caption of issue/				
mais,	lorsque cela était poss	ible, ces pages n'ont	L	Titre de départ de	la livraison			
pas ét	é filmées.	1		-				-
				Masthead/				1 .
			•	Générique (périod	liques) de la liv	raison		11
1 1	ional comments:/					•		
	nentaires supplémenta	ires:	•					
-								
This item is	filmed at the reductio	n ratio checked below/	N				• • • •	
Ce documen	t est filmé au taux de	réduction indiqué ci-desto	US.					Second Second
10X	14X	18X	22 X	26 X		30×		
		-A			100	TTT		
	T.			- ét			1	
	12X Q A	16X 20	X	24X	28X			
	à			-70	20 4	3	32 X	

The to ti

The

post

of th

filmi

The copy filmed here has been reproduced thanks to the generosity of:

Library of the National Archives of Canada

'il. et

e vue

on

32 X

8

The images appearing here are the best quality possible considering the condition and legibility of the original copy and in keeping with the filming contract specifications.

Original copies in printed paper covers are filmed beginning with the front cover and ending on the last page with a printed or illustrated impression, or the back cover when appropriate. All other original copies armifilmed beginning on the first page with a printed or illustrated impression, and ending on the last page with a printed or illustrated impression.

The last recorded frame on each microfiche shall contain the symbol \longrightarrow (meaning "CON-TINUED"), or the symbol ∇ (meaning "END"), whichever applies.

Maps, plates, charts, etc., may be filmed at different reduction ratios. Those too large to be entirely included in one exposure are filmed beginning in the upper left hand corner, left to right and top to bottom, as many frames as required. The following diagrams illustrate the method:



L'exemplaire filmé fut reproduit grâce à la générosité de:

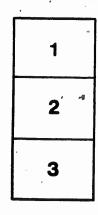
La bibliothèque des Archives nationales du Canada

Les images suivantes ont été reproduites avec le plus grand soin, compte tenu de la condition et de la netteté de l'exemplaire filmé, et en conformité avec les conditions du contrat de filmage.


Les exemplaires originaux dont la couverture en papier est imprimée sont filmés en commençant par le premier plet et en terminant soit par la dernière page qui comporte une empreinte d'Impression ou d'Illustration, soit par le second plat, selon le cas. Tous les autres exemplaires originaux sont filmés en commençant par la première page qui comporte une empreinte d'impression ou d'Illustration et en términant par la dernière page qui comporte une telle empreinte.

Un des symboles suivents appareitre sur la dernière image de chaque microfiche, selon le cas: le symbole \longrightarrow signifie "A SUIVRE", le symbole ∇ signifie "FIN".

Les cartes, planches, tableaux, etc., peuvent être filmés à des taux de réduction différents. Lorsque le document est trop grand pour être reproduit en un seul cliché, il est filmé à partir de l'angle supérieur gauche, de gauche à droite, et de hauf en bas, en prenant le nombre d'Images, nécessaire. Les diagrammes suivants illustrent la méthode.



1	2	3
4	5	. 6






The Morid's Great Explorers and Explorations.

Edited by J. SCOTT KELTIR, Librarian, Royal Geographical Society; H J. MACKINDER, M.A., Reader in Geography at the University of Oxford; and E. G. RAVENSTEIN, F.R.G.S.

LIFE OF SIR JOHN FRANKLIN.



LIFE OF

SIR JOHN FRANKLIN

THE NORTH-WEST PASSAGE

AND


BY

CAPTAIN ALBERT HASTINGS MARKHAM, R.N., A.D.C.

LONDON

GEORGE PHILIP & SON, LTD., 32, FLEET STREET LIVERPOOL: PHILIP, SON & NEPHEW, LTD., 45-51, SOUTH CASTLE ST.

(All rights reserved.)



"To live with fame The gods allow to many; but to die With equal lustre is a blessing Heaven Selects from all the choicest boons of fate, And with a sparing hand on few bestows."

-GLOVER.

PREFACE.

8,

THERE are few names that have been more prominently brought to the notice of students of geographical research, during the present century, than that of Sir John Franklin. It will occur to them as the of a skilful sailor, an ardent explorer, an able administrator, and above all, as that of a daring and successful Arctic navigator. Not only is his name connected with good and useful service accomplished in those capacities, and more especially with the discovery of those northern regions in the exploration of which he eventually sacrificed his life, but it is also associated at an early period of his professional career, with the survey and exploration of that Greater Britain of the southern hemisphere, Australia. Moreover, it was subsequently connected for many years with Van Diemen's Land, over which colony he ruled with ability, and with a wise forethought for its future prosperity and development.

The history of the life of such a man, one who has

PREFACE.

so deservedly earned for himself a conspicuous place on the list of distinguished explorers in various parts of the globe, should not remain untold and practically unknown. It is therefore not inappropriate that it should form the subject of a biographical sketch, in a series the main object of which is to impart geographical information.

In his exertions to increase our knowledge of geography, especially in those regions whose southern limit is bounded by the Arctic circle, Sir John Franklin occupies an almost unique position among the numerous gallant and able explorers who have both preceded and followed him. It is only necessary to glance in a superficial way over the published records of Franklin's naval career, to be satisfied that he was a man of dauntless courage, indomitable energy and perseverance, brave and resolute in overcoming difficulties. He was a courageous leader, combining tact and discretion with a daring which might almost be considered as bordering on rashness; above all, he possessed a rare capacity for encountering, with a cheerful and contented spirit, hardships and privations of no ordinary kind. He was, in its fullest sense, a born leader, evincing on several occasions a resolute determination and dogged inflexibility of purpose, under circumstances and conditions sufficiently appalling to test the courage and the endurance of the bravest of men.

U

Ł

F

t

tì

8

t]

d

a

To those who have interested themselves in Arctic research, the name of Sir John Franklin is of course familiar, not only from the discoveries he achieved in high latitudes, but also on account of that halo of romantic uncertainty which kept his fate, and that of his brave companions, enshrouded in mystery for such a long time. The numerous expeditions that were despatched for the purpose of endeavouring to obtain aspicuous place on arious parts of the actically unknown. It should form the series the main cal information.

nowledge of geowhose southern ir John Franklin ng the numerous e both preceded y to glance in a rds of Franklin's was a man of and perseverance, culties. He was and discretion e considered as possessed a rare ul and contented ordinary kind. der, evincing on ion and dogged tances and concourage and the

selves in Arctic lin is of course he achieved in f that halo of te, and that of ystery for such that were dering to obtain

PREFACE.

information regarding the missing ships, also absorbed a large share of public interest for many years.

It is a very safe assertion to make that if it had not been for Sir John Franklin, and the exertions that were a made to ascertain his fate, our knowledge of the North Polar regions would be a great deal more limited than it is at present; for the fact must not be lost sight of that the result of the examination made by the several search expeditions sent in quest of Sir John and those under his command, was the achievement of valuable geographical and other scientific results, that would otherwise, in all probability, never have been accomplished. It is therefore only due to the memory of Sir John Franklin to say that to him, directly and indirectly, we owe the discovery and exploration of a very large portion of the Arctic basin.

It is earnestly to be hoped that the work so energetically and so ably commenced by Sir John Franklin, and for the accomplishment of which he laid down his life, may again be resumed, and eventually brought to a glorious and successful termination. We shall then be able to say, that the lives of Franklin and his gallant companions have not been sacrificed in vain, and we shall be able to reflect with pride on the share, and let us hope it will be a large one, that our countrymen have had in the successful achievement of this great geographical work.

In the compilation of this volume I have endeavoured to introduce, as much as possible, in accordance with the expressed wish of my Editors, the personal element, and to render it as true and as complete a narrative of the life of Sir John Franklin as the materials at my disposal would permit.

The authorities I have been able to refer to, for reliable information in connection with his life, have been

PREFACE.

very few, and have been confined principally to the logs, journals, and other documents I was permitted to consult in the Public Record Office.

The compilation of the work has, in consequence of the nature of my professional duties, occupied me for some time, but the doye-tailing together of all the information I have succeeded in obtaining, and which has reached me in a somewhat piecemeal fashion, has been a labour of love, and a task in the execution of which I have been deeply interested. Any shortcomings or incoherence in the narrative that may strike the critical reader will, I hope, be ascribed to the difficulties under which I laboured, and to the meagreness of all authentic information that has hitherto been published in connection with the subject of this memoir.

I was fortunately successful at the outset in enlisting the sympathy of Miss Sophia Cracroft, the talented niece of Sir John Franklin, in my undertaking, who most kindly placed at my disposal information that I should otherwise have been unable to obtain.

My thanks are also due to Colonel John Barrow, who, directly he was made acquainted with the nature of my work, most generously afforded me all the assistance in his power, and kindly placed at my disposal his collection of the portraits of Arctic worthies, painted by the eminent artist Mr. Stephen Pearce, some of which have been photographed and reproduced here as illustra-And last, but not least, my grateful thanks are tions. due to Sir Leopold M'Clintock, who kindly looked over the proofs of my narrative relating to that most successful journey of his which definitely cleared up the mystery attached to the fate of Sir John Franklin, and who also made many valuable suggestions of which I was only too glad to avail myself. A. H. M.

viii

vas permitted to con-


as, in consequence of ties, occupied me for gether of all the intining, and which has eal fashion, has been execution of which any shortcomings or tay strike the critical the difficulties under eness of all authentic published in connecr.

e outset in enlisting ft, the talented niece ertaking, who mest nation that I should n.

I John Barrow, who, th the nature of my e all the assistance my disposal his colvorthies, painted by arce, some of which ced here as illustragrateful thanks are kindly looked over that most successful ed up the mystery iklin, and who also hich I was only too A. H. M.

CONTENTS.

Oliap.	
. I. OHILDHOOD ENTERS THE NAVY BATTLE OF COPEN-	PAGE
HAGEN	
II. EXPLORATION OF AUSTRALIA	-17-
111. FLINDERS AND BASS-EXAMINATION OF THE BEA-BOARD	-
OF AUSTRALIA	34
IV. WEECE OF THE "PORPOISE"-REACH GANTON-DEFEAT	4
OF LINOIS BY DANCE ABRIVAL IN ENGLAND	54
V. APPOINTED TO "BELLEROPHON"-BATTLE OF TRAFALGAR	
-JOINS THE "BEDFORD "-ATTACK ON NEW OBLEANS	L.
-ON HALF-PAY	71 .
VI. BETROSPECT OF GEOGRAPHICAL EXPLORATION IN THE	1,000-00-
ABCTIC REGIONS .	78
VII. EXPEDITION OF BUCHAN AND FRANKLIN TOWARDS THE	
NORTH POLE	89 ·
III. FRANKLIN'S FIRST LAND JOURNEY .	107
IX. FRANKLIN'S FIRST LAND JOURNEY-(continued)	124
X. FRANKLIN'S SECOND OVERLAND JOURNEY	
LI. PABBY'S THIRD EXPEDITION-HIS ATTEMPT TO REACH	
THE POLE-SIR JOHN ROSS-DISCOVERY OF MAGNETIC	
POLE-FRANKLIN IN THE MEDITEBRANEAN- GOVERN-	
MENT OF VAN 'DIEMEN'S LAND	73



CONTENTS.

CHAP.						e-			
XIL FRANKI	IN'S LAST	VOYAGE			-	f			PAGE
			•	•	. `	•	•	•	193
XIII. THE LA	ST DAYS	• •	•	•					213
XIV. ANXIET				BANK	LIN-	-EXPI	DITIC	0N8	
DESP	ATCHED IN	SEARCH	۰.	•					235
XV. VOYAGE	8 OF-DR.	HAYES-N	ORDE	NBEI	öld—	LEIG	H SMI	тн	
—тн	E GERMANS	-CAPTAI	N HA	LL-	THE	AUST	во-н	N-	
	ANS - SIB								
SCHW	ATKA-THE	"JEANN	ETTE	"N	ORDE	SRIČ	LD A	0-	
OOMP	LISHES THE	NORTH-	AST 1	PA88A	GE-	LEIGE	SMI	PH	
GRI	ELEY-VAL	EDICTORY	•				•		278
				-					

INDEX

	1			PAGE
	•	٠	٠	193
				213
KLIN-	-EXP	DITIC	ONS	
•	•	•	•	235
uöld–	LEIG	H SM	тн	
-THE	AUST	RO-HI	JN-	
- ALLE	N Y	oung		
NORDE	NBRIC	DLD 4	LO-	
AGE-	LEIGI	I SMI	TH	
				278

31**6**

LIST OF ILLUSTRATIONS AND MAPS.

FULL-PAGE ILLUSTRATIONS.

1. Sir John Franklin	Frontispiece
(From a lithographed copy of the painting by lent by Mrs. Wills.)	y Negelin, kindly
2. Captain Flinders (From a print, 1814.)	· · . page 41
3. Defeat of Admiral Linois by Commodore Da (From an engraving.)	unce " 67
 Sir Edward Parry and Sir George Back . (From an expraving of Stephen Pearce's pictur Council "-In the possession of Colonei Joh kind permission of Messes. Graves.) 	to face page 154 of the "Arctic Barrow. By
5. Lady Franklin . (From a portrait taken at Geneva at the age of by Miss Cracroft.)	• • • page 169 ' 24. Kindly lent
6. Thomas Simpson (From a photograph.)	• • • • ,, 197
7. Mr. Henry Grinnell . (From a photograph, kindly lent by Mrs. Ruzton of Alsz. Bassano.)	n, by permission
8. Captain Sir Robert M Clure (From a painting by Stephen Pearce. By kine Colonei John Barrow.)	. to face page 249 d permission of
9. Captain Sir Leopold M'Clintock (From a painting by Stephen Pearce. By kind Colonel John Barrow.)	,, 267 d permission of
20. Facsimile of the "Last Record" (Reproduced from the "Narrative of the Discov of Sir John Franklin." By kind permission Murray.)	nry of the Fate on of Mr. John

LIST OF ILLUSTRATIONS.

ILLUSTRATIONS IN TEXT.

Spilsby Church page 2	Mrs. Franklin . page 144
(From a photograph.) Louth Grammar-school (pulled down 1869).,, 6	(From a painting in the possession of, and kindly lent by, the Rev. John Philip Gell.)
(From a photograph.)	Captain Fitzjames ,, 202
Seal of Louth Grammar- school	(From a picture at the Royal Geo- graphical Society.)
Reef	Graves on Beechey Island ,, 245
(From a pencil sketch in the pos- session of Captain Markham.)	(From the "Illustrated Arctic News," 1852.)
Making a Portage round Trout Falls ,, 119 (From a pencil sketch in the pos- session of Captain Markham.)	Statue of Franklin at Spilsby, 276 (From a photograph.)

MAPS (Printed in Colours).

I.	Arctic Regions	5	•	•	•		•	•		to face p	age 78
	Spitzbergen			•	•		•			,,	96
	3. Arctic America-exhibiting progress of discovery.								•,	193	
4	Franklin's Tra	ck-	-sho	wing	line o	of ret	reat	•	•		215

MAPS IN TEXT.

Franklin's Winter Quarters-	Beecl	hey L	sland	•	•	•	page 211
Map of King William Island	•	•		•	•		,, 228

t

xii

ATIONS.

N TEXT.

Franklin page 144 n a painting in the possession y, and kindly lent by, the Rev. John Philip Gell.)

in Fitzjames . . ,, 202 n a picture at the Royal Geographical Society.)

s on Beechey Island ,, 245 rom the "Illustrated Arctic News," 1852.)

of Franklin at pilsby . . . ,, 276 (From a photograph.)

Colours).

•	•	•	to face p	age 78
•	•	•	,,	96
f dis	cove	ry.	•,	193
Bat	•	•	**	215

XT.

ınd		•	page 211
			., 228

LIFE OF SIR JOHN FRANKLIN.

CHAPTER L

CHILDHOOD-ENTERS THE NAVY-BATTLE OF COPENHAGEN.

1786-1801.

"All my delight on deedes of armes is sett, To hunt out perilles and adventures hard, By eea, by land, whereso they may be mett, Onely for honour and for high regard, Without respect of richesse or reward."

-SPENSER.

N.,

SITUATED on an eminence of the wolds in Lincolnahure, and overlooking an extensive tract of fen-land to the southward, is the picturesque market-town of Spilsby. Plainly visible above the trees and houses, and standing out in conspicuous relief against the sky, is seen the square tower of its church, surmounted by a pinnacle at each of its angles.

Pretty as is the outside of this little church, the chief interest connected with it is centred in the interior, where are the tombs of departed worthies, who once were powerful in Lincolnshire. On the north side of the chancel is the Willoughby Chapel, containing the





LIFE OF SIR JOHN FRANKLIN. [1786

tombs of John, second Lord Willoughby of Eresby, who fought at the battle of Cressy; of John, the third Lord, who was at the battle of Poitiers; of the fourth and fifth Lords; of Richard Bertie and his wife, the Duchess of Suffolk (who was Baroness Willoughby in her own right), and many others. At the west end

2



SPILSBY CHURCH.

S

fı

at

no Fr

co

stu id

of the church, and facing the south, are three markle mural tablets, which are specially interesting to us. One has been erected to the memory of Sir Widingham Franklin, a Judge of the Supreme Court ct Judicature in Madras, who died on the 31st May 1324, in the forty-fifth year of his age. Another is to the memory of Major James Franklin, a distinguished

FRANKLIN.

ALIA.

[1786

Willoughby of Eresby, say; of John, the third Poitiers; of the fourth ertie and his wife, the aroness Willoughby in ars. At the west end



JH.

outh, are three markle ally interesting to us, nemory of Sir Willing-Supreme Court c! Judia the 31st May 1324, ge. Another is to the nklin, a distinguished

1801.]

SPILSBY CHURCH.

3

officer of the Indian army, and a Fellow of the Royal Society, who died on the 31st August 1834, aged fiftyone years. The third tablet bears the following inscription :--

IN MEMORY OF CAPTAIN SIR JOHN FRANKLIN K.C.H. K.R.G. D.C.L. BORN AT SPILSBY 16 APRIL 1786. ERECTED BY HIS WIDOW.

These three men, all of whom attained eminence in their several professions, were brothers, sons of Willingham and Hanah Franklin. They were born in the little town of Spilsby, and all were baptized in that same church in which is now briefly recorded the history of their lives.¹

The time when the Franklin family settled at Spilsby has not been accurately ascertained, but that members of it must have resided there during the greater part of the eighteenth century, engaged probably in mercantile pursuits, is evident from an examination of the parish register. In 1779 Willingham Franklin, the father of the subject of these memoirs, purchased the freehold of a small one-storied house, situated in the main street of Spilsby, nearly in the centre of the town, and not far from the market-cross, which is a plain octagonal shaft

¹ A description of the interior of the church would not be complete without allusion to a black board hanging up in the inner porch at the west end, on which, in large white letters, is quaintly annouced that on the 31st December 1786 (the year in which Sir John Franklin was born), seven six-bell peals were rung in the church, consisting of 5040 changes, in two hours and forty minutes! The sturdy villagers who accomplished this feat, which has been considered sufficiently worthy of being ohronicled, were, we are informed, J. and Jo. Haw, G. and J. Houlden, and T. and Bd. Martin.

LIFE OF SIR JOHN FRANKLIN.

[1786-

with a quadrangular base on five steps. This house, in which John Franklin was ushered into the world, is still in existence, but it is now the property of a coachmaker, who is, however, always ready and willing to show the little room upstairs in which, it is said, the distinguished Arctic Navigator was born. It was sold by William Franklin in 1796. It was bought by Lady Franklin in about 1873, with the object of using it as a museum, in which to exhibit the many articles and curiosities collected by her husband, during his long and adventurous career in different parts of the globe. This laudable intention was, however, frustrated by the death of her Ladyship, which event occurred before her wishes could be accomplished, and the house was then sold to its present occupier.

The town-hall of Spilsby was built in 1765, but calls for no special remark.

At the west end of the town is a fine avenue which leads to the site of Eresby Hall. This charming residence was destroyed by fire in about 1768, and has never been rebuilt; it was the seat of the Duke of Ancaster, who represented the Willoughby family.

John Franklin was the youngest son of a large family, consisting of four boys and six girls. Nine were born at Spilsby, and their births are duly recorded in the parish register.

Thomas Adams, the eldest son of Willingham Franklin, was born in November 1773. In after years he raised a regiment of yeomanry cavalry and was nominated its colonel. He died at Spilsby on Oct. 11, 1807.

Willingham Franklin, the second son, was born in November 1779, and was therefore John's senior by seven years; he was educated at Westminster, where he

FRANKLIN.

[1786-

1801.]

ve steps. This house, in hered into the world, is w the property of a coachays ready and willing to in which, it is said, the r was born. It was sold It was bought by Lady th the object of using it bit the many articles and usband, during his long ferent parts of the globe. however, frustrated by , which event occurred omplished, and the house cupier.

is built in 1765, but calls

n is a fine avenue which [all. This charming resiabout 1768, and has never of the Duke of Ancaster, by family.

gest son of a large family, x girls. Nine were born are duly recorded in the

n of Willingham Franklin, In after years he raised lry and was nominated its n Oct. 11, 1807.

second son, was born in herefore John's senior by at Westminster, where he

THE FRANKLIN FAMILY.

got head into College when he was fourteen years of age. He was a Scholar of Corpus in 1776; Fellow of Oriel in 1801; M.A. 1803; called to the Bar of the Inner Temple, and was made Puisne Judge in the Supreme Court of Madras in April 1822. He died of cholera at Madras on June 1, 1824.

James Franklin, who was born in May 1783, was also a very distinguished man. Educated at Addiscombe, he entered the East India Company's service in 1805. He served with distinction in the Pindari war, and as major of a cavalry regiment was Assistant-Quartermaster-General of the Bengal army. He was a very accomplished officer, and was employed on important surveys. Among others, he surveyed the whole of Bandalkhand (1815-21), and executed a valuable map of that region, accompanied by a memoir on its geology. His field-books are still preserved at the India Office. He was a Fellow of the Royal Society. He died on the 31st August 1834, aged fifty-one, and was buried in St. John's Chapel, Marylebone.

Isabella, the ninth child, was born on the 12th April 1791, and was married to Thomas Robert Cracroft. They had issue Miss Sophia Cracroft, the niece and devoted friend and companion of Lady Franklin.

Henrietta, the youngest daughter, married Mr. Richard Wright, and died in 1884, at the advanced age of ninety, at Wrangle, near Boston. Her son is the present Canon Arthur Wright, Rector of Coningsby, -Lincolnshire.

John, the youngest of the four sons, was born on the 16th April 1786, and was baptized two days afterwards in the parish church. He was first sent to a preparatory school at St. Ives, in Huntingdonshire, and subse-

LIFE OF SIR JOHN FRANKLIN.

quently, at the age of twelve, was entered as a scholar at the Louth grammar-school. This educational establishment bore a very high reputation in the county. It was originally founded by Edward VI. in 1552, out of the funds of three suppressed guilds, namely, those of "Our Blessed Lady," the "Holy Trinity," and the "Chantry of St. John of Louth." The



LOUTH GRAMMAR-SCHOOL, 1796.

head-master, when Franklin was admitted, was Dr. Orme, to whose memory a monument is erected at the east end of the parish church of Louth. He was headmaster from 1796 to 1814. The boy Franklin must have often regarded with admiration the lofty spire of this magnificent church, with its delicate tracery and exquisite flying buttresses connecting the base of the spire with the pinnacles of the tower on which it stands.

far bac building erected the pres John the rud mar Sci

[1786-

The bea

180

] pro was a si

lasti

1801.] LOUTH GRAMMAR-SCHOOL.

The good people of Louth are deservedly proud of their beautiful church.

7

The "Lodge," the residence of the head-master, and probably the house in which John Franklin boarded, was built in 1789, and is very prettily situated within a short distance of the school. Although this scholastic establishment was, as already stated, founded so



SEAL OF LOUTH GRAMMAR-SCHOOL

far back as the middle of the sixteenth century, the building in which Franklin was educated was only erected in 1710. This was pulled down in 1869, when the present school was built.

John Franklin is not the only boy who, receiving the rudiments of education at the old Louth Grammar School, has distinguished himself in after years;

6-

ar b-

y.

2,

y, ,,,

10

٢. e

ŀ

t

f

d

e

LIFE OF SIR JOHN FRANKLIN.

[1786-

f

I

for the institution claims as one of its scholars Alfred Tennyson, the Poet Laureate, who was an inmate of its walls from 1816 to 1818. Augustus Hobart, more generally known as "Hobart Pacha," who made for himself a world-wide reputation as a dashing and resourceful officer while employed in the Turkish naval service, was also at the school from 1831 until he joined the Royal navy in 1834.

Born and brought up within ten miles of the coast, and almost within sound of that murmuring ocean on which he was eventually destined to play such a prominent part, it is not surprising that a thirst for adventure and enterprise took possession of young Franklin. Those were stirring times in which the boy's early days were passed, rendered all the more fascinating to a youth of imaginative temperament, by the exciting events that were being enacted in Europe.

We can well picture to ourselves the feverish excitement with which the dark-haired, well-knit youth would gaze on the ever-heaving billows, and how his bright eyes would kindle with enthusiasm and pride, as he called to mind the many brave and heroic deeds that were being performed by his countrymen on the sea in various parts of the world ; it is not, therefore, surprising to learn that the wish to become a sailor, and to be permitted to share in the glorious triumphs of his countrymen, should take possession of the lad. Naturally quick and impulsive, the desire of becoming a sailor. was only the forerunner of being one. A story is told of the boy-and it has been generally accepted as true -that having employed a holiday is an excursion to the coast, accompanied by a playmate, he beheld the sea for the first time in his life. So impressed was the lad

ANKLIN.

l. [1786-

f its scholars Alfred who was an inmate Augustus Hobart, t Pacha," who made on as a dashing and in the Turkish naval 1831 until he joined

n miles of the coast, murmuring ocean on to play such a promitit a thirst for advenn of young Franklin. In the boy's early days fascinating to a youth e exciting events that

s the feverish excitewell-knit youth would and how his bright m and pride, as he nd heroic deeds that trymen on the sea in therefore, surprising sailor, and to be permphs of his countrythe lad. Naturally f becoming a sailor. one. A story is told ally accepted as true an excursion to te, he beheld the sea ppressed was the lad

1801.] HIS LONGING FOR THE SEA.

with its sublimity, and the prospects it offered as a field for future action, that he then and there determined to be a sailor.

Whether it was really this view of the sea, that he is supposed to have seen for the first time, or whether it was a dislike to scholastic life at the Louth Grammar. School, whatever the cause, it because very evident to his parents that the boy's mind was fully made up, and that a sailor's life with all its fascinations and adventures, was the only one that had any charm for him. Life at school became distasteful; the pleasures of home had no attraction for him; he longed to be away on that blue sea whose waves dashed their white foam and spray along the Lincolnshire coast-away assisting in those thrilling events in which our countrymen were taking part, and which aroused the enthusiasm of the loyal and patriotic burghers of Spilsby, as they received the intelligence of some great and glorious naval victory -triumphs that paved the way to that maritime supremacy which England has since held and maintained.

His ardent longing was soon to be gratified, for, hoping to cure him of his cravings for a sea-life, his parents, who had other intentions regarding the boy's future, being desirous he should become a clergyman, withdrew him from school, and sent him on board a small merchant ship, in which he made a trip to Lisbon and back. The effect, however, of this voyage, the result of which might perhaps be traced to the kindness of the captain of the ship, who, it is said, regaled the boy with oranges and grapes and treated him with much consideration, was the revérse of what his friends had anticipated ; for, like other illustrious men, like Cook, Nelson, and Flinders, he returned more than ever charmed with the

LIFE OF SIR JOHN FRANKLIN.

f1786.

1

Ŋ

b

0

novelty of a sailor's life, and more than ever bent on adopting the sea as a profession. Life, however, in the mercantile marine was not to his liking; it was much too tame and quiet; nothing would satisfy the boy but service in one of His Majesty's ships. In the navy alone, he thought, he would be afforded the opportunity of sharing in those glorious deeds which formed the principal topics of conversation in every town and village throughout the country, and which, associated with the names of such men as Howe, St. Vincent, and Nelson, were adding honour and renown to the English nation. This was the height of his boyish ambition'; it was uppermost in his thoughts by day, and present in his dreams by night.

At length his hopeful anticipations were realised, for his friends, yielding to his earnest entreaties, succeeded in obtaining for him an appointment as a first-class volunteer in H.M.S. Polyphemus, then fitting out at Chatham. He joined her on the 9th of March 1800. The Polyphemus was a fine two-decked ship, carrying sixty-four guns, and was commanded by Captain. George Lumsdaine. On the 1st of May, Rear-Admiral of the Blue, Robert Kingsmill, hoisted his flag on board, and on the 13th of June she sailed from the Nore, anchoring in Yarmouth Road, the following day, in the immediate vicinity of youn the beloved wast of Lincolnshire. We can well imagine the pleasure with which the Lincolnshire boy entered on his new duties, and how he paced the quarter-deck in all the pomp and pride of a newly-created naval officer,

On the 1st of August, Captain John Lawford was appointed to the *Polyphemus*, and on the 4th his commission was read on the quarter-deck, and he assumed

- 10

FRANKLIN.

ore than ever bent on Life, however, in the is liking; it was much ould satisfy the boy but s ships In the navy e afforded the opporous deeds which formed ion in every town and and which, associated Howe, St. Vincent, and renown to the English his boyish ambition's it by day, and present in

[1786-

1801.]

ions were realised, for t entreaties, succeeded ment as a first-class s, then fitting out at 9 9th of March 1800. decked ship, carrying led by Captain George Rear-Admiral of the is flag on board, and n the Nore, anchoring day, in the immediate ved coast of Lincolneasure with which the w duties, and how he pomp and pride of a

John Lawford was on the 4th his comeck, and he assumed

JOINS THE "POLYPHEMUS."

command. In this ship John Franklin was destined to share in one of the hardest fought sea-battles in which the English navy has ever been engaged.

On the oth of August the squadron to which the Polyphemus was attached, consisting of the Monarch, Romney, Ardent, Isis, Glatton, and Veteran, with one frigate, two sloops, four bombs, and several gun-vessels, in all twenty-six ships, sailed from Yarmouth Roads, and anchored off Elsinore the 20th of the same month. The visit of the English fleet to this Danish port was intended as a demonstration, but no hostile act was committed. The ships remained at anchor off the picturesque castle of Kronberg for about three weeks, and then returned to England. The remainder of the year was spent by Franklin on board the Polyphemus, either at the Nore or at Yarmouth. In the early part of 1801, Rear-Admiral of the Blue, Thomas Graves, hoisted his flag on board the Polyphemus in succession to Rear-Admiral Kingsmill.

In consequence of the threatening attitude of the Northern Powers, necessitating decisive and immediate action on the part of the British Government, a large squadron, consisting of eighteen line-of-battle ships, including the Polyphemus, with several frigates, corvettes, sloops, brigs, bombs, and fire-ships, assembled at Yarmeuth under the command of Sir Hyde Parker, whose flag was flying on board the ninety-eight-gun ship London, with Vice-Admiral Lord Nelson as his second in command in the seventy-four-gun ship Elephant. This large force left Yarmouth Roads on the 12th of March 1801, and passing the batteries at Elsinore with but little effective opposition, although a hot fire was opened on the ships as they sailed by, came to an anchor



LIFE OF SIR JOHN FRANKLIN

off the island of Hven on the 30th March, about six miles from Copenhagen.

On the 1st of April a division of the fleet under the immediate command of Lord Nelson, and to which the *Polyphemus* was attached, got under weigh and moved to an anchorage in seven and a half fathoms, to the southward of a shoal called the Middel Grund, and only about a couple of miles from the main defences of the capital.

The navigation among the numerous shoals off Copenhagen is at all times exceedingly difficult and intricate, and it was rendered all the more so on this occasion, from the fact that the Danes had caused all the buoys and beacons, that usually marked the channels, to be removed.

It is not my object, or intention, to give a detailed account of the great battle that was fought on the ensuing day, and which Nelson himself characterises as "the greatest victory he ever gained"¹—the" most hardfought battle and the most complete victory that ever was fought and obtained by the navy of this country;"² suffice it to say that the *Polyphemus* bore herself bravely, and took a very prominent part in that day's glorious but sanguinary engagement.

Young Franklin, ever since he left the grammar-school at Louth, had been yearning for active service; he must have experienced it to his heart's content when the old *Polyphemus*, in charge of brave Captain Lawford, in her appointed station in the line of battle, stood in and engaged the Danish block-ships, *Wagner* and *Provesteen*, besides receiving a very fair share of attention from

¹ Vide Lord Nelson's letter to the Grown Prince of Denmark.

² See Lord Nelson's letter to the Lord Mayor of London, 21st June 1602.

FRANKLIN. [1786-

1801.]

30th March, about six

of the fleet under the elson, and to which the inder weigh and moved alf fathoms, to the southl Grund, and only about defences of the capital. nerous shoals off Copeny difficult and intricate, are so on this occasion, d caused all the buoys ed the channels, to be

ion, to give a detailed at was fought on the misself characterises as ed "1—the "most hardplete victory that ever avy of this country;"² yphemus bore horself ent part in that day's ent.

eft the grammar-school active service; he must content when the old Captain Lawford, in of battle, stood in and *Vagner* and *Provesteen*, re of attention from

n Prince of Denmark. dayor of London, 21st June

BATTLE OF COPENHAGEN.

the guns of the formidable Tre Kroner battery. Her loss on this occasion was six killed and twenty-four wounded, among the former being one of Franklin's messmates, Mr. James Bell, midshipman. The total loss of the British during this engagement was 255 killed and 688 wounded; but this does not include those who were slightly wounded.¹ Rear-Admiral Graves, whose flag was flying on board the *Polyphemus*, was invested with the Order of the Bath as a reward for his services during the battle.

On the 12th of April the English squadron left Copenhagen, and passing through the tortuous and shallow channel in the Sound, known as the Drogden, entered the Baltic. In order to effect this passage, the heavy-draft vessels had to be considerably lightened, the majority of them had consequently to transfer their guns temporarily into merchant ships, while special

¹ The following is an extract from the official log of the Polyphenus for the and of April 1801:--

"At 10.30 A.M. the division weighed per signal, the Edgar leading, the van consisting of Edgar, Elephant, Monarch, Ardent, Glatton, Defance, Isis, Polyphemus, Bellona, Russell, and Ganges. At 10.45 the Danes opened fire upon our leading ships, which was returned as they lead in. We lead in at 11.20. We anchored by the stern abreast of two of the enemy's ships moored in the channel; the Isis next ahead of us. The force that engaged us was two ships, one of 74, the other 64 guns. At half-past eleven the action became general, and a continual fire was kept up between us and the enemy's ships and batteries. At noon a very heavy and constant fire was kept up between us and the enemy, and this was continued without any intermission until 45 minutes past 2, when the 74 abreast of us ceased firing ; but not being able to discern she had struck, our fire was kept up 15 minutes longer; then we could perceive their people making their escape to the shore in boats. We ceased firing, and boarded both ships and took possession of them. Several others also taken possession of by the rest of our ships; one blown up in action, two sunk. Mustered ship's company, and found we had 6 men killed and 24 wounded, and 2 lower-deck guns disabled."

LIFE OF SIR JOHN FRANKLIN.

[1786-

ł

i

t

a

C

W

a

tu

pe

ar

th in

ma fiti

H

14

officers were employed in laying down buoys to mark the channel and point out the dangers. This, we may be sure, afforded our young friend valuable experience in the practical work of his profession; it may reasonably be inferred that it was among the shoals and sandbanks, and rapid irregular currents of the Baltic, that Franklin acquired his first lesson in that art of marine surveying in which he afterwards became proficient.

On the 13th of April, affairs between Denmark and England having, at any rate for the time, been amicably adjusted, young Franklin was discharged from the Polyphemus to the Isis for passage to England. After a quick run home we find him, on the 27th April 1801, entered on the books of the Investigator as one of six midshipmen appointed to that ship, which had been specially brought forward and commissioned for discovery in the Southern Hemisphere. Her commander was Lieutenant Matthew Flinders, an officer who had already made a name for himself in the scientific world as an energetic explorer and a talented and skilful navigator.

Flinders was appointed as lieutenant in command of the ship on the 26th January 1801, and on the 16th of the following month was promoted to the rank of commander. Being related to Franklin, he had, no doubt, used his influence in getting the boy home and appointed to his ship.

The Investigator (late Xenophon, an armed ship used for the purpose of convoying merchant versels in the Channel) was an old vessel of about 330 tons burthen, somewhat of the size and description recommended by that eminent and successful navigator Captain Cook, as best adapted for voyages of exploration. She had

FRANKLIN.

[1786.

1801.]

g down buoys to mark langers. This, we may nd valuable experience fession ; it may reasonig the shoals and sandnts of the Baltic, that in that art of marine

became proficient. between Denmark and he time, been amicably charged from the Polyto England. After a the 27th April 1801, estigator as one of six hip, which had been ommissioned for disere. Her commander s, an officer who had in the scientific world talented and skilful

enant in command of 1, and on the 16th of to the rank of comin, he had, no doubt, boy home and ap-

an armed ship used chant vessels in the it 330 tons burthen, ion recommended by tor Captain Cook, as loration. She had

JOINS THE "INVESTIGATOR."

been purchased into the Royal Navy some years previously, and having been newly coppered and thoroughly equipped, was considered as the most suitable vessel that could at that time be despatched for the contemplated exploration of Terra Australis and adjacent seas. She carried a complement of eighty-three officers and men.

No better selection for the command of the Investigator could have been made, for Captain Flinders, besides being an officer of great experience, had already achieved much valuable and important geographical work in Australian waters. Matthew Flinders, like his young relative Franklin, was a Lincolnshire man, born and educated at the small town of Donington, where his father was in practice as a surgeon. Living in the immediate vicinity of the sea, and constantly associating with seafaring men, it is not to be wondered at that he was soon imbued with the desire to become a sailor. His earnest entreaties were complied with, and at the early age of fourteen he was bound apprentice in the merchant service; joining a ship shortly afterwards, he sailed on a voyage to the South Seas, where he had the rare treat of beholding and visiting the lovely islands of the Sandwich and Society Groups. This trip to the Pacific only served to whet the appetite of young Flinders for the sea, and to arouse in him a desire for further exploration and adventure. On his return to England from this first cruise, so persistent was he in his importunities to become a sailor, and above all a naval officer, that he succeeded, through the influence of Admiral Sir Thomas Pasley, in obtaining, in the early part of 1795, an appointment as midshipman on board the Reliance. This ship was at the time fitting out for the purpose of conveying Captain William Hunter to New South Wales, in succession to Captain

LIFE OF SIR JOHN FRANKLIN. [1786.

Phillip as governor of the newly-formed colony. The Lincolnshire boy was delighted with his appointment, believing that the Australian station of all others would offer the best opportunities for the exploration of unknown regions, and would, therefore, the better enable him to gratify his cravings for the discovery of new countries.

Perhaps it will be as well to give in the next chapter a very brief sketch of the geographical work that had already been accomplished in the Southern Hemisphere, prior to the departure from England of the *Reliance* in 1795 with young Flinders on board.

C

N FRANKLIN.

[1786.

wly-formed colony. The d with his appointment, tation of all others would or the exploration of unerefore, the better enable for the discovery of new

give in the next chapter graphical work that had he Southern Hemisphere, ngland of the *Reliance* in oard.

CHAPTER II.

EXPLORATION OF AUSTRALIA,

1567-1795.

"Ye lonely isles! on ocean's bound Ye bloom'd through time's long flight unknown, Till Cook the untrack'd billow pass'd, Till he along the surges cast Philanthrop's connecting zone."

-HELEN M. WILLIAMS.

From earliest times there had always been some vague idea of the existence of a large southern continent in the immediate neighbourhood of the South Pole, to balance, as it was believed, the great accumulation of land in the Northern Hemisphere. Imbued with this idea, the Spaniards were the first to attempt a practical realisation of the theory that had been so long held and accepted. With this object in view, namely, the discovery of the supposed great southern continent, an expedition consisting of two ships was despatched from Callao in Peru in 1567. The command of it was intrusted to the nephew of the governor, a young soldier named Don Alvaro Mendaña. After a voyage across the Southern Ocean, extending over a period of three months, the welcome report of "Land ahead" was received from the advanced ship, and in February 1568 the vessels cast anchor in a large and commodious harbour. It was

F1567-

1

t

b O th

H

he

h

he

Lu

not, however, Australia; after discovering and naming many islands in the Solomon Group, the expedition returned to Peru.

In 1595, twenty-seven years after his return from the voyage above alluded to, Mendaña, still bent on discovery, again sailed from Callao in command of a squadron of four small ships. In this voyage the Marquesas and the Santa Cruz islands were discovered, but they failed in finding that great southern continent which was the principal object of their search. This expedition terminated disastrously. Mendaña died, and only one vessel, on board which was his widow and the pilot Quiros, succeeded in reaching Manilla in safety.

In 1606 another expedition was despatched from the port of Callao under the command of Pedro Fernandez de Quiros, who was Mendaña's pilot during his last voyage ; the second in command was Luis Vaez de Torres. The expedition consisted of two well-armed vessels and a cor-On the 30th April 1606, land was sighted, and so vette. extensive did it appear, that the explorers had no doubt it was the great Australian continent of which they were in search. The discovery was hailed with joyous acclamations, and the name of Australia del Espiritu Santo was given to the land. But alas ! it was not what they hoped and expected ; it was simply the largest island of the New Hebrides group, which still retains the name given it by Quiros. After leaving this island, they encountered heavy weather, during which the ships separated. Quiros then made sail for South America. Torres, however, continued the voyage, and in August sighted the island of New Guinea, and discovered the strait between that island and the continent of Australia which now bears his name. Although this is the

[1567-

discovering and naming Group, the expedition

after his return from the daña, still bent on disin command of a squadis voyage the Marquesas re discovered, but they ern continent which was earch. This expedition ana died, and only one s widow and the pilot anilla in safety.

as despatched from the l of Pedro Fernandez de during his last voyage; s Vaez de Torres. The rmed vessels and a corland was sighted, and so explorers had no doubt nent of which they were ailed with joyous acclaalia del Espiritu Santo ! it was not what they ly the largest island of still retains the name ving this island, they ring which the ships. ail for South America. voyage, and in August ea, and discovered the the continent of Aus-Although this is the

1795.] THE DUTCH DISCOVER AUSTRALIA.

19

first authentic record of the coast of Australia having been actually sighted, it is quite certain, from old maps that are still in existence, that the continent of Terra Australis, as it was then more generally called, had been sighted by Dutch, and perhaps also by Portuguese, navigators. At the same time that Torres was prosecuting his discoveries, a small Dutch vessel called the Duyfhen was, it is reported, sent from Bantam for the purpose of exploring the coast of New Guinea. It is alleged that this vessel sailed along the west coast of an extensive continent (supposed to be in the Gulf of Carpentaria, and which they thought was New Guinea), to as far as 13° 45' S. latitude. If this be true—and there is no reason to doubt the accuracy of the captain's statement-the credit for the discovery of Australia should be awarded to the commander of the Duyfhen, who actually sighted and sailed along the coast, four months before Torres saw the northern part of the continent.

In 1686 a Dutchman named Dirck Hartog of Amsterdam, in a ship called the Eendragt, outward bound from Holland to India, sailed along the west coast of Australia from 23° to 261° S. latitude. A record of his discovery, cut with a knife on a plate of tin, was found in Sharks Bay in 1697, and subsequently in 1801. It bore the following inscription :-- "Anno 1616 the 25th October arrived here the ship *Eendragt* of Amsterdam; the first merchant Gilles Mibais Van Luyck, Dirck Hartog of Amsterdam, captain. They sailed from hence for Bantam the 27th Dec."

One or two other Dutch outward-bound ships sighted he west coast during the next few years; and in 1622 he Dutch ship Leeuwin sighted the south-west point of Australia, which fact has been permanently established

[1567-

١

I

0

it

K

h

m

20

by that headland still bearing the name of Cape Leewin. In the following year, two ships under command of Jan Carstens sailed from Amboyna on a voyage of discovery. At New Guinea, Carstens with eight of his crew were treacherously murdered by the natives. The vessels, however, proceeded on the voyage, and made some discoveries to the southward; but the accounts are too vague to ascertain accurately the exact track of the vessels. In January 1627, the south coast of Australia was discovered by Pieter Nuyts in the Dutch ship *Gulde* Zeepaard, and was called by him Nuyt's Land.

The most important Dutch voyages made at about this time were those of Abel Janz Tasman, who was despatched in 1642, and again in 1644, on voyages of exploration by the Dutch governor-general of Java, Antony Van Diemen, "who sent us out to make discoveries." Tasman sailed from Batavia on his first voyage in August 1642, in the yacht Heemskirk, accompanied by the fiv-In October he reached Mauritius, thence boat Zeehaan. he steered to the south-east, and on the 24th November sighted land which proved to be the island now known as Tasmania, but to which Tasman gave the name of his employer, Van Diemen. Sailing round the south end of the island, they eventually came to an anchor in a sheltered harbour on the east coast, to which they gave the name of Frederik Hendrik's Bay, a name it still retains. Here they landed to search for water, wood, and refresh-Although traces of men were found, and human ments. voices it was supposed were heard, they did not succeed in establishing communication with, or even seeing, the natives. On the 4th December they weighed anchor and continued their course to the eastward, and on the 13th sighted the high mountains on the west coast of New

[1567-

1795.]

he name of Cape Leewin. s under command of Jan on a voyage of discovery. height of his crew were atives. The vessels, howand made some discoveries counts are too vague to track of the vessels. In t of Australia was disthe Dutch ship *Gulde* n Nuyt's Land.

voyages made at about Janz Tasman, who was n 1644, on voyages of ex--general of Java, Antony ut to make discoveries." his first voyage in August accompanied by the flyeached Mauritius, thence d on the 24th November the island now known as gave the name of his emund the south end of the an anchor in a sheltered hich they gave the name name it still retains water, wood, and refresh were found, and human rd, they did not succeed with, or even seeing, the hey weighed anchor and stward, and on the 13th the west coast of New

TASMAN'S VOYAGES.

Zealand, in latitude 42° 10' S. Tasman anchored his ships in a bay at the entrance of the strait separating the two islands. Here his boat was attacked by the natives, and several of his men were killed : he named the bay, in consequence, "Moordenaars" (Murderer's) Bay; it is now known as Massacre Bay. Tasman gave the name of Staten Land to this newly-discovered country, after the States-General of the Netherlands, imagining it was part of the great southern continent. Its name was, however, subsequently changed to New Zealand, by which it is now known. Steering to the northward, he sailed up the east coast of Australia, but without sighting it, and returned by the north coast of New Guines, arriving at Batavia on the 15th of June 1643. Tasman was again despatched the following year on a voyage of discovery, but it is much to be regretted that no accounts of this voyage have ever been made public. It seems, however, clear from his charts that he made a careful exploration of the Gulf of Carpentaria, so named after Carpenter, who was the President of the Dutch East India Company. Tasman was a bold and fortunate navigator, but he was also a careful and a skilful one, as is evidenced by his surveys, which, considering the somewhat rude appliances that were in use in those days for determining and fixing positions, are very fairly accurate.

In 1688, our famous buccaneering navigator, William Dampier, made a voyage round the world, and anchored on the north-west coast of Terra Australis Incognita, as it was then called, in a harbour in the neighbourhood of King Sound, for the purpose of careening and repairing his ship, an operation which occupied the crew about two months. Dampier writes : "New Holland is a very large

tract of land. It is not yet determined whether it is an island or a main continent; but I am certain that it joins neither to Asia, Africa, nor America."

In 1696, another Dutch captain, named William de Vlaming, visited the west coast of Australia in the ship Geelvink, and discovered and named the Swan River.¹ He brought back two live black swans to Batavia with him, the earliest notice that we have of the existence of these birds. Whilst exploring along the coast to the northward, the tin plate with the inscription commemorating the discovery of Dirck Hartog in 1616 (see page 19, ante) was found. This expedition made a thorough examination of the west coast from the mouth of the Swan River to the North-West Cape.

Three years afterwards, namely, in 1699, the west coast was again visited by Captain William Dampier in H.M.S. *Roebuck*, who was sent out on a voyage of discovery by William III. It was, however, barren of important results, as he simply followed in the footsteps of those who had preceded him, verifying their work but making no fresh discoveries.

In spite of the numerous voyages that had been made to the great southern continent, some of which have been here briefly alluded to, our knowledge of the coast of Terra Australis was very incomplete and very limited, when Captain James Cook sailed on his first voyage of discovery in 1768. The western coast of Australia was then known as New Holland; it had been more frequently sighted and visited by navigators than any other part of the continent. The east coast was entirely unknown. New Guinea to the north, and Van Diemen's Land to the south, were believed to be portions of one

¹ It was named, by de Vlaming, the Black Swan River.

22

nor America."

etermined whether it is

but I am certain that

ain, named William de

of Australia in the ship

amed the Swan 'River.1

swans to Batavia with

have of the existence of

along the coast to the

e inscription commemo-

artog in 1616 (see page

dition made a thorough

from the mouth of the

ely, in 1699, the west

in William Dampier in

t out on a voyage of

vas, however, barren of

ollowed in the footsteps

verifying their work

ges that had been made

, some of which have

mowledge of the coast

plete and very limited,

ed on his first voyage

ern coast of Australia

nd; it had been more

y navigators than any

east coast was entirely

orth, and Van Diemen's

e Black Swan River.

Cape.

[1567.

1795.] COOK'S FIRST SOUTH SEA VOYAGE

and the same continent, the latter being supposed to be a prolongation of the land discovered by Pieter Nuyts to the southward. Even the Australia del Espiritu Santo of Quiros was, if in existence, supposed to belong to the mainland. All was vagueness, uncertainty, and conjecture. It remained for our great navigator Cook to liftthe veil of doubt and uncertainty which still enshrouded the great southern land, and by his ability and energy to give to his country a continent that in riches and importance is now second to no empire in the world.

Captain Cook sailed from England in the Endeavour on the 26th August 1768; the principal object of the expedition which he commanded being a voyage to the South Sea for the purpose of observing the transit of Venus. This being accomplished, the Endeavour was ordered to prosecute discoveries in the Southern Hemisphere, and make a more accurate examination of the Pacific Ocean. Cook was accompanied by Sir Joseph Banks, afterwards President of the Royal Society, a great scholar and an ardent investigator in the pursuit of science, and by Dr. Solander, an accomplished botanist and naturalist.

The transit of Venus having been satisfactorily observed on the 3rd June 1769 at Otaheite, the *Endeavour*, after a stay of three months at that island, sailed on the 13th of the following month, and after cruising for a short time among the islands which were named by Cook the Society Group, a course was shaped for New Zealand, which was sighted at daylight on October the 6th.¹ On the 8th the ship dropped anchor in a large bay, which received the name of Poverty Bay, on account

¹ The look-out at the masthead, who reported this land, was a boy named Nicholas Young; it was named, after him, by Captain Cook, Young Nick's Head.

-Marcana a

-24

of the inhospitable, not to say hostile, reception the expedition met with at the hands of the natives. Some months were profitably employed in the exploration of the coast of this little known land, during which New Zealand was completely circumnavigated, and found to consist of two large islands; after much valuable and important geographical work had been accomplished, the Endeavour sailed to the westward, bent on further exploration and research. On the morning of the 18th of April 1770, land was observed by the first lieutenant, and was named, after him, Point Hicks. Thence Captain Cook sailed northwards; and rounding the south-east point of Australia, which he called Cape Howe, he anchored in a safe and capacious bay on the 26th, which was subsequently named Botany Bay, in consequence of the great variety and richness of the plants collected there by Mr. Banks and Dr. Solander. Here they remained for ten days, engaged in scientific pursuits and in endeavouring to conciliate the natives, many of whom were induced to come down to the ship.

Sailing on the 6th of May, they proceeded to the northward, discovering and naming Port Jackson, on the shores of which is now situated the important city of Sydney, the capital of New South Wales. Moreton Bay, at the head of which now stands Brisbane, the capital of Queensland, was also discovered and named.

During this voyage Captain Cook sailed along the entire eastern coast of Australia, which he named New South Wales, taking possession of it in the name of His Majesty King George the Third. Hitherto the Endeavour had been safely navigated among dangerous shoals and hidden rocks, and other unknown dangers, with a surprising immunity from disaster. This exemp

[1567-

8

hostile, reception the

s of the natives. Some

ed in the exploration

wn land, during which

circumnavigated, and

islands; after much

phical work had been

iled to the westward,

nd research. On the

770, land was observed

vas named, after him,

look sailed northwards,

t of Australia, which he

n a safe and capacious

equently named Botany

variety and richness of

lanks and Dr. Solander.

s, engaged in scientific

conciliate the natives,

ome down to the ship.

they proceeded to the

ing Port Jackson, on

ted the important city

outh Wales. Moreton

stands Brisbane, the

look sailed along the

which he named New

it in the name of His

ted among dangerous

ner unknown dangers,

disaster. This exemp

Hitherto the En.

l.

scovered and named.

[1567-

1795.] COOK'S SHIP IN GREAT PERIL.

tion from casualties was, however, not to last; for at about eleven o'clock on the night of the 10th June 1770, the ship struck heavily on a rock, and remained immovable. The situation was certainly not a pleasant one, for the loss of the ship meant the possible loss of all on board, as the chances of saving themselves by their boats alone, so many thousands of miles from any place where they could hope to obtain relief and succour, were very small indeed. Everything was, however, done that skill and experience could suggest in order to extricate the ship from her perilous condition, but for some time without avail, and she continued to beat with great violence on the rocks upon which she had struck. By the dim light of the moon that prevailed, they could see portions of the false keel, and other parts of the bottom of their good ship, that had been torn and wrenched off by the sharp, jagged edges of the rocks, floating around them, and it seemed extremely improbable that she would hold together for another tide. Fortunately there was but little wind, and as the tide fell, the ship settled down more quietly in her rocky cradle. Every effort was then made to lighten her; six guns were thrown overboard, as well as a quantity of iron and stone ballast, and other stores, and the water was also started. When daylight broke, they found the ship was making a considerable amount of water, which the pumps were unable to control. Their great fear now was that as the tide rose, the ship might float off, and immediately sink in deeper water ; but, to their great surprise, and no less gratification, they found, when she floated, that not only were their fears groundless, but also that the pumps gained considerably on the leak. In order to obtain this advantage, however, the men had to



[1567-

h

h

r

80

remain unceasingly at work, a duty which entailed hard and incessant labour. Being unable to get at the leak from the inside of the ship, and being naturally desirous of ascertaining its extent, and, if possible, taking such steps to prevent the great inflow of water, which caused such harassing and severe physical exertions on the part of the crew, Captain Cook, at the suggestion, he tells us, of Mr. Markhouse, one of the midshipmen of the ship, ordered a sail to be thrummed,1 and, thus prepared, hauled under the bottom of the ship. The suction of the water at the leak dragged the sail into the injured part, and thus materially reduced, to their no small comfort and joy, the amount of water that found its way into the Endeavour. The ship was then brought in close to the land, and anchored in a snug little harbour at the mouth of a river, which received the name of Endeavour River, and here she was thoroughly overhauled and repaired. The point of land in the immediate vicinity of the scene of the disaster was called Point Tribulation, to commemorate the unfortunate event. It was during the time the ship was in Endeavour River that kangaroos were first seen, killed, and eaten. The repairs being effected, a start was once more made; and sailing through Torres Strait, though not without experiencing many dangers and no few difficulties. Cook returned to England, passing the Lizard on the 10th June 1771, thus completing his first voyage of discovery in the South Seas, during which time he circumnavigated New Zealand, sailed along the entire east coast of Australia, and performed altogether one of the most remarkable voyages on record.

A sail is thrummed by stitching yarns and oakum of the necessary dimensions on to the sail.

[1567-

ty which entailed hard able to get at the leak eing naturally desirous f possible, taking such of water, which caused d exertions on the part e suggestion, he tells aidshipmen of the ship, and, thus prepared, e ship. The suction ged the sail into the reduced, to their no t of water that found ship was then brought in a snug little harich received the name she was thoroughly point of land in the of the disaster was emorate the unfortutime the ship was in were first seen, killed, effected, a start was rough Torres Strait, many dangers and no England, passing the is completing his first as, during which time ailed along the entire med altogether one of cord.

and oakum of the neces

1795.]

COOK'S SECOND VOYAGE.

It was not likely that so experienced and skilful a navigator as Captain Cook would be allowed to remain for any length of time inactive and unemployed. Immediately on his arrival in England he was promoted to the rank of commander, and in the following year was appointed to the command of an expedition, that had for its object the final determination of the existence, or otherwise, of a southern continent. He was also directed to circumnavigate the globe in as high a southern latitude as possible. The expedition consisted of two vessels, the Resolution, under the immediate command of Captain Cook, and the Adventure, commanded by Captain Furneaux. The ships left Plymouth on the 13th July 1772, and after touching at the Cape of Good Hope, crossed the Antarctic Circle, and reached the latitude of 67° 15' S., when their further progress to the southward was effectually impeded by ice. After vain endeavours to penetrate to a higher latitude, during which time the ships got separated, Captain Cook sailed for New Zealand, which he reached on the 25th March 1773, after having been at sea for 117 consecutive days, during which time he sailed over 10,000 miles without seeing land. months later the Adventure was fallen in with at an appointed rendezvous, after a separation of fourteen weeks. During that time Captain Furneaux had succeeded in exploring some portions of Van Diemen's Land. New Zealand was left on the 7th of June, after various animals, such as sheep, pigs, goats, cocks and hens, and even a couple of geese, of each sex, had been landed, with the view of eventually stocking the country with these useful domestic animals, whilst potatoes, carrots, onions, parsnips, cabbage, beans, turnips and other edible vegetables were planted. On the 17th of August

[1567-

the ships arrived at Otaheite, where much-needed rest and refreshment were obtained by the crews. After visiting several islands in the Society and other groups, the expedition again directed its course towards New Zealand, which was sighted on the 21st of October; shortly afterwards they experienced a furious storm, during which the ships were again separated, never to meet again during the remainder of the voyage.

Captain Cook sailed from New Zealand on the 26th of November, and proceeded to the southward to renew his search for the great southern continent ; but he was again baffled by ice, and after reaching the 71st degree of south latitude, he relinquished all further attempts, and pursued a northerly course. Easter Island was reached on the 11th March 1774, and the Marquesas during the early part of the following month. On April 22nd the Resolution anchored at Otaheite, more for the purpose of determining the rate of the chronometers than for any other reason, although they gladly availed themselves of the opportunity to furnish the ship with a much-needed supply of fresh provisions, which were, it is needless to add, highly appreciated after their long sea-cruise. After a stay of about four weeks, Captain Cook took his departure from Otaheite, and after visiting some of the adjacent islands sailed to the westward, and passing through the New Hebrides Group (so named by him), and visiting and naming several of the islands in it, he discovered and named the large island of New Caledonia, as also Norfolk Island, eventually anchoring in Queen Charlotte Sound, New Zealand, on the 18th of October. Leaving New Zealand on the 10th of the following month, Captain Cook rounded Cape Horn in December, and after making another attempt to reach

here much-needed rest by the crews. After ciety and other groups, s course towards New the 21st of October; nced a furious storm, in separated, never to of the voyage.

[1567-

Zealand on the 26th he southward to renew continent; but he was ching the 71st degree all further attempts, Easter Island was . 4, and the Marquesas ring month. On April Otaheite, more for the of the chronometers gh they gladly availed furnish the ship with rovisions, which were, niated after their long four weeks, Captain eite, and after visiting to the westward, and Group (so named by veral of the islands in large island of New eventually anchoring Zealand, on the 18th i on the 10th of the unded Cape Horn in her attempt to reach

COOK'S THIRD VOYAGE.

1795.]

a high southern latitude, during which time he discovered and named New Georgia, he sailed for England, and finally anchored his ship at Spithead on the joth July 1775, after an absence of a little over three years. His consort, the Adventure, had reached England on the 14th July the previous year.

It is needless to allude here to the great skill, the remarkable energy, and the perseverance that were displayed by our great navigator during this wonderful voyage, for they are matters of history ; immediately on his arrival in England he was advanced to the rank of post-captain and appointed a captain of Greenwich Hospital; he was shortly after elected a Fellow of the Royal Society, and presented with the Copley gold medal of that institution.

Captain Cook, however, was not permitted to enjoy his comfortable appointment at Greenwich for any length of time, for on the 10th February 1776 he was selected for, and appointed to, the command of an expedition that had for its primary object the discovery of a north east passage by Bering's Strait, a project the successful execution of which had so long baffled the boldness and skill of many enterprising navigators. The vessels selected for this important service were the Resolution and the Discovery. Captain Cook was appointed to the command of his old ship, while the command of the Discovery was intrusted to Captain Charles Clerke.

Captain Cook sailed from England on the 12th of July 1776, and calling at the Cape of Good Hope in November, proceeded on his voyage to the south-east, spending two or three days, including Christmas, at Kerguelen Island, where they found a record in a

[1567-

i

h

n

5

he

108

ro

bottle, which clearly proved they were not the first people, as they had supposed, who had landed on this sterile and inhospitable island, Van Diemen's Land was reached on the 26th January 1777, and the necessary supplies of wood and water obtained, The next stage was to their old anchorage in Queen Charlotte's Sound in New Zealand; thence the expedition proceeded to the Friendly Islands and Otaheite, at all of which places officers and men were regaled with fresh provisions, while a considerable stock was laid in for their forthcoming cruise. The Society Islands were left on the 2nd of December, and three weeks after, the Equator was crossed. The Sandwich Islands were reached and named towards the end of January 1778. Continuing their course northwards, the ships sighted the coast of New Albion on the 7th of March, and on the 29th of the same month anchored off Vancouver Island, in a large inlet which Cook named King George's Sound, but which they subsequently found was called Nootka by the natives. The ships sailed again on the 26th of April, and, in spite of tempestuous weather, slowly but surely worked their way in a northerly direction. On May 12th the expedition anchored in a large bay on the south coast of Alaska, which received the name of Prince William Sound. The island of Oonalaska was reached on the 27th of June, and, after a stay of a few days, the ships resumed their voyage northwards. On the 9th of July, Cape Prince of Wales was named, and on the following day the expedition had the satisfaction of passing through Bering's Strait. Steering first. to the east and then due north, the latitude of 70° 33' was reached on the 17th July, when, after proceeding ten miles farther in a northerly direction, their prog-

[1567-

ey were not the first ho had landed on this Van Diemen's Land 7 1777, and the necesobtained. The next e in Queen Charlotte's ne expedition proceeded heite, at all of which galed with fresh prowas laid in for their Islands were left on eeks after, the Equator nds were reached and ry 1778. Continuing s sighted the coast of , and on the 29th of ancouver Island, in a g George's Sound, but vas called Nootka by gain on the 26th of is weather, slowly but therly direction. On d in a large bay on a received the name island of Oonalaska and, after a stay of ir voyage northwards. of Wales was named, ition had the satisfac-Strait. Steering first. he latitude of 70° 33' nen, after proceeding lirection, their prog-

1795.]

CAPTAIN COOK'S DEATH.

ress was stopped by a large field of ice, so compact as to defy all efforts at penetration. Captain Cook persevered in his endeavours to penetrate the pack in several different directions until the 29th July, but always without success, for every day the ice seemed to increase and offer a more effective obstacle to advancement. ing, therefore, that the season was too far advanced, he relinquished further attempts to explore in a northerly direction for that year, and returned to the southward, collecting much valuable geographical information on the way. On the 30th of November, the island of Owhyhee (Hawai) was discovered, and seven weeks were spent in sailing round and exploring its coast. On the 17th of January 1779 the two ships came to an anchor in Karakakooa Bay, and here Captain Cook determined to refit his ships and refresh his men, preparatory to making another voyage to Bering's Strait. The details of the lamentable death of our great navigator in this harbour, on the 14th of the following month, are so well known that further allusion to it here is rendered unnecessary.

The voyages and discoveries of Captain Cook bear so intimately on the work of Sir John Franklin in both hemispheres, that I have touched upon them somewhat more in detail than I had intended. It is only necessary to add, that after the irreparable loss sustained by the death of their commander, the two ships, under the command of Captain Clerke, left the Sandwich Islands in prosecution of the main object of the expedition on the ressels anchored off Petropaulowski in Kamchatka, where the officers and men were most cordially received and hospitably entertained by the Russian authorities, who provided them with every necessary that the place could

1567-

supply, even at the cost of much inconvenience and privation to themselves.

Leaving Petropaulowski on the 13th June, the expedition sailed through Bering's Strait on the 5th of July, but their further progress was arrested two days afterwards by a solid barrier of ice. They continued to search for a passage until the 27th, but, in spite of all efforts, they were unable to penetrate to within ten miles of the latitude reached by them the previous year under Captain Cook. Realising the impracticability, under the existing conditions of the ice, of accomplishing the much wished-for passage that season, they reluctantly returned to the southward, when, after achieving some useful geographical work in the Pacific, the ships sailed for England, where they arrived in October, after an absence of four years two months and twenty-two days.

Other navigators, at different times, visited the coast of Terra Australis, and even made the passage through Torres Strait; but as the amount of exploration and the work accomplished by them were, for the most part; comparatively unimportant, it is unnecessary to make any further reference to them here. One of the chief and most important results leading from the discoveries of Captain Cook, was the formation of a colony in New South Wales. On the 19th of January 1788, nine years after the death of the great navigator, Captain Arthur Phillip, of the Royal Navy, arrived at Botany Bay in H.M. brig Supply, and established the first settlement in Australia. He was soon followed by Captain Hunter in the Syrius, with six transports and three store-ships A The settlement was shortly afterwards removed to Port Jackson, a much better harbour situated about ten miles to the northward, where the present

FRANKLIN. [1567.

nuch inconvenience and

1795.]

a the 13th June, the g's Strait on the 5th of s was arrested two days ice. They continued to with, but, in spite of all strate to within ten miles the previous year under apracticability, under the accomplishing the much hey reluctantly returned achieving, some useful fic, the ships sailed for October, after an absence venty-two days.

times, visited the coast de the passage through unt of exploration and m were, for the most t, it is unnecessary to hem here. One of the ults leading from the as the formation of a h the 19th of January of the great navigator, Royal Navy, arrived at y, and established the e was soon followed by with six transports and was shortly afterwards better harbour situated d, where the present

FIRST AUSTRALIAN COLONY.

town of Sydney was founded, and Captain Phillip thus became the first Governor of the colony of New South Wales.

In the year 1795, Captain William Hunter was appointed to relieve Captain Phillip in the government of the new colony, and sailed from England in the *Reliance*, taking with him, as was mentioned in the preceding chapter, young Matthew Flinders as one of his midshipmen.

C

CHAPTER III.

FLINDERS AND BASS-EXAMINATION OF THE SEA-BOARD OF AUSTRALIA.

1795-1803.

"As when to those who saile Beyond the Cape of Hope, and now are past Mozambie, off at sea, north-east winds blow Sabean odours from the spicie shore of Arabie the blest."—Paradise Lost.

On the arrival of the Reliance at Sydney Cove, young Flinders found that the existing knowledge of the coast in the vicinity of Port Jackson was exceedingly limited. No detailed survey had been attempted, nor was there even a correct delineation of the coast-line, except in the case of those discoveries that had been published in Captain Cook's general chart. So keen an interest did this young and enthusiastic midshipman take in the work of geographical research that he at once determined to use his utmost exertions in striving to supply the deficiency. Fortunately there was on board the Reliance a kindred spirit in the person of Mr. George Bass, the assistantsurgeon, whose enthusiasm for the promotion of geographical discovery was equal to, if not greater than, that of his younger friend. These two officers, although, incredible to relate, they met with no encouragement from their superiors, set to work with resolution and

u I

8

iı

tł

D1

fa

W

co Pr

1795.] SURVEY BY FLINDERS AND BASS.

perseverance, fully determined, to the utmost of their power and ability, to complete the examination of the coast of New South Wales so far as the limited means at their disposal would admit, and whenever, be it noted, they could be spared from their own particular duties on board the *Reliance*.

The success attending the praiseworthy attempts of these young officers to throw light on the darkness that surrounded this hitherto unexplored and almost unknown coast, was commensurate with the energy and resolution displayed. By their own unaided efforts, they equipped a small boat only eight feet in length, and not inappropriately named the Tom Thumb, and with a crew consisting of themselves and one boy, they sailed from Port Jackson on their first surveying expedition. Thus the somewhat anomalous picture is presented to us, of a young midshipman and an assistant-surgeon in the navy, undertaking to execute what must be considered as a very important survey of the hitherto practically unknown coast of Australia, entirely on their own resources, unaided and unassisted by those who were better able, and perhaps, from their experience, better qualified to undertake the service and bring it to a successful issue. The result of their first attempt was the exploration, for a considerable distance, of George's River, which falls into Botany Bay, and an extension of the knowledge of this river to some twenty miles beyond Captain Hunter's previous survey. This was a work of some importance, for it led to the foundation of a new settlement, which was called Bank's Town, after Sir Joseph Banks, the companion of Cook in his first voyage, and the learned President of the Royal Society.

Their second venture was of a more extended character

III.

INATION OF THE STRALIA.

8

and now are past a-east winds blow cie shore of ise Lost.

t Sydney Cove, young nowledge of the coast s exceedingly limited. mpted, nor was there ast-line, except in the een published in Capn an interest did this take in the work of ce determined to use supply the deficiency. e Reliance a kindred Bass, the assistante promotion of geoif not greater than, wo officers, although, no encouragement with resolution and

F1795-

h

h

i

0

o

tl

re

of

than the first, although their means were just as limited, for it was carried out, as before, in the little Tom Thumb. Their objective on this occasion was the exploration of a large river that emptied itself into the sea some miles to the southward of Botany Bay, but of the existence of which there was no indication on the chart of Captain Cook. Sailing from Port Jackson on the 5th March 1795, a thorough and careful examination of the coast was effected by these young officers, until a heavy gale of wind springing up from the southward, not only neces! sitated a temporary discontinuance of their work, but threatened to overwhelm their tiny boat. The dangers to which our young explorers were thus exposed were materially increased by the intense darkness of the night, the strong and irregular currents that prevailed, and their ignorance of any sheltered bay or harbour in their vicinity. During all this long, anxious night, Flinders remained at the steer oar, and it was only by his constant watchfulness and skill, that the little craft did not broach to and capsize. Bass attended the sheet, an important duty, on the vigilant execution of which their lives depended, whilst the boy was kept fully employed baling out the water that was constantly breaking into the boat. At length their strength was almost exhausted, breakers were discovered ahead; the mast and sail were quickly struck, and bending valiantly to the oars, they succeeded in carrying their little craft into smooth water under the lee of an extensive reef, and thus reached comparative safety, after being for some hours in a very perilous and critical position. This was only one of the numerous dangers and perils, voluntarily faced in the cause of geographical research by our ardent and brave explorers. The bay in which they so miracu-

TRANKLIN.

[1795-

1803.]

BASS'S STRAIT DISCOVERED.

ns were just as limited, the little Tom Thumb. was the exploration of nto the sea some miles but of the existence of n the chart of Captain on the 5th March 1795, tion of the coast was until a heavy gale of hward, not only neces! ce of their work, but ay boat. The dangers ere thus exposed were onse darkness of the rrents that prevailed, red bay or harbour in long, anxious night, ar, and it was only by ll, that the little craft ss attended the sheet, at execution of which oy was kept fully emis constantly breaking ir strength was almost ahead; the mast and ding valiantly to the their little craft into a extensive reef, and after being for some l position. This was and perils, voluntarily esearch by our ardent hich they so miraculously procured shelter was named by them Providential Cove, in remembrance of their deliverance on this occasion—a name it still bears.

Three years later Dr. Bass, in an open whale-boat with a crew only of six seamen, explored over 600 miles of coast-line to the southward of Port Jackson, 300 miles of which were entirely new. In his small and frail craft, exposed during the greater part of the time to very tempestuous weather, accompanied, as is invariably the case in those latitudes, by a high and raging sea, this energetic officer persevered until he discovered the strait separating Australia from Tasmania, and which now, very properly, bears his name. Although he only carried with him provisions to last for an anticipated absence of six weeks, he was able, with the assistance of petrels, fish, geese, and black swans that he succeeded in obtaining, and also by parsimonious economy and abstinence, to prolong his voyage to eleven weeks ! The farthest point on the mainland reached by him was Western Port. This voyage, in a small open boat, was a feat that for fearlessness and determination has scarcely been equalled in the annals of geography or maritime enterprise.

During the period that Dr. Bass was absent on this expedition, his young friend Flinders was not idle; for, having first obtained permission from Governor Hunter, he embarked on board the schooner *Francis*, and sailed in her on the 1st February 1798 to Preservation Island, one of the Furneaux group. This vessel, it should be observed, had been despatched for the purpose of saving the cargo, or some portion of it, of a vessel that had recently been wrecked there, as well as with the object of bringing back the few men who had been left in

[1795.

charge of the wreckage. During this cruise young Flinders did excellent work in fixing the positions of various parts of the coast, and in obtaining valuable and important information on many points relative to the places visited, their inhabitants, "natural history, geological formation, &c. He returned to Port Jackson on the 9th of March. Writing of the Furneaux Islands, and referring to the noise made by the thousands of seals that infest the group, Flinders says :--

"Those who have seen a farm-yard, well stocked with pigs, calves, sheep, oxen, and with two or three litters of puppies with their mothers in it, and have heard them all in tumult together, may form a good idea of the confused noise of the seals at Cone Point. The sailors killed as many of these harmless and not unamiable creatures, as they were able to skin during the time necessary for me to take the requisits angles, and we then left the poor affrighted multitude to recover from the effects of our inauspicious visit."

At length, after earnest and repeated solicitations, the zeal and perseverance of Bass and Flinders received some official notice. A small sloop of twenty-five tons, named the *Norfolk*, was placed by the Governor of New South Wales at their disposal, for the purpose of completing the survey and exploration of Bass's Strait. They sailed from Port Jackson on the 7th October 1798, with a crew consisting of eight volunteers, and with provisions to last for a contemplated absence of twelve weeks. During this cruise Twofold Bay was carefully examined, and the northern coast of Tasmania was thoroughly explored, besides many adjacent islets, the habitat of seals and albatrosses innumerable. Indeed, on some of the islands on which they landed, the explorers had to fight their way up the cliffs through

[1795]

ing this cruise young fixing the positions of obtaining valuable and points relative to the "natural history, geoned to Port Jackson ou the Furneaux Islands, by the thousands of ors says :--

, well stocked with pigs, three litters of puppies and them all in tumult be confused noise of the illed as many of these es, as they were able to as to take the requisite affrighted multitude to cious visit."

eated solicitations, the nd Flinders received of twenty-five tons, the Governor of New the purpose of comon of Bass's Strait. on the 7th October ight volunteers, and emplated absence of e Twofold Bay was n coast of Tasmania nany adjacent islets, s innumerable. Inich they landed, the the cliffs through

1803.] OOAST OF TASMANIA SURVEYED.

39

crowded masses of seals, who indignantly resented the strange, and, to them, unwarrantable intrusion. reaching the summit, they were frequently compelled Oñ to use their clubs and staves in order to clear a way through the albatrosses, which they found sitting on their nexts in such large numbers as to literally cover the surface of the ground. All the different positions of the various prominent head-lands, capes, &c., were accurately fixed by our young explorers by careful astronomical observations, and the fact of the insularity of Tasmania, previously reported by Dr. Bass, was now actually verified by the Norfolk sailing through Bass's Strait. This Strait, it may be noted, was named at the special request of young Flinders, after his companion and colleague. The Norfolk returned to Port Jackson on the 11th January 1799.

Flinders was next engaged on an exploring expedition to the northward, when Moreton and Harvey's Bays, discovered and named by Captain Cook, were thoroughly examined. He returned to England in the *Reliance* in 1800, after an absence of over five years, during which time he had, by sheer industry and perseverance, qualified himself as a skilful and expert sailor, and had gained the reputation of being an experienced and accomplished navigator.

On the arrival of the ship in England, the charts containing all the new surveys and discoveries were published, and a scheme was submitted for completing the examination of the coast of Australia. This plan met with the cordial support of Sir Joseph Banks, the President of the Royal Society, and other men interested in the science of geography, who were all strongly impressed with the importance and necessity of completing





[1801.

40

the work. Backed by such eminent authorities, it is not surprising to find that the scheme was favourably received by, and met with the hearty approval of, Lord Spencer, the First Lord of the Admiralty, who having received the sanction of His Majesty, gave the necessary directions that an expedition, as proposed, should be despatched. Mr. Flinders was, as a matter of course, selected as the most fitting person to command it. The *Investigator*, as already related in a previous chapter, was the ship chosen for this important service, and everything being ready, she sailed from Spithead on the 18th of July 1801. In addition to her complement of eighty-three officers and men, she had on board an astronomer,¹ a naturalist, a landscape painter,² as well as a natural history painter, a gardener, and a miner.

The instructions that Captain Flinders received were to make as complete an examination as was possible of the coast of New Holland, as Australia was then called. The south coast was in the first place to be thoroughly explored between King George's Sound and Bass's Strait, and diligent search was to be made for any "creek or opening likely to lead to an inland sea or strait."⁸

Sydney Cove (on the shore of which our first Australian colonists had been established for about thirteen years) was selected as the head-quarters of the expedition, and here they were ordered to refit, and provide

¹ Mr. Croaley, but this gentleman was subsequently relieved by Mr. Inman, who was the Professor of Mathematics and Nautical Science at the Royal Naval College at Portsmouth for many years.

³ This was the eminent painter William Westall, who afterwards became an Associate of the Royal Academy.

* Extract from the instructions received by Captain Flinders from the Admiralty.

N. [1801,

t authorities, it is not as favourably received wal of, Lord Spencer, to having received the necessary directions hould be despatched. ourse, selected as the t. The *Investigator*, hapter, was the ship and everything being a the 18th of July nent of eighty-three d an astronomer,¹ a well as a natural piner.


nders received were a as was possible of alia was then called. ce to be thoroughly Sound and Bass's be made for any o an inland sea or

hich our first Ausl for about thirteen arters of the expeco refit, and provide

bsequently relieved by thematics and Nautical south for many years. Vestall, who afterwards

Captain Flinders from





1801.] FRANKLIN UNDER CAPTAIN FLINDERS.

themselves with all the necessary supplies procurable. On the completion of the survey of the south coast, Captain Flinders was directed to turn his attention to the exploration of the north-west coast of New Holland, where valuable harbours, it was thought probable, might be discovered. He was then ordered to examine the coast to the Gulf of Carpentaria, and make an exhaustive survey of Torres Strait. This being accomplished, ne was instructed to carefully examine the east coast, with permission to visit the Fiji, and other islands situated in the South Sea.

It will thus be seen that the work he was required to undertake, was of a gigantic and elaborate nature, for it was, in reality, an examination of the entire sea-board of Australia that he was expected and ordered to carry out; he was, it may be observed, significantly enjoined not to return to England until this was satisfactorily

With such an enthusiast in the cause of geographical science for his captain, it is not surprising to find that young Franklin took kindly to his new duties, and speedily gave practical evidence of his skill as a sailor and his ability as a surveyor. Home associations were undoubtedly a bond of mutual sympathy and connection between the man and the boy, and the friendly intercourse that, in consequence, existed between the captain and the midshipman must have been greatly to the advantage of the latter, and, doubtless, aided to mould the mind and guide the thoughts of the younger to those scientific pursuits which ultimately so distinguished him. It is very reasonable for us to infer that it was, in all probability, in exploring miles of practically unknown coast-line, and in surveying hitherto undiscovered

[1795-

n

ti

bays, reefs, and islands in the Southern Hemisphere, that John Franklin's mind became imbued with that ardent love of geographical research, which formed such a marked and prominent feature in his future professional career. Flinders was the example, and the Australian exploration was the school, that created one of our greatest Arctic navigators, and one of the most eminent geographers of his day.

Before the Investigator had been many days at sea, palpable evidence was afforded of her general unseaworthiness, for before even Madeira was reached, she was making as much as three, afterwards increasing to five, inches of water per hour, and her general unsuitability as an exploring ship, in a part of the world where boisterous weather was sure to be experienced, was only too plain. Captain Flinders, ever loyal to his superiors, endeavours to apologise for the unseaworthy state and general unfit condition of his ship, and explains as an excuse for her selection and adoption for the work on which she was to be employed, that "the exigencies of the navy were such, at that time, that he was given to understand that no better ship could be spared from the service ; and his anxiety to complete the investigation of the coasts of Terra Australis did not admit of refusing the one offered." It may be here remarked that the distinct and appropriate appellation of Australia was given to the great south land at the suggestion, and on the recommendation, of Captain Flinders. Referring to the name by which it was then known, namely, Terra Australis, he writes, in a footnote at page 3 of the introduc tion to his valuable and interesting work entitled "A Voyage to Terra Australis," "Had I permitted myself any innovation upon the original term, it would have

RANKLIN. [1795-

Southern Hemisphere, me imbued with that ch, which formed such in his future profestrample, and the Ausl, that created one of and one of the most

en many days at sea, of her general unseaeira was reached, she terwards increasing to d her general unsuitaart of the world where experienced, was only loyal to his superiors, nseaworthy state and p, and explains as an tion for the work on hat "the exigencies of that he was given to ld be spared from the ste the investigation of t admit of refusing the rked that the distinct ustralia was given to stion, and on the rers. Referring to the n, namely, Terra Ausage 3 of the introduc ng work entitled "A d I permitted myself term, it would have

1803.] SURVEY OF SOUTH COAST OF AUSTRALIA.

been to convert it into Australia, as being more agreeable to the ear, and an assimilation to the names of the other great portions of the earth."

After touching at the Cape of Good Hope, the Investigator anchored in King George's Sound, in Western Australia, on the 8th of December. Here they remained for four weeks, a period that was profitably employed in refitting the rigging and sails and repairing the ship generally, also in examining and surveying the Sound. Thence Flinders sailed along the south shore of Australia, hitherto known as Nuyt's Land, from the Dutch skipper who first discovered it, and carefully examined the coast of what is now called the Great Australian Bight. The running survey that was carried out on this occasion was so complete and so accurate, that the coast-line, as de_7^{-1} lineated by Captain Flinders, remains unaltered on the charts of the present day. The land along this coast was fringed by a range of high cliffs, estimated at from four to six hundred feet in height, and so uniform was the appearance of the shore in the neighbourhood, that it was found to be almost impossible to define, and name, any particular points, or capes, in consequence of the similarity of one headland to another. Captain Flinders was under the impression that this bank, or fringe, of cliffs, which extends for a distance of about 500 miles, was, in all probability, the exterior line of a vast coral reef, which, from a gradual subsidence, or perhaps by some sudden convulsion of Nature, had attained its present position and height above the surface of the sea. The examination of this interesting coast afforded much new and valuable information.

We may take it for granted that young Franklin all this time, was not only rapidly acquiring valuable expe-

46

rience in, and a practical knowledge of his professional duties, but that he was also able to afford substantial assistance in the surveying work that was being carried out. Indeed, we may be assured that this was the case, for we find his name associated with a couple of islands belonging to the St. Francis group, situated off the coast of what is now known as South Australia, and which Flinders named the Franklin Isles, after his young protégé. It must have been a proud day for our Lincolnshire midshipman when he was informed that his name was thus, for the first time, to be immortalised as a discoverer and explorer.

Another island in Spencer Gulf was named Spilsby Island, presumably after the home and birthplace of Franklin; whilst a large bight on the coast was called Louth Bay, and two low islands in the same locality were called Louth Islands, after the town in Lincolnshire in which our young friend received the rudiments of his education. We may, I think, safely infer, from the nomenclature thus conferred on these places, that Franklin was, in some way, instrumental in their discovery, or subsequent examination. The harbour in Spencer's Gulf, which formed the most interesting part of the discovery, received the appellation of Port Lincoln, in honour of the county from which both Flinders and Franklin hailed.

During this cruise a sad affair occurred through the accidental capsizing of one of the *Investigator's* boats, resulting in the loss of Mr. Thistle (master), Mr. Taylor (midshipman), and six men' forming the crew of the cutter. This disaster cast a deep gloom over the ship for some days, while it deprived Franklin, and the other members of the midshipmen's berth, of a mess-

[1795-

8

0

n

D C

W

ur be

hn.

1

poe

nt

ua

068

Dei

elo

mi

loy

UT

ANKLIN.

[1795-

1808.]

ge of his professional to afford substantial at was being carried hat this was the case, th a couple of islands up, situated off the South Australia, and klin Isles, after his a proud day for our e was informed that ime, to be immortal-

was named Spilsby e and birthplace of the coast was called in the same locality he town in Lincolnceived the rudiments ak, safely infer, from on these places, that umental in their dis-The harbour in n. most interesting part ellation of Port Linwhich both Flinders

courred through the Investigator's boats, (master), Mr. Taylor ing the crew of the gloom over the ship Franklin, and the 's berth, of a mess-

A SAD DISASTER.

mate and companion, a young officer of great promise, one of their immediate circle. Mr. Thistle, the master, whose loss they had to mourn, was a most worthy man and deserving officer. He had accompanied Dr. Bass as one of the six men comprising the crew of his whaleboat during his wonderful boat-journey,1 and he had subsequently formed one of the crew of the Norfolk, when that vessel was despatched, under Flinders and Bass, for the exploration of Bass's Strait. For his excellent behaviour, and the ability, intelligence, and zeal displayed by him on those occasions, he was promoted to a midshipman, and was afterwards advanced to the rank of master's mate. He was subsequently promoted to master, and in that capacity was appointed to the Investigator, at the earnest request and recommendation of Captain Flinders.

On the afternoon of April 8th, intense excitement was caused on board the Investigator by the somewhat unusual, and certainly unexpected, report of a vessel being in sight.

What ship could possibly be sailing about in those unfrequented and hitherto unknown waters ! Was she friend, or could she possibly be a foe ? These were mestions hurriedly asked, but not easily answered. In nticipation of the latter eventuality, the drum beat to uarters, and the Investigator was, as expeditiously as ossible, cleared for action, and prepared to meet an nemy. Guns that had been dismounted and struck elow, for convenience in carrying out the special and minently peaceful service on which the ship was emloyed, were quickly brought on deck; the rust was urriedly scraped from them, and they were mounted in

1 See page 37.

[1795-

n

8

o di

81

at

ha

an

pr

ne

WO

An

chr

sat

their proper ports, and made as serviceable and efficient as the short time at their disposal admitted. Fortunately, however, the fighting capacity of the ship and the courage and bellicose propensities of her officers and craw, were not destined to be put to the proof, for the stranger, that had caused all this excitement, turned out to be the French ship Le Geographe, employed, like themselves, on a peaceful voyage of discovery. She was commanded by Captain Nicholas Baudin, who, with another ship, Le Naturaliste, also under his orders, had been recently engaged in examining the south and east coasts of Van .Diemen's Land. Having accidentally separated from his consort, Captain Baudin was then employed in exploring along the south coast of Australia. After friendly visits had been exchanged, and before he had fully realised, or even ascertained, the identity of Captain Flinders, the French commander proceeded to make some adverse criticisms on an English chart of Tasmania published in 1800, that was in his possession. He was overwhelmed with confusion when he found that Captain Flinders, to whom his criticisms were addressed, was the author of the maligned chart, and was therefore responsible for its accuracy or otherwise! The ships parted company on the following day, the Investigator resuming her examination of the coast to the south-east, while the Frenchman pursued his investigations in a westerly direction. The place of meet ing between the two ships was subsequently called Encounter Bay, to commemorate the event.

The next important piece of work connected with the voyage was the supposed discovery of Port Phillip, which was surveyed and examined with great cara. Captain Flinders was so impressed with its admirable

[1795-

rviceable and efficient sal admitted. Fortucity of the ship and ies of her officers and to the proof, for the is excitement, turned graphe, employed, like e of discovery. She las Bandin, who, with under his orders, had g the south and east Having accidentally in Baudin was then uth coast of Australia. xchanged, and before ertained, the identity h commander proicisms on an English 800, that was in his with confusion when o whom his criticisms f the maligned chart, its accuracy or otheron the following day, nination of the coast man pursued his in-. The place of meet subsequently called he event.

k connected with the ery of Port Phillip, ned with great care d with its admirable

1803.] "INVESTIGATOR " AT SYDNEY.

situation and the importance of his discovery, that he felt confident it would not be long before it would be selected as a site for a future settlement. 'His astonishment would indeed be great if he could now see the rich and flourishing city of Melbourne, which has sprung up on the shores of that inlet he was the first to explore. It was only after his arrival at Port Jackson, that he received the somewhat mortifying piece of intelligence, that his discovery had been already anticipated by Lieutenant John Murray, who, ten weeks before, had discovered and named this magnificent harbour.

On the 9th of May 1802, ten months after her departure from England, the *Investigator* anchored in Sydney Cove, Port Jackson. All on board were in the enjoyment of perfect health, and this satisfactory state of affairs in connection with the sanitary condition of the ship, was largely due to the constant and unremitting attention that was paid to cleanliness, a good and nourishing diet, and a free and proper circulation of air between decks. Captain Flinders was one of those officers who had the happy knack of combining strict discipline, with a kindly consideration for the happiness and comfort of those under his command.

There was, of course, much to be done on their arrival at Port Jackson. The ship had to be thoroughly overhauled and refitted; new spars and sails had to be made, and old ones repaired; water had to be obtained, and provisions and other stores purchased. While these necessary duties were being performed, the scientific work connected with the expedition was not neglected. An observatory was set up on shore, to which all the chronometers were removed, and where all the necessary satronomical observations were taken. This observatory

D

was placed under the charge of Mr. Samuel Flinders,1 the second lieutenant, and young Franklin was appointed as his assistant. 'Here he was kept closely at work, and was probably afforded but few opportunities of rambling about and exploring on his own account, the interesting country in the vicinity of the newly-found colony of Sydney.

In consequence of the particular occupation on which he was employed at this time, Franklin jokingly received from the Governor of New South Wales the appellation of "Tycho Brahe," after the eminent Danish astronomer.

In two and a half months' time, the Investigator was again ready to resume her work of exploration along the coast of Terra Australis; but in order to carry out this important service in a more thorough manner, a brig called the Lady Nelson, of light draft, and commanded by Lieutenant John Murray, was, at the express wish of Captain Flinders, attached to his command, with directions to co-operate and assist in the exploration. The two vessels sailed in company from Port Jackson on the 22nd July 1802, and steering in a northerly direction, made an exhaustive examination of the eastern coast, in accordance with the instructions received from the Admiralty. During this trip, Port Bowen was discovered and named. Whilst carrying out this service, officers and men were landed at every convenient opportunity, and as much information of the coast as could be gathered was obtained.

¹ Samuel Flinders was a brother of the captain's. He was appointed to the Investigator on the 20th November 1800, and appears on her books as having joined as an A.B. from the Atalante on 28th February 1801. He was rated midshipman the same day, and was promoted to a lieutenant a week after, namely, on the 6th March 1801.

50

[1795.

F

ta

m

80

si

or

in

wi

it :

Ur he

and

rou

WOL

ANKLIN.

[1795.

r. Samuel Flinders,¹ anklin was appointed ept closely at work, ew opportunities of his own account, the of the newly-found

occupation on which ranklin jokingly rew South Wales the the eminent Danish

the Investigator was of exploration along a order to carry out thorough manner, a ght draft, and com-, was, at the express o his command, with in the exploration. from Port Jackson ring in a northerly nation of the eastern ctions received from Port Bowen was disng out this service. ry convenient opporthe coast as could

tain's. He was appointed 800, and appears on her talante on 28th February day, and was promoted 6th March 1801.

GULF OF CARPENTARIA SURVEYED. 1803.]

The Lady Nelson, however, instead of being of assistance, as was anticipated, was found to be such an indifferent sailer, and was so leewardly, that she was sent back to Sydney in October, for she proved herself to be, as Captain Flinders reports, "more a burthen than

After examining various portions of the Great Barrier Reef, the Investigator sailed round the north-east point of Australia and entered the Gulf of Carpentaria. shores of this extensive gulf were minutely examined, The and the whole of its coast-line was delineated on the chart. It was while cruising in this neighbourhood that they had their first, and only; serious conflict with the natives, on which occasion Mr. Whitewood, master'smate, one of Franklin's messmates, was wounded by spears in four places.

The old Investigator, at about this period, exhibiting unmistakable signs of decay, besides making water sometimes at the rate of fourteen inches per hour, Captain Flinders gave orders for a careful survey of her hull to be made, when it was discovered, to their great mortification, that her timbers and planking were in such a terribly rotten condition, that it was not considered likely that the ship would hold together, in ordinary weather, for more than six months, and that in the event of being caught at sea in a heavy gale of wind, she would, in all probability, founder ! This was, it must be acknowledged, a very serious state of affairs. Under the circumstances, Captain Flinders decided that he would complete the survey of the Gulf of Carpentaria, and then make the best of his way to Sydney, by sailing round the west coast of Australia, which he thought would be more easily accomplished than by returning

[1795-

along the east coast. He hoped to be able to procure another ship on his arrival at Sydney, in which to continue, and, if possible, to complete, his interesting work of discovery and exploration.

After a somewhat perilous and anxious voyage, he succeeded in carrying his crippled and sorely stricken ship to Port Jackson, which he reached on the 10th June 1803, after an absence of eleven months. In consequence of the scarcity of fresh provisions, the severity of the work on which they had been engaged, and the privations they had been exposed to, the ship's company was so much debilitated by scurvy and dysentery, that it was with difficulty they succeeded in working the ship into harbour. No less than five of the crew died a few days prior to the ship's arrival, and four succumbed shortly after their admission to the hospital on shore. Flinders was himself attacked with scorbutic affection. and doubtless Franklin was not himself in a more enviable state, and was in all probability suffering from the same terrible wasting disease.

Shortly after their arrival, a careful survey was held on the old and crazy ship by a board of competent efficers, specially selected and appointed by the Governor; the result being that she was found to be in such an unseaworthy and rotten state that she was reported to be "not worth repairing in any country," also, that it was absolutely impossible to "put her in a state for going to sea," with the facilities for repairing ships then existing at Port Jackson. She was found to be incapable of further service, and it was strongly represented by the board to the authorities, that in the event of her being

¹ Extract from the report of the board ordered to survey the Invetigator relative to her sea-worthiness.

NKLIN.

[1795-

be able to procure y, in which to conhis interesting work

anxious voyage, he and sorely stricken eached on the roth n months. In convisions, the severity n engaged, and the the ship's company and dysentery, that in working the ship the crew died a few nd four succumbed hospital on shore. scorbutic affection, self in a more envisuffering from the

l survey was held on competent officers, the Governor; the e in such an unseawas reported to be "1 also, that it was a state for going to ships then existing to be incapable of represented by the event of her being


red to survey the Inves-

FRANKLIN JOINS THE "PORPOISE." 1803.1

caught at sea in a hard gale of wind, she would inevitably go to the bottom.

Under these stances, and after numerous consultations, it was that taily arranged that the old Investigator parts be pandoned, and converted into a storehouse and and that Captain Flinders, with a portion of his offers and crew, should be sent home as passengers in the armed vessel Porpoise, in order to report the facts of the case to the Admiralty, and endeavour to obtain another vessel in which to continue. the exploration of the coast of Australia,

Twenty-two officers and men, in which number Franklin was included, embarked with Flinders on board the Porpoise for passage to England. This was all that remained out of a complement of eighty officers and men that sailed from England in the Investigator only two. years before. This alarming reduction was not, however, due to deaths alone, for many were invalided, while some few were permitted, at their own request, to remain out and settle in the new windy. Franklin was discharged as a midshipman to the Porpoise, and was entered on her books as a master's-mate on 21st July 1803.



CHAPTER IV.

WRECK OF THE "PORPOISE"-REACH CANTON-DEFEAT OF LINOIS BY DANCE-ARRIVAL IN ENGLAND.

1803-1804.

"I am as a weed

a

Cé

m

of

ev th

of

of dag

her

nev

Flung from the rock on ocean's foam to sail, Where'er the surge may sweep, the tempest breath prevail.^(*) —Ohilde Harold.

THE Porpoise, under the command of Mr. Fowler, late first lieutenant of the *Investigator*, sailed from Sydney on the 11th of August 1803. Although she was nominally under the command of Lieutenant Fowler, that officer was directed to conform to the wishes and orders of Captain Flinders, who though a passenger, was really in absolute charge.

Flinders decided upon returning to England by the route which, it may be said, he was the first to discover and to recognise its practicability, namely, by Torres Strait, for he would then, he thought, be afforded an opportunity of checking, and perhaps elaborating, a great deal of the work that he had already accomplished in those waters whilst in command of the *Investigator*.

On leaving Sydney, the *Porpoise* was accompanied by the East India Company's ship *Bridgewater*, and by the ship *Cato* of London, both bound to Batavia, the captains of those vessels having expressed a wish to be piloted

REACH CANTON-VCE-ARRIVAL IN

a weed o sail, npest breath prevail." -Childe Harold.

of Mr. Fowler, late sailed from Sydney ough she was nomienant Fowler, that e wishes and orders assenger, was really

to England by the the first to discover namely, by Torres ght, be afforded an aps elaborating, a ready accomplished f the Investigator.

vas accompanied by gewater, and by the latavia, the captains wish to be piloted

1803.]

WRECK OF THE "PORPOISE."

through Torres Strait by Captain Flinders. All went as "pleasant as a marriage bell" until the evening of the 17th August, six days after leaving Port Jackson, when the terrible cry of "Breakers ahead!" resounded throughout the ship, and brought everybody on deck. The helm was at once put down, too late, however, to save the ill-fated ship from destruction, for she struck heavily on an unknown reef, the masts went by the board, and falling over on her beam, ends, she lay exposed to the fury of the waves, which broke over her mastless hull with irresistible violence. any warning of the appalling disaster that had so suddenly, and so unexpectedly, overwhelmed the unfortunate Porpoise could be given to her consorts, the Cato, following closely at the distance only of a couple of cables, struck on the same reef; her masts broke short off, she fell over on her broadside, and soon became a total

The Bridgewater escaped, but, incredible as it may appear, made no effort to rescue or to render any assistance whatever to the crews of her unfortunate consorts, although she remained in close promixity to the reef for s period of twenty-four hours, when she heartlessly proceeded on her voyage to Batavia. That those on board must have been fully cognizant of the perilous situation of their unfortunate friends in the wrecked ships is evident, from the fact that on her arrival at Bombay, the captain of the pridgewater reported the total loss of the two ships with all hands! It may not be out of place to note here that this ship, with the same dastardly captain, sailed from Bombay a few days after her arrival there on her homeward voyage, and was never afterwards heard of. Thus the selfishness and

LIFE OF SIR JOHN FRANKLIN. [1803-

inhumanity of the captain and those on board, met with speedy and retributive justice.

The night that followed the disastrous stranding of the *Porpoise* was one of intense anxiety and suspense to all on board, and was spent in strenuous endeavours to construct a raft, out of the available masts and yards and other spars, capable of receiving the crew, in the not unimprobable event of the ship going to pieces before the morning. This was a new, and by no means pleasant, experience for John Franklin. Although so young in years—for he was only seventeen at the time of the catastrophe—he had braved many dangers and had encountered many perils; but this was the first time he had been brought face to face with shipwreck, and in one of its worst and most dreadful forms.

When, at length, the long-wished-for daylight broke, and that

> "Miserable night, So full of fearful dreams,"

had passed, they observed a dry sandbank about half a mile from the wreck. Although its superficial extent was not very great, it was, at any rate, large enough to accommodate the orews of the two ships, with as much of the provisions and stores as they hoped to be able to save.

The wretched people in the *Cato* were even in a worse plight than those on board the *Porpoise*, for the forecastle with the bowsprit attached, was the only portion of the vessel that remained above water, and to this the unfortunate crew had clung all that long and weary night, until rescued in the morning from their perilous and distressing condition by a boat from the *Porpoise*.

1804.] THE CREWS LANDED ON A REEF.

The only place to which they could secure themselves, and avoid being washed away by the raging surf, was the port fore-chains. In this trying situation, clinging to the wreck and holding on by the chain-plates and dead-eyes, they passed the night, and were found all clustered together in the morning. In consequence of the terrific sea that was breaking over the wreck, it was impossible to take the boat alongside to effect their rescue, and the men were only saved by throwing themselves into the water, trusting to those in the boat to pick them up. Three poor lads were drowned in unsuccessful attempts to reach the boat, and all were more or less bruised and cut by the sharp points and edges of the coral reef in their struggles to get on shore.

In a few hours after the men were landed the Cato went to pieces, and not a vestige of her remained visible. Unlike this ship, the Porpoise had, luckily, when she struck, healed over with her upper deck towards the reef, which was to leeward, thus exposing the hull of the ship instead of the deck to the violence of the waves that broke over and against her, and this being stronger and more capable of fesistance, she held together. The reef, the direct cause of their disaster, was fortunately nearly dry at low-water, so they had but little difficulty in landing all the available stores and provisions, besides a few sheep and pigs that had escaped drowning. The bank on which they had been wrecked proved to be 900 feet in length by 150 feet broad, and was about three or four feet above high-water; not a very extensive or comfortable place of residence, more especially when it is remembered that the nearest known land was quite 200 miles distant, and that Sydney, the only place from

on board, met with

[1803-

NKLIN.

strous stranding of nxiety and suspense arenuous endeavours ble masts and yards ing the crew, in the nip going to pieces w, and by no means nklin. Although so renteen at the time many dangers and this was the first ace with shipwreck, eadful forms.

-for daylight broke,

ght, ns,"

andbank about half its superficial extent ate, large enough to ships, with as much by hoped to be able

were even in a worse prpoise, for the forevas the only portion ater, and to this the nat long and weary from their perilous t from the *Porpoise*.

which they could hope to obtain succour or assistance, was about 750 miles off. They were, however, for the time in comparative safety; they had escaped a great peril, and, like good sailors, they looked forward with hope and trust to the future. It does not even appear that they were at all down-hearted or depressed at the appalling catastrophe that had overtaken them, for a great deal of merriment, we are informed, was caused by some of the *Cato's* men, who had saved absolutely nothing from their ship, attiring themselves in officers' uniforms that had been saved and landed from the *Porpoise*.

Their first work was to set up a tall spar on the highest part of the bank, on which a large blue ensign was hoisted, with the Union Jack down, as a signal of distress. This was done in the hope of attracting the notice of those on board the *Bridgewater*, which, it was still believed, would come to their assistance directly it was known that survivors had escaped from the wrecks and had reached the bank. They knew very well it was hopeless to expect aid from any other source, for in those unfrequented seas it was not probable that any ship would be cruising in the neighbourhood.

Franklin, it may readily be supposed, experienced his full share of all the dangers and privations to which he and his shipwrecked companions were exposed, and there is but little doubt that he bore himself bravely and manfully, and worked willingly and zealously in assisting to preserve order, and to maintain cheerfulness and good feeling in the small community. With the aid of sails and spars saved from the wreck, tents were erected on the sandbank, and they succeeded in making themselves as comfortable and as happy as, under the

NKLIN,

ccour or assistance, re, however, for the ad escaped a great oked forward with es not even appear or depressed at the taken them, for a ormed, was caused d saved absolutely mselves in officers' landed from the

tall spar on the large blue ensign own, as a signal of of attracting the *ater*, which, it was sistance directly it from the wrecks w very well it was her source, for in probable that any rhood,

d, experienced his tions to which he exposed, and there self bravely and salously in assistcheerfulness and With the aid reck, tents were seeded in making py as, under the

1804.]

ENCAMPMENT ON WRECK REEF.

circumstances, could be expected. A reprieved convict, who formed one of the crew, was alone guilty of manifesting a spirit of insubordination, but this was quickly and effectually suppressed by the culprit being rublicly flogged at the flag-staff. Strict discipline and a due obedience to orders were almost essential to their ultimate salvation.

By the a3rd of August, everything that could be saved



ENCAMPMENT ON WRECK REEF.

was landed 'from the wreck; an inventory was there' taken, when it was found that they had sufficient water and provisions to last, with care and economy, the ninety-four survivors for a period of three months. All the books and most important documents, as also the charts and plans that had been made during the past two years in the *Investigator*, were fortunately saved,

60 LIFE OF SIR JOHN FRANKLIN. [1803-

although somewhat damaged by roughtusal and salt water.¹

Having taken all the necessary sleps for the preservation of the stores, des, a council of fificers was called, in order to consider what action should be taken for the purpose of obtaining relief. After much consideration, it was decided that one of the six-bared cutters saved from the Porpoise, should be despatched to Sydney with as little delay as possible, to give information relative to their situation and to endeavour to obtain assistance. As an extra precaution, and as they could not conceal from themselves the more than possible contingency of such a small boat failing to accomplish the distance (750 miles) in safety, more especially at that particular season of the year, when strong winds were prevalent, it was resolved to commence, from materials saved from the wrecks, the construction of a couple of decked boats, capable of transporting the remainder of the people. This decision being arrived at, the next question was to decide as to who should be selected to conduct the voyage to Sydney. As it was one of the utmost importance, and also one of no "little peril, Captain Flinders determined to proceed on this duty himself. Acting on this resolve, and accompanied by the commander of the Cato and twelve men, with his small boat stored with . provisions and water to last for three weeks, he sailed on the 26th leaving eightr officers and men on the bank,

¹ Some of the original draw and sketches mide by Mr. Westall are still in existence, and are the possession of the Boyal Colonial Institute in London. The origination of the damage they then sustained from inn caused, it is said, by the the origination of the origination of the lessly driving the sheet of from the wreck over them, as they was spread out to dry on the data ANKLIN. [1803-

ps for the preservafficers was called, in d be taken for the much consideration, oared cutters saved hed to Sydney with information relative o obtain assistance. y could not conceal ... sible contingency of aplish the distance y at that particular ads were prevalent, aterials saved from ple of decked boats, der of the people. next question was ted to conduct the the utmost importl, Captain Flinders imself. Acting on commander of the ll boat stored with . ee weeks, he sailed I men on the bank,

s made by Mr. Westall on of the Royal Colonial the damage they then w elight indentations, midshipmen thoughtyore them, as they were

1804.]

A TIMELY DELIVERANCE.

which had so providentially been the means of their salvation after their vessels had been destroyed.

It is hardly possible to conceive the feelings that animated the breasts of those poor fellows who were left behind, and who were well aware that several weeks must necessarily elapse before they could expect, or even hope, to obtain succour. They could not banish from their thoughts the possibility, almost amounting to a probability, of the loss of the small frail boat whose occupants they had just bidden God-speed, as they started on their long and venturesome voyage. In order to prepare for the worst, and also, perhaps, with the object of occupying the minds of the men and thus drown their thoughts in employment, they were set to work to build two boats, which, as a dernier ressort, were intended to transport them to the mainland of Australia, in the event of no tidings of the cutter being received in two months; by that time their provisions and water would be nearly expended, for, as has already been stated, they had only saved sufficient from the wreck to eke out a bare subsistence for three months. In spite, however, of their critical situation, the utmost harmony prevailed, and all worked cheerily together, having a common end in view. At length, on the 7th of October, when they were already beginning to despair and to give up all hope of obtaining that help which they so sorely needed, the joyful cry of a "Sail in sight" burst upon the ears of the little community, and aroused its members to a state of enthusiastic excitement, as they rushed out to satisfy themselves of the accuracy or otherwise of the report.

Yes! there was no doubt of its truth, for there, on the horizon, as they strained their eyes to seaward, one,

two, three sails could be seen making their way, with a favourable breeze, towards their island-home. In a very short time they had the extreme satisfaction, and gratification, of greeting, which they did most sincerely and heartily, their old commander, who had brought his perilous voyage to such a successful and expeditions issue, having returned to their aid and succour, only six weeks after he had bidden them farewell.

His voyage-in the six-oared cutter, for a distance of 750 miles, had been an extremely hazardous one; but Flinders, by constant care and watchfulness, succeeded in reaching Port Jackson in safety. Doubtless his early experiences in the little Tom Thumb stood him in good stead during this voyage. Immediately on his arrival at Sydney, and the tidings of the disaster becoming known, the necessary arrangements for the relief of the shipwrecked men were made, three ships being at once despatched on this service. "They were the Rolla, bound to Canton, and the two Government schooners Cumberland and Frances. The captain of the first-named ship had generously volunteered to accompany Flinders, who was on the point of sailing with the two schooners only, and he voluntarily agreed to call at the reef on his way to China, so as to convey the majority of the shipwrecked people to Canton, where they would have no difficulty, it was thought, in finding some homeward-bound Indiaman, in which they could obtain a passage to England.

It is needless to say that but little time was lost in getting away from the scene of their unfortunate adventure. Everything being ready by the 11th, and all the stores worth saving having been embarked, the three ships took their departure from the reef. The Frances returned to Sydney with those officers and men who

62

[1803-

p

01

fo

ns

offi

NKLIN.

[1803.

g their way, with a l-home. In a very sfaction, and gratimost sincerely and had brought his and expeditious d succour, only six vell.

for a distance of azardous one; but. lness, succeeded in oubtless his early stood him in good ely on his arrival disaster becoming or the relief of the ips being at once e the Rolla, bound chooners Cumbere first-named ship any Flinders, who vo schooners only, reef on his way to the shipwrecked ave no difficulty, vard-bound India-

sage to England. time was lost, in nfortunate adven-11th, and all the barked, the three sef. The Frances rs and men who

1804.] CAPTIVITY AND DEATH OF FLINDERS.

were desirous of settling in that colony; the *Cumberland*, with Captain Flinders, two officers, and eight men, sailed direct to England vid Torres Strait, Mauritius, and the Cape of Good Hope; while Lieutenants Fowler and Flinders, with the remainder of the officers and crews of the *Porpoise* and *Cato* (including John Franklin), embarked on board the *Rolla* for passage to China.

Captain Flinders elected to return to England in the Cumberland, as he was anxious to get home as soon as possible, in order to report his discoveries, and to prepare his notes and charts with a view to publication. On his way home he touched at Mauritius for water and provisions, when he was made a prisoner of war and his vessel seized by the French Governor. This act was a direct infringement of international law, and contrary to the established and recognised usages of civilised nations, for it has always been held that marine surveyors, and scientific expeditions of all descriptions, whose work is of importance, not only to the nation that employs them, but also to mankind in general, are invariably specially exempted from capture, or detention, in time of war. To the discredit of the French nation, Captain Flinders, although he was in possession of a passport from the First Consul, was not only made a prisoner, but he was detained on the island for a period of no less than six and a half years !

On his liberation and return to England, he wrote the narrative of his memorable voyage, and, sick at heart addreary at the unjust treatment he had received, died outside July 1814, on the very day that his work, reporting the labours of his life, was published.

Under the command of such a man as Flinders, an officer who possessed high scientific attainments, combined

with the practical knowledge of a skilful seaman, and with whose professional pursuits he was closely connected for a period of over two years, it is not surprising that Franklin, although a very young officer, equired during his service in the *Investigator* a thorough knowledge of a sailor's work, and was rapidly becoming an experienced surveyor.

The Rolla, with Franklin and his companions on board, in due course of time reached Canton. Here they fortunately found a large squadron of Indiamen on the point of sailing for England, under the command of Commodore Nathaniel Dance of the Honouraby East India Company's service. No difficulty was experienced in obtaining a passage home for the officers and men di the *Investigator*, who were distributed among the different vessels composing the squadron, Franklin, with his late first lieutenant and commander, Mr. Fowler, being appointed to the *Earl Caniden*, which flew the broad pendant of Commodore Dance.

The squadron consisted of the following ships :---

Earl Camden Royal George Warley, Crotts Alfred. Weeford. anges. Exeter. Earl of Abergavenny, Henry Addington. Bombay Castle. Cumberland. Hope. Dorsetshire. Warren Hastings. Ocean.

These vessels were all over a thousand tons burthen, and carried from thirty to thirty-six guns, the majority, however, being of light calibre. Their hulls were painted in imitation of line-of-battle ships and frigates, the more easily to deceive the enemy's cruisers and

[1808-

T

N

fo

of

ve

We

COL

bat

frig

brig

of

Bat

as h

spoil

for, i

Danc

stron

Im

B

[1803-

1804.]

KLIN

I seaman, and with osely connected for ot surprising that er, sequired during ugh knowledge of ing an experienced

is companions on ed Canton. Here dron of Indiamen nder the command e Honourable East ty was experienced officers and men of mong the different klin, with his late Ir, Fowler, being ch flew the broad -

wing ships :---Abergavenny. Addington. y Castle. land.

hire. Hastings.

and tons burthen, guns, the majority, Their hulls were ships and frigates, my's cruisers and

FRENCH SQUADRON SIGHTED.

65

privateers, that were continually on the watch, ready to pounce upon, and snap up, any fat rich Indiaman that might fall into their clutches. Being merchant ships, they were, of course, very much under-manned for fighting purposes, no ship having more than about 140 men in her crew, the greater proportion of which were Lascars and Chinamen. The arrival and subsequent distribution of the shipwrecked crews of the Porpoise and Cato, all stalwart and well-disciplined men, must have been a welcome addition to the somewhat weak and inferior crews of the Indiamen.

This large squadron, laden with the rich wares and merchandise of China and Japan, was accompanied by about twenty other, though smaller, country ships. They sailed from Canton on the 31st January 1804. No event of importance happened until the 14th of the following month, when, as they were entering the Straits of Malacca, near the island of Pulo Aor, some strange. vessels were reported in sight from the masthead. These were soon made out to be a French squadron under the command of Admiral Linois, consisting of the linear battle ship Marengo of seventy-four guns, two large frigates, a twenty-two-gun corvette, and a sixteen-gun brig. The French admiral having received intimation of the sailing of the Indiamen, had put to sea from Batavia, with the intention of intercepting them, and, as he hoped, swelling the coffers of France with the rich spoils he made sure he was about to capture. But Admiral Linois had reckoned without his host,

for, in his calculations, he had not given sturdy Nathaniel Dance credit for opposing, much less for defeating, the strong force he had under his command. Immediately the French sighted the ships they were

LIFE OF SIR JOHN FRANKLIN. [1808.

in search of, they bore down in hot pursuit; but instead of seeing the English merchant ships crowd on all sail to escape, as they not unnaturally expected, they observed them form in order of battle in perfect regularity and make the necessary preparations, not only for resisting, but also for acting on the offensive. The bold front shown by the English somewhat perplexed the French admiral, and as the day was waning, he hauled to the wind, and stood off to some distance, preferring to wait for daylight before commencing hostile operations.

The English ships, all well under command, lav-to for the night in order of battle, the brave Commodore scorning to take advantage of the darkness to endeavour to effect an escape. Admiral Linois was so deceived by the confident front shown by the English, that he felt convinced the squadron was partly composed of men-of-war, and under this impression he hesitated to attack on the. Observing the hesitancy on the following morning. part of the French Admiral, Commodore Dance made the signal for his squadron to continue their course under easy sail. Seeing his opportunity, Linois also made sail and advanced with the object of endeavouring to cut off some of the rear ships of the British squadron. But Dance was fully equal to the occasion, and being determined to keep his squadron intact, he instantly ran up the signal, "Tack in succession, bear down in line ahead, and engage the enemy." This plucky signal was, as may be imagined, received with ringing cheers by the crews of the English ships, and, to the astonishment of the French admiral, he soon had the whole British squadron standing towards him in a formidable and resolute line of battle.

It must indeed have been a wonderful sight to see a

[1808.


KLIN.

rauit ; but instead rowd on all sail to ed, they observed ect regularity and only for resisting, The bold front plexed the French he hauled to the preferring to wait

operations. command, lay-to brave Commodore cness to endeavour was so deceived by sh, that he felt consed of men-of-war, d to attack on the. hesitancy on the odore Dance made their course under Linois also made of endeavouring to British squadron. occasion, and being ntact, he instantly sion, bear down in This plucky signal vith ringing cheers nd, to the astonishon had the whole im in a formidable

rful sight to see a





DEFEAT AND FLIGHT OF LINOIS.

feet of merchant ships steadily advancing, with a bold undaunted front, to the attack of a hostile squadron composed of smart and efficient men of war, and commanded by one of the most talented and dashing admirals in the French navy. Young Franklin had smelt powder at Copenhagen; he had subsequently experienced many perils and dangers both by sea and land; his brief professional career had been an adventurous one, but on this occasion, when he hoisted the signal, by the direction of the brave old Commodore, to "engage the enemy "(for he was doing duty as signalmidshipman on board the Camden throughout that eventful day), his bosom must have swelled with pride, and his face flushed with a glow of enthusiasm and triumph when he reflected-if he had time for reflection-that he was fortunate enough to be one of those few destined to play a part in such a gallant affair.

After the action had lasted a little more than threequarters of an hour, the French ceased firing, having had enough of it, and made sail away. Instantly the gallant Dance threw out the signatior a "general chase;" and then was seen the extraordinary spectacle of a French squadron of men-of-war; commanded by an undoubtedly brave and most distinguished officer, retreating in hot haste, and some confusion, before a fleet of English armed merchant ships ! Having pursued the flying Frenchmen for upwards of two hours, and having fully upheld the honour, dignity and credit of the British flag, and also, doubtless, considering the safety of the valuable merchandise committed to his charge, the Commodore recalled his chasing ships, reformed his squadron, and proceeded on his honeward course, and was not again molested by the valiant Frenchman."

1804.]

This action fought by Commodore Dance stands out almost unparalleled for skill and daring among the numerous gallant deeds at sea that were constantly being performed in those days.

Admiral Linois candidly acknowledged his defeat, ascribing it to the superiority of the opposing force, little thinking that the squadron with which he had been engaged was composed only of merchant vessels! He also admitted that he was pursued by the English ships for three hours, during which time, he states, they discharged "several ineffective broadsides" at him.

The promptness and decision of Commodore Dance, combined with his boldness and the gallantry of those who served under him, without doubt, saved from capture the rich and valuable fleet that was intrusted to his care. On the arrival of the ships in England, the Commodore received at the hands of his sovereign the wellmerited honour of knighthood, while other rewards and honours, of a more substantial character, were deservedly bestowed on him and his brave companions in arms.

The voyage having terminated, Franklin was discharged from the *Earl Camden* on the 7th of August 1804, and, after an absence of a little more than three years, he had the inexpressible pleasure of returning home, and once more rejoining the family circle, and of visiting his old friends at Spilsby.

70

[1803.

KLIN. [1803.

Dance stands out aring among the t were constantly

edged his defeat, ie opposing force, ith which he had merchant vessels! ed by the English me, he states, they sides" at him.

Commodore Dance, gallantry of those saved from capture s intrusted to his England, the Comsovereign the wellother rewards and ter, were deservedly anions in arms. klin was discharged August 1804, and, han three years, he eturning home, and , and of visiting his

CHAPTER V.

APPOINTED TO "BELLEROPHON" - BATTLE OF TRAFALGAR—JOINS THE "BEDFORD"—ATTACK ON NEW ORLEANS-ON HALF-PAY.

1804-1815

" War, he sung, is toil and trouble, Honour but an empty bubble."-DRYDEN.

On the day following his discharge from the Earl Camden, Franklin was appointed to the Bellerophon, commanded by Captain Loring; but as she did not arrive from the West Indies until two days after his appointment was dated, and as he does not appear to have joined her until the 20th of the following month, we may assume that he spent the intermediate time with his friends on a well-earned leave.

He first appears on the books of the Bellerophon, as an A.B., and then as a midshipman. In those days, it was not an uncommon occurrence for a young officer to be entered on the books of a ship, if there was no vacancy for a midshipman, with the rating of one of the ship's company, with the object of enabling him to continue to count his time in the navy. presumably the reason why his name is shown on the ship's books with the rating of A.B. Franklin, it must be acknowledged, had enjoyed but a short leave after his long and adventurous service in Australia before he was

r1804-

o fi

at

th

an

fe

L'

lee

100

two

Mr.

and

reli

who

Sove

T

appointed to a ship; but in those times the officers of the navy were in constant requisition. England required their services, and there was but little half-pay for her sons, and less leave.

The duty on which the Bellerophon was engaged was the blockade of the French fleet in the harbour of Brest, and this was rigidly maintained during the whole winter by the squadron under the command of Lord Collingwood; this service was a new experience to our young friend. On the 24th of April 1805, Captain Loring was relieved in the command of the Bellerophon by Captain John Cooke, and on the 29th September, of the same year, Lord Nelson joined the fleet in the Victory, and took over the command from Lord Collingwood.

On the ever-memorable 21st of October, Franklin was signal-midshipman of the Bellerophon, and was, in all probability, the officer who saw, and perhaps reported to his captain, Nelson's celebrated signal. All who have read the account of the battle of Trafalgar will remember the prominent part that was played in that action by the, Bellerophon, and how, at the end of that glorious day, she had to mourn the loss of her brave captain, the master, one midshipman, and twenty-five men killed; while her captain of marines, boatswain, one master'smate, four midshipmen, and 120 men were returned as wounded. No less than six of Franklin's messmates were rendered hors de combat during that eventful struggle, but his ship had emerged from it covered with glory, and many of the hostile vessels could vouch for the hard knocks and rough treatment they received, from the stout old seventy-four. Franklin was himself noted for "evincing very conspicuous zeal and activity" during that glorious day. He was stationed during the fight

[1804-

s the officers of England re-1. t little half-pay

LIN.

n was engaged in the harbour ined during the he command of w experience to il 1805, Captain the Bellerophon h September, of fleet in the Vicord Collingwood. tober, Franklin on, and was, in erhaps reported All who have r will remember at action by the. at glorious day, ve captain, the ve men killed; , one master'sere returned as messmates were entful struggle, with glory, and for the hard ived, from the mself noted for tivity" during uring the fight

1815.]

BATTLE OF TRAFALGAR.

on the poop, and was one, out of only four or five, in that particular part of the ship who escaped unhurt. It was well said of him that "he was in battle fearless and in danger brave."

The following is an extract from the official log of the Bellerophon on the day of the battle which may prove interesting :---

"Ten minutes past noon, the Royal Sovereign opened fire on the enemy's centre. At thirteen minutes past noon, answered the general signal 16. At twenty minutes, the Royal Soversign broke through enemy's line astern of a Spanish three-decker. 12.20 opened fire on the enemy. At 12.30 engaging on both sides in passing through the enemy's line astern of a Spanish two-decker. At thirty-five minutes, while hauling to the wind, fell on board the French two-decked ship L'Aigle, with our starboard bow on her starboard quarter ; our fore-yard locking with her main one. Kept up a brisk fire both on her and the Spanish ship on the larboard bow, at the same time receiving the fire of two ships, one astern, the other on the larboard quarter. At one o'clock the main and mizen topmasts fell over the side. At 1.5 the master fell. At 1.11 Captain John Cooke fell. Still foul of the L'Aigle. The quarter-deck, poop, and forecastle being nearly cleared by troops on board L'Aigle. 1.40 L'Aigle dropped to leeward, under a raking fire from us as she fell off. At three, took possession of the Spanish ship El Monarca. Casualtics, twenty-eight killed and 127 wounded.""

On the death of Captain Cooke, the first lieutenant, Mr. William Pryce-Cumby, took command of the ship, and fought her until the end of the action. He was relieved on the 4th November by Captain E. Rotheram, who was Lord Collingwood's flag-captain in the Royal Sovereign.

The Bellerophon anchored in Plymouth Sound on the

3rd December 1805; after making good the injuries matained in the action, she was employed cruising between Finisterre and Ushant, with occasional visits to Plymouth, during the following eighteen months.

On the 24th of October 1807, Mr. Franklin, with 46 petty officers, 110 A.B.'s, and 92 ordinary seamen, were drafted from the *Bellerophon* to the *Bedford* of seventyfour guns. Franklin was entered on the books as a master's-mate, but was made an acting lieutenant by order of Admiral Sir Sidney Smith on the following 5th of December; he was confirmed in that rank by their Lordships on the 11th February 1808. Prior to joining the *Bedford*, Franklin received intelligence of the death of his eldest brother, Thomas Adams, who died at Spilsby," and was buried on the 11th October 1807, aged thirtyfour years.

Leaving Cawsand Bay on the 11th of November 1807, the *Bedford* formed part of a large squadron that was employed cruising for some weeks off Lisbon; she was afterwards engaged, in company with a squadron of Portugalese ships, in escorting the royal family of Portugal from Lisbon to Brazil, whither they fled for safety on the occasion of the invasion of Portugal by Marshal Junot. They reached Rio de Janeiro on the 7th of March 1808. For the next two years the *Bedford* was stationed on the east coast of South America, but she returned to England in August 1810. From the latter end of that year until February 1813, she was employed with the fleet engaged in the unfortunate Walcheren erpedition and in the blockade of Flushing and the Texel.

To a man of Franklin's energetic disposition, accustomed as he had been to service of a more exciting nature, this wearisome blockading, cruising in the North

74

[1804-

KLIN. [1804-

l the injuries sus cruising between isits to Plymouth,

Franklin, with 46 ary seamen, were adjord of seventyin the books as a ng lieutenant by the following 5th hat rank by their Prior to joining ence of the death ho died at Spilsby, 807, aged thirty-

November 1807. uadron that was Lisbon; she was h a squadron of al family of Porhey fled for safety tugal by Marshal o on the 7 h of the Bedford was America, but she From the latter she was employed ate Walcheren exng and the Texel. lisposition, accusa more exciting sing in the North

1815.] DEATH OF FRANKLIN'S MOTHER.

Sea, or at anchor on the seventeen-fathom bank in sight of the West Capel Church, with nothing to relieve the dull monotony, must have indeed been depressing. It was, however, excellent training for both officers and men; the constant sea-work in a latitude where gales of wind and heavy squalls are not unfrequent, was a valuable experience that could not be otherwise than beneficial. It was during the time he was engaged on this service, that he received the melancholy news of the loss of his mother. She died and was buried at Spilsby on the 27th November 1810, aged fifty-nine years.

Early in 1813, to the inexpressible relief and gratification of those on board, orders were received for the Bedford to convoy a fleet of merchant vessels to the West Indies, and she left Plymouth on this service on the 3rd April. Barbados was reached on the 23rd May, and after a short cruise among the beautiful islands of the West Indian group, she returned to England, arriving in the Downs on the 6th September 1813. For the succeeding nine months the Bedford was stationed on her old cruising-ground off the Texel and Scheveningen, but in September 1814 she was again sent with a convoy across the Atlantic to the West Indies. Thence she proceeded to New Orleans, which was reached on the 13th December, having been despatched in order to assist in the operations about to be undertaken against the Americans.

An attack on New Orleans having been decided upon, it was deemed advisable to land the attacking force at the head of Lake Borgne; but in order to do so, it was necessary to clear the lake of the enemy's gunboats that had assembled there in some force. This service Vice-Admiral Cochrane undertook to carry out with the

[1804.

Ċ

0

8

le

ta

a

60

an

Sin

naval force at his disposal. Accordingly a division of boats, containing about 1000 officers and men, belonging to the British ships that were stationed off New Orleans, left on the night of the 12th of December 1814, under the command of Captain Nicholas Lockyer. Franklin was present on this occasion, and was probably in command of a division, or subdivision, of the boats employed. On the forenoon of the following day, after a long and toilsome pull of thirty-six miles against a strong current, the enemy's gunboats were sighted, and a desperate attack was made on them, resulting in a complete victory for the British; but it was dearly purchased, for so desperate was the resistance, that a loss was sustained on our side of three midshipmen and fourteen men killed, while Captain Lockyer, four lieutenants (including Franklin), one lieutenant of marines, three master'smates, seven midshipmen (two mortally), and sixty-one men were wounded. The loss sustained by the Americans was slight in comparison. For this action Franklin received a medal, and was honourably mentioned in despatches.

During the subsequent attack on New Orleans, Franklin, having partially recovered from his wound, assisted in conducting the indescribably arduous operation of cutting a canal across the neck of land between the Bayou Calatan and the Mississippi. For his conduct and gallant exertions on the morning of the 8th of January 1815, on which occasion he commanded a division of seamen under Captain Rowland Money,¹ when a large body of Americans strongly en-

¹ Captain Rewland Money was desperately wounded at this engagement, having both bones of his right leg shaftered by a musket abut as he stormed the battery. For his conspicuous bravery on this,

1816.] FIRST LIEUTENANT ON THE "FORTH."

trenched on the right bank of the river was defeated, he was officially and very warmly recommended for promotion. The Bedford sailed on her homeward voyage in March, and reached Spithead on the 30th May 1815. She was paid off on the 5th of July following. In spite of his long and uninterrupted service in the old seventy-four, extending over a period of nearly eight years in that ship, we find him two days after paying off the Bedford, appointed as first lieutenant of the Forth, commanded by Captain Sir William Bolton. He joined her on the 5th July, and remained as first lieutenant until she was paid off on the following 2nd of September.

During the short time that Franklin was in this ship, she was employed in conveying the Duchesse D'Angouleme to Dieppe, having been specially prepared for the reception of Her Royal Highness, After paying off the Forth, Franklin was doomed for "the succeeding three years to pass a period of professional inactivity. The peace of 1815 necessitated a serious reduction in the navy, and several officers were consequently thrown out of employment. Franklin was, therefore, like many others, compelled to rusticate on half-pay, waiting for something to turn up. He was not, however, a man to lead a life of idleness; he therefore turned his attention to scientific pursuits, for which he had always evinced an inclination, and which, he thought, would afford fuller scope for his talents.

and other occasions, he was strongly recommended for promotion by Sir Alexander Occhrane. He was sent home with despatches, was posted, and inade a C.B.

IN. [1804-

y a division of men, belonging f New Orleans, er 1814, under yer. Franklin obably in comoats employed. ter a long and strong current, d a desperate mplete victory hased, for so was sustained fourteen men nants (includaree master'sand sixty-one v the Amerition Franklin . mentioned in

lew Orleans, a his wound, rduous operaof land bessippi. For morning of ion he comain Rowland strongly en-

d by a musket pravery on this,

CHAPTER VI.

RETROSPECT OF GEOGRAPHICAL EXPLORATION IN THE ARCTIC REGIONS.

1607-1773.

"Oh, who can tell, save he whose heart hath tried, And danced in triumph o'er the waters wide, The exulting sense, the pulse's maddening play, That thrills the wanderer of that trackless way?"

-The Corsair.

ENGLAND in the year 1818 being at peace with all the world, had time to turn her thoughts to eminently peaceful pursuits, and to employ her men and money on equally glorious, and perhaps more important, matters than war.

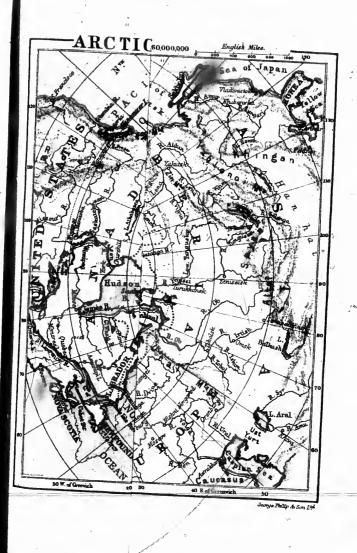
Among other subjects, that of geographical discovery was discussed, and the encouragement of Arctic exploration which had been allowed to slumber since the unsuccessful attempt of Captain Phipps to reach the North Pole in 1773, was again revived.


Foremost among the promoters of geographical research in high latitudes at this time was Sir John Barrow, the Secretary of the Admiralty. This ardent and zealous geographer had very carefully, and with masterly skill and ability, after much tedious research, collected all the reports that had been received during the early part of the century, bearing on the condition and the locality of the ice in high northern XPLORATION

th tried, ide, g play, s way?" —The Corsair.

ace with all the eminently peacenoney on equally atters than war. phical discovery Arctic explorasince the unsuceach the North

eographical rewas Sir John 7. This ardent fully, and with dious research, been received bearing on the high northern

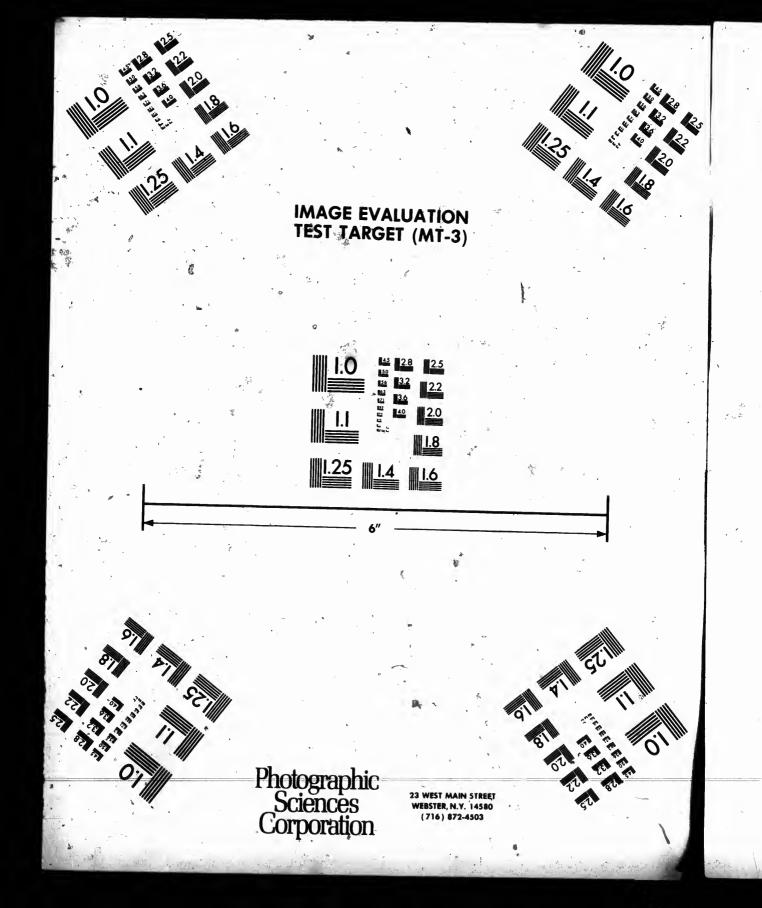






















PROJECTED EXPEDITIONS.

latitudes. With this information as a basis, he drew out an elaborate and well-prepared scheme for the exploration of the northern regions. His plan being warmly supported by the President and Council of the Royal Society, also met with the approval of the Boardof Admiralty. So well was the idea received by the public, that it was finally entertained and approved by the Government, who resolved, forthwith, to despatch two expeditions, one with the object of endeavouring to discover a north-west passage round the northern continent of America; the other for the purpose of attempting to reach the North Pole.

One of the principal reasons that led to the organisation and despatch of these expeditions, was the very favourable reports brought home by the whalers in 1817, regarding the state and quantity of the ice in the Spitzbergen and Greenland seas; and also perhaps to the writings of, and arguments advanced by, the two Scoresbys, father and son, two of the most experienced, skilful, and talented whaling captains that our country has ever produced. It was also reported that during the preceding three years, large quantities of heavy polar ice had drifted down from the north to unusually low latitudes; and in 1817, the hitherto almost inaccessible eastern coast of Greenland, it was stated, had been actually visited by whale-ships between the 70th and 80th parallels of latitude, while the intermediate sea between Greenland and Spitzbergen had been reported as comparatively free of ice. It was, therefore, considered to be a particularly favourable time to undertake exploration in those waters.

It may be of interest here to note, that in 1745 an Act of Parliament was passed, offering a reward of

1817.]

£20,000 "to such person or persons who shall discover a north-west passage through Hudson's Strait to the western and southern oceans of America." In the year 1776 a sum of £5000 was offered by the English Government to the first person who should reach the 89th parallel of latitude. In 1818, when it was decided to despatch the two expeditions just alluded to, proportionate rewards were offered by Act of Parliament for the different degrees of latitude reached. Thus, any vessel that first succeeded in reaching the 83rd parallel would be entitled to a reward of Lacoo; double that sum would be granted for crossing the 85th parallel; £3000 to any vessel, or person, that should reach 87° N.; \pounds_{4000} for the 88th parallel; and \pounds_{5000} for the Pole. £5000 was also offered to the first ship that should cross the 110th west meridian of longitude, north of America.1

These large rewards were offered as incentives to whaling captains and others, who, might be tempted, by the chance of gaining them, to push northwards through the ice, and so increase the limited knowledge we then possessed of the northern portion of our globe.

The command of the expedition that was to be sent in quest of a north-west passage was conferred on Lieutenant John Ross, who was ably seconded by that prince of Arctic navigators, Lieutenant, afterwards Sir Edward Parry. The doings of this expedition will not, however, occupy any part of this history.

The command of the expedition that it was decided to send to the North Pole, was intrusted to Commander

¹ This reward was actually claimed by, and paid to, Lieutenants Parry and Liddon, who succeeded in crossing the 11oth meridian in the discovery-ships *Hecla* and *Griper* in 1019.

1778

[1607

Dav office spect accom new partic aside voyag object in a l of He out co maritin teenth

This of Ma boat," ten me expedit were et India b mind fu of his i across to continen direction ice. Ha the land then ho making masses of a course

[1607-

all discover ait to the n the year e English reach the as decided d to, pro-Parliament Thus, any rd parallel puble that parallel; reach 87° o for the ship that ide, north

ntives to apted, by through we then

be sent on Lieuat prince Edward however,

cided to mander

eutenants eridian in

1773.] HENRY HUDSON'S ARCTIC DISCOVERIES.

David Buchan, and Lieutenant John Franklin was the officer selected as his second in command.

Perhaps it will be as well here to give a brief retrospect of the geographical work that had already been accomplished in the direction towards which one of the new expeditions—and the one in which we are more particularly interested—was ordered to proceed. Setting aside all the mythical and unauthenticated stories of voyages, that are reported to have been made with the object of discovering a short route to China and Japan in a high northern latitude, we start with the voyage of Henry Hudson, which, for skill and daring, stands out conspicuously among the many brilliant and fearless maritime achievements, for which the sixteenth and seventeenth centuries are so pre-eminently distinguished.

This bold navigator sailed from Gravesend on the 1st of May 1607, in what in those days was called a "cockboat," named the Hopewell, with a crew consisting of ten men and a boy. This was the scale on which Arctic expeditions in the early part of the seventeenth century were equipped | Hudson's orders were to proceed to India by sailing across the North Pole; and, with his mind fully made up to act in accordance with the letter of his instructions, he confidently started. Stretching across towards Greenland, and sighting that mysterious continent, he steered along its eastern coast in a northerly direction, with, apparently, but little hindrance from ice. Having reached the latitude of 73° N., he named the land then in sight "Hold with Hope," as he was then hopeful of success; but being prevented from making any further progress northwards by the heavy masses of ice he encountered along the coast, he shaped a course to the north-east, and stood over towards

[1607-

Spitzbergen,¹ which he sighted on the 27th June in latitude 77°, apparently in the neighbourhood of the Vogel Sang Hoek of Barents; but the sea was much encompassed by ice, and he experienced great difficulty in pushing on. Subsequently he sighted and named Hakluyt Headland, the north-west point of Spitzbergen, a name it still bears.

The highest latitude reached by Hudson during this enterprising voyage, was about 80° 30' N. on the 16th of July, probably off that portion of the coast of Spitzbergen, which is separated from North-East Island by Hinlopen Strait. After again examining the sea between Spitzbergen and Greenland, and finding it impassable to the north, in consequence of a barrier of heavy ice stretching across in every direction in which he sought to penetrate it, Hudson determined upon returning to England. He reached the Thames in safety on the 15th of September, after a voyage which, for fearlessness and audacity, has no equal on record. The results of this expedition were, from a geographical point of view, eminently satisfactory, for Hudson had succeeded, in his frail and poorly equipped little craft, in not only discovering portions of the coasts of Greenland and Spitzbergen hitherto unknown, but he had also navigated his little vessel to a position in a higher northern latitude than had ever before been reached. This high position was not surpassed, or even equalled, for more than 160 years, when Captain Phipps in 1773 succeeded in reaching the latitude of 80° 48' to the north of Spitzbergen.

From a commercial point of view, Hudson's voyage

¹ Spitsbergen was discovered by the celebrated Dutch Arctic navigator William Barents in 1596. 1773.

must report ruses tive succe coast visite years, whali in the succee long, 1

Thr

Jonas in a v with d for "t crew c Poole y in spite making bergen, headlar trate to end of year, w bergen, an oper voyage . mercial seals be England either ge

82

R.S.

[1607-

a June in od of the was much t difficulty .nd named pitzbergen,

on during N. on the e coast of ast Island g the sea finding it barrier of a which he on returnsafety on , for fearord. The hical point had suce craft, in Greenland had also a higher n reached. n equalled, os in 1773 the north

n's voyage Dutch Arctic

1773.] ' CAPTAIN JONAS POOLE'S VOYAGES.

must always be regarded as a great success, for the report that he made of the numerous whales and walruses he had seen, lot to the establishment of that lucrative and prosperous fishery which has, with varying success, been prosecuted to the present day. The east coast of Greenland, discovered by Hudson, was not again visited by any known navigator for the space of 200 years, when Scoresby, an energetic and enterprising whaling captain, taking advantage of an unusual opening in the ice, sailed his ship through the pack, and thus succeeded in rediscovering that coast which had, for so long, been as a sealed book to navigators.

Three years after the return of Hudson, Captain Jonas Poole was despatched by the Muscovy Company, in a vessel called the Amitie, of seventy tons burthen, with directions to proceed to Spitzbergen, and to search for "the likelihood of a trade or passage that way." The crew of his ship consisted of fourteen men and boys. Poole was much hindered by ice and bad weather, but, in spite of these obstacles to navigation, he succeeded in making a fairly good survey of the west coast of Spitzbergen, giving names to the most prominent capes, headlands, and bays. Failing in his efforts to penetrate to a high latitude, he returned to England in the end of August. He was again sent up the following year, with instructions to explore to the north of Spitzbergen, and to report on the existence, or otherwise, of an open and navigable sea in that direction. This voyage was not purely geographical, but had also commercial interests in view, the capture of whales and seals being one of its chief objects. It returned to England, however, without achieving any great success, either geographically or pecuniarily.

11607-

From this time the west and south coasts of Spitzbergen were frequently, indeed almost annually, visited by ships of different nations, principally English and Dutch, in quest of whales, seals, and walruses; and although there was not, of course, any accurate survey, the coast-line was fairly well delineated on the charts of the day. The reports of these voyages, that are still extant, deal principally with matters relating to the valuable fishing industry that had then been established, and contain but little geographical information of importance, either in connection with discovery, or with the state and locality of the ice.

It was not until the year 1773 that the English Government, at the instigation of Mr. Daines Barrington,¹ decided upon sending an expedition for the purpose of ascertaining how far navigation was practicable in the direction of the North Pole. In this decision they received the warm support of the President and Council of the Royal Society.

The ships selected for this expedition were the *Race*horse and *Carcass*. They were what were then termed bomb-vessels, and being strongly constructed, were considered the most suitable for the special service on which they were to be employed. The command of the expedition was intrusted to Captain the Hon. Constantine Phipps (afterwards Lord Mulgrave), who hoisted his pendant in the *Racehorse*. Commander Lutwidge was appointed to the command of the *Carcass*, in which ship Horatio Nelson also served as a midshipman; it was thus among the ice flows of the Arctic Seas that our great

¹ Mr. Barrington was a son of Lord Barrington, and was brother of Admiral Samuel Barrington, who was a very distinguished naval officer.

171 na wa suc paj and ally the The 80V cerr mei sele of g reco hore of t ship disti surg time cond O accor a vis pedit Th effect mano ice a possi in re

1773.] EXPEDITION OF CAPTAIN PHIPPS.

naval hero received his first real training in a ship of war, and learnt how to combat with difficulties, and how successfully to overcome them.

The two ships were thoroughly overhauled and prepared for the service on which they were to be engaged, and although of strong construction, they were additionally strengthened by a stout doubling of hard wood on the outside, to assist in resisting the pressure of the ice. The complement of each ship was twenty-two officers and seventy men. Captains Phipps and Lutwidge were officers of great experience, and of known scientific attainments. The remainder of the officers were also specially selected, and a civilian, Mr. Israel Lyon, a gentleman of great mathematical reputation, was appointed, on the recommendation of the Board of Longitude, to the Racehorse in the capacity of astronomer. Stores and provisions of the very best quality were liberally supplied to the two χ ships, and they were each fitted with an apparatus for distilling fresh water, the invention of Mr. Irving, the surgeon of the Racehorse. This was probably the first time that water was procured in the Royal Navy by the condensation of steam.

On the 23rd of May, the First Lord of the Admiralty,¹ accompanied by the French Ambassador, paid the ships a visit, and on the 4th of the following month the expedition sailed from Sheerness."

The orders received by Captain Phipps were to the effect that he was, with the two ships under his command, to proceed to the North Pole, or as close to it as ice and other obstructions would permit, as nearly as possible on the meridian of Greenwich. If successful in reaching the Pole, he was to return immediately and

"The Earl of Sandwich.

1607-

s of Spitzlly, visited nglish and ruses; and ate survey, se charts of at are still ng to the established, sion of imy, or with

e English Barringthe purpose acticable in acision they and Council

e the *Race*hen termed , were conce on which of the ex-Constantine hoisted his twidge was which ship it was thus t our great

was brother of guished naval

177

lab

the

088

con

Ha

18t

of 1

the

Isla

east

dead

nort

This

expe

rese

frus

their

to t

brok

skirt

pool

to es

gradu

beset

in an

from

prepa

boats

view.

and a

were a

tate th

Or

[1607-

report himself, and he was specially directed to be careful to make all necessary observations that would assist in improving navigation and promoting general knowledge.

On the 19th of June the Arctic Circle was, crossed, and on the 28th the coast of Spitzbergen was sighted, which Captain Phipps describes as being formed of high barren black rocks, in many places bare and pointed, and in others covered with snow. No signs of vegetation were visible. Continuing their course to the northward, the expedition skirted along the west coast of Spitzbergen, until, on the 4th of July; they cast anchor in Hamburg Cove, about three miles south of Magdalena Bay. The weather, however, was exceedingly tempestuous, necessitating an immediate departure, without giving the officers an opportunity of exploring the coast in the vicinity, or of taking any magnetic or other observations. They were not even afforded time to replenish their tanks with water, which, in spite of the distilling apparatus, they were desirous of accomplishing. Proceeding northwards, they encountered an almost impenetrable ice pack in the neighbourhood of Hakluyt Headland. They made many futile efforts to push through this pack, but always without success, although they skirted along it for many miles, running into every indentation, going round every point, and forcing the ships, by carrying a heavy press of sail, through the ice wherever it appeared to be loosely packed. The outlook was as cheerless and unpromising as could be well imagined, for to the northward, as far as they could see, appeared an unbroken frozen ocean, without water or any opening in the pack being visible.

On the 10th of July, after great toil and incessant

THE TWO SHIPS BESET.

labour, and not without severe burntings from the ice, the latitude 80° 36' N. was reached on the 2nd meridian east of Greenwich. Four days after, the ships were compelled to seek shelter from a westerly gale in Fair Haven, where they remained until the evening of the 18th. The officers, profiting by their stay, took a series of pendulum observations, and made a rough survey of the harbour and adjacent country. On the 25th, Moffin Island was visited. Thence the ships plied in a northeasterly direction, and on the 27th were in latitude, by dead reckoning, 80° 48', and longitude +5° E., about due north of the central part of the Spitzbergen group. This was the most northern position reached by the expedition. Here their endeavours to protecute further researches in a northerly direction were completely frustrated by a large solid pack, which not only defied their efforts to penetrate, but compelled them to retreat to the southward, so as to avoid being beset in the broken-up ice that is invariably encountered on the outskirts of a large pack.

On the 30th of July the ships were imprisoned in a pool of water, so surrounded by ice that it was impossible to escape out of it. The dimensions of this water-hole gradually diminished, until the vessels were completely beset by the ice, nor was any indication of water seen in any direction. The prospect of releasing the ships from their icy bondage being exceedingly problematical, preparations were made for abandoning them, and the boats were ordered to be equipped with this object in. view. Provisions and stores were hoisted up from below and apportioned to each boat, and the studding sails were out up in order to make belts for the men to facilitate the dragging of the boats over the ice.

[1607-

1778.

ted to be hat would g general

s , crossed. s sighted, d of high l pointed, of vegetathe northcoast of st anchor f Magdangly tem-, without the coast or other ime to rete of the aplishing. lmost im-

Hakluyt to push although nto every reing the gh the ice The outd be well could see, water or

incessant

.87

88

In the midst of all these preparations, the Carcase, driven by the erratic movements of the pack, was forced alongside the Racehorse, and it required no small amount of exertion and labour, on the part of the officers and men of the two ships, to separate and subsequently secure the vessels in safety. The hazardous expedient of abandoning their ships was, happily, not resorted to, for on the 10th August the ice suddenly loosened, and by noon on that day they had the indescribable gratification and relief of feeling, and knowing, that the peril was past. Captain Phipps being fully convinced that nothing further could be achieved that year in the way of exploration, wisely decided upon returning to England. Spitzbergen was left on the 19th August, and after sailing along the edge of the ice for a few days, the ships bore up for England, arriving at Orfordness on the 25th September, after a most tempestuous passage, during which they lost several boats, and had to throw two of their guns overboard. They were both paid out of commission at Sheerness on the 13th of the following month.

The results of this expedition were, geographically, unimportant; its failure was generally attributed to the fact that the year was an extremely unfavourable one for exploration in high latitudes. The Admiralty, however, to mark their appreciation of the way in which the work had been carried out by the expedition, promoted Commander Lutwidge of the Carcass to the rank of captain, and raised the first lieutenant of the Racchorse to the rank of Commander.

[1778.

D,

pe

W8

Ja

801

pri

to

នយ

out

he

an

lan

terr

plia

wh 80 6 inte ing Ί

[1778.

e Carcase, was forced all amount fficers and bsequently expedient esorted to. sened, and e gratificathe peril inced that n the way) England. and after , the ships the 25th e, during ow two of id out of following

aphically, ted to the rable one alty, howwhich the promoted or rank of *Racehorse*

CHAPTER VI

EXPEDITION OF BUCHAN AND FRANKLIN TOWARDS THE NORTH POLE.

1818.

"High on the northern silence, speechless things Own the bare ice, and reign the Ocean's kings." —Paradise of Birds,

DAVID BUCHAN, who was selected to command the expedition to be despatched in quest of the North Pole, was promoted to the rank of lieutenant on the 29th of January 18c6; consequently he was only two years senior, as a lieutenant, to Franklin. He had, however, prior to his appointment to the expedition, been raised to the rank of commander. He was an accomplished surveying officer, and had done good work in mapping out the coast in the neighbourhood of Newfoundland.

In 1810, whilst in command of the schooner Adonis, he had been selected by Sir John Duckworth to conduct an exploring expedition into the interior of Newfoundland, a country in those days regarded as a complete *terra incognita*. This service was satisfactorily accomplished, in spite of the hostile attitude of the natives, who treacherously murdered two of his men. Whilst so employed he penetrated a distance of about 130 miles into the interior. His report of this journey is exceedingly interesting.

The selection of Franklin, who was then a lieutenant

[1818.

ł

i

0

h

0

b

7

fi

m

b

th

to

Sp

th

at

me

the

to

hig

enį

the

inf

Wa

ice

the

still

Buc

utm

of ten years' seniority, to command the second ship was, in all probability, due to the zeal and ability he had displayed as a young officer when serving under a navigator of such repute as Captain Flinders. The very fact that he had served his apprenticeship in the navy under so renowned and distinguished an officer, was almost, in itself, sufficient justification for his selection to such an important appointment, irrespective of his own personal qualifications, and the extraordinary aptitude for marine surveying and other scientific pursuits, that he had evinced as a young officer.' Neither Buchan or Franklin, however, were experienced in ice navigation, although the former must have been able to form some idea of the difficulties of navigating a ship in the pack from his long service in Newfoundland waters.

The vessels selected were the Dorothea, a ship of 370 tons, and the Trent, a brig of 250 tons. Buchan was given the command of the Dorothea, and Franklin was appointed, on the 14th January 1818, as lieutenant in command of the Trent. The two ships had been specially built for the whale-fishery, in which they were engaged when chartered by the Government, but they were additionally strengthened and made as strong and durable as wood and iron could make them. The complement of the senior officer's ship was twelve officers and forty-three seamen and marines, while that of the Trent was only ten officers and twenty-eight men. A master and mate, experienced in the Greenland fishery, were appointed to each ship to act as pilots when in the ice. The ships were supplied with stores and provisions to last for an anticipated absence of two years, and both were carefully and thoroughly equipped for the important service on which they were to be engaged.

1818.] BUCHAN AND FRANKLIN'S EXPEDITION.

It is much to be regretted that neither Commander Buchan or Lieutenant Franklin published any account of this expedition in which they took such leading andprominent parts; the former omitted to do so, because he was of opinion that the voyage was not of sufficient importance to attract the notice and arouse the interest of the general public, and the latter had no leisure on his return to undertake the work. The only narrative of the expedition that appeared, was the one written by Captain Beechey (who was first lieutenant of the *Trent* with Franklin), and published in 1843, twentyfive years after the return of the expedition. It is mainly from this work that the following account has been compiled.

Captain Buchan's instructions directed him to make the best of his way into the Spitzbergen seas, and then to endeavour to force his ships northward between Spitzbergen and Greenland, without stopping to visit the coast of either of those countries. The authorities at the Admiralty, advised most probably by the leading men of science of the day, were evidently impressed by the vague and unauthenticated reports that, from time to time, had cropped up relative to the marvellously high latitudes attained by the whalers, and other vessels engaged in the slaughter of oil-producing animals, in those regions; for in their official instructions they informed Captain Buchan that the sea, to the northward of Spitzbergen, had been generally found free from ice as far north as 83° 30' or 84°! Therefore, they said, there is reason to expect that the sea may continue open still further to the northward, in which case Captain Buchan was directed to steer due north, and use his utmost efforts to reach the North Pole.

[1818.

d ship was, ity he had der a navi-The very n the navy officer, was selection to of his own y aptitude rsuits, that Buchan or navigation, form some n the pack

a ship of Buchan Franklin , as lieuships had in which vernment, made as ake them. as twelve while that ight men. id fishery, en in the orovisions and both he impor-

[1818.

r

a

n

I

o ti

b

e

C

p

p

u

W

fy tl

> p sl

n ir

81

m fi

tz sc

If successful in doing so, he was ordered, if the weather was favourable, to remain for a few days in the vicinity of the Pole for the purpose of making observations, which, it was remarked, his interesting and unexampled situation might furnish him. After leaving the North Pole, he was directed to shape a course for Bering's Strait, or, if this was impracticable, he was to sail round the north end of Greenland and return home by Baffin's Bay and Davis's Strait. If unable to get to the Pole, he was told to direct his efforts solely to reaching Bering's Strait, and thus accomplish the long-soughtfor, and frequently attempted, north-west passage. In the event of this being easily achieved, it was left to Captain Buchan's discretion to return by the same way, or to sail for England via Kamchatka and the Sandwich Islands. He was also told to arrange with Captain John Ross, who was in command of the expedition that was being despatched by Baffin's Bay in search of a north-west passage, to fix upon a preconcerted rendezvous, at which they should both meet in the Pacific.

The advancement of science, other than geographical research, was one of the chief aims of the expedition, and valuable instruments were therefore supplied to both ships for ascertaining the variation and inclination of the 'magnetic needle, the intensity of the magnetic force, and how far the needle would be affected by the presence of atmospherical electricity. Various astronomical and meteorological instruments were also provided, as well as those for determining the direction and velocity of the tides and currents, deep-sea soundings, &c. Among the instruments supplied was a timepiece and pendulum, by the vibrations of which latter, in a given

1818.] THE SHIPS REACH LERWICK.

time, the form and figure of the earth was to be determined. No care or expense was spared in the equipment of the vessels, and nothing that the commander asked for, which it was thought might promote the efficiency of the expedition, was refused.

On the recommendation of the President and Council of the Royal Society, Mr. Fisher, a member of Cambridge University, and a gentleman well versed in mathematics and in other branches of natural science, was appointed to the *Dorothea* in the capacity of astronomer and naturalist.

The ships sailed out of the Thames on the 25th April 1818, and arrived at Lerwick, in the Shetland Islands, on the 1st May. Here, in consequence of a serious leak that had developed itself on the passage, the Trent was beached at high-water, and subjected to a thorough Several rents in the planks were disexamination. covered in various parts of the ship, and these were repaired as well as the means at their disposal would permit, but the principal leak, unfortunately, remained undiscovered, in spite of the strenuous exertions that were made to find it. This was naturally very mortifying to Franklin and his officers. The service on which they were about to engage was of such a nature as to preclude all but stout, well-built, and, above all, tight ships being engaged in it. It was therefore a serious matter to them that they should at the outset embark in a leaky vessel, more especially when the leak was of such magnitude as to necessitate the employment of the men during half their watches at the pumps to keep her free. This was, it must be acknowledged, a very distressing state of affairs, and it was rendered all the more so in a ship employed on Arctic service, where the men

[1818.

he weather 10 vicinity servations, nexampled the North g's Strait. round the y Baffin's the Pole, reaching g-soughtsage. In as left to ame way, Sandwich Captain apedition in search concerted t in the

graphical pedition, pplied to clination magnetic d by the us astroalso protion and ings, &c. lece and a given

are kept, night and day, constantly at work, and where a vessel is so severely handled by the ice, and subjected to such great pressures as to make even those that are strongly built leak.

Having done their utmost to remedy the defect, the expedition sailed from Lerwick on the 10th May, and crossing the Arctic Circle a few days afterwards, they experienced the novelty of beholding the midnight sun, and of enjoying the hitherto unknown experience of continual daylight. On the 24th, Cherie or Bear Island, as it is more frequently called, was sighted, and shortly afterwards the ships were separated in consequence of thick weather and a violent south-west gale. They met again, however, in a few days, a short distance from their previously arranged rendezvous, in Magdalena Bay.

Prior to this temporary separation they were, for the first time, made acquainted with the difficulties and the novelty of navigating their ships through a loose pack. Indeed, some of the streams of ice through which they had to thread their way, were of such a nature, that combined with the thickness of the weather, necessitated their laying-to until the latter should moderate. Their position at this time is thus referred to by the first lieutenant of the Trent.

"The weather was now very severe; the snow fell in heavy showers, and several tons' weight of ice accumulated about the sides of the brig, and formed a complete casing to the planks, which received an additional layer at each plunge of the vessel. So great indeed was the accumulation about the bows, that we were obliged to cut it away repeatedly with axes, to relieve the bowsprit from the enormous weight that was attached to it; and the ropes were so thickly covered 181 with to min to J

[1818.

way bro it : pat give reso nan such I offic surv bran rest on (

look

Spit

Fran

aspe

appe

tyro eage

seale

of th

Fran

veyo

world

thou

lena

1818.] MAGDALENA BAY SURVEYED.

with ice, that it was necessary to beat them with large sticks to keep them in a state of readiness for any evolution that might be rendered necessary, either by the appearance of ice to leeward, or by a change of wind."

Encountering what they had every reason to believe was the main body of the ice, extending in one vast unbroken plain along the northern horizon, and finding it absolutely impenetrable, it was determined to wait patiently for a few days in Magdalena Bay, so as to give the pack time to break up and disperse. A wise resolution, considering the early season of the year, namely June 3rd, at which they found themselves in such a comparatively high latitude.

During the stay of the ships at this anchorage, the officers were very actively, and profitably, engaged in surveying the harbour, taking observations in various branches of science, shooting excussions, and, we may rest assured, in keeping a constant and vigilant watch on the movements of the pack, from some convenient look-out station. Here, on the inon-bound shores of Spitzbergen, with its icy peaks and snow-clad valleys, Franklin was first made acquainted with the uninviting aspect of Arctic scenery. The grim and inhospitable appearance of the surrounding country fascinated the tyro in Polar exploration, and made him all the more eager to further explore the hidden mysteries of the sealed North Land. It was, in all probability, the result of this, his first voyage to the Arctic regions, that made Franklin, the already skilful sailor and talented surveyor, one of the greatest Arctic travellers that the world has ever known. How different, he must have thought, was the appearance of the anchorage at Magdalena Bay, with its dreary barren' shores fringed by long

[1818.

and where subjected se that are

defect, the May, and vards, they night sun, ice of conar Island, nd shortly squence of They met ance from dagdalena

e, for the s and the sose pack. hich they ture, that cessitated e. Their the first

l in heavy ted about ng to the plunge of about the sdly with sight that covered 95

is m

[1818.

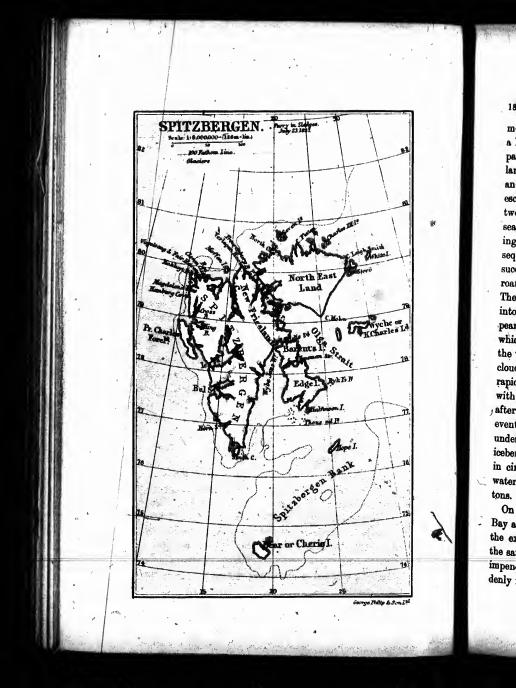
snow-covered valleys and rugged sterile mountains, between which lay huge milk-white glaciers, their opaque surfaces glistening in the rays of the midnight sun, to the luxuriant vegetation and tropical scenery of the land he had been accustomed to gaze on, while serving under Flinders in the Southern Hemisphere. It was indeed a marvellous change of scenery. In spite, however, of the bleakness and sterility of their surroundings, the anchorage at Magdalena Bay was rendered cheerful by the song of countless birds peculiar to those regions; myriads of little auks, or rotges flew, in long and neverending processions to their breeding-places on the sides of the cliffs, whilst guillemots, cormorants, gulls, and other aquatic birds enlivened the bay by their presence. Groups of walruses were also seen basking in the sun as they stretched their huge, ungainly forms on loose pieces of ice, while the presence of numerous seals doubtless afforded pastime to the sportsmen, as well as fresh food for the officers' mess.

During their detention in Magdalena Bay, the members of the expedition witnessed, at various times, the breaking-off of immense fragments of ice from the parent glacier. On one occasion this disruption was attended with some little risk and danger, for one of their boats, with its crew, was carried by the wave engendered by the fall of ice into the water, a distance of nearly a hundred feet, when it was washed up on the beach and badly stove. On another occasion, Buchan and Franklin were together in a boat examining the terminal face of one of these glaciers, when they suddenly heard a deafening report, somewhat similar to the simultaneous discharge of many heavy pieces of artillery; on-looking up, they perceived to their horror an enor-

[1818.

ntains, beir opaque ht sun, to ry of the le serving . It was pite, howroundings, d cheerful e regions ; and neverthe sides gulls, and presence. the sun as bose pieces doubtless fresh food

the memtimes, the from the otion was or one of wave enistance of up on the , Buchan ining the they sudlar to the artillery; an enor-



CREATION OF AN ICEBERG.

mous piece of the glacier sliding down into the sea from a height of at least two hundred feet. This was accompanied by a loud grinding noise and the overflow of a large volume of water, which having previously formed and lodged in the fissures of the glacier, now made its escape in numerous cascades. The boat in which the two commanders were seated was kept with her head to seaward, and by this precaution they succeeded in everting a disaster which would probably have ensued in consequence of the violent agitation of the water, and the succession of heavy rollers that swept across the bay, the roaring of which was heard at a distance of four miles. The fragment that had been detached, and whose plunge into the water had caused all this commotion, disappeared entirely for the space of some minutes, during which time nothing was to be seen but the surface of the water, violently agitated and covered with foam and clouds of spray. Suddenly it appeared, shooting up rapidly to the height of a hundred feet above the sea, with torrents of water pouring down its sides; then, , after rocking about for some moments, it rolled over, / eventually becoming quiescent, and drifting out to sea under the influence of wind and tide as a newly-formed iceberg. It was ascertained to be a quarter of a mile in circumference, and its height sixty feet above the water. Its weight was computed at about 421,640 tons.

On the 7th June the ships sailed out of Magdalena Bay and steered a northward course, in order to resume the examination of the pack. It was found in much the same state and condition as they had left it, namely, impenetrable. At this time, owing to the wind suddenly failing, the ships were left helplessly becalmed and

1818.]

yche or

[1818.

ir

р

ti

po

W

of

ho

th

ha

88

shi

wee

for

had

that

stor

and

in c

push

of a

loose

Fair

is tol

but i

enous

deer,

0

quite unmanageable in close proximity to the pack, which, in consequence of a heavy swell that prevailed, was in a violent state of agitation. In spite of every effort to prevent it, the ships were driven into the ice, where they experienced some rough treatment from the heaving pack. Towards morning a light breeze sprang up, which enabled them to effect their escape from a somewhat critical and perilous position, after a night of great anxiety and incessant toil.

Having unsuccessfully attempted to find an opening in the ice to the westward, Captain Buchan came to the conclusion that the best chance for the successful accomplishment of the enterprise, was by keeping close to Spitzbergen, so with this object in view the course of the ships was once more shaped to the eastward. On June 10th they sighted Prince Charles's Foreland, and on the following morning were off Cloven Cliff, where they were extremely gratified to find a navigable lane of water existing between the land and the main body of the pack. Thinking that this channel would possibly lead to an open and navigable sea, the ships boldly entered it, but had barely passed Red Bay before the ice closed in, the channel was blocked, and the ships were helplessly caught and beset. In this position, without being able to extricate themselves, the vessels remained for a period of thirteen days, when, under the there of a fresh north-east breeze, the ice loosened, and they succeeded in getting into open water. The place where the ships were beset, was in about the same locality in which Hudson, Baffin, Poole, Phipps, and other navigators had invariably been stopped.

Their late besetment had, at any rate, one very beneicial frect, for by its means they were led to the dis-

[1818.

N.

to the pack, hat prevailed, upite of every a into the ice, ment from the breeze sprang scape from a ter a night of

an opening in me to the connl accomplishe to Spitzberthe ships was une 10th they the following ere extremely r existing beback. Thinkd to an open d it, but had losed in, the ere helplessly at being able i ice a periodu ce of a fresh hey succeeded nere the ships lity in which er navigators

ne very bene-

1818.) VESSELS ANCHOR IN FAIR HAVEN.

covery of the cause of the leak in the Trent, which had given them so much trouble and anxiety ever since they left England.¹ It appears that one night when they were lying quietly in the ice, the surgeon's assistant thought he detected the noise of water rushing into the ship below where he slept. . On this being reported, the spirit-room was at once cleared, and on cutting through the inside lining of the ship, the water poured through in a stream fully four feet in height. It was then found that a bolt, through the culpable neglect of some dockyard shipwright, had been left out, and the hole being covered with pitch, its omission was not at the the detected. The defect was at once rectified, and they had the happiness to find henceforth that the Trent was as tight and safe as any ship afloat; but the wretched shipwright, whose negligence had caused them so much wearisome labour and fatigue, was not easily or quickly forgotten, or forgiven, by the men, who up to this time had been constantly employed at the pumps during more than half their watches; the discovery and subsequent stoppage of the leak was therefore a matter of great joy and relief to all concerned.

On June the 28th the ships anchored in Fair Haven, in order to await a more favourable opportunity of pushing northwards; they hoped that by the display of a little patience the pack would in a short time loosen and enable them to proceed. The anchorage at Fair Haven is free from hidden dangers of any kind, and is tolerably well sheltered from south and westerly winds, but is exposed to the north. Here they were fortunate enough to obtain some fresh meat in the shape of reindeer, about forty of these animals falling victims to the

1 See page 93.

[1818.

ti

h

provess of the sportsmen of the expedition. Four were driven into the water, captured, and taken alive to the ships, but the unfortunate beasts were so wild, that they broke their limbs in their frantic efforts to escape, and had to be shot. Large numbers of eider ducks were also procured, and afforded a very welcome change to the ship's provisions on which they had for so long been subsisting.

On the 6th July the ships again put to sea, and sailed as far north as $80^{\circ}.15'$, but here again they were stopped by the same impenetrable barrier of ice that had already, on more than one occasion, so successfully impeded their advance. In their endeavours to extricate themselves from the loose fragments by which they were surrounded, the ships received some rather severe blows from the larger pieces. On the following day they had the intense pleasure of seeing the pack loosen, exhibiting lanes of water radiating in all directions through it. All was now bustle and activity, and the wind being favourable, the ships crowded on all possible sail, and pushed onwards with joyful anticipations of success.

But changes occur very quickly and very suddenly in ice-encumbered waters, and bitter and keen disappointment soon followed their short-lived joyous aspirations, for in a few short hours the channels of water, which they thought might lead them even to the Pole itself, gradually diminished in size, until they disappeared altogether, and the ice, with its accustomed and erratic rapidity of motion, encircled the two ships so closely that they were soon completely beset.

For the succeeding three weeks they remained in a perfectly helpless state, although strenuous efforts were made to free themselves, by boring through the ice

1818.] ROUGHLY HANDLED BY THE ICE.

whenever the pack loosened, and by dragging and warping the ships whenever opportunities presented themselves; in this way they succeeded in making some slight progress in a northerly direction, until, however, they discovered, to their great mortification, that a strong current was setting them to the southward, at a greater rate than they were advancing in the opposite direction.

The following extract from Captain Beechey's narrative will give some faint idea regarding the dangers and difficulties they were at this time exposed to :--

"On the evening of the 10th the Trent sustained a squeeze which made her rise four feet and heel over five streaks; and on the 15th and 16th both vessels suffered damage, especially the Dorothea, from her being larger and more wallsided than the Trent. On that occasion we observed a field fifteen feet in thickness break up, and the pieces pile upon each other to a great height, until they upset when they rolled over with a tremendous crash. The ice near the ships was piled up above their bulwarks, to the great danger of the bowsprit and upper works. Fortunately the vessels rose to the pressure, or they must have had their sides forced in ; the Trent received her greatest damage upon the quarter, and was so twisted that the doors of all the cabins flew open, and the panels of some started in the frames, while her false stern-post moved three inches, and her timbers cracked to a most serious extent. The Dorothea suffered still more : some of her beams were sprung, and two planks on the lower deck, were split fore and aft and doubled up, and she otherwise sustained serious injury in her hull. It was in vain that we attempted any relief, our puny efforts were not even felt, though continued for eight hours with unabated zeal ; and it was not until the tide changed that the smallest effect was produced. When, however, that occurred, the vessels arighted and settled in the water to their proper draft,"

It was during this besetment in the pack that the

[1818.

Four were alive to the ild, that they escape, and ducks were a change to so long been

a, and sailed were stopped had already, mpeded their e themselves e surrounded, ws from the had the inn, exhibiting through it. e wind being ble sail, and f success.

ery suddenly keen disapoyous aspiraels of water, a to the Pole y disappeared d and erratic ps so closely

emained in a s efforts were ough the ice

[1818.

Ł

0

n

g

o

р

ships reached their most northerly position, but, in consequence of the thick state of the weather, it was only ascertained by dead reckoning; and as there was an unfortunate difference in the calculations of the two vessels, the *Dorothea* computing the latitude to be 80° 31', and the *Trent* making it 80° 37', the mean of the two results, viz., 80° 34', was the highest position claimed.

Captain Buchan now resolved to examine the edge of the ice to the westward, having so signally, and so repeatedly, failed in all his efforts to advance either in a northerly or easterly direction. No sooner had this determination been made known, and the necessary orders for acting upon it been issued, than the two ships were caught in a furious gale of wind, which necessitated their resorting to the desperate expedient of taking shelter in the pack, a step that can only be justified as an extreme measure, and as offering the sole chance of escaping destruction. In order to protect his ship from the heavy ice floes that skirted the pack, and through which he must necessarily pass, Franklin, fully alive to the perilous nature of his contemplated action, gave orders to cut up one of the largest hemp cables, in lengths of about thirty feet; these pieces, with some walrus bides and iron plates, were then placed round the outside of the ship to act as fenders so as to protect the hull from the huge fragments of ice with which it would have to come into contact. He also gave orders for the masts and other spars to be secured with additional tackles, and all hatchways to be battened down. Everything being in readiness, Franklin, in a loud clear voice, ordered the helm to be put up, and the brig in obedience to the action flew round and dashed before the gale towards the pack, which presented "one un-

1818.] SEEK SHELTER IN THE PACK.

broken line of furious breakers, in which immense pieces of ice were heaving and subsiding with the waves, and dashing together with a violence, which nothing apparently but a solid body could withstand," occasioning such an uproar and noisy confusion, that it was with difficulty that Franklin could make his orders heard by the men, though given in his customary cool, bold, and decisive manner. As the brig dashed into that awful seething mass of ice, Captain Beechey tells us that—

"Each person instinctively secured his own hold, and, with his eyes fixed upon the masts, awaited in breathless anxiety the moment of concussion. It soon arrived-the brig, cutting her way through the light ice, came in violent contact with the main body. In an instant we all lost our footing, the masts bent with the impetus, and the cracking timbers from below bespoke a pressure which was calculated to awaken our serious apprehensions. The yessel staggered under the shock, and for a moment seemed to recoil ; but the next wave curling up under her counter, drove her about her own length within the margin of the ice, where she gave one roll, and was immediately thrown broadside to the wind by the succeeding wave, which beat furiously against her stern, and brought her lee side in contact with the main body, leaving her weather side exposed at the same time to a piece of ice about twice her own dimensions. . . .

"Literally tossed from piece to piece, we had nothing left but patiently to abide the issue, for we could scarcely keep our feet, much less render any assistance to the vessel. The motion was so great that the ship's bell, which in the heaviest gale of wind had never struck by itself, now tolled so continually, that it was ordered to be muffled, for the purpose of escaping the unpleasant association it was calculated to produce."

By making more sail, Franklin succeeded in pushing

[1818.

N.

1, but, in conr, it was only there was an of the two ide to be 80° mean of the ition claimed. ine the edge nally, and so nce either in ner had this he necessary han the two wind, which expedient of can only be offering the ler to protect ted the pack, ss, Franklin, ontemplated argest hemp pieces, with then placed lers so as to of ice with He also gave secured with be battened lin, in a loud and the brig shed before d "one un-

[1818.

t

р

e

fi

p

81

n

P

p

cu

n

pl

ki

his vessel farther into the pack, and this greatly improved their situation. In about four hours the gale moderated, the swell subsided, and the weather clearing, those on board the Trent were much relieved by seeing their consort not far from them, for great apprehensions had been felt during the gale concerning her safety. They soon ascertained by signal that she had also suffered very severely in her encounter with the ice, and was in a somewhat crippled condition. On the following morning open water was reached, and the two battered ships, in a leaky, disabled, and almost sinking state, sought refuge in Fair Haven, in order to ascertain the extent of their injuries, and, if possible, repair their damages. The Trent though seriously damaged had sustained less injury than the Dorothea, which latter ship had the greater part of her timbers broken, besides several of her beams sprung. The larboard side of the ship, it was found, had been forced in by constant collisions with the ice; the spirit-room, which was in the centre of the ship, was crushed in ; while the casks stowed in the hold were actually stove! It is hardly possible to imagine how the ship, after sustaining such serious injuries, was capable of remaining afloat.

As it was quite out of the question that the Dorothea in her present condition could again risk an encounter with the ice, but must either return to England or be abandoned, Franklin tried very hard to be allowed to proceed alone, in the *Trent*, in the execution of the service on which they were engaged; but as his vessel was in nearly as unseaworthy a condition as her consort, Captain Buchan wisely declined to entertain the request, giving as his reason that the Dorothea was not in a fit state to undertake the voyage

1818.] RESULTS OF THE VOYAGE.

to England unless accompanied by another vessel. In consequence of the unserviceable condition of the two ships, it was reluctantly, but prudently, decided, to abandon all further attempts at discovery, and to return to England as soon as the vessels could be repaired and made seaworthy. Indeed, any other course would have been as unwise as it would be hazardous. During their stay at Fair Haven, Franklin was busily occupied, not only in superintending the repairs of the Trent, but also in surveying and projecting a plan of the anchorage and adjacent islands, and also in assisting Mr. Fisher to determine the geographical position of the place. The ships put to sea on the 30th August, and after making a cursory examination of the ice to the northward and westward, steered homewards; after a somewhat long and anxious passage, they reached Deptford on October 22nd, and were paid out of commission on the 14th of the following month.

The results of this voyage were of a negative kind; the expedition examined about the same extent of the pack edge as did Phipps in 1773, and found the ice equally as impenetrable as he did. It was, however, the first expedition sent to the Arctic regions during the present century, and it was the forerunner of those subsequently despatched by England in search of the north-west passage.

Thus ended this plucky attempt to reach the North Pole, in which everything was achieved that human skill, perseverance, and courage could, under the peculiar circumstances, have effected. Dangers and difficulties of a novel and a terrible description, were successfully grappled with, and hardships and privations of no ordinary kind, were uncomplainingly endured by that small but

[1818.

v improved moderated. g, those on eeing their ensions had ety. They lso suffered e, and was e following wo battered king state, scertain the repair their red had suslatter ship cen, besides side of the by constant hich was in le the casks It is hardly aining such loat.

t the Doroin risk an return to l very hard rent, in the re engaged; thy a condideclined to on that the a the voyage

LIFE OF SIR JOHN FRANKLIN. [1818.

106

heroic band that sailed under the leadership of Buchan The failure to reach a high latitude was and Franklin. due to that vast barrier of ice, which has always proved an insuperable obstacle to advance in a northerly direction in the neighbourhood of Spitzbergen. This great belt of impenetrable ice, has been invariably met with by all, in a greater or less degree, who have endeavoured to push northwards, and it has so far successfully defied penetration. One most important result of this expedition, was the experience gained by Franklin in Arctic exploration, for it was during this voyage that he won his spurs as a Polar explorer, and gained that insight into ice navigation which subsequently proved of inestimable value to his country and to the science of geography.

Tı

ha

foi the for on app act of cus the exp West to e Ame T trust empl expe to ca

N. [1818.

hip of Buchan h latitude was always proved ortherly direcn. This great ably met with re endeavoured ressfully defied of this expediklin in Arctic e that he won d that insight proved of inthe science of

CHAPTER VIII.

22 6

-PURCHAS.

FRANKLIN'S FIRST LAND JOURNEY.

1819-1822.

"How shall I admire your heroicke courage Ye marine worthies, beyond names of worthinesse?"

The return of the two expeditions in 1818, although they had been unsuccessful in accomplishing the main objects for which they had been despatched, viz., the discovery of the North Pole, and the achievement of the long-soughtfor north-west passage, so far from throwing cold water on the prosecution of further research in high latitudes, appeared to stimulate the Government into renewed action in the same direction. The reports of the leaders of the two expeditions were well considered and discussed, and with such a satisfactory result as to induce the Government to decide upon sending out another expedition to continue the work of exploration to the westward by Baffin's Bay, while a party was to be sent 'to explore by land along the northern shore of Arctic America.

The command of the first-named expedition was intrusted to Lieutenant Parry, who had recently been employed in command of the second ship in the late expedition under Captain Ross. The vessels appointed to carry out this service were the *Hecla* and *Griper*, 107

108

Lieutenant Liddon being placed in command of the lastnamed ship. They sailed on the 11th of May 1819, with instructions to proceed up Baffin's Bay, and so endeavour to reach the Pacific, through any channel or opening that might be discovered to the westward.

The other expedition, although it was in a measure intended to act in conjunction with Lieutenant Parry, was of a totally different character, for it was organised with the object of penetrating by land to the Arctic Sea, at or about the month of the Coppermine River; thence it was to trace the shore of the north coast of America in an easterly direction, and, if circumstances should admit, to act in concert with Commander Parry, in the event of falling in with that officer.

In the choice of leaders for these two expeditions, it is not surprising to find that Franklin should be the. one selected for the conduct of that which must, of . necessity, be of a particularly arduous and perilous nature. He had now made a name in the scientific world, and he had also established a reputation for himself in the navy as an accomplished, skilful, and energetic officer. That such a man was not permitted to remain long inactive is not to be wondered at, especially when work of such a congenial nature as geographical exploration was to be undertaken. The man who had braved the elements in their fiercest moods, and who had faced death in many forms in all parts of the world and under various conditions, was not likely to remain unemployed when such interesting and hazardous service as exploration in high latitudes was required to be carried out. Who so fit to undertake the conduct of such an expedition as John Franklin ! and who so competent to conduct an enterprise requiring

[1819-

c n

g

t

E

t

i

v. ti

e:

o

ir

81

al

R

80

in

T

ab

se

We

We

m

of

ex

Di

He

fai

ten

nor

of

[1819-

nd of the lastof May 1819, Bay, and so ny channel or estward.

in a measure tenant Parry, was organised to the Arctic mine River; north coast of circumstances mander Parry,

expeditions, should be the. nich must, of and perilous the scientific ation for himand energetic ted to remain pecially when graphical exnan who had oods, and who parts of the not likely to g and hazartudes was reindertake the Tranklin 1 and rise requiring

1822.] FRANKLIN'S COMPANIONS.

courage, energy, and ability as the late talented commander of the *Trent i* It was, therefore, almost a foregone conclusion, when the expedition was decided on, that it should be intrusted to the guidance of Lieutenant Franklin. The only wonder is, that he was not promoted to the rank of commander in order to lead such an important enterprise; for, in spite of his excellent services in the junior branches of the navy, he had, at the time of his appointment to the command of the proposed expedition, served no less than eleven years in the grade of a lieutenant, eight of which had been actual service in a ship at sea.

With Franklin was associated Dr. John Richardson, a surgeon in the royal navy and a gentleman of considerable scientific attainments; also Messrs. George Back and Robert Hood, Admiralty midshipmen, both of whom were accomplished artists. Mr. Back had already seen service in the Arctic regions, having served with Franklin in the Trent, in which ship he had displayed so much zeal and ability, that his old commander had no hesitation in selecting him to take part in an enterprise which, he was well aware, would prove both trying and hazardous. They were accompanied by John Hepburn, an old man-of-war's man, as their sole attendant. It was to the exertions of this gallant fellow that some of the members of the expedition, during the latter part of their journey, under Divine Providence, owed the preservation of their lives, He was a splendid specimen of a British sailor, steady, faithful, willing, always cheerful, and possessing bulldog tenacity of purpose.

It must not be forgotten that, at this time, the northern coast of North America, from Icy Cape north of Bering's Strait, as far as Hudson's Bay to the east,

LIFE OF SIR JOHN FRANKLIN.

was practically unknown. In two places only had the veil been lifted along the northern shore of Arctic America; these geographical feats were accomplished by two officials of the Hudson's Bay Company, Messrs. Hearne and Mackenzie, who, at different times, had successfully worked their way to the coast, and who were the only white men who had ever beheld the Arctic Sea from the north coast of America. With the exception of the two positions gained by these travellers, a line of coast, extending over eighty degrees of longitude, was ian absolute blank on our maps and charts, One of these explorers, Samuel Hearne, had been despatched from Fort Churchill, a post belonging to the Company in Hudson's Bay, in December 1770, in consequence of vague report that had, from time to time, been received from the Indians, relative to the existence of an extensive sea to the northward. He was ordered to proceed to the coast, directing his route as far as practicable along the banks of a large river which was known to flow to the northward, and which had been named the Coppermine, on account of the reports' that had been brought in by the Indians of the discovery of that metal in its neighbourhood. He was also directed to express his opinion on the possibility of using this sea, if he succeeded in reaching it, as a practicable route for the Company's ships, and to report further on the territory through which he journeyed, relative to its capabilities and value as a furproducing country. He was accompanied on this expedition by several Indians, who acted as guides ; he was the only white man in the party, and he appears to have been, more or less, in the hands of the natives, being entirely dependent on them both for guidance and sustenance.

[1819.

1

Æ

0

ti

tł

81

N

of

pe

co

88

ea

tw

th

cie

thi

ТЪ

du

sev

to t

full

eml

trav

to t

only

dist

Frai

to 1

with

tion

and

Т

N. [1819.

only had the f Arctic Ameomplished by pany, Messrs. at times, had and who were ld me Arctic ith the excepe travellers, a rees of longis and charts. e, had been belonging to ember 1770, d, from time s, relative to e northward. directing his ks of a large rthward, and on account of the Indians ighbourhood. nion on the in reaching 's ships, and zh which he lue as a fura this expedi-; he was the to have been, eing entirely sustenance.

1822.] ESKIMOS MASSACRED BY INDIANS.

Hearne returned to Fort Churchill after an adventurous journey of nineteen months' duration, during which time he succeeded in reaching the sea at the mouth of the Coppermine River. This position he fixed with a fair amount of accuracy, considering the means at his disposal. Near the mouth of the river they discovered a party of Eskimos, encamped in their summer tents, and peacefully engaged in hunting seals and fishing. Under cover of darkness these poor people were all brutally massacred by the Indians in their tents, in spite of Hearne's earnest pleadings and remonstrances. It appears that a bitter feud had existed, from time immemorial, between the Indians of the plains and the Eskimos of the coast, and that no lapse of time had ever been sufficient to heal the breach. A rapid near the spot where this outrage occurred was called by Hearne Bloody Fall. The hardships and privations experienced by Hearne during this long and remarkable journey were very severe.

Mackenzie made a somewhat similar journey in 1789, to the shores of the Polar Sea, during which he successfully traced the river that now bears his name to its embouchure. These were the only white men who had traversed the barren lands of North America northward to the sea; Captain Cook, it will be remembered, had only succeeded in advancing in his ship a very short distance to the northward of Bering's Strait in 1776.

The instructions that were issued to Lieutenant Franklin were, briefly, as follows:—He was to proceed to Hudson's Bay; thence he was to travel northward with the object of determining astronomically the positions of all capes, headlands, bays, harbours, and rivers, and also to sketch in the trend of the coast-line of

LIFE OF SIR JOHN FRANKLIN. [1819.

North America, between the eastern extremity of that μ continent, and the mouth of the Coppermine River. He was left at liberty to select, according to circumstances, the best route that would enable him to reach the shores of the Arctic Sea in the shortest possible time.

-In the adoption of the route to be followed, he was in a great measure to be governed by the advice and information he might obtain from the officers of the Hudson's Bay Company that he should meet during the course of his wanderings. These officials had been requested to afford Lieutenant Franklin all the assistance in their power towards promoting generally the success of the enterprise, and especially in the way of providing him with necessaries for the journey, and in procuring an escort of Indians to accompany him as guides, hunters, and as a means of protection against the Eskimos, or any predatory hostile bands of Indians that might be fallen in with. Franklin was further directed to deposit any information he might consider of importance in conspicuous places along the coast, for the guidance of Lieutenant Parry, in the event of that officer being successful in reaching the Arctic shores of North America' with his two ships. He was liberally, supplied with instruments for determining the dip and variation of the magnetic needle and intensity of the magnetic force, also others for registering the temperature, and other important meteorological observations. On reaching the mouth of the Coppermine River, he was ordered to institute inquiries relative to the presence of native copper, which, it had been alleged, had been discovered in the locality, several specimens having been brought by the Indians to the Hudson's Bay posts. He was to endeavour, if practicable, to visit and explore

reach Here

n

0

b

ig

en lif

on the

the tha

the

tha

mon

ban

carr abili

Е

bark

pany

been

party

dropp

in con

[1819-

¥.

emity of that, e River. He ircumstances, ach the shores me.

owed, he was e advice and ficers of the et during the had been rehe assistance y the success of providing in procuring as guides, against the of Indians was further ight consider the coast, for event of that tic shores of was liberally the dip and ensity of the the temperaobservations. e River, he the presence d, had been having been Bay posts. and explore


1822.] ARDUOUS NATURE OF THE ENTERPRISE.

those places, so as to obtain specimens in situ, and so afford Dr. Richardson an opportunity of making "such observations as might be useful in a commercial point of view or interesting to the science of mineralogy."

' It will thus be seen that geographical exploration was not the sole object of the expedition, but the interest of science in other branches was also to be carefully studied. The task that Franklin undertook to accomplish was not only difficult, but it was an extremely hazardous one, for it entailed a journey through an unknown and barren country, of the resources of which he was totally ignorant; and yet he was well aware that he would be entirely dependent, not only for the bare necessaries of life, but for the existence of himself and that of his party, on the products of the chase. He was also not ignorant of the fact that he and his companions would be exposed to the merciless rigours and attendant hardships of more than one Arctic winter. The magnitude and novelty of the enterprise, and the possible dangers and privations that would be experienced, rendered it, however, all the more acceptable and fascinating to the gallant little band that set forth full of resolution, determined to carry to a successful issue, and to the best of their ability, the work intrusted to them.

Everything being in readiness, the expedition embarked at Gravesend on board the Hudson's Bay Company's ship *Prince of Wales*, the master of which had been directed to convey Lieutenant Franklin and his party as far as York Factory in Hudson's Bay. She dropped down the Thames on the 23rd May 1819, but, in consequence of bad weather and head winds, did not reach Stromness in the Orkney Islands until June 3rd. Here Franklin engaged the services of four men to

H



LIFE OF SIR JOHN FRANKLIN.

accompany him in the capacity of boatmen whilst ascending the rivers in the Hudson's Bay Territory. More were required, but there was a general unwillingness evinced on the part of the men to join the expedition, on account of the supposed dangerous service on which they would be employed.

On the afternoon of the 16th the *Prince of Wales* put to sea, and commenced her voyage across the Atlantic to Hudson's Bay. The passage was a somewhat protracted one, for it was not until the 7th of August that Resolution Island, situated off the north extreme of the entrance to Hudson's Strait, was sighted. The wind dying away, left the ship drifting about helplessly at the mercy of the strong and variable currents that usually exist in that locality, and they had a very narrow escape from shipwreck. The circumstance is thus alluded to by Franklin:--

"At half-past twelve we had the alarming view of a barren rugged shore within a few yards, towering over the mastheads. Almost immediately afterwards the ship struck violently on a point of rocks projecting from the island; and the ship's side was brought so near to the shore, that poles were prepared to push her off. This blow displaced the rudder and raised it several inches. T. A gentle swell freed the ship from this perilous situation, but the current hurried us along in contact with the rocky shore, and the prospect was most alarming. On the outward bow was perceived a rugged and precipitous cliff, whose summit was hid in the fog, and the vessel's head was pointed towards the bottom of a small bay into which we were rapidly driving. There now seemed to be no probability of escaping shipwreck, being without wind and having the rudder in its present useless state."

At this moment, however, the ship again struck in passing over a ledge of rocks, and by a curious and lucky coincidence, the second shock had the effect of

[1819-

e

8

ir

u

aI

to

0

8U

th

801

pat

por

the

leal

Str

with

the

for

cam

skins

quen

were

order

[1819-

N.

whilst ascendy. More were ngness evinced ion, on account ich they would

e of Wales put the Atlantic to hat protracted hat Resolution he entrance to lying away, left e mercy of the v exist in that ape from shipby Franklin :---

view of a barren er the mastheads, k violently on a nd the ship's side were prepared to der and raised it e ship from this along in contact s most alarming. and precipitous the vessel's head l bay into which d to be no probawind and having

p again struck y a curious and d the effect of

1822.] THE SHIP ENTERS HUDSON'S STRAIT.

replacing the rudder, and rendering it again serviceable. A light breeze springing up at the same time, filled the sails, and they were thus enabled to draw gradually, but surely, away from the danger. The ship had, however, made but little progress before the current forced her in the direction of a large grounded iceberg, against the steep and rugged sides of which she was driven with such amazing rapidity and force, that they expected every moment to see the masts go by the board.

115

Fortunately this particular danger was also averted, and the ship again escaped destruction, but she was left in such a crippled and leaky condition that the crew were unable to keep her free of water by the pumps alone, and the officers and passengers were obliged, in order to keep her afloat, to bale the water out with buckets. On the morning of the 8th, the water had gained to such an extent, that upwards of five feet was reported in the hold. Luckily the carpenters were able to get at some of the damaged parts; these were temporarily patched up, and a sail being drawn underneath that portion of the injured part which could not be repaired, the influx of water was materially diminished, and the leaks eventually mastered.

On the evening of the 10th, the ship entered Hudson's Strait, and without any hindrance from ice-indeed without even seeing any-reached the Savage Islands the following day, where they remained for a few hours for the purpose of bartering with the Eskimos, who came down with their sledges and kayaks laden with skins and other products of the country. In consequence of the entire absence of ice in the strait, they were compelled to stretch over to the Labrador coast in order to replenish the ship with water. On the 19th

LIFE OF SIR JOHN FRANKLIN.

Digges Islands were passed, and on the 30th the Prince of Wales anchored off York Factory, where the members of the expedition landed. Here they obtained from the Hudson's Bay Company the use of one of their large transport boats, in order to enable them to continue their journey, for with the amount of stores, &c., they were compelled to take, the ordinary mode of travelling in cances was quite out of the question. They were also fortunate enough to secure the services of an experienced steeprsman; the remainder of the crew was composed of the men hired for the purpose at Stromness.

The boats in use by the Hudson's Bay Company for the transport of their goods on the rivers and lakes in their Territory, are called York boats. They were (and even are, for the same description of boat is in use in the present day) constructed as lightly as possible, with view to navigating shallow rivers, and were consequently of exceptionally light draft, barely drawing, when loaded with a heavy cargo of furs, more than about twelve inches of water. They were, and continue to be, extensively used in conveying the peltries and necessary stores from one trading post to another. They are about forty feet in length, sharp at both ends and very full amidships, requiring about nine or twelve men as, a crew. When the rapids are not too fierce, these boats when unloaded, can be dragged and pushed along with poles; but where the rapids are, from their velocity, impassable, the cargoes have to be landed, and, with the boats, "portaged" round the falls. This, with such unwieldy craft, is oftentimes excessively laborious." Going down stream, and also when on the lakes, they are propelled by oars; but when pursuing their course against the current, they are invariably tracked by the crew, who, walking

[1819-

b

01

jo

or

in

to

she

1822] ROUTE SELECTED FOR LAND JOURNEY.

along one bank of the stream, drag the boat after them. Although fitted with rudders, they are usually guided by a large steer-oar. I have been thus minute in describing these boats, for it was in one of them, that Franklin and his companions accomplished the greater part of their journey towards the Arctic Ocean.

117

It is almost needless to say that the members of the expedition were received with kindness and courtesy by the Hudson's Bay officials stationed at York Factory, who did all in their power, by communicating with their brother officers stationed at the various posts in that portion of the country through which Franklin must necessarily travel, to facilitate the despatch of the party, and to promote the success of the enterprise, besides assisting them with all the available means at their disposal.

The route selected by Franklin, after due consultation with the acknowledged authorities on the subject, was the one by the Great Slave Lake. By the adoption of this particular route, the expedition would pass several of the Hudson's Bay stations that had been established for the Collection of skins, &c., and they would thus be able to keep their communication open with the outer world, for a longer period than would otherwise be the case.

The necessary preparations for the journey having been completed, the expedition started from York Factory on the 9th of September 1819, and after a toilsome journey of nearly 700 miles, reached Cumberland House, on the Saskatchewan River, on the 23rd of the following month.¹

¹ For about 400 miles of this distance, namely, from York Factory to Norway House, aituated in the immediate neighbourhood of the shores of Lake Winnipeg, the writer of these pages has, quite

N. [1819-

oth the Prince here the memthey obtained use of one of enable them to t of stores, &c., mode of travelen. They were es of an expericrew was com-; Stromness.

Company for rs and lakes in They were (and at is in use in possible, with a re consequently ig, when loaded n about twelve ue to be, extennecessary stores They are about s and very full men as,a crew. boats when unong with poles; velocity, impas-, with the boats, 1 such unwieldy s. Going down are propelled by inst the current, w, who, walking

118 LIFE OF SIR JOHN FRANKLIN.

The voyage thus far was not altogether devoid of exciting incident or danger, for on the 2nd of October Franklin had a narrow escape of losing his life by drowning, having accidentally lost his footing whilst standing on a rock endeavouring to force the boat up a rapid; falling into the river, he was rapidly swept away in the swirling torrent. In consequence of the rocks being worn smooth by attrition, the result of the action of the water, his efforts to regain the bank were ineffectual, and he was carried down the stream for a considerable distance. Fortunately he succeeded, after a time, in arresting his progress by grasping the branch of a willow, and he was eventually rescued from his perilous and critical position by some of the Hudson's Bay people, who hurried to his assistance.

On arrival at Cumberland House, he found, to his great mortification, that the guides, hunters, interpreters,


recently, followed along the same road that was traversed by Franklin and his companions; tracking up the same rivers, paddling over the same lakes, breasting the same rapids, and transporting his light birch-bark cance and necessary impedimenta, along the same portages over which they transported their more cumbersome boat and heavier cargo. He can testify to the excellence of the sketches that were taken by some of the members of the expedition (one of which, Trout Falls, is here reproduced) of various parts of the route, and of the faithful accuracy of the description of the country through which they travelled. This description, written seventy years ago, is now so applicable to the country recently visited by the writer, that it might have been written yesterday! The running survey of the rivers ascended by the expedition was carried out by Lieutenant Franklin and his assistants, and remains unaltered and unchallenged on the maps of the present day.

It may be interesting to remark that at Norway House, the writer found a sundial in the exact position that Lieutenant Franklin had placed it in the garden of the Chief Factor at that post in 1819. On the leaden dial plate is engraved the initials J. H. F., which, it is asserted, was the work of Sir John Franklin's own hands, and there is no reason to doubt the accuracy of the assertion.

[1819-

1822.] PUSH ON[®]TO FORT CHIPEWYAN.

&c., whose services he hoped to obtain, were not to be had for any consideration. He, therefore, resolved to proceed at once to Fort Chipewyan, another Hudson's Bay post, situated on the shore of Lake Athabasca, where, he was informed, there would be no difficulty in obtaining the services of men who were intimately



THE EXPEDITION MAKING A PORTAGE ROUND TROUT FALLS.

acquainted with the nature and resources of the country lying to the northward of the Great Slave Lake.

In accordance with this resolution, leaving Dr. Richardson and Mr. Hood to pass the winter at Cumberland House, Franklin, accompanied by Mr. Back and Hepburn, started on the 18th January 1820, with a couple of dog-sledges, and with only fifteen days' provisions. Before leaving, Franklin had made the necessary arrangements for the Stromuess men, who did

[1819-

er devoid of ad of October his life by boting whilst the boat up apidly swept uence of the result of the e bank were stream for a ceeded, after g the branch hed from his he Hudson's

ound, to his interpreters,

sed by Franklin ddling over the orting his light e same portages loat and heavier sches that were of which, Trout ute, and of the through which ars ago, is now le writer, that g survey-of the by Lieutenant d unchallenged

buse, the writer t Franklin had at in 1819. On F., which, it is ands, and there

IFE OF SIR JOHN FRANKLIN.

not evince any inclination to accompany the expedition further, to return vid York Factory to England.

This trip to Fort Chipewyan was a bold undertaking on Franklin's part, for the time selected for making the journey was in the very depth of winter. The cold was intense, for we read that the mercury in their thermometers remained frozen during the entire journey! The privations endured may be imagined, when we read in the official narrative such sentences as the following :--"Provisions becoming scanty; dogs without food, except a little burnt leather."-" Night miserably cold; tea froze in the tin pots before we could drink it."

On the 1st February Carlton House was reached, and here they remained for the space of a week, to recruit their strength and to recover from the severities of the journey. They left again on the 8th, and after visiting a few Hudson's Bay posts that lay on their line of route, they eventually reached Fort Chipewyan, on Lake Athabasca, on the 26th March, having traversed a distance of 857 miles since parting from their companions at Cumberland House. Here they busily occupied themselves during the remainder of the winter and spring in making the necessary preparations for the continuance of the voyage.

Having been joined by Dr. Richardson and Mr. Hood, who had been left behind at Cumberland House for the purpose of bringing on the stores and provisions directly they could be transported after the rivers and lakes were open to navigation, the expedition took its departure from Fort Chipewyan on the 18th July, and proceeding down the Slave River, reached the waters of the Great Slave Lake; on the 29th they arrived at Fort Providence, a post situated at the north end of the lake.

[1819.

b

C

at

ac

ex Ei

dia

chi

pu

in

can

that

On

Rive

by a

had

hort

were

proce

long

in lat

seasor

[1819-

N.

he expedition gland. l undertaking or making the The cold was their thermoourney! The n we read in following :-out food, exserably cold; ink it."

reached, and k, to recruit erities of the ter visiting a ine of route, n, on Lake versed a discompanions cupied themnd spring in continuance

d Mr. Hood, ouse for the ions directly s and lakes ook its dea July, and he waters of ived at Fort of the lake.

LEAVE FORT PROVIDENCE.

1822.1

Their journey thus far had been chiefly remarkable for the number of rapids they encountered, and the numerous portages that had consequently to be made; and also, it should be recorded, for the sufferings they endured from the pertinacious attacks to which they were exposed from myriads of mosquitoes and sand-These pestilential insects were, during the flies, journey, a source of very serious annoyance to the

121

At Fort Providence their party was supplemented by the addition of a clerk belonging to the North-West Company, a Mr. Wentzel, who had placed his services at the disposal of Lieutenant Franklin; he was also accompanied by an interpreter and a hunter. expedition now consisted of Franklin and his five The European companions, twenty-six men, principally Canadian half-breed voyageurs, three women and as many The women were specially engaged for the purpose of making clothes and shoes for the men whilst

On the 2nd August they left Fort Providence in four cances, and steering to the northward, entered a country that had never previously been visited by Europeans. On the following day they reached the Yellow Knife River, where they were joined, as had been arranged, by a flotilla of seventeen canoes, containing Indians who had agreed to accompany them some distance to the horthward, and hunt for them during the time they were together. Leaving the Yellow Knife River, they proceeded by a chain of lakes, necessitating innumerable long and tedious portages, until Winter Lake, situated in latitude 64° 30', was reached on August 20th. season being well advanced, it was determined to con-The

LIFE OF-SIR JOHN FRANKLIN. [1819-

struct a house on the south-west side of this lake, to be called Fort Enterprise, in which to pass the winter. The distance travelled from Fort Chipewyan to this position was 553 miles.

It may be interesting to know that the united length of all the portages crossed by the expedition since leaving Fort Providence was twenty-one statute miles; over this distance everything, including canoes, had to be carried; and as each portage had to be traversed no less than seven times in order to transport their goods across, a distance of 150 miles had necessarily to be walked. Up to the period when the expedition went into winter quarters at Fort Enterprise, they had travelled a distance of over 1500 miles.

While some of the party were engaged in building the houses in which to pass the winter, others were employed on hunting-parties in order to procure game for their subsistence during the winter, and also for their requirements during the spring travelling. There was, fortunately, no lack of fresh meat, as large herds of reindeer were frequently found grazing along the shores of the lake. The officers during this time were, of course, well occupied, chiefly in the general superintendence of the work and in organising the hunting-parties, and also in the examination of the adjacent country, with a view of ascertaining the direction that would afford the best facilities for making good progress when the travelling season began. During one of these expeditions the Coppermine River was reached.

C

tl

al

ta

ha

of

m

off

on

to

thi

bla

foor

day

ship

ship

By the 15th September all parties had returned to Fort Enterprise, and the necessary preparations for passing the winter were made. On the 6th of the following month they moved into their houses. The

[1819-

f this lake, to ass the winter. van to this posi-

N. -

a united length on since leaving tiles; over this to be carried; I no less than goods across, to be walked. ant into winter ravelled a dis-

ed in building thers were emocure game for also for their g. There was, a herds of reing the shores of vere, of course, printendence of arties, and also ry, with a view afford the best the travelling apeditions the

d returned to eparations for 10 6th of the houses. The

18221 MR. BACK'S ARDUOUS JOURNEY.

one erected for the officers was a log building fifty feet long by twenty-four wide, divided into a large hall, three bedrooms, and a kitchen; this was occupied by Franklin and his companions. There was also another house constructed for the men, besides a storehouse in which the provisions were kept.

The winter was a long and cheerless one, and the privations they endured, cut off as they were from all, save their little community, were of no ordinary nature; extreme cold and a scarcity of provisions being the principal enemies they had to contend with, the reindeer having entirely deserted their neighbourhood shortly after the occupation of their winter quarters. Before the winter had actually set in, their store of provisions was so reduced that it became absolutely necessary to communicate with Fort Chipewyan in order to replenish their exhausted stock. For this purpose Mr. Back, always ready to proffer his services when any undertaking of a particularly arduous or dangerous character had to be performed, was despatched during the month of November. He returned on the 15th of March, having most satisfactorily executed the duty entrusted to him.

During the period of his absence, this intrepid young officer travelled a distance of more than 1100 miles on snowshoes, with the temperature frequently down to -40°, and on one occasion as low as -57°. All this time he had no covering at night but a single blanket and a deerskin, and he was sometimes without food of any description for two or three consecutive. days. This will perhaps give some idea of the hardships and sufferings endured by this gallant young midshipman during his long and arduous journey.

CHAPTER IX.

FRANKLIN'S FIRST LAND JOURNEY-(continued).

1819-1822.

C

8

8

8

C

W

C

m

g

d

to

er

jo

88

ox

1

one

sup

tha

the

"Oh, the long and dreary winter ! Oh, the cold and cruel winter ! Ever thicker, thicker, thicker, Froze the ice on lake and river : Ever deeper, deeper, deeper, Fell the snow o'er all the landscape, Fell the covering snow and drifted Through the forest, round the village. Hardly from the buried wigwam-Could the hunter force a passage : With his mittens and his snowshoes Vainly walked he through the forest, Sought for bird and beast, and found none, Saw no track of deer or rabbit. In the snow beheld no foot-prints In the ghastly gleaming forest."

LONGFELLOW.

Ar length, after endless troubles with the Indians and the half-breed voyageurs, the party, having been augmented by the addition of a couple of Eskimo interpreters, took its departure from Fort Enterprise on 14th June 1821, with two large cances and several sledges. The rate of progress, however, was not at first very rapid, for each man had to carry, or drag, 124

1821.] EMBARKED ON COPPERMINE RIVER.

(continued).

.

χe,

d none,

LONGFELLOW.

h the Indians y, having been ole of Eskimo ort Enterprise wes and several r, was not at sarry, or drag, a weight of 180 pounds, a serious obstacle to quick travelling.¹

195

Crossing various lakes that lay in their route, transporting their cances and stores over long stretches of barren land, and even sometimes over high and rugged hills, launching their cances again into the rivers, and shooting dangerous rapids, the expedition pushed onwards until it was fairly embarked on the turbid waters of the Coppermine River.

That their task was a difficult and a perilous one goes without saying, and we are not surprised to hear of the aufferings they endured from swollen knee and ankle joints, the result of continuous marching through soft snow, combined with a predisposition to scorbutic attacks; their shoes also were much torn by the ice and sharp-pointed stones over which they had to travel, causing their feet to be painfully lacerated, and they were also subjected to the almost unbearable and neverceasing persecutions of their relentless enemies, the mosquitoes. Still they pushed on uncomplainingly, regarding these torments as a necessary part of their daily routine, and determined, so far as in them lay, to carry out to the letter the particular object of the enterprise, namely, geographical research.

Fortunately, although the country through which they journeyed was barren and sterile in appearance, they saw, and succeeded in killing, many reindeer and muskoxen, and were thus able to eke out the somewhat scanty

¹ Prior to their departure, arrangements had been made with one of the Indian chiefs, named Akaitcho, for depositing a large supply of provisions at Fort Enterprise during their absence, so that on their return they would find a good store prepared for them, in the event of their having to pass another winter at the station.

LIFE OF SIR JOHN FRANKLIN.

stock of dried provisions with which they were furnished on leaving Fort Enterprise. The scenery along the banks of the Coppermine River was bold and rugged. Ranges of lofty hills were visible on either side, while broad valleys stretching between them, afforded excellent shelter and pasturage for the herds of reindeer that were constantly seen. On the 14th June a high hill was ascended, and their hearts beat with joyful expectation of future success, as they obtained their first view of the Arctic Ocean. Four days subsequently they had the extreme gratification of making their camp on the shore of the Hyperborean Sea, and had the satisfaction of feeling that they had almost reached the "Ultima Thule" of their journey.

They found the geographical position of the mouth of the Coppermine River to be somewhat different to that assigned to it by Hearne, but everything else agreed well with the account given by that traveller. The most conspicuous headland seen to the northward was named by Franklin Cape Hearne, as a just and deserving tribute to the memory of that persevering and energetic Hudson's Bay official. Ever mindful of old friends and patrons, a group of islands was named the Lawford Islands after the commander under whose auspices, in the old *Polyphemus*, Franklin had gained his first experience in the navy. Nor were Flinders and Buchan forgotten by their old friend, when considering the nomenclature of the newly-discovered land.

On June 21st the cances were launched on the Arctic Ocean, and their voyage to the eastward commenced. The coast along which they sailed in their small and frail barks was a sterile and inhospitable one; cliff succeeded cliff in tiresome and monotonous uniformity;

196

f

b, P al

P B

of

bj

IN. [1819-

were furnished hery along the ld and rugged, her side, while orded excellent reindeer that ne a high hill ith joyful exined their first isequently they their camp on had the satist reached the

the mouth of ferent to that g else agreed raveller. The northward was st and deservcing and enerof old friends i the Lawford e auspices, in his first expeand Buchan nsidering the

on the Arctic commenced. air small and ne; cliff sucuniformity;

ON THE ARCTIC OCEAN.


1822.]

the valleys that intervened being covered with the débris that fell from the cliffs, to the exclusion of any kind of herbage. Occasionally their progress was temporarily impeded by ice, whilst a strong ice-blink was invariably seen to seaward.

It must not be forgotten that the expedition was navigating a rock-bound coast, fringed with heavy masses of solid ice, that rose and fell with every motion of a rough and tempestuous sea, threatening momentarily to crush the light frail canoes, fit only for river or lake navigation, in which Franklin and his party were embarked. This voyage along the shores of the Arctic Sea, must always take rank as one of the most daring and hazardous exploits that has ever been accomplished in the interest of geographical research. Following all the tortuous sinuosities of the coast-line, and accurately delineating the northern shore of North America as they pushed onwards in an easterly direction, naming all the principal headlands, sounds, bays and islands 1 that were discovered, the expedition reached a point on the 18th August in latitude 68° 19' N. and longitude 110° 5' W. on the coast of North America, whence Franklin reluctantly came to the conclusion that they had reached the end of their journey, and must return from the interesting work on which they were engaged,

¹ It is somewhat significant that a small group of islands discovered by Franklin at this period in the Arctio Sea received the name of the Porden Islands. Miss Eleanor Anne Porden was the daughter of an eminent architect. As a young girl she developed a talent for poetry, and on the despatch of the expedition commanded by Captain Buchan in 1818 she wrote a short sonnet on it. This was the means of an introduction to Franklin, who must have been so impressed by the charms of the young poetess, that he not only named these islands after her, but on his return to England he made her his wife.





LIFE OF SIR JOHN FRANKLIN.

and for the following reasons. In the first place, they had only three days' pemmican left, and the Canadian voyageurs had, consequently, manifested a very decided reluctance to continue the work of exploration, believing, and not unnaturally, that great difficulty would be experienced at that late season of the year in replenishing their fast diminishing store of provisions. In the second place, the gales of wind which were so prevalent, were, they thought, sure indications of the break-up of the travelling season, and therefore that in itself appeared sufficient reason for them to be thinking of wending their way in a southerly direction. The absence of all traces of Eskimos, from whom they had calculated upon obtaining supplies of food, was also discouraging, while the amount of time that had already been occupied in exploring the various bays and sounds that lay in their route was so great, that it entirely precluded all hope of reaching; Repulse Bay before the arrival of winter, a hope they had always cherished might be realised.

Although on the chart the position reached by the expedition, which was very appropriately named Point Turnagain, was only six and a half degrees of longitude to the eastward of the mouth of the Coppermine River, so tortuous and winding was the contour of the newlydiscovered coast, that they were actually obliged to sail and paddle in their canoes a distance of 555 geographical miles in order to accomplish the journey; this would be about equal to the direct distance between the Coppermine River and Repulse Bay. It was therefore obvious that the only prudent course that could be pursued, was to return as soon as possible in order to reach the Indians, who had been directed to procure a

[1819.

d

b

81

de

hs

ha

in

the

ret

mi

Sou

hø

For

thr

WOU

Poir

the ,

were

of w

this

 \mathbf{I}

LIN.

[1819.

first place, they d the Canadian a very decided ation, believing, would be exper in replenishisions. In the re so prevalent he break-up of itself appeared wending their e of all traces d upon obtaining, while the a occupied in that lay in precluded all the arrival of led might be

ached by the named Point s of longitude ermine River, of the newlybliged to sail 555 geograourney; this ance between It was therehat could be in order to to procure a

1822.7 THE RETURN JOURNEY BEGUN.

supply of provisions for the expedition, before the next winter should set in.

129

From their researches, up to this point, Franklin had arrived at the conclusion (subsequently proved to be a well-founded one) that a navigable passage for ships along the coast by which they had travelled was practicable; and although he was disappointed in not meeting his friend Captain Parry and his vessels, he felt convinced that they stood an excellent chance of satisfactorily clearing up the long unsolved problem of a north-west passage.

It is not in the scope of this work to enter into all the details connected with Franklin's remarkable journey, but the story could only be considered as half told, if an allusion to the return voyage was omitted. determination to return was, it may well be imagined, hailed with delight by the voyageurs, who for some days had manifested a growing spirit of insubordination, due in a measure to the serious apprehensions they felt for their safety if the voyage was continued. returning by the way they came, namely by the Coppermine River, Franklin determined to push up Arctic Sound, and thence proceed by way of a large river (which he named, after his young companion, Hood River), to Fort Enterprise, for he thought by so doing he would pass through a country in which the chances of obtaining game

would be greater than by adhering to the outward route. In accordance with this resolve, the expedition left Point Turnagain on the 22nd of August. At this time the ground was covered with snow and the pools of water were frozen, while other indications of the approach of winter were only too evident. Their provisions at this time were so reduced that they had to content

LIFE OF SIR JOHN FRANKLIN.

[1819-

8

ŧ

h

W

tl

in

tb

dc

ca

oci

ing

alv

we

riv

can

use

and

the

1

and

Rich

the ;

themselves with one meal a day, and this consisted of a small amount of dry and mouldy pemmican. On the 24th they succeeded in killing three very lean and scraggy deer; but beggars cannot afford to be choosers, and this addition to their larder was both welcome and acceptable, more especially as they had already consumed their last remaining meal of pemmican. On the following day, after an exciting run before a gale of wind, in which both cances nearly foundered, they left the sea, and entering the mouth of Hood's River, encamped that night as high as the first rapid.

Thus terminated their voyage on the Arctic Ocean, on which they had sailed over 650 geographical miles; but their troubles and their sufferings did not cease when they turned their backs upon the sea; indeed, they can barely be said to have commenced. Finding the cances too heavy and unwieldy for their mode of travelling, especially as the rapids were numerous and the portages long, two smaller boats were constructed out of the materials of the larger ones; having thus reduced their weights and discarded all unnecessary stores, books, &c., which were carefully deposited in a cache, they succeeded in making better progress. Ascertaining that Hood's River trended too much in a westerly direction, and being also somewhat difficult of navigation, they quitted its banks on the 3rd of September, and travelled as nearly as they could in a straight line towards their wished-for goal and haven, Fort Enterprise.

Henceforth the journey had to be performed almost entirely on foot over a stony and barren country, but they carried their cances with them in the event of having to cross any lakes or rivers that might lie in their route, or that flowed in the right direction. On

IN. [1819-

this consisted permican. On e very lean and to be choosers, both welcome ad already conpermican. On before a gale of adered, they left od's River, enpid.

Arctic Ocean, raphical miles; did not cease sa; indeed, they l. Finding the ir mode of tramerous and the nstructed out of ng thus reduced ry stores, books, cache, they sucscertaining that esterly direction, navigation, they ember, and traght line towards interprise.

erformed almost ren country, but in the event of hat might lie in t direction. On

1822.] DISTRESSING CONDITION OF THE PARTY. 131

the evening of the 4th their stock of provisions was exhausted. On the two following days a violent gale of wind was experienced, which necessitated a confinement to camp; as they had absolutely nothing to eat, and were even destitute of the means of making a fire, they remained in bed the whole time. The temperature at this time was as low as 20°, and they found their blankets quite insufficient to protect them against the cold. On the monotonic of the 7th, the wind having moderated slight anything being preferable to inactivity, the tents were struck and the march resumed. So violent, however, was the wind, that the men carrying the canoes were frequently blown down by its force; and on one of these occasions the largest of the two canoes was so injured as to be rendered utterly unserviceable. It was thought at the time that it had been purposely thrown down and damaged by those who had to carry it.

For some days all they had to subsist on was a lichen, called by the Canadians *tripe de roche*,¹ with perhaps an occasional partridge shot by the hunters. Their sufferings were great, for the temperature was very low, always below freezing-point, and they were frequently wet to their waists from having to ford the numerous rivers and swamps that lay in their path ; their remaining canoe was in such a leaky condition as to be practically useless. On the 10th they sighted a herd of musk-oxen, and were so fortunate as to succeed in killing one of these animals.

¹ Oalled by botanists Gyrophors, on account of its circular form, and the surface of the leaf being marked with curved lines. Dr. Richardson says—"We used it as an article of food, but not having the means of extracting the bitter principle from it, it proved nauseous to all, and noxious to several of the party, producing severe bowel complaints."

LIFE OF SIR JOHN FRANKLIN.

The event is thus alluded to in Franklin's narrative of the journey :---

- "About noon the weather cleared, and to our great joy we saw a herd of musk-oxen grazing in a valley below us. The party instantly halted, and the best hunters were sent out. They approached the animals with the utmost caution, no less than two hours being consumed before they got within gunshot. In the meantime we beheld, their proceedings with extreme anxiety, and many secret prayers were, doubtless, offered up for their success. At length they opened their fire, and we had the satisfaction of seeing one of the largest cows fall ; another was wounded, but escaped. This success infused spirit in our starving party. To skin and cut up the animal was the work of a few minutes. The contents of its stomach was devoured upon the spot, and the raw intestines, which were most attacked, were pronounced by the most delicate amongst us to be excellent. This was the sixth day since we. had had a good meal. The trips de roche, even where we got enough, only serving to allay the pange of hunger for a short time."

This providential supply of food revived their drooping spirits, but death stared them in the face in more ways than one, and Franklin himself had a narrow escape of his life, being capsized whilst attempting to cross a rapid in their crazy cance; his escape indeed was almost miraculous. By this accident he had the misfortune to lose his journal, and the numerous and valuable scientific observations he had made since the departure of the expedition from Fort Enterprise.

In order to lighten their burdens, everything but the clothes that were actually on their backs, their guns and ammunition, and the instruments necessary for determining their position, were abandoned, and rewards in money were offered to those who were successful in

182

[1819-

1822.] MISHAP TO DR. RICHARDSON.

nklin's narrative

[1819-

LIN.

o our great joy we ev below us. The ers were sent out. tmost caution, no re they got within r proceedings with rs were, doubtless, v opened their fire, of the largest cows This success infused cut up the animal ents of its stomach w intestines, which the most delicate sixth day since we. even where we got hunger for a short

vived their droopthe face in more lf had a narrow lst attempting to nis escape indeed dent he had the he numerous and 1 made since the Enterprise.

verything but the ks, their guns and cessary for deteri, and rewards in ere successful in

shooting game. On the 17th the pangs of hunger, we are told, were somewhat allayed by eating pieces of singed hide mixed with a little tripe de roche / On the following day they supped off tripe de roche, and on the next day had nothing at all !

On the 21st the remaining canoe was irreparably damaged, and was therefore abandoned as useless lumber. On the same day they picked up the horns and bones of a deer that had been devouned by wolves the previous year. These were made friable by burning, and with some old shoes was the only food they had that day. On the 25th they fortunately succeeded in shooting five small deer out of a herd; and, two days after, they were lucky enough to find the putrid carcase of a deer that had fallen into the cleft of a rock the previous spring. We are informed that the intestines of this animal, which had been scattered over the rock, were carefully scraped together by the more than half-famished men, and added to their meal. On the 29th September Dr. Richardson nearly lost his life whilst gallantly attempting to swim across the almost frozen Coppermine River, with the object of establishing communication with the opposite bank, in order that the remainder of the party might cross. He was hauled on shore in an almost lifeless condition, and being rolled up in blankets, was placed before a fire that had been kindled for the purpose. He gradually recovered consciousness, but his anxious attendants were horrified to find that his entire left side was deprived of feeling; this was due to the fact that, in their anxiety, they, had exposed him too suddenly to the heat. Perfect sensation did not return until the following spring. On the 1st of October the antlers and backbone of a

LIFE OF SIR JOHN FRANKLIN.

[1819-

deer killed the preceding year were found, and although they had been picked clean by the wolves and birds, the spinal marrow still remained, and this, though in a partially decomposed state, was regarded as a valuable prize by the starving party. The marrow was so acrid as to excoriate their lips and mouths. On the 4th of October affairs were so serious that Mr. Back, the most active and vigorous of the party, volunteeredto make his way as speedily as possible to Fort Enterprise, in order to give information regarding the helpless condition of his companions, and to send the chief Akaitcho and his Indians, whom he hoped and expected, to find at the fort, back to their succour and assistance. With this humane object in view he started off at once, accompanied by three of the most robust of the voyageurs. The remainder of the party plodded wearily after.

Mr. Hood at this time was excessively feeble, consequent on the severe bowel complaints which the tripe de roche never failed to give him. This diet was occasionally varied by old shoes and whatever scraps of leather could be obtained. Some of the men being even, if possible, in a worse state, and so weak as to be almost unable to proceed, it was decided that Dr. Richardson and Mr. Hood should remain behind to look after them, while Franklin, with the remainder of the party, should push on to Fort Enterprise, twenty-four miles distant, and endeavour to obtain relief. This was considered as the wisest disposition of the party that could be suggested, and was accordingly acted upon. The seaman Hepburn, with four Canadians, namely Michel, Belanger, Credit, and Vaillant, were left with Dr. Richardson, and they were soon after joined by another voyageur named

1822.] NO SUPPLIES AT FORT ENTERPRISE.

[1819-

IN.

i, and although lves and birds, d this, though regarded as a he marrow was ouths. On the that Mr. Back, ty, volunteered to Fort Enterding the helpto send the he hoped and their succour ect in view he ee of the most r of the party

y feeble, conseich the tripe de vas occasionally of leather could en, if possible, almost unable ichardson and k after them, e party, should miles distant, s considered as d be suggested, man Hepburn, langer, Credit, dson, and they yageur named

Perrault, who, starting with Franklin, found himself too weak to proceed, and therefore returned.

185

On the 11th October, Franklin, with his more than half-starved companions, after a long and painful journey of five days' duration, during which time the only food that passed their lips was some old shoe-leather and a little tripe de roche (for even the latter form of diet was scarce and not easily obtainable), reached Fort Enterprise, where they fully expected that their sufferings would end, and that they would be able to despatch relief to their more helpless comrades. Their feelings may be better imagined than described when, on their arrival, they found a perfectly deserted habitation-no traces of Akaitcho and the Indians they expected to find, and with whom they had arranged for supplies, and not a scrap of food to be found, not even a letter to inform. them of the whereabouts of the Indians. There was, however, a short, hurriedly written note left by Mr. Back, who had reached the house two days previously, informing them that he had started in search of the Indians, and in the event of his failing to find them, it was his intention to walk on to Fort Providence, whence, at any rate, he hoped he would be able to send help and succour to the remainder of the expedition; but a significant clause in the note added, that he much questioned whether he and his party, in their weak and debilitated state, would be able to accomplish the journey.

This was a terrible blow to Franklin and those with him, for they well knew that assistance, if it was to be obtained from Fort Providence, would be long in reaching them, and they were fully aware that immediate aid was absolutely necessary for their salvation. They were,

LIFE OF SIR JOHN FRANKLIN.

however, somewhat relieved by finding some old deerskins, which had been thrown away by them during the preceding winter, and which, with some old bones that were raked up from the dirt-heap, and the addition of a little *tripe de roche*, would serve to prolong existence for a few days. At this time the temperature was ranging from 15° to 20° below zero.

The condition of these poor fellows was now truly distressing. They were so weak and emaciated as to be unable to move except for a few yards at a time; they were afflicted with swellings in their joints, limbs, and other parts of their bodies; their eyeballs were dilated; they spoke with hollow sepulchral voices; and their mouths were raw and excoriated, the result of the fare on which they had subsisted. The story of the sufferings endured by this party is one of the most harrowing on record. It is impossible to imagine, much * less describe, the terrible hardships and privations they experienced, borne as they were with manly fortitude and Christian resignation.

On the 20th, as there were no signs of the approach of the Indians, from whom alone relief could be obtained, Franklin started with the intention of looking for them, taking with him two men. The other three were quite unable to move. On the following day he had the misfortune to break his snow-shoes, which necessitated his return to Fort Enterprise. The two men, however, went on by themselves in search of the Indians. The state of those left behind was now very deplorable. The little strength remaining to them was declining day by day; when once seated it was only by exerting the greatest effort they could rise; and then only with the assistance of one of their equally helpless companions.

136

ů

tl

ŧ١

88 of

sh

an

LIN.

g some old deerthem during the s old bones that the addition of prolong existence comperature was

[1819-

was now truly emaciated as to ards at a time; air joints, limbs, r eyeballs were ral voices; and he result of the he story of the e of the most imagine, much privations they nanly fortitude

the approach ald be obtained, oking for them, aree were quite the had the miseccessitated his men, however, Indians. The ary deplorable. a declining day y exerting the only with the s companions.

1822.]

MURDER AND CANNIBALISM.

Whilst in this wretched condition a herd of reindeer was suddenly seen one evening close to the house-

"The crescent moon, and crimson eve, Shone with a mingling light; The deer upon the grassy mead Were feeding full in sight;"

but, alas I they were too weak, poor fellows, even to attempt to shoot at them, and the animals were permitted to graze and pass on unmolested. The sufferings of Tantalus could not have been worse than those experienced by these starving men when they beheld plenty, which to them meant existence and life, at their door within gunshot range, without being able to avail themselves of the supply which had apparently been so providentially sent to them.

On the 29th Dr. Richardson and Hepburn suddenly and unexpectedly made their appearance, bringing with them a sad tale of woe and horror. Of the eight men who were left behind at the last encampment, these two were the sole survivors. Poor Hood had been foully murdered by the man Michel, who, a few days later, was shot in self-defence by Dr. Richardson. The remainder had died of cold and starvation. It was a terrible and a ghastly tale they had to narrate-a story of murder and cannibalism, combined with almost unheard-of sufferings. Although it was never properly proved, it is more than certain that the man Michel had taken the lives of two of his companions (Belanger and Perrault), and had satisfied his unnatural appetite by feasting on the bodies of his victims. He had then murdered poor Hood by shooting him through the head, while Dr. Richardson and Hepburn were absent from the camp gathering. tripe de roche. He subsequently conducted himself in

LIFE OF SIR JOHN FRANKLIN. [1819-

I

b

ta d

b

ei ti

p

n

p tl

oi tl

b

0

w

ha de

ti

m

be

of

m w

te

D

re

er

du

80

such a threatening and domineering manner, that, under the circumstances, the Doctor felt fully justified in depriving this monster in human form of life.

. This was the dreadful and mournful story they had to tell, and it was one that naturally produced a melancholy feeling of despondency in the minds of Franklin and . his party. They were all much shocked at beholding the emaciated and haggard appearance of the Doctor and his companion, who were, however, in no worse condition, if so bad, than they were themselves. Hepburn having had the good luck to shoot a partridge before reaching the post, it was held before the fire a few minutes, then divided into six equal portions and ravenously devoured. It was the first morsel of flesh that had passed their lips for thirty-one days! Although herds of reindeer were frequently seen in close proximity to their quarters, and were even fired at on several occasions, they never succeeded in killing one, and they were far too weak to go in pursuit.

On the evening of November 1st, one of their party, Peltier, succumbed to starvation, and he was followed the next evening by Semandré, another of the voyageurs. The united strength of the party was unequal to interring, or even removing, the corpses of their two companions, and the bodies had therefore to remain in the house, and in the same position in which the poor fellows had breathed their last. The party was now reduced to four, viz., Lieutenant Franklin, Dr. Richardson, Hepburn, and a Canadian, named Adam, all in a state of great extremity. As their strength declined, so their minds exhibited symptoms of weakness and decay, and they feared their intellects were going. But their deliverance was at hand. On the 7th November, when

RELIEVED BY THE INDIANS.

1822.]

N. [1819er, that, under

ustified in dee.

ry they had to da melancholy Franklin and beholding the Doctor and his orse condition, epburn having efore reaching minutes, then usly devoured. d passed their ds of reindeer their quarters, ms, they never far too weak

of their party, o was followed the voyageurs. inequal to intheir two comremain in the he poor fellows now reduced to hardson, Hepin a state of lined, so their and decay, and g. But their ovember, when

they had almost made up their minds that death must speedily release them from their terrible sufferings, three Indians unexpectedly made their appearance, having been despatched by Mr. Back, with all possible speed, to their succour. They brought with them some dried deer's meat and a few-tongues, which being placed before the famished party, it is needless to say, was eagerly and greedily devoured; but the feeling that they were saved, that deliverance from a long and painful death had actually arrived, acted with even more beneficial effects than the food that was thus providentially provided for them. It undoubtedly saved the life of Adam, whose death, prior to the arrival of relief, was momentarily expected. From this date their sufferings may be said to have terminated. The Indians not only procured game and fish, but watched over them with tender care, and ministered to their wants and comfort.

On the 16th November, their health and strength having been sufficiently resuscitated, they took their departure from Fort Enterprise. Their feelings on quitting this place, where they had experienced a degree of misery scarcely to be paralleled in history, must have been indescribable. Nothing could exceed the kindness of their attendant Indians, who prepared the encampments, obtained food, cooked it, and even fed them, while treating them at all times with the greatest tenderness and solicitude. At length, on the 11th December, the poor wayworn and suffering travellers reached Fort Providence, where they once again experienced the agreeable sensation of being in a comfortable dwelling and in the enjoyment of comparative luxury, so different to the miseries and hardships they had so

LIFE OF SIR JOHN FRANKLIN.

recently undergone. Four days only were spent at Fort Providence, and on the 18th they reached Moose Deer Island, where they had the happiness of meeting their companion Mr. Back, without whose energy and perseverance they must inevitably have perished.

The sufferings endured by this gallant young officer, during his long and arduous journey in search of assistance, were quite equal to those of the party he had left behind; they may perhaps be better imagined when it is stated that for many days he and his three men subsisted on an old pair of leather trousers, a gun-cover, and a pair of old shoes, with a little tripe de roche that they succeeded in scraping off the rocks! On the 16th October, twelve days after he had left Franklin and the remainder of the party, one of his three men died from starvation and exhaustion. This loss, very naturally, created a feeling of depression in the hearts of the survivors, but still they persevered, resolutely determined to push onwards, knowing that the lives of the party they had left behind, depended entirely on their exertions. On the 4th November they, fortunately, fell in with. a party of Indians, and were thus able to send help and succour to Franklin and his companions, as has already been stated, at a most critical moment. Having made the necessary arrangements for the despatch of further supplies, Back pushed on to Fort Providence, which he safely reached on the 21st of November. Here letters for the expedition were received, and among them was the welcome announcement of the promotion of their gallant leader to the well-carned rank of commander, and the advancement of Back and poor Hood to the equally well-deserved rank of lieutenant. Franklin's commission to a commander bears date January 1, 1821.

[1819-

1

8 V

t

8

le

iı

0

tl

c

[1819-

e spent at Fort ed Moose Deer meeting their orgy and perseed.

IN.

young officer, earch of assistrty he had left agined when it three men subs, a gun-cover. be de roche that On the 16th anklin and the men died from very naturally, rts of the surly determined s of the party on their exerely, fell in with send help and as has already Having made tch of further ence, which he Here letters

to the equally chin's commis-, 1821.

1822.]

The winter was passed by the members of the expedition at Moose Deer Island, and, under the circumstances, a very pleasant and happy one it was. Nothing could exceed the kindness and transfallity of "the Hudson's Bay officials stationed a that rat, and under their care Franklin and his company, granually recovered their usual health and strength. On the 26th May they left their hospitable quarters at throse Deer Island, and visiting Fort Chipewyan on their way, reached Norway House on the 4th July. Ten days later they arrived at York Factory, thus bringing to a conclusion their "long, fatiguing, and disastrous" wanderings in North America, in accomplishing which they had journeyed, by land and by water, a distance of 5550 geographical miles.

On their arrival in England Commander Franklin was immediately promoted by the Admiralty to the rank of captain, in recognition of his extraordinary and eventful journey, in the accomplishment of which he had displayed so much ability, courage, and energy. His captain's commission was dated November 822. He was, at about the same time, unanimously elected a Fellow of the Royal Society, for his great and invaluable exertions in the cause of geographical science, whilst conducting one of the most remarkable journeys that had ever been achieved. The history of it is of such thrilling interest that it is almost unnecessary to offer any apology for having referred to it at such length-at greater length, perhaps, than is warranted in a work professing to treat more of geography than of the personal incidents connected with the lives of those who, by their dogged perseverance and undaunted courage, have materially added to the greatness and



142

LIFE OF SIR JOHN FRANKLIN.

prosperity of our country. The detailed and official narrative, written by the leader of the expedition after his return, should be read by all who appreciate a truly heroic story, told in a modest and unassuming form. It cannot but fail to impress those who read it, with that strong and marked feeling of Christian reliance in an all-merciful Providence, that self-abnegation and devotion to those entrusted to his charge, and above all, that cheerful and reliant disposition which was so conspicuous in Franklin, and which stamped him as a born leader of men.

His companion and fellow-sufferer, Dr. Richardson, who was intimately acquainted with him, writes of his chief in the following terms :--

"Franklin had a cheerful buoyancy of mind, which, sustained by a religious principle of a depth known only to his most intimate friends, was not depressed in the most gloomy times."

Sir John Barrow also, in reference to this marvellous journey, writes :---

"It adds another to the many splendid records of enterprise, seal, and energy of our seamen of that cool and intrepid conduct which never forsakes them on occasions the most trying—that unshaken constancy and perseverance in situations the most arduous, the most distressing, and sometimes the most hopeless, that can befall human beings; and it furnishes a beautiful example of the triumph of mental and moral energy over mere brute strength, in the simple fact that out of fifteen individuals, inured from their birth to cold, fatigue, and hunger, no less than ten (native landsmen) were so subdued by the aggravation of those evils to which they had been habituated, as to give themselves up to indifference, insubordination, and despair, and finally to sink down and

[1819-

n

r:

Cf

o

n

re

to

de

yc

an

T

in

1822.] DESCRIPTION OF FRANKLIN.

die; whilst of five British seamen unaccustomed to the severity of the climate, and the hardships attending it, only die fell, and that one by the hands of an assassin."

In such a well-merited eulogy, every Englishman must heartily and cordially concur.

Immediately on his return to England, Franklin set to work to write an account of the expedition, which was published the following year. This narrative, supplemented as it was by a valuable appendix from the pen of Dr. Richardson, assisted very materially in increasing the slight knowledge possessed at that time of the geography, geology, and natural history of the northern portion of North America, and especially with regard to that great extent of coast-line, hitherto practically unknown, that is washed by the waters of the Polar Sea.

Franklin's personal appearance at this period is thus described by one of his relatives :--- "His features and expression were grave and mild, and very benignant; his build thoroughly that of a sailor; his stature rather below the middle height; his look very kind, and his manner very quiet, though not without a certain dignity, as of one accustomed to command others."

During the period he was employed in compiling the narrative of his adventurous journey, he was not, apparently, prevented from finding some little time to devote to his private affairs, and especially to cultivating and developing the friendship which he had formed with the young poetess (see note, page 127 ante), whose acquaintance he had made prior to his departure in 1818 in the *Trent*. So well did he press his suit that he succeeded in winning the young lady's affections, and on the 19th

[1819-

LIN.

led and official expedition after to appreciate a and unassuming ose who read it, hristian reliance abnegation and b, and above all, ich was so con-

r. Richardson, , writes of his

ind, which, susown only to his ie most gloomy

his marvellous

cords of enterat cool and inn occasions the perseverance in ing, and somen beings; and of mental and he simple fact r birth to cold, andsmen) were to which they to indifference, ink down and

LIFE OF SIR JOHN FRANKLIN. 👘 [1819.

of August 1823 Captain Franklin was married to Miss Eleanor Anne Porden. This lady, as has already been observed, possessed great poetic talent, and had published an epic poem in two volumes entitled "Cœur de Lion." She had also written a clever scientific poem

144



MRS. FRANKLIN. (From a painting in the possession of Rev. John Philip Gell.)

p

fa

called "The Veils," for which she received the unusual distinction (at least for an English lady) of being elected a member of the somewhat exclusive "Institut" of Paris ::

Shortly after her acquaintance with Captain Franklin had ripened into friendship, she wrote a little poem,

1822.] FRANKLIN'S MARRIAGE.

which was published over the nom de plume of "Greenstockings," in which, assuming the character of an Eskimo maiden, she implores the return of Franklin to the wild north-land she loves, where she has—

> "Gathered thee dainties most rare-The wild birds that soar, and the fish of the sea, The moose and the reindeer, the fox and the bear, In a snow-mantled grotto, I guard them for thee."

It is credibly reported that, prior to their marriage, a mutual agreement was made that, under no circumstances, was their union to preclude him from accepting any service, no matter how dangerous or perilous it might prove, that might be required of him. His country was to be his first love, and his wife must be prepared to allow him to go wherever duty and his country demanded. It is well known how well and faithfully the compact then entered upon was, in so short a time, to be put to the test and scrupulously adhered to.

On the 3rd June 1824 their only child, a daughter, was born, and was named after her mother. Mrs. Franklin's health from this time gradually declined, and when Franklin started on his next expedition, it was only too apparent he would never meet his accomplished wife in this world again.¹

¹ The parents of Mrs. Franklin died before they were married. She had an only sister married to Mr. Kay, whose daughter was Franklin's favourite niece. Her brother, his nephew, entered the navy, and subsequently served with Franklin in the *Rainloys*.

KLIN. [1819-

married to Miss has already been it, and had pubntitled "Cœur de r scientific poem



n Philip Gell.)

ived the unusual) of being elected e "Institut" of

Captain Franklin te a little poem,

CHAPTER X.

FRANKLIN'S SECOND OVERLAND JOURNEY.

1825-1828.

"Ours the wild life in tumult still, To range." — The Corsair.

WE will now turn to the expedition, under the command of Lieutenant Parry. He was despatched, it will be remembered, for the express purpose of attempting the accomplishment of the north-west passage, by sailing through Baffin's Bay and Lancaster Sound, Franklin having been directed to co-operate with him in the event of their meeting in the Arctic Seas. The ships selected for this service were the *Hecla* of 375 tons, and the *Griper* of 180 tons, the latter being commanded by Lieutenant Liddon. They were equipped and prepared under the direct supervision of Lieutenant Parry, who spared no trouble, or pains, in order to render them thoroughly efficient for the important service on which they were to be employed.

c

n

The expedition left England on the 11th of May 1819. On the 15th of June Cape Farewell, the southern extremity of Greenland, was sighted. The ships then sailed up Davis Strait, and entered Baffin's Bay, where they encountered much ice, and experienced great difficulty in forcing a passage through. At length, after much 146

LIEUT. PARRY'S EXPEDITION.

incessant labour, requiring constant and unceasing vigilance on the part of the officers, the ships entered Lancaster Sound on the 4th of August, sailing over the so-called Croker Mountains, which Captain Ross had, the previous year, hypsthetically placed across the entrance.¹ Propelled by a fresh and favourable breeze, the ships, sailing in a westerly direction without meeting with ice either of sufficient magnitude or quantity to impede their progress, entered a large strait, which was deservedly named after Sir John Barrow, the Secretary of the Admiralty, the indefatigable promoter and supporter of Arctic research. Hopes ran high as they proceeded, and some even flattered themselves that the north-west passage was almost an accomplished fact, but their joyful aspirations were soon to be abruptly and rudely shattered, for on reaching the neighbourhood of Leopold Island their progress was arrested by a large barrier of ice which stretched in a solid mass across the strait, and appeared to defy penetration. Being unable, therefore, to proceed any further in a westerly direction, Parry turned to the southward, and sailed up a large inlet which he named Prince Regent Inlet, when was observed for the first time "the curious phenomenon of the directive power of the needle becoming so weak as to be completely overcome by the attraction of the ship, so that the needle might now be said to point to the north pole of the ship." The fact being that they were

¹ When the truth connected with this discovery was made known in England, it gave rise to the following epigrammatic lines-

> "Old Sinhad tells us, he a whale had seen, So like the land, it seemed an island green; But Ross has told the converse of this tale, The land he saw was very like a whale /"

JOURNEY.

till. he Corsair.

der the command tched, it will be f attempting the ssage, by sailing Sound, Franklin with him in the Seas. The ships of 375 tons, and ig commanded by ped and prepared enant Parry, who r to render them ; service on which

11th of May 1819. he southern extreships then sailed a Bay, where they wed great difficulty ength, after much 1819.]

approaching the Magnetic Pole, and its influence on the needle was felt to such an extent, as to moder the compasses so sluggish as to be comparatively useless. In may be of interest here to remark that Sir James Ross, who ubsequently discovered the North Magnetic Pour was at that time serving as a midshipman on board the Hecla. Being again stopped by the ice, the ships returned to he northward to find, to their intense surprise and delight, that the barrier of ice in Barrow's Strait which had shortly before checked their progress had altogether disappeared, leaving a broad channel of open water to the westward, in the direction of which the ships were steered. Light and adverse winds and fogs, however, rendered their progress slow. On the 22nd of August they passed the mouth of what appeared to be a broad and extensive inlet to the northward, to which the name of Wellington Channel was given, and on the 3rd of September they had the extreme satisfaction of crossing the 110th meridian of west longitude, thus becoming entitled to the reward of £5000, granted by Parliament to any person, or ship, who should succeed in penetrating so far to the westward inside the Arctic circle (see page 80). A headland off Melville Island, off which they were at the time, was named Cape Bounty to commemorate the event.

Although they had thus succeeded with comparative ease in crossing the 110th meridian of longitude, they found the ice beyond of such a nature as to entirely preclude all possibility of further trance, and as the navigable season had come to the ships in a snug harboun on the hth coast of Mellle Island, which he name that the trance, and as position of

t] D

at to

influence on the monder the comuseless. Longay ames Ross, who. tic Poll was ab and the Hecla. ips returned to e surprise and w's Strait which s had altogether f open water to the ships were fogs, however, 22nd of August o be a broad and ch the name of the 3rd of Seph of crossing the ecoming entitled rliament to any enetrating so far e (see page 8o). which they were o commemorate

ith comparative longitude, they e as to entirely nce, and as the , Parry secured th coast of Melarbour. Before, in a position of

1828.] PARRY'S WINTER QUARTERS.

absolute security, it was found necessary to cut a channel in the ice more than two miles in length, through which the ships were dragged into their winter quarters, an occupation that occupied the crews the greater part of three days.

Owing to the care and ingenuity of Lieutenant Parry, the winter passed pleasantly and happily. Theatrical entertainments were instituted, plays were written and acted, and a newspaper, The North Georgian Gazette and Winter Chronicle, was periodically published. the spring, and before the ships were released from their icy bondage, Parry explored the country in the vicinity of their winter quarters, taking with him a light cart dragged by men, in which the provisions, tent, &c., were carried. He had not then commenced the system of sledging which he subsequently introduced, and which was afterwards brought to great perfection by Sir Leopold M'Clintock. Parry returned on the 15th of June, having travelled about 180 miles, at an average daily progress of about twelve-miles. It is a curious fact that more than thirty years after, the marks of the wheels of his cart were found by Lieutenant M'Clintock, as plain and distinct as if they had only then recently been made.

On the 1st of August the ice cleared away sufficiently to enable the ships to make a start, and every effort was made to push to the westward, but without success, their progress being effectively stopped by an interminable barrier of "thick-ribb'd ice." As the season was greatly advanced, and as the ships were not provisioned or prepared in any way for a second winter, Parry determined to relinquish further attempts at discovery, and announced his intention of returning to England, being satisfied with having accomplished

more than half the distance to Bering's Strait. In arriving at this conclusion, Parry acted with that judgment and prudence which, combined with daring and energy at the right moment, were the conspicuous characteristics of this accomplished and successful navigator. On the return of the expedition to England, Parry received his well-earned promotion to the rank of commander, and in the following February was unanimously elected a Fellow of the Royal Society.

Commander Parry was not the man to remain idle, or content with what had been achieved, when there was yet so much to be done, in the way of geographical exploration, so, immediately on his return, he advocated very strongly the desirability of prosecuting further search for a north-west passage, but, he contended, that the greatest chance of success would in his opinion be obtained by the despatch of an expedition through Hudson's Strait and Bay, and thence to skirt along the northern shore of the continent of America. So much confidence did the Admiralty repose, and very deservedly, in his opinion, and in his capacity as the leader of an expedition, that although his two ships, the Hecla and Griper, were only paid off on the 21st of December 1820, Commander Parry was appointed on the 30th of the same month, to the command of an expedition consisting of the Fury and Hecla, with directions to carry out the search for a north-west passage through Hudson's Strait and by Repulse Bay. Lieutenant Lyón was appointed to the command of the Griper.

Franklin, it must be remembered, had not yet returned from his wonderfal land journey towards the shores of the Arctic Sea, and Parry hoped that he might possibly be afforded the opportunity of meeting his old

150

[1825-

c

p

T

H

1828.1 PARRY'S RETURN TO ENGLAND.

Strait. In arrivh that judgment ring and energy us characteristics vigator. On the Parry received his mmander, and in y elected a Fellow

to remain idle, or , when there was y of geographical turn, he advocated osecuting further e contended, that in his opinion be rpedition through to skirt along the merica. So much id very deservedly, s the leader of an ips, the Hecla and of December 1820, n the 30th of the pedition consisting tions to carry out through Hudson's itenant Lyon was per.

I, had not yet reurney towards the oped that he might of meeting his old friend, as he sailed along the northern coast of the American continent.

It is needless to enter into the details relative to this second expedition of Parry's. It was carried out with all the energy and ability for which that distinguished officer was so famed, but he had many difficulties to contend with, and although the expedition did not return to England until the autumn of 1823, the chief geographical result was the discovery of the Hecla and Fury Strait. Beyond this, the ships were unable to proceed, and Parry was reluctantly compelled to abandon all further attempts for the discovery of a navigable passage in that direction.

Immediately after his return to England he was attacked by a serious illness, and was for some time ina very precarious and critical condition. On his recovery, one of the first letters he wrote was to his old friend Franklin, in reply to a letter from that officer congratulating him on his safe return. It is inserted here to show how much he admired and appreciated the

STAMFORD HILL, October 23, 1823.

"My DEAR FRANKLIN,-I can sincerely assure you, that it was with no ordinary feeling of gratification, that I read your kind letter of congratulation on my return. Of the splendid achievements of yourself, and your brave companions in enterprise, I can hardly trust myself to speak, for I am apprehensive of not conveying what, indeed, can never be conveyed adequately in words, my unbounded admiration of what you have under the blessing of God, been enabled to perform, the manner in which you have performed it. To place you in the rank of travellers, above Park, and Hearne, and others, would, in my estimation, be nothing in

[1825-

LIN.

152

comparison of your party, my dear friend, we see so sublime an instance of Christian confidence in the Almighty, of the superiority of moral and religious energy over mere brute strength of body, that it is impossible to contemplate your sufferings and preservation, without a sensation of reverential awe! I have not yet seen your book, and have only read the Quarterly Review. Your letter was put into my hand at Shetland, and I need not be ashamed to say that I cried over it like a child. The tears I shed, however, were those of pride and pleasure-pride at being your fellow-countryman, brother officer, and friend; pleasure in seeing the virtues of the Christian adding their first and highest charm to the unconquerable perseverance and splendid talents of the officer and the man. I have a promise of your book this day from my brother-in-law, Mr. Martineau, with whom (surrounded by all my family) I am staying for a week at Stamford Hill. I cannot, at present, enter into any shop business-I mean geographical details; but I long very much to see the connection between our discoveries. Ours are small, for our success has been small on this occasion. Briefly (for the doctors insist upon it), the north-eastern portion of America consists of a singular peninsula, extending from Repulse Bay in 661° latitude to 693°, and resembling a bastion at the corner of a fort, the gorge of the bastion being three days of Esquimaux journey, across from Repulse Bay to Akkoolee, one of their settlements, or stations, in the opposite or Polar Sea ide.

"This great southern indentation corresponds, I imagine, with your route, which led you into 665". I think, in proceeding eastward, but I have really so vague an idea of your proceeding, geographically, that I can, at present, say very little to utify curiosity concerning the connection of our discover

"I shall have volumes to say, or write, to you hereafter, but do not be alarmed at the supposition of my expecting volumes from you in return.

"I shall only add that I am, my dear Franklin, your ever faithful and most sincerely admiring friend,

"W. E. PAREL"

[1825-

8

t

C

P

0

W

p

te

M

W

1828.] SECOND LAND JOURNEY PROJECTED.

Parry was, for his service while in command of this expedition, promoted to the rank of post-captain, his commission being ante-dated to the completion of his one year's service as a commander.

Although Captain Parry had failed on two occasions in his attempts to discover the long sought for passage, he was still fully persuaded not only of its existence, but of the feasibility of its discovery, by way of Lancaster Sound, and thence, either by Prince Regent Inlet to the southward, or by Barrow's Strait to the west. These views were fully laid before the Government, the members of which had such confidence in the judgment and ability of this distinguished officer, that they resolved, and without loss of time, to despatch another expedition, on the lines indicated by him, in quest of the north-west passage, and the entire conduct of it was, very properly, entrusted to Captain Parry. It would surely be a valuable aid and assistance to our existing geographical knowledge of the unexplored and unknown regions of the world, if the Government of the present day shared the same liberal and enlightened views, regarding research in high latitudes, as influenced those that procured, the despatch of Parry's third expedition in 1824.

In order that the search for the passage should he complete, and also to guard against failure as much as possible, it was resolved to send a second expedition to carry out exploration by land, along the northern shore of the North American coast. This was in accordance with a scheme submitted by Captain Franklin, who proposed that an expedition, on somewhat similar lines to his last one, should be sent to the mouth of the Mackenzie River; there the party were to divide, and while one portion of it was to proceed by sea along the

NKLIN. [1825-

and your party, my ice of Christian coniority of moral and h of body, that it is and preservation. I have not yet seen rterly Review. Your d, and I need not be child. The tears I l pleasure-pride at officer, and friend : ristian adding their lerable perseverance the man. I have a brother-in-law, Mr. ll my family) I am cannot, at present, eographical details; ection between our cess has been small s insist upon it), the of a singular peninlatitude to 692°, and ort, the gorge of the ourney, across from lements, or stations.

esponds, I imagine, 1. I think, in progue an idea of your at present, say very a connection of our

o you hereafter, but y expecting volumes

Franklin, your ever

"W. E. PAREX."

coast to the westward, the remainder would be detached and sent to the eastward, with directions to survey the coast as far as the Coppermine River, and so connect previous discoveries.

Nothing daunted by the terrible sufferings he had so recently experienced, Franklin sought for, and obtained, the supreme command of this expedition ; while his old friend and companion, Dr. Richardson, who had volunteered to accompany him, was selected to take charge of the exploration of that portion of the coast alluded to above, situated between the Mackenzie and Coppermine Rivers. Not content with the despatch of these two expeditions, orders were sent to Captain Beechey to proceed with H.M.S. Blossom 1 under his command to Kotzebue Inlet in Bering's Strait, with the object of meeting Captain Franklin, in the event of a successful termination to his journey, and to convey him and his party to Canton, or the Sandwich Islands, as might seem most advisable; or to carry out any other instructions that Captain Franklin might think proper to issue. Lieutenant Back was again associated with his old chief; and Mr. Kendall, Admiralty mate, who had recently served under Captain Lyon, in Parry's last expedition, formed one of the party.² Mr. Drummond, on the special recommendation of Professor Hooker, was also appointed in the capacity of assistant naturalist. All the details connected with the fitting out of the expedition, and even the particular route to be followed,

¹ The Blossom was at that time stationed in the Pacific, under the command of Captain Beechey, who served as first lieutenant under Franklin when that officer was in command of the *Trent* in \$258.

² Mr. Kendall subsequently married the favourite niece of Sir John Franklin, the daughter of Mrs. Franklin's only sister.

ANKLIN.

[1825er would be detached rections to survey the

liver, and so connect


sufferings he had so ht for, and obtained, dition ; while his old ison, who had voluncted to take charge the coast alluded to izie and Coppermine spatch of these two Captain Beechey to der his command to with the object of went of a successful convey him and his lands, as might seem y other instructions k proper to issue. iated with his old ty mate, who had on, in Parry's last Mr. Drummond, Professor Hooker, assistant naturalist. fitting out of the oute to be followed,

d in the Pacific, under rved as first lieutenant : command of the Trent

ourite niece of Sir John y sister.



SIR EDWARD PARRY AND SIR GEORGE BACK. (From an engraving of Stephen Pearce's picture of the Arctic Council in the possession of Col. John Barrow, by permission of Henry Graves & Co.)





DEATH OF MRS. FRANKLIN.

were left entirely to Captain Franklin, who personally superintended the equipment, and made the necessary arrangements with the Hudson's Bay Company's officials for the conveyance of his people, stores, and provisions to the Great Bear Lake. In accordance with his wishes three boats were specially constructed, combining lightness and portability with seaworthiness and stability, with a view of their easy transport over the numerous portages and various rapids that would be met with before reaching the Arctic Sea, on which it was intended they should be used. The largest of these boats was twenty-six feet long, and was capable of carrying eight people; the other two were each twenty-four feet in length, and would hold seven men.

These boats, with all the men and stores required for the expedition, were sent out by the annual Hudson's Bay ship sailing to York Factory in 1824, whence they were immediately despatched to the Great Bear Lake. The officers of the expedition did not leave England until February 16, 1825. They went out by way of New York, and travelling through the States and Canada, reached Fort Cumberland, on the Saskatchewan, on the 15th June. Before, however, this stage in their journey had been accomplished, Franklin, to his inexpressible sorrow, received the mournful intelligence of the death of his beloved wife, who had breathed her last, six short days only after her husband had bidden Wher forewell. This was a great blow to Captain Franklin, although he was not altogether unprepared for the distressing intelligence, for he was well aware of the delicate, not to say critical, state of Mrs. Franklin's health prior to his departure from England. She was out twenty-nine years of age when she passed away

156

Fort Cumberland was left the day after their arrival. Pushing rapidly on they overtook the boats and the remainder of the party that had travelled via York Factory, on June 29th, in the Methye River, arriving at Fort Chipewyan on the 15th of the following month. This post was left on the 25th, and four days afterwards the expedition reached Fort Resolution, the only establishment of any kind situated on Slave Lake. Here they remained for six days making the necessary arrangements with the Indians for the supply of provisions, &c., to last them during the forthcoming winter. Embarking in their cances on the 31st July, they crossed the lake and steered for the Mackenzie River. Hitherto they had been travelling along the same route that Franklin had adopted when journeying to Fort Enterprise in 1820, but after leaving Fort Resolution they inclined more to the westward, entering the Mackenzie River on the 2nd August. In a couple of days, they made such good progress that they arrived at Fort Simpson, the principal depôt of the Hudson's Bay Company in that locality. They left the next day and pushing onwards, obtained their first view of the Rocky Mountains, the general appearance of which much resembled, in Franklin's opinion, the east end of the island of Jamaica. The river was, in many places, over two miles in breadth, flowing smoothly, though swiftly, towards the sea. They were not troubled or inconvenienced by either rapids or their attendant portages-indeed, one is as a rule, the corollary of the other and they were therefore enabled to proceed with such rapidity that they reached the Hudson's Bay post at Fort Norman on August 7th.

As there yet remained a few weeks of the travelling

[1825-

sea th tin th ing pa M Be day to set dir pas sta des nor wit boa an j in c the and He of Mac chai visio

18

resp

volur ² T expec

KLIN. [1825.

fter their arrival. e boats and the welled via York River, arriving at following month. r days afterwards n, the only estabve Lake. Here g the necessary ie supply of prothcoming winter. 31st July, they Mackenzie River. g the same route rneying to Fort Fort Resolution atering the Maca couple of days, y arrived at Fort Hudson's Bay t the next day first view of the ce of which much east end of the in many places, moothly, though not troubled or r attendant porcorollary of the to proceed with dson's Bay post

of the travelling

1828.] EXPLORATION OF MACKENZIE RIVER.

157

season in which exploration could be carried out before the winter set in, Franklin determined to lose no time in prosecuting the work entrusted to him. He therefore, with this object in view, made the following arrangements, which were duly carried out by the parties concerned. Lieutenant Back, accompanied by Mr. Dease,1 was ordered to proceed at once to Great Bear Lake (a distance that would take him about four days to accomplish), on the banks of which he was to select the site for a house, and immediately to set the men to work on its construction. He was also directed to make all the necessary arrangements for passing as comfortable a winter as, under the circumstances, it was possible to do. Dr. Richardson was despatched, at his own special request, to explore the northern shore of Bear Lake; whilst Franklin himself, with Mr. Kendall as his companion, started in one of the boats, with a crew of six Englishmen, a native guide, and an Eskimo interpreter,² for the mouth of the Mackenzie, in order to endeavour to obtain information regarding the state and condition of the ice on the Arctic Sea, and their prospects of pushing on the following year. He was also desirous of ascertaining the general trend of the coast, east and west of the mouth of the Mackenzie River, and of satisfying himself as to the chance of their being able to obtain a supply of provisions along the coast.

The different parties separated to carry out their respective instructions on the 8th of August. Two days

¹ Mr. Dease was an officer of the Hudson's Bay Company who had volunteered for, and been attached to, the expedițion at the special request of Captain Franklin.

² This was Augustus, who was with Franklin in his previousexpedition to the Arctic Sea.

158

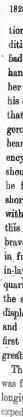
LIFE OF SIR JOHN FRANKLIN.

[1825-

subsequently Franklin reached Fort Good Hope, the most northern Hudson's Bay station in the territory, much pleased with the speed and general handiness of his English built boat, in which he had accomplished a distance of no less than 312 miles in about sixty hours; but this rapid travelling was in a great measure due to a fair wind and a swift current. Fort Good Hope was left the following day, and the sea was eventually reached on the 14th. Captain Franklin bears testimony to the general accuracy of Mackenzie's survey. Some of this traveller's positions were, It is true, found to be somewhat at variance with those determined by Franklin, but the differences in latitude and longitude were ascribed to the possibility of their having been laid down by magnetic bearings, and not by astronomical observations. Franklin pays a just and generous tribute to the energy, courage, and skill shown by Mackenzie during his arduous and trying journey. During their voyage down the river they met several parties of Indians, with all of whom they had friendly intercourse, and from whom they received small supplies of fresh provisions, although at first they were somewhat shy and suspicious at the unexpected approach and appearance of the white men.

The sea, to their great joy, was found to be entirely free of ice, while "seals and black and white whales were sporting on its waves." Altogether it was a sight that gladdened their hearts, as it gave rise to hopeful anticipations of ultimate success.

On reaching the coast a silk Union Jack, worked by the weak and feeble fingers of his sick wife, was unfurled. This flag was given to her husband, as he was on the point of leaving England, with strict injunc-



in the

and r

tion o blue i

count

KLIN.

[1825-

Good Hope, the in the territory, eral handiness of ad accomplished a bout sixty hours ; at measure due to Good Hope was eventually reached testimony to the y. Some of this ound to be somened by Franklin, tude were ascribed en laid down by nomical observanerous tribute to n by Mackenzie by. During their everal parties of endly intercourse, supplies of fresh re somewhat shy oach and appear-

nd to be entirely white whales were was a sight that to hopeful antici-

on Jack, worked is sick wife, was r husband, as he vith strict injunc-

1828.] HIS WIFE'S FLAG UNFURLED.

tions that it was not to be displayed until the expedition had reached the Polar Sea. When Franklin bade her farewell it was with the conviction that the hand of death was upon her, and that he should see her no more in this world; but obedient to the call of his country, and exhorted by her own earnest pleadings that he should proceed on the important, though dangerous, service for which he had been selected, with his heart overflowing with feelings of sorrow and despondency, he accepted the gift, assuring his wife that he should not fail to think of her when he planted it, as he felt sure he would, on the wild and inhospitable shores of the Arctic Sea. It must therefore have been with mingled feelings of joy and sorrow, that he saw this last souvenir of his dearly loved wife fluttering out bravely in the wind, in full view of the Polar Ocean, in fulfilment of his promise. In a letter to his sisterin-law, written shortly after his return to their winter quarters, Franklin, in alluding to his having mached the sea on the 16th of August, writes-" Here was first displayed the flag which my lamented Eleanor made, and you can imagine it was with heartfelt emotion I first saw it unfurled; but in a short time I derived great pleasure in looking at it."

The position of the mouth of the Mackenzie River was found to be in latitude $69^{\circ} 29'$ N., and $135^{\circ} 41'$ W. longitude. Depositing a record of the progress of the expedition thus far for the information of Captain Parry, in the event of that officer reaching the neighbourhood, and making is as conspicuous as possible by the erection of a long pole, to the top of which was holisted a <u>blue and reaf flag</u>, and having thoroughly explored the country in the vicinity of the mouth of the river, they

commenced the return journey, and without any event worthy of special record reached their winter quarters on the Great Bear Lake on the evening of the 5th of September. They found that Dr. Richardson had returned a few days before them, having made a successful survey of the lake to its north-east termination, where it is nearest to the Coppermine River.

Here at Fort Franklin, for so the post had been named in compliment to their leader during his temporary absence, the members of the expedition were for the first time united. They found the houses that had been erected for their accommodation by their comrade Mr. Back, both commodious and comfortable, and all that, under the circumstances, could be desired. The establishment consisted of three buildings, which were so constructed as to form the three sides of a square. The centre one was appropriated to the officers, one was allotted to the men as their quarters, and the other was used as a store and provision house. The number of persons to be accommodated in this establishment was no less than lifty, viz.-five officers (including Mr. Dease). nineteen seamen and marines, nine Canadians, and two Eskimos, the remainder being made up of Indians, men, women, and children, whose services were required for the purposes of hunting, fishing, and for the general supply of game and other provisions. The position of Fort Franklin was ascertained to be latitude 65° 11' 56", and longitude 123° 12' 44".

The winter passed pleasantly enough, and although the cold was great it was not insufferably so, the lowest recorded temperature being 49° below zero (Fahr.). The Indian hunters succeeded in procuring a fair amount of game and fish during the winter,

[1825.

brief Lieut coast of th Richa panio incluc of the Fort would establ the en his at 154 an on the winter dians, tain F Lion a

vithout any event ir winter quarters ing of the 5th of ichardson had remade a successful erfination, where

[1825-

KLIN.

st had been named ng his temporary tion were for the uses that had been heir comrade Mr. able, and all that, sired. The estabwhich were so conof a square. The officers, one was and the other was The number of ablishment was no uding Mr. Dease), anadians, and two p of Indians, men, were required for i for the general . The position of titude 65° 11' 56",

igh, and although ufferably so, the 49° below zero sded in procuring uring the winter,

1828.] PLANS FOR SUMMER CAMPAIGN.

although in February, in consequence of a temporary failure in obtaining supplies, they were necessarily reduced to every short allowance of provisions. The officers occupied their spare time in taking thermometrical, magnetic and atmospheric observations, besides others of a scientific nature. They likewise superintended the school that Franklin established during the winter months, as well as the strict observance of the regular routine that was wisely instituted. As another boat was consadered desirable, the carpenters were busily employed on the construction of one on somewhat similar lines to the Lion, the boat they had brought out from England with

them. This boat, when completed, was called the Reliduce. The arrangements for the summer campaign were briefly as follows :- Captain Franklin, accompanied by. Lieutenant Back, was to explore by boat along the north coast of North America to the westward of the mouth of the Mackenzie River, if possible to Icy Cape. Richardson, with Mr. Kendall as his colleague and com-Dr. panion, was to undertake the eastern line of exploration, including the examination of the coast from the mouth of the Mackenzie to the Coppermine River, returning to Fort Franklin before the winter set in. Mr. Dease would remain at Fort Franklin with directions to keep the establishment well stored with provisions for use during the ensuing winter, in the event of Franklin failing in his attempt to communicate with the Blossom (see page 154 anie). It was, therefore, necessary to make provision on the chance of the entire party having to pass another winter at the post. Fourteen men, including two Canadians, with Augustus the Eskimo interpreter, under Captain Franklin and Lieutenant Back, with the two boats Lion and Reliance, formed the western party; while ten

[1825

men, with the two smaller boats, the Dolphin and Union. under the command of Dr. Richardson and Mr. Kendall, were entrusted with the eastern line of exploration.

162

Everything being in readiness, a start was made on the 24th June. The two parties travelled in company down the Mackenzie River until the 3rd July, when they reached that part of the river where it bifurcated to the east and to the west, Franklin pursuing his course along the latter route, while Richardson proceeded by the former. They were all supplied with provisions to last an anticipated absence of one hundred days.

Franklin reached the coast on the 7th of July, and on the same day met a tribe of Eskimos numbering about three hundred. At first their intercourse was friendly enough ; but the cupidity of these savages being excited by the articles of, to them, priceless value that they saw, an attempt was made to pillage the boats, but this outrage was frustrated by the coolness and forbearance of Franklin and his men. It afterwards transpired that a massacre of the whole expedition had been arranged, and was only prevented by the vigilance and preparedness of the party. On arrival at the sea they were intensely mortified to find that their progress to the westward was checked by heavy masses of ice. These, however, in the course of four or five days, during which time the expedition was compelled to remain inactive, cleared away sufficiently to leave a passage along the coast, and so enabled them to push on. Gales. of wind and fogs were unfortunately very prevalent, and sadly interfered with their progress. The boats were also very roughly handled, and were frequently in danger of being crushed by the large fragments of ice with which they were constantly coming into con1828.

tact, consi stead circu oppor difficu beat i Their weste water of from a 'surv they p all bay or rem

They fogs, ar tion wa During expediti these o as well variation fall, and country studied, were add

Durin the perti toes were greatest o It is a sol the north

IN. [1825-

hin and Union, d Mr. Kendall, ploration.

t was made on ed in company rd July, when re it bifurcated uing his course a proceeded by h provisions to d days.

h of July, and nos numbering ntercourse was e savages being less value that age the boats, e coolness and . It afterwards expedition had by the vigilance l at the sea they progress to the of ice. These, e days, during lled to remain save a passage oush on. Gales very prevalent, 88. The boats were frequently re fragments of ming into con-

1828.] ONWARD, IN SPITE OF DIFFICULTIES.

163

tact, and which had the effect of causing them to leak , considerably. In spite of all these drawbacks, they steadily persevered, using oars and sail according to circumstances, watching and taking advantage of every opportunity for pushing onwards, battling against all difficulties, and striving to their utmost each day to beat the record of the last in the distance accomplished. Their general course was as nearly as possible in a westerly direction, along a low flat shelving coast, in water so shallow as to compel them to keep at a distance of from two to three miles from the shore. As accurate a survey of the coast as was practicable was made as they proceeded; it was, however, found to be devoid of all bays or harbours in which a ship could obtain shelter, or remain securely at anchor.

They were not infrequently detained by bad weather, fogs, and impenetrable ice, and on one occasion the detention was for no less a period than eight consciutive days. During these unavoidable stoppages the members of the expedition were not inactive, for they would seize on these opportunities to take astronomical observations, as well as those to determine the magnetic inclination, variation, and intensity, besides observations on the rise, fall, and direction of the tides. The geology of the country along which they travelled was also carefully studied, and many valuable specimens of natural history were added to their collection.

During all this time the torments they endured from the pertinacious attacks of countless swarms of musquitoes were indescribable; they were regarded as quite the greatest of the sufferings they were called upon to endure! It is a somewhat significant fact that a point of land on the north coast of America was, during the journey,

[1825-

18

q٦

th

pa

ne

w

re

 \mathbf{th}

th

in

Th

pa

20

un '

the

hav

dis

Cci

way

ıst

hav

grea

wer

the

part

of t

only

the

rupt

was

mad

geol

A

named Point Griffin by Captain Franklin, presumably after the lady who subsequently became his wife.

164

At length, on the 18th of August, having traced the coast westward, from the mouth of the Mackenzie River, for 374 miles, Captain Franklin very reluctantly came to the conclusion that further advance would be imprudent, taking into consideration the lateness of the season, and the self-evident fact that he had only traversed half the distance between the Mackenzie River and Icy Cape. Before he could hope to accomplish the remainder of the distance that intervened, winter would have set in, and the *Blossom* would, in consequence, have sailed to the southward. He therefore wisely decided to return. To the most extreme point seen to the westward he gave the name of Cape Beechey.

It is interesting to note here that the Blossom had successfully carried out her part of the programme, and was off Icy Cape during the middle of Aug_st. Thence Captain Beechey despatched one of his boats to the eastward, in the hope of meeting Franklin. This boat actually arrived on the 25th of August within 160 miles of the position reached by Franklin when he resolved to turn back a week before. It would not, however, have been possible for Franklin to have accomplished the distance that lay between them, before the Blossom's boat returned to the westward, so that had he persevered in hopes of meeting it, he and his party would in all probability have perished during the winter. It was therefore a wise and discreet resolve on Franklin's part to return. The extreme position reached was latitude 70° 26' N., and 148° 52' W. longitude. The return journey was very similar to the outward one, except that they suffered more from cold and less from mus-

1828.] RETURN OF THE TWO EXPEDITIONS.

quitoes! Through the friendly warning of the Eskimos, they were able to frustrate a plot to assassing to the whole party that had been laid by a tribe of a tile Indians near the mouth of the Mackenzie. This diabolical scheme was prevented by their taking a different route on their return to the one along which they had travelled on their outward journey. The Mackenzie was reached on the 30th August, and the expedition arrived, intact and in good health, at Fort Franklin on the 21st September. The total number of geographical miles travelled by the party since leaving Fort Franklin until their return was 2048, a third of which distance was through a perfectly unknown country.

They were much elated to find that the travellers to the eastward had also made a very successful journey, having succeeded in tracing no less than 863 miles of undiscovered coast-line situated between the Mackenzie and Coppermine Rivers; they returned to Fort Franklin by way of the Coppermine River, reaching that post on the ist September. Like the western party they reported having experienced strong gales of wind, and their progress was much hampered by ice, in which their boats were often seriously injured, heing frequently exposed to the risk of being crushed altogether. They met several parties of Eskimos, all of whom afforded convincing proofs of their dexterity in the art of pilfering, and it was only by the exercise of great tact and forbearance, on the part of Dr. Richardson and his people, that an open rupture was avoided. An accurate survey of the coast was made by Lieutenant Kendall, while Dr. Richardson made many valuable observations in connection with the geology and natural history of the country.

A large bay, discovered on the 22nd of July, was


LIN. [1825-

klin, presumably his wife.


aving traced the Mackenzie River, reluctantly came ce would be ima lateness of the hat he had only Mackenzie River to accomplish the hed, winter would in consequence, erefore wisely deme point seen to e Beechey.

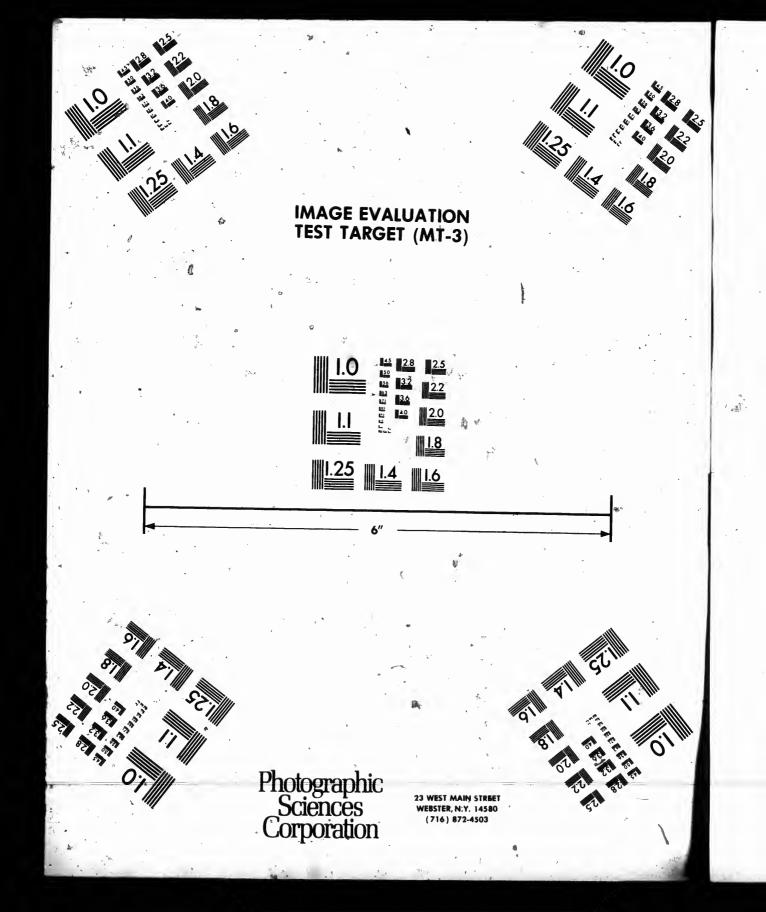
the Blossom had the programme, iddle of Aug_st. e of his boats to Franklin. This ugust within 160 ranklin when he It would not, howhave accomplished fore the Blossom's had he persevered arty would in all winter. It was n Franklin's part ched was latitude ude. The return ward one, except d less from mus-














"In bestowing the name of Franklin on this remarkable bay, I paid an appropriate compliment to the officer under whose orders and by whose arrangements the delineation of all that is known of the northern coast of the American continent has been effected; with the exception of the parts in the vicinity of Icy Cape discovered by Captain Beechev.

"It would not be proper, nor is it my intention, to descant on the professional merits of my superior officer; but after having served under Captain Franklin for nearly seven years in two successive voyages of discovery, I trust I may be allowed to say, that however high his brother officers may rate his courage and talents, either in the ordinary line of his professional duty, or in the field of discovery, the hold he acquires upon the affections of those under his command, by a continued series of the most conciliatory attentions to their feelings, and an uniform and unremitting regard to their best interests, is not less conspicuous. I feel that the sentiments of my friends and companions, Captain Back and Lieutenant Kendall, are in unison with my own, when I affirm, that gratitude and attachment to our late commanding officer will animate our breasts to the latest periods of our lives."

On August 4th, Wollaston Land was discovered to the northward, and the channel between it and the mainland was called Dolphin and Union Strait, after the two little boats in which they were embarked. On the 7th they had the extreme satisfaction of entering George 4th Coronation Gulf, and so connected their discoveries with those of Captain Franklin during his voyage in 1820—

"Thus," as Dr. Richardson writes, "completing a portion of the north-west passage for which the reward of £5000 was

166

[1825

NKLIN.

his name upon it, the the following eulod talented leader :----

[1825

n on this remarkable t to the officer under ints the delineation of ast of the American exception of the parts y Captain Beechey.

v intention, to descant ior officer; but after or nearly seven years y, I trust I may be brother officers may e ordinary line of his scovery, the hold he er his command, by a cy attentions to their g regard to their best l that the sentiments Back and Lieutenant when I affirm, that of our lives."

was discovered to etween it and the Union Strait, after ere embarked. On faction of entering so connected their ranklin during his

mpleting a portion of eward of £5000 was

1828.] DR. RICHARDSON'S SUCCESSFUL JOURNEY. 167

established by His Majesty's Order in Council; but as it was not contemplated in framing the order that the discovery should be made from west to east, and in vessels so small as the *Dolphin* and *Union*, we could not lay claim to the pecuniary reward."

The successful issue of their voyage enabled them to return by a shorter and a better route than that adopted for the outward journey. On the following day the mouth of the Coppermine River was reached, and after proceeding up it for some miles, the boats and everything that was not absolutely necessary to be transported, were abandoned, and the journey commenced on those same barren lands, over which Franklin and his party had toiled and endured such sufferings during the previous expedition, but this time under more favourable conditions; the load carried by each man was 72 lbs. Without any further event worth recording, the party reached Great Bear Lake on the 18th of August, and on the 1st of September arrived at Fort Franklin, having accomplished a wonderfully successful journey, during which they traversed a distance, by land and by. boat, of 1980 geographical miles, of which 1015 were new discoveries. Immediately on his return to Fort Franklin, Dr. Richardson started off to prosecute his geological and natural history researches in the neighbourhood of the Great Slave Lake, where he passed the following winter.

Franklin and his people were, of course; compelled to spend another winter at Fort Franklin; but having a plentiful supply of provisions and other necessaries, and also plenty of work to do in the way of plotting the charts connected with their discoveries, and airranging their scientific observations, it passed quickly and

[1827.

pleasantly enough, in spite of the temperature falling during the month of February to 58° below zero, the lowest that any of the party had hitherto experienced. By a packet of letters which was conveyed to them by an Indian messenger during the winter, they were all much pleased and gratified to find that their popular companion, Lieutenant Back, had been promoted to the rank of commander.

On the 20th February 1827, Captain Franklin being desirous of reaching England as speedily as possible, left the Fort, in company with five men, leaving instructions for Captain Back to proceed to York Factory with the remainder of the party as soon as the ice should break up; thence they were to sail for England in the Hudson's Bay Company's ship, which it was anticipated would be leaving in the autumn. Franklin reached Fort Simpson on the 8th of March: here he remained a few days in order to rest and require the health of his dogs, and arrived at Fort Resolution, on the Great Slave Lake, on the 26th. The return to this neighbourhood must have brought vividly to Franklin's mind the terrible sufferings and privations he had endured in that same locality only a few years previously. Fort Chipewyan was reached on the 12th of April, and here a stoppage of six weeks was made. This place was left on the 31st May, and on the 18th June, Franklin and his small party arrived at Cumberland House, where he had the inexpressible happiness of meeting with Dr. Richardson after a separation of eleven months. From him he learned that Mr. Drummond, the assistant naturalist, had been most indefatigable in collecting natural history specimens. He had travelled, with that object in view, as far as the Rocky Mountains, having been exposed



e temperature falling 5 58° below zero, the hitherto experienced. conveyed to them by winter, they were all d that their popular been promoted to the

ptain Franklin being eedily as possible, left , leaving instructions ork Factory with the the ice should break England in the Hudit was anticipated ranklin reached Fort re he remained a few e health of his dogs, he Great Slave Lake, neighbourhood must 's mind the terrible dured in that same y. Fort Chipewyan and here a stoppage was left on the 31st and his small party re he had the inex-Dr. Richardson after om him he learned naturalist, had been tural history specinat object in view, aving been exposed





1828.] HONOURS BESTOWED ON FRANKLIN.

during his wanderings to very great hardships and privations.

From Cumberland House, Franklin and Richardson travelled together to Montreal and New York, and arrived in England on the 26th September 1827, after an absence of two years and seven and a half months. Commander Back, with the remainder of the party, reached Portsmouth fourteen days later.

The geographical result of this expedition was the discovery and accurate delineation of over a thousand miles of the north coast of the American continent, hitherto absolutely unknown. The geological, magnetical, meteorological, topographical, and other scientific observations, made by the different members of the expedition, were of the greatest value and interest, more especially those relating to the Aurora Borealis. The important work performed by the members of the expedition was fully appreciated on their return to England, both by the Admiralty and the learned societies, who were unanimous in their acknowledgment of the value of the services rendered, and their appreciation of the skill and ability that had been displayed by officers and men in carrying them out.

France also, not to be behindhand in her admiration at the way in which the leader of the expedition had achieved such a signal geographical success, presented Captain Franklin, shortly after his return to England, with the Paris Geographical Society's gold medal, valued at 1200 france, for having made "the most important acquisition to geographical knowledge" during the year. On the 29th April 1829 Captain Franklin received the honour of knighthood; and on the following 1st of July the honorary degree of D.C.L. of Oxford was conferred

LIFE OF SIR JOHN FRANKLIN. [1828.

upon him, at the same time that a similar honour was bestowed on Sir Edward Parry.

These events are thus alluded to in the prize poem recited in the theatre at the Commemoration, on the occasion, by T. Legh Claughton-

"But fairer England greets the wanderer now, Unfading laurels shade her Parry's brow; And on the proud memorials of her fame Lives, linked with deathless glory, Franklin's name."

On the 5th November 1828 Franklin married Jane, second daughter of John Griffin, Esq., of Bedford Place, a lady of great culture and rare intellectual powers, and one who was in every way qualified to be the friend, adviser, and helpmate of a man of Sir John Franklin's energy and disposition. Her life and character as a woman and a wife are written on the pages of the history of our country.

RANKLIN. [1828.

a similar honour was

to in the prize poem mmemoration, on the

wanderer now, rry's brow ; her fame ory, Franklin's name."

ranklin married Jane, Esq., of Bedford Place, itellectual powers, and fied to be the friend, f Sir John Franklin's and character as a on the pages of the

CHAPTER XI.

PARRY'S THIRD EXPEDITION—HIS ATTEMPT TO REACH THE POLE—SIR JOHN ROSS—DISCOVERY OF MAGNETIC POLE—FRANKLIN IN THE MEDI-TERRANEAN—GOVERNMENT OF VAN DIEMEN'S LAND.

1824-1844.

"Where's the coward that would not dare To fight'for such a land !"-Marmion.

ALTHOUGH Captain Franklin had failed, through no want of energy or fault of his own, in the actual accomplishment of the north-west passage, he was fully impressed with its practicability, and openly maintained on his return his own views regarding the feasibility of its achievement in ships. But from his recent observations, especially those relative to the general drift of the ice in the Polar Sea and the prevailing winds that were experienced by his party during their sojourn in that locality, he was of opinion—an opinion that was not, however, shared by his distinguished brother officer, Captain Parry-that the attempt should be made from the westward through Bering's Strait, instead of from the East. Recent experience has proved that he was not far wrong in his conclusions, and the remarkable voyage made in 1850, and two following years, by Captain Collinson in the Enterprise proves in a great measure that his opinions

were formed on sound and well-considered principles, and, as such, were worthy of due consideration.

Parry's third expedition,¹ which had been, as will be remembered, directed to act in concert with Franklin, in the event of falling in with any of his party on their line of exploration, also unhappily ended in failure.

Sailing from England in the Hecla and Fury on the 19th May 1824, Parry, in consequence of unavoidable detentions in Baffin's Bay, caused by the unusual amount of ice that was collected there during that particular season, did not reach Lancaster Sound until the 10th of September. The season was then far advanced, and he found to his intense mortification that the young ice which was rapidly forming proved such an impediment to his advance, that he was reluctantly compelled to relinquish further attempts to push on, and was, therefore, obliged to seek winter quarters ; he eventually secured his two ships on the 27th September in a small harbour named Port Bowen, on the east side of Prince Regent Inlet. Here the winter was passed, and in the spring of 1825 sledging parties were despatched, which added largely to our geographical knowledge of those parts. On the 20th July the ships succeeded in breaking out of their winter quarters, and standing across to the west side of the inlet, pursued a southerly course. They were, however, almost immediately beset by the ice, in which they were drifted rapidly up the inlet. Being powerless to direct their course, the unfortunate Fury was after a time driven on shore, and completely wrecked. Her stores and provisions were landed at the scene of her disaster, which was named Fury Beach, while her officers and crew were received on board the 1 See p. 153, ante.

174

8

f

1844.] SCHEME FOR REACHING NORTH POLE.

RANKLIN.

[1824.

-considered principles, consideration.

h had been, as will be oncert with Franklin, of his party on their ended in failure.

lecla and Fury on the quence of unavoidable used by the unusual d there during that Lancaster Sound until son was then far adnse mortification that rming proved such an e was reluctantly comts to push on, and was, arters ; he eventually September in a small he east side of Prince vas passed, and in the ere despatched, which I knowledge of those succeeded in breaking tanding across to the utherly course. They y beset by the ice, in up the inlet. Being he unfortunate Fury ore, and completely ns were landed at the . named Fury Beach, received on board the

Hecla, for conveyance to England. They arrived at Sheerness in October, and the Hecla was shortly afterwards paid out of commission.

175

Parry was much disappointed at the unfortunate result of a voyage from which he had expected so much; but although it was not in his power to command success, yet no man ever deserved it more than Sir Edward. Parry, especially in Arctic enterprise. In concluding his account of the narrative of this voyage he writes—

"May it still fall to England's lot to accomplish this undertaking,¹ and may she ever continue to take the lead in enterprises intended to contribute to the advancement of science, and to promote, with her own, the welfare of mankind at large. Such enterprises, so disinterested as well as useful in their object, do honour to the country which undertakes them, even when they fail; they cannot but excite the admiration and respect of every liberal and cultivated mind, and the page of future history will undoubtedly record them, as in every way worthy of a powerful, virtuous, and enlightened nation,"

In less than two years after his return from this unsuccessful attempt to achieve the north-west passage by Prince Regent Inlet, the energetic Parry was again employed on Polar exploration, being entrusted with the command of an expedition that had for its object the discovery of the northern terrestrial pole of the earth.

This enterprise was in accordance with a scheme of his own, plans of which he had previously submitted for the consideration of the Admiralty. His idea was to proceed in a ship as far as Spitzbergen, whence, leaving the vessel securely established in some snug anchorage, a party with boats and sledges were to be despatched for the purpose of reaching the Pole. The *Hecla*, Parry's old ship, was selected for this service, and he was accom-

1 The north-west passage.

[1824-

panied by mapy old shipmates who had served with him on previous expeditions. They sailed from England on . the 3rd of April 1827, and after touching at Hammerfest, arrived off the coast of Spitzbergen about the middle of May; but it was not until nearly a month later, that they succeeded in finding a harbour in which the ship could be safely secured. All the necessary arrangements being completed, the exploring party, consisting of the two boats Enterprise and Endeavour. under the command respectively of Captain Parry and, Lieutenant James C. Ross, with a crew in each of two officers and twelve men, left the Hecla, and proceeded northwards. So long as the sea remained fairly open good progress was made, but when the ice was closely packed, and the boats, with all the necessary impedimenta, had to be dragged across the floes, the toilsome and irksome nature of the work began to tell upon The roughness of the ice added materially the men. to the arduous nature of their work, and their difficulties culminated when tit was discovered that a strong current was carrying them to the southward at a greater rate than they were advancing to the northward. ' Under these mortifying circumstances Parry, convinced of the futility of further peiseverance, decided to return, having reached the latitude of 82° 45', a higher northern position than had been attained by any previous navigator. The ship was reached in Treurenberg Bay on the 21st of August, the party having been absent sixty-one days. On the 28th the Hecla sailed for England, and, by a strange coincidence, Franklin arrived at Liverpool from his journey along the Arctic coast of America at the same time that Parry reached Inverness. These two gallant explorers arrived at the

RANKLIN.

[1824-

1844.]

had served with him led from England on. ouching at Hammeritzbergen about the intil nearly a month g a harbour in which All the necessary he exploring party, prise and Endeavour, f Captain Parry and, crew in each of two Hecla, and proceeded remained fairly open h the ice was closely he necessary impediie floes, the toilsome began to tell upon ice added materially ork, and their diff. discovered that a m to the southward vancing to the northircumstances Parry, er peiseverance, dee latitude of 82° 45', ad been attained by hip was reached in ust, the party having the 28th the Hecla e coincidence, Frankrney along the Arctic e that Parry reached lorers arrived at the

SIR JOHN ROSS'S VOYAGE.

Admiralty within ten minutes of each other, and great was the mutual surprise and joy of the two friends at such an unexpected meeting after so long a separation.

With the return of these two officers from their adventurons voyages in 1827, public interest in Arctic exploration appears generally to have languished. bably the supposed risk, combined with the cost connected with the equipment of these Arctic expeditions, were considered too great and serious to justify any further attempts being made, at the public expense, with the view of discovering either the Pole or the north-west passage. But although the Government of the day evinced a strong disinclination to prosecute further research in high northern latitudes, private enterprise, as will, we hope, always be the case, stepped in to attempt that which previous Government expeditions had failed to accomplish. In 1829, a small vessel, named the Victory,1 fitted out at the expense of Sir Felix Booth, sailed from England, under the command of Sir John Ross, with the object of discovering the north-west passage. With Captain Ross was associated his nephew, the gallant James Ross, who was the companion and colleague of Parry in his eventful voyage towards the North Pole in 1827.

Sailing up Lancaster Sound and Prince Regent Inlet without experiencing much difficulty from ice, the Victory was secured in winter quarters on the east coast of Felix Boothia. In the following spring, a sledge party, under the command of James Ross, succeeded in discovering

¹ The Victory was fitted with a small auxiliary engine, and with paddle-wheels, eight feet in diameter, so arranged that they could be lifted out of the water when under sail or in ice-encumbered seas. Steam, therefore, would only be of use in calm weather, and when the sea was free of isd.

[1824.

and reaching the position of the North Magnetic Pole. in latitude 70° 5' 17", and longitude 95° 46' 45" W., on the western coast of Boothia. For three long years the unfortunate Victory was inextricably frozen up in her first winter quarters, although every attempt was made "to release her. She was at length abandoned in 1832. and the party proceeded northwards down Prince Regent Inlet, in the hope of falling in with some stray whaler. Unsuccessful in their search for relief, they were com pelled to pass a fourth winter at Fury Beach, where the stores and provisions saved from the Fury when she was wrecked in 1825¹ materially aided in their support and sustenance. In the following year they were providentially rescued by a whaler in Lancaster Sound, which was reached by them in their boats ; they were eventually brought to England, where they were regarded as men risen from their graves, for hopes of their safety had almost been abandoned. It is a curious coincidence that the whaler that rescued Captain Ross and his men was the Isabella, the same ship that he commanded in 1818 when he made his first voyage to the Arctic regions.

Sir John Franklin, having enjoyed a well-deserved repose after his long and almost continuous service in the furtherance of Arctic exploration, was engaged all this time on duties, if not of the same arduous and perilous nature, of at any rate, great importance and responsibility. On the 23rd of August 1830 he was appointed to the command of the twenty-six gun frigate *Rainbow*, then fitting out at Portsmouth for service in the Mediterranean. This vessel had been paid off the previous year after a four years' commission on the East Indian and China station, under the command of Captain

1 See p. 174, ante.

ANKLIN.

[1824.

North Magnetic Pole, e 95° 46' 45" W., on three long years the oly frozen up in her ry attempt was made abandoned in 1832, down Prince Regent th some stray whaler. elief, they were com ury Beach, where the e Fury when she was in their support and they were providencaster Sound, which they were eventually ere regarded as men of their safety had rious coincidence that loss and his men was commanded in 1818

he Arctic regions. oved a well-deserved continuous service in tion, was engaged all e same arduous and reat importance and August 1830 he was wenty-six gun frigate mouth for service in ad been paid off the mmission on the East e command of Captain

1844.] SAILS FOR THE MEDITERRANEAN.

the Hon. H. J. Rous, who subsequently made a reputation for himself by the skilful and masterly way in which he succeeded in navigating the frigate Pique safely across the Atlantic, without a rudder and in an otherwise helpless condition. He is, however, perhaps better known from his long connection with the Jockey Club, where his good influence was felt funany years.

The Rainbow, being ready for sea, siled out of Portsmouth Harbour under double-reefed topsails on the 11th November 1830, and after touching at Plymouth, pro ceeded to her station. Mr. Kay, a nephew of Sir John Franklin, served in her as a lieutenant, and Owen Stanley, who became a skilful and accomplished surveyor, was a mate in the ship. Two days after leaving Plymouth, a little excitement was caused by sighting the wreck of a brig with only the stumps of her lower masts standing, rolling heavily in the long Atlantic Franklin at once bore down to her relief, with the object of succouring the crew, in the event of any of the unfortunate people being still in her. On approaching the wreck, they hailed to know if any one was on board, but as no reply was given, Franklin determined to satisfy himself by a nearer inspection, and took his ship so close that they actually came into collision, when the Rainbow received some slight injuries to her mizen chains and quarter gallery. They remained by the wreck for a couple of hours, repairing their own damages, and endeavouring to attract the attention of any one who might be on board, the state of the sea and weather rendering communication by boat impossible. Having satisfied themselves that the wreck had been abandoned, and that there was no possibility of saving life, the Rainbow proceeded on her course.

LIFE OF SIR JOHN FRANKLIN. [1824-

180

For a long time Franklin carried out the onerous duties of senior naval officer in Greece, and especially at Patras, during the disturbances in that country. During those troublous times he was frequently called upon to land his men for the purpose of preserving order and for the protection of the inhabitants; he had also to organise a defence against the rebellious irregular soldiery, whom he prevented, on more than one occasion, from pillaging and destroying the town. He likewise did good service in embarking refugees, and conveying them to places of safety. For his successful exertions in maintaining law and order, and generally for his efficient and important services during the War of Liberation, he was created by King Otho a Knight of the Redeemer of Greece.

On his return to Malta the *Rainbow* flew the flag, temporarily, of Rear-Admiral Briggs, who succeeded to the command of the Mediterranean station on the death of Admiral Hotham. The log of the *Rainbow* during her commission is replete with useful sailing directions, and other interesting hydrographical information.

That Sir John had the comfort and welfare of his men at heart is evident, for the name of his ship was proverbial on the station for the happiness and good feeling that prevailed on board. She was called the *Celestial Rainbow*, and the sailors used to allude to her as *Franklin's Paradise* / She returned to England in December 1833, and was paid out of commission at Portsmouth on the 8th of January following. In recognition of his services off Patras, Sir John Franklin, on his return to England, was made a Knight Commander of the Guelphic order of Hanover.

Before leaving the Mediterranean, he received the following letter from the Commander-in-Chief, Admiral

1844.] HIS VALUABLE SERVICES IN GREECE.

Sir H. Hotham, written a short time only before his death. It is dated on board the *Royal Alfred* at Malta, March 29, 1833. After acknowledging the receipt of Sir John Franklin's letter reporting proceedings, he writes—

"In the concluding operations of the service you have so long and so ably conducted in the Gulf of Patras and Lepanto, I have great satisfaction in repeating the approbation which I have already at different times expressed of your measures in the interests of Greece, and in the maintenance of the honour and character of the English nation and of H.M.'s Navy on that station; wherein you have entirely fulfilled my instructions and anticipated my wishes. I also take this opportunity of commending the judgment and forbearance which you have exhibited under circumstances of repeated opposition and provocation; and to your calm and steady conduct may be attributed the preservation of the town and inhabitants of Patras; the protection of commerce; and the advancement of the benevolent intentions of the Allied Sovereigns in favour of the Greek nation."

These were high encomiums from his Commander-in-Chief, and plainly show the great estimation in which Franklin was held by his superiors. A copy of this communication was forwarded to the Admiralty by Sir John, in an official letter dated June 18, 1834, written from 21 Bedford Place, in which he made an earnest appeal to be employed on futher active service.

Prior to leaving Patras, Sir John Franklin received the following letter from Mr. G. W. Crowe, the English Consul at that place :---

"BRITISH CONSULATE, PATRAS, 24th March 1833.

"MY DEAR SIR JOHN, --- While I beg leave to offer you my congratulations upon being at length released from the anxious and wearisome duty that has detained you before this town



[1824-

NKLIN.

l out the onerous e, and especially at t.t.country. During ntly called upon to rving order and for had also to organise ular soldiery, whom sion, from pillaging ise did good service ag them to places of in maintaining law sient and important ion, he was created emer of Greece.

nbow flew the flag, s, who succeeded to station on the death *Rainbow* during her ling directions, and prmation.

d welfare of his men of his ship was proess and good feeling called the *Celestial* ide to her as *Frank*ngland in December on at Portsmouth on a recognition of his iklin, on his return Commander of the

an, he received the er-in-Chief, Admiral

[1824-

for the last twelve months, I cannot refrain, at the same time, from expressing the regret I feel upon my own account in losing your society and that of your officers, which has so agreeably relieved a period that would otherwise have been of unmitigated annoyance and vexation.

"The humane object of your mission is now completely fulfilled. You have the satisfaction to witness the termination of the miseries of the inhabitants of this city, and of the misrule and violence that so long and heavily oppressed them violence restrained from the worst and grossest excesses only by your presence, being awed into respect by the dignified calm which you ever preserved under circumstances of great irritation.

"But for your forbearance the city, just rising from its ruins, had ceased to exist. You now see tranquillity and order restored to their homes, and a few days have been sufficient to reanimate the activity of commerce.

"Patras owes you a deep debt of gratitude, and I trust feels the obligation. For myself, I hope I need not assure you that I can never forget your unvarying kindness, and that I am sensible of the high value of the friendly and cordial regard with which you have continued to know me. For weeks together your ship afforded a home—a kind home—to my family, and the *Rainbow* will ever be remembered by them with the feelings which home excites."

These letters plainly show the high appreciation in which the services of Sir John Franklin, whilst in command of the *Rainbow*, were held by those who were perhaps the best qualified to judge.

It was, in all probability, in consequence of the aptitude displayed by Sir John Franklin in carrying out the delicate services, more or less of a diplomatic nature, that he was called upon to render on the coast of Greece, that induced the Government to offer him, shortly after his return from the Mediterranean, the Lieutenant-Governorship of Van Diemen's Land, in

1844.] GOVERNOR OF VAN DIEMEN'S LAND.

succession to Colonel Arthur. This he accepted, but it was on the express understanding that he might be allowed to resign his appointment in the event of war breaking out, and his being selected for a command.

Taking passage on board the ship Fairlie, and accompanied by Lady Franklin, his daughter, and niece,¹ the new Governor landed at Hobart Town in January 1837, when he immediately assumed the reins of Government, relieving Colonel Kenneth Snodgrass, who had been acting temporarily until his arrival. Ever mindful of the value and importance of hydrography, one of the first acts of the Lieutenant-Governor was to make a requisition to the Imperial Government for means to enable him to carry out a more perfect survey of the channels leading towards the anchorage at Hobart Town. This application was viewed with favour by the home authorities, and Lieutenant Burnett was appointed by the Admiralty to carry out this service under the directions of Sir John Franklin. The new Governor's attention was, for some time, much occupied by the presentation of various memorials from the settlers claiming grants of land, which, they averred, had been allotted to them without title-deeds or other documents by which their claims could be substantiated. All these had to be thoroughly sifted

in order that justice should be impartially administered. One of the most popular measures introduced by Sir John was the admission of the public to the debates of the Legislative Council. While interesting himself in the general well-being of the community at large, he also devoted much time and reflection to the welfare and discipling of the convicts on the island, for at that period

¹ Miss Sophia Cracroft, the constant companion and devoted friend of Lady Franklin.

KLIN. [1824-

in, at the same time, my own account in ficers, which has so otherwise have been

is now completely witness the terminathis city, and of the ily oppressed them crossest excesses only ect by the dignified rcumstances of great

rising from its ruins, uillity and order rehave been sufficient

ude, and I trust feels l not assure you that ness, and that I am y and cordial regard ow me. For weeks kind home—to my emembered by them

gh appreciation in ranklin, whilst in by those who were

onsequence of the anklin in carrying ass of a diplomatic ender on the coast nent to offer him, Mediterranean, the Diemen's Land, in

184

[1824-

a very large penal establishment existed in the neighbourhood of Hobart Town.

Shortly after he assumed office, Sir John Franklin, realising the want of sufficient means for educating the rising generation in the colony, made strenuous exertions to obtain from the Home Government a charter for the formation of a college on a large and liberal scale. In this he was supported by his Legislative Council, who voted the substantial sum of $f_{,2500}$ towards the institution. On the recommendation of the late Dr. Arnold, head-master of Rugby, who warmly espoused the cause, the Rev. J. P. Gell was sent out from England for the purpose of organising such an establishment as should meet the requirements of the colonists, and on the 7th of November 1840, with imposing ceremony, the foundation-stone of the proposed building was laid at New Norfolk by Sir John Franklin, in the presence of all the local officials and a large assemblage of the inhabitants. In consequence, however, of dissensions and disputes with the various religious denominations, and the selfish opposition of those who wished the college to be built in Hobart Town, instead of at New Norfolk, the Imperial Government withdrew its support, and the scheme fell through. Mr. Gell,¹ however, proceeded to establish a superior school in Hobart Town, on such a scale and system, that it would, he hoped, if properly supported, eventually develop into a college, and so be the means of giving a liberal education to the sons of colonists, and thus prepare them for entering the learned professions.

¹ Mr. Gell married Sir John Franklin's daughter by his first wife. She died in 1860. Mr. Gell was Vicar of St. John's, Notting Hill, from 1854 to 1878, when he was given the Rectory of Buxted in Sussex.

ANKLIN.

tisted in the neigh-

[1824-

Sir John Franklin, ns for educating the ade strenuous exerrnment a charter for rge and liberal scale. Legislative Council, f_{2500} towards the ion of the late Dr. warmly espoused the out from England an establishment as he colonists, and on imposing ceremony, posed building was n Franklin, in the d a large assemblage , however, of dissenreligious denominathose who wished t Town, instead of vernment withdrew hrough. Mr. Gell,¹ superior school in nd system, that it d, eventually develop of giving a liberal , and thus prepare sions.

aughter by his first wife. St. John's, Notting Hill, B Rectory of Buxted in

1844.] REFUSES INCREASE OF SALARY

So impressed was Sir John Franklin with the necessity of an institution of this description, that, before leaving the island, he presented a donation of £500 towards it, while Lady Franklin made the munificent gift of 400 acres of land which she had purchased, with a museum, which, under her direct auspices, had been established on it, in trust for the benefit of any collegiate institution that might be established with the approbation and sanction of the Bishop of the diocese. On an increase to the Lieutenant-Governor's salary being voted by the Colonial Legislature, Sir John, in fitting terms, declined to accept it during his tenure of office, but took pains to ensure the augmentation of it being secured for his Shortly after his arrival in the colony, he successor. founded a scientific society at Hobart Town, which is now called the Royal Society of Tasmania. The meetings were held at Government House, where the papers (which were afterwards printed at Sir John's expense) were read and discussed.

It was during Sir John's term of government that the island was visited by the ships of the Antarctic expedition under Sir James Ross, to which it will be desirable to make a brief allusion.

In 1838, at a meeting of the British Association in England, a resolution was passed to the effect that a representation should be made to the Government regarding the importance of despatching an expedition to the Antarctic Seas, for the purpose of carrying out synchronal magnetic observations in connection with other stations established in various parts of the world; also to endeavour to obtain observations in terrestrial magnetism in a high southern latitude, of which there had hitherto been a great deficiency—in fact, none at all of any value.

186

This representation, having received the approval and support of the learned societies, as well as that of the leading scientific authorities of the day, was favourably received by Her Majesty's Government, who seemed to be fully imbued with the opinion that practical navigation would undoubtedly derive important benefits from the results that would assuredly accrue. An expedition was, in consequence, ordered to be fitted out, and the command of it was entrusted to Captain James Ross. It consisted of the *Erebus*, an old bomb ship of 370 tons, and the *Terror*, of 340 tons.¹ The command of the latter vessel was given to Captain Crozier.

The Terror, it may be observed, had only the previous year, under the command of Captain Back, returned from an unsuccessful attempt to reach Repulse Bay. Her narrow escape from destruction by the ice in Hudson's Bay, and her subsequent marvellous passage across the Atlantic in an almost sinking condition, although of thrilling interest, need not here be repeated. The injuries she sustained were repaired, and when selected to form one of the ships in Ross's expedition she was in every way fitted for the hazardous service on which it was decided to employ her.

Captain Ross, in his sailing directions, was ordered to place himself in communication with Sir John Franklin on his arrival in Van Diemen's Land, while Sir John was, at the same time, instructed to render all the assistance in his power to Captain Ross, to select the most advantageous position for the erection of a magnetic observatory, and to prepare the necessary instruments.

¹ These two ships, it should be remarked, were the identical vessels that, subsequently, under the command of Sir John Franklin, comprised the ill-fated expedition that left England for the discovery of the north-west passage.

[1824-

11

0

er

S

ab

to

tic

de

A

CO1

Go

the

the

saf

the

the

hin

tim

the

erec

and

him

Wh

at I

Was

of t

he n

4 I

ficati

only

tunit

tribu

C

RANKLIN.

Crozier.

red the approval and s well as that of the b day, was favourably ument, who seemed to that practical navigaportant benefits from crue. An expedition e fitted out, and the Captain James Ross omb ship of 370 tons, The command of the

1824-

ad only the previous Back, returned from Repulse Bay. Her the ice in Hudson's s passage across the adition, although of repeated. The in-, and when selected upedition she was in service on which it

ions, was ordered to a Sir John Franklin and, while Sir John to render all the Ross, to select the section of a magnetic pessary instruments.

were the identical vessels Sir John Franklin, comigland for the discovery

1844.] PROMOTES ANTARCTIC EXPLORATION.

One of the principal objects of the expedition was to endeavour to determine, if possible, the position of the South Magnetic Pole.

187

The ships sailed from England in 1839, and were absent for a period of four years. It is not my object to record the doings of this most important expedition, the only one on a large scale that has ever been despatched from any country for exploration in the Antarctic Seas. It is simply alluded to here because of its connection with Sir John Franklin, who was Lieutenant-Governor of Van Diemen's Land, during the time that the vessels were engaged on this particular service, when they spent two winters at Hobart Town. It may be safely inferred that Sir John took the keenest interest in the ships, and did all in his power, not only to promote the scientific work of the expedition, but also exerted himself to the utmost in endeavouring to make the time pass pleasantly for the officers and men during their stay in Tasmania. The magnetic observatory was erected under the personal superintendence of Sir John, and many of the observations were actually taken by him, assisted by his son-in-law, the Rev. J. P. Gell. When the expedition sailed, after the first winter spent at Hobart Town, Franklin's nephew, Lieutenant Kay, was left behind in charge of this observatory.

Captain Ross, in his exceedingly interesting narrative of the expedition, thus alludes to the great assistance he received at the hands of the Governor :---

"If the deep-felt gratitude of thankful hearts be any gratification to our excellent friend Sir John Franklin, who not only evinced the most anxious desire, but sought every opportunity of promoting the objects of our enterprise, and contributing to the comfort and happiness of all embarked in it;

184

of

als

800

ord

we

wh

exp tha

esp

88

by

the

We

pra

pro

13

in

pat

his

. 4

Sir

with

of t

of G

sup (Lo

desp

A

[1824-

I am sure there is not an individual in either of our ships, who would not most heartily wish to express those sentiments towards him, and also to every member of his family, for their great kindness to us during our prolonged stay at Hobart Town."

Alluding to the excellent administrative qualities of Sir John Franklin, Captain Ross, in the same work, writes :---

"Under the wise and judicious government of Sir John Franklin, the revenue of the colony had so greatly increased, that although involved deeply in debt when he arrived in the country, by prudent and well-arranged measures the debt had been liquidated, and a superabundant income produced."

But it was in all probability due to the undoubted success he achieved whilst administering the government of Van Diemen's Land, that a bitter and vindictive feeling was raised against him in the hearts of some few of the colonial officials, who regarded with jealousy the increasing popularity of the Governor. This feeling found expression in attempts to place difficulties in his way while carrying out the duties that devolved on him in the proper administration of the government and commenced as early as 1841, when the Director of Public Works was dismissed from his office for the unsatisfactory way in which his duties were performed, combined with "an obstinacy of temper and a disposition to enter into long and unnecessary correspondence." In 1843 the police magistrate was suspended from his duties for incautious and partial administration of justice, for want of temper, and for various other complaints with which he was charged. This was done with and by the advice of the Executive Council.

RANKLIN.

I in either of our ships, express those sentiments per of his family, for their rolonged stay at Hobart

[1824

inistrative qualities of ss, in the same work.

covernment of Sir John had so greatly increased, ot when he arrived in the ed measures the debt had it income produced."

due to the undoubted stering the government ter and vindictive feelie hearts of some few rded with jealousy the vernor. This feeling o place difficulties in duties that devolved on of the government I, when the Director rom his office for the luties were performed, temper and a disposissary correspondence" as suspended from his ministration of justice, ious other complaints was done with and by iL

DISMISSES THE COLONIAL SECRETARY. 1844.]

These acts led to the appearance in the local press, of some very hostile criticisms of his government, and also of himself personally, in which Sir John was openly accused of resorting to all sorts of unscrupulous means in order to attain his own ends. These scurrilous attacks were believed to be inspired by the Colonial Secretary, who was accordingly called upon by Sir John for an 3 explanation, which was of so unsatisfactory a character that Sir John suspended him from his official duties.

189

This was, of course, a very strong measure to take, especially with an official holding such a high position as the Colonial Secretary, and could only be justified by extreme provocation. The charges brought against the Colonial Secretary by the Lieutenant-Governor were-

1. Assumption of undue influence.

2. His having threatened, and subsequently put in practice, a species of passive resistance, by not giving proper assistance in the transaction of official business.

3. Having neglected to take any notice of articles in a local newspaper (said to be established under his patronage) reflecting on Sir John and the members of his family.

4. The tone of his communication when charged by Sir John with these offences.

A long, and somewhat acrimonious, correspondence with the Home Government ensued with regard to this unfortunate affair, resulting eventually in the removal of the Colonial Secretary to a similar post at the Cape of Good Hope. Sir John's action in this matter was not supported by the Secretary of State for the Colonies (Lord Stanley), who informed the Governor in an official despatch that he "was not justified, on his own showing,

[1824-

Ш

F

b

01

C

is

m

nι

58

th

th

m

tir

m

501

to of

the

To

con

hir

thi

on sev

stig

-]

Sir

siti

in dismissing" his Colonial Secretary. He was further informed that this officer "retires from the situation has so long filled with his public and personal character unimpaired, and with his hold on the respect and confidence of Her Majesty's Government undiminimed."

This despatch was, practically, a censure on the Lieu. tenant-Governor, and it was a rebuke all the more keenly felt in consequence of its having been published without authority in the local press. On the 20th January 1843. Sir John wrote a masterly vindication of his conduct in reply to this despatch, concluding with a request that as he did not possess the confidence of Her Majesty's Government, so indispensable for his own honour and the due discharge of his functions, he hoped Lord Stanler would relieve him from his government as early as Sir John also addressed a confidential letter possible. to his lordship on the 26th July 1843, urging his reconsideration of the case, and hoping that he would give it his serious attention ; at the same time expostulating against the system of persecution to which he had been subjected in consequence of Lord Stanley's despatch, and the machinations of the late Colonial Secretary and his adherents in the colony.

In the following month he was suddenly relieved of his office as Lieutenant Occasion of Van Diemen's Land by Sir Eardley Wilmer, the same ship, that brought the announcement acquainting Sir John of his successor's nomination. He was therefore placed in an extremely embarrassing situation by the sudden advent of the new Governor, being in actual possession of Government House at the time; he was also naturally much annoyed at the want of courtesy that was thus shown him, as

FRANKLIN.

[1824-

1844.] ABLE VINDICATION OF HIS CONDUCT.

191

He was further etary. s from the situation he and personal character. n the respect and con nent undiminished." a censure on the Lieuuke all the more keenly been published without the 20th January 1843. ation of his conduct in ng with a request that lence of Her Majesty's r his own honour and s, he hoped Lord Stangovernment as early as ed a confidential letter y 1843, urging his reoing that he would give ime time expostulating to which he had been Stanley's despatch, and onial Secretary and his

as suddenly relieved of of Van Diemen's Lend wed, unexpectedly, on ship, that brought the ohn of his successor's blaced in an extremely iden.advent of the new ession of Government aturally much annoyed is thus shown him, is well as the great injustice that was done, in placing him in much a painful and humiliating position. He left Hobart Town in the same ship that took him out, the *Fairlie*, and reached England in May 1844, having been Governor of Van Diemen's Land for a period of over six and a half years.

That the views of the Secretary of State for the Colonies were not shared by the people of Hobart Town, is evident from the demonstrations of regret that were made by all classes at his departure, and from the numerous addresses, both public and private, expressing satisfaction at the way in which he had administered the government of the colony, and regret at his departure, that poured in upon him from all sections of the community. The feelings expressed by the colonists at that time were subsequently emphasised in a more practical manner some ten years later, by the substantial assistance sent to Lady Franklin, in the shape of a sum of \pounds 1700, to aid her efforts in endeavouring to discover the fate of her husband, and also by the fact of the erection, at the public expense, of a statue in his honour at Hobart Town.

Sir John Franklin, on his return to England, wrote a complete vindication of the way in which he had carried out the high and important duties that devolved upon him as Lieutenant-Governor of Van Diemen's Land, but this publication did not appear until after he had sailed on what proved to be his last voyage. In this article he severely criticises the action of Lord Stanley, whom he stignatises as "haughty and imperious."

In alluding to this painful incident in the career of Sir John Franklin, Sherard Osborn writes "" His sensitive and generous spirit chafed under the unmerited

LIFE OF SIR JOHN FRANKLIN. [1824-44.

G

I

Real

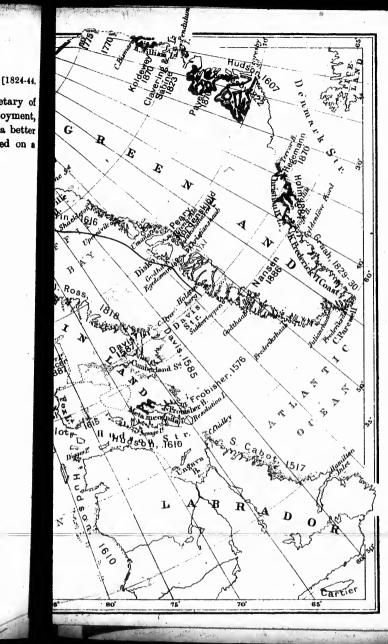
1

N

treatment he had experienced from the Secretary of State for the Colonies; and sick of civil employment, he naturally turned again to his profession as a better field for the ability and devotion he had wasted on a thankless office."

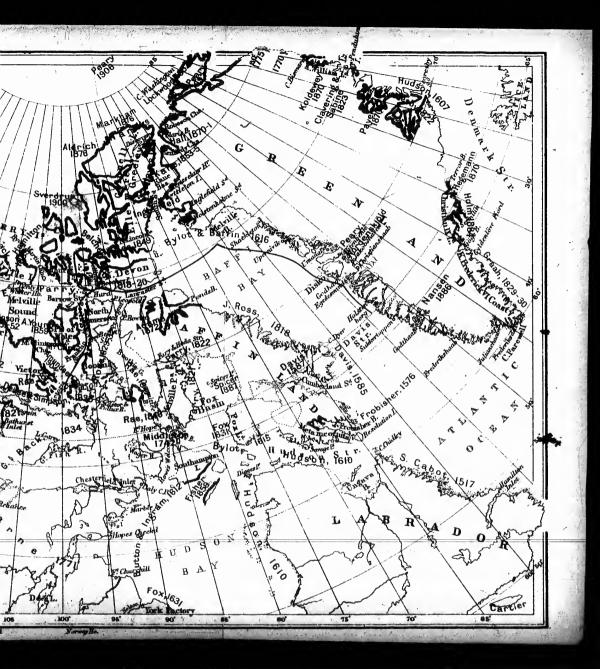
RANKLIN.


rom the Secretary of c of civil employment, profession as a better a he had wasted on a





and a good and a set of the ball of the set of





CHAPTER XII.

FRANKLIN'S LAST VOYAGE.

1845.

"We are well persuaded We carry not a heart with us from hence That grows not in fair consent with ours ; Nor leave not one behind, that doth not wish Success and conquest to attend on us."

-Henry V.

THE subject of Arctic exploration, more especially with regard to its relation to the discovery of a north-west passage, had been permitted to remain in abeyance by the Government for some years-in fact since the return of Sir Edward Parry from his unsuccessful attempt to reach the North Pole in 1827.

It is very true that the interest of the public in the far north was, for a short time, revived by the prolonged absence of the two Rosses, to which a brief allusion has been made in the preceding chapter, and a land expediion was despatched by Government, under the command of Captain Back, in 1833, for the purpose of seeking for hem. This officer was ordered to proceed by the Great ish River to the northern shore of Arotic America, hence he was to endeavour to reach the neighbourhood f Cape Garry, where, it was anticipated, intelligence of he missing expedition might be obtained, for it was

194

LIFE OF SIR JOHN FRANKLIN.

well known that Captain Ross in some measure relied for support, in case of undue absence, on the stores that were landed from the Fury when that vessel was unfortunately wrecked in 1823. The Rosses, as has already been narrated, were picked up and brought home by a whaler in 1833;¹ and this intelligence was communicated to Captain Back in a despatch that was forwarded by the Hudson's Bay Company, and which was handed to him before he was altogether out of reach The main object of the expedition having of letters. therefore been otherwise happily accomplished, Captain Back proceeded, in accordance with his instructions, to explore the Great Fish River to its mouth. This was successfully achieved, the expedition reaching, on the 16th August- 1834, its most northern point in King William Island. It returned to England the following year, when Captain Back's efforts in the furtherance of geographical and scientific research were acknowledged and appreciated in a fitting manner.

On the return of Captain Back, the Royal Geographical Society urged the Government to undertake the exploration of the North American coast between the Point Turnagain of Franklin and the position reached by Back to the eastward, maintaining that the successful performance of this exploration would, doubtless, result in the completion of the north-west passage.

The Government, fully endorsing these views, gave directions for the fitting out of the Terror, and selected Captain Back, who had but recently returned from his land journey, to the command. His orders were to proceed through Hudson's Strait to the Wager River or to Repulse Bay; thence he was to endeavour to pene-

1 See page 178.

184 tra exa of and 24t Stra help mon ceiv to E had, shor Tł more plora

by th naval of fu Mast of the done Thi covere

the di accord a pers ceeded a very have e great s of unp in a rig country

[1845.

KLIN.

[1845.

me measure relied nce, on the stores n that vessel was e Rosses, as has up and brought s intelligence was despatch that was npany, and which ether out of reach expedition having mplished, Captain his instructions, to mouth. This was reaching, on the m point in King and the following n the furtherance vere acknowledged

he Royal Geograto undertake the coast between the position reached ng that the sucwould, doubtless, vest passage.

these views, gave error, and selected returned from his s orders were to the Wager River ndeavour to pene

1845.7 INTEREST IN POLAR EXPLORATION.

2.

trate into Prince Regent Inlet, and make a thorough examination to the east and to the west, with the object of connecting his own discoveries with those of Ross and Franklin. The Terror sailed from England on the 24th of June 1836; she was beset by the ice in Hudson's Strait in the following September, in which she drifted helplessly, daily expecting destruction, for the ensuing ten When released, the ship was found to have remonths. ceived such injuries as to necessitate her immediate return to England, but she was in such a crippled state that she had, after a perilous and eventful voyage, to be run on shore on the west coast of Ireland to prevent her sinking.

The return of the Antarctic expedition in 1843 once more aroused public interest in matters connected with exploration in high latitudes, and this interest was kept alive by the writings and efforts of English men of science and naval officers, who urged the necessity of the continuance of further exploration. In the words of worthy old Master Purchas, who wrote 250 years ago, the discovery of the north-west passage was the only "thing yet undone wherebye a notable mind might be made famous."

This long sought for passage was at last to be discovered, and the "notable mind" that was to achieve the distinction which the solution of the problem would, according to Master Purchas, entitle him to, was no less a person than Sir John Franklin, who had already succeeded in mapping out, by actual personal exploration, a very large portion of the passage. He had, as we have endeavoured to trace, by patient perseverance, by great ability, onergy, and indomitable pluck, in spite of unparalleled difficulties and unprecedented sufferings, in a rigorous climate and in an inhospitable and barren country, succeeded in showing to the world at large,

[1845.

196

that there was no service which Englishmen were not capable of undertaking, and no hardships or privations that would make them waver or flinch in the performance of their duties and in carrying them out to a successful issue.

In fact, Sir John Franklin had, as we have already shown, written his name with no light or feeble hand in large and unmistakable characters along the entire face of our North Polar map, and he was, even at that time, the actual discoverer of all, but a very small portion that yet remained to be explored, of the long talked of, but yet undiscovered, north-west passage.

Our geographical knowledge of the hitherto almost mythical regions that centred at the northern apex of our globe was, in 1845, considering our ignorance at the beginning of the century, considerable. Parry had succeeded in pushing to the westward with his ships in a high latitude, through Lancaster Sound and Barrow's Strait, as far as the 114th meridian of west longitude, while the northern coast of North America had been thoroughly explored from Bering's Strait to the 94th meridian of west longitude. The discoveries therefore, eastward and westward, overlapped each other by twenty degrees of longitude.

To Franklin, it will be remembered, was due the exploration of the north coast of America from Cape Turnagain westward to Cape Beechey, a survey extending over forty degrees of longitude. Captain Beechey, it will also be remembered, explored from Bering's Strait to the eastward as far as Point Barrow, leaving only 160 miles undiscovered between his furthest eastward position and the most western one of Franklin's.

These two positions were, however, connected in 1837

LIN. [1845.

ishmen were not ips or privations the performance at to a successful


we have already or feeble hand along the entire ras, even at that ery small portion the long talked sage.

hitherto almost northern apex of ur ignorance at ble. Parry had with his ships ter Sound and neridian of west North America ering's Strait to The discoveries pped each other

d, was due the rica from Cape urvey extending ain Beechey, it Bering's Strait eaving only 160 ustward position

nected in 1837





1845.] RENEWAL OF AROTIC RESEARCH.

the second and

by Messrs. Dease and Simpson, two officers of the Hudson's Bay Company, who had been specially despatched for the purpose of completing this portion of the un-'surveyed coast-line. In the two following years they turned their attention to the eastward, and connected the coast-line between Cape Turnagain and Back's Great Fish River. They also explored the south coast of Wollaston or Victoria Land, as well as the southern shore of King William Island, from Cape Herschel to Point Booth. The extreme eastern position reached by these able and indefatigable explorers was the Castor and Pollux River. The entire North American coast line had thus been delineated. All therefore that remained to be discovered, in order to make the northwest passage un fait accompli, was the finding of a channel running in a north and south direction for a distance of a little under 300 miles, or about half the distance between John o' Groat's and the south coast of England. . That such a channel existed there was but little doubt, but whether it would be, when found, practicable for ship navigation, was a question yet to be solved. It is therefore not surprising that an attempt should be made to complete the discovery of the passage.

Sir John Barrow, who was at the time Secretary of the Admiralty, and who has so happily been termed the "father of modern Arctic discovery," we may be sure, was not idle. He was fully sensible of the necessity for a renewal of Arctic research, and he was as keen as ever in his advocacy regarding the importance of exploration in high latitudes. When a man like Sir John Barrow, who was prepared with a plan for the prosecution of the search for a north-west passage, and who was supported in his views by such authorities on Arctic matters as Sir

LIFE OF SIR JOHN FRANKLIN.

6 .

Francis Beaufort, Sir Roderick Murchison, Sir Edward Parry, Sir James Ross, Captain Sabine, and even Sir John Franklin himself (who had just returned from his administration of the government of Van Diemen's Land), advocated the resumption by England of Polar exploration, it is not to be wondered at that the earnest and logical pleadings of these great and eminent geographers met with a favourable response. An expedition was in consequence decided upon, and it was resolved that its main object was to be the forging of the last link that would connect the chain of previous discoveries, and so achieve the actual accomplishment of the north-west passage.

The decision was a popular one, not only in the country, but also in the naval service. The announcement was no sooner promulgated than hundreds of gallant hearts sent in their names as volunteers to accompany the expedition, and to serve in any capacity in the event of their services not being required in the particular rank they held in the navy. Candidates also for the post of leader were not wanting, but this post Sir John Franklin claimed as his special right, as being the senior Arctic officer alive in a position to assume it. " N8 service," he said, "is nearer to my heart, than the completion of the survey of the north coast of America, and the accomplishment of a north-west passage." Lord Haddington, the First Lord of the Admiralty, on being informed that Sir John was desirous of being appointed to the command, at once sent for him, and gladdened his heart by complying with his wishes; but thinking that Sir John might have become somewhat rusty in matters connected with his profession after his long sojourn on shore, and also perhaps wishing to afford

18 hi ev ke go foi lau bai six but am Fra The arra sude beer pedi conf astic T Terr vice Ross [^]haule they . seque ingen treatr Crozie exped Sir J old sh in the popula

[1845.

LIN. [1845.


son, Sir Edward e, and even Sir sturned from his Diemen's Land), f Polar explorathe earnest and eent geographers pedition was in resolved that its he last link that coveries, and so the north-west

y in the country, nouncement was gallant hearts accompany the y in the event the particular es also for the post Sir John eing the senior sume it. " Nő eart, than the st of America, vest passage." he Admiralty, irous of being for him, and is wishes; but ome somewhat ssion after his shing to afford

1845.] SIR JOHN CHOSEN AS LEADER.

him the opportunity of declining the command, in the event of his only having proffered his services from a keen sense of honour and duty, suggested that after the good and useful geographical work he had already performed, he might now deservedly rest on his well-earned laurels, and intimated that perhaps his age might be a bar to his being selected, as he was informed that he was sixty years of age. "No, my lord," was Franklin's ready but earnest response; "you have been misinformed-I am only fifty-nine !" This decided the question, and Franklin was accordingly appointed to the command. The selection of the leader having been satisfactorily arranged, Sir John drove home, and on his arrival, suddenly announced to his wife and niece that he had been offered, and had accepted, the command of the ex-He was wild with delight at the honour thus pedition. conferred upon him, and could hardly conceal his enthusiastic impatience to get away as speedily as possible.

The ships selected for the service were the Erebus and Terror. They had only recently returned from the ser-, vice on which they had been engaged under Sir James Ross in the Antarctic, but they had been completely over-⁴hauled and thoroughly repaired after the hard buffetings they had received from the southern ice, and were, in consequence, prepared in every way that human skill and ingenuity could devise, to undergo similar or even worse treatment from the ice floes of the north. Captain Crozier, who was second in command in the Antarctic expedition, was selected to act in a like capacity to Sir John, and was appointed to the command of his old ship the Terror, while Sir John flew his pendant in the Erebus. Commander James Fitzjames, an able, popular, and accomplished officer, was appointed to the



LIFE OF SIR JOHN FRANKLIN. [18

[1845.

Erebus as second in command under Franklin. As the principal object of the expedition was the advancement of science, the remainder of the officers were selected as being specially suited by their scientific acquirements,



CAPTAIN FITZJAMES.

professional knowledge, and robust and vigorous constitutions, for the service on which they were to be employed. Among those appointed was Dr. Goodsir, an eminent naturalist. The complement of each ship was sixty-seven officers and men, making a total of twenty-three officers

184 an we of and twe SCR in t the S was to t -N. 1 use and towa discr that accor certa follow "T

tion, f in En wester North work

All sailed and m to do issue, questic John

KLIN. [1845.

Franklin. As the the advancement s were selected as fic acquirements,



vigorous constitue to be employed. dsir, an eminent p was sixty-seven enty-three officers

1845.] FRANKLIN'S SAILING ORDERS.

and 111 men—in all, 134 souls. Stores and provisions were put on board the ships for an anticipated absence of three years. The vessels were also fitted with screws and auxiliary engines, capable of working up to about twenty horse-power. This was the first time that the screw, as a means of propulsion in ships, was ever used in the Arctic Seas, but it was, as may be imagined from the power provided, only to a very limited degree.

Sir John Franklin's orders were to the effect that he was to make the best of his way up Lancaster Sound to the neighbourhood of Cape Walker, in about 74° -N. latitude, and 98° W. longitude. Thence he was to use his utmost endeavours, by working to the southward and westward, to push on in as direct a line as possible towards Bering's Strait; but much was left to his own discretion, and he was to be guided by any circumstances that might incidentally arise. That these orders were in accordance with Franklin's own views and wishes is quite certain. Sherard Osborn, writing in 1859, makes the following remarks—

"That this southern course was that of Franklin's predilection, founded on his judgment and experience. There are many in England who can recollect him pointing on his chart to the western entrance of Simpson Strait, and the adjoining coast of North America, and saying, 'If I can but get down there, my work is done; thence it's plain sailing to the westward."

All the arrangements being completed, the expedition sailed from England on the 19th of May 1845, officers and men in the very best of spirits, and all fully resolved to do their utmost to bring the voyage to a successful issue, and so set at rest, and for ever, the long vexed question of the existence of a north-west passage. Sir John Franklin was specially careful to promote this

LIFE OF SIR JOHN FRANKLIN. [1845.

proper and commendable spirit evinced by those under his command. Shortly after their departure from England, he called all his officers together, and carefully explained to them the objects of the expedition, and his views as to the course that should be pursued in order to obtain the most successful results. He read out to them a portion of the instructions he had issued to the officers of the Trent, on his first Polar expedition, and pointed out to them the necessity of noting everything that occurred, no matter how trivial it might at the moment be considered, for future reference and study. He also informed them that their journals, remark books, sketches, &c., would be required of them on their return to England, for transmission to the Admiralty. As Captain Fitzjames, in a letter to his friend Mr. John Barrow¹ writes-

"He spoke delightfully of the zealous co-operation he expected from all, and his desire to do full justice to the exertions of each."

With such a pleasant and happy feeling, and such a perfect understanding, pervading the minds of Sir John and those under his command, it is not surprising that all were cheerful and enthusiastic regarding the ultimate success of the expedition.

We obtain a little insight into the friendly and harmonious feeling that existed among those on board the *Erebus*, and the manner in which their time was passed on the voyage to Greenland, from some charmingly written letters sent home by Fitzjames, which have been kindly placed at my disposal by his friend Mr. John Barrow. As these epistles contain many allu-

¹ The son of Sir John Barrow.

18 sig Fr nee the and ŝ wes his viâ exp also 66 ' six 1 spec north

Ör " P table,

Al

and s

"1 the ch that I convey we sa attend ness of

Age

"Sir even no think i full of

LIN. [1845.

by those under departure from er, and carefully bedition, and his ursued in order He read out to had issued to olar expedition, of noting everyvial it might at reference and their journals, equired of them smission to the a letter to his

co-operation he ll justice to the

ing, and such a ads of Sir John surprising that ng the ultimate

e friendly and those on board their time was n some charmtzjames, which l by his friend tain many allu-

1845.] EXTRACTS FROM FITZJAMES'S LETTERS.

sions to the esteem and respect in which Sir John Franklin was held by all on board, no apology is necessary for the insertion here of a few extracts from them, illustrative of the private character of Sir John and the happy feeling that reigned on board his ship.

205

So confident were they of accomplishing the northwest passage, that Fitzjames gave explicit directions for his letters to be sent to Petro-Paulowski in Kamchatka, vid St. Petersburg, in the event of no tidings of the expedition being received before the ensuing June. He also tells his friend, Mr. Barrow, to

"Write on speck to Panama and the Sandwich Islands every six months." "Have a letter waiting for me at Panama on speck next January." "Mind, I say we shall get through the north-west passage this year, and I shall land at Petro-Paulowski and shake you by the hand on the 22nd February 1846."

On the day they left Stromness, he says-

"We drank Lady Franklin's health at the old gentleman's table, and it being his daughter's birthday, hers too."

Alluding to Sir John, he writes :---

"I like a man who is in earnest. Sir John Franklin read the church service to-day and a sermon so very beautifully, that I defy any man not to feel the force of what he would convey. The first Sunday he read was a day or two before we sailed, when Lady Franklin, his daughter, and niece attended. Every one was struck with his extreme earnestness of manner, evidently proceeding from real conviction."

Again :---

"Sir John is delightful, active, and energetic, and evidently, even now, persevering. What he has been, we all know. I think it will turn out that he is in no ways altered. He is full of conversation and interesting anecdotes of his former

LIFE OF SIR JOHN FRANKLIN.

voyages. I would not lose him for the command of the expedition, for I have a real regard, I might say affection, for him, and believe this is felt by all of us. In our mess we are very happy; we have a most agreeable set of men, and I could suggest no change, except that I wish you were with us."

In a subsequent letter he tells us :----

206

1.00

"Sir Johu is full of life and energy, with good judgment and a capital memory—one of the best I know. His conversation is delightful and most instructive, and of all men he is the most fitted for the command of an enterprise requiring sound sense and great, perseverance. I have learnt much from him, and consider myself most fortunate in being with such a man, and he is full of benevolence and kindness withal."

Again he writes, in much the same strain :---

"We are very happy and very fond of Sir John Franklin," who improves very much as we come to know more of him. He is anything but nervous or fidgety—in fact, I should say remarkable for energetic decision in sudden emergencies; but I should think he might be easily persuaded, when he has not already formed a strong opinion."

That his nerve was as good as ever is apparent from the following extract from one of Fitzjames's letters-

"I can scarcely manage to get Sir John to shorten sail at all"

-so anxious was he to push on, and take advantage of every available day of the short navigable season.

Of course the main object of the expedition, viz., the discovery of the north-west passage, was ever uppermost in their thoughts, and frequently formed the principal topic of conversation at the dinner-table, and in the officers' mess. We obtain a glimpse into Sir John's views on this important subject from the following sentence in another of Fitzjames's letters ;---

[1845.

his coa ope pos ber drif

184

I allu Eng activ ence We has

Our stow go, t

St

June and across was first which ing v scene gatio: On the V west

stores

Junio

KLIN.

command of the exsht say affection, for In our mess we are of men, and I could were with us."

[1845.

with good judgment know. His converand of all men he is enterprise requiring have learnt much inate in being with and kindness withal."

strain :—

Sir John Franklin, know more of him. fact, I should say n emergencies; but ed, when he has not

is apparent from ames's letters—

ehorten sail at all"

ake advantage of ble season.

pedition, viz., the s ever uppermost ned the principal able, and in the into Sir John's m the following rs;--

1845.] VESSELS REACH COAST OF GREENLAND. 207

"At dinner to-day, Sir John gave us a pleasant account of his expectations of being able to get through the ice on the coast of America, and his disbelief in the idea that there is open sea to the northward. He also said he believed it to be possible to reach the Pole over the ice, by wintering at Spitzbergen, and going in the spring before the ice broke up and driffed to the south as it did with Parry on it."

Lieutenant Fairholme also, in a private letter, thus alludes to their leader :---

"Sir John is in much better health than when we left England, and really looks ten years younger. He takes an active part in everything that goes on, and his long experience in such services makes him a most valuable adviser. We are very much crowded—in fact, not an inch of stowage has been lost, and the decks are still covered with casks. Our supply of coals has encroached seriously on the ship's stowage; but as we consume both fuel and provisions as we go, the evil will be continually lessening."

Stromness, in the Orkney Islands, was reached on June 1st, and left two days after. Boisterous weather and head winds were encountered during their passage across the Atlantic. On the 24th June, Cape Farewell was rounded, and on the following day they saw their first ice, consisting of numerous large icebergs, through which they had to thread their way, "some of them falling with an awful roar and rising of the sea;" but the scenery, especially to those inexperienced in Arctic navigation, was grand and majestic.

On the 4th July the expedition came to an anchor off the Whale Fish Islands, near the island of Disco, on the west coast of Greenland. Here they completed with stores and provisions from a transport, the *Barretto Junior*, which had accompanied them out from England

LIFE OF SIR JOHN FRANKLIN. [1843.

for that purpose, and to which they discharged five of their men who had been invalided and sent to her for passage to England. As the transport just alluded to was the last vessel that communicated with the ill-fated discovery ships, it will be interesting to insert a few. extracts from a letter written by Lieutenant Griffiths, who was in command of her, to Mr. John Barrow, on his arrival in England. He writes :--

"The two ships were perfectly crammed, and were very deep, drawing seventeen feet. I felt quite low-spirited on leaving Sir John and his officers-better fellows never breathed. They were all in the highest possible spirits, and determined on succeeding if success were possible. I have very great hopes, knowing their capabilities, having witnessed their arrangements, and the spirit by which they are actuated -a set of more undaunted fellows never were got together, or officers better selected. Never were ships more appropriately fitted or better adapted for the arduous service they have to perform. Yes, indeed, certain I am if there be a passage, and that icy barriers will be only sufficiently propitious to give them but half the length of their ship, force themselves through they will at all risks and hazard. God speed them and send them back by Bering's Strait to their native England, covered with imperishable fame."

Lieutenant Griffiths also reports that

"He left them with every species of provisions for three entire years, independently of five bullocks. They had also stores for the same time, and fuel in abundance."

Sir John, in his last despatch to the Admiralty, written at this time, says-

"The ships are now complete with supplies of every kind for three years. They are therefore very deep, but happily we have no reason to expect much sea as we proceed further." Oh trans the 2 the ic 66° 1 of Wa some is know at any traces after, to com told in

We various come of the ex the wh came, 1 part of conject The

through ing this North : but ice, exploren and preington to be op eventual into the doomed

1845.]

PROGRESS OF THE SHIPS.

209

lischarged five of sent to her for t just alluded to vith the ill-fated to insert a few. tenant Griffiths, ohn Barrow, on

[1845.

LIN.

d, and were very e low-spirited on er fellows never ssible spirits, and possible. I have having witnessed they are actuated re got together, or ore appropriately vice they have to be a passage, and ropitious to give force themselves God speed them heir native Eng-

visions for three They had also ace."

airalty, written

es of every kind eep, but happily roceed further." On the roth of July, they parted company with the transport, and sailed from the Whale Fish Islands; on the 26th of July the two ships were seen made fast to the ice in Melville Bay, in about 74° 48' N. latitude, and 66° 13' W. longitude, by Captain Dannet, of the *Prince* of Wales, a whaler from Hull, who received a visit from some of the officers of the expedition; this was, so far as is known, the last time the unfortunate vessels were seen, at any rate by Europeans. After this date, although traces of the missing ships were discovered many years after, all is conjecture, all must be left to the imagination, to complete one of the saddest stories that has ever been told in connection with Arctic enterprise.

We will, however, endeavour to dovetail together the various scraps of information that have subsequently come to our knowledge, and so trace the proceedings of the expedition from the time when it was last seen by the whaler *Prince of Wales* until the sad and bitter end came, but it must be clearly understood that the greater part of what is here set forth must, of necessity, be purely conjectural.

The ships, we know, pursued their solitary way through Baffin's Bay towards Lancaster Sound. Entering this broad channel, they sailed along the coast of North Devon, continuing their course to the westward; but ice, that unconquerable foe with which the Arctic explorer has to battle, effectually barred the passage, and prevented further advance in that direction. Wellington Channel, however, to the northward, appeared to be open, and up this they sail, hoping that it may eventually lead in a westerly direction, and carry theminto the eagerly sought for passage. But they are doomed to disappointment, for after sailing up this

1845.]

LIFE OF SIR JOHN FRANKLIN.

channel for a distance of about 150 miles, they are again stopped by their relentless and implacable enemy the ice, and are compelled to turn to the southward; but their return is made by a different channel to that up which they sailed, a newly-discovered one, which they found to exist, separating Cornwallis and Bathurst Islands, and which ultimately brought them again into Barrow's Strait, about one hundred miles to the westward of the entrance to Wellington Channel, up which they had previously sailed.

Unmistakable signs of the closing in of the navigable season were now apparent; the hills and valleys were already covered with their snowy mantle, and the young ice was beginning to form on the surface of the water to such a thickness as to materially impede the progress of the ships. Taking all these circumstances into consideration, and finding that there was no prospect of advancing further to the westward that season, the ships retraced their steps a short distance to the eastward, and were ultimately secured in snug winter quaiters in a partially protected harbour on the north-east side of Beechey Island, the adaptability of which as winter quarters had, in all probability, been remarked and noted by Franklin as he passed up Wellington Channel.

The ensuing winter probably passed as most Arctic winters do, in a pleasant and cheerful manner. The officers busily occupied themselves in their various scientific pursuits, looking after the health and welfare of their men, and earnestly discussing among themselves their future plan of operations, and their prospects of ultimate success; the men in the meantime being actively engaged in those r ultifarious duties that are incidental to a winter in the Arctic regions, such as banking the snow 184 aga for ice, and infe

[1845-



returni sportin

¹ The immediat event of night, to is the only ready in t of course, by the was

KLIN.

les, they are again acable enemy the e southward ; but hannel to that up l one, which they lis and Bathurst t them again into es to the westward

el. up which they

[1845-

1845.]

n of the navigable and valleys were le, and the young face of the water pede the progress stances into conno prospect of adseason, the ships to the eastward, winter quarters e north-east side which as winter marked and noted n Channel.

d as most Arctic ul manner. The eir various scienid welfare of their themselves their spects of ultimate actively engaged incidental to a anking the snow

FIRST WINTER QUARTERS.

against the sides of the ships, building snow-houses for various purposes, keeping the fire-hole clear in the ice,1 and other minor details connected with the routine and ordinary duties of a man-of-war. We may safely infer that everybody was profitably employed, and that they were also happy and cheerful. As the rays of the



returning sun shed their beams on the distant hills, sporting parties were doubtless organised for the purpose

¹ The "fire-hole" is a large hole that is made in the ice, in the immediate vicinity of the ship, from which to obtain water in the event of fire breaking out. This fire-hole has frequently, day and night, to be kept clear of the ice which forms on its surface. This is the only way by which a constant supply of water can be kept ready in the event of fire breaking out, for the pumps of a ship are, of course, rendered useless in winter from the pipes all being choked by the water becoming frozen in them.

LIFE OF SIR JOHN FRANKLIN.

of scouring the adjacent country in search of game, for fresh animal food, they were well aware, was essential to the perfect preservation of health. A man like Sir John Franklin, with the experience of several Arctic winters to look back upon, knew well that in order to preserve his men in health he must keep them cheerful and in good spirits, with their minds and their bodies fully occupied.

Although perhaps the ardent and enthusiastic Fitz james was somewhat disappointed at the failure of the expedition to reach a more advanced position before seek ing winter quarters, still, on the whole, they could regard with satisfaction the result of their work during the preceding autumn, for in their passage up Wellington Channel and down the New Strait to the west of Cornwallis Island, they had explored and mapped 300 miles of new coast-line, and they were keenly sensible of the fact, that only 250 miles of the unknown, intervened between their furthest point and the accomplishment of the north-west passage, namely, the distance between Cape Walker to King William Island. They were therefore, presumably, elated with the cheering prospect that was before them, of satisfactorily solving the great problem that had so long puzzled and vanquished the many bold navigators who had preceded them, and they all looked forward with eager excitement to the termination of winter, when they would be able to continue, what they felt assured would prove, a most successful voyage.

THE | lessne of Fe of the and w and w which issue t each in ever, l its soj loss of Janua buried graves, epitaph years a

[1845.

LIN.

rch of game, for was essential to an like Sir John Arctic winters rder to preserve cheerful and in eir bodies fully

[1845.

thusiastic Fitz e failure of the tion before seek hey could regard ork during the up Wellington e west of Cornapped 300 miles sensible of the own, intervened omplishment of stance between They were d. eering prospect lving the great vanquished the them, anothey t to the termible to continue, most successful

CHAPTER XIIL

THE LAST DAYS.

1846-1848.

"O world ! so few the years we live, Would that the me that thou dost give, Were life indeed ! Alas ! thy sorrows fall so fast, Our happiest hour is when at last The soul is freed."

The long Polar night, with all its monotony and cheerlessness, at length came to an end, and in the month of February they hailed with joyful delight the return of the sun which had been absent for so many weeks, and which they knew heralded the approach of summer, and was the harbinger of that navigable season during which they hoped, and expected, to carry to a successful issue the ardent aspirations that animated the breast of each individual member of the expedition. Death, however, had not been idle in the little community during its sojourn at Beechey Island, for they had to mourn the loss of three of their number-two seamen who died in January, and a marine who died in April. They were buried on the island, and the finding of these solitary graves, with their simple head-boards and appropriate epitaphs, were among the first indications, discovered five years afterwards, of the expedition having wintered there.

LIFE OF SIR JOHN FRANKLIN.

[1846.

On the release of the ships from their winter quarters, which event, in all probability, did not occur until July or August, a course was shaped to the westward towards Cape Walker, the furthest point reached by them in a westerly direction the previous year. We may assume that the usual difficulties inseparable from ice navigation were experienced by Franklin and his gallant followers, we may also rest assured that these obstacles were resolutely grappled with and manfully overcome. Their chief was not a man to shrink from either difficulty or danger, and he well knew he could safely rely upon the support of his officers and men in the hour of trial. Yet the difficulties in pushing on in the required direction must have been very great in his heavy, slow-sailing, bluff-bowed ships, for the steam-power at his disposal was so limited as to be only of use in perfectly calm weather, and in a smooth sea free of ice.

We know well from the records of previous navigators, and also from subsequent experience, that the ice to the westward of Barrow's Strait, and in the neighbourhood of Cape Walker, is of an exceedingly formidable description. In spite, however, of the ponderous nature of the ice, Franklin persevered in his endeavours to get through, and seeing a channel open to the southward he pushes into it, for surely, he thinks, it will eventually lead in the right direction. He knew, if this channel did not end in a *cul de sac*, and if the ice permitted him to force his ships through, that the last link in the chain would be forged, and the north-west passage would be triumphantly achieved. This channel, separating North Somerset from Prince of Wales's Land, is now called Peel Strait.

All went merrily ! everything pointed to a speedy and

KLIN. [1846.


r winter quarters, t occur until July westward towards ned by them in a We may assume om ice navigatior gallant followers, obstacles were revercome. Their ither difficulty or ly rely upon the e hour of trial. e required direcavy, slow-sailing, at his disposal n perfectly calm

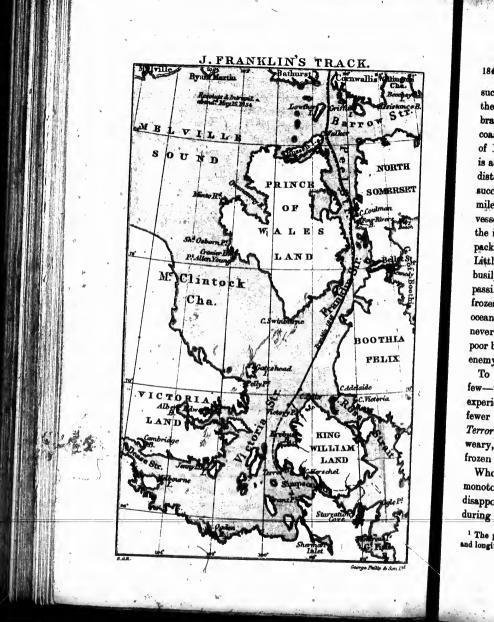
vious navigators, at the ice to the eighbourhood of able description. ture of the ice, to get through, ward he pushes entually lead in hannel did not rmitted him to the in the chain ssage would be parating North is now called

to a speedy and









the bra coa of is a dist succ mile Vess the i pack Littl busil passi froze ocean never poor l enem То few____ experi fewer Terror weary, frozen Who monoto disappo

184

suc

1848.7. VESSELS CAUGHT IN THE ICE.

215

successful termination to their voyage. Sailing past the west coast of North Somerset, they fight their way bravely mile by mile, and almost inch by inch, along the coast of Boothia Felix, until they perhaps get a glimpse of King William Island, and almost feel that success is actually within their grasp. But alas I although the distance that intervenes between their ships and absolute success is, perchance, only a little over one hundred miles; their further progress is suddenly arrested, their vessels are caught and held fast in the rigid embrace of the ice, and thus, fast frozen in a solid and impenetrable pack, they are doomed to pass their second winter. Little did the poor fellows then imagine, when they were busily engaged in making the necessary arrangements for passing that winter, that their ships were inextricably frozen in-never again to cleave the blue water of the ocean, never to rise and fall on its heaving billows, never to be released from their icy fetters, until their poor battered hulls are rent and riven by their victorious enemy, the ice.

To winter in the pack is known, happily, only to a few-to pass two successive winters in the ice is an experience that has, fortunately, been vouchsafed to fewer still; yet the brave survivors of the Erebus and Terror were destined not only to pass one, but two long, weary, successive winters, helplessly beset, and firmly frozen up in their icy bondage.1

Who can describe the sufferings, the dangers, the monotony, the eager hopes, to be succeeded by bitter disappointments, experienced by those unfortunate men during those two fearful winters ! They are known

¹ The position in which the ships wintered was latitude 70° 5' N., and longitude 98° 23' W.

CK.

nwallis wan

NORTH

OMERSET

BOOTHIA

FELIX

LIFE OF SIR JOHN FRANKLIN.

216

only to Him, the Supreme Ruler of the Universe, and will never be revealed to mortal man. How keen must have been the suspense, and how intense the disappointment, felt by all when the following summer, that of 1847, dragged out its weary length, and still the ships remained irrevocably frozen in their icy cradles, without any symptoms being apparent of the disruption of the pack. This feeling must have been all the more quickened, when they remembered that only a few short miles lay between them and the successful accomplishment of that grand achievement, "the only thing whereby a notable mind might be made famous," which they had undertaken to risk, and if necessary lay down their lives, in order to bring to a successful issue Once clear of the ice, and, they thought, all further difficulties would be overcome and every obstacle removed from their path.

As day succeeded day during that long summer and equally long and weary autumn, so did hope animate their hearts, but at length the days began to shorten and despondency succeeded hope as the sun sank below the southern horizon, to be, alas! seen no more by many on board the two ill-fated ships, its last rays flickering intermittently in the heavens with bright prismatic colours as it disappeared, not to return for long weary months, ominously symbolical of the fate that was so soon to overtake them.

The winter, we may be sure, was not one of ease, comfort, or enjoyment. There was little now to cheer the drooping spirits of this still undaunted band. Their provisions were getting low, their ships were helpless logs firmly fixed in a relentless grip, and they whispered among themselves that help, to be of any avail, must

1 ь dı W in ice sti sti un sur hea rele the reti of v past west they Bacl inter it w serio Th out a May, with Islan Was (lieute him w the sa of his

Green

[1846-

KLIN.

[1846-

1848.]

the Universe, and han. How keen how intense the ollowing summer, length, and still en in their icy apparent of the nust have been all mbered that only nd the successful ment, "the only be made famous," i if necessary lay successful issue. , all further diffiobstacle removed

ong summer and id hope animate an to shorten and sank below the more by many ast rays flickerith bright pristo return for ical of the fate

ot one of ease, now to cheer the and. Their propre helpless logs they whispered any avail, must

WINTER IN THE PACK.

be forthcoming before a third winter seized them in its dread and inhospitable grasp. During those long dreary winter months, the ships were exposed to all the dangers inseparable from a winter in the pack, subjected to severe ice-préssures which, for all we know to the contrary, so strained and damaged the hulls of the already sorely stricken vessels as to render them almost, if not wholly, unseaworthy.

And so the second winter came and went, and the summer sun once more shone forth and gladdened the hearts of those on with joyful anticipations of release, and the hde to they might yet live to see their efforts crowned with success. As the daylight returns, King William Island, covered in its white garb of winter, was occasionally seen to the southward. Once past that sterile and dreary-looking coast, and the northwest passage would be accomplished, for they would then, they well knew, connect with Simpson's, Ross's, and Back's discoveries; but alas I an ice encumbered sea intervened, choked with thick-ribbed ice, through which it was impossible to force their heavy and perhaps seriously damaged ships.

The summer was not allowed to pass, however, without some attempt at exploration, for in the month of May, a travelling party was organised and despatched with the object of exploring the shores of King William Island. It consisted of two officers and six men, and was commanded by Lieutenant Graham Gore, the first lieutenant of the *Erebus*. The officer that accompanied him was Mr. Charles F. Des Vœux, mate, belonging to the same ship. Of these two officers, Fitzjames, in one of his letters, written to Mr. Barrow on the passage to Greenland, writes :--

LIFE OF SIR JOHN FRANKLIN.

"Graham Gore is a man of great stability of character, a very good officer, and the sweetest of tempers. He plays the flute dreadfully well, draws sometimes very well, sometimes very badly, but is altogether a capital fellow."

He died on board the Erebus during the succeeding winter.

Of Des Vœux he says :---

"He is a most unexceptionable, clever, agreeable, lighthearted, obliging young fellow."

The party left the ships on Monday, 24th May, and succeeded in reaching Point Victory 1 on King William Island; thence pushing on towards Cape Herschel they, perhaps, saw in the distance the continent of North America, and realised that the long sought for passage had been discovered, and could be actually accomplished if they were but able to force their ships through the short icy channel that intervened. Depositing a record,³ containing a brief account of their visit, they hurried back to their ships to impart the joyful tidings to their comrades, in order that they also might share in the exultation that they could not but help feeling at having ascertained the successful result of the voyage. The record was simply a few lines written on a printed form supplied to ships for the purpose of being corked up in a bottle and thrown overboard, with the object of ascertaining the set of tides and currents.

The lines written by Graham Gore on this printed

¹ This point of land was named by Captain James Ross in 1830 after his ship; it was the furthest point to the westward reached by that distinguished navigator on King William Island.

³ This record was discovered by Lieutenant Hobson in 1859, while serving in the Fox under Sir Leopold M'Clintock.

18 for wiı 98' Ish W., tud Isla Fra that 184; 0 sorre some whol who face battle must Frank career usuall Silent shipma was th to the who th them of him. John F to recei ment t 1

[1846-

KLIN. [1846-

ility of character, a pers. He plays the ery well, sometimes)w."

g. the succeeding

, agreeable, light-

, 24th May, and n King William e Herschel they, inent of North ight for passage lly accomplished ips through the siting a record,² t, they hurried tidings to their nt share in the help feeling at of the voyage. n on a printed f being corked vith the object its.

n this printed

Ross in 1830 after d reached by that

on in 1859, while

1848.7 FRANKLIN ON HIS DEATH-BED.

form were to the effect that the Erebus and Terror wintered in the ice in latitude 70° 5' N., and longitude 98° 23' W., having wintered in 1846-71 at Beechey Island in latitude 74° 43' 28" N., longitude 91° 39' 15" W., after having ascended Wellington Channel to latitude 77°, and returned by the west side of Cornwallis Island. It adds, somewhat significantly, that Sir John Franklin was still in command of the expedition, but that all were well. This paper is dated the 28th of May 1847, and is signed by both Gore and Des Vœux.²

On their return to the Erebus they found a scene of sorrow and mourning which, perhaps judging from the somewhat ominous wording of their record, was not wholly unexpected. They found their beloved chief, he who had before, so often and in so many shapes, been face to face with death, stricken down, fighting his last battle with that unconquerable foe to whom the bravest must eventually strike their colours and yield. Sir John Franklin, after a long, honourable, and distinguished career, after a life more eventful and adventurous than usually falls to the lot of man, lay on his death-bed. Silently were their hands pressed by their sorrowing shipmates as they crossed the gangway, and sorrowfully. was the sad news whispered in their ears, in response to the anxious inquiries as to the health of their leader, who they knew would have been the first to welcome them on board, had not the hand of sickness been upon him. The end, however, had not yet come, and Sir John Franklin was permitted, before he passed (away, to receive from the lips of Graham Gore the announcement that the north-west passage, for the successful

¹/This is evidently an error, and should be 1845-6. ² See page 270.

LIFE OF SIR JOHN FRANKLIN.

achievement of which he had sailed from England two years ago, and for which he was now willingly and cheerfully laying down his life, had been discovered, and that he was the man who, by its discovery, had, according to old Purchas, made himself-famous.

He fell asleep peacefully on the 11th of June 1847, with the news of the successful result of the enterprise ringing in his ears.

"His soul to Him who gave it rose, God led it to its long repose, ' Its glorious rest."

We could not wish a more glorious or a more noble termination to a life of fame than was his; to die on the scene of his discoveries, surrounded and beset by the ice with which he had so long been battling, and with the shout of triumph, the cheer of victory, lighting up those dim eyes with a bright and lustrous radiance before they closed to be opened no more.

Spenser's lines in the Fairie Queene are very applicable to the death-bed of Sir John Franklin :---

> "Is not short payne well borne, that bringes long ease, And layes the soule to sleepe in quiet graine? Sleepe after toyle, port after stormie seas, Ease after warre, death after life does greatly please."

Sherard Osborn, in his brief but graphic description of the Franklin expedition, in alluding to the death of the leader, writes—"Oh, mourn him not! unless you can point to a more honourable end or a nobler grave. Like another Moses, he fell when his work was accomplished, with the long object of his life in view. Franklin, the discoverer of the north-west passage, had his Pisgah, and so long as his countrymen shall hold dear 1848 disir good fate Th of ch arde

a goo

true

[1846.

impli W solem of was and a hards They their grave the m and r is rea commuintimas of the

Engla: faithfu foes, fi two sh It m

men tha on tha respect They w chief w

THE LAST SAD SCENE.

rom England two now willingly and been discovered,

[1846.

1848.]

ts discovery, had, famous. th of June 1847,

of the enterprise

rose,

KLIN.

or a more noble nis; to die on the nd beset by the attling, and with tory, lighting up ustrous radiance

are very appliklin :---

nges long ease, graine ? as, greatly please."

phic description to the death of not! unless you a nobler grave. work was accomn view. Frankassage, had his shall hold dear disinterested devotion and gallant perseverance in a good cause, so long shall they point to the career and fate of this gallant sailor."

Thus died Sir John Franklin—a man of great force of character; one of indomitable energy and courage; an ardent geographer; an enthusiastic devotee of science; a good officer and seaman; and above all, a sincere and true Christian—one who placed a steadfast reliance and implicit faith in an all-wise and beneficent Providence.

We can picture, in our imagination, that last sad and solemn scene on the ice floe; that hushed assemblage of wan and famine-stricken men, whose pinched features and attenuated forms, clad in strange garments, tell of hardships and privations nobly and resolutely borne. They stand with hushed lips and bated breath, with their heads bent in silent sorrow and prayer, round a grave that has been dug out of the solid ice, into which the mortal remains of their beloved" chief are quietly and reverently laid. The funeral service for the dead is read by Captain Crozier (who has succeeded to the command of the expedition), or, perhaps, by his more intimate friend Fitzjames, who was now in command of the Erebus, whilst that flag, the glorious flag of England, under which he had served so long and so faithfully in all parts of the world, and against many foes, fluttered half-mast from the mizen peaks of the two ships.

It must indeed have been a sad gathering of sorrowful men that assembled in that wilderness of ice and snow on that June day, in 1847, to pay their last mark of respect, love, and devotion to their deceased leader. They were not only lamenting the loss of a revered chief who had endeared himself to them by his many

LIFE OF SIR JOHN FRANKLIN.

acts of kindness and forethought, one who had instilled into the hearts of those under him his own enthusiastic desire for the welfare and success of the expedition, but, regarding their bereavement from a more selfish point of view, they could not help feeling that with his death their own chances of being saved were rendered all the more remote and precarious. They knew that if necessity, as seemed very probable, compelled them to abandon their ships, and seek for aid and relief at some of the Hudson's Bay Company's posts on the continent of America, they had lost one whose experience of, and intimate acquaintance with, those regions would have been invaluable, and who alone would, in all probability, have been able to guide them to where the assistance and the succour that was so essential to their salvation could be obtained. They were also well aware, poor fellows, that famine, rendered ten times more terrible by disease and the rigorous nature of the climate, would have to be endured, if a third winter was to be passed in their present situation ; and as they gazed around on the sad and sorrowful faces of their comrades, the painful reflection was unconsciously forced upon them, as to who would be alive, if not relieved, in another year? Who would there be left to tell of the death of their great and good leader, and of the terrible sufferings and privations they had all endured ?

But time did not permit them to indulge at length in these or similar reflections, for the navigable season had arrived, and their utmost exertions must be put forth with the view of releasing their ships from the icy thraldom in which they were imprisoned. The freedom of their vessels must be their first thought, for it really was their only prospect of salvation. We may be sure that

184 eve pos infe ploy that We hum the thei were that the was droo drift of re Bu tion o gradu They Victo can c

[1846-

The late in order Americ River

KLIN. [1846-

who had instilled own enthusiastic e expedition, but, nore selfish point g that with his ed were rendered They knew that , compelled them aid and relief at posts on the conwhose experience ose regions would vould, in all prom to where the essential to their were also well dered ten times us nature of the third winter was and as they gazed f their comrades, orced upon them, eved, in another of the death of e terrible suffer-1 2

alge at length in gable season had be put forth with the icy thraldom freedom of their or it really was hay be sure that

1848.] SURVIVORS IN DIRE EXTREMITIES

everything was done with this end in view that could possibly be accomplished. Ice saws, we may reasonably infer, were in constant use; powder was doubtless employed in futile endeavours to break the frozen bonds that held their ships so securely, and every expedient, we may be certain, was resorted to that science or human ingenuity could devise; but all were fruitlessthe ships remained fixed and immovable. But although their vessels remained stationary, the ice in which they were held captive was not so, and they soon discovered that they were drifting slowly with the whole body of the pack in a southerly direction. This, at any rate, was promising, and served in a measure to revive their drooping spirits, for they thought they might perhaps drift down to the American continent, when their chances of rescue and succour would be materially enhanced.

But as the autumn advanced they had the mortification of finding that their daily drift to the southward was gradually decreasing, until alas! it ceased altogether. They were then only fifteen short miles from Point Victory, and not more than about sixty from the American coast. God's will be done! for they know that—

"Winter with his naked arms And chilling breath is here; The rills that all the autumn time. Went singing to the sea. Are waiting in their loy chains For spring to set them free."

They are indeed now in dire extremities. It is too late in the season to think of abandoning the ships in order to seek for succour by attempting to reach the American coast, and thence to travel by the Great Fish kiver to some of the Hudson's Bay establishments in

LIFE OF SIR JOHN FRANKLIN. [1846-

that neighbourhood. They knew, from Franklin's former terrible experiences, that game was not to be obtained during the winter months on the barren lands of the continent, so that they were well aware, in the event of being unable to reach the Hudson's Bay posts, starvation must be the inevitable result. Only one course was open to them—namely, to pass another long and dreary winter in their ships, and then abandon them in the following spring, and this of necessity was the one decided on and adopted.

It is unnecessary to attempt to picture the miseries of that third winter. Suffice it to say that cold, want, and disease did their cruel work, and the sun of 1848 rose upon an emaciated, weak, and alas ! a diminished party, for we know that no less than nine officers and twelve men passed away during those two terrible winters besides the three who died during the first winter, and were buried at Beechey Island. Among those who died was the first lieutenant of the Erebus, "the sweet-tempered" Graham Gore, who was the first to discover and report the existence of the north-west passage, and who had been promoted to the rank of commander in the vacancy caused by the death of Sir John Franklin. Poor fellow, he did not live long to enjoy his well-earned step. The number of officers who perished up to this time seems to bear a remarkable and unusual proportion to the number of men who died during the same period, and can only be accounted for by the supposition that the former exposed themselves more than the latter, in their endeavours to alleviate the sufferings of those committed to their charge.

The survivors now number 105, but we may safely infer that the greater part of these poor fellows we're

1848.]

sadly re may als tion. It that wer men, in cheerful had been the lead to the *E* and star Fish Riv Indians,

Had t couple of three hun *Terror* wh from his hundred n result hav

The new the season been due of provisions their anxie that they their sledg so that eve tinent of A for some of have been find game in food, for, as the barren

[1846-

1848.]

aklin's former be obtained lands of the the event of posts, starvane course was g and dreary them in the was the one

ie miseries of ld, want, and of 1848 rose nished party, rs and twelve inters besides er, and were who died was et-tempered" r and report and who had a the vacancy Poor fellow, ed step. The s time seems rtion to the e period, and tion that the he latter, in ngs of those

e may safely fellows were

THE SHIPS ABANDONED.

sadly reduced by weakness and disease, and some, we may also be assured, were in a perfectly helpless condition. Nevertheless, having made the best arrangements that were, under the circumstances, possible, these brave men, in response to the decision to abandon the ships, cheerfully manned the drag-ropes of the sledges that had been previously prepared and packed, and under the leadership of Crozier and Fitzjames, bade farewell to the Erebus and Terror on the morning of April 22nd, and started on their long journey towards the Great Fish River, where they hoped, at any rate, to meet with Indians, who might possibly supply them with food.

Had they but known that Sir James Ross, with a couple of ships, would, in four short months, be within three hundred miles of the position of the Erebus and Terror when they were abandoned, and that relief parties. from his ships would actually approach more than one hundred miles nearer to them, how different might the result have been !

The necessity for abandoning the ships so early in the season seems somewhat unaccountable; it may have been due to the fact that they were running short of provisions on board, or, which is quite possible, to their anxiety to make an early start. It is estimated that they were not able to carry away with them on their sledges provisions for more than about forty days, so that even had they succeeded in reaching the continent of America, they would have been without food for some considerable time, as their provisions would have been expended before they could possibly hope to find game in sufficient quantity to supply their party with food, for, as a rule, the animals do not begin to frequent the barren lands of the continent before the latter end

LIFE OF SIR JOHN FRANKLIN. [1846-

of the summer. It would therefore, it seems, have been better for them to have deferred the abandonment of their ships until the month of May, when they would have had warmer weather for travelling, provided, of course, they had on board the vessels the wherewithal to sustain life for that duration of time; of this, however, we have no knowledge, nor will the information now ever be forthcoming.

In addition to the provisions and stores with which their sledges were loaded, they also carried a couple of whale-boats, which were each secured on a separate sledge. That these sledges must have been heavily weighted, as seems more than probable, or that the physical capabilities of the men were much reduced, is evident from the fact that it took them three days to reach Point Vie ory, a distance of only fifteen miles. This painful fact appears to have been realised by them on reaching the land, for at this point they seem to have lightened their sledges by abandoning everything that could possibly be spared, or that might be considered superfluous, carrying with them nothing but those articles that were absolutely and essentially necessary for their sustenance. This was ascertained in after years¹ by finding this particular spot strewn with an accumulation of articles of all sorts, such as clothing in great quantities, stores of various descriptions, blocks, shovels, pick-axes, red, white, and blue ensigns, and even the brass ornaments of a marine's shako, the fragment of a copper lightning-conductor and a brass curtain-rod! It is a matter of surprise that so many useless articles should have been carried away from the ships-articles that could not possibly be required (unless they were . 1 In 1859, by Sir Leopold M'Olintock and Lieutenant Hobson.

184

spec nati on t O of th 'prev and marg of the

"A desert having and ci Captai N., lor Irving James been do Sir Jan paper h which s died on the expo Start on

The c and sen: *Erebus.* paper de the prev May wa scratched an error. Franklin

1846-LIN.

seems, have been abandonment of when they would ng, provided, of the wherewithal e; of this, howthe information

tores with which ried a couple of a separate sledge. vily weighted, as e physical capais evident from to reach Point les. This pained by them on ey seem to have everything that it be considered hing but those tially necessary rtained in after strewn with an uch as clothing criptions, blocks, nsigns, and even the fragment of ass curtain-rod! useless articles e ships-articles nless they were tenant Hobson.

1848.) LAST RECORD OF THE EXPEDITION.

specially taken for the purpose of barter with the natives), and which could be nothing else than lumber on their already heavily laden sledges.


227

On their arrival at Point Victory, Linconson Irving of the Terror found the record that for the the previous year by Graham Gore. Unreal it, Chozier and Fitzjames wrote the following works round the margin, which tells us briefly all we shall ever know of the proceedings of the expedition to that date : 1____

"April 25, 1848.-H.M. ships Terror and Erebus were deserted on the 22nd of April, five leagues N.N.W. of this, having been beset since 12th September 1846. The officers and crews, consisting of 105 souls, under the command of Captain F. R. M. Crozier, landed here in latitude 69° 37' 42" N., longitude 98°, 41' W. A paper was found by Lieutenant Irving under the cairn supposed to have been built by Sir James Ross in 1831, 4 miles to the northward, where it had been deposited by the late Commander Gore in June 1847. Sir James Ross's pillar has not, however, been found, and the paper has been transferred to this position, which is that in which Sir James Ross's pillar was crected. Sir John Franklip died on the 11th June 1847, and the total loss by deaths in the expedition has been to this date 9 officers and 15 men. Start on to-morrow, 26th, for Back's Fish River."

The document is signed by F. R. M. Crozier, captain and senior officer, and James Fitzjames, captain H.M.S. Erebus. Regarding the allusion in this record to the paper deposited by the sledge party under Graham Gore the previous year, it should be observed that the month May was originally written, and then subsequently scratched out and June substituted. This is evidently an error-it should have remained May, for Sir John Franklin died on the 11th of June, and we know he was

1 See page 270.



LIFE OF SIR JOHN FRANKLIN. [1846-

S.Co.

alive when the travelling party left the *Erebus* on the 24th of May; the paper was written and deposited in the cairn four days afterwards.

Having relieved their sledges of all superfluous weights, the retreating party left Point Victory on



the 26th April, and pushed on in a southerly direction, adhering to the coast-line of King William Island. We will not say that with their lightened loads they were able to make rapid progress, but we may, at any rate, assume left the was the

Poorand as it; but, and onl; and gall he is consorely-si hardship Can we, both me band, as impossib any way Before

before only too salvation be made were wit evident a was made separated being sel assistance mainder, to the sh

1848.]

1848.] PARTY DIVIDED INTO TWO BANDS.

assume that their advance was less slow than when they left their ships; but what a cheerless and a dismal route was theirs—

> "All waste! no sign of life But the track of the wolf and the bear ! No sound but the wild wild wind, And the snow crunching under their feet."

Poor-fellows! their march was indeed a hopeless one, and as such they must, one and all, have regarded it; but, at the same time, they knew it was their last and only chance for life, and who will not fight bravely and gallantly when his existence is the stake for which he is contending? Day by day did the strength of these sorely-stricken men diminish, and day by day were their hardships and privations increased by want and disease. Can we, or shall we ever be able to realise the sufferings, both mental and physical, endured by that half-famished band, as they bravely struggled onward? It is certainly impossible to pen a description of them that would in any way convey an idea of the reality.

Before they had proceeded many miles, it became only too palpable that in order to afford a chance of salvation to even a portion of the party, a division must be made—their rate of progression, hampered as they were with the sick and helpless, was so slow, that it was evident all must perish unless some such arrangement was made. It is therefore conjectured that the party separated into two bands, the fittest and the strongest being selected to push on with the object of procuring assistance, if indeed aid was forthcoming, whilst the remainder, comprising the weak and the sick, should return to the ships—better, it was thought, to linger in their

[1846rebus on the

superfluous

deposited in



therly direction, am Island. We loads they were asy, at any rate,

LIFE OF SIR JOHN FRANKLIN. (1846-

vessels, where, at any rate, shelter from the inclemency and rigour of the climate could be obtained, than to die of cold and starvation on the barren snow-covered shores of King William Island. One boat, it is assumed, was left with the party that remained; the other was taken on to the southward.

All the knowledge we have been able to gain of those poor fellows who, unable to proceed, had been left behind, was the discovery of their boat, with her bow pointed to the northward in the direction of the ships, and containing two human skeletons. It is not difficult to guess the terrible fate of this party, for although the boat contained a large assortment of clothing and stores of all kinds, there was an entire absence of provisions, unless a very small quantity of tea and sugar could be considered as such. At any rate, there was nothing in her that was capable of supporting life. The boat was found about fifty miles from Point Victory, and about sixty-five from the position the ships occupied when abandoned. It is surmised that the men composing this party, finding their strength unequal to drag the boat any further, pushed on to the ships, and that the two poor fellows whose skeletons were found in the boat, being too weak or ill to accompany them, were left behind until relief could be sent to their aid. That succour, alas ! never came.

The southern detachment pushed onwards. They were but a small party, and probably did not number more than fifty. After struggling painfully onward, knowing that on their exertions the safety of their more helpless companions depended, Cape Herschel was reached, and here, it is supposed, they must have passed close to the cairn erected by Simpson in 1830. This cairn was

1848.]

in afte in spit cealed was for destroy course, was a h ing abo These h and mo downwa woman treating down an Hersche wayworr crossed posed th River, w At any 1 at Montr by the E ever foun and myste A faint of these u the Eskim in 1859, C

in 1880. of these r men were a to be 1848 a boat. T

[1846-

e inclemency . , than to die snow-covered t is assumed, e other was

ain of those ı left behind, bow pointed ships, and ot difficult to lthough the g and stores f provisions, sugar could was nothing The boat Victory, and ps occupied e men comunequal to ships, and ere found in them, were aid. That

They were mber more d, knowing ore helpless eached, and lose to the cairn was

1848.] DISCOVERY OF A HUMAN SKELETON.

in after years examined by Sir Leopald M'Clintock, but in spite of all his efforts to discover some record concealed within it, no paper or document of any description was found. Had any been deposited, it must have been destroyed or thrown away by the Eskimos, who would, of course, be ignorant of its value. All that was discovered was a human skeleton, whose bones were found bleaching about ten miles to the eastward of Cape Herschel. These human remains told with silent eloquence a sad and mournful tale, for its position-it was lying face. downwards-fully bore out the words of an old Eskimo woman who had seen, so it was reported, the party retreating to the southward, and who said "they fell down and died as they walked along." From Cape Herschel the remnants of this wretched band of poor wayworn, starved, and scurvy-stricken Englishmen crossed over to Adelaide Peninsula, where it is supposed they all perished on their way to the Great Fish River, where they hoped to obtain assistance and relief. At any rate, with the exception of a few relics found at Montreal Island, which may have been carried thither by the Eskimos, no further traces of the party were ever found the southward-all is wrapped in darkness and mystery.

A faint gleam of light is thrown over the last days of these unfortunate men by information collected from the Eskimos by Dr. Rae in 1854, Sir Leopold M'Clintock in 1859, Captain Hall in 1869, and Lieutenant Schwatka in 1880. From what could be learnt from the members of these nomadic tribes, a party of about forty white men were seen during the spring of the year (supposed to be 1848) travelling southwards dragging sledges and a boat. They were very thin, and appeared to be in

231

à,

LIFE OF SIR JOHN FRANKLIN. [1846-

want of provisions. None could speak the Eskimo language, but by signs they gave the natives to understand that their ship, or ships, had been destroyed by the ice, and they were journeying to where they hoped to get deer or other food.

All this information it must be remembered was obtained at second hand from the natives, who had received the intelligence from others. They affirmed that "several years ago a ship was crushed by the ice off the north shore of King William Island, but all her people landed safely, and went away to the Great Fish River, where they died." A second ship also, we are told, "had been seen off King William Island, and that she drifted on shore at the fall of the same year." When the ship was seen by the natives she was apparently intact-one boat was on deck, and four, others were hoisted up outside. Subsequently she was crushed by the ice and destroyed. It was further reported that in one of the ships was the body of a man, "a tall man, with long teeth and large bones." The remains thus found might have been those of some poor fellow who had perhaps breathed his last as the ships were being abandoned, or he may have formed one of that forlorn hope that, as has already been surmised, separated from the remainder of their shipmates, and attempted to return when they were midway between Point Victory and Cape Herschel, only to reach the shelter of his ship in time to die. In spite of the most diligent search that was made, no vestige of either ship was found by M'Clintock or subsequent explorers, so it may reasonably be inferred that they had been destroyed and completely swept away by the ice, as stated by the Eskimos. From the west extreme of King William

1848.] -

Island of veg retreat

In 1 met in men w and tha low poi further were al about t further Richard tion Co the rem was als vicinity pletely fact, th was cle fellows v along. Thus

full of h the lead that lay command How

ships an has been of this i one. Bu our admi

THE WHITE MEN'S GRAVES.

[1846-

1848.]

N.

Eskimo lanto understand ed by the ice, hoped to get

embered was ves, who had Chey affirmed ed by the ice d, but all her e Great Fish also, we are and, and that same year." ves she was ck, and four. ently she was was further he body of a large bones." hose of some s last as the ve formed one en surmised, ipmates, and way between ch the shelter most diligent her ship was rs, so it may lestroyed and ated by the ing William

Island to Cape Felix, the low barren shore, destitute of vegetation, was strewn with traces of the disastrous retreat of our helpless countrymen.

In 1869 Captain Hall was informed, by the natives he met in King William Island, that the graves of two white men were found in the vicinity of the Pfeiffer River, and that there was another white man's grave on a long low point jutting out into the sea, some five or six miles further to the eastward. The remains of five white men were also discovered on a small islet, called Todd Islet, about two or three miles off this point. Hall was further informed that in a bay to the west of Point Richardson, which has subsequently been named Starvation Cove, a boat covered with an awning and containing the remains of thirty or thirty-five men was found. It was also reported that a tent had been seen in the vicinity of Terror Bay, "the floor of which was completely covered with the bodies of white men." In fact, the line, of retreat of these unfortunate men was clearly defined by the skeletons of those poor fellows who had dropped down and died as they walked along.

Thus perished that gallant band of heroes who, so full of hope and enthusiasm, left England in 1845 under the leadership of Sir John Franklin, resolved to do all that lay in their power to deserve, even if they could not command, success.

How well and nobly, in the face of unparalleled hardships and difficulties, they carried out that resolution, has been abundantly proved. Glorious as is the story of this ill-fated expedition, it is a sad and harrowing one. But it does us good to think of it, for it excites our admiration and kindles our respect for those brave

234 LIFE OF SIR JOHN FRANKLIN. [1848. men, "the World's Great Explorers," who have cheerfully and willingly borne great sufferings and privations—aye, and have unhesitatingly laid down their lives—in the interesting, useful, and creat cause of a ploration and geographical science.

As the ye telligence serving u naturally the fact t provisions known.] a gloomy v others, in in a more for energet bear on th necessity of supplies to continent, instituting for the abs Admiralty K

ĘX

ANXIE

CHAPTER XIV.

to have cheergs and privad down their reat cause of

ANXIETY RESPECTING SAPETY OF FRANKLIN-EXPEDITIONS DESPATCHED IN SEARCH.

1847-1859.

"In battle fearless, and in danger brave, Bearing his country's red-cross flag aloft, Triumphant over foes and eléments, No peril stopped him."

As the year 1847 arrived, and brought with it no intelligence of, or from, Sir John' Franklin, and those serving under his command, considerable anxiety was naturally felt in England regarding their safety, for the fact that they were only supplied with stores and provisions to last until the early part of 1848 was well known. There were not wanting those who already took a gloomy view of affairs, and predicted disaster; while others, in responsible positions, looked upon the matter in a more practical light, and judging that the time for energetic action had arrived, brought pressure to bear on the Government to induce it to consider the necessity of not only sending relief in the shape of supplies to various parts of the North American continent, but also urged the desirability of at once instituting an organised search on an extended scale for the absent expedition. So impressed were the Admiralty with the views thus set forth, and with

LIFE OF SIR JOHN FRANKLIN.

the necessity of adopting some measures of immediate relief, that in the summer of 1847 they made arrangements with the Hudson's Bay Company for the despatch of a large supply of provisions ¹ to their most northern stations in North America, in readiness for the crews of Franklin's ships, should they have abandoned their vessels and be retreating in that direction.

Instructions were also sent to the various Hudson's Bay Company's posts to warn the Indians to look out for, and assist the survivors, if fallen in with. Large rewards were likewise offered by the Government to the masters and crews of all ships employed in the whale fishery in Baffin's Bay, should they perchance "succeed in obtaining any information or record of the progress of the *Erebus* and *Terror* through Lancaster Sound and to the westward." This was supplemented by a reward of \pounds_{2000} offered by Lady Franklin, to anybody who should obtain reliable information regarding the fate, or otherwise, of the missing expedition.

. When the year 1847 passed without bringing any tidings of the absent ships, the Government lost no time in adopting what they considered to be the best means for ascertaining the whereabouts, or the fate, of the missing expedition. In the first place, it was decided to institute a search by following, very wisely, as much as possible, in 'the footsteps of Franklin. With this object in view, two vessels, the *Enterprise* of 471 tons, and the *Investigator* of 420 tons burthen, were selected and commissioned, and the charge of them entrusted to Captain Sir James Clarke Ross. With him was associated Captain Edward Bird, who was appointed to the command of the second ship. These officers were ex-

¹ 1 The amount sent was seventy-five days' provisions for 120 men.

1859.]

[1847-

perienced during h in 1827. the Ereb A secon old friend son, with Hudson's scend th thence to and west render t expedition Kellett, a sent to . along the ward, and under the

Thus it

possibly |

succour to

of their fa

having be

of Sir Jar

12th Jun

up Baffin'

stopped b

they were

Leopold,

During th

ships reach

Strait, wh

The first

N. [1847-

of immediate nade arranger the despatch most northern for the crews andoned their

ious Hudson's to look out for, Large rewards to the masters hale fishery in eed in obtainogress of the sound and to by a reward anybody who ling the fate,

bringing any ment lost no be the best or the fate, of it was decided sely, as much . With this of 471 tons, were selected a entrusted to im was assopointed to the pers were exs for 120 men. 1859.]

SEARCH EXPEDITIONS.

287

perienced ice navigators, and had taken part with Parry during his memorable attempt to reach the North Pole in 1827. The latter served also as first lieutenant of the *Erebus* in Ross's Antarctic voyage.

A second expedition, under the command of Franklin's old friend and travelling companion, Sir John Richardson, with Mr. John Rae (an official belonging to the Hudson's Bay Company), was sent with orders to descend the Mackenzie River, and examine the coast thence to the Coppermine River, as also the southern and western shores of Wollaston Land. In order to render the search as complete as possible, another expedition, consisting of the *Herald*, under Captain Kellett, and the *Plover*, under Commander Moore, was sent to Bering's Strait, with instructions to proceed along the American coast as far as possible to the eastward, and to endeavour to communicate with the party under the command of Sir John Richardson.

Thus it appears that everything was done that could possibly be accomplished, in order to afford relief and succour to the absent explorers, or to obtain intelligence of their fate in the event of any untoward catastrophe having befallen them.

The first-named expedition, that under the command of Sir James Clarke Ross, sailed from England on the 12th June 1848. Proceeding without much difficulty up Baffin's Bay and Lancaster Sound, it was ultimately stopped by an ice barrier across Barrow's Strait, and they were compelled to seek winter quarters in Port Leopold, on the north-east coast of North Somerset. During the ensuing spring, travelling parties from the ships reached Cape Hurd, on the north shore of Barrow's Strait, while the eastern and the western coasts of Prince

LIFE OF SIR JOHN FRANKLIN.

Regent Inlet as far south as they beach were carefully searched.

Had the survivors from the Erebus and Terror made for Fury beach instead of attempting to reach, the Great Fish River, the probabilities are they would have been saved, for they would there have found all the stores and provisions that had been landed from the Fury when that vessel was wrecked in 1825. These would have been more than sufficient to sustain the party until the following spring (that of 1849), when they would have been found and relieved by the search parties sent out by Sir James Ross from Port Lepold. Captain Crozier must have been well aware of the existence of this large depôt of provisions, for he was serving in the Fury at the time of her loss. It is, however, assumed that he did not feel justified in conducting his unfortunate men some seventy or eighty miles out of their course, when there was the possibility of the provisions having been discovered and appropriated by the Eskimos. He was not ignorant of the fact that Sir John Ross, with his small party, wintered at Fury beach in 183g-3, and that when he left, there was an ample supply of provisions remaining.1

During this spring of 1849, Sir James Ross, accompanied by Lieutenant M'Clintock, travelled as far as Cape Coulman in Peel Staut, in latitude 72° 38 N. They were then, all hugh they were ignorant of the fact, in the direct to the Franklin's ships. Had it

¹ Sir L. M'Clintock visited Fury beach in 1859, and found everything intact.

a The Editor also of this work paid Fury beach a visit in 1873, when he found the remaining stores and provisions in a perfect state of preservation. 1859.]

[1847.

been poss would, in but their their retu rrival of in the aut 300 miles four moni abandoned

Ross re the autum Leopold to Sound into North Stat him, laden Wolstenho

Sir John been unsue the missing examination the Macker to cross ov heavy^{*}ice⁺ H plished and the preparating expediti of the other

At this £20,000, to £3000, to an judgment of ance to Sir J On the re

IN. [1847.

1859.] RETURN OF SEARCH EXPEDITIONS.

were carefully

d Terror made to reach, the ey would have found all the ded from the 1825. These o sustain the f 1849), when by the search Port Leopold. e of the existe was serving t is, however, in conducting hty miles out sibility of the propriated by a fact that Sir at Fury beach vas an ample

Ross, accomled as fax as $0.72^{\circ}.38'$ N. orant of the lips. Had it

nd found every-

it in 1873, when perfect state of been possible for them to continue their journey they would, in all probability, have seen the deserted vessels, but their provisions being nearly expended necessitated their return from this point to Port Leopold. On the mival of the *Enterprise* and *Investigator* at Port Leopold in the autumn of 1848, those ships were actually within 300 miles of the position of the *Erebus* and *Terror*, *four monthe* after those unfortunate vessels had been abandoned !

239

Ross returned to England somewhat unexpectedly in the autumn of 1849, having been beset by the ice off Leopold Island, in which he had drifted out of Lancaster Sound into Baffin's Bay. He missed a store ship, the North Star, that had been despatched in May to meet him, laden with provisions for his use. She wintered in Wolstenholme sound, on the west coast of Greenland.

Sir John Richardson also returned in 1849, having been unsuccessful in a efforts to discover any traces of the missing expedition, although he had made a thorough examination of the Arctic shores of America between the Mackenzie and Coppermine Rivers. His attempts to cross over to Wollaston Land were frustrated by heavy ice being packed in the channel. This accomplished and indefatigable officer subsequently assisted in the preparation of the pemmican for nearly all the searching expeditions, and personally superintended the supply of the other provisions and stores required by them.

At this time the Government offered a reward of $\pounds^{20,000}$, to which Lady Franklin offered a further sum of \pounds^{3000} , to any "exploring party or parties as may, in the judgment of the Admiralty, have rendered efficient assistance to Sir John Franklin, his ships, or their crews." On the return of Sir James Ross, the Government,

LIFE OF SIR JOHN FRANKLIN.

with commendable promptitude, resolved upon the immediate examination of those places in the Polar basin where it was thought most likely that traces of the missing expedition might be discovered. With this object in view, the Enterprise and Investigator were at once re-equipped and re-commissioned, but this time for the purpose of entering the unknown area from the westward through Bering's Strait, The command of this expedition was given to Captain Richard Collinson, C.B., an accomplished surveyor and a distinguished officer, who hoisted his pendant in the Enterprise, while Commander Robert J. Le Mesurier M'Clure, who had served as a mate in the Terror with Captain Back in 1836, and was first lieutenant of the Enterprise in Ross's late expedition, was appointed to the command of the Investigator. These vessels left England in January 1850, with orders to pass through Bering's Strait during the following navigable season, and thence proceed with the utmost expedition to the eastward, and examine Melville Island, Banks Land, Wollaston and Victoria Land, or otherwise according to the discretion and judgment of Captain Collinson. The Plover was also ordered to winter in Kotzebue Sound in order to act as a depôt, whence assistance could be obtained in the unfortunate event of any serious calamity befalling the two ships.

Four months after the departure of the Enterprise and Investigator, a goodly squadron, consisting of the ships Resolute, Assistance, and the steam tenders Intrepid and Pioneer,¹ sailed under the command of


¹ This was practically the first occasion on which full-powered steamers were employed in ice navigation. <u>The result was so favour</u> able that steam-whalers were gradually introduced in the Baffin's Bay whale fishery to the total exclusion of sailing ships.


[1847-


IN. [1847.

l upon the imhe Polar basin traces of the d. With this tigator were at it this time for area from the e command of hard Collinson, distinguished nterprise, while Clure, who had ptain Back in Enterprise in he command of and in January s Strait during e proceed with and examine and Victoria tion and judgas also ordered act as a depôt, he unfortunate e two ships. the Enterprise sisting of the n tenders Incommand of

nich full-powered ult was so favourin the Baffin's Bay







1859.]

Captain mus O carrying Sound Islands.

In add under th successfu despatche take the Channel; the expen officers an sent out t search, and the human expedition the Unite own expense ninety tons, mander For shores of Pr and intropic in his sever of admiral, Felix, accom named the M and fitted o Bay Company passed the win Island. Thus, in the

BRITISH AND AMERICAN EXPEDITIONS. 1859.1

Captain Horatio Austin, C.B., with Captain Erasmus Ommaney as his second, with the object of carrying out an exhaustive search through Lancaster Sound in the direction of Melville and the Parry

In addition to these vessels, a couple of whaling brigs, under the command of Captains Penny and Stewart, two successful and experienced whaling skippers, were also despatched by the Government, with orders to undertake the examination of Jones Sound and Wellington Channel; whilst an American expedition, fitted out at the expense of that munificent and philanthropic citizen of New York, Mr. Henry Grinnell, and manned by officers and seamen of the United States Navy, was sent out to Lancaster Sound in order to assist in the search, and to co-operate with their English brethren in the humane and important work entrusted to them. This experition was commanded by Lieutenant De Haven of the Uniter States navy. Lady Franklin also, at her own expense, quipped the Prince Albert, a schooner of ninety tons, which sailed under the command of Commander Forsyth, R.N., with instructions to explore the @ shores of Prince Regent Inlet. And finally that gallant . and intrepid old veteran Sir John Ross, who was then in his seventy-fourth year, and had reached the rank of admiral, went up in a small schooner called the Felix, accompanied by a little yacht of twelve tons named the Mary. "This latter expedition was equipped and fitted out partly at the cost of the Hudson's Bay Company; and partly by private subscription. It passed the winter of 1850-1 off the coast of Cornwallis Thus, in the autumpof 1850, there were no less than

LIFE OF SIR JOHN FRANKLIN. [1847-

. . .

fifteen vessels, directly and indirectly, engaged in the search for Sir John Franklin and his missing ships. To these various expeditions must be added a boat journey made by Lieutenant Pullen, who was sent by Captain Kellett from Point Barrow to the eastward along the north coast of America to the Mackenzie River, which he ascended as far as the Great Slave Lake; while Dr. Rae was also employed in exploring the neighbourhood of the Coppermine River and the shores of Wollaston and Victoria Land. It will thus be seen that the entire continental coast-line between Bering's Strait to a position in latitude 70° on the east coast of Victoria Land, was to be thoroughly examined.

Everything was conducted on a most liberal and generous scale, and in such a way as to satisfy the country that no stone would be left unturned in order to find some trace, if any existed, of the missing ships and their gallant orews. The Polar area explored by these soveral expeditions was very extensive, and great and important geographical work was necessarily effected; but they failed in the accomplishment of the main object for which they were despatched, namely, the relief of Franklin and his companions, and their fate, unhappily, continued to be wrapped in dark and profound mystery.

The ships under the command of Captain Austin wintered at Griffith Island in Barrow's Strait; but before seeking winter quarters, great joy and no little excitement was gaused by the discovery that the missing expedition under Sir John Franklin had passed their first winter (1845-6) at Beschey Island. The first traces of the lost ones were discovered by Captain

Penny. gined, th

¹ At Fran of preserved fost, and va Dr. Suthe while nfany

.

1859.1

Omma

graves

(vide

SEARCH BY SLEDGING PARTIES.

[1847-

1859.1

N.

ngaged in the missing ships. added a boat was sent by the eastward the Mackenzie Great Slave in exploring River and the It will thus t-line between le 70° on the be thoroughly

st liberal and to satisfy the urned in order missing ships a explored by sive, and great as necessarily shment of the iched, namely, and their fate, dark and pro-

Saptain Austin s Strait; but y and no little that the missin had passed and. Thé first d by Captain Ommaney of the Assistance at Point Riley,¹ and the graves of three of those who had died during that winter (vide page 213) were subsequently found by Captain

245



Penny. The neighbourhood was, as may well be imagined, thoroughly searched in the hope of finding a

¹ At Franklin's winter quarters were found several heaps consisting of preserved meat tins filled with gravel, raised to a height of two, fest, and varying in breadth from three to four yards.

Dr. Sutherland computed the number of these tins to be about 700, while nany more were also found scattered about during the search

LIFE OF-SIR JOHN FRANKLIN. [1847-

record, or document, that would afford some clue as to the direction it was intended that the *Erebus* and *Terror* should take after breaking out of winter quarters, but although diligent search was made nothing could be found. From this point all traces of the missing expedition ceased, and the veil of darkness and obscurity was again lowered, only to be lifted by Rae and M'Clintock at a later date

In the spring of 1851, under a careful and elaborate system of sledging, organised by Captain Austin on the lines originally laid down by Parry and James Ross, travelling parties were despatched to search in various directions. The only method by which the search could be efficiently arranged was, of course, to follow the general tenor of Sir John Franklin's instructions, in which both Wellington Channel and a route to the southward and westward of Cape Walker are mentioned; but it was also necessary for Captain Austin to provide for exhaustive searches in other directions. With this object in view Captain Penny undertook the examination of Wellington Channel, while Austin despatched three extended sledge expeditions to the westward—two were sent round Cape: Walker to the south-west, and one went due south into

for records. These tins were labelled "Goldner's patent," and had been supplied, under directions from the Admiralty, to the expedition as "preserved meat." From the fact that an enormous quantity of these tims supplied to the navy, were subsequently found to contain putrid meat, and from the fact that so large a quantity of meat as these empty tims were calculated to hold, could not have been used by the members of the expedition during their first winter, it is supposed that the defective condition of the sontents of the tims was discovered, and a survey of them ordered. If this surmise be a correct one, the loss of so large a proportion of what would be considered fresh, in contradistinction to saft, provisions would be most serious, and disastrous fate of the expedition. 1859.

the c Lieu as M Omm searc] north tenan covere thew 72° 49 James chann same t howev in the no reco ones, t of then Brown miles of were a spatche 1500 m unknow Thus

exertion to have traces of without one afte had not Franklin a secret a

[1847-

N.

me clue as to me and Terror quarters, but ing could be e missing exand obscurity e and M'Clin-

and elaborate Austin on the James Ross, ch in various earch could be v the general n which both ut it was also or exhaustive bject in view f Wellington ended sledge round Cape: te south into

tent," and had the expedition ous quantity of and to contain of meat as these en used by the it is supposed was discovered, orrect onc, the sidered, fresh, t serious, and bability to the

1859.]

STRANGE ABSENCE OF CAIRNS.

the channel now called Peel Sound. One of these, under Lieutenant M'Clintock, explored to the westward as far as Melville Island, while two parties, under Captain Ommaney and Lieutenant Sherard Osborn respectively, searched from Cape Walker to the south-west along the north and west coasts of Prince of Wales' Land. tenant Mecham, travelling in the same direction, dis-Lieucovered Russell Island, and Lieutenant Browne explored the western shore of Peel Strait as far south as latitude 72° 49'. The latter searching party, like that of (Sir James Ross in 1849, only on the other side of the same channel, was actually directing its energies along the same track taken by the Erebus and Terror; they were; however, at the time ignorant that they were following in the footsteps of Franklin, for, unfortunately, no cairn, no record, not even a trace had been left by the missing ones, that could afford a clue to those who were in quest of them as to the direction they had taken. Lieutenant Browne's travelling party actually reached within 150 miles of the position where the Erebus and Terror were abandoned. The different searching parties, despatched by Captain Austin, examined no less than 1500 miles of coast-line, 850 of which were hitherto unknown.

Thus everything that human forethought and human exertions could possibly devise or accomplish, appears to have been done to facilitate the discovery of some traces of the missing expedition; but it was unhappily without avail—the variout searching parties returned one after the other; only to report that their efforts had not been crowned with success, and the fate of Franklin remained as mysterious and as impenetrable a secret as ever.

LIFE OF SIR JOHN FRANKLIN.

The total absence of cairns along the route pursued, by Franklin is most unaccountable, for this well-known form of Arctic beacon is easily constructed from material always at hand; they form conspicuous landmarks, and their importance as such was well known to Franklin and his officers. If they had been erected, the direction for the search would have been indicated, and an enormous amount of labour would have been saved. while a successful issue of the search would possibly have been the result. The only reason that can be advanced for this apparent neglect, of what has always been considered as one of the most important duties of an Arctic explorer, is the supposition that the channels were comparatively clear of ice when the Erebus and Terror passed through, and that it was in consequence deemed inexpedient to delay the progress of the vessels by stopping to build cairns-a serious omission, however, for . their absence necessitated/the expenditure of much invaluable time, besides a great waste of money in the prosecution of a long and fruitless search.

With the exception of the *Enterprise* and *Investigator*, the ships that sailed from England in 1850 in search of Franklin, returned the following year; —indeed the *Prince Albert* did not even remain out a winter, but came home in the autumn of 1850, bringing the earliest intelligence to England of the fact that Franklin had passed his first winter at Beechey Island.

We will now turn to the proceedings of the Enterprise and Investigator. Sailing from England on the 20th January 1850, these vessels passed through the Straits of Magellan, and touching at the Sandwich Islands, proceeded at once to Bering's Strait; shortly, however, after entering the Pacific the two ships accidentally sepa[1847-

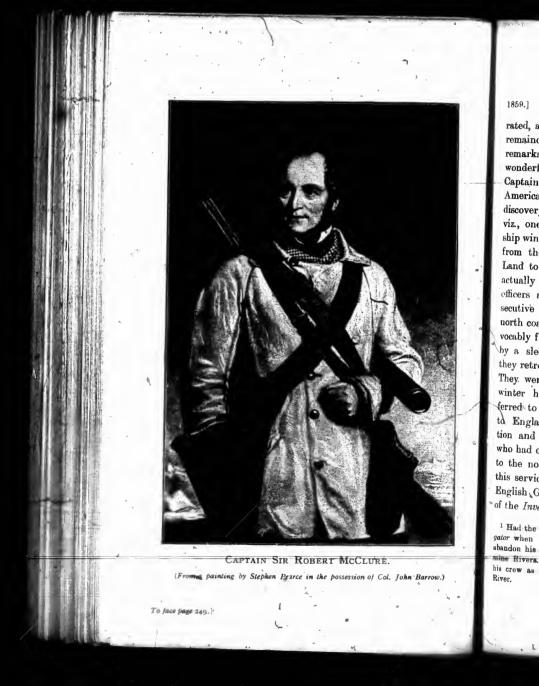
N.

Ø

route pursued. is well-known from material indmarks, and n to Franklin ed, the direccated, and an been saved, possibly have be advanced ays been cons of an Arctic hannels were is and Terror uence deemed ssels by stophowever, for ' of much innoney in the

and *Investi*d in 1850 in ear;—indeed out a winter, bringing the chat Franklin ad.

he Enterprise on the 20th h the Straits Islands, proowever, after entally sepa-



1859.] NORTH-WEST PASSAGE DISCOVERED.

rated, and they never joined company again during the remainder of the cruise. Both these vessels made remarkable, and, so far as Polar navigation is concerned, wonderfully successful voyages. The Investigator, under Captain M'Clure, sailed along the north coast of the American continent, and may be accredited with the discovery of the existence of two north-west passages, viz, one through Prince of Wales' Strait (where the ship wintered in 1850) into Melville Sound, and the other from the westward, round the north coast of Bank's Land to Melville Sound. The last-named passage was actually accomplished by Captain M'Clure and his officers and crew; for after having passed two consecutive winters in the Bay of God's Mercy on the north coast of Bank's Land, where their ship was irrevocably frozen up, their position was luckily discovered by a sledge party from the Resolute, to which ship they retreated when they abandoned the Investigator,1 They were subsequently, but not until after a fourth winter had been spent in the Arctic regions, transterred to the Phanix, in which ship they were brought tà England. They thus had the supreme satisfaction and honour of being the first, and only, people who had crossed from the Pacific Ocean to the Atlantic to the northward of America. In acknowledgment of this service the sum of \pounds 10,000 was awarded by the English Government to Captain M'Clure and the crew of the Investigator.

¹ Had the sledging parties from the *Resolute* not found the *Investi*gator when they did, it was the intertion of Captain M'Clure to abandon his ship and attempt a retreat on the Mackenzie or Coppermine Rivers. The result would inevitably have been as fatal to his crew as was Franklin's unsuccessful attempt to reach Back River.

ohn Barrow.)

LIFE OF SIR JOHN FRANKLIN.

In the words of the Select Committee of the House of Commons, appointed to consider the amount of the reward that should be given to the officers and crew of the *Investigator* for the discovery of a north-west passage—

"They performed deeds of heroism which, though not accompanied by the excitement and glory of the battle-field, yet rival, in bravery and devotion to duty, the highest and most successful achievements of war 1"

The intelligence of M Clure's success was first brought to England by Lieutenant Cresswell, one of the officers of the *Investigator*. At a public reception given to fifteer on his arrival at his native place, Lynn in the Lord Stanley, in referring to the discovery of the north-west passage, thus addressed him—

"It was a triumph that would not be valued the less highly because it was not stained by bloodshed—a triumph that was not embittered by any single painful or melancholy reminisgence—a triumph not over man, but over nature—a triumph which inflicts no injury, and which humiliates no enemy—a triumph not for this age alone, but for posterity—not for England only, but for mankind."

The voyage of the *Enterprise*, under Captain Collinson, was no less remarkable. Like the *Investigator*, she also sailed along the north coast of America, and wintered in 1851 at the south extreme of Prince of Wales' Strait. Thence she worked her way to the eastward, spending her next winter in Cambridge Bay, at the east extreme of Dease Strait, and not more than 150 miles from the position reached by the *Erebus* and *Terror* when those ships were abandoned. In the spring of 1853, travelling parties from the *Enterprise* actually passed within a 'very few miles unfortu discoven It is mo William distant, visited, Rae and by Collin vivors of been ali

the 6th

and rem

the Arct

On the 1851, mu the unsu when the somewhat the Prince Island. I was re-equ and despaunder the of explorin

During North Sor Thence Mr

¹ The veter, panion in his a Albert on this the French na afterwards un Wellington Ch

1859.]

LIN. [1847. ee of the House amount of the ficers and crew of a north-west 1859.]

ich, though not f the battle-field, the highest and

as first brought of the officers ption given to place, Lynn in he discovery of im—

d the less highly riumph that was ancholy reministure—a triumph es no enemy—a psterity—not for


otain Collinson, igator, she also and wintered Wales' Strait. ward, spending east extreme of from the position those ships twelling parties in a 'very few LADY FRANKLIN'S EFFORTS."

miles—not more than twenty—from the spot where the unfortunate vessels had been left, but unhappily without discovering any remains of them, or traces of their crews. It is most unfortunate that the western shore of King William Island, which was only about forty-five miles distant, should have been neglected; for had it been visited, the traces that were afterwards discovered by Rae and M'Clintock would assuredly have been found by Collinson, although we cannot think that any survivors of the expedition could at that time have been alive. The *Enterprise* returned to England on the 6th May 1855, after one of the most adventurous and remarkable voyages that has ever been made in the Arctic Seas.

On the return of the ships from Lancaster Sound in 1851, much disappointment was not unnaturally felt at the unsuccessful result of the search, more especially when the hopes and expectations of the public had been somewhat raised by the news taken home in 1850, by the *Prince Albert*, relative to the traces found at Beechey Island. Immediately on the return of that vessel she was re-equipped for Arctic service by Lady Franklin, and despatched in the summer of the following year, under the command of Mr. Kennedy, for the purpose of exploring Prince Regent Inlet.¹

During this voyage Bellot Strait, a channel separating North Somerset from Boothia Felix, was discovered. Thence Mr. Kennedy prosecuted the search to the west

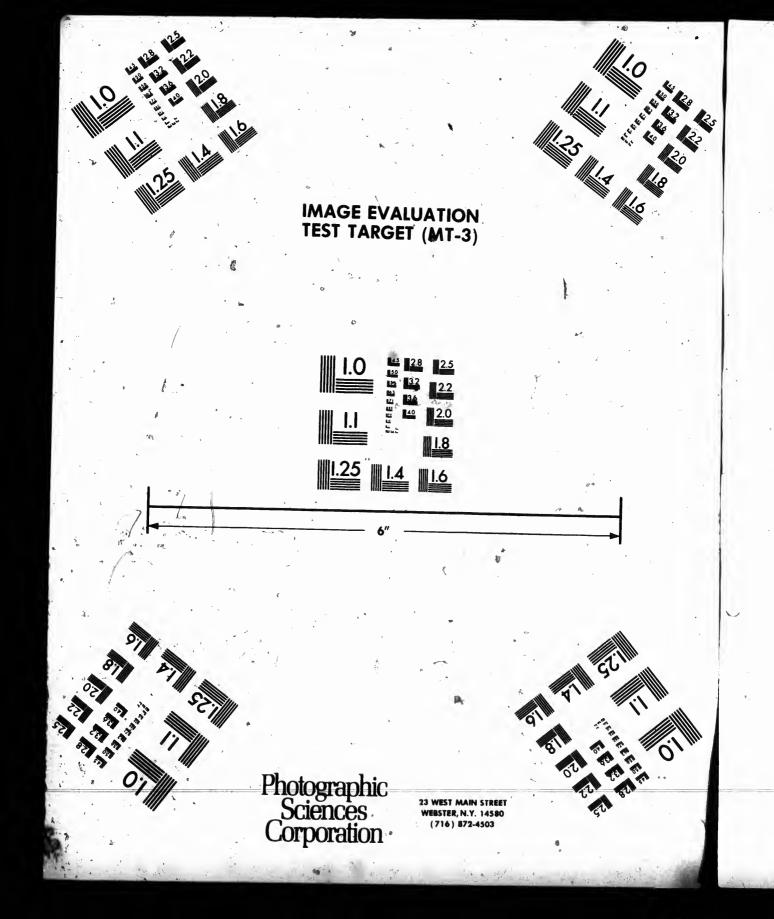
¹ The veteran John Hepburn, Franklin's faithful follower and companion in his adventurous land journey in 1819, served in the *Prince Albert* on this expedition; also Lieutenant Bellot, a gallant officer of the French navy, who had volunteered for the service, and who was afterwards unfortunately drowned, while leading a sledge party in Wellington Channel.














LIFE OF SIR JOHN FRANKLIN. [1847-

and north, as far as the north-east point of Prince of Wales' Land, which is only about thirty miles from Cape -Walker. He regained his ship by making the complete circuit of North Somerset.

Here again the searching parties seem to have been actuated by the same unfortunate fatality as in former expeditions. Had Mr. Kennedy directed his steps to the south-west in accordance with his instructions, instead of exploring to the north-west, traces of those he was in search of would assuredly have been discovered. It seems almost incredible that so many of our searching parties should have examined, and thoroughly explored, the region in the immediate neighbourhood of the disastwous retreat of our fellow-countrymen, and yet just missed finding traces of them, or any evidence to show that they had visited the locality.

Lady Franklin, not satisfied with what had been accomplished, or rather with the want of success that had attended the various efforts to obtain tidings of her husband and his brave companions, fitted out the little screw steamer *Isabel*, and despatched her under the command of Commander Inglefield in the autumn of 1852. He returned after an absence of three months, having sailed to the head of Baffin's Bay, and having looked into Smith's Sound, but without adding or obtaining any information of importance, relative to the missing expedition.

In the early part of 1852 elaborate preparations were again made by the Government for a renewal of the search. The ships that had recently returned under Captain Austin, the Assistance, Resolute, Intrepid, and Pioneer, were brought forward, refitted and again made efficient for Arctic service. These vessels were placed

in the second

1859.]

under 1 who fle three v M'Clint Captain depôt o April 18

Sir Ed of his ve Channel were to j These or Sir John entrance hoped th ing expeportion d view of *Investiga* was supp Melville

The di guidance ignored, ordered t the west Franklin matter of avoid atter Island, in rienced an to Melvill of Sir Edu

LIN. [1847-

nt of Prince of miles from Cape og the complete

1859.]

a to have been y as in former d his steps to uctions, instead those he was in 'ered. It seems arching parties explored, the the disastrous et just missed to show that

hat had been of success that ain tidings of fitted out the ed her under n the autumn three months, y, and having ut adding or relative to the

parations were enewal of the turned under *Intrepid*, and again made were placed

MISDIRECTION IN THE SEARCH.

under the command of Captain Sir Edward Belcher, who flew his pendant in the Assistance. The other three vessels were commanded respectively by Kellett, M Clintock, and Sherard Osborn. The North Star, under Captain Pullen, was also attached to this squadron as a depôt or relief ship. They sailed from Woolwich in April 1852.

Sir Edward's instructions were, briefly, to despatch one of his vessels, accompanied by a steamer, up Wellington Channel, while the other ship and remaining steamer were to push westward in the direction of Melville Island. These orders were ostensibly based on the knowledge that Sir John Franklin had passed his first winter at the entrance to Wellington Channel, and it was therefore hoped that by searching that strait, traces of the missing expedition might be found. The object of sending a portion of the squadron to the westward, was with the view of meeting any of the travelling parties from the *Investigator* and *Enterprise*, which might possibly, it was supposed, have reached positions in the vicinity of Melville Island.

The directions given to Sir John Franklin for his guidance in the route he was to pursue were again ignored, and the searching vessels were particularly ordered to devote their attentions to the north and to the west, and not to the *south-west*, the course that Franklin had been expressly enjoined to take! As a matter of fact, Sir John had been specially warned to avoid attempting the passage to the westward by Melville Island, in consequence of the difficulties from ice experienced and reported by Sir Edward Parry, yet it was to Melville Island and its vicinity, that the attention of Sir Edward Belcher was especially directed. It must

LIFE OF SIR JOHN FRANKLIN.

not however be forgotten that these orders were, in all probability, issued in view of the apprehensions then being felt regarding the safety of M⁴Clure and Collinson, and the expedition was intended to succour and relieve them equally with the prosecution of the search for Franklin.

The western expedition, under Captain Kellett, was ordered to establish depôts of provisions on Melville Island, and they were likewise directed to send "travelling parties in a westerly direction for the purpose of searching for traces of Sir John Franklin," and presumably also with the object of obtaining intelligence of Collinson and M'Clure. Both parties, it will be observed, were ordered to search localities to the north of Barrow's Strait, for an expedition that had been specially directed to proceed to the south-west of that channel! These apparently extraordinary orders issued in accordance, it is stated, with the view experienced Arctic officers, and the existing popular feeling at the time.

It will be unnecessary to enter into any detailed account of these expeditions. Suffice it to say, that Sir Edward, with the *Assistance* and *Pioneer*, wintered in Northumberland Sound, having successfully taken his ships up Wellington Channel to latitude 76° 52'. Kellett, with the *Resolute* and *Intrepid*, wintered at Dealy Island, on the south side of Melville Island, while Captain Pullen, in the *North Star*, passed the winter at Beechey Island. From these several stations both sledge and boat expeditions were despatched to search in every direction, and much good and useful geographical work was achieved. Commander M'Clintock, with his usual energy, explored Melville and Prince Pat-

1859.]

[1847.

rick Isla officers e of Bathu during on that a re-Island, c Investigat was disco and crew has alrèad Edward at Beech his ship Wellingto the second lett, who and compo

In the set best know the expedi all four sh to England last name land under summer o stores and The sub

of Barrow Bay, and i by an Amthe United nishes a re of the curre

IN.

[1847.

1859.7

THE SHIPS ABANDONED.

lers were, in all ehensions then ure and Collino succour and of the search

n Kellett, was as on Melville send "travelthe purpose of lin," and preig intelligence es, it will be to the north that had been havest of that y orders the view

any detailed to say, that seer, wintered safully taken ude 76° 52'. wintered at Island, while d the winter stations both seful geogra-M'Clintock, I Prince Pat-

rick Islands to their northern extremities, while other officers examined, and accurately delineated, the coasts of Bathurst, Melville, and Cornwallis Islands. It was during one of these expeditions, in the autumn of 1852, that a record was found at Winter Harbour, in Melville Island, containing the important information that the Investigator was frozen up in the Bay of Mercy; she was discovered the following summer, and the officers and crew rescued and taken on board the Resolute, as has already been related. In the summer of 1853 Sir Edward Belcher ordered all the ships to rendezvous at Beechey Island; but before reaching that place his ship and the Pioneer were beset in the ice in Wellington Channel, where he was compelled to pass the second winter. A similar fate befell Captain Kellett, who also, with his two ships, was caught by the ice, and compelled to winter in the pack in Melville Sound.

In the following year, for some unaccountable reason best known to Sir Edward Belcher, the commander of the expedition issued directions for the abandonment of all four ships, and the officers and crews were conveyed to England in the North Star; Talbot and Phoenix. The last named steamer had been despatched from England under the command of Captain Inglefield in the summer of 1854, accompanied by a transport with stores and provisions for Sir Edward's ships.

The subsequent wonderful drift of the *Resolute* out of Barrow's Strait, Lancaster Sound, through Baffin's Bay, and into Davis Strait, where she was picked up by an American whaler, and afterwards presented by the United States Government to our Admiralty, furnishes a remarkable proof of the force and direction of the current in that region.

LIFE OF SIR JOHN FRANKLIN. [1847-

1859.]

The wholesale abandonment of a fine squadron, without apparently any reason, was a great blow not only to the search for Franklin, but also to Arctic exploration generally. The Government, on the return of Sir Edward Belcher, regarded the fate of Franklin as conclusive; they decided that no further steps should be taken in the matter, and they allowed private enterprise to step in and solve the problem of that fate. the solution of which should undoubtedly have been the work of the nation. The apathy displayed by England at this time, in its bounden duty to use every effort to obtain reliable intelligence regarding its missing sons, was in striking contrast to the feeling that animated the hearts of our American kinsmen, who had already done so much to assist us in our search for the lost expedition.

In May 1853 the schooner Advance, fitted out by private subscription (the main burden of the expense being borne by Messrs. Henry Grinnell and George Peabody), and under the auspices of the United States Government, sailed from New York under the command of Dr. Elisha Kane, an accomplished and enterprising officer, who had served as surgeon under De Haven in the same vessel, the Advance, in 1850. Under the impression that Franklin had proceeded in a northerly direction, for reasons that it is needless to discuss here, except that the supposed existence of an open Polar sea was the principal reason for determining the direction of the search, Dr. Kane sailed up Baffin's Bay into Smith's Sound.

This expedition, so far as the search for Franklin is concerned, was, as might be anticipated from the direction in which it was ordered to proceed, a failure; but it led to important geographical discoveries, the principal be Sound. from b in wint this wa which a

Here unable After n half-sta Danish whence arriving Mean Bay Con mittee E coast of

Magnetic the wint his order in Pelly informati people he silver spot to the offit *Terror*; t fate of ou

Having elicited fr cured as ceeded to in the prothe insular

LIN.

[1847.

uadron, without ow not only to ctic exploration return of Sir ranklin as consteps should be private enterm of that sate, edly have been y displayed by uty to use every ding its missing beling that anismen, who had

d out by private ense being borne Peabody), and as Government, and of Dr. Elisha officer, who had the same vessel, sion that Frankion, for reasons pt that the supas the principal the search, Dr. Sound.

for Franklin is from the direc-, a failure ; but eries, the prin-

1859.]

RAE'S DISCOVERIES.

cipal being the exploration of the southern part of Smith's Sound. The little *Advance*, after many narrow escapes from being destroyed by, the ice, was eventually secured in winter quarters in Rensseläer Bay, in latitude $78^{\circ} 38'$; this was, at the time, the highest northern latitude in which any ship had passed a winter.

Here two winters were spent when, as they were unable to extricate her from the ice, she was abandoned. After many perils and privations, Dr. Kane and his half-starving party succeeded in reaching, by boats, the Danish settlements on the west coast of Greenland, whence they eventually took passage to New York, arriving in that city on the 11th October 1855.

Meanwhile Dr. Rae was sent in 1853 by the Hudson's Bay Company to connect his discoveries round Committee Bay, with those of Sir James Ross on the western coast of Boothia Felix, in the neighbourhood of the Magnetic Pole. In the spring of 1854, having passed the winter in Repulse Bay, he started in prosecution of his orders. On the 20th of April he met some Eskimos in Pelly Bay, from whom he received much of the information detailed at page 231, et seq. From these people he also obtained various small articles, such as silver speons, forks, &c., which had undoubtedly belonged to the officers and men of the ill-fated ships *Erebus* and *Terror*; the finding of these articles seemed to place the fate of our unfortunate countrymen beyond all doubt.

Having collected as much information as could be elicited from these nomadic tribes, and also having procured as many relics as could be obtained, Rae proceeded to carry out the main object of his expedition, in the prosecution of which he succeeded in establishing the insularity of what had hitherto been called the King

William Land of Ross. He then returned to England in order to report the important information he had obtained to the authorities.

The account brought home by Rae was considered by the Admiralty, already lukewarm regarding the desirability of further search, conclusive evidence as to the inutility of any further expenditure of money, in following up the traces thus revealed of the missing expedition. The discovery of the relics was considered by them, as final evidence of the fate of the entire party, and by paying Rae the reward offered to any person who should produce positive intelligence of the actual fate of Franklin and his followers, the Admiralty thought they would, finally and for ever, settle the matter of further search, and thus be relieved of further responsibility in the matter. It was therefore decided to pay Dr. Rae the sum of £10,000 as a reward for his discovery.

But although the Government appeared, or pretended, to be satisfied, popular feeling was still clamorous for a continuation of the quest, until, at any rate, more conclusive and satisfactory evidence regarding the actual existence, or otherwise, of some of our countrymen could be ascertained. With this object in view, and in order to allay public feeling on the matter, the Hudson's Bay Company, acting under orders from the Government, despatched Mr. James Anderson, a chief factor in their employ, down the Great Fish River, for the purpose of communicating with the Eskimos and thus obtaining reliable information relative to the report brought home by Rae. This expedition was undertaken in the summer of 1855. Anderson reached Point Ogley at the mouth of the river, and examined the coast and island in its vicinity, and though undoubted traces of the

1859.]

[1847

missin cover men, r of pap any fu had trathe hop and rel

Lady far fro ment a which t further ment w She ha at her the obje tion; in work wa be made beloved Her vie of scienc had beer were the June 18 men and ston, urg

"To sat which has

Detaile the prosp

[1847

IN.

ned to England . mation he had

s considered by ling the desirence as to the oney, in follownissing expediconsidered by the entire party, any person who a actual fate of y thought they ther of further esponsibility in pay Dr. Rae liscovery.

l, or pretended, clamorous for ny rate, more ding the actual ntrymen could v, and in order Hudson's Bay Government, factor in their the purpose of hus obtaining port brought ertaken in the nt Ogle, at the ast and island traces of the

1859.] LADY FRANKLIN'S FURTHER EFFORTS.

missing expedition were apparent, he failed to discover the remains of any of our unfortunate countrymen, nor did he succeed in finding the alightest scrap of paper, document, journal, or record that could throw any further light on the fate of those poor fellows, who had travelled thus far after abandoning their ships, in the hope—a vain one as it proved—of obtaining succour and relief.

Lady Franklin, it may very justly be surmised, was far from satisfied at the stand taken by the Government at this juncture, and at the apparent apathy with which the Admiralty received all suggestions relative to further endeavours to unravel the mysterious entanglement which surrounded the fate of the lost explorers. She had already fitted out four ships, almost entirely at her own expense, which had been despatched with the object of discovering traces of the missing expedition; in spite of Rae's discoveries she still felt that the work was unaccomplished, and that further efforts should be made to dispel the mystery in which the fate of her beloved husband and his brave men was still wrapped. Her views were warmly supported by the leading men of science of the day, besides all those naval officers who had been engaged on Arctic service, and whose opinions were therefore of unquestionable value. On the 5th of June 1856, a memorial, signed by numerous scientific men and Arctic officers, was presented to Lord Palmerston, urging the necessity of further research-

"To satisfy the honour of our country and clear up a mystery which has excited the sympathy of the civilised world."

Detailed plans as to the locality to be searched and the prospects of success, were all clearly and succinctly

LI

260

LIFE OF SIR JOHN FRANKLIN. [1847-

1859.]

expressed and submitted; but all to no purpose—the Government had fully made up its mind that no further search, at the public expense, should be undertaken, and they resolved to abide by their decision. This memorial was followed by a letter from Lady Franklin,¹ the nobleminded widow of the gallant commander of the lost expedition, dated December 2, 1856, and addressed, as the memorial, to Viscount Palmerston. In it she urged the necessity of continued search, pointing out that as the locality was now practically known, the area of exploration would necessarily be considerably limited, and she hoped, and expected, that a renewal of the search would, at any rate, result in obtaining satisfactory evidence of the actual fate of the lost expedition.

These touching appeals, affecting a country's honour as well as arousing its sympathy, were, however, of no avail; the Government turned a deaf ear to all entreaties for further research, and intimated that as the reward for ascertaining the fate of the missing expedition had already been paid to Dr. Rae, they were not prepared to reopen the question, by the further expenditure of a large outlay of money, and the probable sacrifice of many valuable lives, in vain and, what they supposed to be, quixotic endeavours to obtain more definite information regarding the fate of Sir John Franklin and his lost companions.

Under these discouraging circumstances, Lady Franklin resolved to endeavour to accomplish by private enterprise, that which the Government had declined to

¹ Lady Franklin had also written several letters to the Admiralty urging the necessity of continued search, and protesting against the reward of $\int ro, \infty 0$ being paid to Dr. Rae.

under althou Aid her o little a mand energe than v for the tenant service tain in services his priv tion.] Provisi on boar the 1st M'Clint in ender Erebus : his exer of the l "the pe panions. Every gallant proved reached, water, M of Augu

in the p

all that

1859.] M'CLINTOCK'S SEARCH EXPEDITION.

purpose—the at no further ertaken, and his memorial h,¹ the nobleof the lost uddressed, as In it she pointing out known, the considerably t a renewal in obtaining. he lost expe-

try's honour wever, of no all entreaties the reward pedition had not prepared enditure of a sacrifice of ney supposed lefinite infornklin and his

Lady Frankprivate endeclined to

the Admiralty

undertake the responsibility of attempting to carry out, although backed by the resources of a wealthy country.

261

Aided by private subscriptions, but principally at her own expense, she purchased and fitted out the little steam yacht Fox, of 177 tons burthen. The command of the vessel was given to that able and most energetic of Arctic navigators, Captain M'Clintock, than whom no better man could have been selected for the appointment. With him were associated Lieutenant Hobson, R.N., "already distinguished in Arctic service," and Captain Allen Young, an experienced captain in the mercantile marine, who not only offered his services gratuitously, but also contributed largely from his private fortune towards the expenses of the expedition. Dr. David Walker was the surgeon and naturalist. Provisions and stores for twenty-eight months were put on board, and the little 'vessel sailed from Aberdeen on the 1st of July 1857. The only instructions received by M'Clintock were to act according to his own judgment in endeavouring to rescue "any possible survivor of the Erebus and Terror," and to leave no stone unturned in his exertions to recover some of the documents or records of the lost expedition, and, as Lady Franklin enjoined, "the personal relics of my dear husband and his companions."

Everything went well with the little craft and her gallant crew until Melville Bay, a locality that has proved so fatal to many a well-found whaler, was reached, when, in attempting to cross to the north water, M'Clintock was stopped by the ice in the middle of August, and eventually the *Fox* was frozen firmly in the pack. For 242 days was she beset, drifting all that long cold winter helplessly to the southward,

[1847-

262

LIFE OF SIR JOHN FRANKLIN. [1847.

until released on the 25th April 1858, after having been carried in her icy fetters, from latitude 75° 30' to 63° 30'.N., a distance of 1194 geographical miles! It is impossible to imagine the suspense and anxiety passed by all on board during that fearful winter. LAs M'Clintock significantly writes, after one more than usually exciting day of danger—

"After yesterday's experience 1 can understand how a man's hair has turned grey in a few hours."

Immediately his ship was released, this energetic officer pushed northwards a second time, regretting the delay entailed by the besetment, but in no way daunted by the dangers he had encountered, and the hardships and anxieties he and his men had experienced.

More fortunate this time, the little Fox succeeded in passing through Melville Bay, and, without much difficulty, proceeded up Lancaster Sound to Beechey Island. Here they erected the marble tablet sent out by Lady Franklin to be set up to the memory of the lost crews of the *Erebus* and *Terror*, in the immediate neighbourhood of the place where they had passed their first winter. This tablet was left at Godhaven by the American expedition, that was sent in search of Dr. Kane in 1855, where it was found and brought on by M'Clintock. It bears the following inscription :—

This st office Lieut comp

1859.]

MONUMENT ON BEECHEY ISLAND.

TO THE MEMORY OF

FRANKLIN,

CROZIER, FITZJAMES,

AND ALL THEIR GALLANT BROTHER OFFICERS AND FAITHFUL COMPANIONS WHO HAVE SUFFERED AND PERISHED IN THE GAUSE OF BOIENCE AND THE SERVICE OF THEIR CONTRY.

THIS TABLET

IS ERECTED NEAR THE SPOT WHERE THEY PASSED THEIN FIRST; ARCTIO WINTER, AND WHENCE THEY ISSUED FORTH TO CONQUER DIFFICULTIES OR

TO DIE.

TO COMMEMORATE THE ORIEF OF THEIR ADMIRING COUNTRYMEN AND FRIENDS, AND THE ANGUISH, BUBDUED BY FAITH, OF HER WHO HAS LOST, IN THE HEROID LEADER OF THE EXPEDITION, THE MOST DEVOTED AND AFFECTIONATE OF HUTBRADDR.

"And so He bringeth them unto the Haven where they would be."

~ 1855.

This stone has been entrusted to be affixed in its place by the officers and crew of the American expedition, commanded by Lieutenant H. J. Hartstein, in search of Dr. Kane and his companions.

> This tablet having been left at Disco by the American expedition, which was unable to reach Beechey Band, in 1855, was juit on board the Discovery yacht for, and is now set up here by Captain M°Clinick, R.N., commanding the final expedition of search for ascertaining the fate of Sir John Franklin and his companions, 1538.

1859.1

after having tude 75° 30' phical miles! and anxiety winter, 1As e more than

[1847-

erstand how a

ergetic officer ing the delay y daunted by hardships and

t succeeded in at much diffisechey Island. out by Lady y of the lost he immediate ý had passed left at Godnat was sent it was found the following

On the morning of the 16th of August the little Fox steamed away from Beechey Island, a locality fraught with many interesting associations, and pushed gallantly on with the object of passing through Peel Strait; but, in consequence of the great accumulation of unbroken ice in the channel, this intention was abandoned, and a course was steered up Prince Regent Inlet towards Bellot Strait. The adoption of this route appeared to M'Clintock to offer the best prospect of getting to the place which he was desirous of reaching, namely, the mouth of the Great Fish River and the western shore of King William Island, for this was the locality indicated by the Eskimos at Pelly Bay, from whom the relics and information had been obtained by Dr. Rae five years previously, where, it was hoped, further intelligence would be forthcoming.

On the 19th of August they were at Port Leopold, and on the following day were off Fury beach, with very little ice in sight; shortly afterwards, however, they encountered much loose ice coming out of Brentford Bay. Here they had a narrow escape from destruction, being beset by heavy pack ice, which carried the little Fox, at the rate of nearly six miles an hour, within 200 yards of the rocks. Fortunately this particular danger was averted, and they succeeded in extricating their vessel from the pack, leaving the huge masses of ice to be dashed violently against each other, and carried wildly hither and thither, by the various whirlpools caused by the rapidity of the tides and currents in Bellot Strait. Eventually, after numerous unsuccessful attempts to proceed, during which she passed three times through the strait, only to be stopped by heavy ice held fast by rocks and islets situated two miles beyond its

1859.]

[1847.

western in Port the 28th Sledgi the purpo hood of t of laying the route extended the main fate of Fr The wir parations summer. was as fol two men, dogs, and days, was the object it was expe Allen Your vance depôt ney along t was left in in search of beyond the On the n

being about the little Fo. tasks. In s some of the animals wer accomplish

[1847.

he little Fox

ality fraught

hed gallantly

Strait ; but,

ndoned, and

alet towards

appeared to

tting to the

namely, the

estern shore

the locality

from whom

ned by Dr.

ped, further

rt Leopold,

beach, with

s, however,

f Brentford

destruction,

d the little

within 200

ılar danger

ating their

sses of ice

and carried

whirlpools

currents in

nsuccessful

three times

vy ice held

beyond its

of unbroken

1859.]

PLANS FOR SPRING JOURNEYS.

wester outlet, the Fox was secured in winter quarters in Port Kennedy, at the castern end of the strait, on the 28th September 1858.

Sledging expeditions were at once undertaken for the purpose of exploring the country in the neighbourhood of their winter quarters, and also with the object of laying out depôts of provisions as far as possible on the routes to be followed during the spring, when extended travelling parties would be despatched to fulfil the main object of the expedition, viz, to ascertain the fate of Franklin and those under his command.

The winter was passed in making the necessary preparations for the arduous work of the spring and summer. The plan for the preliminary spring journeys was as follows :- Captain M'Clintock, accompanied by two men, with a couple of dog-sledges dragged by fifteen dogs, and provisioned for an absence of twenty-four days, was to travel towards the Magnetic Pole with the object of communicating with the Eskimos, who, it was expected, would be found in that locality, while Allen Young, with a dog-sledge and four men, was to advance depôts of provisions in readiness for his main journey along the coast of Prince of Waies' Land. Hobson was left in charge of the Fox, with orders to send out in search of these two parties, should they remain absent beyond the period for which they were provisioned.

On the 17th February, the temperature at the time being about 40° below zero, M'Clintock and Young left the little Fox to carry out their allotted and self-imposed tasks. In spite of the intense cold, and the lameness of some of the dogs, and the repeated fits with which these animals were frequently attacked, they were able to accomplish an average daily distance of about fifteen

266

LIFE OF SIR JOHN FRANKLIN.


or eighteen miles. For several days the weather was so severe that the mercury for their artificial horizons remained in a frozen state, and the rum had to be thawed before it could be used. On the 1st of March M'Clintock reached the position of the Magnetic Pole, where he was fortunate enough to meet the Eskimos he was in search of. One of these men was found to be in possession of a naval uniform button. When questioned regarding it, he said it had come to him from some white men, who had died from starvation on an island at the mouth of a river, and that they had obtained the iron, from which the knives in their possession were made, from the same source. Being joined by the remainder of the tribe, M'Clintock was able to obtain by barter more relics of the lost expedition, consisting principally of silver spoons and forks belonging to officers of the Erebus and Terror, a silver medal the property of Mr. A. M'Donald, assistant surgeon of the Terror, and other articles, thus setting at rest all doubts that might have been entertained regarding the fate of Franklin's unfortunate ships and their unhappy crews.


The Eskimos on being closely interrogated denied having personally seen any of the white men, although one man acknowledged to having seen their bones on the island where they died. Another said that a ship with three masts had been crushed by the ice to the west of King William Island, but that all the people had landed in safety; the vessel, however, sunk, so that nothing of value was obtained from her. The information thus obtained corroborated the statements made by the Eskimos to Dr. Rae; it also accounted for the disappearance of one of the ships, but gave no information regarding the ultimate fate of the other.

[1847.

J. [1847-

weather was icial horizons n had to be ist of March lagnetic Pole, the Eskimos s found to be When questo him from vation on an they had obtheir posses-Being joined was able to pedition, conrks belonging ver medal the urgeon of the rest all doubts ng the fate of happy crews. ogated denied men, although heir bones on d that a ship the ice to the all the people sunk, so that The informanents made by d for the dis-10 information





1859.] START OF THE SLEDGING PARTIES.

Having obtained all the information, and collected all the relics that could be gathered from these people, M'Clintock returned to the *Fox*, in order to prepare for the more extended and important journeys that were in contemplation. During this journey, of twenty-five days' duration, he travelled a distance of 360 miles, and added to our charts no less than 120 miles of coast-line previously unknown. The mean temperature during the time the sledging parties were away, was 62° below freezing-point (Fahr.). Young had also successfully accomplished the work allotted to him, having advanced depôts of provisions, some seventy miles from the ship, on the coast of Prince of Wales' Land.

On the 2nd of April, the two principal sledging parties, under the command respectively of Captain M'Clintock and Lieutenant Hobson, left the *Fox*, provisioned for an absence of about eighty-four days. Each party consisted of a sledge dragged by four men, besides a dog-sledge and dog driver. Allen Young left the ship five days later in search of the ship supposed to have been wrecked on the coast of Prince of Wales' Land.

The two parties, those of M'Clintock and Hobson, travelled together until they reached Cape Victoria on the 28th, when they separated,¹ the latter to explore the western shore of King William Island from Cape Felix to the southward, and to make a diligent search for the ships and records; while M'Clintock proceeded to examine the east coast in a southerly direction,

¹ This arrangement was due to the generous resolve of M'Clintock, who, knowing from his spring journey that Franklin's crews had landed on the west coast of King William Island, magnanimously ient Lieutenant Hobson in that direction, feeling sure that the first traces of the lost expedition would be found there; he did this in order to eusure that officer's promotion.

CK. I. John Barrow.)

towards the Great Fish River. Before separating, they ascertained from some Eskimos whom they met, that two vessels had been seen by the natives of King William Island; that one had been crushed by the ice and sunk in deep water, and that the other had been forced on shore, and was much injured. In the latter ship was found the body of a tall man, who was reported to have had long teeth.¹

The Eskimos are unable to comprehend or realise intervals of time, but it was supposed that these vessels had been seen by them some years ago, and in the fall of the year, i.e., August or September. M'Clintock was further informed that a number of white men from these ships were seen journeying with a boat, or boats, in the direction of the Great Fish River, at the mouth of which their bones were, it was said, found the following winter. This was all the information they were able to obtain from the natives, but it was of a most important nature, for it informed them that the existence of the missing ships was actually known to the Eskimos; that one had disappeared under the ice, and that the other had been stranded; it was therefore safe to infer, with regard to the latter ship, that it was within the bounds of possibility to discover the locality in which she had been wrecked, in which case they might perhaps find some important records or documents relating to the expedition.

On the 8th of May M'Clintock reached King William Island, and visited a snow village in which he found some thirty or forty inhabitants. From these people he

¹ This appearance of "long teeth" is supposed to be attributable to the disease of which the unfortunate man had probably died, i.e., sourvy.

1859.]

[1847-

purchased tials, or o Lieutenan besides o tained from spoons we

The na one of the on the w little rem appropriat books, doo they said, destroyed said that-

"The wh Great River

No satisfa white men they died, Pushing

of May, ar ice at the c Island was barren ress relics, and indications the island. country has snow. On mainland in

N. [1847.

re separating, om they met, tives of King ushed by the she other had ured. In the man, who was

nd or realise t these vessels nd in the fall Clintock was te men from oat, or boats. at the mouth ound the folion they were ras of a most at the existmown to the r the ice. and therefore safe that it was r the locality ch case they ords or docu-

King William ich he found ese people he

be attributable obably died, i.e.,

1859.] RELICS RECOVERED FROM ESKIMOS.

purchased several pieces of silver plate, on which the initials, or crests, of Sir John Franklin, Captain Crozier, Lieutenant Fairholme, and Dr. M'Donald were engraved, besides other articles that had undoubtedly been obtained from the missing expedition. The silver forks and spoons were readily exchanged for a few needles.

The natives informed M'Clintock that the wreck of one of the ships was about five days' journey from them, on the west coast of King William Island, but that little remained of it, as everything of use had been appropriated and carried off by their countrymen. No books, documents, or printed matter had been saved, they said, from the wreck, but had all, long ago, been destroyed by exposure to the weather. They further said that—

"The white men dropped by the way, as they went to the Great River; that some were buried, and some were not."

No satisfactory approximation of the numbers of the white men, or the interval of time that had elapsed since they died, could be ascertained.

Pushing onwards, Point Ogle was reached on the 12th of May, and the same night the party camped on the ice at the entrance of the Great Fish River. Montreal Island was subsequently carefully examined, but with barren results, for there was a total absence of all relics, and no vestige of a carr could be found, or any indications that our missing countrymen had even visited the island. It must, however, be remembered that the country had not then emerged from its wintry garb of snow. On the 18th M'Clintock crossed over to the mainland in the neighbourhood of Point Duncan, and on

¹ Voyage of the Fox, by Sir Leopold M'Clintock.

LIFE OF SIR JOHN FRANKLIN. [1847-

the following day commenced his return journey. Recrossing the strait to King William Island, the southern shore was examined, but without finding any traces of those whom they were seeking, neither did they find any signs of the wreck spoken of by the natives, until they reached the vicinity of Cape Herschel, when, shortly after midnight on the 25th of May, M Clintock suddenly came upon a human skeleton lying face downwards, on the crest of a ridge, with its head towards the Great Fish River. The bones were bleached perfectly white. It was supposed to be the remains of a young man, and from the dress, was thought to be a steward, or officer's servant. M'Clintock was under the impression that the poor fellow had selected the bare ridge top as offering the easiest road for walking, and to have fallen on his face and d _ in the position in which his remains were Although diligent search was made, no records, found. or other relics, could be found, until a spot about twelve miles from Cape Herschel was reached, when a small cairn that had been constructed by Hobson was discovered, in which was found a note from that officer addressed to M'Clintock, containing the important and interesting revelation, an account of which has already been given in a previous chapter, namely, the discovery of the only known record left by the survivors of the Erebus and Terror, that tells us the sad mournful history of the missing expedition.

This touching but interesting document, a reduced fac-simile of which is here produced, was found by Lieutenant Hobson at Point Victory, on the north-west coast of King William Island. The important and exciting news it communicated was written round the margin of a printed form, usually supplied to ships with in the firm of the second seco


REDUCED (Reproduced from To face page 270.]

[1847-

ourney. Rethe southern any traces of they find any s, until they vhen, shortly ock suddenly wnwards, on is the Great fectly white. ng man, and d, or officer's sion that the p as offering allen on his emains were , no records. about twelve hen a small son was disthat officer portant and has already he discovery vivors of the oournful his

t, a reduced as found by north-west tant and exround the o ships with

10 milareda. The dee 28 of the Long. 98.23 W. **Southander** Ka l WHOEVER finds this paper is requested to forward it to the the Admiralty, London. with a note of the time and place at which it was found : or, if more convenient, to deliver it for that purpose to the British ч. Consul at the nearest Port. QUINCONQUE LIOUT puer est pris d'y marquer le tems et lieu ou il l'aura trouvé. et de le rvenir au phitot au Secretaire de l'Amiraut. Britannique à Londres. CUALQUIERA que hallare oste Papel, se le suplica de enviario al Secretaria del Alminantargo, en Londrés, con una nota del tiempo y del lugar eff donde se halló. Ean ieder die dit P wordt hiermede verzogt, om hat ve. ten spoedige an den Heer Minister van der ine der Ned of wel aan den Secretaria den che Admirali by te voogen oene Note. de de tvd Papier is gevonden gewordent FINDRARN of dette Paper FORDRARM of dotte Providence near Leilighed gives, at sende mme til Admiralitets Secretairen i London, eller normeste Episbedsmand i Danmark, Norge, eller Sverrig. Tiden og Stædit hvor dette er fundet önskes venskabeligt pas WER diesen Zettel ensucht denselben an den er des Admiralit n, mit gefälliger angal en ort und su Conse REDUCED FAC-SIMILE OF FRANKLIN'S LAST RECORD. (Reproduced from "The Narrative of the Discovery of the Fate of Sir John Franklin," by kind permission of Mr. John Murray.) To face page 270.]



RECORD FOUND IN CAIRN.

the object of being enclosed in bottles and thrown overboard in various localities, for the purpose of ascertaining the set and general drift of oceanic currents. They are generally called "bottle-papers," and are printed in six different languages, each conveying a request that any person finding the paper will forward it to the Secretary of the Admiralty, noting the date and place at which it was picked up. The marginal notations that revealed the sad fate of the expedition, were written and signed by Captains Crozier and Fitzjames; the greater part of it being in the handwriting of the latter officer. This document had originally been deposited in the cairn by Lieutenant Graham Gore in the spring of 1847, when all was well with the expedition, and when they had every prospect of bringing their labours to a successful termination. One short year had altered all these bright and hopeful anticipations-twelve brief months from the time the first few lines were penned on this precious document, were sufficient to effect a change in their joyous aspirations, and to reduce the party from a band of eager and expectant explorers, buoyed up by a feeling, almost amounting to a certainty, of shortly accomplishing the great work they had set themselves to achieve, to a throng of struggling, half-famished men, fighting the great battle of life, with disease, starvation, and death staring them in the face.

Having made a careful and thorough, but unsuccessful, search in the neighbourhood for records, journals, or other relics of the lost expedition, M Clintock pushed onwards, and on the 29th of May reached the west extreme of King William Island, which he named Cape Crozier, after the leader of that ill-fated band of men, to ascertain whose fate he was evincing such extraordinary

1859.]

272

exertions. From this point of land the coast-line trended somewhat abruptly to the north-eastward, and early on the following morning they pitched their tent alongside a large boat, another melancholy relic of the lost ships. mounted on a heavily constructed sledge. Deeply interesting as was this discovery, it was rendered still more so by the fact that the boat contained the portions of two human skeletons. One was that of a slightly built young man; the other was apparently a large, powerfully built person of middle age, and was supposed to be that of an officer. In the boat was also found a number of books, chiefly of a scriptural or devotional character, five watches, a couple of double-barrelled guns (one barrel in each being loaded and at full cock), besides numerous other articles of various descriptions, principally clothing A little tea and chocolate were all the provisions that could be found, thus almost establishing the fact that the poor fellows had succumbed to starvation, and perhaps when in the very act of protecting themselves from an attack by polar bears, or other wild animals, for their guns were by their side and ready for instant use ; indeed the appear-. ances suggest that either for the supply of food, or for their own protection, they had been already driven to the necessity of having recourse to their firearms, as one barrel from each gun had been, apparentie charged.

There is little more to relate regarding moments of our unfortunate countrymen. The remarkable absence of all records, journals, log-books, or other documentary evidence, surrounds their fate with a mystetons halo which it is impossible to clear away, and is work of the penetrate. All must therefore be left

1859.]

11847-

to conject members of and starv many mile boat, with only sinty. *Terror* whe from the p

Having able relics finding tract to the little Hobson ha returned so mined the these officer unparalleleo

The amot spring journ 420 miles, w making a to entirely new the 10th of her icy bond out any furth London on 1 and interesti ally known.

¹ Among the ing to Frederich after years preto Lieutenant 1 the Discovery in promising office army to the atta

[1847-

1859.]

line trended and early on at alongside e lost ships. Deeply inted still more portions of lightly built arge, powersupposed to lso found a r devotional ble-barrelled and at full ious descripnd chocolate found, thus fellows had in the very ck by polar ins were by the appearfood, or for dy driven to firearms, as arendy, du

ng the part The remarkoks, or other with a myste away, and is refore be left

RETURN OF M'CLINTOCK.

to conjecture, and we can only surmise that the unhappy members of the test experition, fell victims to sickness and starvation before they had succeeded in getting many miles from their ships; as a matter of fact, the boat, with the ghastly remains of its crew, was found only sint the miles from the position of the *Erebus* and *Terror* when they were abandoned, although seventy miles from the place where the first skeleton was discovered.

Having collected all the most interesting and portable relics¹ they could obtain, but having failed in finding traces of the two vessels, M 'Clintock returned to the little *Fox*, which he reached on the 19th of June. Hobson had arrived five days before, and Allen Young returned some eight days later, having successfully determined the insularity of Prince of Wales' Land. Both these officers had made wonderful journeys, in the face of unparalleled hardships and difficulties.

The amount of new coast-line discovered during the spring journeys by M Clintock and Hobson was nearly 420 miles, while that explored by Young was 380 miles, making a total, altogether, of 800 geographical miles of entirely new coast-line to be added to our charts. On the 10th of August the Fox, having been liberated from her icy bonds, steamed out of Brentford Bay, and without any further event worthy of particular notice, reached London on the zird of September, when the important and interesting nature of the discoveries was made generally known.

¹ Among the relics found and brought home was a sextant belonging to Frederick Hornby, who was a mate in the *Terror*. This was in after years presented by his brother, Admiral Wyndham Hornby, to Lieutenant Wyatt Rawson, R.N., who served as a lieutenant in the Discovery in the Arctic expedition of 1875-6. This gallant and promising officer was moftally wounded while leading the British army to the attack at the battle of Tel-el-Kebir.

LIFE OF SIR JOHN FRANKLIN. [1847-

Thus ended this last and most successful of all the numerous expeditions that had been despatched, with the object of ascertaining the fate of Sir John Franklin and his brave companions. Its success was due to the untiring energy, the ability, and skill displayed by M'Clintock and his officers and crew, and to the fact that he had decided to search in the right direction, and not proceed on a quest without any definite information to guide him, as was the case in the expeditions that had preceded him. A large share of the success is also due to the devotion and persistence of Lady Franklin, and the unselfish spirit that formed one of the chief characteristics of her heroic nature.

M'Clintock's discoveries revealed the fact, as an eminent author 1 has expressed it-

"That to Sir John Franklin is due the priority of discovery of the north-west passage—that last link, to forge which he sacrificed his life."

Valuable geographical information was also the result of this remarkable voyage. The existence of Bellot Strait was confirmed. The shores of King William Island were thoroughly explored, as well as the west coast of Boothia, whilst the insularity of Prince of Wales' Land was definitely established, besides the existence of a channel, a continuation of Peel Sound, leading down to Bellot Strait. Thus, it will be seen that much good and useful geographical work was accomplished by this expedition. This was fully recognised by the Government; \pounds 5000 was voted to Captain M'Clintock and his officers and men, while \pounds 2000 was

1 John Brown, in his "North-west Passage and the Search for Sr John Franklin."

1859.]

given fo to the m pedestal

Her Maj M'Clintocl of the Cit whilst how the differ The Patro Society was

"For his precious Re and the abar and for his p

while at t happily, an Royal Geog

"In token persevering t tained."

The devot

F1847-N.

ful of all the patched, with John Franklin as due to the displayed by id to the fact direction. and te information itions that had ess is also due Franklin, and the chief char-

e fact, as an

ority of discovery o forge which he

also the result ence of Bellot King William ell as the west v of Prince of ed, besides the of Peel Sound, it will be seen hical work was was fully recogvoted to Captain while £,2000 Was

d the Search for Sr

1859.] HONOURS CONFERRED ON M'CLINTOCK.

given for the erection of a monument in Waterloo Place to the memory of Sir John Franklin. Engraven on the pedestal of this monument is the following inscription :---

FRANKLIN.

TO THE GREAT NAVIGATOR AND HIS BRAVE COMPANIONS WHO SAORIFICED THEIR LIVES IN . COMPLETING THE DISCOVERY OF THE NORTH-WEST PASSAGE A.D. 1847-48

ERECTED BY THE UNANIMOUS VOTE OF PARLIAMENT

Her Majesty was also pleased to confer on Captain M'Clintock the honour of knighthood. The freedom of the City of London was likewise conferred on him, whilst honorary degrees were bestowed upon him by the different universities of England and Ireland. The Patron's Gold Medal of the Royal Geographical Society was subsequently awarded him-

"For his unflinching fortitude and skill, by which the precious Record, unveiling the fate of Sir John Franklin and the abandonment of the Erebus and Terror, was recovered, and for his geographical discoveries."

while at the same time the Founder's Medal was happily, and with exceptional favour, awarded by the Royal Geographical Society to Lady Franklin-

"In token of their admiration of her devoted conduct in persevering until the fate of her husband was finally ascer-

The devoted and heroic widow, the fit consort of the

equally devoted and heroic Franklin, died in 1875, at the age of eighty-three years. One of her last works, if not the very last, in connection with her husband's memory, was the erection of a marble monument of



STATUE OF FRANKLIN IN THE MARKET-PLACE, SPILSBY.

Sir John Franklin in Westminster Abbey. It was unveiled only a fortnight after her death. It was her great wish to write the epitaph herself, but dying before this was accomplished, it was written by Alfred

1859.]

[1847-

Tennyson It is as fo

" N

A

The la effect the who, afte him, her realms of A statu open mar Sir Jo moted to of seniori somewhat was not date of covery of In the the Paris

STATUES OF FRANKLIN.

[1847-

1859.]

in 1875, at last works, er husband's nonument of



E, SPILSBY.

bbey. It was h. It was her elf, but dying itten by Alfred Tennyson, who was a nephew of Sir John by marriage. It is as follows:—

> "Not here ! the white North hath thy bones, and thou Heroic Sailor Soul !

Art passing on thy happier voyage now Towards no earthly pole."

The late Dean Stanley added a note to this, to the effect that the monument was "erected by his widow, who, after long waiting and sending many in search of him, herself departed to seek and to find him in the realms of light, 18th July 1875, aged eighty-three years."

A statue of Sir John Franklin was also erected in the open market-place of his native town, Spilsby.

Sir John Franklin, it may be mentioned, was promoted to the rank of rear-admiral, in his regular place of seniority on the Navy List on the 26th October 1852, somewhat over five years after his death. His name was not removed from the Navy List until the exact date of his death had been ascertained by the discovery of the record by M'Clintock.

In the year 1846 he was elected a correspondent of the Paris Academy of Sciences.

CHAPTER XV.

VOYAGES OF DR. HAYES—NORDENSKIÖLD—LEIGH SMITH—THE GERMANS—CAPTAIN HALL—THE AUSTRO-HUNGARIANS—SIR GEORGE NARES— ALLEN YOUNG—SCHWATKA—THE "JEAN-NETTE"—NORDENSKIÖLD ACCOMPLISHES THE NORTH-EAST PASSAGE—LEIGH SMITH—GREE-LEY—VALEDICTORY.

1860-1884.

"The bodies and the bones of those Who strove in other days to pass, Lie withered in the thorny close, Or blanched and blown about the grass." —Steeping Beauty.

SINCE the return of Sir Leopold M'Clintock in 1859, various expeditions, under different flags, sought to penetrate the idy solitudes of the north, in furtherance of geographical discovery, and in the elucidation of interesting questions appertaining to various branches of science. These were all more or less successful, while several penetrated far into the unknown area.

In 1860, Dr. Hayes, who had won his spurs as an Arctic explorer under Dr. Kane, in the *Advance* in 1853 and two following years, sailed from Boston in a schooner of 133 tons, named the *United States*, with the object of continuing the line of exploration up Smith Sound followed by Dr. Kane. Without any event deserving of 278 special i when hi stopped his ship inside C the posi In the were des in a not to have abundan no diffici supply of to Boston

1884.7

The Sw ral exped and 1872, particular a view to ment of a tentative Platen, to to the eas than had they attai the latitue longitude. Mr. Lei

yachtsman and intere seas; his of consider North-East

SUBSEQUENT ARCTIC VOYAGES.

1884.1

DLD—LEIGH HALL—THE E NARES— IE "JEAN ISHES THE ITH—GREE-

rass." eping Beauty.

ock in 1859, ught to peneurtherance of ation of intebranches of cessful, while ea.

vance in 1853 in a schooner the object of th Sound foldeserving of special notice, he reached the entrance to Smith Sound, when his further progress in a northerly direction was stopped by ice. Being unable to push on, he secured his ship in winter quarters in latitude 78° 18', just inside Cape Alexander, and about twenty miles south of the position in which Kane had passed his two winters. In the spring of the following year sledging parties were despatched to examine the west side of the channel in a northerly direction. The highest latitude stated to have been reached was 81° 35'. Animal life was abundant in the vicinity of their winter quarters, and no difficulty was experienced in procuring a constant supply of fresh animal food. The United States returned to Boston in October 1861.

The Swedes, under Professor Nordenskiöld, sent several expeditions to Spitzbergen between the years 1858and 1872, for the purpose of scientific research, and more particularly with the object of making investigations with a view to future operations connected with the measurement of an arc of the meridian. In the course of these tentative voyages they succeeded in rounding Cape Platen, to the east of the Seven Islands, a point further to the eastward along the northern coast of Spitzbergen, than had ever before been reached. In September 1868 they attained in an iron steamer, named the Sophie, the latitude of $81^{\circ} 42'$, on the 18th meridian of east longitude.

Mr. Leigh Smith, an energetic and enthusiastic Arctic yachtsman, also on several occasions made very successful and interesting expeditions to Spitzbergen and adjacent seas; his observations and discoveries had the effect of considerably altering the hitherto assumed shape of North-East Land.

In 1869, the Germans, with praiseworthy zeal, fitted out an expedițion, consisting of the Germania, a steamer of 140 tons, and a small brig called the Hansa, with the object of exploring the north-east coast of Greenland. As scientific investigation was to form a special feature of the work to be carried out, several scientific gentlemen formed part of the *personnel* of the expedition. The ships were under the command of Captain Karl Koldewey, who was in the Germania, Captain Hegemann being the commander of the Hansa. They sailed from Bremen in June, provisioned for a contemplated absence of two years.

Shortly after reaching the Greenland coast, in latitude 70° 46', the ships were unavoidably separated, and on the 22nd October the little Hansa was unfortunately crushed by the heavy ice floes by which she was encompassed. With materials saved from the wreck the crew succeeded in constructing a shelter for themselves on the floe, in which wretched abode the winter was passed, not, however, without considerable anxiety and excitement, for towards the end of the year the floe cracked right across, thus effectually causing the ruin of their somewhat fragile and insecure domicile; another one was however improvised from the remains of the materials saved. Finally, in June 1870, having drifted in a general southerly direction a distance of 1100 miles on their extremely precarious raft, the dimensions of which were, day by day, being gradually reduced by the melting of the ice, until it was only 300 feet in breadth, they succeeded in launching their boats, which had providentially been saved, and were thus able to reach the little Danish settlement of Friedrikshal, in the vicinity of Cape Farewell; here they were well taken care of

1884.]

[1860-

by the the ann and De Mean

power, F when he checked her step were rewinter. ensuing highest l ever bee named (

winter q erly direally return of this en might ha east coas such a he of naviga

In 187 sailed fro had been ment, and reach the Emil Bes scientific chief of the with Kane both Kane

[1860-

1884.] CAPTAIN HALL'S ARCTIC EXPEDITION.

y zeal, fitted nia, a steamer unsa, with the of Greenland. opecial feature entific gentlene expedition. Captain Karl aptain Hege-They sailed contemplated

ast, in latitude rated, and on unfortunately hich she was om the wreck lter for themode the winter erable anxiety e year the floe ing the ruin of nicile; another remains of the having drifted e of 1100 miles dimensions of reduced by the feet in breadth, which had prole to reach the , in the vicinity l taken care of by the hospitable Danes, and eventually sent home in the annual vessel trading between the Greenland ports and Denmark.

281

Meanwhile the Germania, by the aid of her steampower, Rucceeded in reaching the latitude of 75° 30', when her further progress in a northerly direction was checked by heavy ice, and she was compelled to retrace her steps to the southward until the Pendulum Islands were reached, where the ship was made snug for the winter. Sledging parties were despatched during the ensuing spring, which reached the 77th parallel, the highest latitude on the east coast of Greenland that has ever been attained. The most northern point was named Cape Bismarck. On being released from their winter quarters, exploration was carried out in a southerly direction along the coast, and the Germania eventually returned to Bremen in September 1870. The result of this expedition was to finally set at rest any hope that might have existed of attaining a high latitude along the east coast of Greenland, for the ice encountered was of such a heavy nature as to utterly preclude the possibility of navigating a ship through it.

In 1871, Captain C. F. Hall, a native of Cincinnati, sailed from New York in an old steam gunboat, which had been handed over to him by the Navy Department, and renamed the *Polaris*. His object was to reach the North Pole by way of Smith Sound. Dr. Emil Bessels, a German professor of great ability and scientific attainments, accompanied the expedition as chief of the scientific staff, while Moreton, who served with Kane in 1853, and Hans the Eskimo, who was with both Kane and Hayes, were also on board.

Captain Hall, it should here be observed, had always

been firmly impressed with the practicability of obtaining more complete and fuller details relative to the fate of Franklin's expedition than were brought home by M'Clintock. With the object of throwing more light on this interesting subject, he had voluntarily passed five years with the Eskimos on the north side of Hudson's Strait, for the express purpose of habituating himself to their mode of life, and acclimatising himself to the severity and hardships incidental to an Arctic winter, so that he might be the better fitted to prosecute his researches for the missing expedition. Having this in view, he was landed in 1864 from a whale ship near the south entrance of Sir Thomas Rowe's Welcome in the north part of Hudson's 'Bay, with only two Eskimo companions, and a boat laden with stores and provisions. For the succeeding five years this enthusiastic explorer lived entirely with the Eskimos, with whom he cultivated friendly relations. During this time he visited and explored Hecla and Fury Strait, and eventually reached the south-eastern shore of King William Island, where he obtained some relics of the Franklin expedition, but was unsuccessful, as others had been before him, in his efforts to find any of the documents or journals belonging to the missing ships. The evidence that he obtained from the natives, simply confirmed the statements brought home by Rae and M'Clintock, but threw no further light on the ultimate fate of the officers and men who had abandoned the Erebus and Terror. He returned to New York in 1869.

Proceeding up Smith Sound, the *Polaris* encountered but hitle obstruction from the ice, which was unusually loose and open, and Hall had the extreme satisfaction of carrying his ship to a higher northern latitude than

1884.]

[1860-

had ever i Having a culties co beset by tance to days extri the pack, on the ease its entranately namwas called

In the on a reco was away immediate November to the ente master, an conduct of amongst o decided to ship was r be imagin although th August th The conditi were vastly preceding y Thank God which she Baffin's Ba a violent ga finally settl

1860-

1884.1

DEATH OF CAPTAIN HALL

of obtainto the fate home by re light on bassed five Hudson's himself to elf to the tic winter, secute his ng this in p near the ne in the o Eskimo and proithusiastic ith whom s time he ad eventu-William Franklin had been uments or evidence firmed the ntock. but he officers nd Terror.

unusually atisfaction tude than had ever been reached by any previous vessel, viz., 82° 16'. Having attained this unprecedented success, his difficulties commenced, for his ship was almost immediately beset by heavy ice, in which he was carried some distance to the southward. She was, however, in a few days extricated from her somewhat critical position in the pack, and was eventually secured in winter quarters on the east side of the channel, in a harbour protected at its entrance by a grounded iceberg, which was appropriately named Providence Berg, while the harbour itself was called Thank God Bay. This was in latitude $81^{\circ} 38'$.

In the month of October Captain Hall started off on a reconnoitering expedition with a dog-sledge. ' He was away for a few days only, and was taken ill almost immediately after his return; he died on the 8th of November. The loss of Captain Hall was a death-blow to the enterprise. The command devolved on the sailingmaster, an old whaling skipper, quite unfitted for "the conduct of such a service. Dissensions cropped up amongst officers and men, and it was consequently decided to return to the United States directly the ship was released. But little exploring work, as may be imagined, was effected during the spring, and although the ship was liberated in June, it was not until August that the homeward journey was commenced. The conditions of the ice, however, in Robeson Channel were vastly different to what they had experienced the preceding year, for shortly after their departure from Thank God Bay, the Polaris was beset in the pack, in which she drifted helplessly down Smith Sound into Baffin's Bay. On the 15th of October they encountered a violent gale from the south-east, veering to south, and finally settling down at south-west. After many and

[1860-

severe buffetings, the already sorely-crippled ship was seriously squeezed between two heavy masses of ice. which, raising the vessel bodily, threw her over on her port side. Her timbers, from the violent pressure to which she was subjected, cracked with loud reports, and her sides seemed to be breaking in. In this critical situation, when, perhaps, the destruction of their ship was but the matter of a few moments, the necessary arrangements were made for her immediate abandonment. Provisions and stores were hastily thrown on the ice; coal. provisions, clothing, and stores of every kind that were accessible, were hurriedly passed out of the ship, and placed as near as possible in the centre of the largest floe to which they were attached, while a couple of boats, fortunately, as it turned out, were also lowered and hauled up to a place of safety on the ice.

Suddenly, in the inky darkness of the night, the ship broke from the floe to which she had been secured, and driving before the raging gale, was, in a moment, in the wild commotion of the elements and the blinding snowstorm with which they were assailed, lost to sight to those of their companions who were receiving and stowing the stores and provisions on the ice. The party thus left in this unenviable situation consisted of Captain Tyson (the assistant navigator), and nine men belonging to the Polaris, besides nine Eskimos, including three women and a baby. Fortunately, in consequence of the prompt measures taken to pass the provisions out of the ship, they were in no immediate want of food, and their supply was subsequently supplemented by bears and seals that were occasionally shot by the Eskimo To the skill, energy, and success of the two hunters. Eskimos, Joe and Hans, the entire party owed their lives.

1884.] PI

Without th from starv of being r even safety struct a ho from the s and shelter Several and on which t party passe and 75 yard long intern Strait, the in size as it party were for the seco They were Tigress, off the 30th of rious raft a the 196 day

Let us no driven helpi pack, in an of those on box cour their unexpectedly position to relief, in co murky darks the ship was with the par On the fol

[1860-

ship was s of ice, r on her essure to orts, and s critical ship was arrange-" nt. Proice; coal, shat were ship, and e largest of boats, ad hauled

ight, the secured, moment, blinding to sight ving and The party of Capine men including sequence isions out of food. by bears Eskimo the two heir lives.

1884.] PERILOUS VOYAGE ON AN ICE-FLOE.

Sec.m.

Without them they would all, undoubtedly, have perished from starvation. Seeing that there was but little hope of being rescued by the Polaris, of whose position, or even safety, they were ignorant, they proceeded to construct a house from materials that had been thrown out from the ship, in order to afford them some protection and shelter from the inclemency of the coming winter. Several snow-houses were also erected. The piece of ice on which they were encamped, and on which the entire party passed the winter, was about 100 yards in length, and 75 yards broad. On this they drifted down, all that long interminable winter, past Baffin's Bay and Davis' Strait, the floe gradually crumbling away and reducing in size as it drifted south, until on the 1st of April the party were compelled to take to their remaining boat, for the second one had long since been utilised for fuel. They were eventually picked up by the English sealer Tigress, off the coast of Labrador, in latitude 53° 35', on the 30th of April 1873, having drifted on their precarious raft a distance of no less than 1500 miles during the 196 days since they were separated from their ship.

Let us now return to the *Polaris*, which we left being driven helplessly and rapidly, on the breaking up of the pack, in an easterly direction by the violence of the gale; those on board were quite unable to do anything to succour their companions who were so suddenly and so unexpectedly cast away on the ice, nor were they in a position to take any immediate steps to afford them relief, in consequence of steam not being ready, the murky darkness that prevailed, and the speed with which the ship was driven by the wind. Their boats also were with the party left on the floe.

On the following morning, the Polaris, being in a leaky

and shattered condition, was tun on shore in Lifeboat Cove, Lyttleton Island, on the east side of the entrance to Smith Sound; and here, with the assistance of the Etah Eskimos, who provided them with fresh food in the shape of seals and reindeer, they passed a comparatively pleasant winter, in a house which was erected in the vicinity of the wreck. The winter months were occupied in constructing a couple of boats; in these the party embarked on the 3rd of June, with the intention of reaching one of the Danish settlements on the west coast of Greenland; they were, however, rescued on the 21st of the same month by the Dundee whaler Ravenscraig in Melville Bay. They were subsequently transferred to the whaler Arctic, Captain Adams, in which ship they were eventually taken to Dundee, and thence sent across to New York.

The success attending this expedition was very remarkable and quite unprecedented; it clearly demonstrated how very variable are the conditions of the ice in certain parts of the Arctic regions, and how much may, and can, be accomplished in what is termed a favourable ice year. In the short space of five days the Polaris succeeded in accomplishing a distance of five hundred miles through what had always been, and is still, considered an icechoked sea, viz, from Cape Shackleton to the highest northern position she attained. But in twelve brief months everything was changed, for on her return to the southward the following year she was helplessly beset by heavy masses of ice, in those same channels that had the previous year been comparatively free and navigable, and she drifted down into Baffin's Bay at the average rate of about two knots an hour. The scientific results of this expedition were exceedingly valuable,

1884.] 1

1860-

although part of t and unfo

The n the Aust of Capta tenant J officer wa solely res tion by se and the c shore. 1 cruise in t sloop call the positi served in leaders we navigation achieveme · to accomp

Novaya Z Bering's S dred tons and everyt on the 131 month the coast of N with some Angust sh spite of the and the un unfortunat

1884.] THE AUSTRO-HUNGARIAN EXPEDITION. 237

[1860-


in Lifeboat the entrance ance of the food in the mparatively cted in the ere occupied e party emof reaching st of Greenarst of the *aig* in Melred to the t across to

ry remarknonstrated in certain y, and can, le ice year. acceeded in es through ed an icehe highest elve brief urn to the ssly beset s that had and naviay at the scientific valuable,

although much important data, together with the greater part of the natural history collections, were unavoidably and unfortunately lost.

The next expedition of geographical importance was the Austro-Hungarian one, under the joint command of Captain Weyprecht of the Austrian navy, and Lieutenant Julius Payer, a military officer. The first-named officer was in command of the ship, and was, of course, solely responsible for its navigation and for all exploration by sea; but to Payer was entrusted the organisation and the conduct of all sledging and travelling parties on These officers had made a preliminary summer shore. cruise in the waters it was intended to explore, in a little sloop called the Isbjorn, for the purpose of ascertaining the position and condition of the ice. Payer had also served in the German expedition under Koldewey.¹ The leaders were therefore not altogether unfamiliar with ice navigation. The main object of the enterprise was the achievement of the north-east passage, which they hoped to accomplish, by sailing round the northern extreme of Novaya Zemlya, and thence along the Siberian coast to Bering's Strait. The Tegetthoff, a steamen of three hundred tons burthen, was especially built for the purpose, and everything being ready, she sailed from Bremerhaven on the 13th June 1872. On the 29th of the following month the Tegetthoff was beset by the ice off the west coast of Novaya Zemlya, from which besetment she was with some difficulty extricated; but on the 23rd of Angust she was again beset off the same coast, and in spite of the powerful aid of steam, assisted by gunpowder, and the unremitting exertions of the officers and men, the unfortunate ship was held fast by the ice, never again to be

1 See p. 280, ante.



11860-

released. In this helpless condition she drifted about at the mercy of the winds and currents of the Polar regions for two long years. On the 31st August 1873 a mysterious unknown land was suddenly observed, looming up in the far distance to the northward, to which they gave the name of Franz Josef Land, thus becoming the discoverers, although unwittingly, of a new and important tract of country whose existence was hitherto unknown. Payer thus alludes to the discovery:--

"About midday, as we were leaning on the bulwarks of the ship and scanning the gliding mists, through which the rays of the sun broke ever and anon, a wall of mist, lifting itself up suddenly, revealed to us afar off in the north-west, the outlines of bold rocks, which in a few minutes seemed to grow into a radiant alpine land ! At first we all stood transfixed and hardly believing what we saw. Then carried away by the reality of our good fortune, we burst forth into shouts of ioy :-- Land, land, land at last ! Thère was not a sick man on board the Tegetthoff / The news of the discovery spread in an instant. Every one rushed on deck to convince himself with his own eyes, that the expedition was not after all a failure-there before us lay the prize that could not be snatched from us. . . . For thousands of years this land had lain buried from the knowledge of men, and now its discovery had fallen into the lap of a small band, themselves almost lost to the world who, far from their home, remembered the homage due to their sovereign, and gave to the newly discovered territory the name of Kaiser Franz Josef's Land. With loud hurrahs we drank to the health of our Emperor in grog hastily made on deck in an iron coffee-pot, and then dressed the Tegetthoff with flags."

Strenuous efforts were made to extricate the ship from her icy thraldom during the summer and autumn of 1873, but these proving futile, a second winter, if possible more cheerless and wretched than the first, had to

1884.]

be endured time of th by the pre due so mu general no when she latitude 76 January 18 66° 56'. O1 latitude, an had been c north-easte until the 1s ary in conse she was bes north-weste mentioned of

> April May 1 June 1 July 1 Augus Septen Octobe Noven

The impo Josef Land, hearts of the proximity to and disappoi newly found the ice that 1

1884.] FRANZ JOSEF LAND DISCOVERED.

[1860-

d about at ar regions 73 a mys-1, looming thich they oming the and im-3 hitherto y:--

arks of the ch the rays ng itself up st, the outed to grow transfixed d away by o shouts of sick man ery spread vince himot after all uld not be is land had ow its disthemselves ne. rememthe newly sef's Land. r Emperor t, and then

ship from utumn of er, if posrst, had to

be endured. The general drift of the ship during the time of their besetment was governed, it was supposed, by the prevailing winds, and was not, it was thought, due so much to tide or current. This drift was in a general northerly direction. The position of the ship when she was first beset on the 21st August 1872 was latitude 76° 22', and longitude 62° 3' E. On the 1st of January 1873 she was in latitude 78° 37', and longitude 66° 56'. On the 1st February her position was 78° 45' N. latitude, and 73° 7' E. longitude, thus showing that she had been carried steadily during the period named in a north-easterly direction. From the last-mentioned date until the 1st of November, when the ship became stationary in consequence of the attachment of the ice in which she was beset to the land, her drift was in a north and north-westerly direction. Her positions on the undermentioned dates were as shown in the following table :

April 1.				Latitude.	Longitude.	
M.	•	•	•	79 5 N.	66° 49' E.	
May I	•	•	•	79 15	64 58	
June 1.	•			79 2	62 43	
July I	•			79 15	59 14	
August I .			΄.	78 56	60 40	
September 1	•	•	•	79 40	60 33	
October I .				70 58	60 41	
November 1	•	•	•	79 51	58 56	

The important and unexpected discovery of Franz Josef Land, very naturally instilled fresh hopes in the hearts of the explorers; but, in spite of their apparent proximity to the land, they were, much to their chagrin and disappointment, unable to reach the shores of this newly found territory, in consequence of the fissures in the ice that lay between them and the coast, and the fact

that the ship was still drifting at the mercy of the winds, in varying directions which they were unable accurately to determine; her position, therefore, would be uncertain, and perhaps difficult, or even impossible, to reach on the return of any exploring parties that might be rash enough to leave her for an extended trip. During the month of October, however, the *Tegetthoff* was carried to within three miles of an island, situated near to the mainland; this island was, as may readily be imagined, visited by nearly all the crew. Its position was in latitude 79° 54'. Payer writes of it :--

"An island more desolate than that which we had reached can hardly be imagined, for snow and ice covered its frozen débris-covered slopes."

From this date the ship remained immovable, firmly frozen into its icy bed, which was held stationary by grounded icebergs. Numerous bears visited the ship during the winter, and not unnaturally paid the penalty of their temerity and inquisitiveness, their flesh affording a welcome change to the diet which those on board had for so long been accustomed to. No less than sixty-seven of these animals were killed at various times by members of the expedition, producing about 12,000 lbs. of fresh meat. Several seals were also obtained.

Of course their prospects of release formed the subject of much anxious discussion during the winter. The apparently hopeless chance of extricating the ship being generally acknowledged, it was resolved to abandon her in the ensuing summer, and endeavour to return to Europe with the combined aid of boats and sledges. Before, however, the season was sufficiently advanced

1884.]

F1860-

to mak possible they ha With men, lei the roth in drag direction ascended being so expressly trend of tate the which, it period. the ther Fahr. 1 satisfied .

Eight extended before, by Sound, be reached th Prince Ru from the p coast alor numerous The geolog with those rising to a the mount peculiar f was that t

1884.] CROWN PRINCE RUDOLFF LAND.

[1860-

of the winds, ole accurately add be uncernible, to reach hat might be rip. During if was carried d near to the be imagined, n was in lati-

red its frozen

ovable, firmly stationary by ted the ship aid the pens, their flesh ich those on to. No less ed at various lucing about ls were also

ned the subwinter. The , he ship being abandon her to return to and sledges. tly advanced to make a start, it was decided to attempt, as far as possible, the exploration of the unknown land to which they had been so mysteriously carried.

With this object in view, Payer, with half a dozen men, left the ship for a preliminary sledge journey on the 10th of March, taking with him three dogs to assist in dragging the sledge. Travelling in a north-westerly direction, they skirted the coast of Hall Island and ascended Capes Tegetthoff and M'Clintock, the latter being some 2500 feet in height. These ascents were expressly made for the purpose of ascertaining the general trend of the land and its physical aspects, so as to facilitate the larger and more important work of exploration which, it was designed, should be undertaken at a later period. On the journey they experienced great cold, the thermometer on one occasion falling as low as -58° Fahr. They returned to the ship, on the 16th, fully satisfied with the result of their researches.

Eight days after his return Payer started on his extended journey to the northward, accompanied, as before, by six men and three dogs. Passing up Austria Sound, between Zichy and Wilczek Lands, the travellers reached their highest latitude, in what was named Crown Prince Rudolff Land, in latitude 82° 5', about 160 miles from the position in which they had left their ship. The coast along which they travelled was intersected by numerous fiords, and fringed by numberless islands. The geological features of the land appeared to coincide with those of north-east Greenland, some of the hills rising to an altitude of 3000 feet. The valleys between the mountain ranges were filled with large glaciers. A peculiar feature connected with this neighbourhood was that the low islands in Austria Sound were covered

with a glacial cap. Vegetation was poor and insignificant, but it must be remembered that the country was wearing its wintry garb of snow at the time the explorers were travelling. Cape Fligely, the most northern point, was reached on the 12th of April; even at this early period of the year a large water space was seen, in which the explorers could undoubtedly have gone some miles further to the northward, had they been provided with a boat. The furthest land seen to the north was called Petermann Land, and this was estimated to be beyond the 83rd parallel of north latitude. Having planted the Austro-Hungarian flag at the highest point reached, the homeward march was commenced, and on the 24th of April they arrived alongside their ship, safe and sound, after a toilsome and arduous journey. On the 20th of the following month the colours were nailed to the mast, the good ship that had been their home for two years was then abandoned, and they started on their long journey to Europe, carrying with them provisions for three or four months packed in four boats which were mounted on sledges. So heavy were the weights to be dragged, and so rough was the ice and so deep the snow over which they travelled, that after incessant labour for a period of two months, they found that they had only put a distance of eight miles between themselves and the ship! Fortune, however, favoured them after this date, and on the 14th of August they succeeded in reaching the edge of the pack ice, and were able to launch their boats on the water, when good progress was made: Favoured by fine weather, they crossed to Novaya Zemlya, and skirting along that coast to the south, were eventually picked up by a Russian schooner engaged in the capture of walruses, which conveyed them to Vardo,

1884.]

[1860-

which the home by : The ne one desp the comm such rece the public necessary. American for it was consequen of the Po chances of latitude wa mentioned been deter safety and

The ship and Discor to 600 ton strengthene for ice na on the 20 Captain N proceed up Discovery in latitude, bu latitude, as the Alert a further prop to be placed parties were ing the high

[1860-

untry was

e the ex-

northern

n at this

seen, in

cone some

provided

orth was

ted to be

est point

, and on

ship, safe

ney. On

ore nailed

home for

l on their

rovisions

ts which

weights

so deep

incessant

hat they

on them-

red them

ucceeded

e able to

TOSS WAS

Novaya

th, were

gaged in

> Vardo.

Having

1884.] insignifi-

CAPTAIN NARES' EXPEDITION.

which they reached on the 3rd September 1874; thence home by mail steamer.

The next expedition that merits our attention is the one despatched by our own country in 1875 under the command of Captain Nares. This expedition is of such recent date, and is so well within the memory of the public, that only a brief reference to it is considered necessary. It was sent by the route followed by the American expedition under Hall, viz., by Smith Sound; for it was judged and very rightly, at the time, that in consequence of the report brought home by the officers of the *Polaris*, that particular route offered the best chances of success, if the attainment of a high northern latitude was to be the primary consideration. It may be mentioned that the direction to be followed had actually been determined before the news reached England of the safety and return of the Austro-Hungarian expedition.

The ships selected for the service were the Alert and Discovery, fairly powerful steamers of from 500 to 600 tons burthen. These vessels had been specially strengthened and equipped, and in every way adapted for ice navigation. They sailed from Portsmouth on the 29th May 1875. The orders received by Captain Nares were to the effect that he was to proceed up Smith Sound, and after establishing the Discovery in secure winter quarters in a high northern latitude, but to the southward of the 82nd parallel of latitude, as a relief or depôt ship, he was to push on in . the Alert as far as navigation would admit. When further progress became impossible, the Alert was also to be placed in safe winter quarters, whence sledging parties were to be despatched with the object of attain-. ing the highest northern latitude, and, if found practi-

cable, to reach the Pole itself. Although Smith Sound was found choked with ice, rendering the progress of the ships slow and dangerous, Nares, with consummate skill and ability, succeeded in carrying his ships in safety to latitude 81° 44', where he left the *Discovery*, under the command of Captain Stephenson, to pass the winter in a snug harbour, which was called Discovery Bay, at the entrance of Lady Franklin Sound. Thence the *Alert* pushed onwards, encountering ice floes thickly packed and of a very massive description, but fairly good progress was made by adhering, especially when westerly winds prevailed, to the stream of water that invariably existed between the land ice and the main pack.

On the 1st September the Alert reached the latitude of 82° 24'; and this being a higher latitude than had ever been attained by a ship before, the colours were hoisted "amid general rejoicings" to celebrate the event. " But on the same day her further progress was arrested by a solid pack of heavy ice which defied penetration, and the ship was hauled close into the shore, and secured behind some large grounded masses of ice, which afforded an effective protection from the pressure of the pack. In this somewhat precarious position the Alert was doomed to pass the succeeding eleven months; but an all-merciful Providence watched over the good little ship, and those on board spent under the circumstances an exceedingly happy and pleasant winter, more especially when it is considered that they were passing it in a higher northern latitude, viz., 82° 27', than any human beings had ever before been known to winter in. During the autumn and early spring, sledging parties were despatched for the purpose of exploring in the immediate neighbourhood of their winter quarters, and

1884.]

[1860-

also with in adva be taken their fir on one of autumn, highest ing his and they had reach before be tion the west; no that dires snow and

On the the main the time. to 45° be Nares was tion, trave getting as to the we of Grinnel the Discov coast of Gr sledging pa by men. period of a north-west 82° 18' and of Grinnell meridian of

1884.] ATTEMPT TO REACH NORTH POLE.

also with the object of laying out depôts of provisions in advance, on the routes that it was intended should be taken by the extended sledge parties when they made their final start in the spring. It was whilst engaged on one of these preliminary sledging parties during the autumn, that they had the gratification of passing the highest latitude reached by Captain Parry in 1827 during his memorable attempt to reach the North Pole, and they thus had the satisfaction of knowing that they had reached a point nearer to the Pole, than it had ever before been approached. From this their highest position the land was found to trend away abruptly to the west; no land was visible to the north—nothing inthat direction was to be seen but an illimitable sea of snow and ice piled up in large and confused masses.

On the and of April, on a cold but bright morning, the main sledging parties started, the temperature at the time being minus 30°, which soon afterwards fell to 45° below zero. The disposition made by Captain Nares was for one party to proceed in a due north direction, travelling over the frozen sea, with the object of getting as far north as possible ; a second was to explore to the westward along what was known as the coast of Grinnell Land; while a third sledging party, from the Discovery, was directed to examine the north-west coast of Greenland. Dogs were not used by any of these sledging parties, but the sledges were dragged entirely by men. These several parties were travelling for a period of about eighty days, during which time the north-west coast of Greenland was explored to latitude 82° 18' and 50° 50' W. longitude. The northern shore of Grinnell Land was thoroughly examined to the 85th meridian of longitude, while a position was attained on

[1860-

mith Sound progress of onsummate ips in safety y, under the ne winter in Bay, at the e the Alert kly packed y good proen westerly that invariin pack. the latitude e than had olours were lebrate the rogress was defied penethe shore, asses of ice, he pressure position the en months; er the good the circumvinter, more ere passing 7', than any o winter in. ging parties ring in the uarters, and

the frozen sea on the 63rd meridian of longitude, in latitude 83° 20' 26", being just within 400 miles of the North Pole. In consequence of the serious and severe outbreak of scurvy which attacked the travellers, and the exceedingly rough nature of the ice over which they were compelled to drag their sledges, these several parties endured great hardships and sufferings.

Chiefly owing to the outbreak of scurvy, and partly also from the knowledge that further extensive exploration from his base of operations was impracticable, Captain Nares wisely decided upon returning to England, which was reached by the two ships in November 1876.

In the same year that witnessed the departure of the English Polar expedition under Nares, Captain Allen Young, the companion of M'Clintock in the Fox, an experienced and enthusiastic Arctic navigator, sailed from England in the *Pandora*, an old man-of-war of 430 tons burthen, fitted with eighty horse-power engines, with the object, as he tells us, of visiting—

"The western coast of Greenland, thence to proceed through Baffin Bay, Lancaster Sound, and Barrow Strait towards the Magnetic Pole, and, if practicable, to navigate through the north-west passage to the Pacific Ocean in one season."

It was thought, and very rightly, that by following this line of exploration, the *Pandora* would most likely be in the vicinity of King William Island in the summer, when, as the land would be bare of snow, a fair prospect of finding some records, or perhaps the logs and journals of the *Erebus* and *Terror*, would be afforded them.

The scheme was undoubtedly a good one and was well thought out and planned, for no steamer, it must be remembered, had hitherto endeavoured even to attempt the north-west passage, and no search had been

1884.]

[1860-

made fo. except in with a th for an al not inte regions, the even was inter carried on Melville Pandora and touch Peel Stra entrance of heavy to the sou same barr cent water arrested t and Collin.

Every e futile, and Young was plishment of that year a season was already arrithough not severe weat met, and the back they w the Frankli Thus ended

[1860-

gitude, in les of the nd severe llers, and er which se several

nd partly ve exploacticable, England, ver 1876. re of the in Allen x, an exled from 430 tons nes, with

through wards the ough the

ving this ikely be summer, prospect journals n. and was it must it must to atad been

1884.] CAPTAIN ALLEN YOUNG'S VOYAGE.

made for documents or papers of Franklin's expedition except in the early spring, when the country was covered with a thick layer of snow. The Pandora was provisioned for an absence of eighteen months, for although it was not intended to pass a winter, if possible, in the Arctic regions, the necessary precautions had to be taken in the event of the ship being unfortunately detained; it was intended and hoped that the programme would be carried out in one season. Passing through Baffin and Melville Bays without any hindrance from the ice, the Pandora entered Lancaster Sound and Barrow's Strait, and touching at Beechey Island on her way, pushed up Peel Strait, only to be stopped, when near the western entrance to Bellot Strait, by a solid and unbroken pack of heavy ice, which entirely arrested further progress to the south. In fact the Pandora was stopped by the same barrier of heavy ice, held stationary in the quiescent water caused by the meeting of the two tides, that arrested the advance of Franklin in 1847, and M'Clure and Collinson at later dates.

Every effort that was made to push through was futile, and after several attempts had been made, Captain Young was reluctantly bound to confess that the accomplishment of the north-west passage by the *Pandora*, for that year at least, was out of the question, and as the season was far advanced, for the 1st of September had already arrived, he retraced his steps through Peel Strait, though not without great difficulty on account of the severe weather experienced and the amount of ice that was met, and thence sailed for England. When they turned back they were within 140 miles of Point Victory, where the Franklin record had been discovered by Hobson. Thus ended this plucky attempt to achieve the north-

[1860-

west passage. Although he failed in his main object, Captain Allen Young can lay claim to having been the first to navigate a vessel in the icy waters of Peel Strait, unless, indeed, as has already been surmised, the ships of Franklin had previously sailed over the same route. The *Pandora* arrived at Spithead on the 16th of October, thus bringing to a conclusion this short but most interesting and adventurous voyage.

In 1878 a small party, under the leadership of Lieutenant Frederick Schwatka of the United States army, consisting of three white men and an Eskimo, left New York and were landed by a whaler near Chesterfield Inlet, in Hudson's Bay, with the express object of attempting to recover the logs and journals of Franklin's expedition, and, if possible, to clear up some of the mysteries connected with that sad story. The winter was passed in Chesterfield Inlet, at Camp Daly, and on the 1st of April 1879, the party being augmented by a band of fourteen Eskimos, consisting of men, women, and children, Schwatka started on his long journey to King William Island, the sledges being dragged by fortyfour dogs.

On the ioth of June, after a long and toilsome journey, Cape Herschel, on King William Island, was reached, and here a permanent camp was established. From this base the western and southern shores were carefully examined until the 8th of November, when the party started on their return to Camp Daly, which was not however reached until the 4th of March, after an excessively laborious journey, during which great hardships and privations were endured. This expedition revealed no new facts regarding the fate of the missing expedition, but it corroborated a great deal of the infor1884.]

mation and it fact of explore geogra

The explore by, and proprie for the which y provisio Althoug pedition crew be to the 1 ship ha ment wa manded board the for the . and expe from San expressed Strait. the same was in ac had been possible in Much a

and no tid expedition States Gov

1884.] GORDON BENNETT'S EXPEDITION.

[1860-

nain object, ng been the Peel Strait, d, the ships same route. of October, it most in-

nip of Lieuitates army, o, left New Chesterfield s object of Franklin's ome of the The winter aly, and on ented by a en, women, journey to ed by forty-

d toilsome Island, was stablished. hores were ber, when baly, which arch, after hich great expedition to missing the information that had already been obtained by M Clintock, and it brought home a few more relics. From the fact of Schwatka having travelled over a route already explored, the expedition was barren of any important geographical results.

299

The next expedition that sailed for the purpose of exploration in high northern latitudes was despatched by, and under the auspices of, Mr. Gordon Bennett, the proprietor of the New York Herald. The vessel selected for the service was' Allen Young's old ship Pandora, which was renamed the Jeagmette. She was equipped, provisioned, and stored for an absence of three years. Although the principal burden of the cost of this expedition was borne by Mr. Bennett, the officers and crew belonged to the American navy, and were subject to the United States Naval Discipline Act, as if the ship had been a regular man-of-war. Her complement was thirty-two officers and men, and she was commanded by Commander De Long, who, as an officer on board the Tigress, when she was engaged in the search for the Polaris people, had acquired some knowledge and experience of ice navigation. The Jeannette sailed from San Francisco on the 8th of July 1879, with the expressed object of reaching the North Pole, vid Bering's Strait. She was last seen on the 3rd of September of the same year, steaming towards Wrangel Land. was in accordance with De Long's instructions, for he had been directed to make his attempt as nearly as possible in the longitude of Wrangel Land.

Much anxiety was evinced when two years elapsed and no tidings of the ship had been obtained. Search expeditions were organised and despatched by the United States Government with special orders to seek diligently

[1860.

in the neighbourhood of Herald Island and along the Siberian coast, in search of the missing ship, but these efforts were unfortunately without success. In the latter end of the year 1882, telegraphic information was received from Russia that the unfortunate Jeannette had been crushed by the ice on the isth of June of that year, in latitude 77° N., and longitude 155° E., having been beset in the ice and drifted about helplessly at the mercy of the winds and currents for twenty-two months; the officers and crew, however, it was reported, had succeeded in making good their escape from the ship in three boats, which had to be dragged over the ice for some considerable distance before open water was reached. One of these boats was lost sight of in a gale of wind during the month of September, and was never afterwards heard of. The remainder of the party, having endured great hardships and sufferings from exposure and a scarcity of provisions, eventually succeeded, by the assistance of their boats, in reaching the mouth of the Lena, whence two of the seamen were despatched to the nearest Russian settlement to procure immediate relief, and also to telegraph the news of their safety, and the necessity of sending succour as speedily as possible. Unhappily, before assistance could reach these poor fellows, Commander De Long and the majority of the officers and crew succumbed to starvation. Mr. Melville and the few survivors, after undergoing incredible hardships, were eventually rescued and taken to New York.

The result of this expedition in a geographical point of view was unimportant, and hardly compensated for the great loss of life and terrible sufferings of those engaged in it, to say nothing of the large expenditure

1884.]

of mone directly graphy, by Lieu to searc

The 1 years ha ment of by Barc Lieutena of the sl This . perly pr difficulty the nort importar opening Europe a rivers, th The V visioned burg on

encounter Strait to the Kara coast of the history sp Cape Chei old world, guns was commemor of this in

the Norv

1884.] NORTH-EAST PASSAGE ACHIEVED.

[1860.

d along the p, but these 8. In the information unate Jeanhe isth of d longitude and drifted is and curand crew, naking good hich had to ble distance se boats was e month of rd of. The great hardscarcity of ssistance of ena, whence the nearest lief, and also he necessity Unhappily, llows, Comofficers and and the few iships, were

phical point pensated for ngs of those expenditure of money it entailed. The most important service indirectly connected with it, from the standpoint of geography, was the complete exploration of Wrangel Land by Lieutenant Berry, who was sent out in the Rodgers to search for the Jeannette.

301

The most signal geographical achievement of recent years has, undoubtedly, been the successful accomplishment of the north-east passage in the steamer Vega by Baron Nordenskiöld, ably seconded as he was by Lieutenant Palander, who was practically the captain of the ship.

This voyage proved that a well-found steamer, properly prepared and ably handled, could without great difficulty pass from the Atlantic to the Pacific, along the northern coast of Siberia. This, was a matter of importance, bearing, as it did, on the practicability of opening up a great commercial sea route between Europe and the mouths of those large and important rivers, the Obi, the Yenisei, and the Lena.

The Vega, a steamer of 300 tons register, being provisioned for a couple of years, sailed from Gothenburg on the 4th of July 1878. Proceeding through the Norwegian fiords, via Tromso, she passed, without encountering much difficulty from ice, through the Jugor Strait to the southward of Waygat Island, and so into the Kara Sea. Stopping at various places along the coast of Siberia, for the purpose of collecting natural history specimens, and for general scientific observations, Cape Chelyuskin, the most northern promontory of the old world, was rounded on the 19th August; a salute of guns was fired, and the ship gaily dressed with flags in commemoration of the important event. The position of this interesting headland was accurately determined





[1860-

by astronomical observations: its most northern part was found to be in latitude $77^{\circ} 41'$ N., and longitude $104^{\circ} 1'$ E.

Advancing to the eastward, they encountered much drift ice, which, though loose and open, consisted of heavier floes than had hitherto been met with since the Kara Sea was entered, while their progress was also somewhat impeded by fogs, which materially added to the difficulties of navigation. During the temporary detentions of the ship from these and other causes, valuable hauls were made with the dredge, resulting in the catch of many unexpected and interesting varieties of marine animal types, all, however, essentially peculiar to the Arctic regions.

On the evening of the 27th the Vega was off the mouth of the Lena, when, steering in a north-easterly direction, a course was shaped for the most southerly of the New Siberian Islands. This group of islands was passed on the 30th August, but landing was found to be impracticable in consequence of the rotten condition of the ice between the ship and the shore, which did not admit either of a boat being pushed through, or a man walking on its surface. Eastward from these islands was a clear open channel of water extending along the coast, which enabled the Vega to push on at the rate of 120 miles a day for three days. The Bear Islands were reached on the 3rd of September, when the channel became more and more narrow, being partially blocked by ice. Under these circumstances they were compelled to keep close in to the shore, where the water was unpleasantly shallow. Cape Schelagskoi was reached on the morning of the 6th, when their progress was much impeded by loose ice. To add to their difficulties

1884.] A

the hours nights wer ably long.

On the was passe easterly di of the pac boring a p where, eve shelter aff Here the 18th, when it was dete deavour to overtook th and difficult was exceeding caution on th On the 28tl almost imm although the ality at a mo some other c they were do November th passing the only a few mi in Bering's Si a mile from (Here, however during which work was perf pedition. The

302

wf.

[1860-

nern part longitude

red much nsisted of with since s was also added to temporary er causes, sulting in g varieties y peculiar

as off the th-easterly southerly slands was ound to be ndition of ch did not , or a man ese islands along the t the rate ar Islands he channel lly blocked compelled water was as reached ogress was difficulties

1884.] A SWEDISH TRIUMPH IN NAVIGATION.

the hours of daylight were getting shorter, while their nights were getting, in a corresponding degree, disagreeably long.

On the 12th, North Cape (so named by Captain Cook) was passed, but here their further progress in an easterly direction was stopped by the impenetrability of the pack, and they experienced great difficulty in boring a passage through the ice towards the coast, where, eventually, the ship was anchored under the shelter afforded by a large mass of grounded ice. Here the Vega remained, unable to proceed, until the 18th, when, as the navigable season was far advanced, it was determined at all hazards to push on, and endeavour to complete the passage before winter finally overtook them. Their progress was, however, slow and difficult; much ice was encountered, and the water was exceedingly shallow, thus necessitating the greatest caution on the part of Captain Palander and his officers. On the 28th they passed Koljutschin Bay, but were, almost immediately afterwards, stopped by ice; and although they kept the ship prepared for any eventuality at a moment's notice, hoping that a gale of wind or some other cause might clear the ice out of their way, they were doomed to disappointment, and on the 25th November the necessary preparations were made for passing the winter. This was terribly provoking, for only a few miles lay between them and the open water in Bering's Strait, the position of the Vega being about a mile from the coast at the north part of the strait. Here, however, they were destined to pass the winter, during which time much useful and valuable scientific work was performed by the different members of the expedition. They were in constant, almost daily, communi-

cation with the natives of the country, the Tchuktches, who evinced a very friendly disposition towards them, and kept them plentifully supplied with bear and reindeer meat.

At length, on the 18th of July 1879, the breaking up of the ice released the Vega. Two days afterwards she passed East Cape, and steaming into the waters of the Pacific, succeeded in accomplishing one of the greatest geographical feats of the age, and one that had baffled navigators for three hundred years, the achievement of the north-east passage. On the 2nd of September Yokohama was reached, at which port the successful explorers were received with every demonstration of joy by the Japanese, and by the representatives of the different Thence, until Stockholm was nations assembled there. reached on the 24th April 1880, their homeward progress was one long triumphal procession, in which nation rivalled nation, and port vied with port, in doing honour to the bold navigators, who had thus rendered themselves famous by their dauntless courage, their skill, and their unbounded energy. Thus ended one of the most successful geographical expeditions of the present century: it was happily conceived, and gallantly carried All honour to the brave Swedes who thus, for out. the first time, carried to a successful issue an undertaking that had for three centuries defied the persistent efforts of the ablest, the most skilful, and the most courageous navigators of our own and other countries. All honour to the brave Palander, who so skilfully navigated the little Vega during her marvellous voyage round the north extreme of the old world; and all honour to that remarkable man, and eminent scientist, Professor, now Baron, Nordenskiöld, to whose subtle and inquiring

1884.] I mind is c

[1860-

skill and In the very dese cessful A materially hood of S yacht Eir Land: Th with engin all told, of experienced Land, the westward fo direction to of east lon; was seen so direction. protected h anchorage i named Eira

As it was Arctic Regio in October, h exploration in icebergs met it is not at a little known h in size the lan walruses, and were killed by On his retur

[1860-

huktches, ds them, and rein-

aking up wards she ers of the e greatest ad baffled rement of ber Yokoexplorers by by the different holm was d progress ch nation ng honour red themskill, and the most esent cenly carried thus, for an underpersistent the most countries. Ifully navivage round honour to Professor, 1 inquiring

LEIGH SMITH'S ARCTIC EXPLORATION. 1884.1

mind is due the conception of the voyage, and to whose skill and energy its success was mainly due.

305

In the year 1880, Mr. Leigh Smith, who enjoyed, and very deservedly, the reputation of being a keen and successful Arctic navigator, and one who had assisted very materially in increasing our knowledge of the neighbourhood of Spitzbergen, sailed from England in his steam yacht Eira, with the object of reaching Franz Josef Land: The Eira was a stand of 360 tons burthen, fitted with engines of 50 www. and carried a crew, all told, of twenty-five men. But little difficulty was experienced in reaching the south coast of Franz Josef Land, the shores of which Leigh Smith explored to the westward for over one hundred miles, and in a northerly direction to latitude 80° 20', on about the 40th meridian of east longitude. At this, his highest position, land was seen some forty miles distant in a north-westerly In latitude 80° 5' he discovered a snug, wellprotected harbour, formed by two islands, with good anchorage in from five to seven fathoms, which he named Eira Harbour.

As it was not his intention to pass a winter in the Arctic Regions, Mr. Leigh Smith returned to England in October, having achieved a very successful amount of exploration in a very short time. From the size of the icebergs met with, besides other indications, it may be assumed that Franz Josef Land is of vast extent, and it is not at all improbable that the dimensions of this little known land will be found, when explored, to equal in size the large continent of Greenland. Many bears, walruses, and seals were seen, and a number of each were killed by the sportsmen.

On his return home, the Royal Geographical Society

[1860-

presented Mr. Leigh Smith with their Patron's Gold Medal, for the important discoveries he had made along the south coast of Franz Josef Land, and for his previous valuable geographical work along the north-east coast of Spitzbergen. The Gold Medal of the Paris Geographical Society was also presented to him in recognition of the eminent services he had rendered to the science of geography.

With his appetite only whetted for renewed research in Franz Josef Land by his late adventurous voyage to its shores, Mr. Leigh Smith determined to prosecute further exploration in the same direction. He accordingly set about refitting his little yacht immediately after his return to England. In alluding to Mr. Leigh Smith's intentions, in his annual address as 'President of the Royal Geographical Society, delivered on the 2 3rd May 1881, Lord Aberdare thus sums up his character—

"With the enthusiasm indispensable to an Arctic explorer, he combines the attainments of a scientific observer, and the skill of an experienced navigator. To these qualifications is added that of indomitable perseverance."

The Eira being in all respects ready, Mr. Leigh Smith started from Peterhead on his fifth Arctic voyage on the 14th June 1881. The ship carried the same complement of officers and men as in the preceding year. She was provisioned for fifteen months, and carried with her materials for constructing a house on shore, in the event of being forced to winter. Mr. Leigh Smith's intention was to continue his previous exploration as far as possible in a northerly direction, and thus extend the geographical knowledge of Franz Josef Land acquired during the past year. After skirting along

1884]

the pac unsucces ceeded in but unfo so severe close to (two hour vessel wa the short ance, enal visions fr eked out able to o happily, ca thing else stances, a built with both for th warm, was During the and equippi deavour to consequence this imports exploration would other

On the 2 winter quar the four boat ous voyage manner as d Barents three not very far

F1860-

's Gold le along previous st coast Geograognition ience of

research voyage rosecute accordediately r. Leigh sident of he 23rd racter-

explorer, , and the cations is

zh Smith oyage on me coming year. carried on shore, r. Leigh exploraand thus sef Land ng along

1884] RESCUE OF LEIGH SMITH'S PARTY.

the pack ice for some distance, and after making an unsuccessful attempt to enter the Kara Sea, he succeeded in approaching the ceast of Franz Josef Land; but unfortunately at this juncture the little Eira was so severely crushed by the ice on the 21st August, when close to Cape Flora, in latitude 79° 56', that she sank, two hours afterwards, in deep water. The loss of their vessel was a terrible blow to their prospects. Luckily, the short time that intervened prior to her disappearance, enabled them to save some of the stores and provisions from the wreck, and these were subsequently eked out by walrus and bear meat, which they were able to obtain in considerable quantities, and which, happily, carried them safely through the winter. Everything else was lost. They passed, under the circumstances, a comparatively comfortable winter in a hut built with stones and turf. The only fuel they possessed, both for the purposes of cooking and keeping themselves warm, was the blubber obtained from the animals killed. During the spring they occupied themselves in fitting up and equipping the boats, in which it was resolved to endeavour to escape to the southward in the summer; in consequence of the necessity of employing everybody on this important work it was impossible to undertake any exploration with sledges on an extended scale, which would otherwise have been done.

On the 21st of June they bade farewell to their winter quarters, and, apportioning the party among the four boats, started on their adventurous and perilous voyage to the southward, in much the same manner as did that brave old Dutch navigator Willem Barents three hundred years before, and from a locality not very far distant from the scene of their retreat.

Eventually, after undergoing great hardships and fatigue, they succeeded in reaching the coast of Norsaya Zemlya on the 2nd of August, and on the following day were fortunately rescued and brought home in the *Hope*, a vessel that had been specially sent out to search for them under the command of Sir Allen Young. Aberdeen was reached on the 2oth of August, when the news of their safety was received with universal feelings of relief, allaying, as it did, the alarm and uneasiness that had been felt in England regarding their protracted absence.

The last expedition to which reference will be made was the one despatched by the United States Government in 1881, under the command of Lieutenant Greeley of the United States army. It had for its object the establishment of a station in a high latitude, at the head of Smith Sound, where synchronous meteorological, magnetical, and other observations of a like description, might be taken in accordance with a programme that had been drawn up by an International Polar Conference which was held at Hamburg in 1879. Lieutenant Greeley was also directed to carry out exploration in the direction of the North Pole, as far as was practicable.

The expedition consisted of twenty-five officers and men, nearly all of whom were soldiers serving in the United States army. The party was taken up Smith Sound in the steamer *Proteus*, which, without experiencing much difficulty from the ice, landed them in Discovery Bay, on the 11th of August. The *Proteus* returned to America a week after. Two winters were passed by the members of the expedition in Discovery Bay, during which time the interior of Grinnell Land was explored, as also the north-west coast of Greenland, when Lieu-

1884.]

[1860-

tenant and a reached a highe and of e land to direction Two in 1882 in accor unhappi one of entrance command The se to their search of to reach his party members health, ar of Augus to get fur of Smith vicinity of passed, bu ones, for t clemency o snow-house that remai Discovery been wisel Nares, for

1884.] , SUFFERINGS OF GREELEY'S PARTY.

[1860-

fatigue, Zemlya lay were Hope, a for them deen was of their of relief, that had absence. be made Governt Greeley bject the le, at the meteoroof a like th a proernational g in 1879. ut explorafar as was

fficers and ing in the up Smith out experinem in Disus returned passed by Bay, during as explored, when Lieutenant Beaumont's farthest point in 1876 was passed, and a position, reported to be in latitude 83° 24', was reached; they thus had the gratification of reaching a higher latitude than had ever before been attained, and of extending our knowledge of the coast of Greenland to a distance of forty miles in a mortherly direction.

309

Two expeditions were sent out by the United States in 1882 and 1883, to effect the relief of Greeley's party, in accordance with previously arranged plans, but they unhappily failed in their endeavours to reach them, one of the vessels being crushed by the ice at the entrance to Smith Sound. These expeditions were both commanded by military men!

The second winter having passed without relief coming to their aid, Greeley decided to work his way south in search of that succour which was apparently unable to reach him, and without which, he was well aware, his party must inevitably perish. Up to this time the members of the expedition had enjoyed remarkably good health, and their numbers were still intact. On the 9th of August 1883 they quitted Discovery Bay, but failed to get further south than Cape Sabine, on the west side of Smith Sound, where they decided to encamp in the vicinity of the cape. Here a third winter was necessarily passed, but in a far different manner to the previous ones, for they had no other shelter from the severe inclemency of the weather than an imperfectly constructed snow-house, and no other provisions than the little that remained from the rations brought with them from Discovery Bay, and those found in the depôts that had been wisely established along the coast by Sir George Nares, for his travelling parties in 1876. It was not

long before these scanty supplies were exhausted, but, for some time, they succeeded in keeping themselves alive, by subsisting on their sealskin clothing, and the lichens that were gathered from the rocks. Starvation and hardship, however, gradually' reduced the original number of twenty-five, until by the middle of June only seven, including Greeley, remained alive. These few were happily rescued by the expedition that was despatched in 1884 to search for them, under the command of Captain Schley of the United States navy, who providentially found them, on the 21st of June, when the few wretched survivors) were literally at death's door. A delay in their rescue of two or three days would have been fatal to the whole party-not one would then have been alive to relate the history of their proceedings and the appalling sufferings they had endured. With the exception of the exploration of the interior of Grinnell Land, and the continuation for some distance of Beaumont's exploration of the north-west coast of Greenland, but little was added to our geographical knowledge of the Polar regions. The terrible experiences of the survivors of this expedition fully bear out the necessity of scrupulously carrying out those useful and prudent measures that have been invariably adopted by English navigators when exploring in high latitudes, namely the practice of establishing depôts of provisions along what may possibly be a retreating route. It also illustrates the folly of employing inexperienced and ignorant men, in conducting an expedition that has for its object the succour of those whose lives are absolutely dependent on the arrival of relief.

Geographical exploration in the Arctic regions has now been brought down to date, and it shows us what

1884.]. H

[1860-

a large s of our k as it has essential navy at a sea and quickly a his many studies so bation, of dered at i developed officer. 1 of the na ever oppo exceptions they were

Advent the one w find that daring spir / into an ar exploration untrodden probability and his los and experie hemisphere fascinating of our glob John Frank regions he much valual

[1860-

l, but, iselves nd the vation riginal e only w were atched f Capwidenhe few or. A d have n have gs and ith the rinnell Beauenland, edge of he sur ecessity orudent English ely the g what istrates it men, ject the dent on

ons has is what

1884.] FRANKLIN'S SUCCESS IN EXPLORATION.

811

a large share Sir John Franklin had in the development of our knowledge of those regions. The life of Sir John, as it has been the object of these pages to show, was essentially one of usefulness and activity. Joining the navy at an early age, and being passionately fond of the sea and everything appertaining to a seaman's life, he quickly acquired the rudiments of his profession, while his many manly qualities and earnest application to his studies soon attracted the notice, and earned the approbation, of his superiors. It is not therefore to be wondered at that, under these favourable auspices, he rapidly developed into an able, active, and accomplished young officer. Not content with the ordinary humdrum routine of the naval service, he invariably volunteered, whenever opportunities offered, for duties of a special and exceptional nature, and the more arduous and dangerous they were the more eagerly were they sought for by him.

Adventure and geography are so intimately associated the one with the other, that it is not surprising to find that a young officer of Franklin's energy and daring spirit should, in the course of a few years, blossom into an ardent and practical geographer. The love of exploration, especially in unknown regions and over untrodden paths, was inherent in him, and was in all probability intensified by his service under Flinders. and his long and intimate connection with that skilful and experienced surveyor. But although the southern hemisphere had its charms, it was the north, and the fascinating mysteries that surrounded the northern apex of our globe, that possessed the greatest attractions for John Franklin. To the exploration of these little known regions he devoted, as we have endeavoured to show, much valuable time and energy, and eventually, it may

[1860-

truly be said, he laid down his life in his endeavours to lift the veil that had for so long concealed one of the secrets of that mysterious portion of the world.

But it is as the discoverer of the north-west passage, that problem the solution of which had baffled so many able and daring navigators for the past three hundred years, and which he sacrificed his life to solve, that his name must, and always will be, intimately connected. Franklin and the porth-west passage being so closely associated with each other have become almost synonymous terms, for he was, assuredly, the first actual discoverer of that long and diligently sought for channel of communication between the Atlantic and Pacific Oceans; he may also very fitly be regarded as having been, indirectly, the means of discovering other channels that may very correctly be termed north-west passages, for the discovery of them by Collinson and M'Clure was practically a corollary of the search that was instituted for him.

To Franklin, therefore, both directly and indirectly, is due the discovery and exploration of a vast hitherto unknown region, the result of which has been productive of much valuable scientific knowledge, more especially in its relation to geography.

The time that elapsed between the year 1845, when Arctic exploration, after a long interval of inactivity, was again resumed, until the year 1859, when the little Fox returned to England with the important announcement relative to the sad fate of the *Erebus* and *Terror*, may reasonably be called the Franklin era; even before that time to as far back as 1818, there was but little accomplished, in the way of exploring those little known waters and territories, with which he was not, in some way or other, connected or concerned.

1884.]

The north-w accumul exist ac abandor penetrat original unexplo Parry L north co through shores of trable be this insu Franklin it was thi the effort to push f

Profess authoritie in high ls this partitide with the forms ice remain features w of Mercy, during tw from the All efforts from the failure—m impenétral

CAUSES OF THE ICE BARRIER.

[1860-

of the

1884.]

passage, so many hundred that his annected. closely synonyual disannel of Oceans; ween, inhat may the disactically him.

ectly, is erto unoductive cially in

5, when activity, he little nounce-*Terror*, h before ut little known in some

The failure of the Erebus and Terror to achieve the north-west passage was undoubtedly due to the vast accumulation of heavy pack ice, which was found to exist across the channel in which the ships were finally abandoned, and which was of such a nature as to defy penetration. This agglomeration of ice, which had originally, in all probability, been formed in that great unexplored area to the northward and westward of the Parry Islands, is drifted into Melville Sound along the north coast of Bank's Land, and is thence carried down through M'Clintock Channel until it impinges on the shores of King William Island, thus forming an impenetrable barrier across the channel. It was, we must infer, this insurmountable accumulation of ice that stopped Franklin's ships from proceeding to the south-west, and it was this same unyielding barrier that successfully defied the efforts of M'Clure and Collinson, when endeavouring to push forward from the opposite direction.

Professor Haughton, who is one of our highest authorities on tidal movements, and especially those in high latitudes, attributes the accumulation of ice at this particular spot to the meeting of the Bering's Strait tide with that of Davis' Strait, the effect of which is the formation of a "line of still water," in which the ice remains packed and immovable. The same physical features were observed in the neighbourhood of the Bay of Mercy, whence M'Clure made ineffectual attempts, during two successive years, to enter Melville Sound from the west, along the north coast of Bank's Land. All efforts to penetrate the ice in this locality, either from the east or from the west, have resulted in failure—navigation has invariably been stopped by impenétrable masses of ice, remaining practically im-

movable in a region of still water. This meeting of two separate and distinct tides serves, in a great measure, to illustrate the principal physico-geographical causes of the failure of Parry, Franklin, M'Clure, and Collinson, and, at a more recent date, of Allen Young, to successfully accomplish the north-west passage in a ship. It is extremely improbable that these channels are permanently blocked by ice. Indeed there is every reason to believe that there are occasional, perhaps periodical, seasons when a well-found steamship, under the command of a skilful and energetic navigator, might succeed in making the passage ; but, except for the honour and glory of performing a geographical feat that has hitherto defied all efforts that have been made to accomplish it, the results would be practically barren, for the channels have already been thoroughly explored by travellers on foot, and therefore no further useful geographical information could be obtained, by the mere fact of a vessel steaming from the Atlantic to the Pacific, or vice versd, by Bering's Strait and Baffin Bay.

But there is still useful work to be performed in the Arctic regions, namely, to complete the exploration of that vast Polar area, comprising upwards of a million and a half square miles, which is at present a blank space on our charts. In order to carry this out to a successful issue, our attention and our energies should be directed towards the little known Franz Josef Land, for it is in this direction that the greatest prospect, almost amounting to a certainty, of success will be obtained, and for the following reasons. It is nearer to inhabited and civilised countries than other parts of the Arctic regions, therefore a place to which a start can be more easily made, and whence retreat

1884.]

[1860-

from it, reasons, reason (enced in every rewhich th sighted difficulty visit its (steamer, easily suc Sound, ev Franz Jo the direct be carried

But to winter in be carried summer. be appreh animal fo is procural would assu as would a the despat may soon English A in the exp For such devoutly pr gallant Sir not lay dow

1884.] PROSPECTIVE ARCTIC EXPLORATION.

from it, in the event of a catastrophe, for the same reasons, is practically easy and assured. reason to fear that any great difficulty fit the perienced in reaching its shores; on the contact we have every reason to infer, from the comparation ense which the little Dutch exploring schooner Warents With sighted its coast in 1879, and the absence of any real difficulty that attended Mr. Leigh Smith's efforts to visit its shores on the two following years, that a good steamer, specially designed for ice navigation, would easily succeed in reaching Eira Harbour, or even Austria Sound, every year. This being assumed, it is evident that Franz Josef Land should form the objective, and be the direction in which future Arctic exploration should be carried out.

But to ensure useful results it is essential to pass a winter in that little known land, so that exploration can be carried out by sledge parties during the spring and summer. In carrying out this service no danger need be apprehended from that terrible scourge scurvy, for animal food, in the shape of bears, walruses, and seals, is procurable in abundance, and such a measure of success would assuredly be secured during one travelling season, as would amply compensate for the expense incurred in the despatch of an expedition. Let us hope that we may soon be in a position to record the return of an English Arctic expedition crowned with laurels gained in the exploration of Franz Josef Land and beyond ! For such a consummation let all true geographers devoutly pray We shall then feel that the noble and gallant Sir John Franklin and his brave shipmates didnot lay down their lives in vain.

f1860-

eting of at mea-Taphical ure, and Young, lge in a channels is every perhaps p, under r, might e honour hat has accomfor the by trageograere fact cific, or

med in exploravds of a resent a this out energies Franz greatest success . It is n other > which retreat



INDEX.

Action between Admiral Linois and

Commodore Dance, 65.

Adams, Captain, receives survivors from Polaris, 286. Adelaide Peninsula reached by Frank-

In's people, 231. Advance sails under Dr. Kane, 256. Advanture under Captain Cook, 27.

Akaitcho, Indian chief, 125.

Albatrosses found in large numbers by Flinders, 39.

Alert, sails under Captain Nares, 293; winters in highest latitude, 294. Amitie sails for Spitzbergen under

Poole, 83.

Anderson, Mr., sent by Hudson's Bay Co. to discover news of Franklin, 258. Antarctic circle crossed by Cook, 27.

expedition under Ross visite Tas-

mania, 185. Arctic discovery, renewal by England

- Ocean, Franklin's canoes launched on, 126; reached by Franklin, second land journey, 163.

- regions, knowledge of, in 1845, 196. Arctic, whaler, receives crew of Po-laris, 286.

"Arnold, Dr., recommends master for College, Tasmania, 184.

Assistance sails in search of Franklin, Augustus,

Eskimo interpreter with Franklin, 161. Austin, Captain,

commands search expedition, 243.

Australia, early discoveries of, 17; east coast of, named New South Wales, 24; so named by Flinders, 44. Austro-Hungarian expedition, 287.

BACK, Mr. George, accompanies Frank-lin's Grat land expedition, 109; his 123; sets out in warch of relief, 134; 125; sole out in wearch of relief, 134; his sufferings and wonderful jour-ney, 140; promoted to rank of lieu-tenant, 146; with Frank second land journey, 164; promoted to com-mander, 166; his expedition in search

816

of the Rossea, 193; voyage to Hud. son's Bay in Terror, 194.

Banks, Sir Joseph, accompanies Cap-tain Cook, 23; advocates exploration of Australia, 39.

Barents, discovery of Spitzbergen by,

Barren lands, Franklin's journey over the, 131.

Barretto Junior, transport attached to Franklin, 207

Barrington, Daines, instigates Polar exploration, 84.

exploration, 84. Barrow, Cokonel John, collection of portraits kindly placed at disposal of author by, vili.; Fitzjannes's iet-ters to, 204; letter to from Lieu-tonant Grimita, 208.

Sir John, promotes research in high latitudes, 78; refers to Franklin's land journey, 142; proposes plan for further exploration, 200.

Barrow's Strait, named by Captain

Parry, 147. Bear Lake, exploration of, by Dr. Richardson, 157. Beaufort, Sir Francis, advocates re-

newal of Polar research, 200. Bedford, Franklin joins the, 74

Beechey Cape, named by Franklin, 164. Beechey, Captain, his account of Bu-chan's expedition, 91; in command

of Blossom, note, 154. Beechey Island, "Franklin winters at,

210; visited by Fox, 261. Belcher, Sir Edward, in command of search expedition, 253; orders ships to be abandoned, 254.

Bell, Mr. James, midshipman, killed at Copenhagen, 13.

Bellerophon, employed h Breet, 72; at Tratalgar, 72. Bellot, Lieutenant, Frenc blockading

French Davy,

drowned, note, 251. Bellot Strait, discovered by Kennedy, 251; Foz winters at entrance of, 265;

Pandors stopped by the ice in 297. Bells, peal of, at Spilaby, 8. Bennett, Mr. Gordon, equipe Jean Jeannette, 299.

mans, s Bloody F Blossom, boat of Boats, di 230,;272 jonrney Boat voya Booth, Si expense Boothia coast of Botany B Bottle-pa Bremen, (280. Bridgewa heartles Briggs, R Rainboy Browne, Strait. Erebus . Buchan, I to com **Pole**, 81 instruct Franklin Burnett, Town as CAIRNS, si

Bering's throug Berry, Wrang Bessels, Polari

Bird, Car 236. Birds, n Bay, 96 Bismarch

Cato, sails of, 55. Chelyuskin 801. Chipewyan to. 120. Clarke, Cap 29; com

Cannibalia

Carcass, se

Carlton Ho

Carstens a

84 : criti

very, 20.

Deas and

Cart used Castor an

death, 8 passage, Cloven Class Cold, inten Bering's Strait, Captain Cook passes

- through 50. Berry, Lieutenant, U.S.N., explores Wrangel Land, 301. Bessels, Emil, accompanies Hail in *Polaris*, 281.
- Bird, Captain, commanda Investigator, Birds, numerous, seen in Magdalena
- Bay, 96.
- Bismarck, Cape, named by the Ger-
- mans, 281. Bloody Fall, so named by Hearne, 111. Blossom, ordered to Bering's Strait, 154; boat of, sent to meet Franklin, 164.
- Boats, discovery of one of Franklin's, 230,:272; special, for Franklin's land journey, 165.
- Boat voyage of Captain Flinders, 61. Booth, Sir Felix, Victory fitted out at expense of, 177. Boothia Felix, Franklin sails along coast of 915
- coast of, 215.
- Botany Bay, named by Cook, 24. Bottle-papers, use of, 271. Bremen, German expedition sails from,
- 280.
- Bridgewater, sails with Porpoise, 54; heartless conduct of captain of, 55.
- Briggs, Rear-Admiral, holsts flag in
- Briggs, Item Automation, avenue, and Automatical Residuations, 180. Browns, Lieutenant, explores Peel Strait, 244; reaches position near Brebus and Terror, 247.
- Buchan, David, Commander, appointed to command expedition to North Pole, 81; his former services, 89; his instructions, 91; remembered by Franklin, 126.
- Burnett, Lieutenant, sent to Hobart Town as surveyor, 183.
- CAIRNS, strange absence of, 248.
- Cannibalism, story of supposed, 137. Carcass, selected for Polar exploration,
- 84 ; critical situation of, 87. Cariton House reached by Franklin, 120.
- Carstens sails on a voyage of discovery, 20.
- Cart used by Parry in exploring, 149. Castor and Poliux river reached by
- Deas and Simpson, 199. Cato, sails with Porpoise, 54; wreck
- of, 55. Chelyuskin, Cape, rounded by the Vega,
- Chipewyan, Fort, Franklin's journey
- to, 120.
- Clarke, Captain, appointed to Discovery, 29; commands expedition on Cook's death, 31; attempts the north-east
- passage, 52. Cloven Chif, Buchan's expedition off, 98. Cold, intense, on Franklin's land jour-

ney, 120; experienced by Back, 123; severes on M'Clintock's sledging journey, 266. College, Franklin attempts to found a, at Hobart Town, 184.

- Collinson, Captain, in command of En-terprise, 230.
- Cook, Captain James, first voyage of discovery, 22; sails on second voyage, 27; reaches 71st degree of south latitude, 28; honours conferred on, 29; sails on his third voyage, 29; his iamentable death, 31.

- lamentable death, 31. Cooke, Captain John, in Bellerophon, 72; killed at Trataigar, 73. Copenhagen, battle of, 12. Coppermine river, exploration of, by Hearne, 110; reached by Franklin, 122. Cracroft, Miss, kind assistance of, vill.; parents of, 5; accompanies Sir John and Lady Franklin to Tasmanis, 183. Creaswail: Lieutenatt, remorta disco.
- Cressweil, Lieutenant, reports disco-very of north-west passage, 250.
- Croker Mountains salied over by Parry, 147. Crosley, Mr., astronomer with Flin-ders, 40.
- Crowe, Mr. G. W., Consul at Patras, his letter to Franklin, 181.
- Crown Prince Rudolff Land, named by Payer, 291. Crozier, Captain, in command of Terror
- in Antarctic expedition, 186; in Terror with Franklin, 201; abandons *Erebus* and *Terror*, 225; signs the last record, 227; is cognisant of the existence of provisions at Fury beach, 238; silver beionging to, found, 269; his notations on last record, 271.
- Cumberland, the, relieves party on Wreck reef, 62; seized by the French at Mauritius, 63.
- Cumberland House, reached by Franklin, 117; Franklin meets Dr. Richard-son at, 168.
- Current, southerly, experienced by Parry, 176; by Resolute, 255; by Hansa, 280; by Polaris, 285.
- DALY, Camp, formed by Schwatka, in Chesterfield Inlet, 298.
- Dampier, William, his voyage round the world, 21; in the Roebuck, 22. Dance, Commodore Nathaniel, sails
- from Canton, 64 ; engages Linols, 65 ; honours conferred on, 70.
- Dannet, Captain, communicates with Franklin's ahips, 209. Dease, Mr., attached to Franklin's
- second land expedition, 157; disco-veries made by, 199.
- Death of three of Franklin's men at Beechey Island, 213.

, voyage to Hud. ccompanies Cap.

cates exploration

Spitzbergen by,

in's journey over

port attached to

instigates Polar

a, collection of ced at disposal Fitzjames's letto from Lieu-

tes research in efers to Frank-142; proposes oration, 200. ed by Captain

on of, by Dr.

advocates N.

the, 74. Franklin, 164.

in command

in winters at, 51.

command of ; orders ships >

ipman, killed

blockading , 72

rench navy, by Kennedy,

rance of, 265; e fce in 297. 8. quips Jean-

De Haven, Lieutenant, U.S.N., com--mands search expedition, 243. De Long, Commander, U.S.N., in com-

mand of Jeannette, 299. Des Vaux, Mr. Charles F., accompanies

- Graham Gore, 217; Fitzjames's description of, 218.
- Biscovery, selected for Cook's expedi-tion, 29; sails with Nares, under Captain Stephenson, 293. Discovery Bay reached by Greeley, 308.

Distilling apparatus invented by Dr.

Irving, 85. Dog aledges, Franklin starts with, 119. Dolphin and Union Strait discovered and named, 166.

Dorothea, selected for Arctic service,

Dividues, science for Arcus service, 90; severely nipped by the ice, 101; critical position of, 108. Drift, of Resolute in the pack, 265; of Fox, 202; of crew of Hanse on the ice, 280; of crew of Polaris, 285; of Tearthing 920

Tegetihof, 289. Drummond, Mr., accompanies Frank-lin as naturalist, 164; his indefatigability, 168.

Duythen, Dutch ship, discovers Australis, 19.

EAST INDIAMEN, squadron of, under Dance, 64.

Eendragt, Dutch ship, on west coast of Australia, 19.

Firs, her voyage to Franz Josef Land, 805; sails from Peterhead, 806.

Elsinore visited by British squadron, 11. Endeaveur, voyage of, 23; disaster to, 25; name of boat in Parry's Polar

expedition, 176.

Enterprise, commissioned by Sir James Ross, 236; sent out under command of Collinson, 240; name of boat in Parry's Polar expedition, 176.

Enterprise, Fort, constructed by Frank-

- lin, 122; party leaves, 124. Brebus, under Ross in the Antarctic, 186; selected for Franklin's expedition, 201; frozen in the pack, 215; abandoned, 225.
- Eskimos, massacre of, by Indians, 111; met by Franklin, 162; information obtained from, regarding Franklin, 232, 266, 268,

Expedition of Sir John Franklin sails from England, 203.

FAIRHAVEN, Spitzbergen, Buchan arrives at, 99,

Fairholme, Lieut., letter from, 207; silver belonging to, found by M "Clintock, 269. Felig salis under Sir John Ross, 258. Fire hole, explanation of, note, 211. Fisher, Mr., astronomer to Buchan, 93. Fitzjames, Commander, appointed to

Erebus, 201; extracts from letters of, 204; his admiration for Franklin, 205; signs the last record, 227; notations on record made by, 271.

Fisg unfurled by Franklin on the Polar Sea, 158.

Fligely, Cape, named by Payer, 292. Flinders, Matthew, commands Inves. tigator, 14; his love of geography, 35; exploration in Australia, 35; sails in *Investigator*, 40; his charts, or, criticised by French captain, 48; sails from Australia in *Porpoise*, 58; wrecked in *Porpoise*, 55; his won-derful boat voyage, 60; takes passage in Cumberland, 62; made prisoner by the French, 63; his death, 63: remembered by Franklin, 126.

Franklin, 257.

Forsyth, Commander, in command of Prince Albert, 243.

Forth, Franklin appointed first lieutenant of, 77.

Fowler, Lieutenant, in command of Porpoiss, 54; embarks in Rolla, 63: appointed to Earl Camden, 64.

For, fitted out by Lady Franklin, 261; her drift in the pack, 262; winters in Port Kennedy, 265; sails for Eng-land, 273.

Franklin, family of, settled at Spilsby.3. Henrietta, sister of John, 5.

Isabella, married Mr. Cracroft, 5.

Janes, major in Indian army, 5. Janes, major in Indian army, 5. John, his birth, 5; love of ithe sea, 8; makes a voyage to Lisbon, 9; enters the navy, 10; at Copenhagen, 12; johs Investigator, 14; sails with Finders 4; discovering model Flinders, 43; discoveries named after, 46; discharged to Porpoise, 58; wrecked in Porpoise, 55; reaches Canton, appointed to Earl Camien, 64; assists at the defeat of Linois, 64; assists at the usite of Linois, 69; appointed to Bellerophon, 71; at the battle of Trafaigar, 73; joins the Bedford, 74; is wounded at the attack on New Orieans, 76; first litutenant of the Forth, 77; sppointed second in command of North Polar expedition, 81; his first land journey, 109; narrowly escapes shipwreck in Hud-Darrowij escapes anipwreck in Hud-son's Strait, 114; nearly loses his life by drowning, 118; his remarkable journey, 129; narrow escape from drowning, 132; dreadful sufferings experienced by, 136; promoted to commander, 140; arrivalian England and promotion to rank of captain. 141: his marriaga. 144: anyointed 141; his marriage, 144; appointed to second land expedition, 154; hears of the death of his wife, 155; his journey on the Polar Ocean, 162; return to England, honours conferred

on, 171 172; ad Dassag comma conferr 180; 8 Diemer with of Eardley comma sails fr official o anxiety first tra ment to ver piec

statues 276; pro Franklin, of lost en Albert, 1 protests ward to

out at e graphica death of. Mrs.,

Thoma Willin Franz Josei

Austrian 8mith, 30 Funeral of

Furneaux, (ture in Co

Fury, in Pr wreck of, Fury beach winter par

GELL, Rev. for Colleg of Sir John German err Greenland Germania sa Glaciers, icel Goidner, his Goodsir, Dr. Goodsir, Dr. Franklin's Gore, Lieute King Willis description

Graves of Fra 235, 245.

Graves, Rear on board P with the Ba Great Barries by Flinders, Great Fish Rf bus and Ter

Greeley, Lieu pedition to i

racts from letters ation for Franklin, t record, 227; notaade by, 271. anklin on the Polar

d by Payer, 292. commands Inves. ove of geography, in Australia, 35; n Australia, 50; or, 40; his charts nch captain, 48; a in *Porpoise*, 55; ise, 55; his won-60; takes passage ; made prisoner 3; his death, 63. anklin, 126. d, belonging to

, in command of

ointed first lieu.

in command of rks in Rolla, 63 : Vamden, 64. ly Franklin, 261 ;

, 262 ; winters in ; sails for Eng-

tled at Spilsby,3. of John, 5. Mr. Cracroft, 5.

Indian army, 5. 5; love of the age to Lisbon, 9; at Copenhagen, r, 14; sails with overies named ed to Porpoise, Earl Camden, efeat of Linois, erophon, 71; at ur, 73; joins the ed at the attack first lieutenant pointed second h Polar expedid journey, 109; owreck in Hudly loses his life his remarkable v escape from dful sufferings promoted to val-in England ak of captain, 44 : appointed ion, 154 ; hears wife, 165; his r Ocean, 162;

ours conferred

on, 171; marries Miss Jane Griffin, 172 ; advocates search for north-west passage by Bering's Strait, 173; in command of Rainbow, 178; honours conferred on, for services in Greece, 180; appointed Governor of Van Diemen's Land, 183; dissensions with officials, 189; relieved by Sir Eardiey Wilmot, 100; appointed to command Arctic expedition, 200; sails from England, 203; his last official despatch, 209; his death, 220; anxiety in England, respecting, 236; first traces of, discovered, 244; moun-ment to, at Beechey Island, 269; ver pieces belonging to, found, 269; conferred on, for services in Greece, ver pieces belonging to, found, 269; statues erected to memory of, 274-276; promoted rear-admiral, 277.

Franklin, Lady, offers reward for news of lost expedition, 239; equips Prince Albert, 243; sends out Isabel, 251; protests against the payment of re-ward to Dr. Rae, 259; Foz fitted out at expense of, 260; Royal Geographical medal awarded to, 275; death of, 276.

Mrs., death of, 155.

Thomas Adams, death of, 74.

Austrians, 288; visited by Leigh Funeral of Sir John Franklin, 221.

Furneaux, Captain commands Adventure in Cook's second voyage, 27.

Fury, in Parry's second voyage, 150; wreck of. 174.

Fury beach, named by Parry, 174; winter passed at, by the Rosses, 178.

GELL, Rev. J. P., sent to Tasmania for College, 184; parties daughter of Sir John Franklin, tots, 184. German expedition to reast coast of Greenland, 280. Germania sails from Bremen, 280.

Glaciers, icebergs formed from, 96.

Goldner, bis rascality, note, 245. Goodsir, Dr., appointed naturalist to Franklin's last expedition, 202.

Gore, Lieutenant Graham, explores King William Island, 217; Fitzjames' description of, 218; his death, 224.

Graves of Franklin's men, discovery of, 233, 245.

Graves, Rear-Admiral, hoists his flag on board Polyphemus, 11; invested

with the Bath, 18. Great Barrier Reef, examination of, by Flinders, 51.

Great Fish River, survivors from Ere-

bus and Terror start for the 225. Greeley, Lientenant, U.S.A., his ex-pedition to Smith Sound, 308.

"Green stockings," poem written by Miss Porden, 145.

Griffin, Jane, married to Sir John Franklin, 172.

Griffin Point, named by Franklin, 163. Griffiths Island, ships winter at, 244. Griffiths, Lieutenant, writes to Mr.

Barrow, 207.

Grinnell, Mr. Henry, equips search expedition, 243; fits out schooner

expectition, 243; fits out schooner Advance, 266. Grinnell Land, explored by Nares, 295; exploration of, by Greeley, 308. Griper, commanded by Lieutenant Liddon, 309, 108; sails from Eng-land 146. land, 146.

HADDINGTON, Lord, First Lord of the Admiralty, 200, Hall, Captain, his various expeditions,

Hans, Eskimo, sails with Hall in Polaris, 281. Hansa sails from Bremen, 280.

Hartog, Dirk, his discoveries in Aus-tralia, 19.

Haughton, Professor, theory of, re-garding ice-barriers, 313. Hawai discovered by Captain Cook, 31. Hayes, Dr., his voyage to Smith Sound,

Hearne, Mr., his discoveries, 110; ac-curacy of his observations, 126.

Hecla, sails under Parry to discover both west passage, 146; Parry appointed to, in second expedition, 160; in Farry's third voyage, 174; commanded by Parry in 1827, 176.

Hecla and Fury Strait visited by Hall,

Hegemann, Captain, in command of

Hansa, 280. Hepbarn, John, with Franklin in first land expedition, 109; in Prince Albert, note, 251. Herald under Captain Kellett, 237.

Herschel, Cape, record left at, by Lieu-tenant Gore, 218; reached by sur-vivors from Erebus and Terror, 230; skeleton found near, 231-270.

Hicks, Lieut., point named after, 24. Hobart Pacha at Louth Grammar-

Hobart Pacha at Louth Grammuar-school 8. Hobart Town, arrival of Franklin at, 183; regret feit by people of, on Franklin's departure, 191; votes sum of money for relief of Franklin, 191. Hobson, Lleutenant, sails in Fop with M'Clintock, 261; starts on aledge

Hood, Mr. Robert, appointed to Frank-lin's first land expedition, 109; river named after, 129; illness of, 134; murder of, 187.

- Hope brings home Leigh Smith and crew of Eira, 308. Hopewell sails from Gravesend, 81.
- Hornby, Mr. Frederick, sextant of, found, 278.
- Hotham, Admiral, death of, '180; his letter to Franklin, 181. Howe, Cape, named by Cook, 24. Hudson's Bay, Back's expedition to, 194,

Hudson's Bay Company, arrangements with, for Franklin's second land journey, 165; instructions sent to, relative to search for Franklin, 286; search expedition equipped at ex-pense of, 243; Mr. Anderson sent

pense of, 243; Mr. Anderson sent out by 258. Hudson, Henry, his daring voyage, 81. Hunter, Captain, appointed Governor of New South Wales, 33. Hufil, Offic, reached by Ross's travel-ling parties, 237.

- IOE, Captain Cook stopped by, in Antarctic, 28; in Greenland and Spitzbergen seas, 79; heavy, encountered by Phipps, 86; Buchan's ships beset in, 98; belt of impenetrable, off Spitzbergen, 106; Franklin's vessels caught in the, 215; barriers of, how

formed \$13. Iceberga, formed from glaciers, 96; danger from the formation of, 96.

- Indians, kindness and attention of, 189. Inglefield, Commander, sails in Isabel,
- Inman, Professor, with Captain Flipders, 40.
- Instruments, s Franklin, 112. scientific, supplied to

Intrepid in Austin's expedition, 240. Investigator commissioned for service

in Australia, 14; sails under Flinders, 43; her unseaworthy condition, 44 meets French ship Le Geographe, 48 here rotten state, 51; condemned at Sydney, 52; Captain Bird ap-pointed to command of, 236; sent out under M'Clure, 240; successful

voyage of, 249. Irving, Dr., his distilling apparatus, 85. — Lieutenant, discovers record left hy Graham Gore, 227. Isabel sails under Inglefield, 252.

- Isabella, Ross rescued by the, 178.
- Isbjorn, cruise of the, 287.
- Jeannette, fitted out by Gordon Bennett, 299 ; news received of her loss, 800.

KANN, Dr. Elisha, in command of Advance, 255. M Kangaroos first seen, 26.

Karakakooa Bay, Cook arrives at, 81.

- Kay, Mr., marries Mrs. Franklin's slater, 145; with Franklin in Rain-bow, 179; in charge of Observatory at Hobart Town, 187.
- Kellett, Captain, sent in Herald to Bering's Strait, 237; appointed to Resolute, 253; winters at Dealy Island, 254.
- Kendali, Mr., forms one of Franklin's second land expedition, 154.
- Kennedy, Mr., in command of Prince Albert, 251. Kennedy, Port, Fox winters at, 265. Kingsmill, Rear-Admiral, on board
- Polyphemus, 10. ing William Island, seen by Frank-King
- in's people 217; one of Frankin's ships supposed to be wrecked on 232; explored by M'Clintock and Hobson, 267; record found on, 270; visited by Hall, 282.
- Koldewey, Captain, his expedition to east coast of Greenland, 280. Kotzebne Inlet, Bioscom ordered to,
- 154; Plover directed to winter in, 240.
- LATITUDE, reward offered for reaching a high, 80; Alert reaches highest, 294; highest reached by Nares's ex-
- 298; ingliest reaction by leasters ca-pedition, 296, Lawford, John, appointed captain of Polyphemus, 10; group of islands named after, 126.
- eewin, Cape, discovered and named, 20. Legislative Council, admission of public to, in Van Diemen's Land, 183.
- He to, in van Dienen a Land, 100. Lena river, Vega passes mouth of, 302. Leopoid, Port, Ross winters at, 237 visited by M'Clintock in Foz, 264. Liddon, Lieutenant, second in com-mand to, Parry 1810 108-146. 237 1
- mand to Parry, 1819, 108-146. Linois, Admiral, engagement with
- Dance, 65. ockyer, Nicholas, Captain, commanda boat attack at New Orleans, 76.

- Loring, Captain, of Bellerophon, 71. Louth Grammar-school, 6; seal of, 7.
- Lumsdaine, George, captain of Poly-phemus, 10. Lutwidge, Captain, second in command with Phipps, 84; promoted to captain, 88.
- Lyon, Captain, in command of Griper, 150.
- Israel, astronomer with Phipps, 85.
- MACKENZIE, Mr., his journey to the Polar Sea, 110; accuracy of his sur-
- Polar ces, 140; social social social of his sur-vey, 168. Mackenzie River, exploration of, by Franklin, 157; ascended by Lieu-tenast Pullen, 244. M 'Clintock, Sir Leopold, information collected by, 231; his journey to

M'Dona ing to Magdale 95. Magneti by Pas Magneti 148. Markhon deavor Marques Mary, y Ross, 1 Massacro - of] frustra vented Mecham, Island. Meiville in, 209. Memoria Mendaña hemisp Money, st New Montreal found a tock, 26 Monumer Island, Moore, Ca in Plove Moose De st, 141. Moreton a

Cape Island

258;

Patri 261 ;]

reauit

rewar

vestig

west]

M'Clure

Murchison renewal Musquitos attacks secuted Musk oxes

NARES, CO Arctio e Natives of Nelson, L midship

84. New Caled

New Hebri 28.

New Orlean attack of

INDEX.

Mrs. Franklin's ranklin in Raine of Observatory 7

it in Herald to 7; appointed to nters at Dealy

ne of Franklin's ion, 154. mand of Prince

inters at, 265. iral, on board

seen by Frankbe wrecked on, M'Clintock and found on, 270;

is expedition to nd, 280. om ordered to, o winter in, 240.

ed for reaching eaches highest, by Nares's ex-

ted captain of oup of islands

and named, 20. uission of puba Land, 183. mouth of, 302. inters at, 237 in Fox, 264. cond in com-08-146.

gement with

dn, commanda leans, 76. rophon, 71. 6; seal of, 7. tain of Poly-

d in command noted to cap-

and of Griper.

th Phipps, 85.

urney to the y of his sur-

ation of, by ed by Lieuinformation

journey to

Cape Coulman, 238; reaches Melville Laland, 247; in command of Intrepid,
 263; explores Melvilie and Frince Patrick Islands, 254; sails in Fpz,
 261; his eledging journeys, 265-267; results of his voyage in Fox, 274; rewards conferred on, 275.

ж.

M Clure, Sir Robert, in command of Investigator, 240; accomplishes northwest passage, 248. M'Donald, Dr., medal found belong-

ing to, 266; silver found, 269.

Magdalena Bay, survey of, by Buchan, 95.

Magnetic attraction of needle observed by Parry, 147. Magnetic Pole, discovery of, by Ross,

Markhouse, Markhouse, Markhouse, 126. Mr., stops leak in En-

Marquesas Islands, discovery of, 18.

Mary, yacht, accompanies Sir, John Ross, 243. Massacre of Eskimos by Indians, 111.

- of Franklin's party by Eskimos frustrated, 162; by Indians prevented, 165.

Mecham, Lieutenant, discovers Russell Island, 247.

Melville Bay, Franklin's ships last seen in, 209.

Memorial to Lord Palmerston, 259.

Mendaña, discoveries of, in southern hemisphere, 18. Money, Rowland, Captain, wounded at New Orleans, 76. Montreal Island, relics of Franklin

found at, 231; examined by M'Clin-tock, 269.

Monument to Franklin on Beechey Island, 263.

Moore, Captain, sent to Bering's Strait in Plover, 237.

Moose Deer Island, Franklin winters at, 141.

Moreton sails with Hall in Polaris, 281. Murchison, Sir Roderick, advocates renewal of Polar research, 200.

Musquitoes, sufferings endured from attacks of, 121; Franklin's party per-secuted by, 125, 163.

Musk oxen, plentiful supply of, 125.

NARES, Captain, selected to command

Arctio expedition, 298. Natives of Australia, conflict with, 51. Nelson, Lord, at Copenhagen, 12; midahipman in Phipps's expedition,

New Caledonia, discovery of, 28.

New Hebrides, named by Captain Cook, 28

New Orleans, Franklin wounded at the attack on, 76.

New South Wales, formation of colony New South view, initiation of colony of, 32. New Zealand, Cook arrives at, 23. Nordenakiold, Professor, voyages of, to Spitzbergen, 279; sails in Vega, 301; achieves north-east passage, 304.

Norfolk surveying under Bass and

- Finders, 38. Norfolk Island discovered by Cook, 28. North-east passage, Cook attempts to discover the, 29; accomplished by Nordenskiöld, 304
- North Pole, expedition to, determined on, 79; reward offered for reaching, 80; Buchan commands expedition to, 81; Hudson's voyage to, 81; Phipps's expedition to, 84; Buchan's attempt to reach the, 92; Parry's plan to reach the, 175.

Northumberland Sound, Belcher winters in, 254.

North-west passage, expedition to dis-cover, 79; Parry sent to search for, 107; Parry's belief in the existence of, 153; interest in discovery of, revived, 195; Franklin appointed to command expedition in search of, 200; discovery of, ascertained by Graham Gore, 218. Novsya Zemlya, *Tegettheff* beset off, 287. Nuyts' Land, visited by Flinders, 45. Nuyts, Peter, discovers south coast of

Australia, 20.

OGLE POINT reached by M'Clintock, 269.

Ommaney, Captain, second in command to Austin, 243; discovers traces of Franklin, 244.

Orme, Dr., head - master of Louth

Orme, Dr., nead - master or Louter grammarschool, d. Osborn, Sherard, aliades to Franklin's treatment in: Van Diemen's Land, 191; 'remarks by, on the death of Franklin, 220; his sledge journey to Prince of Wales's Land, \$27; in com-

mand of Pioneer, 253. Oxford, degree of D.C.L. of, on Franklin, 172.

PACK, Dorothea and Trent take refuge in the, 102; Fox beset in the, 261.

Palander, Lieutenant, commands the Vega, 301.

Pandora under Allen Young, 296.

Fandors under Allen Young, 220. Paris Geographical Society's medal awarded to Franklin, 171. Parry, Sir Edward, with Ross in 1818, 80; appointed to command expedi-tion, 1819, 107; sails from England, 146: chiefing neared for maching 146; obtains reward for reaching 110th meridian, 148; promoted to commander, 150; commands expedi-tion to Hudson's Bay, 161; promoted

x

to captain, 153; his belief in a northto captain, 105; ins touter in a bottom west passage, 153; third expedition in search of a passage, 174; expedi-tion towards North Pole, 176; advotion towards North Fole, 176; attro-cates renewal of Polar research, 200. rayer, Julius, sails with Weybyscht, 287. Pesbody, Mr. naists in ea pment of defaults, and the portrais painted Pesson Mr. Steam, portrais painted Young strait, Phonein second in Alles Young strait, Phonein second in Alles Young strait, Phonein second in Alles Pendulam applier. Tankan Hasana 93.

Pendulum Islands, Gymania winters

Penary Captain, and a mark for Praking 345 clacovers graves on Becaling 345 clacovers graves on

Petermann Land, named by Payer, 290. Petropaplowski visited by Captain Clerke, 82.

Clease, 32. Fielder river, graves of white men new the 233. Fielder river, graves of white men new the 233. Fielder, 1997 and 2000 and 2000 and 2000 of New South Wales, 32. Filips, Gastain, his expedition to the North Pole, 84. North Pole, 84.

Phoniz, brings home crew of Inpesti-gator, 249; conveys officers and crewa of Belcher's expedition to England, 255.

tioneer, one of the ships in Austin's expedition, 240. Plover, sent to Bering's Strait, 237;

ordered to winter in Kotzebue Sound, 240.

Polar research, renewal of, advocated, 200.

Polaris sails from New York under Hall, 281.

Polyphemus, Franklin joins the, 10; sails for the Baltic, 11; at the battle sails tor the Darty, A., State Control of Copenhagen, 12. Poole, Jonas, his voyages, 83. Porden, Miss Eleanor, Franklin's intro-

duction to, 127; islands named after, 127; is married to Captain Franklin, 144; her poems, 144."

Porpoise, sails from Sydney, 54; wreck of, 55.

Portage round Trout Falls, 119.

Poverty Bay, named by Captain Cook,

28

25. Prince Albert, sails with Forayth 13: returns to England with news of Franklin, 248. Prince of Wales, sails from trasend, 113; enters Iludson's 114; whaler, the last ship to scientum cate with the Franklin expedition, 900

Prince Regart Falet, named by Captain Parry, 147.

9.93

Providence Fort, Franking servil at 17. ; reached by Tranking servil at 17. ; reached by Tranking stor fust Ind journey, 139.

Provisions sent to ment Prinkfin's

party, 236. Pullen, Captain, winters at Beecher Island, 254.

Lieutenant, boat journey made by, 244.

Pulo Aor, Dance's engagement with Linois of, 65.

QUIROS, his discoveries, 18.

Racehorse, selected for Polar explora-

Racehorne, selected for Polar explora-tion, 84; critical situation et al. Rae, Dr., information obtained by 231; accompanies Sir John Richarson, 237; explores neighbourhood of op-permine River, 244; obtains and es from the Eskimos belonging to Franklin, 257; is paid reward or ascertaining fate of Franklin, 258. Rainbox. Franklin annointed to com-

Rainbow, Franklin appointed to com-mand, 178.

Ravenacratig, whaler, rescues men from Polaris, 286, Rawson, Lieutenant Wyatt, Hornby's

Becord, left by Graham Gore at Cape Herschel, 218- found by Lieutenant

Irving, 227; Investigator's, found at Melville Island, 254; discovered by Hobson, 270.

Reindeer at Spitzbergen, 99; large herds seen near Fort Enterprise, 122.

Reliance, arrival of, at Sydney, 34 ; returns to England, 39 ; boat built by Franklin, 161. Relics of Franklin found at Montreal

Islands, 231 ; brought home by Rae,

267; found by MClintock, 266. Renaselier Bay, Kane winters at, 257. Resolute, under Captain Austin, 240; winters at Dealy Island, 254; her wonderful drift in the ice, 255.

Resolution, in Cook's second voyage, 27; Cook's ship in third voyage, 29.

21; Cook s snip in Land voyage, 23, Resulta of voyage of Fox, 274. Rewards, offered for discovery in his latitudes, 80; offered by Franklin game, 132; Parry obtains the crossing the 110th meridian, offered for information relative Parellin cod J. Franklin, 236; for asistance J. Franklin, 239; provide to for discovery of north-

249; paid to Dr. Rae, M'Elintock, 274. Richardson, Sir John, asarca with Franklin, 109; nearly lower in the

HD. d. 137 nd lar tul jou romarke o Bugiand, 2 Rocky Mount

of, 156. Rodgers sent 301.

Rolla sails for Canton, 64. Ross, James, Pole, 148-1 Pole expedi Sir John R. arctic expe

his unexpec 239

177; in scho

SABINE, Capta Polar resear Sail, thrumme 26

Sandwich, Lor Santa Cruz isla Savage islands

115, Schley, Captain School establis

ter quarters, Schwatka, Lieu

tained by, 23 William Islan Scientific societ

at Hobart To Scoresby, Capt favour of Pol

east coast of (Screw steamers

203, Scurvy, outbres

125 ; Nares's e 296.

Seals, large nun 88.

Search expeditio Separation of sur

ships, 229, Sextant belongi given to Lieute Silver piste foun

lin expedition,

Simpson, Mr., su America by, 19 Skeleton found 231, 270.

INDEX.





INDEX.

ed by Captain ley, 309 ra arrival at. lin after first t Frinkfin's

at Beecher ney made by,

gement with 3.82

R

olar explorained by, 231; Richardson, chood of cop-tains art cles elonging to reward for aklin, 258. ted to com

tes men from

tt, Hornby's

lore at Cape Lieutenant r's, found at scovered by

99; large erprise, 122. Sydney, 34; ; boat built

at Montreal me by Rae, k, 266. ters at, 257. ustin, 240;

i, 254; her e, 255. nd voyage,

voyage, 29. 74. ery in him

nce

dian. dian, relati

131: his the pount of the murder of Head, 137; accompanies Franklin on Monoid land journey, 164; his suc-mental Journey, 166; his culogistic remarks on Franklin, 166; sent in besits of Franklin, 237; returns to Engined, 233. Rocky Mountains, Franklin's first view of, 156. Rodgers sent in search of Jeannette, 801.

Rolla sails for Wreck reef, 62; reaches

Kotte sains for information received, the sains of the sains of the sains of the sain o his unexpected return to England, 239

Sir John, commands Arctic expe-dition, 1818, 80; names the Croker Mountains, 147; sails in the Victory, 177; in schooner Feliz, 243.

SABINE, Captain, advocates renewal of Polar research, 200.

Sail, thrummed, used by Captain Cook, 26.

Sandwich, Lord, visits Arctic ships, 85. Santa Cruz islands, discovery of, 18. Savage islands reached by Franklin, 115

Schley, Captain, rescues Greeley, 310. School established by Franklin in winter quarters, 161.

Schwatza, Lieutenant, information ob-tained by, 231; his journey to King William Island, 298.

Selentific society founded by Franklin at Hobart Town, 185.

at Robard Lower, 100. Scoreby, Captain, his arguments in favour of Polar research, 79; visits sast coast of Greenland, 83.

Screw steamers first used in the ice, 903

52; Franklin's party predisposed to, 125; Nares's expedition attacked by, 296.

Seals, large number seen by Flinders 88.

Search expeditions, despatch of, 243. Separation of survivors from Franklin's

shipa, 229. Sextant belonging to Mr. Hornby given to Lientenant Rawson, 273. Silver plate found belonging to Frank-

lin expedition, 268.

America by 199. Skeleton found near Cape Herschel,

231, 270.

Slave Lake, Franklin reaches, 156. Sledgeparties, leave *Erebus* and *Terror*, 226; organised by Captain Austin, 245; leave the *Fox*, 265; leave the

245; leave the Fox, 265; leave the Tegethof, 291 Smith, Mr. Leigh expeditions to Spitz-bergen, 279; first voyage to Franz Josef Land, 305; honours conferred on, 306; second voyage to Franz

Josef Land, 307. Smith Sound, Kane's exploration of, 256; voyage of Háyes to, 273. Snodgrass, Colonel, relieved by Sir John Franklin, 183.

Society, scientific, founded by Franklin in Hobart Town, 185.

Solander, Dr., accompanies Cook as botanist, 23.

Solomon Islands, discovery of, 18. Sophis reaches a high latitude, 279.

Splisby, situation of, 1; birthplace of Franklin, 5; statue of Franklin at, 277

211. Spitzbergen, discovery of, by Barents, 82; visited by Hudson, 82; descrip-tion by Phipps of coast of, 88; Mr. hospitable appearance of, 95; Nor-denakioid's expeditions to, 279. Snoons a liver found belonging to

Spoons, silver, found, belonging to Franklin's expedition, 257.

Stanley, Dean, adds note to epitaph on Franklin's monument, 277.

Lord, refers to discovery of north-

found at, 233. Statue of Franklin, 276. Steam first used in the Arotic Regions,

177.

Stephenson, Captain, winters in Dis-covery Bay, 294. Stewart, Captain, assists in search for Franklin, 243. Swans, black, first seen, 22. Swedes, expeditiona to Spitzbergen by, org

279. CB de

Talles brings home crews of Belcher's

Tasman, discoveries of, 20. Taylor, Mr., midshipman, is drowned,

Tegetthef, sails from Bremerhaven 287; abandoned in the ice, 292. Temperature, low, experienced

Back, 123.

St.C

a

Dack, 123, Tennyson, Mired, educated at Louth grammar-school, S; writes epitaph on Franklin's monument, 277. Terror, royage to Hydon's flay under Back, 186-196; with Boss in the Ant

arctia, 186; selected for Franklin's expedition, 201; frozen in the pack, 215; abandoned, 225. Thistle, Mr., master of Investigator,

drowned, 46. Thrummed sail, use of, 26.

- Tigress rescues survivors from Polaris, 285.
- Tom Thumb, equipment of the, 85; perilous position of the, 36.

Forres, his discoveries, 18. Traces of Franklin first discovered, 244. Trafalgar, Battle of, 73.

Trent, Franklin appointed to com mand of, 90; springs a leak, 93; leak discovered and stopped, 99 ; squeezed in the pack, 101; seriously damaged by the ice, 104. Tripe de riche used as food by Frank-

lin's party, 131. Tront Falls, portage round, 119. Turnagain, Point, reached by Franklin, 128.

Tyson, Captain, his drift on the floe, 284.

UNITED 'STATES, assist in search for Franklin, 243; Resoluts presented by Government of, 255; Greeley sent out by, 308. United States sails under command of

- Hayes, 278.
- VAN DIEMEN'S LAND, discovery of 20 ; Franklin appointed Governor of, 188.

Vega, sails from Gothenburg, 301; accompliance north-east passage, 304, Vells, the, poem by Miss Porden, 144; Venus, transit of, observed by Cook, 23,

Victory, sails under Sir John Ross, 177; frozen np and abandoned, 178.

- Victory Point, reached by survivors of *Brobus* and *Terror*, 220; boat found fifty miles from, 230; record found near, 270.
- Vlaming, William de, visits Australia. 22

Voyageurs, Canadian, in Franklin's land expedition, 121.

WAGER Biver, Back ordered to pro-ceed to the, 194.

Walker, Cape, Franklin difects his course towards, 214.

- Walker, Dr., joins Fox as naturalist and surgeon, 261.
- Waterloo Place, statue of Franklin erected in, 275. Wellington Channel discovered by
- Wellington Channel discovered by Parry, 148; ascended by Franklin's ships, 200. Wentzell, Mir., Joins Franklin, 121. Westall, William, painter, with Filin-ders, 40; original sketches of, in Conial Institute, 60.

- Westminster Abbey, statue of Franklin in, 276.
- Weypreakt, Captain, in command of Tenetthof, 287. Whalefish Islands reached by Brebus
- and Terror, 207.
- Whalers, favourable report of the ice
- by, 79. Whaling captains, rewards offered to, for exploration, 80. "Whitewood, Mr., master's mate of In-
- vestigator, wounded by the natives, 51
- Willoughby Chapel, tombs in, at Spilsby, 2
- Wilmot, Sir Eardley, succeeds Franklin as governor, 190. Winter, Franklin spends, at Great Bear
- Lake, 160. Winter Harbour reached by Parry, 148. Winter Lake visited by Franklin, 121.
- Wollaston Land discovered, 166.
- Woistenholme Sound, North Star with ters in, 239;
- tern in, 239, Wrangel Land, Jeannetts seen off, 39; explored by Lieutenant Berry, 301. Wreck, of brig, sighted by Rainbon, 170; of Efras, 307; of Brebus and Terror seen by the Eskimos, 269; of Hansa, 280; of Porpoiss, 55.
- YELLOW KNIFE River reached by Franklin, 121.
- York boats, description of, 116.
- York Factory, Franklin arrives at, 1819,
- House from, note, 117; Franklin reaches, after first land expedition, 141.
- Young, Allen, sails in Fox with M Clin-tock, 266; starts on his sledging journey. 267; his attempt to accom-plish the north-west passage in Pas-20 dora

- Nicholas, sights New Zealand, 23.

Foz as naturalist tue of Franklin

discovered by led by Franklin's

Franklin, 121. dinter, with Flin-sketches of, in 60. statue of Frank-

in command of

ached by Erebus

report of the ice

wards offered to,

ter's mate of Inby the natives,

mbs in, at Spils-

30.0 ×

ucceeds Franklin

ds, at Great Bear

ed by Parry, 148. y Franklin, 121. vered, 166. North Star win.

stts seen off, 295; ant Berry, 301. ed by Rainbow, of Erebus and lakimos, 269; of wise, 55. è

er reached by

n of, 116. arrives at, 1819, itor to Norway 117; Franklin and expedition,

oz with M'Clin-n his sledging empt to accom-passage in Pan-

ew Zealand, 23.

•!

200



