


IMAGE EVALUATION TEST TARGET (MT-3)



Photographic Sciences Corporation Will Still S

3 WEST MAIN STREET WEBSTER, N.Y. 14580 (716) 872-4503

CIHM/ICMH Microfiche Series. CIHM/ICMH Collection de microfiches.



Canadian Institute for Historical Microreproductions / Institut canadien de microreproductions historiques



(C) 1985

Technical and Bibliographic Notes/Notes techniques et bibliographiques

The Institute has attempted to obtain the best original copy available for filming. Features of this copy which may be bibliographically unique, which may alter any of the images in the reproduction, or which mey significantly change the usual method of filming, are checked below.			L'Institut a microfilmé le meilleur exemplaire qu'il lui e été possible de se procurer. Les détails de cet exemplaire qui sont peut-être uniques du point de vue bibliographique, qui peuvent modifier une image reproduite, ou qui peuvent exiger une modification dans la méthode normale de filmage sont indiqués ci-dessous.					
	d covers/ cure de couleur	••			Coloured peg Peges de cou			
	demaged/ cure endommege	60			Peges dameg Peges endon			
	restored and/or cure resteurée et					ed and/or lami rées et/ou pell		
	tle missing/ de couverture n	renque			Peges discolo Pages décolo	oured, stained orées, tachetée	or foxed/ s ou piqué	0 S
1 \/ 1	d meps/ jéographiques e	n couleur			Pages detach Pages détach			
		than blue or blac utre que bleue ou		V	Showthrough Transperence			
	d plates and/or s et/ou illustreti				Quelity of pri Qualité inége	Int varies/ ele de l'Impress	ion	1
	with other mater ec d'autres docu					plementary ma u matériel supp		
along in La re liui distorsio Blank le appear have be Il se per	terior mergin/ re serrée peut co on le long de la eaves added duri within the text. en omitted from it que certaines	e shadows or dis- euser de l'ombre marge intérieure ing restoration m Whenever possib o filming/ pages blenches a eppereissent dens	ou de le ay le, these ajoutées		slips, tissues, ensure the be Les pages tot obscurcies pa		en refilmed age/ rtiellement errata, und	to pelure,
mais, lo pes été Addition		possible, ces pag			obtenir la me	Illeure image p	ossible.	
This item is fi Ce document 10X	lmed at the red est filmé au tau 14X	uction ratio checl ux de réduction in 18X	ked below/ ndiqué ci-de:	ssous. 22X	26	iv.	30X	
	170				20		301	1./
12:	K	16X	20X		24X	28X		32X

The to ti

The post of t

Original beg the sion other sion or II

The shall TIN whi

> Maj diffe enti beg righ requ met

The copy filmed here has been reproduced thanks to the generosity of:

National Library of Canada

The images appearing here are the best quality possible considering the condition and legibility of the original copy and in keeping with the filming contract specifications.

Original copies in printed paper covers are filmed beginning with the front cover and ending on the last page with a printed or illustrated impression, or the back cover when appropriate. All other original copies are filmed beginning on the first page with a printed or illustrated impression, and ending on the last page with a printed or illustrated impression.

The last recorded frame on each microfiche shall contain the symbol → (meaning "CONTINUED"), or the symbol ▼ (meaning "END"), whichever applies.

Maps, plates, charts, etc., may be filmed at different reduction ratios. Those too large to be entirely included in one exposure are filmed beginning in the upper left hand corner, left to right and top to bottom, as many frames as required. The following diagrams illustrate the method:

L'exemplaire filmé fut reproduit grâce à la générosité de:

Bibliothèque nationale du Canada

Les Images suivantes ont été reproduites avec le plus grand soin, compte tenu de la condition et de la netteté de l'exemplaire filmé, et en conformité avec les conditions du contrat de filmage.

Les exemplaires originaux dont la couverture en papier est imprimée sont filmés en commençant par le premier plat et en terminant soit par la dernière page qui comporte une empreinte d'impression ou d'illustration, soit par le second plat, selon le cas. Tous les autres exemplaires originaux sont filmés en commençant par la première page qui comporte une empreinte d'impression ou d'illustration et en terminant par la dernière page qui comporte une telle empreinte.

Un des symboles suivants apparaîtra sur la derniére image de chaque microfiche, selon le cas: le symbole → signifie "A SUIVRE", le symbole ▼ signifie "FIN".

Les cartes, planches, tableaux, etc., peuvent être filmés à des taux de réduction différents. Lorsque le document est trop grand pour être reprodult en un seul cliché, il est filmé à partir de l'angle supérieur gauche, de gauche à drolte, et de haut en bas, en prenant le nombre d'images nécessaire. Les diagrammes suivants illustrent la méthode.

1	2	3

1	
2	
3	

1	2	3
4	5	6

o celure.

rrata

tails du odifier

une

mage

n à

√ 32X

LETT

FROM

THE SECRETAR

Transmitting, pursuant to a resolution of the House of

A COPY OF THE MAI

OF THE

COMMISSIONERS UNDER TI

FOR ASCERTAININ

NORTHERN AND NORTHW

BETWEEN

THE UNITED STATES AN

MARCH 18, Read, and laid upon

WASHINGT PRINTED BY GALES

1828.

LETTER

FROM

RETARY OF STATE,

olution of the House of Representatives, of the nineteenth ultimo,

THE MAPS AND REPORT

OF THE

INDER THE TREATY OF GHENT,

FOR ASCERTAINING THE

ND NORTHWESTERN BOUNDARY

BETWEEN

tates and great britain.

MARCH 18, 1828.

Read, and laid upon the table.

WASHINGTON:

PRINTED BY GALES & SEATON.

1828.





DEPARTMENT OF STATE,

Washington, March 15, 1828.

The Secretary of State, in pursuance of a resolution of the House of Representatives, of the 19th ultimo, directing him to report to that House a copy of the Maps, and so much of the Reports of the Commissioners under the Treaty of Ghent, for ascertaining the Northern and Northwestern Boundary between the United States and Great Britain, as will exhibit those parts of said houndary which are already decided upon, has the honor to report the accompanying copies of a part of a series of Maps which have been communicated to this office, exhibiting Surveya and Delineations of so much of said Boundary line as is believed to be required by the resolution of the House; and respectfully to refer the House to the Decision, dated 18th June, 1822, of the Joint Commissioners under the sixth article of the said treaty, published at the end of the Acts of the second Session of the Seventeenth Congress, in the seventh volume of the Laws of the United States, for a further and full explanation of the said Boundary Line, as agreed upon and established-

Respectfully submitted.

H. CLAY.

DECISION OF THE COMMISSIONERS

Under the Sixth Article of the Treaty of Ghent, done at Utica, in the State of New York, 18th June, 1822.

The undersigned Commissioners, appointed, sworn, and authorized, in virtue of the sixth article of the Treaty of Peace and Amity between His Britannic Majesty and the United States of America, concluded at Ghent, on the 24th of December, 1814, impartially to examine, and, by a report or declaration, under their hands and seals, to designate, "that portion of the boundary of the United States from the point where the 45th degree of north latitude strikes the river Iroquois, or Cataraqui, along the middle of said river into Lake Ontario, through the middle of said take, until it strikes the communication, by water, between that lake and Lake Erie; thence, along the middle of said communication, into Lake Erie, through the middle of said lake, until it arrives at the water communication into Lake Huron; thence, through the middle of said water communication, into Lake Huron; theuce, through the middle of said lake, to the water communication between that lake and Lake Superior;" and to "decide to which of the two contracting parties the several islands lying within the sahi rivers, lakes, and water communications, do respectively belong, in conformity with the true intent of the treaty of 1785;" do decide and declare, that the following described line (which is more clearly indicated on a series of maps accompanying this report, exhibiting correct surveys and delineations of all the rivers, lakes, water communications, and islands, embraced by the sixth article of the treaty of Ghent, by a black line, shaded on the British side with red, and on the American side with blue; and each sheet of which series of maps is identified by a certificate, subscribed by the Commissioners, and by the two principal surveyors employed by them,) is the true boundary intended by the two beforementioned treaties; that is to say:

Beginning at a stone monument, erected by Andrew Ellicot, Esquire, in the year 1817, on the south bank, or shore, of the said river Iroquois, or Cataraqui, (now called the St. Lawrence.) which monument hears south, 74° 45' west, and is eighteen hundred and furty yards distant from the stone church in the Indian village of St. Regis, and indicates the point at which the 45th parallel of north latitude strikes the said river; thence, running north 35' 45' west, into the river, on a line at right angles with the southern shore, to a point one hundred yards south of the opposite island, called Cornwall Island; thence, turning westerly, and passing around the southern and western sides of said Island, keeping one hundred yards distant therefrom, and following the curvatures of its shores, to a point opposite to the northwest corner, or angle, of said island; thence, to and along the middle of the mais river, until it approaches the eastern extremity of Barnhart's Island : thence, northerly, along the channel which divides the last mentioned island from the Canada shore, keeping one hundred yards distant from the island, until it approaches Sheik's Island; thence, along the middle of the strait which divides Barnhart's and Sheik's Islands, to the channel called the Long Sault, which separates the two last mentioned islands from the Lower Long Sault Island; thence, westerly, (crossing the centre of the last mentioned channel,) until it approaches within one hundred yards of the north shore of the Lower Sault Island; thence, up the north branch of the river, keeping to the north of, and near, the Lower Sault island, and also north of, and near, the Upper Sault (sometimes called Baxter's) Island, and south of the two small islands marked on the map A and B, to the western extremity of the Upper Sault, or Baxter's Island; thence, passing between the two islands called the Cats, to the middle of the river above; thence, along the middle of the river, keeping to the north of the small islands marked C and D; and north also of Chrystler's Island, and of the small island next above it, marked E, until it approaches the northeast angle of Goose Neck Island; thence, along the passage which divides the last mentioned island from the Canada shore, keeping one hundred yards from the island, to the upper end

of the same; thence, the island marked F, marked G and H, to t ed island, keeping one keeping to the south keeping north of, and also of Tick, Tibbit and also of Duck, D No. 14, south of 15 thence, along the mic and No. 59, 44. and 47, and 48, until It a atrait which divides 61, and to the south the northeast point o of the small islands. and 71, until it appr and of the two small or Long Island, kee posite to the southw Fox, Stony, and the to the middle of the the Niagara river; the point of the Hor head, and following the middle of said s ver Islands, and to ly, along the middle of the easternmost o ceeding to the north of the islamls called mouth of the Detroi up the said channel. proaches Fighting ed island, to the in east of, and near, H thence, through the ls usually denomina the sontheast, and opposite to Paint to the west of, and through the middle the west, and the l two last mentioned Drummond's Islan American share, pe of those numbered

Thence, up the and east of Isle a lathose numbered 2 of the point of inte Island, and at the run by the sixth a

And the said water communicat and each of them water communicat tories, ile, and eac the second article 1828.

th ultimo, disioners under ed States and onor to report xhibiting Surolution of the nissioners une Seventeenth on of the said

CLAY.

June, 1822.

e of the Treaty d at Ghent, on ands and seals, legree of north rio, through the Erie : theore. t arrives at the tion, into Lake and Lake Supethe said rivers, reaty of 1783;" ies of maps acter communicad on the British ntified by a cernom,) is the true

the south bank. ent bears south n village of St. thence, running hundred yards ind the southern curvatures of its the middle of the along the chandistant from the Barnhart's and islands from the nel.) until it apnorth branch of near, the Upper nap A and B, to wo islands called the north of the t above it, marko which divides to the upper end

of the same; thence, south of, and near, the two small islands called the Nut Islands; thence, north of, and near, the laland marked F, and also of the island catted Dry or Smuggler's Island; thence, passing between the islands marked G and II, to the north of the island called Isle an Rapid Platt; thence, along the north side of the last mentioned island, keeping one hundred yards from the shore, in the upper end thereof; thence, along the middle of the river, keeping to the south of, and near, the islands called Cousson (or Tussia) and Presque Isle; thence, up the river, keeping north of, and near, the several Gallop Isles, numbered on the map 1, 2, 3, 4, 5, 6, 7, 8, 9, and 10, and also of Tick, Tibbit's, and Chimney Islands; and south of, and near, the Gallop Isles, numbered 1t, 12, and 15, and also of Duck, Drummond, and Sheep Islands; thence, along the middle of the river, passing north of Island No. 14, south of 15 and 16, north of 17; south of 18, 19, 20, 21, 22, 23, 24, 25, and 28, and north of 26 and 27; thence, along the middle of the river, north of Gull Island, and of the islands No. 29, 32, 35, 34, 35, Bluff Island, and No. 39, 44, and 45, and to the south of No. 30, 31, 36, Gronadier Island, and No. 37, 38, 40, 41, 42, 43, 46, 47, and 48, until it approaches the east end of Well'a Island; thence, to the north of Well's Island, and along the strait which divides it from Rowe's Island, keeping to the north of the small islands No. 51, 52, 54, 58, 59, and 6t, and to the south of the small islands numbered and marked 49, 50, 53, 55, 57, 60, and X, until it approaches the northeast point of Grindstone Island; thence, to the north of Grindstone Island, and keeping to the north also of the small islands, No. 63, 65, 67, 68, 70, 72, 78, 74, 75, 76, 77, and 78, and to the south of No. 62, 64, 66, 69, and 71, until it approaches the southern point of Hickory Island; thence, passing to the south of Hickory Island. and of the two small islands lying near its southern extremity, numbered 79 and 80; thence, to the south of Grand or Long Island, keeping near its southern shore, and passing to the north of Carlton Island, until it arrives opposite to the southwestern point of said Grund Island in Lake Outario; thence, passing to the north of Grenadier. Fox, Stony, and the Gallon Islands in Lake Ontario, and to the south of, and near, the Islands called the Ducks, to the middle of the said lake; thence, westerly, along the middle of said lake, to a point apposite the mouth of the Niagara river; thence, to and up the mibile of the said river, to the Great Falls; thence, up the Falls, through the point of the Horse Shoe, keeping to the west of Iris or Goat Islami, and of the group of small islands at its head, and following the benn's of the river so as to enter the strait between Navy and Grand Islands; thence, along the middle of salil strait, to the head of Navy Island; thence, to the west and south of, and near to, Grand and Beaver Islands, and to the west of Strawberry, Squaw, and Bird Islands, to Lake Erie; thence, southerly and westerly, along the middle of Lake Erie, in a direction to enter the passage immediately south of Middle Island, being one of the easternmost of the group of islamis lying la the western part of said lake; thence, along the said passage, proceeding to the north of Cunningham's Island, of the three Bass Islands, and of the Western Sister, and to the south of the islands called the Hen and Chickens, and of the Eastern and Middle Sisters; thence, to the middle of the mouth of the Detroit river, in a direction to enter the channel which divides Bois-blane and Sugar Islands; thence, up the said channel, to the west of Buis-blanc Islaml, and to the east of Sugar, Fox, and Stony Islands, until it approaches Fighting or Great Turkey Island; thence, along the western side, and near the shore of said last mentioned island, to the middle of the river above the same; thence, along the middle of said river, keeping to the southeast of, and near, Hog Island, and to the northwest of, and near, the island called Isle a la l'eche, to Lake St. Clair; thence, through the middle of said lake, in a direction to enter that mouth or channel of the river St. Clair which is usually denominated the Old Ship Channel; thence, along the middle of said channel, between Squirrel Island on the southeast, and Herson's Island on the northwest, to the upper end of the last mentioned Island, which is nearly opposite to Point au Chenes, on the American shore; thence, along the middle of the river St. Clair, keeping to the west of, and mear, the islands called Belle Riviere Isle, and the Isle aux Cerfs, to Lake Huron; thence, through the middle of Lake Huron, in a direction to enter the strait or passage between Drummond's Island on the west, and the little Maniton Island on the east; thence, through the middle of the passage which divides the two last mentioned Islamis; thence, turning nurtherly and westerly, around the eastern and northern shores of Drummond's Island, and proceeding to a direction to enter the passage between the Island of St. Joseph's and the American share, passing to the north of the intermediate islands No. 6t, t1, 10, 12, 9, 6, 4, and 2, and to the south of those numbered 15, t3, 5, and t.

Thence, up the said last mentioned passage, keeping near to the island St. Jeech's, and passing to the north and east of Isle a la Crosse, and of the small islands numbered t6, 17, 18, 19, and 20, and to the south and west of those numbered 21, 22, and 23, until it strikes a line (drawn on the map with black ink, and shaded on one side of the point of latersection with blue, and on the other with red) passing across the river at the head of St. Joseph's Island, and at the fout of the Neebish Rauds, which line denotes the determination of the bunndary directed to be

run by the sixth article of the Trenty of Ghent.


And the said Commissioners do further decide and declare, that all the islands lying in the rivers, lakes, and water communications, between the before described boundary line and the adjacent shores of Upper Canada, do, and each of them does, belong to his Britannic Majesty; and that all the islands lying in the rivers, lakes, and water communications, between the said boundary line and the adjacent shores of the United States, or their Territories, do, and earh of them does, belong to the United States of America, in conformity with the true intent of the second article of the said treaty of 1783, and of the sixth urticle of the treaty of Ghent.

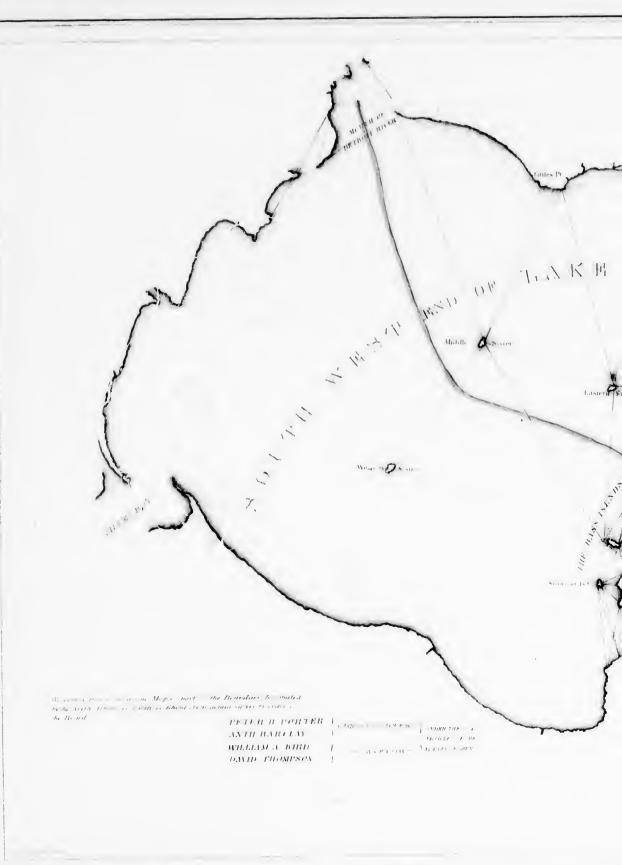
In faith whereof, we, the Commissioners aforesaid, have signed this declaration, and thereunto affixed our seals.

Done, in quadruplicate, at Utica, in the State of New York, in the United States of America, this eightcenth day of June, in the year of our Lord one thousand eight humbred and twenty-two.

PETER B. PORTER, [L. S.] ANTH. BARCLAY,



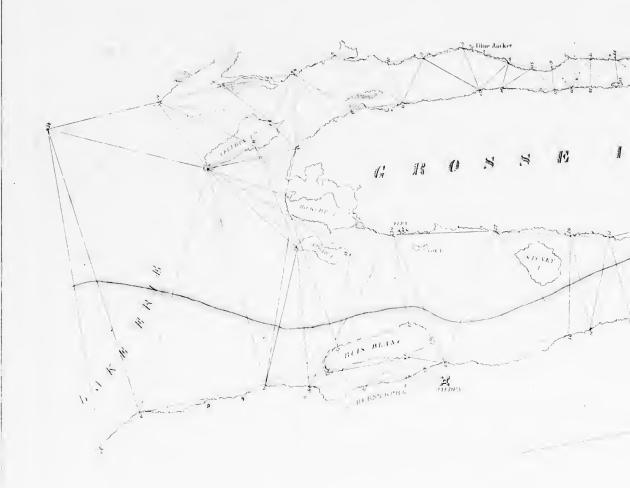












-- \\ (), \\

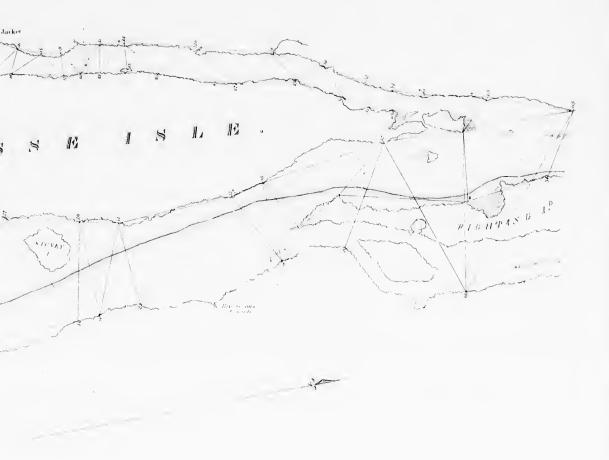
—BBBBB038—

-- 1880.--

See to the grown of Man 1997 to lead

No of a Longhood the same

The state of the s



No. 1-

33 O 3 30 -

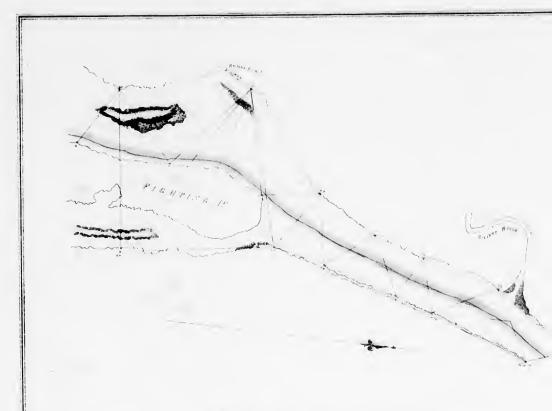
880.--

We corner than 25 on ten More or pure 35 the Hermolius, describing to North British or the Bootst I have been action. Suggest by codes of the Bootst

TETER B POSTER()
ANTHER BROWN GROWN GROWN







PETER B PORTER

ANTHE BARGLAY

WILLIAM A HIRD

DAVID THOMPSON

CDMINISHIDM PE

STRUKYDES

h stone to James hidds

- 70.3 -

DETROIS.

1330.

See e 11 George in Sucar Mile of 6075 to feet was died their their their ?

Scare of I Fuglish West of 5201 len treat forth short from these !!



erder R B PORTER

FRARELAY

AM A HIRD

THOMPSON

EVENTURE | WAS 1 1/2/






- 67.0% -

DRTHOIT

1820.



We corniv this to be a true the South Article of the Tree thand

Some I to a graphy in Mile . Bill Steel

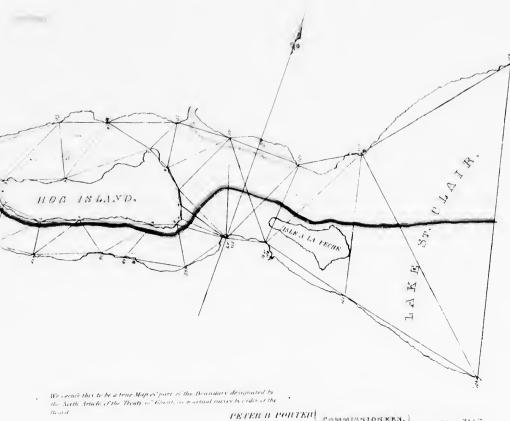
and their trade their theory

Scale of I Snotich Mile of 3286 test

Lat the new Sale Tall .

BTROIT

1820.

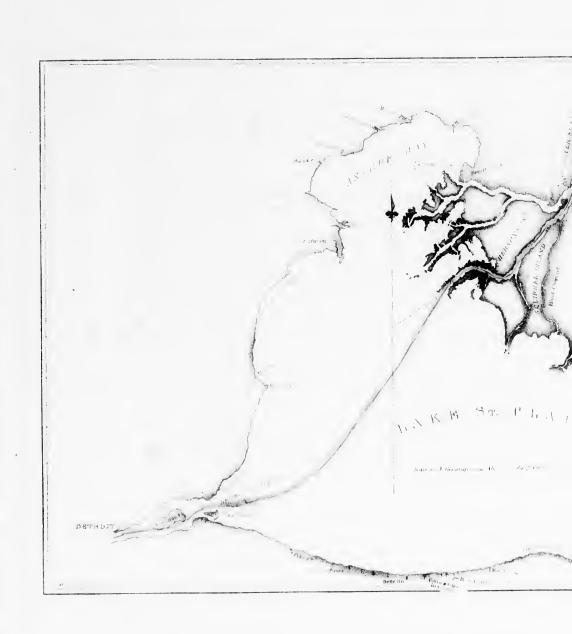


PETER B PORTER | COMMINISTED RES. | COMMINISTED RES

DAVID THOMPSON)



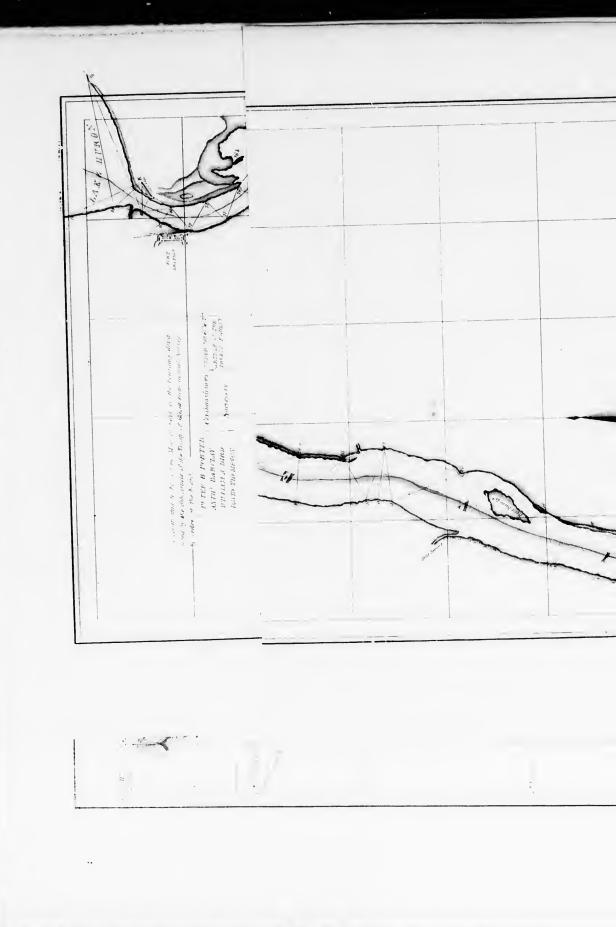




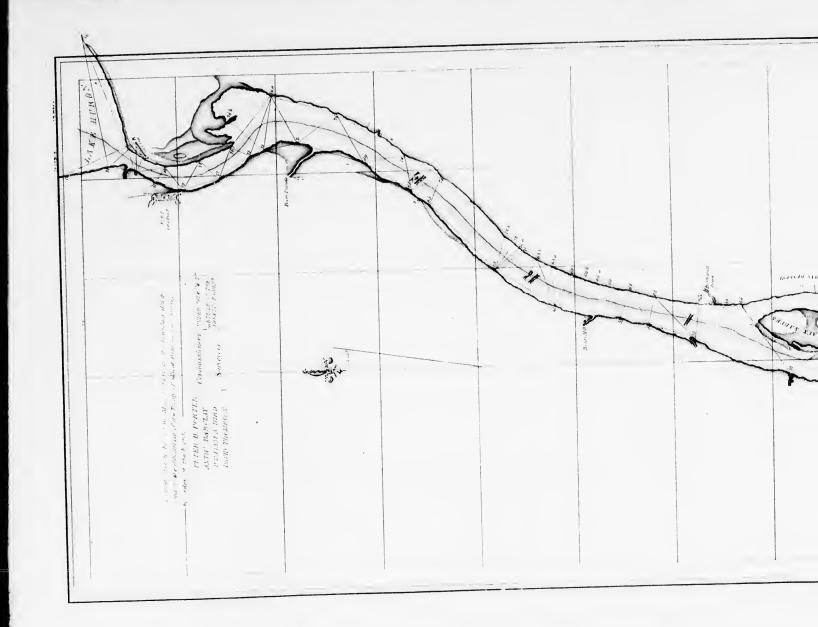


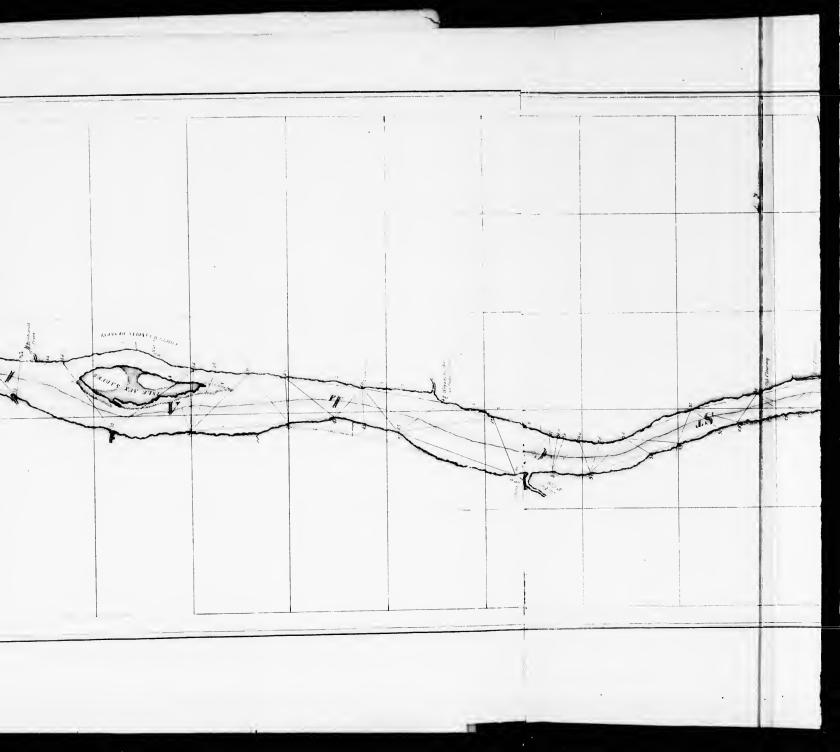


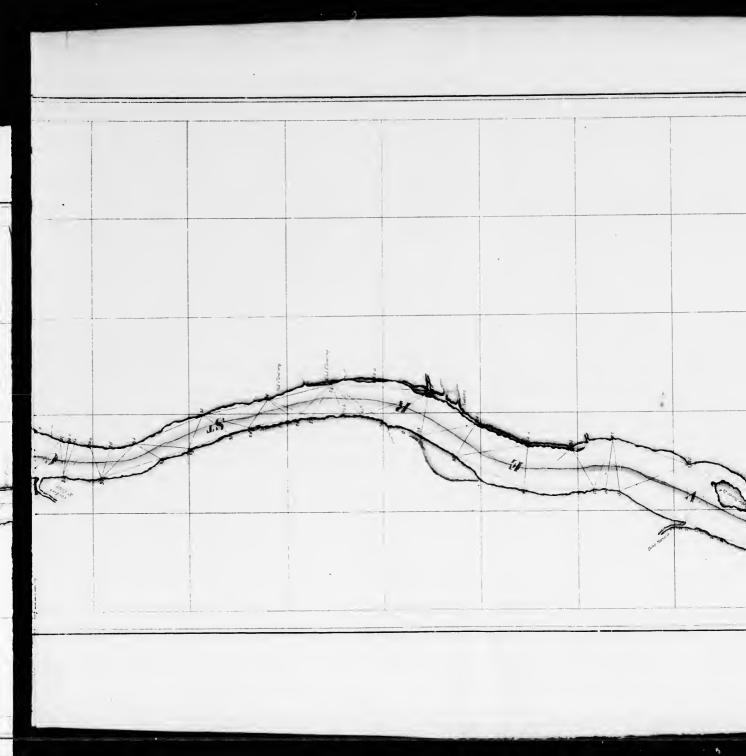


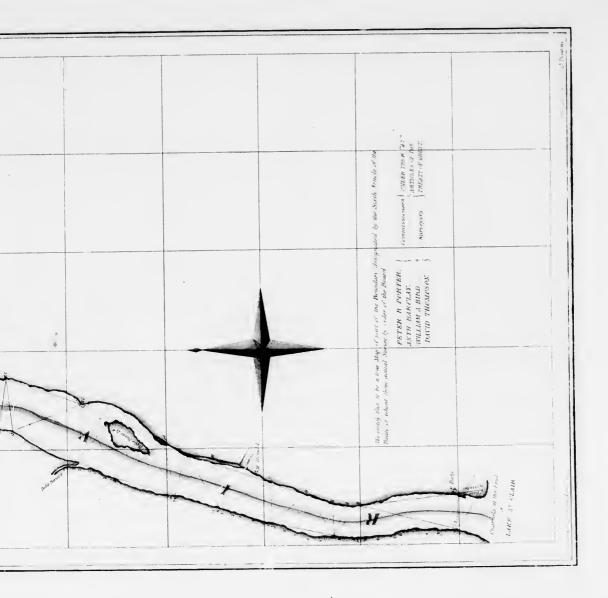


Commissioners WERTH PARTY PARTY NO. 1877 the ones this to be a time thing of our of the Boundary Leville. There is the Boundary Security of a steer of the Boundary. PETER B PORTER.
ANTH BARCLAD:
INILIAM A BIRD
PAITD THEMESON



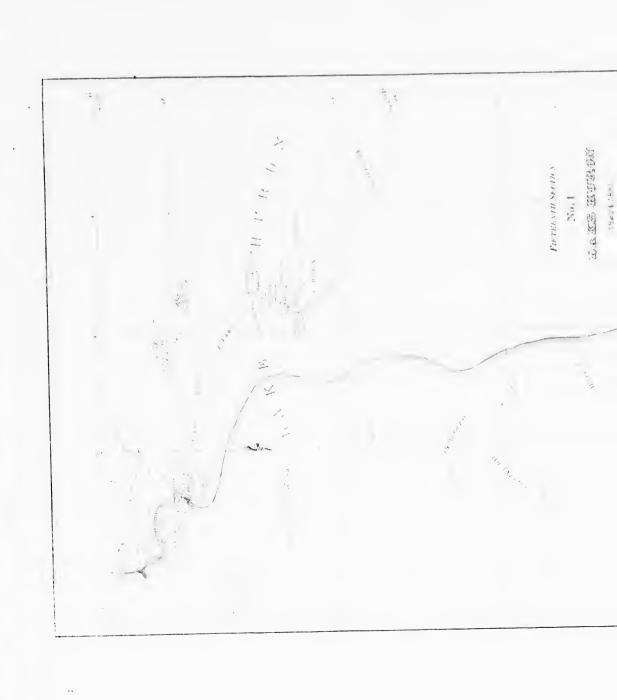












FIFTERNIN SPITIN

7.0%

ROSER MEETERS

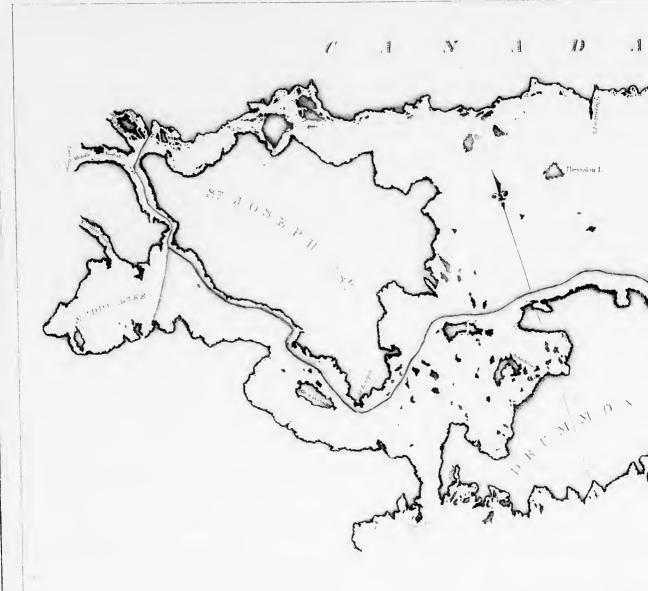
The state of the s

and the state of t 1. 18 to H. A. A. V. V. V. The latter of the test of Survey The latter of the second of the second

ASTRACTOR Beach of the west body of the bo

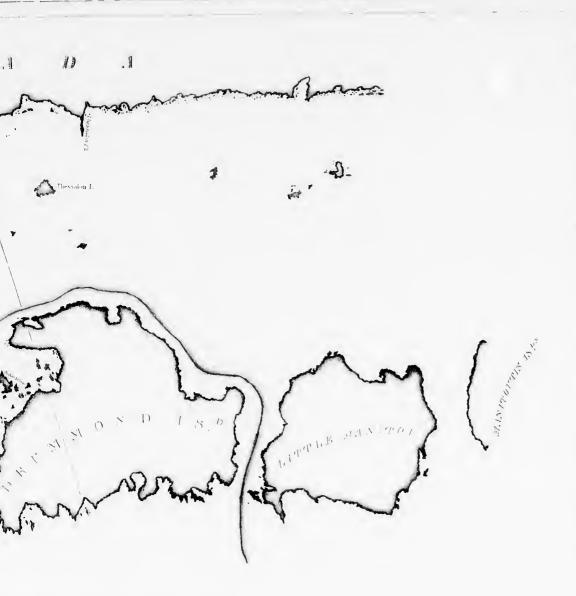






Sorte of 3 becausephoral Miles of 00

11. 17



ie . Standard Mar of OD State to an bah

Be correct, this to be a consequent must be the Become a decide to the Consequence of the French control of the Consequent Survey on over the Become

PFIFE B PORTER | Commissioners | No. 18. (m. 6.3).

WHERAM | BIRD | No. 18. (m. 6.3).

DAID THOMSON | No. 18. (m. 6.3). DAID THEM SEY

