

CIHM Microfiche Series (Monographs)

ICMH Collection de microfiches (monographies)



Canadian Institute for Historical Microreproductions / Institut canadian de microreproductions historiques



	Technical and Bibliographic Notes	/ Notes techniques et bibliographia	ues
--	--	-------------------------------------	-----

The Institute has attempted to obtain the best original copy available for filming. Features of this copy which may be bibliographically unique, which may alter any of the images in the reproduction, or which may significantly change the usual method of filming, are checked below.

12X

16X

20X

L'Institut a microfilmé le meilleur exemplaire qu'il lui a été possible de se procurer. Les détails de cet exemplaire qui sont peut-être uniques du point de vue bibliographique, qui peuvent modifier une image reproduite, ou qui peuvent exiger une modification dans la méthode normale de filmage sont indiqués ci-dessous.

.

						Till Till
Coloured cov	vers/			oloured pages/		
Couverture d	le couleur		L P.	iges de couleur		
						Or
Covers damag	ged/			ges damaged/		be
Couverture er	ndommagie		P	iges endommagées		the
						sio
Covers restor	ed and/or laminated/			ges restored and/or la	minated/	oti
Couverture re	staurée et/ou pellicul	óe -	Pri Pri	ges restaurées et/ou p	llicutées	fire
						sio
Cover title mi	issing/			ges discoloured, staine	d or foxed/	or
Le titre de co	uverture manque			ges décolorées, tacheti		
					ter on pidates	
Coloured mag	ps/			ges detached/		
Cartes géogra	phiques en couleur			ges détachées		The
						shi
Coloured ink	(i.e. other than blue o	or black)/		owthrough/		TIP
	leur (i.e. autre que ble			ansparence		wh
				ansharanoa		
Coloured plat	tes and/or illustrations	1		ality of print varies/		Me
	u illustrations en coule	•		alité inégale de l'impre	and the	dif
				ienre megere de i impri	-	ent
Bound with o	ther material/			ntinuous pagination/		beg
	utres documents			gination continue		rig
			terraid for	Suprov counties		reg
Tight binding	may cause shadows of	, distortion		ludes index(es)/		me
along interior				mprend un (des) index		
	rée peut causer de l'on	abre ou de la		mpreno un (des) index	•	
	ong de la marge intérie		T	le on heeder teken fro		
				titre de l'on-tête provie		
Blank leaves a	dded during restoratio		La	utre de l'on-tete provi	Int:	
	ct. Whenever possible.			le page of issue/		
been omitted		, under neve		je de titre de la livraiso		
	certaines pages blanch	al alouting		le de titre de la livraiso	n	1
• •	tauration apperaissent			tion of laws /		
	cela était possible, ces			ption of issue/ re de départ de la livrai		
pas été filmée		pages n ont		re de depart de la livrai	son	
bas are minee:				A		
				sthead/		
			Land Ge	nérique (périodiques) d	e la livraison	
Additional con		Panas wholly	or partially observed	by arreta eline disease	etc., have been refilmed to ensu	
	supplémentaires:	the best pos	ible image.	at anara subs, rissues,	, and, have been retilined to ensu	
Land Commentaires	anthhamannanas:					
This issue is filmed -	t the reduction ratio c	hadred hat				
	né au taux de réductio					
			us.			
10X	14X	18X	22 X	26X	30×	

24X

28X

32X

Th to

Th po of filr

Ori be the sio oth firs sio

The copy filmed here has been reproduced thanks to the generosity of:

National Library of Canada

The images appearing here are the best quality possible considering the condition and legibility of the original copy and in keeping with the filming contract specifications.

Original copies in printed paper covers are filmed beginning with the front cover and ending on the last page with a printed or illustrated impression, or the back cover when appropriate. All other original copies are filmed beginning on the first page with a printed or illustrated impression, and ending on the last page with a printed or illustrated impression.

The last recorded frame on each microfiche shall contain the symbol \longrightarrow (meaning "CON-TINUED"), or the symbol ∇ (meaning "END"), whichever applies.

Maps, plates, charts, etc., may be filmed at different reduction ratios. Those too large to be entirely included in one exposure are filmed beginning in the upper left hand corner, left to right and top to bottom, as many frames as required. The following diagrams illustrats the method:



L'exemplaire filmé fut reproduit grâce à la générosité de:


Bibliothèque nationale du Canada

Les images suivantes ont été reproduites avec le plus grand soin, compte tenu de la condition et de la netteté de l'exemplaire filmé, et en conformité avec les conditions du contrat de filmage.

Les exemplaires originaux dont la couverture en papier est imprimée sont filmés en commençant par le premier plat et en terminant soit par la dernière page qui comporte une empreinte d'Impression ou d'Illustration, soit par le second plat, selon le cas. Tous les autres exemplaires originaux sont filmés en commençant par la première page qui comporte une empreinte d'impression ou d'Illustration et en terminant par la dernière page qui comporte une telle empreinte.

Un des symboles sulvants apparaîtra sur la dernière image de chaque microfiche, selon le cas: le symbole \longrightarrow signifie "A SUIVRE", le symbole ∇ signifie "FIN".

Les cartes, planches, tableaux, etc., peuvent être filmés à des taux de réduction différents. Lorsque le document est trop grand pour être raproduit en un seul cliché, il est filmé à partir de l'angle supérieur gauche, de gauche à droite, et de haut en bas, en prenant le nombre d'images nécessaire. Les diagrammes suivants illustrent la méthode.



1	2	3
4	5	6

ned to ensure

YUS

n

GEOLOGICAL SI ANADA

ALFRED R. C. SELWYN, DIRECTOR.

REPORTS

01 SIR W. E. LOGAN, F.R.S., F.G.S.,

ERRATA.

Page 45, twenty-third line from top, for "Pictou, Mining Company," read "Montreal and New Glasgow Coal Company."

Page 47, twelfth line from top for "remarkable" read "remarkably." The first formula on page 112 should read :----

C×13368 H-A×62470 + 965.7 965.7 -)=x

the sign + having been omitted between the first and second quantities of the first Page 128, eleventh line from the hottom, for "Specific gravity 17.65," read "1.765."

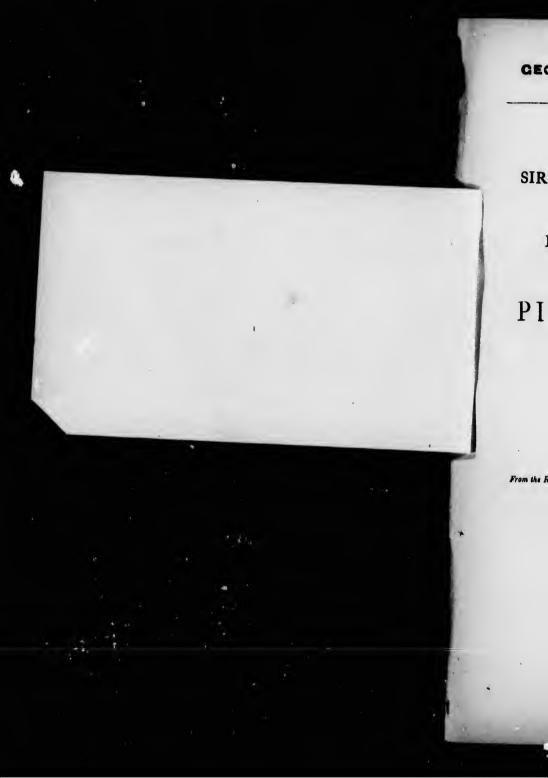
In the table facing p. 146; in the first line of the "GENERAL NOTES AND REFERENCES," for "first (right) column" read "first (left) column." Page 171, third line from top, for "1860" read "1869."

Page 182, ninth line from top, for "than any Provincial coal," read "than that from any Provincial coal." Page 185, seventeenth line, for " south-west" read " south-east."

From the Reports of the Geological Survey of the Dominion of Canada for 1867-69.



DAWSON BROS. : MONTREAL. B. WESTERMANN & CO.: NEW YORK. SAMPSON, LOW, SON & MARSTON : LONDON. F. A. BROCKHAUS: LEIPSIC. BALLIÈRE : PARIS. 1870.



ALFRED R. C. SELWYN, DIRECTOR.

REPORTS

SIR W. E. LOGAN, F.R.S., F.G.S.,

LATE DIRECTOR OF THE GROLOGICAL SURVEY,

AND

EDWARD HARTLEY, F.G.S.,

MINING ENGINEER TO THE GEOLOGICAL SURVEY,

ON A PART OF THE

PICTOU COAL FIELD,

NOVA SCOTIA,

WITH AN APPENDIX ON

COALS AND IRON ORES,

AND A

GEOLOGICAL MAP.

From the Reports of the Geological Survey of the Dominion of Canada for 1867-69.



DAWSON BROS.: MONTREAL. B. WESTERMANN & CO.: NEW YORK. SAMPSON, LOW, SON & MARSTON : LONDON. F. A. BROOKHAUS: LEIPSIO. BALLIÈRE : PARIS. 1870.

TABLE OF CONTENTS.

r		
ł	٠	

MEPORT OF SIR W. E. LOGAN ON A PART OF THE PICTOU COAL-FIELD	
Pre-carboniferous rocks	3-53
Lower sendatones and limestance	5
Lower sandstones and limestones	7
New Glasgow conglomerate	
Productive conl-measures.	3
	15
Details of distribution and sections	17

II.

D.

the ont O	Pre-carboniferous socks	55-107
	Pre-carboniferous rocks	57
	Dr. Dawson's subdivisions ; Millstone Grit	59
	New-Glasgow conglomerate	63
	Productive coal-measures	
	Details of distribution and sections	06
	General Mining Association of I and a state the	67
	General Mining Association of London, Aibion Mines	86
	Acadia Coal Company of New York	95
	Intercologial Coal Mining Company of Montreal	
	Nova Scotia Coal Company, of New Haven, Conn., U. S	100
	Montreal and Pictou Coal Company, of Halifax, Nova Scotia	103
	Sinclair and Haliburton's Culton Area	105
	Sidelan and Hallourton's Culton Area	107

APPENDIX.

KEP	ORT OF MR. EDWARD HARTLEY ON PICTOU COALS AND IRON ORES	
	SECTION IDESCRIPTIONS AND ANALYSES OF PICTOU COALS.	109-186
	General remarks on organization and the second of the contraction of the second	109
	General remarks on evaporative powers of coals	110
	Albion Mines coal ; Main and Deep seams	113
	Acadia coals; McGregor coal	120
	Stellarite and oil-shale	121
	Acadia steam-coal	
	Drummond coal	125
	Coal from the Nova Scotia colliery	126
	" " Montreal and Distance all?	130
	" " Montreal and Pictou colliery	131
	Montreal and Pictou oll-coal	132
	McBean's coal of the eight feet seam	133
	MacKay coal; Lawson's coal	134
	Coal from the "Old Fraser mine"	
	Coal of the Richardson seam ; of the upper oil-coal seam	136
	the and the second of the apper on-coal section of the	127

CONTENTS.

SECTION II PRACTICAL TRIALS OF PIOTOU COALS ; general remarks	
System adopted for steam-trials	140
Locomotive-trial of Acadia steam-coal	140
Steamer-trial of " " "	142
	145
Locomotive-trial of wood for comparison with coal Comparison of coal and wood	147
Railway experiments with Drummond coal	149
American Navy-trials of Picton cosls	151
Drummond coal on Quebec steamers.	154
Trials of Picton coals on " Allan's steamers "	166
General remarks on steam-trials	167
British experiments on bituminous steam-coal	170
Practical trials in gas-making.	171
Trials of Picton coals at Pioton Gas-works	176
Gas-trials of Albion mines coals	177
" " McGregor coal	179
" " McGregor coal Special gas trials of Drummond coals	180
SECTION III IAON OARS OF PIOTOT COUNTY ; Specular iron ore	181
Limonite : anathone orne	182
Limonite ; spathose ores Ciay iron-stope	184
	186

MAP ACCOMPANYING THIS REPORT.

Geological Map of the Picton coal-field, in the Province of Nova Scotia, by Sir William E. Logan, F.R.S., and Edward Hartley, F.G.S. Scale one inch to one mile. Engraved on copper and printed in colours.

SIR

Sun year rece wou 0 my Hart Rich St. 1 Prov of th of M count Repo econo To island Grand maue Sumn

GEOLOGICAL REPORT,

For 1867-1868,

31

SIR W. E. LOGAN, F.R.S., F.G.S.,

LATE DIRECTOR OF THE GEOLOGICAL SURVEY,

ADDRESSED

TO THE HONOURABLE JOSEPH HOWE, M.P.,

SECRETARY OF STATE FOR THE PROVINCES.

MONTREAL, 20th December, 1869.

In May last I had the honour of presenting to the Government a Summary Report of the Progress made in the Geological Survey for the years 1867-1868, stating that there had just before that time been received from my various assistants detailed reports of their work, which would be transmitted after due study had been devoted to them.

Of these detailed Reports, I have now to transmit to you by the hands of Detailed Remy successor, Mr. A. R. C. Selwyn, the Report of myself and Mr. E. Hartley, on a portion of the coal field of Pictou, Nova Scotia; that of Mr. J. Richardson, on the Lower Silurian works occupying the south side of the St. Lawrence, between the Chaudière and the Rivière du Loup, in the Province of Quebec; that of Mr. H. G. Vennor, on the Laurentian rocks of the counties of Addington, Hastings and Pe'arboro, in Ontario; that of Mr. C. Robb, on the deposits of a region comprising chiefly the counties of York, Carleton and Victoria, in New Brunswick; and the Report of Dr. T. Sterry Hunt, on various points of geological and chemical economics.

To these Reports are added one by Mr. R. Bell, on the rocks of those islands of the Manitoulin group which are situated to the west of the Grand Manitoulin. This Report embodies the results of an exploration make in 1866, the mention of which was accidentally omitted in the Summary Report.

e mlle.

SIR,

140 140 142

145 147 149

151

166

167

171

177

180

u to

t) be

W

r

g

of

el

to

or

th

fu

on

CO

pr

8

sti

roe

in

Gla is t

the

oth

des

the

give

whi the

tain

som

11

REPORT

ON A PART OF THE PICTOU COAL FIELD, NOVA SCOTIA.

Pictou coal Seld.

It has already been stated in the Summary Report of May last, that the portion of the Pictou coal field to which the time of Mr. Hartley and myself was devoted in 1868, was that which lies southward of New Glasgow, and extends several miles on each side of the East River; and that while the examination of the west side was wholly committed to Mr. Hartley, that on the east side was undertaken by myself. During the season which has just passed however, Mr. Hartley has added many facts to those previously collected by myself on this side, and these will now be embodied with my own.

Acknowledgments for as-

All the more important collieries in active operation near New Glasgow, are situated on the west side of the river; and it will be observed by Mr. Hartley's Report that he has had to thank the managers of these collieries for the ready assistance they universally afforded him in facilitating his work, by pointing out facts of interest, and supplying him with plans shewing under-ground excavations and topographical details on the surface. I have to express my obligations also to many persons for information, both oral and documentary, on the east as well as the west side of the river, and among them are Mr. J. B. Moore, Mr. J. P. Lawson, Mr. R. G. Haliburton, Mr. L. R. Kirby, Mr. Alex. McKay, Col. R. B. Sinclair, and Mr. J. R. Jackson. Mr. J. Rutherford, the Provincial Inspector of Mines, amongst other important information, obliged us with written descriptions of the boundaries of the various coal areas which have been leased by the Provincial Government; Mr. W. A. Hendry, Deputy Commissioner of the Crown Land Department, was so kind as to present us with a manuscript map shewing the positions of these areas and their proximate relations to some of the topographical features of the country, and Mr. H.Y. Hind supplied us with chain measurements of some of the roads and rivers. We are indebted to Mr. Jno. Weir and Mr. Alex. McBean, practical colliers, for pointing out to us various local facts of an important character with which they had become acquainted in the course of their experience; Mr. Thos. Lawther, by permission of Mr. Daniels of the Marsh Collicry, supplie I us with information of the same kind, and all the farmers and inhabitants of the country were found to be most ready to assist us as far as they could.

The structure of this part of the Pictou coal field is of a very complicated character. While it is much covered with drift, it is disturbed by

undulations and broken by important faults, and to acquire even a proximate knowledge of the arrangement of its strata it was found necessary to measure, by compass and pacing, almost all public and private roads, as well as footpaths and streams. In constructing a map of the district, these have been kept in place by their relations to such of the straight boundary lines of the areas as we have had an opportunity of following ; which lines, as given by Mr. Rutherford, have been assumed to be correct both in bearing and length. We have taken the coast and the navigable parts of rivers, as given on the Admiralty charts ; and with a view of further binding our work together, Mr. W. B. Leather, C. E., was Me employed to measure, by theodolite and chain, a line from the East River Leather, C.E. to Sutherland's River, the direction being from the New Glasgow bridge on the former, by the old Merigomish road over Fraser's Mountain, to the lowest bridge on the latter. Mr. Leather has further assisted us by furnishing other lines, which he has had occasion to measure by theodolite, on both sides of the river. From these elements we have endeavored to construct a map on the scale of twenty chains to an inch. This may be presented at some future time; in the meanwhile its place is supplied by a plan on the scale of an inch to a mile, for the purpose of explaining the structure.

In the limited district in which we have worked there appear to be Series of forma rock masses of four distinct horizons, more or less proximate. These are in ascending succession :

- 1.-Conglomerates, quartzites and compact slates, (Devonian.)
- 2.-Greenish-gray and red sandstones, with

conglomerates and impure limestones.

8.-Red coarse conglomerates.

(Carboniferous.)

4 .- Productive coal measures.

1. CONGLOMERATES, QUARTZITES AND COMPACT SLATES.

On the east side of the East River, about four miles southward of New Pre-carbonifer-Glasgow, there rises a hill which runs eastward to Sutherland's River, and ous rocks. is transversely cut into two parts by the valley of McLellan's Brook. Of these the western is called Weaver's or McGregor's Mountain, while the McGregor's Mountain. other is termed McLellan's Mountain. Rocks of the series about to be described probably compose both hills, but it is in the last named that they have been observed by me. No exposure has been met with which gives all the members of the series in regular succession, nor is it certain which is the upper and which the lower part of what has been examined, the dip being always very obscure. On the north flank of McLellan's Mountain there is met with, bolonging to this series, a dark leek-green slate, in Green slate . some places compact, as on the south side of St. Mary's road, about 750

that the tley and ew Glasand that to Mr. e season to those now be

P:

1

lasgow. by Mr. ollieries ting his h plans surface. mation. of the n, Mr. R. B. ovincial us with ch have Deputy sent us r proxiand Mr. ads and , pracportant of their of the all the ady to

compliby by paces southward of the house of Mr. Donald McLean (John's son), on a small mountain stream. A similar green slate is seen on Sutherland's River, at Park's Mills, but much of it is of a scaly character; and it is conspicuous from the opaque white surface it presents when weathered.

Quartzites.

6

On the same side of the hill, light and dark gray or nearly black, as well as olive-green quartzites, occur in several places, and a good instance of them presents itself at the bridge over a tributary of Sutherland's River, crossing the road already mentioned about half a mile from McPherson's mills.

5

At the edge or brow of the hill, south of the house of Mr. Finlay McDonald (John's son), and near the mountain road, a rock of a greenish colour is composed of feldspar with fine grains of quartz ; loose angular masses of an epidotic character lie about, and some of a porphyroid aspect, reddish in tint, holding epidote and disseminated small masses or crystals of white feldspar. Some angular fragments of the rock shew a purplish slate attached to them, and flakes of a bluish slate are enclosed in the rock in place. In some parts there appeared to be an obscure indication of stratification, the dip being N. 13° W. <40°*; but the beds are so closely soldered together as to be undistinguishable except by slight differences of colour on the weathered surface. The rock here has different planes of cleavage, the underlie of one set being S. 3° E. < 61°, and of another S. 63° E. < 69°.

Red conglome-rates of Molel. In several places between this and McLeman's Little and Molel. In several places between this and McLeman's Little and Mountain. hill presents a firm reddish conglomerate, with an arenaceo-feldspathic base, include the several places between the several places enveloping pebbles of various sizes up to an inch in diameter, of white, reddish and yellowish quartz, with others of a Venetian-red jasper and indurated slate, and many of white feldspar. The rock is strong and hard, and does not disintegrate rapidly in the weather, but the pebbles are very distinct on weathered surfaces. The rock is of this character on the summit, behind the residence of Mr. Alexander McLean, sen. On the summit, about three quarters of a mile west, it is composed of the same materials; but it is somewhat paler in colour, from the presence of more feldspar, and it appears to be finer grained.

[•] The bearings in this Report are given in relation to true north, the variation for magnetic north being 23° 15' to the west. Practical colliers and others accustomed to use compass bearings only are particularly requested to keep this in mind, as otherwise they may be perplexed at finding the bearings in the Report so different from what they might expect. Magnetic bearings are not adopted, because these change annually, the change at present being an increase of 0º 7' a year.

It is to be regreted that the boundary lines of the coal areas have all been run by compass instead of astronomically; the consequence is that to follow them it is necessary to know not only the original bearing of the line, but the year when the survey was made. In cld surveys the difference is such that without knowing the date, which is never stated on the plans in general use, it becomes a matter of great difficulty to trace the lines on the ground, particularly through swamps and parts encumbered with hrush-wood.

'At the western end of McLellan's Mountain, near the residence of Mr. Robert Campbell, much of the rock is a dark gray or blackish fine grained grit, with a rough exterior and trappoid aspect; while some of it is a fine grained pistachio-green altered sandstone, with a ragged earthy fracture and gritty surface. Associated with this is a mottled green and flesh-red Felsites. felsite, holding epidote, and a granular feldspathic rock, opaque white and crumbling in weathered parts, while it is much veined with white quartz.

Beyond this, southward, the rock becomes a coarse conglomerate of a Coarse red conmottled red and green, in some parts reddish-black, and chocolate-red in others. Some of the inclosed masses are six inches in diameter, composed of moderately coarse grains of a reddish and white feldspar and translucent quartz, with brilliant points, which seem to be micaceous specular iron ore. Some of the pebbles weather to a brick-red and orange-vermillion, very brilliant when wet. The whole rock is cracked in all directions, in fact brecciated. The sides of the cracks and the surfaces of some of the quartz pebbles are unctuous from a coating of scular iron ore. Some of the cracks shew slickensides, and some are filled with a brown manganesian powder.

Not only was this conglomerate brecciated, but so was every mass of all Brecciated the series wherever met with, and to such an extent that, after hundreds of attempts, not one specimen could be dressed into an oblong shape of four by six inches, some blow of the hammer always shivering it in unexpected directions into irregular fragments, from concealed cracks.

In the locality last named, the coarse brecciated conglomerate is followed Limestone. on the south side by a south-dipping band of limestone, which has been quarried for 120 paces on the strike, near the house of Mr. Alex. Fraser. The limestone exhibits fossils, one of them being Spirorbis curbonarius, and belongs to the succeeding series; and there may be some doubt whether the coarse conglomerate should not be classed with it. But including this conglomerate, the older rocks have here a breadth of 650 yards, and are limited on the north by the productive coal measures, dipping northward.

No evidence was observed by me, on McLellan's Mountain, to shew to what epoch these older rocks belong; but masses somewhat similar are noticed by Mr. Hartley on the west side of the East River, in a position where they have been mentioned in his Acadian Geology by Dr. J. W. Dawson, who considers them to be of Devonian age, and on his authority they will be so distinguished.

2. GREENISH-GRAY AND RED SANDSTONES WITH CONGLOMERATES AND IMPURE LIMESTONES.

This series of deposits appears to constitute a part of those which in his classification of the section examined by me at the Joggins, on

son), on a therland's ; and it is athered. black, as d instance therland's nile from

ŗ.

ł

r. Finlay greenish e angular id aspect, r crystals purplish the rock ication of so closely ifferences nt planes , and of

ge of the hic base, of white, sper and nd hard. bles are er on the On the the same of more

1 for magaed to use wise they hey might he change

y compass y to know de. In cld er stated e lines on od.

7 '

clomerates.

Millstone Grit. Bonaventure formation.

Rocks at foot of Fraser's Moun-

the Bay of Fundy in 1843, and published in the first of the Canadian Geological Reports in 1845, Dr. Dawson, in his Acadian Geology, has called the Millstone Grit, corresponding, though somewhat different in aspect, to the Bonaventure formation of Gaspé in the Province of Quebec, and to the Millstone Grit of England. On this side of the Atlantic it might appropriately be termed the Grindstone grit, as at the Joggins it yields, in large abundance, the excellent grindstones for which Nova Scotia is celebrated.

The largest spread of it observed by me on the east side of the East River, occupies a triangular area, of which the western apex occurs near the house of Mr. John Jack, at New Glasgow. From this, one side of the triangle runs along the south foot of Fraser's Mountain towards Merigomish Harbour, while the other has its course near the houses of Messrs. J. Mackay, Murdoch Ross, William Love and Alexander Fraser, and crossing Olden's road would reach Sutherland's River, above Ross's bridge, where the extremities of the base would be about two miles apart.

Limestone with fossils.

It was also observed on McLellan's Brook, south of the limestone mentioned as having been quarried near Mr. Alex. Fraser's. Of this band of limestone, which is shewn by its organic remains to belong to this series, the following is a descending section:

Red flagger conditions of a first with	Ft.	. in
Red flaggy sandstone of a free grit	. 2	6
Red arenaceous limestone, spotted with small masses of greenish limestor	e O	6
Reddish striped nodular limestone, resembling a conglomerate of greenis	h	
limestone gravel having its interstices filled up with fine red sand.	. 1	6
Reddish linestone of the same character, but holding more of the calcu	-	Ĩ
recus nodules, some of which contain Spirorbis carbonarius	. 3	2
Gray good limestone, in some parts mottled with red; it is compact i	n	
texture, and gives a conchoidal fracture. In a piece of limeston		
which had been quarried out of the bed, was observed a fragmen	t	
of a spiral shell about half an inch broad at the base	. 11	0
Red arenaceous shale		ň
	• •	v
	-	-

19 8

M

r

0

C

co

F

th

fe en th to ma sla to sto bo ca glo

sto

thi

sho

OVE

str

per

this

ish

of 1

bas

Limestone, Mc-Lellan's Brook,

The dip of this bed is S. 2° W. <42°. As already stated it has been quarried for about 120 yards on the strike, which would be N. 88° W. On the left bank of McLellan's Brook, about half a mile from the quarry, and about ten or eleven chains north of the point where this bearing would reach a sharp elbow of the stream, there occurs an exposure of gray limestone, which, although at one part in contact with red shale or slate, does not afford the means of clearly deciding its attitude or associations. Being without fossils, it was not found possible to make out whether or not it was the same bed as the one above described or one enclosed in the older red rock. As far as I could judge, the dip appeared to be N. 22° E. <68°, and the thickness about seventeen feet.

Farther up the brook, about thirty-three chains in a straight line, there Limestone Mooccurs another calcareous band, which, with its associated strata, dips S. 1° E. $<44^{\circ}-54^{\circ}$. A descending section at the spot is as follows:

	A.8*	
Red sandstone of free grit, interstratified with layers of red shale	15	Red sandstone
Red sandstone of a free grit	15	
Red sandstone interstratified with thin bands of gray limestone, weathering to a		
straw-yellow	9	
Gray limestone with interstratified yellow-weathering calcareous layers	. 4	
Gray compact limestone with a conchoidal fracture	8	
Red sandstone and red shale	45	
	_	
	96	

Though no fossils were observed, it is not doubted that these strata are Millstone Grit; but it is not so certain with what series to class the rocks between this calcareous band and the one farther down the stream. Of these intermediate rocks there are three exposures, with intervals of concealment. They all consist, more or less, of a brecciated red and green Brecciated red coarse conglomerate, similar to that north of the limestone near Mr. Alex. glomerate. Fraser's. Some of the inclosed masses are a foot in diameter, and among the smaller masses was observe 1 one consisting of reddish orthoclase

coarse conglomerate, similar to that north of the limestone near Mr. Alex. Fraser's. Some of the inclosed masses are a foot in diameter, and among the smaller masses was observed one consisting of reddish orthoclase feldspar, with cleavable faces of an inch in diameter. Some parts of the exposures consist of red jaspery, fine-grained, argillaceous sandstone, harder than the usual strata of the Millstone Grit series, and others appeared to be a jaspery slate. The brecciated character of all these exposures makes it extremely difficult to determine the dip; but that of a bed of slate within seven chains of the more northern band of limestone seemed to be N. 87° E. $<37^{\circ}$. If the brecciated rocks between these limestones, and the brecciated conglomerate north of the limestone near Fraser's both belong to the Devonian series, there would appear to be a dislocation running along the valley of McLellan's Brook in this part, the conglomerates of the brook being more to the south than those near Fraser's.

At a bridge about a quarter of a mile above the southern band of limestone, red sandstones of a free grit, computed to be about eighty feet thick, and belonging to the Millstone Grit dip N. 61° W. <20°, and show the irregular arrangement of the strata.

In the already mentioned triangular area of this formation, which is overlooked by Fraser's Mountain, the most continuously exposed mass of strata observed was in the channel of Pine-tree Brook, between the pro-Pine-tree perty of Mr. James A. Fraser and Pine-tree Gut. The total thickness of this mass may be about 1,000 feet. The lower part appears to be a greenish-gray sandstone of a grindstone grit, interstratified with several bands of nodular limestone, by the people of the country, from its impurity, called bastard limestone, none of which appeared to be fit for burning. There stores.

Canadian ogy, has different ovince of Atlantic oggins it ch Nova

the East c occurs om this, Iountain se near ad Alexs River, pout two

mestone his band s series,

ł

11 0 1 0 19 8 ss been 38° W. quarry, ; would y limeslate, ations. or not e older 22° E.

may also be interstratified, in concealed intervals, some bands of red sandstone, but no indications of these were observed.

clo

of

ob

of

tel

at

tic

af

th

cr

be

Ba

gr

It

sa

th

ar

isł

wł

oc

N

WE

W

di

in

wł

clo

of

0

sto

of

 \mathbf{sh}

N

 \mathbf{L}_{i}

ch

Se

bu

st

nc

Greenish-gray sandstones.

As an example of this lower part, an exposure on Mr. Jas. A. Fraser's land may be taken, where, between two bands of impure nodular limestone, dipping N. 7° E. $< 34^{\circ}$, the lower about eighteen inches and the upper about three feet, there is included 270 feet of greenish-gray freestone of an even grain, well suited for building purposes. The rock appears to be composed of fine grains of whitish quartz and whitish feldspar, with small disseminated grains of a black colour, the composition of which is uncert in. Some of the beds are marked by circular spots of different sizes up to a foot in diameter, which appear to be sections of sub-globular forms, containing a good deal of calcareous matter. These are of a lighter gray than the surrounding stone, and though much harder, yield more readily to the solvent power of the weather, and therefore present slight depressions, which wherever several small spots are together, give a fretted aspect to the surface. The proprietor calls them bulls' eyes. In the strike of the upper calcareous band a sink-hole was observed, the bottom of which, though dry, appeared to be lower than the level of the neighbouring brook.

About a third of a mile down the brook there is another exposuro about ninety feet above this. It consists of the same sort of greenish-gray freestone, and with a thickness of about 130 feet is surmounted by another band of impure nodular limestone of eight inches, supported by a couple of feet of a light gray calcareous sandstone, similar in aspect to the material of the *bulls' eyes*. Farther down the brook, and about 100 feet higher in the series, there is another mass of greenish-gray freestone of about twenty feet, which has been quarried, to a small extent, for building stone. The whole of these beds, making about 600 feet, have in the distance of more than half a mile a pretty regular average dip of N. 2° E. <33°, and occupy a breadth of about thirteen chains.

Pine-tree Gut.

Gray and red sandstones and shaies. At the junction of this brook with Pine-tree Gut, on the left side of the stream, what is called Pine-tree Bank, a wooded cliff of about fifty feet in height, presents at the base about fifteen feet of gray freestone in massive beds of from three to five feet thick. A quarry has been opened in it about seven feet above the level of the water. The quarry stone has a face of six feet, and there are eighteen inches in the middle which would yield good flagstones; while the remainder would furnish building stones of excellent quality. In the cliff above this, thick bedded red sandstones about twenty feet more. At the edge of the cliff, a few feet above this, there was pointed out to me ty Mr. J. Weir a layer of about an inch thick, which it was supposed might be a coal seam; but observing it had beneath it a bed of sandstone, without any indication of *Stigmaria*, a close examination shewed that it was only a layer of drift plants, the bark Drift plants. of which had yielded the coal. A band of impure nodular limestone was obscurely seen above it. The dip is here N. 33º W. <14°.

What is supposed to be a continuation of the gray freestone at the foot of the cliff, occurs about twenty-five chains to the castward, on the telegraph road, at the bridge over the south branch of the brook, where a flagstone quarry, formerly worked, became covered up in the construction of the road. A bed of impure nodular limestone underlies the rock a few feet, and it appears probable that the old quarry here may occupy the same horizon as that at the summit of the series of beds already described further up Pine-tree Brook.

North of the old quarry, and eighty or a hundred feet above it, the interval Pinetree being made up apparently of the red rocks of the upper part of Pine-tree Brook. Bank, and additional strata of the same character, another band of greenishgray freestone, fit for building purposes, occurs on the land of Mr. J. Weir. It is probably between twenty and thirty feet thick, and is succeeded by red sandstones and shales, which occupy the channel of Pine-tree Brook up to the dam of Weir's mills. These red strata, about 200 feet in thickness, Weir's mills. are succeeded on the road, close by the mill-pond, by a few fect of greenish-gray sandstone, with another band of impuro nodular limestone. The whole series of strata thus described on the lower part of the brook, occupies a breadth of about twenty-eight chains, with an average dip of N. 23º W. <12°, giving a total thickness of about 400 feet.

Proceeding westward, these upper strata gradually assume a dip castward of north, and at the distance of about a mile in a straight line from Weir's mills, some of the red sandstones are seen on the telegraph road, dipping N. 7° E. < 31°, conforming well with the lower mass of strata in the vicinity of Mr. J. A. Fraser's, the breadth they occupy being somewhat diminished from the increase of slope. Here the upper beds come close upon the flank of Fraser's Mountain, composed of the conglomerates of the third series, towards which they dip all the way to New Glasgow. On Mr. A. McGregor's land, one of the bands of impure nodular lime- A. McGregor's stone is seen at the foot of the hill, about eighteen chains north-eastward impure lime of the telegraph road, and the conglomerates of the hill crop out only a short distance north of it.

Farther westward, much drift covers the surface, but within a mile of New Glasgow the presence of red sandstone was ascertained by Mr. J. P. Lawson in a trial-pit sunk twenty-nine feet through red clay, about thirty Trial-pit on red chains north-eastward of the old straight road running S. 63° E. from the sandatone. Scotch Church. About twelve chains on the same side of this road, but more than a quarter of a mile nearer the church, greenish-gray freestone, in a shattered condition, occurs. It is overlaid by a band of impure nodular limestone, and at the junction there is a layer holding drift plants,

of red

'raser's estone. o upper io of an s to bo h small hich is lifferent globular lighter d more t slight give a es. In ed, the l of the

o about ish-gray another a couple to the 100 feet stone of building in the f N. 2º

le of the

ł

ifty feet in masopened tone has h would g stones ndstones ndstones ove this, an inch g it had naria, a chiefly *Calamites cistii*. But this exposure is on the south side of the narrowing triangular area, which comes to a point where another shattered exposure of the same freestone was met with at the foot of the rising ground on which the house of Mr. J. Jack is situated.

South side of triangular area.

12

Red rocks.

On the south side of the triangle, upwards of a mile from the apex, still another shattered exposure of the greenish-gray freestone occurs, where this side of the triangle crosses the telegraph road. After an interval of about a mile and three-quarters, the next observed indication of the strata on this side is near the house of Mr. Murdoch Ross, where red sandstones are exposed with an uncertain dip. Farther on, red arenaceous strata were met with by Mr. W. Love in sinking a well near his house. Red sandstones are again seen on what is called the Pent road to the Marsh, at the foot of the hill descending from the house of Mr. Alexr. Fraser; but here also the exposure is obscure and the dip uncertain, and it is only on approaching Sutherland's River, near Ross's bridge, that the dip can be clearly made out from natural exposures, though the occurrence of red sandstones in place, is known in various trial-pits sunk on the St. Lawrence area by Mr. Haliburton.

Section Ross's bridge. At Ross's bridge the following descending section occurs, the upper part being above the bridge and the lower exposed in a cliff immediately below it:

	Feel.
Red sandstone	50
Measures concealed	90
Red and brownish-drab sandstone	60
Brownish-red sandstone	60
Red and greenish-yellow mottled sandstone	180
Greenich conglomerate, with pet bles of a whitish quartzite and greenish argil- laceous sandstone, spangled with small flakes of mica; ail the pebbles are green externally. This layer is of varying thickness, from three inches to.	1
	7
Red shale	•
Red sandstone	2
Green shale	2
Green crumbling sandstone in thin bands, separated by green shale or more	
crumbling sandstone	4
Red sandatone aud red shale	16
Yellowish sandstone mottled with green and red	14
Red and green mottled sandstone	4
Greenish sandstone mottled with red	9
Red sandstone	9
Red shale	5
Red shale	6
Red sandstone	
· · · · · · · · · · · · · · · · · · ·	519

These strata occupy a breadth of nearly a quarter of a mile, with a dip which, upon an average, is S. 23° E. $< 24^{\circ}$, and the same attitude may ex re be lo ha

wl re bo de no sa as in ce bo to a sh dia

th

gle fan wi

din gir sou pa as, ov Mi les br the (M

COI

extend some distance farther down Sutherland's River. The dip is the reverse of that at Weir's mills, and between these places there must thus be at least one anticlinal form, and possibly more; but whether any rocks Antictinal, lower than the Carboniferous are brought to the surface in the interval has yet to be ascertained.

8. RED COARSE CONGLOMERATES.

At the bridge of New Glasgow is exposed a series of conglomerates, New Glasgow which, in general colour, are between a brick-red and chocolate or Indianred, and whose inclosed masses, varying from the smallest pebbles to boulders of two feet in diameter, are, for the most part, unmistakably derived from the red and greenish-gray sandstones, red shales and impure nodular limestones of the rock last described, some of them containing the same vegetable organic remains. With these pebbles and boulders are associated a few from the rocks still lower down. The whole are inclosed in a matrix of the same mineral character, constituting an argillo-arenaceous cement, which is also calcareous, and in the interstices of the boulders and pebbles is often observed a network of white calc-spar aiding to keep them together. There are interstratified in the rock, bands, from a few inches to several feet in thickness, of fine red sandstone and red shale, which serve to give assurance of the dip, and these occur at such distances apart as to render the conglomerate beds thick and massive, their transverse measure varying from ten to some times nearly 100 feet.

To this rock Dr. Dawson has given the name of the New Glasgow conglomerate. From a point a short distance above the bridge, to one much farther below, these conglomerates have a breadth of very nearly a mile. with a dip, which on the average is N. 8° -13° W., with a slope gradually diminishing from 50° in the lower to about 30° in the upper part, and giving a total thickness of about 1,600 feet. As already indicated, this Thickness. great mass of conglomerate composes Fraser's Mountain, towards the south flank of which, presenting the outcrop escarpment of the inferior part, the red and gray strata of the Millstone Grit dip in such a way as, without other evidence to induce the supposition that the one series overlies the other conformably. But on the west side of the East River Mr. Hartley has evidence to show that there is a want of conformity, at least in some places.

Three miles eastward of New Glasgow these conglomerates have a Moose Fraser's breadth, between their base, east of the house of Mr. A. McGregor, and limestone, their summit, on a property formerly belonging to Mr. William Fraser (Moose) of about fifty-four chains, and they are here immediately and conformably overlaid by the following ascending section :

of the attered rising

ex, still ere this about a on this are exre met nes are of the lso the aching y made ones in by Mr.

upper diately

> Feet. 50

> > 90

60

60 180 iiles :ee 1 . . 7 •• 2 • • 2 • •)re 4 • • 16 • • •• 14 • • •• 519

h a dip e may

	Ft.		
Gray limestone which has been quarried for burning	20	(2
Measures concealed	10	()
Bluish-gray slightly calcareous sandstone		4	5
Bluish-brown concretionary limestone, the surface of which presents con- centric hotryoidal thinly laminated concretions, with grayish and red clay in the interstices and inequalities		10	
Gray and red clay			8
Reddish concretionary limestone, with concentric botryoidal laminæ as be-		•	3
fore	1		0
Whitish-gray limestone	1	(0
Gray and red mottled clay, resembling fireclay	1		4
Gray flaggy sandsione	1	1	8
Gray clay		(8
Whitish arenaceous limestone, holding abundance of Spirorbis arietina .	2	-	2
Grayish-blue, spotted, alightly argillaceous sandstone	1	(0
Measures concealed, including several feet of underclay	24	(0
Coal and black carbonaceous shale, including about eighteen inches of good coal at the bottom, which used to hemined by Mr. W. Fraser, for the purpose of burning the limestone in the lower part of the section	4		5
	60		-

J. Small's Concretionary limestone. The dip of these strata is N. 10° W. $<47^{\circ}$, and very nearly on the strike this would give, they are again met with on a brook on the property of Mr. James Small, on the road to Little Harbour, Merigomish. The one locality is as much as three miles from the other; but the botryoidal concretionary limestone layers in both are so peculiar and so strikingly like in appearance, and in their relation to an overlying seam of coal, that no doubt can be entertained of their equivalence. At Mr. Small's the dip C

a

ť

b

a

0

b

n

0

0

M an se M m fr

co re:

tir

sp

for

tu

m ha

• This is a new species, obtained by Mr. Hartley, who, with Dr. Dawson and myself, visited the locality in August, 1868, and the following is a description of it, kindly supplied by Dr. Dawson. The figure is magnified thirteen diameters, the natural eize being shewn at a.



Spirorbis arietina.

Dawson's description of Spirorbis arieting. Spiral; sinistral; whorls four, the first three regularly spiral, and somewhat close, the last becoming irregular; cross section circular; shell thin, with delicate tubular structure, much finer than in S. carbonarius; surface nneven, with obscure wrinkles on the last whorl, and microscopic lines of growth on earlier whorla; apex flattened for attachment on first whorl only; length 1-10 to 1-8 inch (about 3 millimetres.)

Section.

Concretionary beds.

of this limestone is about N. 23° W. <9°. The underlying conglomerate was not exposed; but there is no reasonable doubt of its occurrence beneath, and I have no evidence yet to show that the mass is here of less volume than farther to the west.

The calcarcous band with which these concretionary limestones are Place of concre-tionary limeassociated was not observed above the conglomerates on the East River, tones on it but immediately north of the position where they terminate, on the cast side of the stream, after a concealed interval of 200 paces, they are succeeded by whitish sandstones, dipping north at an angle of 16°, which, a little way on, is reduced to 8°, and this low rate of inclination is maintained by the measures for a considerable distance toward Pictou, with an occasional flat undulation, reversing the dip. The apparent place of the limestone would be in the concealed interval in question.

4. PRODUCTIVE COAL MEASURES.

In the district which has engaged my special attention, the thick Productive coal covering of drift so extensively concealing the strata, the dislocations which are known to affect these in some places, and the facts which suggest the probability of disturbances in others, while little has yet been revealed by crop workings, will make it difficult, for some time to come, to build up a column shewing a perfect series of the measures; and what is now offered is to be considered as only a distant approximation to the truth, to be improved hereafter as occasion may serve, and farther developments may occur.

The most continuous exposure of the strata observed lies in the channel McLeitan's of McLellan's Brook, in which the rocks are bared, with short intervals of concealment, from nearly its mouth to the gap between McLellan's and McGregor's Mountains, and much farther beyond. But this section docs not reach the highest strata, and some of the measures are repeated by an undulation. A portion of the beds, however, is seen nowhere else.

The highest coal seam with which I have been able to connect the section, appears to me to be one of which the crop was ascertained by Messrs. McBean, on the dividing line between the first and second square mile of their three-mile area, going south-eastward, and about 250 paces from the stake at the south-western end of the line. Here there are five

neasures

Brook section.

Ft. in

20 0 10 0

10

8

1 0

1 0

1

1

2 2

1 0

24 n

> 4 8

69 0

on the

operty

rvoidal

ly like

that no

the dip

on and on of It,

natural

The

The specimens described were found by Mr. E. Hurtley, in limestone belonging to the coal formation, and immediately overlying the New Glasgow conglomerate. The occurrence of Spirorbis in this bed is mentioned in Acadian Geology, p. 326, but it is not distinguished from the ordinary S. carbonarius, from which, however, Mr. Hartley's specimens shew it to be very distinct. It is so regularly spiral that it might be mistaken for a gasteropod shell ; but its apex, flattened for attachment, and its microscopic structure, show it to be a worm shell. It was probably, like S. carbonarius, attached to submerged plants; but in the limestone above mencioned, it occurs loose in great numbers, having probably been drifted from its attachmen' J. W. D.

Six-feet coat

MeKay

small trial-pits and bore-holes in a distance of about eleven chains on the strike. In one of these, according to Mr. A. McBean, seven feet of coal were pierced under five feet of gravel, and in another five feet of coal under three feet of gravel, while the crop was touched in the others. The average strike of the crop is about N. 67° E., and the dip southward, but I am not able to state the rate of slope.

A little to the west of north from this, at a distance of about twentytwo chains, reduced to a straight line, directly across the strats, Messrs. McBean sunk a trial-pit and bore-hole on the south side of St. Mary's road, not far from the house of Mr. J. McDonald (turner), penetrating, at the depth of twenty-feet, through four and a-half feet of coal. This they consider to be the same seam as that to which they sunk a pit about eighteen chains to the eastward of north from it, where it was four feet four inches in thickness, and identical with the seam which they worked by a slope about sixteen chains farther on the crop to the north-westward. This seam was previously worked by a slope about thirty-five chains still farther to the rorth-westward, by Mr. George McKay, for which reason it goes by the name of the George McKay four-feet seam. To the deep of McKay's slope, the Pictou Mining Company have sunk a shaft to this seam, at the Marsh Colliery, completed in October, 1868, and we thus have a section of part of the ground between McBean's six-feet and four-feet seams.

The inclination of the strata at McKay's slope is about 1 in 4, the dip at the mouth of the slope being N. 34° E., $<16^{\circ}$; but the measures appear to spread considerably, going round by the crop to St. Mary's road, and it is probable that the rate of dip there is not more than 1 in 4½. This would give about 310 feet between McBean's six-feet and four-feet seams, and place the six-feet seam about ninety feet above the measures intersected in the Marsh pit. Combining these with what can be gathered from the Marsh Brook and McLellan's Brook, the following would be the series, as near as I can make it out from measurements by pacing, made by myself in 1868, and remeasurements by chain by Mr. Hartley in 1869.

Divisions and sections.

Marsh pit.

For the convenience of comparison this whole series of deposits is divided into three parts or horizons—A, B, and C, and Sections under these are given in sequent numbers.

Division A, including Section 1.

Division B, including Sections 2, 4, 5, 6, 8. Division C, including Sections 3, 7, 9.

SECTION 1. (DIVISION A.)

MEASURES INTERSECTED IN THE MARSE COLLIERY PIT

THE MARSE COLLIERY P	IT.				Measures Man
Detter	Ft.	7-	Ft.		Poit 1
Dark gray argiliaceons shale		3 0	F	11	1.
Gray impure fireclay	. 4				
			5	2 (0
Coal. The Captain seam					O Captain seam
Gray fireciay.		4 10			· ouptain read
Gray arenaceous shale		3 0			
Gray solid sandstone		1 8			
Gray argillaceous shale		9			
CoalA seam of inferior quality	-		21	1	1
			1	8	3
Gray arenaceous shale	4	0			
		10			
Coal			10	10	j
Gray fireclay			0	3	
Gray arenaceous shale	з	5			
Gray fireclay	7	10			
Gray strong solid sandstone	2	0			
Gray sandstone	24	4			
Gray arenaceons shale	18	6			
Coal The sense	8	4			
CoalThe Mill-race seam.			64	5	
Cannel coal	0	9			Mill-race sean
	ŏ	3			
Good coal	2	1			
Gray soft fireolay, without divisions, holding occasional nodules			3	1	
				*	
Gray flaggy sandstone, with thin black partings arranged in wavy	17	6			
layers	8	9			
Bray shaly sandstone, with interstratified bands of gray hard	6	0			
Dark gray argillaceous shale, with a few nodules of clay ironstone	19	6			
The second state, with a lew nodules of clay ironstone	11	9			
Toal—The George McKay seam.		-	63	6	
Coarse shaly coal		-		(George McKay
Good ccal	0	3		8	ieam,
	3	6			
	,		3	9	
			223	7	

SECTION 2. (DIVISION B.)

MRASURES ON MARSH BROOK, FROM THE GEORGE MCKAY FOUR-FRET SE. BROOK.	LM TO	McL	ELLA	N's	Measures Marah
	Ft. 3	In, 0			
n		-	193	0	

chains on the en feet of coal feot of coal n the others. ip southward,

bout twentyrata, Messrs. f St. Mary's penetrating, 'coal. This 'coal. This 'a pit about 'our feet four worked by a stward. This still farther ason it goes of MoKay's us seam, at hus have a and four-feet

4, the dip e measures lary's road, in 41. This feet seams, sures interthered from the series, by myself). s is divided

these are

A

Ten lich seam.

Oil shale.

Small coal

Supposed coal

Canaba,					
Coal The ten-inch seam. A trial-pit has been sunk on the cro		7.	In.	Ft.	In.
AN PRA WWEET DUDGE					10
T IN COMPANY IS A R A R A R A R A R A R A R A R A R A					10
Black carbonaceous shale, chiefly		3	6		
Oil shals A seam worked to a small extent in a trial-pit on Mars	-	-	-	93	6
Droom work by Mr. Hallhurton the thiske and to					-
				4	0
Black carbonaceous shale	• 4	2	0		
Measures concealed	•	5	0		
Light gray arenaceo-argillaceous shale	. 6	9	6		
Black argillaceous shale not well emoust at	•	8	0		
Black argiliaceous shale not well exposed, there being many small	1				
Intervals of concealment	. 7:	2	0		
Moasures concealed.	. 3	l	0		
Dark bluish-gray argillaceous shale, not well exposed	20)	0		
		1	0		
			θ		
shoughted concessed			0		
	10		0		
steaded concealed, as a second s	14	,)		
	10		3		
stong dida von centen i sa	26		8		
mack cardonaceous shale	9		9		
Measures concealed	2	-			
Coal Cannel		_		384	5
Coal, Cannel					3
Gray fireclay.	3	()		
Light and dark gray fine grained flaggy sandstone	6	8	3		
the weather the weather and the weathering and	8	C			
mensures conceated	5	9	,		
renowish-urap thick bedded rusty-weathering sendatone	4	8			
Bluish-gray flaggy sandstone, with occasional carbonaceous					
partings	5	0			
Measures concealed	38	0			
Bluish-gray flaggy sandstone	1	0			
Measures concealed.	30	6			
Terrowish-vish sandstone, in thin lavers with false hadding some					
parts weathering brownish-red	3	0			
measures concealed.	4	5			
Data Diulan-gray, prown-weathering sandstone in some nexts					
rust-prown	3	0			
Dove-gray enguiny arenaceous fireclay, weathering group ish men					
and very soft when weathered	1	3			
Coal A seam supposed probable here		-	1	14 :	3
Measures concealed				0 (0
Blaish-gray fireclay banded with dark gray, in layers from one-	7	5		,	
iffieth to one twostieth of an in layers from one-					
ifflight to one-twentieth of an inch thick, the whole					
Mesen a tanilad	1	6			
Mersure ter aled.	13	0			
Light bless gray as gillaceous shale		6			
Measures concerted	8	0			
	-			20 6	

819 8

4 \$

In. Ft. In.

6 0

0000

0 5

3

114 3 0 0

30 5 819 8 4

384 5 3

10

SECTION 3. (DIVISION C.)

SECTION 3. (DIVISION C.)					
MRASURES ON MULELLAN'S BROOK FROM THE MOUTH OF MARSH BLACK'S MILLAITS					
BLACK'S MILL-SITE.		00%	TO		Measures Me- Lelian's Brool
Grav avanageous and	87	In	Ft.	1.	
Gray arenaccous shales and sandstones, some beds weathering			X.0.	10.	
	25	0			
	8				
	35	0			
	3	8			
	79	-			
		-			
	1	0			
	•	0			
	32	0			
Black carbonaceous shale	28	o			
Coal A new off a second	40	u		~	
CoalA seam of hard coal but of fair quality.		_	211	8	Email coalseam
	2	3		4	C DINH COLMCAN
	-				
	16	0			
Whitish-gray very compact heavy bedded freestone	3				
	-	4			
Black coaly carbonaceous shale	4	0			
Coul - The Wilson Child	2	0			•
Coal The Widow Chisholm seam, -offair q .ality but hard		_	28	4	Widow Chis-
				1	tolim seam.
	2	3			
	-				
	2	0			
	-	•			
	3	7			
		•			
	5	5			
	0				
		~			
	25	0			
	14	6			
		0			
	2	3			
		6			
	19	0 '			
spicuous towards the base					
	11	0			
balls					
	0 ()			
cleavage planes, dividing it into cuboldal blocks about one foot in diameter.					
foot in diameter.					
- 44 P4104 KINY HIR Preined conditions	5 ()			
	66	;			
Black carbonaceous shale	9 1	+			
	3 8)			

19

In.

1 f

		-			
Measures concealed	Ft.			t.	1
Black carbonaceous compact shale	15	-			
Measures concealed	8	3			
Yellowish-drab heavy bedded sandstone, weathering light drab	8	6			
Measures concealed	11	4			
Yeilowish-drab sandstone	8	10			
Massnas conceled	9	6		•	•
Measures concealed.	16	6			
Yellowish-drab sandstone, generally flaggy, with wavy dark mica-					
ceous partings	34	6			
Brown arenaceous shale, weathering gray	5	6			
Gray argillaceous shale	1	6			
Black carbonaceous shale, very compact	4	6			
Light gray arenaceous shales and sandstones, with a few inches					
of gray argillaceous shale at the base, containing a band of					
clay ironstone two inches and a-half thick	15	9			
Ash-gray sandstone, very heavily bedded, one of the beds thirty-					
three inches thick, without any partings	12	2			
Grayish-drab coarse sandstones, with rust-stained partings	8	3			
Measures concealed	24	6			
Yellowish-drab sandstones, in thick beds, with wavy partings and					
much false bedding	10	0			
rellowish-drab baggy sandstones	6	6			
Gray rusty-weathering sandstone	0	8			
Bluish-gray argillaceous shale	.2	6			
I GIIOWISH-GTAQ BADGStone	49	6			
Acasores concealed	26	3			
I ellowish-drab sandstone	2	0			
Measures concessed	3	2			
reliowish-grad saudstone	9	0			
Measures concealed	3	2			
Black highly carbonaceous shale, very compact and not easily		-			
DTOKET	29	0			
		Ľ	547	10	
Coal				2	
Yellowish-drab underclay, full of Stigmaria, and holding occasional			v	•	ĩ
disseminated clay ironstone balls from one-sighth to and					
fourth of an inch in diameter	2 1	•			
Measures conceased		0			
Light gray compact rusty-weathering sandstone		6			
Light gray arenaceous shale, weathering of a greenish tinge in		·			
coarse beds with dark partings.	1 6	,			
Light gray nne grained arenaceons shale with dark posting	2 9				
Light yellowian-drab sandstone	2 6				
measures concealed	7 6				
very light yellowish-drab sandstone, weathering red, with much	1 0	'			
laise bedding	08				
Measures concealed	-				
very light yellowish-drab sandstone with much folio hedding					
Gray sandstone, weathering drah. At the bottom of this there is	1 0				
Iragment of an upright Sigillaria - it is a conductore and					
about seven inches long, with a diamater of four trates					
and a-half; it is constricted towards the bottom, and then					
spreads out a little on a thin layer of shale beneath No.					

Small soal seam.

Upright Sigillaria.

	REPORT OF SIR W. E. LOGAN.				21	·,
	most man along the state of the	F?.	In.	Ft.	In	
	Toola word observed Denesto, and the shale on which it is					
	based passes just over the top of another upright Sigillaria,					
	a few feet removed on one side	4	0			
	Gray sandstone with three inches of shale on top	1	0			
	Gray sandstone, weathering drab; the lower and upper parts of					
	the bed are somewhat shaiy, with two inches of soft clay		,			
	On top	2	3			
	Dark gray argillaceous shale, with nodules of clay ironstone. In this bed, in the distance of twenty-five feet, there are the					Three 1
	remains of three upright Sigillaria. The largest of them					Sigilla
1	is about eighteen inches in diameter; a length of forty-					
1	three inches of it remains. Towards the lower part it					
	becomes constricted and then spreads out to a wider dia-					
	meter on the bed beneath. It is a sandstone cast of the					
	plant. The remains of the other two occur at the top of the					
	bed, in the form of sandstone cores, each of them about seven					
	inches long, one of them being five inches and the other					
	seven inches in dismeter : the former penatra tea clamer in the					
	into the layer of sendstone shows and the bellam and					
	of indirical mould of the other is visible in the mark to the					
	for forty-live inches, from which the plant has here					
	removed, while at the length of twenty four inchasting					
	saudetone the form is cut by two in chas of soft shale all at					
	the plants propagiv had roots in the same had ac it the					
	oundary, and these may have nenatrated to a had to					
	and bent lower, which is marked by the pressnes of Gut					
· ·	murity out to connection could be found between					
1	10003 ALL LUS UNFIDEL DIANTA		^			
			0 0			
		-	3			
	and a subustones in irregillar lavara with some the	•	0			
		1	6			
	and and to be a single Ded. marked by the meaning of the	•	v			
		3 (•			
		, ,	· .			
			· ·			
	and and and and and thin sandstones interested to the		,			
		0				
	with bed of and the send the s					
		; c	,			
		-				
		-				
*	Builde anale, with story of anon famme -	0				
		0				
		0	•			
				34	8	
	5		-		-	
	m ·		9	24 4	4	
*	This section terminator and it is an					

In.

547 10

0 3

a

÷

Ft. In.

.

...

This section terminates near the old mill-site belonging to Messrs. S. Black's mill-lock and A. Welken where the measures appear to be intervented by a Black and A. Walker, where the measures appear to be interrupted by a fault. Evidences of a disturbance are plainly visible in the cliff overlooking the stream on the right bank; but I was unable to make out

upright

GEOLOGICAL SURVEY OF CANADA. clearly, from the cliff, which way the measures are thrown. In McLellan's

Brook, all the way up to the mouth of Marsh Brook, the strata of Division C dip to the south-eastward. On the main stream, above the junction of the

tributary, the same dip is maintained in the prolongation of the Marsh Brook series (Division B) to within twenty-six chains of the Fulling-mill

S. E. dip.

Black shales McLellan's Brook.

N. E. dlp.

bridge, the slope of the strata, all the way from Black's mill-site, varying from 8° to 20°. The measures are largely composed of sandstones, the strike of which is, of course, south-westward. From Black's mill-site downwards to the junction of McLellan's Brook with the East River, the measures are apparently all black shales, the chief part of them carbonaceous, giving a great thickness, with no sandstones observed. The dip of these shales is more or less north-eastward, at angles ranging from 8° to 24°. Their strike would be south-eastward, and in the prolongation of the strata in this direction, they would apparently come against the sandstones irregularly. The continuous contact of these two masses is concealed, but a line running about S.S.E. from Black's mill-site, crossing the old mill road a little north of the house of Mr. J. W. Turnbull, and coming on McLellan's Brook in the gap between McLellan's and McGregor's Mountains, would apparently have the sandstones on the east, while the black shales would be on the Mill-road fault. west, and it is probable that a dislocation, which may be called the Millroad fault, more or less coincides with this line all the way. As no mass of arenaceous measures presenting the same characteristics as those of McLellan's Brook, is known below the black shales, the sandstones are supposed to be the higher in the series, and the dislocation would thus scem to be a downthrow to the eastward; but what may be the extent of the break, the evidence is not at present sufficient to decide.

As already stated, the south-eastward dip of the arenaceous measures on McLellan's Brook is maintained to within twenty-six chains of the Fulling-mill bridge. At this point, a seam of oil shale, formerly worked by Mr. Patrick, comes upon the brook. It is supposed to be on the same horizon as the oil shale on Marsh Brook, and the strata associated with it being more exposed on the main stream than on the tributary, we obtain additional details.

The measures here lie in the form of a synclinal, on the opposite sides of which, at the right margin of the stream, the two out-crops of the oil shale are about 200 paces apart. A fault runs in the brook in a bearing of N. 36° W. It appears to be a downthrow on the north-west side, producing on that side a greater separation of the out-crops. On the northern out-crop the evidences of the dislocation are in the middle of the stream, where black shales, on the south-east, come against sandstones on the north-west. Between the two there runs a thin vein of quartz, the underlie of which is N. 54° E. < 38°, and fragments of the quartz obtained from the vein, shewed well marked slickensides next the sandstone.

Synclinal.

Oll shale. Patrick's work-

ing.

Fault.

On the south out-crop, and on the north-west side of the fault, there are the remains of an old slope sunk by Mr. Patrick. The dip at the mouth Patrick's slope on oil shale. of the slope is N. 22° E. <29°; and I was informed by Mr. A. McBean that in descending this slope the oil shale maintained a thickness of from two to six inches for about twenty feet; it then gradually thickened to thickness. five feet in descending sixty feet farther, while the dip gradually became N. 67° E. <52°; descending eight feet more, the deposit diminished to nothing; and in eight feet still further, the face of the fault presented itself, the strata becoming vertical. In the thickest part of the oil shale, a horizontal gallery was driven twenty yards to the left, and in this distance the seam thinned from five feet to fifteen inches, then again thickened and again thinned.

From the description of Mr. McBean, and from the specimens shown me, Feit-like structhe best and most typical parts of the oil shale appear to have a curly or felt-like structure. It is this part which varies so much in thickness, and while the bottom of the deposit remains even, the thinning arises from depressions in the upper portion, which are filled up with even layers of the more ordinary carbonaceous shale. The out-crops approach one another to the north-west, and the turn on the axis of the synclinal occurs al. about 300 yards from the margin of the brook. The measures associated with the oil shale on the opposite out-crops, as exposed on the brook, are as follows, in descending order, both sections belonging, of course, to the Division B:

SECTION 4. (DIVISION B.)

MEASURES ON THE SOUTH OUT-CROP FROM THE HIGHEST BEDS SEEN ABOV MCLELLAN'S BROOK TO THE FULLING-MILL BRIDGE.		, oit	BHALL	UP	Measures on south out-crop.
Baser labor of the second	Ft	. In,	Ft.	In.	
Brownish-gray fine grained sandstone, weathering brown	. 0	9			
Measures concealed	. 4	7			
Gray compact sandstone, with wavy micaceous partings		10			
Measures concealed	. 🤉	0			
Dark gray flaggy sandstone, weathering brownish-gray	. 4	~			
Measures concealed	1				
Bluish-gray argillaceous shale	5	3			
Measures concerled	2	3			
Messures concealed	2	0			
Bloish-gray argillaceous shale	1	6			
Black highly carbonaceous shale	13	6			
Measures concealed	13	8	•		
		_	47	4	
Oil shaleA seam varying in thickness from one inch to eight feet			4	0	Oil shale.
Measures concealed	26	0	-	Ť	On sume.
Black argillaceous shale	8	10			
Black carbonaceous shale	3				
Measures concealed	104	0			
	164	0	÷		
,	-		202	3	-

23

Division C ction of the the Marsh 'ulling-mill rying from e strike of lownwards asures are s, giving a e shales is heir strike this direcarly. The e running ittle north Brook in pparently be on the l the Mills no mass s those of tones are ould thus extent of

McLellan's

measures ns of the y worked the same ed with it we obtain

site sides of the oil bearing est side, On the lle of the stones on artz, the obtained 10.

Coal .- A seam on which a pit has been sunk about 125 paces

on the strike (S. 64° E.) from the margin of the brook. Cannel coal..... Bltuminous coal

Coal seam.

24

Grayish-drab fine grained arenaceous underclay with Stigmaria. Gray sandstone with wavy partings, and holding occasional clay- ironstone balls
Measures concealed

Ft. In. Ft. In.

1 9

> 4 0

0 3 1 6

3 0

Coal seam re-

tronstone balls	-				
Measures concealed.	:	8	1		
Dark gray arenaceous fireclay		7 4	ŧ		
Measures concealed.	7	1 (•		
Light gray maty weathering and	1	3 ()		
Light gray rusty-weathering sandstone, in thick beds	() ()		
		3			
		8			
	1	. 3			
		0			
Controlla Cous Ilraciay, glighting anana and					
		0			
Measures concealed	12	6			
			t	58	
Coal.—A seam reported to be here				1	
Very dark gray fine grained fireclay, weathering very soft, with Stigmaria.					
Stigmaria	1	10			
Light gray arenaceous underclay, with dark partings, holding					
	1	6			
	4	3			
	2	0			
	12	0			
	43	0			
Big i usi wenthering sendstone met	24	-			
	9	ŏ			
	v	v			
	25	0			
-		_	122		2
			-		
			437		2

SECTION 5. (DIVISION B.)

MEASURES ON THE NORTH OUT-CEOP FROM THE HIGHEST STRATA SEEN ABOVE THE OIL SHALE, Measures on north out-crop. DOWN MOLELLAN'S BROOK.

Brownish-gray Jfine grained sandstone in one bed, weatherin	Ft.	In.	Ft.	In.
brown	1	3		
Measures concealed	0	6		
Light gray compact sandstone	2	6		
Measures concealed.	0	6		
Light gray flaggy sandstone	5	0	2	
Dark bluish-gray argillaceous shale Dark brownish-gray argillaceous shale	1	6		
Dark brownish-gray sandstone	4	6		
Black semi-carbonaceous shale	15	0		
				-

52 9

f ť n t li

a

Ft. In. Ft. In.

g

1		,	58 1			123 7	137 3
6	0	4 0 0 3 8 3 0	0 6 0	6 3 0 7)		
0	3	2 7 7 8 0 2 1 1 2	1 1	2		0	

HE OIL SHALE.

In. Ft. In.

5

6

6

6

6

0

0 53 9

REPORT OF SIR W. E. LOGAN.

Ft. In. Ft. In. Oil shale .-- A seam of black highly carbonaceous shale, containing Oil shale. lenticular masses of a substance like oil shale, as proved in a pit sunk to by the Picton Mining Company..... Black carbonaceons shale..... 2 ٥ Measures concealed 15 Light bluish-gray argillaceous shale 1 Black carbonaceous shale..... 0 Measures concealed 46 Black carbonaceous shale..... 5 Measures concealed 17 Black semi-carbonaceous shale 0 Black argillaceous shale.... Black carbonaceous shale..... 5 0 Black carbonaceous shale, very compact and tough..... 5 3 Measures concealed 13 Brownish-drab thick bedded sandstone, weathering rusty, with black micaceous partings..... 4 5 Gray very fine grained sandstone, with clay ironstone balls 4 9 Gray very fine grained sandstone, partially concealed 6 6 Very light gray fine grained sandstone, weathering rusty in the partings..... 4 Gray sandstone, with black partings..... 27 6 Brownish-drab flaggy sandstone, weathering brown..... 3 Blackish-gray argillo-arenaceous shale, interstratified with lightgray arenaceous shale, with black partings 6 6 Dark brownish-drab fine grained sandstone, weathering rusty... 4 Dark bluish-gray arenaceous fireclay, weathering very soft in some beds..... 6 11 Coal.-A seam supposed probable in this place 198 a Supnosed coal Dark bluish-gray arenaceous fireclay, partially concealed..... 7 5 Measures concealed..... 20 Gray sandstone, with black wavy micaceous partings..... 24 10 Measures concealed 7 \$ 60 Coal.-A seam supposed to be about this horizon 0 Measures concealed Supposed coal 80 0 Black carbonacéous shale..... 9 7 89 400 10

Both of these sections terminate at dislocations. That concluding at the Fulling-mill bridge comes against a break of considerable importance; its course appears to be N. 77° E., and it may be called the Fulling-mill Fulling-mill fault.

The whole area of Productive coal measures belonging to that part of the Pictou field which has been under the examination of Mr. Hartley and myself, is included between two great upthrow dislocations, which may be termed the North and South faults. The former crosses the East River a Great North little above New Glasgow bridge, where it brings the productive measures abruptly against the New Glasgow conglomerates. It thence runs to

Sutherland's River along the south side of the triangular area of Millstone Grit rocks which has been previously described, the bearing being about S. 82° E. for one-half of the distance, and S. 68° E. for the other. The South fault crosses the East River about three and a-half miles further up, skirts the north side of McGregor's Mountain, and intersecting McLellan's Brook about seventeen chains above the Fulling-mill bridge, passes along the north foot of McLellan's Mountain and strikes Sutherland's River about fifty chains below McPherson's bridge. This fault has on the south side the Devonian rocks of McGregor's and McLellan's Mountains, bringing those of the former mountain to abut against the great mass of black shales* lying west of the Mill-road fault, and those of McLellan's Mountain against the higher and more arenaceous deposits of the divisions A, B, and C.

Immediately east of the Mill-road fault these more arenaceous deposits appear to occupy the whole space between the North and South faults, in which space they are arranged in three synclinal forms, the axes of two of which, bearing eastward, are a little more than a mile and a half apart ; one of them, already alluded to, running in the vicinity of Patrick's old workings on the oil shale, and the other a little north of the pit sunk at the Marsh colliery to the George McKay four-feet coal seam. There is however a third parallel synclinal axis, over half a mile north of the latter, which passes along the upper part of Potter's Brook near the telegraph road, and comes obliquely against the North fault. These synclinals may be called the South, Middle (or Marsh), and North, the Middle one being the most important.

I

8

I t

s N

iı fi

t

b

0

t]

tl

tl

0

M

p

a

tł

b

C

cl

is

 \mathbf{sl}

be Ir

 \mathbf{L}

gı

The out-rop of the George McKay scam on the south rise of the Middle synclinal is seen in the George McKay slope, and its course from this, as marked by the Pictou Mining Company's trial-pit, (thirty-six feet to the coal), and McBean's slope on the crop, is about S. 62° E. But farther on, as already indic: ted, it takes a more southward course, and folding over the axis of the anticlinal, which lies between the Middle and South synclinals mentioned, it reaches the St. Mary's road about 200 paces south-eastward MoBean's trial- of the house of Mr. Jas. McDonald, (turner), in McBean's trial-pit and borehole. It has not been tested by continuous trial-pits farther on, but between fifty and sixty chains to the south-west, in what appears to be the general strike of the measures, a trial-slope, about 230 paces outside of Messrs. McBean's south-western boundary, has been sunk on a coal seam on the left bank of a small stream running north-westward near the house of Mr. McGregor.

According to Mr. A. McBean, the thickness of this seam is three feet six

Black shales.

Great South

Arenaceous measures.

Three synclinals.

South, Middlo and North.

George McKay coal seam.

Trial-slopo near McGregor's,

[•] It is supposed to be possible that a triangular area of Millstone Grit rocks may be interposed for part of the way between the South fault and one branching from it, and that towards the East River the black shales may abut against such rocks.

r area of Milld, the bearing .68° E. for the hree and a-half itain, and interhe Fulling-mill ain and strikes idge. This fault and McLellan's out against the lt, and those of eous deposits of

aceous deposits bouth faults, in axes of two of a-half apart ; ick's old workk at the Marsh is however a latter, which legraph road, clinals may be dle one being

h rise of the arse from this, six feet to the ut farther on, ding over the th synclinals outh-eastward -pit and bore-, but between e the general e of Messrs. seam on the he house of

three feet six

t rocks may be g from it, and

inches, and the dip at the mouth of the slope, which is about four feet above the stream, is S.16°E.<19; but at nine feet down the slope the roof suddenly assumed an inclination of 70°. In another slope sunk at the level of the brook and a few paces to the north-east, the sudden increase of inclination occurred at a depth of about four feet; and by this it would appear that a fault is here present running about east and west, which would account for McGregor fault. the irregularity of the strike at the mouths of the slopes. This seam is supposed to represent the George McKay four-feet seam. The dislocation may be called the McGregor fault.

On the right bank of the same brook, about a quarter of a mile further Coal seam sup-posed equival-up, and a little within the south-western boundary of the McBean area, ent to the Capital seam three small trial-pits have been sunk on a coal seam about four hundred paces from the south-west corner of the line between the first and second square miles. The thickness and character of the coal, I am not able to state with exactness, but the former appears to be from three to four feet, and the coal is covered by at least eight feet of black shale. The dip at the crop is S. 43° E. $< 17\frac{1}{2}^{\circ}$; but according to Mr. McBean the inclination, after descending a short distance, suddenly increases to a considerable angle, and a crack in the coal at the bend is filled with shale similar to that of the roof. If the dip of the measures to the north-west be the same as that at the crop, this seam would appear to be about 160 feet over the George McKay seam, which is about the horizon . of the Captain seam in the Marsh pit.

Several trial-pits and slopes have been sunk upon the south out-crop of Captain and Mill-race seams. the Captain and Mill-race seams in the vicinity of the Marsh pit, establishing the run of these seams, and shewing apparently a small divergence from the George McKay seam, going eastward, probably from some diminution of the inclination. Proceeding in an opposite direction from the George McKay slope, trial-pits which have been sunk on the crop of this seam, as pointed out to me by Mr. Lawther, exhibit the turn of the seam upon the axis of the synclinal about thirty chains westward from the Marsh pit, and Axis of Middle the run of the Marsh pit group of seams on the north rise is indicated first by a slope sunk by Mr. Lawson on the Captain seam, for the Merigomish Company, near the north-west boundary of their area, about twenty-two chains from the south-west corner post.

The coal is here three feet thick, and the dip at the mouth of the slope Captain search, Merigonish is S. 20° E. $< 17\frac{1}{2}^{\circ}$. This inclination continues for eighty feet down the area. slope, when a downthrow occurs about equal to the thickness of the coal, beyond which the inclination becomes 22°, and continues so for forty feet. In a bearing N. 67° E. from this, at a distance of about 850 paces, Mr. Lawson, by direction of Mr. Moore, has tested the whole of the Marsh pit Marsh pit group group of seams, on a small stream which flows down the south slope of the son.

McPherson's Brook.

hill from Donald McPherson's land. Here Messrs. McBean had sunk a small slope on the Captain seam, at a spot about six chains from the northwest and about twenty-four chains from the north-east boundary lines of their area.

According to Mr. A. McBean the thickness of the seam is here four feet, and the average dip of the measures is S. 28° E. $< 45^{\circ}$. Agreeably to the measurements of Mr. Lawson, reduced to vertical thickness at right angles to the plane of the beds, the following is a descending section of the seams, with their distances apart :

1

l t s

ŀ

s r a fi

of bo

el

cc

M

37

no

spr tak

aptain seam.	Coal. — The Captain seam		Ft.	In.
	Intermediate measures		4	0
	Coal		21	0
	Coal		0	10
till-race seam.	Intermediate measures Coal. — The Mill-race seam.		85	10
	Good coal, half of it being cannel0 Clay0 Good coal	6		
		-		
		0,		
		10		
	Intermediate measures	-	4	0
orge McKay	Cour. Ine George McKay seam.		52	2
_	Shaly coal			
	and a contract the second second	10		
	Shaly coal	6		
	Shaly coal	3		
	Good coal	3		
		-	4 1	10
•				-
	•	1	172	8

Increase of thickness.

C

M

Ge 968

> The same measures in the Marsh pit gave 171 feet 7 inches, by which it appears that though there is some difference in the intermediate thicknesses, the total difference is only thirteen inches, while three of the coal seams have increased in volume.

Coal seam above the Captain seam.

A little over 200 paces down McPherson's Brook, from the slope on the Captain seam, another coal bed occurs, said to be about ten inches thick. It is exposed on the right bank of the brook, and is about 400 feet directly across the measures, from the out-crop of the Captain seam. Taking its inclination to be about 30°, which would be about the average of the angles in the trial-slopes on each side, its vertical distance over the Captain seam would be about 200 feet. On the Marsh Brook above the mill-pond, and about 600 paces from the north-west boundary of the Mc-Bean area, two trial-pits, about two chains apart, have been sunk by McBean describes the seam to be composed as follows:

lean had sunk a. from the northoundary lines of

is here four feet, greeably to the at right angles on of the seams,

	Ft. In. 4 0 21 0 0 10 85,10
0 6 0 8 1 0 1 10	4 0 52 2
0 10 3 6 0 3 0 3	4 10
	172 8

hes, by which nediate thicke of the coal

slope on the inches thick. feet directly Taking its erage of the ver the Capc above the y of the Mcen sunk by). Mr. A.

Ft. In. Cannel coal..... 0 4 Mineral charcoal mixed with coal..... 1 0 Good brilliant coal 0 Coal bored through

The level course between the two pits is very nearly north, with a slope to the west, said to be about 1 in 6, or 9°, the low angle and irregular bearing of the dip no doubt arising from the circumstance that we are here approaching to the axis of the synclinal curve. The southern of the two Axis of synclinal. pits is about 300 paces from the assumed south crop of the Captain seam ; but having no means of determining the law of the curve it is not possible to calculate the vertical distance of the one seam from the other, nor to state what may be the relation of the higher one to the coal bed in the lowest position on McPherson's Brook.

Beyond McPherson's Brook the Captain seam appears to run along a dingle supplying a tributary streamlet, a quarter of a mile up which there is a red ferruginous spring,* which is supposed to give evidence of its presence Red spring. at the foot of a steep rise on a farm coad leading up into D. McPherson's fields on the top of the hill. Should this seam and those associated with it continue in the same course for half a mile farther, they would come against the great North upthrow fault, the effect of which, however, may contact of possibly turn them a little south of west and continue their out-crop North suit. somewhat farther eastward ; but of this there is as yet no evidence.

Somewhat over a mile south-west from the red spring, on the tributary McBean's sixof McPherson's Brook, and about thirty-three chains from the south-east boundary of their area, Messrs. McBean have sunk a trial-pit through eleven feet of drift and one foot of greenish-gray arenaceous shale, to a coal seam, of which the following is a section :

Cannel coal.	Ft.	In.		
Cannel coal	•••••••••••••••••••••••••••••••••••••••	11		
Good coal	•••••• 0	4	`	
Coarse coal and black carbonaceous fireclay	1	0		
a coa coal ol rather coarse terthre	_			
Coal not so good, with hard shaly bands	2	6		
		_	0 ×	1

The crop of the seam rises in a small brook (the upper part of the Marsh Brook) about twenty feet to the south-westward, with a strike N. 37° E.; but a trial-pit sunk by Mr. Lawson on the crop about 160 paces Lawson's trial north-eastward of the previous one, would appear to show the strike

* The proximity of coal seams to the surface is so often indicated by red ferrnginous springs, that these springs, called by Welsh miners the blood of the coal, are sometimes taken as a guide in the search for out-crops.

Another sixfeet seam.

Conjectured

equivalence of

Trial-pits re-quired to prove Marsh pit

MeBean eight-

feet seam.

group.

between them to be N. 47° E. Another trial-pit, sunk by Messrs. Mc-Bean, about 210 paces still farther on the strike and some distance across the measures to the south-eastward, shews a seam, the strike of which, as represented by Mr. J. McBean, appears to be again N. 37°E. Constructing the distribution of the seams from these elements, the verticaldistance between them would appear to be about fifty-seven feet. The seam is said to be composed of six feet of good coal.

These two seams, being on the south rise of the Middle synclinal, are conjectured to represent the Mill-race and the George McKay seams, which they resemble in character, though both are much thicker. But the inferences to be deduced from this equivalence are of so much importance, as will be seen by the sequel, that it ought not to be taken for granted until the presence here of the whole group of the Marsh pit seams has been proved by trial-pits in a straight line at right angles across the measures ; which probably would not be a very expensi '9 operation, seeing that the drift in the vicinity is by no means very deep.

At about 1450 feet across the measures, behind the lower of these seams, there occurs a bed of excellent coal of eight feet and a-half thick, on which Messrs. McBean have sunk a slope about five chains from the southeastern and twenty-nine and a-half chains from the north-eastern boundaries of their area. The dip at the mouth of the slope is N. 55° W. < 83°, and as far as observed the measures seem to preserve this inclination all the way to the six-feet seam above. This would give a vertical distance between them, at right angles to the planes of stratification, of about 800 feet, and the following is a rude approximation to a descending section of the ground as far as we have been able to ascertain the facts:

tı

b

e di g tc

ri

8.8

SECTION 6. (DIVISION B).

Measures above MoBean's eight-

Upper congloerste.

MEASURES BETWEEN MCBEAN'S SIX AND EIGHT FEET SEAMS.

CoalA seam conjectured to be equivalent to the George McKay seam	n. Ft 6
Greenish-gray conglomerate with silicious pebbles, varying in size from a quarter of an inch to two inches in diameter. This is not seen on the line of section, but at some distance to the eastward, and its true place may nessible be compared.	
concealed measures	
Greenish-gray fine shaly sandstone	
and only partially exposed	
Coat-Coaly shale	390
Good coal 2 8	,

coal.

by Messrs. Mcdistance across. ike of which, as V. 37° E. Connts, the verticalven feet. The

o synclinal, are ay seams, which But the inferimportance, as or granted until eams has been the measures; seeing that tho

of these seams, thick, on which om the southeastern boun-55° W.<83°, inclination all rtical distance of about 800 ling section of ts:

Ft. In. Ft. am **.**.. 40 0m een rd, the 80 •• 200 • • •• 30 40 390 2 8 • • 0 4 ... 3

Light yellowish fireclay with Stigmaria	Ft.	In.	Ft.	
Measures concealed		-		
Dark brownish-gray argillaceous shale, with six inches of black com- pact carbonaceous shale at the bottom, holding many well pre- served scales of <i>Diplodus</i> , half an inch in diameter		0		Distance
Coal—Good coal	0	10	52	Diplodus scales
Dark gray underclay with Stigmaria, and bluish-gray freelay	4	0	1	Coal seam small
Measures concealed	60	0		
Drab-gray fine grained sandstone partially exposed	20	0		
Measures concealed	30	0		
Greenish conglomerate with quartz pebbles, associated with fine grained sandstone, only partially exposed	30	0		Lower conglo- merate,
Black shale, a band of which at the top is carbonaceous and is said to burn with a bright flame like oil shale	45 54	0		
Coal.—A seam reported by Mr. A. McBean to be probably here but of uncertain thickness				Reported coal scam.
. Measures concealed	95	0		
Bluish-gray arenaccous shale	15	0		
Coal.—The McBean eight-feet seam		_	10 8	McBean eight- feet seam.

Behind the McBcan eight-feet seam Mr. Lawson has sunk several Lawson and Mitchell's trialpits on the McBean area, and Mr. Robert Mitchell has cunk a numpits. ber of others on the Mitchell and Barton area which adjoins it on the southeast. By these pits the measures have been partially tested to a horizontal distance of about fifteen chains, in which the inclination of the strata gradually increases from 33° up to 55°, while they remain very parallel measures. to one another on the strike, and a descending section of the ground, at right angles to the plane of the beds, is as follows, as nearly as has been ascertained :

SECTION 7. (DIVISION C.)

MEASURES BENEATH MCBEAN'S EIGHT-FEET SEAM.

	Ft.	In.	Ft.	In,	
Greenish-drab underclay with Stigmaria	3	0			
Measures concealed	6	0			
Yellowish-drab shaly sandstone	14	0			
Black and dark gray argillaceous shale	14	0			
	-	-			
CoalA seam of an inferior shaly character			3	0	Seam of poor
Gray underclay	2	0			coal.
Measures concealed					
Yellowish-drab shaly sandstone	4	6			•
Black argillaceous shale	. 4	6			
			10		

intal! soal	Coal.—Coal of inferior character		0		Ft.	In.
*	Brownish-drab fireclay, with Stiamania	-	-	1	0	3
			2	3		
mail coal	Coal.—A seam of inferior quality	-		-	9 0	3. 2
	the second and along and along and along and along and along and along		3 (
eam of very bod coal.	Coal.—A seam said to be of remarkably good quality Gray compact fireclay Gray compact arguitacous shale with	-		•	8	36
		5	6 0)		
	shale	10	0	,		
	Gray argiliaceous shale	50				
len's seam.	Coal This is called Olden's seam 14	4	0		9	0
	Coal This is called Olden's seam. It appears to be a black shining flaky argillaceous shale. It is not seen on the line of section but somewhat to the eastward, and this would be its place provided no fault intervenue.					•
	provided no fault intervenes	,	•	,	0	2
		1 68	0			
	Greenish sandstone, weathering drab	12	ŏ			
	Gray sandstone, weathering to a brilliant orange or rusty reddish- yellow from percerd of iron.	37	-			
ili coal a.	CoalShaiy coal	0	2	134	•)
	Light and blackish-gray andstone interstants	0	-	0	3	
		0	0			
	Yellowish-gray and brownish-gray fine grained	4	0			'
	Yellowish-drab and dark gray rad meathering	8	0		•	
	Measures for the most part concealed, but two trial-pits show yellow- ish-drab brown-weathering or main mathematical		0			
,	In wavy layers					
	Yellowish-drab arenaceous fireclay, weathering Indian-rcd		Š			
	Brownish-gray arenaceous shale, with dash have		-			
,		0	,			
	Black arenaceous very compact shale, with brownish-gray streaks. 3	-				
			- 44	8	0	
	16 . W. 199		73	1	5	
Sel. LA	Mn T Wein Land And					

1

c s c b

a tl o: o:

pa pa pa (1 sea as wh on

fee

nor

of

of

Crop of eightfeet seam to E.

é

Mr. J. Weir has traced the out-crop of the McBean eight-feet seam for about eighteen chains in a bearing N. 45° E. from McBean's slope to the south-east boundary of the McBcan area. Here it bends a little more to the eastward, and it partially crosses the corner of the Mitchell and

82

8

8n

Ser

Old

Sma

e

eet seam for slope to the ittle more to litchell and

Barton area where it seems to be interrupted by a fault, but the seam may possibly be found ultimately to be the same as that struck in Haliburton's pit on the St. Lawrence area, somewhat less than half a mile beyond, where it apparently comes against the great North fault. In the other direction from MeBean's slope Mr. Lawson has sunk a series of trial-pits on the crop, tracing it in a bearing S. 37° W. for thirty-five chains, whonce it gradually bends to S. 22° W. for between five and six chains farther. Grop of elent By this it appears that the crop runs unbroken for very nearly threequarters of a mile on the McBean area. At the south-western end of this, however, it moets with a serious interruption in the occurrence of a great dislocation. This appears to produce an upthrow on the south side, but what the extent of the break may be has not yet been quite determined. The position of this break having been ascertained by Mr. Lawson, it is Lawson fault. proposed to designate it by his name. In bearing it appears to be about S. 77° W., and in this direction it may have a connection with the Fullingmill and the McGregor faults.

If the measures are not interrupted by other disturbances, the Lawson fault would permit a much farther extension westward to the out-crop of the overlying six-feet than to that of the eight-feet seam, and by a series of trial-pits along the out-crop of the six-feet seam for the purpose of proving this, the increased workable extension of the eight-feet seam beneath would be proved at the same time.

If by a proper transverse examination in the vicinity of the six-feet seam this should be found equivalent to the George McKay four-feet, or any one of the Marsh pit group, it would of course be immediately inferred that the eight-feet seam will occur some 700 or 800 feet beneath the bottom Position of of the Marsh pit, and its out-crop might thus be sought for near the mouth on MarshBrook

Although there are too many intervals of concealment on the lower part of the Marsh Brook, as well as between the six-feet on the upper part of the brook and the eight-feet seams, to permit an accurate comparison of details, yet it will be perceived by a reference to Section 2 (Division B), that at the depth of 789 feet beneath the George McKay seam there occur some bands of fireclay, and although no coal was seen associated with them, this would apparently be a favorable position in which a search for the eight-feet seam might be instituted. This spot is on the Pictou Mining Company's area, and the occurrence of the eightfeet seam here would establish its existence not only over the whole north-western part of the McBean area and carry it some distance on that of the company just named, but place it also under a considerable portion of the George McKay and other areas in the neighbourhood.

C

Red-weathering sandstones.

In the 730 feet of arenaceous measures which have been partially examined beneath the McBean eight-feet seam, Section 7 (Division C), there occur in the lower half many bands of sandstone which weather to various tints of red, giving them externally the aspect of beds belonging to the Millstone Grit, and without careful examination they might be mistaken for such. There are beds on McLellan's Brook, in the lower part of Section 3 (Division C), which have the same peculiarity, though by no means to the same extent, the effect of the weathering being to give the surface of the rock merely a mottled red and green colour. An instance of this is very conspicuous in a flagstone quarry on the top of a narrow ridge formed by a sharp turn on the right bank of McLellan's Brook, a little above Black's mill-site ; and it serves to assimilate the strata of the two localities.

Allusion has heretofore been made (p. 16) to five small trial-pits and bore-holes on the crop of a coal seam sunk by Messrs. McBean on the line between their first and second square miles (going south-eastward) about 250 paces from its south-western extremity. The dip is here southward ; but at the extremity of the line it appears to be northward. There is thus a Synclinal form. synclinal form in the interval; and through this interval is supposed to run the Lawson fault, throwing the measures up on the south side. In the vicinity of the stake at the extremity of the line there are obscure evidences of the occurrence of a series of greenish-grey conglomerates with silicious pebbles. These conglomerates are better seen near the residence of Mr. Alexander McLean junior, where, as I was informed, the rock was met with in excavating the cellar of the building; and it occurs in two very small ravines between 200 and 300 paces westward. Similar conglomerates in a lower stratigraphical place are well displayed near the residence of Mr. Alexander McLean senior, at the foot of McLellan's Mountain, where the rock is intersected by a mountain brook to the east of the house. On this brook, Mr. Haliburton has tested two coal seams ; one above the lower conglomerates, by a trial-pit on what is said to be a fourfeet seam, at the foot of the hill, and another a short distance on the rise of the hill, where a four-feet seam immediately under the conglomerates and their associated sandstones, is naturally exposed.

Four-feet seam.

Greenish con-glomerates.

The dip of the conglomerates at the more northern position is about N. 43° W. < 13°; approaching the more southern conglomerates, it is about the same in direction, with an inclination of 19°, and at the out-crop, up the hill, the inclination increases to about 24°. Constructed from these elements as a guide, the following would appear to be a descending section of the ground, to which, of course, the amount of concealment must give some uncertainty :

of th as m bu ma sea cai as

it

SECTION 8. (DIVISION B.)

MEASURES INT.	Ensected on	THE LAND	OF MR.	A. MCLEAN.	PN.
---------------	-------------	----------	--------	------------	-----

THE LAND OF ME. A. MCLEAN, SEN.		Monagenes and A
Greenish-grey conglomerates with silicions nehbles of mations		Measures on A. McLean's land. Conglomerates.
two inches in diameter, many of them consisting of white quartz. E Measures concealed	15	
CoalA seam of which the wash is seen about fourteen chains to the west- ward of the line of section	- 107	
to the eastward	0	
Measures concealed	0	
	- 310	
CoalA scam suck to by Mr. Haliburton, near McLean's barn, said to be Measures concealed	4	Four-feet coal
Billicions neholas of wavions alans	5	seam.
the money in unsineter. This is not soon on the houst have		
westward of McLean's house	7	
	- 62	
CoalA seam is supposed to be probable here Grey arenaceous underclay with Stigmaria:		Supposed coal seam.
	3	ecatu.
	3	
up to two inches and a half in diameter in an one of various sizes		Conglomerates.
Yellowish-drab and greyish-drab flaggy sandstones with partings shewing carbonized plants		
Diack our connectous suble		
dicemsn-drab haggy sandstone		
cealed		
stopishedrato moderately thick bedded sandstone mith		
sions of plants		
CoulA seam opened by Mr. Haliburton at the crop. This may be called The Mountain seam	163	
	4 1	fountain seams
	650	

By comparing Sections 6 and 8, it will be seen that there are two series of conglomerates in each, with no great difference of distance apart, while there is nothing in the one section seriously contradicting the other, so far as known. Immediately beneath the lower conglomerates in Section 6, the measures are concealed, and these coarse beds may extend farther down; but the change in the sediments to carbonaceous shales a little lower would make the base of the conglomerates appear to be a position in which a coal seam might reasonably be expected. The discovery of such there would cause the parallelism of the two sections to be more complete, and render a search for the McBean eight-feet seam at the distance indicated between supposed place it and the conglomerates in Section 6, a reasonable undertaking in the seam.

been partially (Division C), hich weather to beds belonging hey might be , in the lower diarity, though g being to give r. An instance p of a narrow lan's Brook, a e strata of the

trial-pits and an on the line stward) about e southward ; here is thus a pposed to run side. In the ure evidences with silicious dence of Mr. was met with in two very ar conglomethe residence 's Mountain, e east of the seams; one to be a fouron the rise onglomerates

is about N. s, it is about crop, up the from these ling section t must give

Contact of Mountain seam and South fault

vicinity of the Mountain seam. The vertical distance would appear to be from 150 to 200 feet. At an angle of 25° the horizontal distance would be between 350 and 500 feet. But within this distance behind the Mountain seam at McLean's, the whole of the productive coal measures are probably disturbed or perhaps cut off by the great South upthrow fault, very nearly to a contact with which, the Mountain seam can be traced westward. It would therefore be necessary to follow the Mountain seam some distance to the castward to get the space required, and the most convenient place would be in the vicinity of the St. Mary's road, about half a mile from McLean's, where the measures do not appear to be greatly covered up with drift.

Equivalence of conglomorates.

Break in the Lawson fault.

Should the coal seams which are above the summit of Section 6 prove, on proper examination, to be the Marsh-pit group, it would follow that the upper conglomerates beneath them would represent the sandstones which underlie the George McKay seam at the Marsh Colliery, and to these would also be equivalent the conglomerates at the summit of Section 8, by which it would appear that the break in the Lawson fault would exceed the distance between the George McKay seam and the one next above the Captain seam, or be over 370 feet.

Where the McBean eight-feet seam is interrupted by the Lawson fault, it abuts against strata associated with a series of coal seams which have been tested on McLean's Brook, where this brook runs through the land WidowMcLean of Mrs. McLean, a widow lady; they are in consequence known as the Widow McLean seams. The coal which has been obtained from them is of inferior quality, and the seams are not known to have been met with anywhere else. There is little doubt that they underlie the McBean eightfeet, but at what vertical distance there appears as yet no clue to determine. They have been traced from the McBean area to that of Mitchell and Barton, where the highest of them crops out on the south side of St. Mary's road, about forty paces south-eastward from McBean's corner-post.

In their explorations, Messrs. Mitchell and Barton have not yet been able to find these seams beneath the McBean eight-feet on the east part of their area, nor the eight-feet above them on the west part. The vertical distance to which they have tested the ground by trial-pits in the former case is approximately given in Section 7 (Division C), where it appears to be about 730 feet, while that to which their researches have extended above and below the Widow McLean seams in the latter, as collected from the correlation of their numerous trial-pits, and of natural exposures, is presented in the following descending section :

SECTION 9. (DIVISION C.)

ld appear to be distance would ce behind the al measures are upthrow fault, be traced westain seam some nost convenient t half a mile reatly covered

ion 6 prove, on ollow that the dstones which , and to these Section 8, by would exceed ext above the

Lawson fault, s which have ugh the land ce known as ed from them een met with cBean eightlue to detert of Mitchell h side of St. corner-post.

not yet been east part of The vertical the former t appears to re extended llected from xposures, is

	MEASURES INTERSECTED ON AND NEAR MCLEAN'S B	ROOK.				Measures M
,	Light gray your hand and touch up to the test set	Feet.	In.	Feet.	In.	Lean's Broo
	Light-grey very hard and tough underclay with Stigmaria Measures concealed	2	0			
	Grey sandstone banded with dark brown streaks; the rock	57	0			
•	weathers rust-brown and holds Stigmaria		•			
	Measures concealed	2	0 0			
	Dark brown arenaceous shales, with carbonized impressions	, i	v			
	of Cordaites borassifolia	4	0			
	Measures concealed	16	0			
	Black argillaceous shale	5	0			•
	Measures concealed	35	0			
	Grey arenaceous shales with ferruginous bands prevailing					
	most towards the bottom, and weathering rust-yellow,					
	while the rest of the beds weather a deep brown	6	0			
	Dark grey arenaceous shale, with Stigmaria and Cordattes bor-					
	assifolia		6			
	Yellowish-drab fireclay, full of indeterminate Calamites casts,	16	0			
	replaced by clay iron-stone	6	0			
	Measures concealed	-	0			
	Yellowish-drab fireclay, full of indeterminate Calamites costs					
	replaced by clay iron-stone	3 (0			
	Measures concealed	12	0			
	Greenish-drab coarse grained sandstone, stained reddish-brown					
	in the partings, which are full of carbonized comminuted					
	plant-casts	4 (-			
,	Measures concealed	20 ()			
	Light grey sandstone with argillaceous partinge carrying in- determinate plants					
	Measures concealed	5 (
	Black carbonaceous shale full of bivalve shells resembling	32 (,			
	Modiola	3 (
	_	3 (239	6	
	Coal or coaly shale				-	mall and
	Measures concealed	10 0			8	eam.
	Dark brown arenaceous shales, the colour passing into black.	3 0	j –			
	Measures concealed	7 0	1			
	Grey underclay with Stigmaria	4 0	1			
	Measures concealed.	120 0	•			
	Light grey flaggy sandstone with black carbonaceous partings,					Ť
	holding Noeggerathia, casts of Calamites and other inde- terminate plants					
	Measures concealed	4 0				
		30 0	•			
	Coal The Widow McLean ten-feet seam (so called.)			178 (
	Bad shaly coal	6 8			L	Vidow Mc- can ten-feet
	Good coal	1 6			8	oam.
				8 1	2	
	Dark grey argillo-arenaceous under clay with Stigmaria Measures concealed	1 6				
	activities concealed	36 0				

37

Measures Mc-Lean's Brook.

	Light grey arenaceous shale Brownish-grey argillaceous and very ferruginous shale, ap- proaching to a clay ironstone; the exterior weathers off in curved scales, as if from some concretionary struc- ture, and the shele constin-		Ft. 2	In 0		Ft. In
	casts, resembling Cordaites		1	C		
	determination	1	1	0		
Me- irteen n.	 Coal.—The Widow McLean thirteen-fect seam (so called.) Coaly shale, in which occur interstratified lamine of coal of from a twentieth to a quarter of an inch thick, with impressions of large forms of Stigmaria, with the stigmata or rootlet scars as large as a quarter of an inch in diameter	1 1 0	0 1(4)	4	12 0
		9	0			
	Light bluish-gray fireclay, full of black carbonized Stigmaria. My usures concealed	1 5	05		. 12	2
le- d	Coal The Widow McLean third same with the		-		6	
le-	Measures concealed				2 15	•
th	Coal The Widow McLean fourth seam, said to be inferior coal Measures concealed				2	9
	Yellowish-drab freelay, having very distinct carbonized im- pressions of Cordaites borasifolia		0			
		_	-		260	0
	Coal.—Black argillaceous shale and fireclay mixed with coaly matter Coal of a fair quality		3			
	Blaish-grey fireclay with Stigmaria		- 0 0		4	0
	Greyish-drab arenaceous shale, weathering blackish-brown. 0 clay, yielding readily to the weather and exfoliating in curved scales from the aurface as if forms a weather and exfoliating in	. 8	}			
•	structure 4	0				

Widow Me-Lean thirtee feet seam.

Widow Me. Lean third seam. Widow Me. Lean fourth seam. **S**8

Ft. In. Ft. In. 2 0

6

0

10

0

0

5

0

0

2

12 2

> 6 5

> 2 9

> > 9

15 0 2

260 0

4 0

0

42

C

Ft. In. Ft. In. Greenish-drab conglomerate with a reddish tinge, perhaps from weathering; it holds pebbles of various sizes up to two inches in diameter, many of them of white and grey quartz and some of red sandstone 3 0 Measures concealed 90 0 Dark grey hard sandstone in even layers varying in thickness from one quarter to three quarters of an inch; they would be well suited for the purposes of tile-stones... 30 0 Greenish-drab conglomerate with silicious pebbles...... 1 8 170 0 941 0

While the general strike of the strata associated with the Mountain fourfeet seam appears to be about S. 40° W., that of the Widow McLean group is S. 8° W., and this divergence makes it seem probable that the difficulty of the search for the McBean eight-feet seam between the two will Probable fault. be enhanced by a dislocation, the position and amount of which have yet to be discovered.

The above section occupies a breadth of about 630 paces, in which the westward slope of the strata gradually increases from 30° at the summit to 58° at the base, and at a farther horizontal distance of about 280 feet across the measures to the eastward, in which the strata are concealed, there occurs an exposure of red conglomerate, more resembling beds belonging Red congloto the New Glasgow conglomerate or to the Mill-stone Grit than any seen interstratified with the workable coal seams. This mass, of which I could not determine the dip or strike, occurs on McLean's Brook, about 200 paces, following up the stream in a north-westerly bearing, from the pond of Mr. Finlay McDonald's saw-mill. From the head of the pond down to the mill there is a distance of about 200 paces in a direction nearly east, the strata in which are probably of the same character as the red mass farther up, and at the mill-dam coarse brick-red or Indian-red shales become Red shales. exposed on the right bank of the brook, some of the beds of which display a few disseminated silicious pebbles of a couple of inches in diameter.

In the bed of the stream under the mill a band of limestone makes Fossiliferous limestone. its appearance. It is obscured by the refuse slabs ejected from the mill, but up in the cliff on the left bank it is again exposed, and here it has been quarried to a small extent. The limestone is brownish-grey in colour, and holds obscure fossils, some of which are probably Spirorbis carbonarius. This band of limestone, which is limited on each side by coarse red shales, is eighteen feet thick, and some small portions of it seem to be made up of hard masses of limestone surrounded by greenish shale. The dip of the bed is N. 87° E. $< 55^{\circ}$.

About one hundred and twenty paces eastward another calcareous band runs up the cliff. It is about sixteen feet thick, and may be a

repetition of the previous one, either through an undulation or a dislocation, the dip being S. 72° W. < 86°. The strike in each case would be nearly north and south, but that of the strata farther down the brook appears, with many irregularities, to run more with the trend of the valley, which is nearly east. Somewhat under a mile down the valley, and about three hundred paces north of the brook, there is still another exhibition of limestone near the house of Mr. Finlay McDonald (sawyer.) Here the band is eleven feet thick, in very regular layers, which are interstratified with thin partings of shale. A copious spring issues from it, and the band can be traced for one hundred and twenty paces to the westward of the spring, with a general dip of N. 30° W. < 75° ; while it is again met state spot.

Millstone Grit

McDonald's

limestone

The rocks in the valley to the southward, judged of by two exposures on the north and one on the south side of McLean's Brook, are red shales, red sandstones, and red conglomerates, associated with greenish-drab sandstones and shales. Strata of a similar description are occasionally exposed in the valley all the way to Sutherland's River, and the whole bear a strong resemblance to the deposits of the Millstone Grit.

f

e

8

c

0

q

a

B

fc

it

of

ne

ly

by

m

ha

of

pr me

The strike of the limestone, near McDonald's house, points towards the exposures near his saw-mill, and notwithstanding the irregularities which the latter display, the whole may belong to one and the same band. Supposing this to be the case, it is very evident that the trond of the strata associated with the limestones diverges considerably from that of the measures accompanying the Widow McLean and the McBean coal seams. At right angles to the McBean seam, there is between it and McDonald's house, a distance of three-quarters of a mile, and in this there has yet been discovered no evidence of the emergence of the great mass of black shales, which it has been previously stated abuts against the Mill-road fault, notwithstanding that the Lawson fault is a considerable upthrow to the south in the interval. It cannot be supposed that the Mill-road fault suddenly annihilates these black shales, and this disturbance being a downthrow to the eastward, the inference is that the shales underlie the arenaceous coal measures to the east of it; and as the strata associated with McDonald's limestones probably belong to the Millstone Grit series, it follows that they must be brought to the surface by some very great fault running at an uncertain distance north of McDonald's house. The course of this fault has yet to be ascertained; but one point on it probably occurs at the exposure of red conglomerate above McDonald's mill-pond.

It will be seen by the sequel that the thickness of the black shales can scarcely be much less than about 2000 feet. According to Mr. Hartley, the workable coal seams which have been tested on the west side of

Strike of lime-

stones.

Absence of black shales at the surface.

Probable fault.

tion or a disloach case would own the brook d of the valley, lley, and about er exhibition of r.) Here the interstratified m it, and the e westward of it is again met aces from the

exposures on ed shales, red ab sandstones exposed in the bear a strong

s towards the larities which same band. of the strata that of the coal seams. McDonald's has yet been black shales, -rcad fault, hrow to the l-road fault e being a nderlie the associated Grit series, great fault The course ably occurs. nd. shales can

. Hartley, st side of

the East River, are interstratified in an additional thickness of measures, equal to about 500 feet, and below these he states the occurrence of a series of arenaceous and argillaceous beds, without any very valuable coal seams, but still belonging to the productive measures, of which the velume may be 1000 feet more. It thus appears possible that without allowing anything for the New Glasgow conglomerates the great break Great break. which brings the Millstone Grit rocks to the surface at the cast end of the coal field, may be an upthrow of at least 3500 feet; it will probably run across from the South to the North fault and it may appropriately be East fault. termed the great East fault.

The relation of the Widow McLean seams to the McBean eight-feet seam Horizon of the not having been as yet ascertained with accuracy, it is a question how far Lean seams. they may be beneath the bottom of the Marsh pit in the Middle synclinal. But as their outcrop has not presented itself on McLellan's Brook, it seems probable that they are sufficiently deep seated to abut, in their south rise, against the black shales in the Mill-road fault. The Widow McLean seams can therefore scarcely be expected to come to the surface in any other place than south-east of the McBean eight-feet seam ; but it would appear from a comparison of Sections 2 and 3 with Sections 6 and 7, that Messrs. Mitchell and Barton have as yet scarcely carried their researches far enough behind that coal seam to reach them.

It has been conjectured that the Widow McLean seams may be the eastern out-crop, in a deteriorated condition, of some of those workable seams which underlie the great mass of black shales. If such were the case, it would follow that the fault between them and the Mountain seam would be a much greater break than has been supposed by me, and the block of strata with which these seams are associated would apparently be a quadrangular mass limited by four great breaks, namely, the one just alluded to, the Lawson fault, the great East fault and the South fault. But until the search for the McBean seam behind the Mountain seam, and for the Widow McLean seams behind the McBean seam, has been exhaustive, it will be premature to speak with anything but doubt of the structure of this part of the coalfield.

On the St. Lawrence area, black shales appear to have been obtained in St. Lawrence nearly a dozen trial-pits, embraced in a space of about one hundred acres, lying southward of Haliburton's main shaft. The shales are characterised Black shales. by the presence of an abundance of Cythere, with many small scales and minute bones of fishes, but it does not appear probable that the shales will have any very great thickness. Their position seems to be on a continuation of the axis of the Middle synchinal, and the measures may be expected to Middle synchinal preserve on the whole a moderate inclination. Indeed Mr. J. Weir, formerly employed as pitman by Mr. Haliburton, pointed out to me a trial-

Flat measures.

St. Lawrence coal seam.

pit about one hundred and eighty paces from the main shaft in a bearing S. 20° W., where he informed me the measures were quite flat. It is true that Mr. Brain, formerly Mr. Haliburton's overman, states in his manuscript journal, with a copy of which Mr. Haliburton was so kind as to furnish me, that the measures in this same pit dip S. 20° E. (Jag.) $< 30^{\circ}$; but in a pit about seventy paces southward he registers the dip as N. 20° E. (Mag.) $< 30^{\circ}$. In the interval the measures will naturally become flat, so that there is no great discrepancy in the structure as given by the two.

t

8

U

g

p

W

f

u

it

C A

sw bout thin of sh

in

di

se

M

 \mathbf{th}

me

mi

the

sui coi

The St. Lawrence main shaft is eighty feet deep, and according to Mr. Brain's register the coal was penetrated at a depth of forty-five feet. It was there but three feet nine inches thick, but ten feet above the bottom of the shaft it had thickened to eight feet horizontally, while at fifty-six feet further down on the slope of the seam it became eleven feet, one-half being good coal and the other coaly shale. At the depth of the shaft a gallery or level was cut in the coal twenty-two feet to the westward and eighteen feet to the eastward. A transverse drift was carried back from the shaft at a depth of seventy-five feet, and a bore-hole then driven at right angles to the slope of the measures, which dipped towards the pit at an angle of 75°; in these, according to Mr. Weir, there were intersected the following strata:

shale.	

	the second of the second to		
White fireclay	Ft. In.	Ft.	In.
Red shale	······································		
White fireclay			
White hard fireclay	In theBore-hole.	28	6
White soft fireclay			
Red shale	······································		
White hand freester	······ 1 6		
" he hard freestone		52	0
	1		
		80	R

In the drift and shaft

North fault.

These details are given because they seem to indicate, by the tilted attitude of the measures and the colours of the strata, which aro characteristic of the Millstone Grit series, that the face of the great North fault or of some immediate branch of it, must, at the depth of eighty feet from the surface, be close behind the bottom of the shaft.

As previously stated, the out-crop of the McBean eight-feet seam on leaving the south-castern boundary of the McBean area, and entering upon the Mitchell and Barton area, gradually bends round and assuming more of easting than shewn in its previous course, is supposed to be interrupted by a fault. The precise course of this disturbance has not yet been ascertained, nor is it definitely know whether it is an upthrow or a downthrow.

Fault breaking McBean's eightfeet seam to E.

ift in a bearing flat. It is true s in his manuso kind as to $Mag.) < 30^{\circ}$: dip as N. 20° ly become flat, en by the two. according to orty-five feet. et above the ally, while at eleven feet. depth of the the westward carried back then driven towards the e were inter-

Ft. In.

28 6

52 0 80 6

the tilted characterth fault or th from the

et seam on ering upon ning more nterrupted een ascerownthrow. If it were the latter, its effect would naturally be to steepen the dip of the coal seam where in contact with it, and this dip, whatever its rate, would probably be northward. We see in the St. Lawrence pit that the effect of the North fault has been to produce a slope of the measures in an opposite direction, and it does not appear to me an improbable conjecture that the coal seam penetrated in that pit may possibly be the return of the eight-feet seam to the surface on the north side of a trough which lies between the two dislocations. It is possible also that the seam may abut against both Possible equivathese faults, and perhaps against the supposed great East fault, and thus Lawrence seam. shew no out-crop around the east end of the area which it may occupy, until it emerges near the St. Lawrence pit. After emerging, the out-crop gradually separates a little from the North fault in the neighbourhood of that pit; but as the fault gradually gains upon higher measures as it proceeds westward, the out-crop of the coal seam will again probably approach the fault and once more become concealed by it.

If the fault which interrupts the McBean eight-feet seam were an upthrow, the coal bed in the St. Lawrence pit could scarcely represent it, and further facts would have to be ascertained before the true structure could be given. It may be remarked, however, that the eastward strike of McBean's six-feet seam on the upper part of Marsh Brook, which is conjectured to be equivalent to the George McKay seam, appears to run such a course, that it will probably come against a mass of conglomerate which occurs south-eastward from Mr. William Grant's house in that neighbourhood. This conglomerate is supposed to be the same as that which underlies the coal seam in question, as stated in Section 6. The dip of the measures is there northwestward, and the presence of the conglomerate in such a relation would, in reality, indicate an upthrow on the east side Upthrow fault. of a disturbance. If the course which this disturbance may present, should point to the eastward interruption of the McBean eight-feet seam, the upthrow of this seam might be considered as established.

About twelve chains from the north-east corner of the McBean area in a bearing N. 55° E. there is an exposure of greenish-gray conglomerate, Conglomerate. dipping N. 43° W. < 40.° Were the fault an upthrow, this exposure would seem to represent the lower conglomerate of Section 6, and the crop of the McBean eight-feet seam would probably have the same relation to it on the east side of the disturbance, that McBean's slope has to the conglomerate on the west.

The Mill-road fault, as has been stated, runs about S.S.E. from Black's Mill-road fault. mill-site on McLellan's Brook, and its course can be pretty well seen in the line of demarcation which it presents between the arenaceous measures on the east and the black shales on the west. But what its precise course may be, northward, or what effect it may produce upon the distribu-

g

80

N

tu

n

se tł

a

a

fe

fo

to

86

to

bı

of

M

th

٧ŧ

p A

B

a

e n T pl

de

sl

is

al

a-

Arenaceous measures

tion of the measures in that direction, I have found no satisfactory evidence to determine. Arenaceous measures extend westward beyond the direct northern prolongation of the bearing given to the fault; but with a very little deflection westward the chief mass of sandstones would still keep on the east side, where they rise into a considerable hill, along the southwestern foot of which the St. Mary's road runs to New Glasgow. The eastward prolongation of this hill appears to constitute the north-west limit Anticlinal form. of the Middlo synclinal. The hill is supposed to have an anticlinal form, and rising on it to the north-eastward from Black's mill-site, we have some evidence of north-western dips on the land of Mr. Andrew Campbell. Near his house on the top of the hill is a well sunk through three feet of soil and thirteen feet of arenaccous shale and shaly sandstone; the dip, as explained to me by Mr. Campbell, was found to be N. 17° E. $< 10^{\circ}$.

Northsynclinal.

N. W. dipe.

Farther north-eastward the rocks are so covered with drift that I have not been so fortunate as to meet with exposures shewing slopes in the same direction, but evidences of a synclinal, whose axis would run on the other side of the hill until cut off obliquely by the great North fault, are met with under three-quarters of a mile north-eastward, where several coal beds have been worked to a small extent on Potter's Brook. The ground, however, is here so broken by faults running in various directions, while the amounts of displacement are not known, and so affected by minor undulations, that it is next to impossible to correlate the seams with one another with any degree of certainty.

A. McKay's five-feet scam.

One of these seams occurs on the south side of the brook, where it was formerly worked by Mr. Alex. McKay, who informed me that the coal was of excellent quality, and who gave me the following section of the ground immediately beneath :

Calcareous underclay.

Coal—A seam of excellent quality	Ft		ln.
preserved forms of Stiamaria	-		
Ash-gray firecley, becoming motiled with red by exposure to the weather and holding <i>Stigmaria</i> .			
Coal-A seam of which the thickness me	1	7	0
Coal-A seam of which the thickness was not ascertained	. (0	6
	-		
	14	1	0

The strike of the out-crop, as determined by the work on it, is about N. 62° W., with a slope to the north-eastward, but I am uncertain of the angle of inclination.

About 300 paces N. 20° E. from this, on the north side of the brook, a horizontal gallery was opened many years ago (the colliery was visited by me when it was in work in 1841) by the late Mr. Alex. Fraser, in a seam of excellent coal from four and a half to five feet thick. The mouth of the

ser's five

ctory evidence ond the direct at with a very a still keep on ng the southlasgow. The orth-west limit aticlinal form, site, we have ew Campbell. three feet of one; the dip, $E. < 10^\circ$.

t that I have s in the same on the other are met with al coal beds The ground, ctions, while ed by minor ms with one

where it was the coal was f the ground

	Ft.	In.
of well-	5	0
eather,	1	6
	7	0
• • • • • •	0	в
	14	0

it, is about rtain of the

he brook, a s visited by n a seam of outh of the

gallery is about fifteen feet over the brook and immediately under the south side of the telegraph road. The gallery in its general course is about N. 82° W., and it extends about 120 paces under ground, with a sudden turn southward about thirty paces in. The dip is northward, but as the natural out-crop on the face of the bank presents an arch, first rising southward towards the road and then falling again beyond to the level of the brook farther down, it is evident that the horizontal gallery would turn at some uncertain distance beyond the extent to which it has been carried, and come out again to the crop in the bank at the same height of fifteen feet above the brook, shewing by this a fold over the axis of an anticlinal small anticlinal form or roll in the strata. On the south side of the brook, nearly opposite to this point, a slope sinks southward in what is supposed to be the same seam, and a rise in this on the south side of a synclinal might be expected to bring the seam into junction with that worked by Mr. Alex. McKay; but a fault appears to run between the two positions on or near the axis Fault. of the synclinal and renders the identification less certain. According to Mr. Poole, however, a calcareous underclay of twenty-two inches supports Calcareous underclay the Fraser coal, " and further assimilates the two seams.

Immediately east of the mouth of Fraser's gallery a fault occurs, and Fraser's fault vertical strata met with by Mr. George McKay, in a pit sunk about 135 paces southward, shew the bearing of the fault to be about S. 16° E. About 140 paces castward of this fault, and on the south side of Potter's Brook, Mr. Lawson has sunk a slope for the Pictou Mining Company in Lawson's coal a coal seam of which the following is a section :---

Connel and must be attached a	Ft.	in.	
Cannel coal, varying in thickness from three to nine inches	0	6	
Mineral charcoal mixed with coal Good bituminous coal, of which from four to six inches at the bottom appears			
to be of a friable character	3	0	
	3	8	

The bearing of the slope is S. 26° E., with an inclination of 20° for twenty cet; of 85° for eighty feet; of 20° for thirty-five feet, with a sudden diminution to 16° at the bottom, where a disturbance occurs running N. 52° W. Small nult. This disturbance cannot, however, be a great one, as it produces little displacement at the out-crop of the seam; but at some distance farther to the deep of the seam (supposed to be about seventy paces from the mouth of the slope) a much more important dislocation probably occurs. Its position A larger nult. is inferred from the presence of about thirty feet of vertical sandstone about nine chains to the eastward of the slope, and a coal seam two and a-half feet thick, in a vertical attitude, about fifteen chains beyond; the

* Transactions of the Nova Scotlan Institute of Natural Science for 1863, p. 38.

bearing these would give to the fault is about S. 72° W. What displacement this fault produces has not been ascertained, but a subordinate one appears to run parallel with it about eighty-five paces north of it, the bearing of which would bring it about twenty or thirty paces behind the mouth of Lawson's slope. Entangled with these disturbances there appear to be two ten-inch seams of coal and several very small ones, in addition to the one of two and a-half feet just mentioned, the whole of which are supposed to be beneath the seam of Lawson's slope, and with it to lie in a narrow synclinal form north of the more important of the parallel faults.

Still another fault.

Ten-inch coal seams.

Comparison of coal scams.

Although the unknown amount of displacement produced by the fault at the mouth of Fraser's gallery prevents the stratigraphical relation of Fraser's and Lawson's seams from being accurately established, yet the character of the fuel in them has induced a comparison of the former with the George McKay seam and of the latter with the Mill-race seam. At any rate, it is but reasonable to suppose that these seams, with the rest of the Marsh-pit group, after cropping out on the north rise of the Middle synclinal, would, with the remainder of the measures, turn over to a northward dip and be found somewhere in connection with the synclinal of this part of Potter's Brook.

r

20 00

p

r

b

b

5

W

b

f

8

a

East river pit.

Eight-feet conl seam.

Fault

North fault.

About thirty chains from the telegraph road, on the old straight road leading to the Scotch church in New Glasgow, a pit has been sunk on the East River area, close by its northern boundary. According to information given me, it panetrates fourteen feet of drift, then fourteen feet of rock, the character of which I could not ascertain, and finally intersects a coal seam eight feet thick. At the bottom of the pit a slope was sunk for fourteen feet in the coal, at an angle of 60° in a bearing about south, to a face of sandstone cutting off the coal. The bearing of this dislocation I was not so fortunate as to learn; but a fault, of which Mr. Hartley has detected the presence on the west side of the East River, will run a little south of this, if it be not the same one. If Lawson's and Frasor's seams may be compared with the Mill-race Comparison and the George Michay with MeBean's McBean eight-feet seam. and the George McKay seams, this one may be compared with the

The steepness of the seam here is no doubt due to the proximity of the great North fault, which passes about 120 paces behind it; but, after proceeding in this attitude for some distance westward, the strike of the measures appears to turn more south, while their slope diminishes. At a distance of about 700 paces from the pit, along the road near which it is situated, there is a descent in the surface, which runs about S. 30° W., and constitutes the north flank of a small but well marked ridge, which crosses the St. Mary's and telegraph roads just at their junction, and termi-

nates near the establishment of the Crown Coal, Brick and Pottery Company. The higher part of the ridge is composed of a brownish-drab sandstone sandstone of considerable thickness. This probably underlies the East ^{ridge.} River eight-feet seam, but at what vertical distance is uncertain.

At the Pottery works a pit was sunk to a three-feet seam of remarkably good coal by Mr. Jos. Richardson, and is hence called the Richardson seam, the measures intersected in the pit being as follows, with a dip of S. 57° E., $< 19\frac{1}{2}^{\circ}$.

	Ft. 1		
Drift			
Grey argillaceous sandstone, gradually crumbling in the weather	24	0	
Coal-The Richardson seam, of remarkable good quality	3	0	
Grayish-drab freelay, with abundance of Stigmaria	3	0	
Light yellowish-drab fireclay	11	0	
	57	0	

These measures would underlie the mass of sandstone forming the ridge, and the out-crop of the coal scam would follow the foot of the rising ground up to the great North fault; where it crosses the road to the Scotch church there is a red ferruginous spring to mark its probable position; but in its south-westward course, the scam will probably be interrupted by a dislocation of which there is evidence at no great distance beyond the Pottery. The excellent quality of this coal gives it a resem- Comparison of blance to that of a bed two and that feet thick, which, as will be seen by Section 7, is about eighty feet beneath McBean's eight-feet seam.

At Chisholm's mill-pond, on Potter's Brook, about thirty chains southward of the Pottery pit, an excellent seam of coal, said to be well suited for blacksmiths' purposes, and reported to have a thickness of three feet, was formerly worked by the Rev. Mr. Stewart, and is hence called the Stewart seam. The measures associated with it, as near as I could ascertain, are as follows, in descending order:

	Ft.	In.	Ft.	In.
Black carbonaceous shale			10	· 0
Coal The Stewart seam			3	0 Stewart's seam.
Gray underclay	3	0		Stowarts seam.
Measures concealed, but probably black carbonaceous or argil-				
laceous shale				
Gray sandstone, weathering drab	5	0		
-	•	-	128	0
Coal and black argillaceous shale			0	1. Small coal
Gray soft fireclay	1	6		seam.
Gray hard fireclay with indications of Stigmaria		6		
Grayish-drab standstone	2	0		
Gray argillo-arenaceous shale	1	Ó		
Grayish-drab sandstone	4	0		

What displaceubordinate one rth of it, the es behind the rbances there small ones, in , the whole of be, and with it of the parallel

I by the fault cal relation of shed, yet the c former with ce scam. At ith the rest of f the Middle rn over to a the synclinal

old straight it has been a boundary. feet of drift, d not ascerthe bottom an angle of off the coal. earn; but a west side of the same one. the Mill-race od with the

proximity of ind it; but, l, the strike diminishes. near which bout S. 30° idge, which , and termi-

	Ft.	In.	Fį.	In.	
Gray arenaceous shale	0	6			
Blackish argillaceous shale	ŏ				
Grav fager andeters	v	0			
Gray flaggy sandstone	36	0			
Black carbonaceous and argillaceous shale, only partially seen	50	0			
	-	-	99	0	
CoalCannel			0	11	*
Gray fireclay	3	0		••	
Black carbonaceous shale, only partially seen	10.				
Gravish dash and datas	100	U			
Grayish-drab sandstone	25	0			
			133	0	
			374	- 4	

The sandstone at the base of the preceding section is seen on the west

side of the New Glasgow road, at the bridge over Potter's Brook; and

proceeding down the brook from this, the cliff on the right bank gives a

continuous descending section, in which nothing is met with but black

direct breadth of them in the bearing N. 80° W. which is at right angles to

the strike, is computed to be very nearly 475 paces, with angles of inclina-

tion varying from 33° to 47°. This would give a thickness of about 700

feet, and if to this be added 500 feet for what may be concealed to the

middle of the river, the distance being fifteen chains and the supposed

These have been carefully examined by Mr. Hartley, and the

th ru M of

be

it on fo:

88

se

an

th

thi

the

th

pa

11

Po

pre

the

cro

Mi

of

in i

the

Mil

fee

dis

in a

sur.

pre

mat

blac

brid

Ger

cros

the

for :

1

Small coai seam.

Black shales.

shales.

Chisholm's mill-pond.

Arenaceous strata.

Bridge fault.

inclination 30°, the thickness would not be less than 1200 feet. The strike of the Stewart coal seam across Chisholm's mill-pond and in the two or three crop-pits on the north side of it, is about N. 18º W., with an inclination to the eastward of about 30°; but a search for the seam in this direction, by trial-pits approaching the Pottery, has proved unsuccessful. In a cliff on the right bank of the East River, above the railway bridge, there is a considerable exposure of strata, which very probably underlie the seam at a considerable depth. About a quarter of a mile above the bridge, black shales, which are a part of the strata exposed, dip N. 40° E. < 23°-25°, and this dip is preserved on the strike for 300 paces; but approaching within 200 paces of the lower end of the bridge, the strata suddenly becoming arenaceous, plunge with a dip of N. 5° W. < 43°-45°, maintained for 150 paces measured directly across the strike, while close by the extremity of the bridge there appears to be a dislocation. This displacement, which may be called the Bridge fault, would seem to run a little south of the Pottery pit on the Richardson seam, and the sudden bend in the measures would carry the Stewart seam considerably out of its course to the westward, and thus, aided by the break, which is probably a downthrow on the north side, would bring it much nearer the river.

Southward from Chisholm's pond the measures appear gradually to assume a more westerly bearing, the strike becoming S. 20° W., and at

n on the west Brook; and bank gives a th but black tley, and the ight angles to les of inclinaof about 700 ealed to the he supposed et.

-pond and in N. 18º W., for the seam oved unsucthe railway ery probably er of a mile ta exposed. e strike for · end of the with a dip of ectly across ppears to be Bridge fault, rdson seam. t seam conthe break. ng it much

radually to W., and at

the distance of between 300 and 400 paces from the pond they are interrupted by another dislocation. The evidences of this were observed by Mr. Hartley on the right and left banks of Potter's Brook, about a quarter of a mile below the New Glasgow road, where the dip of the black shales becomes S. 5° E. < 60°. The course of this fault seems to be about west ; it is a downthrow on the south side, supposed to be of about 200 feet, and on this side of it the black shales turn south-eastward and gradually conform with the arrangement which they present on McLellan's Brook.

The great mass of black shales which immediately succeeds the band of sandstone on the west side of the New Glasgow road at Potter's Brook seems to indicate that we have here the base of the arenaceous measures and the summit of the black shales, and the position and arrangement of Summit of the mass render it probable that it is to be considered an addition to the thickness which Mr. Hartley has found to exist at the highest horizon in them on the west side of the East River, less the 200 feet repeated in the Potter's-brook fault. Their volume over the Main coal seam (more particularly described in Mr. Hartley's Report,) is, according to him, 1128 feet. If to this we add the 1000 feet occurring on and near Thickness of back shales. Potter's Brook, we have a thickness of 2128 feet.

It has already been stated that McLellan's Brook, below Black's mill-site, presents a great body of these black shales, and on the East River, above the mouth of this brook, there are farther exposures, reaching to the outcrop of the Main seam, where a slope has been opened on it by the Pictou Mining Company. The whole will give to the series a transverse breadth of a little more than a mile and a quarter, with a north-eastward dip varying in inclination from 8° to 24°. Such a computation as can be made from these elements would assign to the black shales on the west side of the Mill-road fault, at Black's mill-site, a volume of 1740 feet. As this is 388 feet less than the total thickness stated above, it would follow that the Break in Mill-road fault. displacement produced by the Mill-road fault would equal this, with as much in addition as the base of the arenaceous measures may be underneath the surface on the east side of the fault at that spct. As already stated, the precise course of this fault northward from Black's mill-site remains a matter of uncertainty; and whether it is deflected so far as to run for the Bearing of Mill-road fault. black shales at Potter's Brook and come to the East River near the railway bridge must continue a subject for future investigation.

The out-crop of the Main seam, upon which the coal works of the Main seam. General Mining Association are situated on the west side of the East River, crosses the New Glasgow road about a quarter of a mile above the turn to the Albion mines, and the slope of the Pictou Mining Company, which for the present is abandoned, is seen about 120 paces east of the road. Reference to As a detailed description of this seam, as observed by Mr. Hartley on the Mr. Hart

Strike of Main seam.

west side of the river, was necessarily to be a part of his Report, it was left to him to follow the investigation of it and the seams and ground associated with it to the eastward. I shall therefore refer to him for what is to be said of it and of a shaft sunk to it on Grant's farm, further to the eastward. The strike of the seam from the Albion mines to the slope is about S. 70° E. (or S. 47° E. Mag.), the dip at the mouth of the slope being N. 20° E. (or N. 43° E. Mag.) < $19\frac{1}{2}^{\circ}$; but here the out-crop turns a little more southward, and a trial-pit has been sunk on it a quarter of a mile farther, in the bearing S. 45° E., thirteen chains beyond which it will come upon a fault, the course of which, as ascertained by Mr. Hartley on the west side of the river, is almost exactly east. About thirteen chains on the course of this fault a coal seam occurs on the south side of it, on the land of Mr. Donald McLeod. The following is a section of the seam, as given to me by Mr. Lawther, who sunk the trial-pit :--

ł

H b d

McLeod seam.

South fault.

			. <i>1</i> n.	
•	Coarse coal	2	6	
	Coaly shale in very thin layers	3	0	
	Good coal, or the best part of the seam	2	6	
			-	
	2	8	0	

The crop has been traced a distance of about 190 paces, and the dip of the strata is about N. 76° E. $< 19^{\circ}$, black shale being above the coal seam, and sandstone supporting the underclay beneath. If this were the Main seam the displacement of the fault would be an upthrow of 286 feet on the south side; but the character of the seam is more like some of those lower down, and the upthrow, therefore, is probably much greater.

This is the only coal seam I could hear of that has been struck on the south side of the fault above mentioned. Between the trial-pit on the coal, however, and the great South upthrow, which appears to pass a little south of the house of Mr. Neil McKay, there is a space of a mile in breadth. The strata striking south would run across this nearly at right angles to the direction of the South fault. If the coal seams reach so far it is probable that they may be deflected somewhat to the west on approaching the upthrow; but as already stated, it is not impossible that a southern portion of the space may be occupied by rocks of the Millstone Grit series, brought into place by a fault subordinate to the great one. I have no facts, however, on the east side of the East River, to shew how much this may be.

About 200 paces less than a mile from the run of the coal seam on Donald McLeod's land, and at right angles to the strike, a pit has been sunk for water on the land of Mr. William McLeod. The pit is sixty-three feet deep; no water was obtained, and judging by the *debris* lying about the mouth of the pit, it penetrates nothing but black shale. A lump of asphaltum is said to have been obtained at the depth of twenty-five feet,

Black shales.

Report, it was ns and ground efer to him for farm, further to nes to the slope' uth of the slope re the out-crop on it a quarter s beyond which by Mr. Hartley thirteen chains ide of it, on the of the seam, as

	Ft.	In.	
••••	2	6	
	3	0	
•••	2	6	
•	8	0	

, and the dip of above the coal If this were pthrow of 286 re like some of much greater.

a struck on the pit on the coal, ss a little south ile in breadth. it angles to the. is probable that e upthrow ; but on of the space ight into place owever, on the

e coal seam on a pit has been it is sixty-three ris lying about . A lump of wenty-five feet,

but I presume it may have been oil shale, or highly carbonaceous shale. The position of the excavation is on the road which crosses McGregor's Mountain, and it is about 800 paces north of the South fault.

About 1400 paces still farther east, but, as is supposed, on the east Three-feet coal side of the Mill-road fault, there is an old gallery or level on a seam of coal Fulling-mill. said to be three feet thick, over which rises a considerable thickness of black shale. The mouth of the level is seen at a great bend of McLellan's Brook, about 240 paces above the Fulling-mill bridge, and a little over 300 paces north of the South fault. The dip of the strata appears to N. 54° E. < 18°.

About 300 paces farther up the bend of McLellan's Brook, but not more than 300 paces on the road which runs southward from the Fulling-mill bridge, there is an exposure on the right bank of the brook, which would be on the east side of the Mill-road fault, and on the south side of the Fulling-mill fault, but it is uncertain to what division it may belong. The Section of measures near Debase of it reaches to within fifty paces of the Devonian rocks brought up vontag focks. by the great South fault. The following is a section of the strata in descending of John-

Gunamich dach anna 1 1 1 1 1 1 1 1 1	Ft.	ln,
Greenish-drab arenaceous shale interstratified with layers of		
greenish gray sandstone	22	0
Black argillaceous shale with thin layers of sandstone	2	6
Greenish-drab sandstone	0	6
Black argillaceous shale	15	0
Gray shaly sandstone	5	0
Greenish gray conglomerate with siliceous pebbles of various		,
sizes up to an inch in dlameter, in an arenaceous matrix	1	6
Black shale	1	0
Greenish-gray conglomerate as before, with some sandstone	6	0
Dark gray shaly sandstone	10	0
Greenish-gray conglomerate as before.	2	0
Greenish-drab Fandstone	1	0
Black shale	3	0
Greenish-drab sandstone	0	6
Black fisky argillaceous shale weathering to a light gray clay	ő	6
Greenish-gray sandstone with indications of Stigmaria.	- 0	6
Greenish-gray congiomerate, as before	õ	3
Grayish-drab sandstone	3	0
Coal	0	-
Greenish-drab sandstone with uncertain indications of Stigmaria.	v	6‡
with greenish-gray conglomerate at the hottom	2	6
Black argillaceous shale with much iron pyrites	2	6
Greenish sandstone, mottled with red, probably from weathering, Reddish sandstone, in some parts approaching to a drab; the red-	15	0
dish colour is perhaps due to weathering	20	0
	114	31

Conglomerates

Small coal seam

Red sandstone

The colour and character of some of the strata of this section induce the supposition that the mass may belong to a lower horizon than the neighbouring strata on the south side of the Fulling-mill fault, though still to be classe t with the Productive measures; and it may have been brought into the position which it occupies by some entanglement with the South ' upthrow fault.

No strata known of a certainty to belong to a lower subdivision of the Carboniferous group than the Productive measures have been as yet observed along the South fault, between these and the Devonian series, though it is supposed that some red rocks which Mr. Hartley has noticed on the west side of the East River may possibly be such. It is to be remarked, however, that these red rocks appear to have the same eastward dip as the undoubted Productive measures above them, in so far as the McLeod coal seam may be taken as guide; and they may represent a deeper portion of the Productive measures than seen elsewhere in this coal field, with the exception of the New Glasgow conglomerate.

No rocks having the typical character of this conglomerate appear to have been brought to the surface by either the South or the East fault, or by Mr. Hartley's West fault. This does not, however, disprove their possible presence beneath the whole of the Productive area abutting against these faults and constituting the base of Dr. Dawson's Middle Coal formation, as inferred by Mr. Hartley. E

€0

of

an

de it i

the

This inference seems to be supported by the presence, immediately on the summit of the conglomerate, of the coal seam worked by Mr. William Fraser (Moose) for the burning of his limestone, and another said to overlie it; and although the occurrence of these is not strengthened by the known existence of any of the larger workable coal seams in the Pictou synclinal, the deposits of which have yet to be examined by the officers of the Survey, it would not be surprising to find, in a country apparently so broken by great dislocations, that the absence of the larger seams may be due to a structure resulting from some of these faults, of as important a character as those affecting the productive part of the field above New Glasgow.

Total thickness of Carboniferous rocks. The total thickness of the Carboniferous rocks of Nova Scotia, as measured by myself at the Joggins in 1843 is about 14,700 feet. The Pictou series, in so far as our examinations have gone on the present occasion, is in ascending order as follows:

Millstone Gritrocks, according to Mr. Hartley's Section 1, without any allowance for the East River series of Section 2, which	Ft.	Ft.
May be an addition wholly or in part New Glasgow conglomerate, as measured on the east side of the	•	3773
East River		1600

Red rocks, west of East River.

New Glasgow conglomerate,

Coal seams above conglomerate.

is section induce horizon than the hoult, though still we been brought with the South

abdivision of the re been as yet Devonian series, y has noticed on to be remarked, tward dip as the he McLeod coal deeper portion coal field, with

erate appear to the East fault, disprove their area abutting awson's Middle

immediately on by Mr. William mother said to agthened by the s in the Pictou y the officers of y apparently so seams may be as important a eld above New

va Scotia, as 00 feet. The on the present

Ft. Ft.

3773

1600


Productive coal measures: Measures on the west side of the East River, accor Mr. Hartley's Section 4	rding to	Ft.	Ft.
Mr. Hartley's Section 4	• • • • • • •	2453	
Black shales above Mr. Hartley's Section 4 Arenaceous measures of this Report.	Ft. 1000		
Section 3, Division C			'
Section 1, Division A			
	2114		
		3114	
			5567

10840

When it is considered that in the sections above given on both sides of the East River we do not in any case, with the exception of the New Glasgow conglomerate, suppose that we have attained either the bottom or the top of the series to which it belongs, and that the subdivisions at the summit and at the base of the whole Carboniferous group are wanting, though deposits belonging to them are not far removed from the district examined, it seems probable that the volume assigned to the Carboniferous rocks at the Joggins will be fully maintained in the Pictou region.

I have the honour to be, Sir, Your most obedient servant,

W. E. LOGAN.



REPORT

OF MR. EDWARD HARTLEY, F.G.S.,

ADDRESSED TO

SIR WILLIAM E. LOGAN, F.R.S., F.G.S.,

4

DIRECTOR OF THE GEOLOGICAL SURVEY.

MONTREAL, 30th November, 1869.

SIR,-In accordance with your instructions of July, 1868, I devoted the remainder of the season of that year to the exploration of that portion of the coal field of Pictou, Province of Nova Scotia, which lies to the west of the East River, and now have the honour to present to you the following Report. Having been made aware that my investigations were to be more especially devoted to the productive portion of the measures, no detailed examination of the older and outlying rocks has been made, except in so far as seemed necessary for the proper definition of the limits of the productive coal area. My description of such rocks will, therefore, be somewhat incomplete. The presence of numerous faults or dislocations of strata, throughout this region, combined with the fact that it is covered with an unusual quantity of drift, renders accuracy in the preparation of sections and in the mapping of the outcrops of coal seams, a difficult task, and in many places the facts which it has been possible to obtain, will only enable me to show the general structure.

In the preparation of this Report, and of materials for a map, I have been greatly assisted by the records of various mining companies and of individuals owning or working the coal areas of this section, also by private and public railway surveys, land surveys, and in the case of working collieries, by such underground plans as I have been able to procure.

I would here acknowledge the many courtesies received by me from Acknowledge those whom I have met in the course of my examinations. In all cases tance, the fullest information has been granted, for which my sincere thanks

are due and I would especially acknowledge my obligations to the following gentlemen, for the information they have so freely given me:

Mr. H. Crosskill, Assistant Provincial Secretary; Mr. Avard Longley, Chief Commissioner of Railways of the Province; Mr. J. Rutherford, M.E., Provincial Inspector of Mines; Mr. W. A. Hendry, Deputy Commissioner of Crown Lands; Mr. James Hudson, M.E., Chief Manager General Mining Association of London; Mr. Jesse Hoyt, General Agent of the Acadia Coal Company of New York, U. S.; Mr. James Dunn, General Agent of the Intercolonial Company of Montreal; Mr. Truman French, Agent of the Nova Scotia Coal Company; Mr. J. P. Lawson, Mining Engineer, New Glasgow; Mr. J. B. Moore, Contractor for the Intercolonial Coal Company's railway; Messrs. Hanning, Civil Engineers, in charge of the construction of the same railway; Mr. William Barnes, Mining Engineer of Halifax; Mr. R. G. Haliburton, Col. R. B. Sinclair, Mr. L. R. Kirby, of Halifax; Mr. Daniels, of Pictou Mining Company; Mr. J. Weir, of Pine-tree Brook.

ć

a

b

r h

l

C

to

0

st

d

W

 \mathbf{fr}

op

be

by

wi

of

a 1

Especial attention is called to the kindness of Messrs. Hudson, Hoyt and Dunn. At the Albion mines I have not only had Mr. Hudson's permission to examine and copy many valuable records and drawings, but he has presented the Survey with complete copies of his extensive underground plans, copies of drawings and specifications of machinery, and of private surveys made for the General Mining Association. By his permission, most satisfactory information was given me in my examination of the machinery by Mr. Thomas Blenkinsop, engineer, and of the underground work by Mr. William Hall, underviewer, and both of these gentlemen I would especially compliment on their admirable management of Mr. Thomas Rutledge, of the same company, we are indebted for the admirable set of drawings presented by Mr. Hudson.

At the Acadia cc^{''}eries also, I have been allowed by Mr. Hoyt full access to the company's records and plans, and am indebted to him for the aid of men, and for much verbal information useful in my survey. Information concerning machinery and underground work, has been freely supplied by Mr. William Blacker, general overman, as also much information of a general character. I would also acknowledge courtesies of a general character received from Mr. J. W. Clendenning of New York, President of the Acadia Coal Company, who was kind enough to allow me office room in the company's building. In the examination of the Intercolonial Company's works and area, I have been materially aided by the courtesy of Mr. Dunn, who furnished plans, records and information. By his instruction, Mr. James Wilkes, underviewer, and Mr. Joseph

igations to the y given me : Avard Longley, J. Rutherford, Deputy Com-Chief Manager General Agent James Dunn, Mr. Truman J. P. Lawson, tor for the Invil Engineers, illiam Barnes, . B. Sinclair, ng Company; is, of Pictou;

srs. Hudson, Mr. Hudson's drawings, but ensive underchinery, and ion. By his examination of the underoth of these management to the skill bted for the

r. Hoyt full him for the vey. Inforbeen freely uch informcourtesies New York, to allow me f the Interded by the nformation. Ir. Joseph Richardson, underground overman, have also given me full information concerning machinery and underground work. I have also been assisted by plans of the railways by Mr. Moore, and a record of pits and borings by Mr. Barnes.

The area examined is included between the East and Middle Rivers of Areaexamined. Pictou, and extends laterally from the Conglomerate ridge, a prolongation of Fraser's Mountain on the north of New Glasgow, to the Fox-brook road between Coal Mines and Hopewell villages. The rocks observed may be included under the following heads:

1. Pre-Carboniferous.

2. Millstone Grit.

3. New Glasgow conglomerate.

4. Productive coal measures.

These rocks I now propose to describe, and will then treat of their distribution in this region.

1. PRE-CARBONIFEROUS.

Pre-carbonife-

Rocks observed

Between the East and Middle Rivers, on the northern ridge, there appears a series of metamorphic rocks, unconformable to the overlying Carboniferous, consisting of quartzites, felsites, altered slates, and conglomerates, in which I could find no distinguishing fossils. This series has Dr. J. W. Dawhowever been observed by Dr. J. W. Dawson, and in his *Acadian* son. *Geology* he states that they are "probably of Devonian age." *

Some of these masses are quartzites, extremely tough and compact, of Quartzites. colours varying from dark sap-green to blackish-green, and weathering to a rust-brown. Others are quartzites of similar colours, weather opaque yellowish-white, and appear quite free from iron; while others still are of a dark olive-green, and weather to a very dark blackish-brown.

Felsites varying from pistachio-green to olive-green, and weathering Felsites. deeply to a rust-brown, are also found. These appear to be brecciated wherever met with, and although compact are always much shattered.

• A large portion of the rocks consist of altered slates, ranging in colour Altered slates. from dark olive-green to dull greenish-grey, and weathering from an opaque white to a rust-brown. It is difficult, in many cases, to distinguish between the slates and quartzites; in fact they seem to pass into each other by imperceptible gradations.

Two descriptions of conglomerate, and possibly a third, are associated Conglomerates. with the series. The first is one in which both cement and pebbles are of a greenish-gray colour, and so nearly alike in hardness that in breaking a mass the pebbles and matrix are fractured evenly across. This rock is

· Acadian Geology, p. 319 of second edition.

th

n

tl

g

g

o b

u

C

N

a

u M

80

ť

1

v

d

8

ŀ

o d

ť

0

i

extremely hard and tough, and appears to pass into quartizte by a gradual diminution of the pebbles, which are themselves quartize of a slightly lighter tinge than that of the silicious cement. The second conglemerate is seen but in one locality, on McCulloch's Brook, where it forms a bed of some twenty feet in thickness, but it is so much injured by weathering that scarcely more can be said of it than that some of the pebbles are of a vermillion red jasper, with a cement weathering to a bright brick-red.

Limestone of Waters's quarry

But one band of limestone of this series has come under my observation. This is seen at Waters's limestone quarry, at the end of the Smoky-town road, where it appears to be about twenty feet in thickness, included within quartzites and altered slates. This limestone is of excellent quality, and is of a white or bluish-white color, with a tinge of ochre-yellow in the cracks; it weathers to a dead white with a porcellanous lustre, the edges of weathered specimens showing some thin lamine in relief, giving a surface resembling that of an oyster-shell.

Devonian ridge.

These rocks form a ridge on the north of that portion of the coal field which has been examined, and going west are first met with about a mile from New Glasgow bridge, on a considerable rise of ground known as Waters's Hill, and thence scattered exposures and the general character of the ground indicate their presence on this hill as far west as the Intercolonial Company's railway. Waters's limestone quarry is on the summit of this hill, and besides the limestone the green felsites are well exposed. The dip appears to be S. 17° W.* <40° but the measures are disturbed by a fault. In the railway cutting at the west end of the hill good exposures are met with of the quartzites and greenish conglomerate, with a general westerly dip at high angles, but the true stratification is rendered very obscure by numerous dislocations and irregular cleavages throughout the whole mass. From the railway bridge over Waters's Brook the altered slates and conglomerates are well exposed in the cliffs forming the banks of McCulloch's Brook all the way down to its junction with the Middle River. Here, with a direct breadth of about one-third of a mile northward from the junction, and bounded on each side by faults separating them from the newer strata, the rocks of this series cross the Middle River, on the left bank of which they form a low ridge, and on the millpond of the axe factory in that neighborhood occur the most western exposures that have been examined.

Millstone Grit.

2. MILLSTONE GRIT.

From widely extended examinations of the Carboniferous rocks of this Province, Dr. J. W. Dawson, in his Acadian Geology, has subdivided

[•] The bearings in this Report are astronomical, the variation for magnetic north being 23° 15' W. See note p. 6.

by a gradual of a slightly conglomerate t forms a bed by weathering bebbles are of brick-red. y observation. Smoky-town ness, included ellent quality, hre-yellow in us lustre, the næ ia relief,

the coal field about a mile Ld known as ral character as the Intern the summit well exposed. disturbed by od exposures ith a general ndered very roughout the . k the altered g the banks the Middle mile norths separating the Middle on the millaost western

rocks of this s subdivided

tic north being

this system in Nova Scotia, into five " subordinate groups or formations," as follows, in descending order :*

"1. The Upper Coal formation, containing coal-formation plants but Dr. Dawson's classification of not productive coals.

Carboniferous rocks.

"2. The Middle Coal formation, or coal formation proper, containing the productive coal-beds,

"8. The Millstone-grit Series, represented in Nova Scotia by red and gray sandstones, shales and conglomerates, with a few fossil plants and thin coal seams, not productive.

"4. The Carboniferous Limestone, with the associated sandstones, marls, gypsums, etc., and holding marine fossils recognised by all palæontologists who have examined them as Carboniferous.

"5. The Lower Coal measures, holding some, but not all, of the fossils of the Middle Coal formation, and thin coals, not productive, but differing both in flora and fauna from the Upper Devonian, which they overlie unconformably."

Provisionally adopting the above nomenclature, it would appear that the Subdivisions Carboniferous rocks which I have here met with, are all referable to the Middle Coal formation and the Millstone Grit. Subdivisions 1, 4, and 5, are wanting throughout the region examined, and in some places the unconformable Devonian rocks appear to encreach on the base of the Middle Coal formation without the presence even of the Millstone Grit.

The Millstone Grit is here represented by a considerable mass of red, green and gray sandstones and arenaceous shales with mottled sandstones, conglomerates of limestones more or less pure, and of coarse and fine conglemerates, the whole manifestly underlying the Middle or Productive ceal formation. This will be best described by two sections of strata belonging to the series, which, as now given, are to be considered as representing the larger rock masses rather than the detailed strata of this subdivision ; but as the Productive coal measures, where their limits are accurately known, always Faults. seem to be separated from this series by faults, while in some places at least, the subdivisions are unconformable with one another, it would not only be impossible to give a section graduating upward into the Productive measures, but it would also be imprudent to hazard an opinion as to the exact horizon which the sections occupy in the Millstone Grit.

The first of these sections occurs on McLeod's Brook, lying to the west of the coal field, and affords a fair representation of a considerable portion of these rocks; but as the exposures, though frequent, are not continuous, it is to be regarded only as an approximation. The strata are given in . descending order.

· Acad. Geol., second edit. p. 129 et seq.

Red, green and gray sandstones limestones and

SECTION 1.

1. Reddish.man bit	
bands of about an inch in thickness are a grean conglomerate wi	Fee
UDATIZITA neblina	
J. Ureenish-dwab and det	
Theudishehrown and the set is a set is	
of blottley indian-red and links and	904
predominating colour to the states tinged with prown the	
only from a quarter to a base the series perions being usual	
a greenish tinge This man and sometimes assuming	*
two feet thick, entirely of red sandstone.	D
 Red fine grained flaggy sandstones, interstratified with occasional thir bands of fine conglomerate. The mass is nextly 	100
bands of fine conglomerate. The mass is partly concealed	1
 Greenish-drab red-weathering sandstones, holding thin bands of a greenish congiomerate, with pebbles of quartitie up to an individual of a greenish 	600
The sandstones enerty to the inch in diameter	
three inches in at	
o. Drick-red shaly sandstones	50
Gark bade	00
J. Reddish-hrown fine must be	420
U UDOCOIAte-haowa a- 11	460
the prownighted assess t	100
A Drownish red come d	45
 Red coarse conglomerates weathering dark chocolate-brown, holding quart- zite pebbles up to six inches in diameter and court. 	40
zite pebles up to six inches in diameter, and containing lentionar masses of coarse greenish-drab rusty-meating	
masses of coarse greenish-drab rnsty-weathering sandstone	
 Greenish-drab cost se conglomerates, alternating with coarse greenish-drab cost se conglomerates, alternating with coarse greenish-drab flaggy sandstones (tile-stones) in beds of form a second second	20
thick holding man is a set of the a guarter to half an inch	
10. Coarse conglomerates mill and black plant casts in the partings.	13
composed entirely of a since an inch and a half in diameter	13
STOULOBTERDOCOULOUT AND BILLETED SISTE IN & CORPORT	
16. Red sandatones verying in a state of a green or greenish-drab colour	140
rule they are fine gently a chocolate orown to indian-red; as a	
around which for about the show many caroonized plant casts.	
stone is changed to a tight a track of an inch, the colour of the sand-	
peroxyd of iron	
17. Coarse conglomerates of a rust-brown colour, tinged with green ; they have a silico-ferruginous cement, and hold pablies down of the bar a	00
silico-ferruginous cement, and hold pebbles of green and black quartz- ite, altered slate, and a few yermilion red in the state of green and black quartz-	
ite, altered slate, and a few vermillion-red jasper pebbles; quartz- and slate pebbles reach eighteen inches in discuss reacting and slate pebbles reach eighteen inches in discuss reacting and slate pebbles reach eighteen inches in discuss reacting and slate pebbles reach eighteen inches in discuss reacting and slate pebbles reach eighteen inches in discuss reacting and slate pebbles reach eighteen inches in discuss reacting and slate pebbles reach eighteen inches in discuss reacting and slate pebbles reach eighteen inches in discuss reacting and slate pebbles reach eighteen inches in discuss reacting and slate pebbles reach eighteen inches in discuss reacting and slate pebbles reach eighteen inches in discuss reacting and slate pebbles reach eighteen inches reacting and slate pebbles reach eighteen inches reacting and slate pebbles reach eighteen inches reacting and slate pebbles reacting and slate pebbles reach eighteen inches reacting and slate pebbles reach eighteen reacting and slate pebbles reacti	
and slate pebbles reach eighteen inches in diameter and predominate; they have imperfect clearage with the bedden and predominate;	
they have imperfect cleavage with the bedding. The whole are deeply weathered to a rust-red, and north arrows are deeply	
	20
	_
371	13

The second section is seen well exposed on the East River, between the Culton farm and the bend of the river above McKay's Brook, south of the Albion mines. It is also in descending order.

REPORT OF MR. EDWARD HARTLEY.

SECTION 2.

MEASURES ON EAST RIVER ABOVE THE ALBION MINES.

Moasures, East Albion mines. Feet. 1. Gray greenish-drab and Indian-red fine grained sandstones, interstratified in beds of from one to three feet in thickness..... 100 2. Indian-red compact sandstones, with partings showing many small scales of mica. The rock weathers greenish and is much split with cleavage planes..... 170 3. Dark Indian-red arenaceous shale 10 4. Green compact sandstones with micaceous partings, interstratified with several bands of fine grained compact red sandstone 50 5. Indian-red compact and shaly sandstones in alternations..... 140 6. Red highly calcareous sandstones, which in . "athering become mottled with patches of greenish-gray 230 7. Chocolate-brown shaly fine graine ! non-calcat thus sandstones...... 16 8. Red and green sandstones in alter ats heds of from five to eight feet thick . 47 9. Indian-red compact caloareous sang.tones..... 160 10. Red shaly sandstones. This mass contained several patches or lenticular beds of conglomerate with a red argile-calcareous cement holding green quartizte pebbles up to three-quarters of an inch in diameter. The thin shaly beds show ripple-mark..... 25 11. Sap-green very compact and tough fine grained calcareous sandstone 6 12. Green and greenish-gray fine grained compact sandstones, much split with cleavage planes..... 18 13. Red compact sandstone 45 14. Greenish compact sandstone..... 10 15. Red and greenish sandstones in alternating bands..... 40 16. Red fine grained non-calcareous sandstone, with some shaly beds..... 315 17. Whitish-green coarsa sandstones, which at the base become very coarse and pass into a calcareous conglomerate varying from two to six inches in thickness with limestone pebbles up to one-third of an inch In diameter.... 20 1402

The lower portions of the Millstone Grit hold beds of ferruginous limestone, their thickness varying, where examined by me, from five to twenty feet, the general character of which may be exemplified by that of one seen on the East River, just above McKay's Brook. This is a compact white limelimestone of a white colour, mottled with ochre-red argillaceous patches which weather to a deep chocolate-brown.

At McKay's saw-mill, near the New Glasgow and Hopewell road, occur Impure limemasses of an impure limestone of a deep Indian-red colour, weathering chocolate-brown, mottled with patches of a greenish tinge; of a coarse light greenish-drab rusty-weathering sandstone ; and of a peculiar calcareous conglomerate or nodular limestone of a greenish-grey colour, weathering Nodular limebrown, the pebbles or nodules of limestone varying from one eighth to one half of an inch in diameter.

Not far west from New Glasgow there are narrow exposures of strata belonging to this formation, but as these are believed to exhibit a want of

Feel. tions ; some erate with 450 210 broughout. 325 380 rown; the ng usually assuming e inches to 100 ional thin 600 a greenish diameter. of them 50 light and 420 zposed ... 460 nds 100 45 40 g quartinticular 20 lah-drab an inch tings. . 13 lameter, coarse colour 140 d; as a casts, e sandtion of 200 have a uartzartzite inate: leeply 220 3773

RIVER ROAD.

, between Brook,

conformity with the formation which is to follow they will be more particularly alluded to further on. Other exposures occur further to the west on the south flank of Waters's Hill, and on McCulloch's Brook, and it seems probable that these may belong to outlying patches resting on the Devonian series.

These apparently isolated portions seem to dip to the south and southwest, pointing to the Productive coal measures but a short way in front of them, from which, however, they are separated by a great fault, and they may have originally belonged to a continuous mass rising from beneath the

coal measures on the north side of the synclinal in which these are situated. Probably derived from such isolated portions of Millstone Grit are many boulders of mottled-red and green sandstone found in pits and cuttings near the Smoky-town road, and beneath a red drift on the Intercolonial Company's railway, just south of the bridge over Waters's Brook, a conglomerate of this series is met with holding pebbles of greenish quartzite and white quartz. By far the largest area occupied by the rocks of this formation, in so far

Largest area of Millstone Grit. as examined, is bounded on the west by the Middle River, on the south by

Outlying patches.

Fault.

McLeod's Brook

Oliver's mill.

Synclinals.

Rocks of Sectlon 1

Faults.

as McNaughton's mill-pond on the upper part of McCulloch's Brook, and a straight line coinciding with a fault which runs N. 33° W. from the mill-pond through the village of Westville to a point in the neighbourhood of McCulloch's Brook about one half mile from the Middle River. In this area McLeod's Brook, which joins the Middle River nearly half a mile above Alma mills, has a general upward course, somewhat oblique to the strike of the strata, of about S. 20° E. as far as Oliver's mill, a distance of two miles and three quarters, crossing the Gairloch road about a mile short of this measure. The strata between Alma mills and Oliver's

the Fox-brook road and extends eastward to the old Hopewell road as far

mill appear to be arranged in two synclinal forms, a deep one on the north of the Gairloch road bridge, the east and west axis of which would approach the Devonian rocks already described, and a shallow one to the south, the axis of which may be half way to Oliver's mill.

The rocks which have been given in Section 1, form the south rise of the north synchial, where they have a direct transverse breadth of about a mile and a quarter, with angles varying from 20° to 43°, and a portion of these may be repeated in the south synclinal. The strata exposed at Oliver's mill-dam dip S. 57° W. < 86°, and appear to be the vertical measures of a considerable dislocation, and about a quarter of a mile to the south of this mill a great east and west upthrow fault is supposed to run through the country, but south of its position the strata of this formation appear to constitute the subscil for a mile and a half to the Fox-brook road. It is probable that these may be lower than the strata of the McLeod's Brook sec-

REPORT OF MR. EDWARD HARTLEY.

ill be more partirther to the west rook, and it seems ing on the Devo-

south and southt way in front of t fault, and they rom beneath the ese are situated. e Grit are many its and cuttings he Intercolonial rook, a conglomh quartzite and

nation, in so far on the south by vell road as far 's Brook, and a W. from the ighbourhood of ver.

ver nearly half ewhat oblique er's mill, a disroad about a s and Oliver's e on the north ould approach the south, the

south rise of adth of about and a portion a exposed at vertical meae to the south run through on appear to I. It is pros Brook section, but whether they are so or not, Section 2, exposed on the East River from this dislocation to the turn of the river above McKay's Brook may be considered as representing them wholly or in part. The direct breadth of the strata included in this section is about thirty chains in a bearing N. 10° E., with angles of inclination varying from 40° to 60°, the top of the exposed section being at the line of the fault which would cross the Nova Scotia railway about one and a-half miles south of Coal Mines station.

3. NEW GLASGOW CONGLOMERATE.

On the west bank of the East River, at the New Glasgow bridge, New Glasgow there is exposed a series of coarse and fine conglomerates with occasional sandstones of colours varying from Indian-red to chocolate-brown. As a rule the coarser conglomerates are more common at the bottom, the finer at the top; but they both consist of the same materials, with a difference only in the size of the pebbles, which in the finer conglomerates do not exceed a quarter of an inch in diameter.

In the coarser beds however the inclosed masses are of all sizes up to Pebbles from Millstone Grit. three feet in diameter, and they are, with very few exceptions, derived from the rocks of the Millstone Grit, those of red sandstone and red shale predominating, while with them all the green, greenish-drab, chocolate-brown and mottled grey and brownish sandstones, with calcareous conglomerates and nodular and other limestones, have been recognised as constituting the mass. The only other pebbles are a few of quartzite Pebbles from Devonian rocks and conglomerate of the Devonian rocks.

These masses are inclosed in an argillo-arenaceous cement, holding a Calcareous good deal of calcareous matter, which sometimes shews itself as a white crystalline calc-spar holding the pebbles together. The colour of the cement is an Indian-red, and this has served more or less to tinge the whole mass. The sandstones are exemplified by two beds of five feet each, of a shaly character and brick-red colour, which are seen at a distance of seventy and 120 feet respectively from the base of the section ; but thinner lenticular masses and partings of red and dark-brown colours are common.

These rocks are visible along the margin of the river for a distance of Breadth 300 yards, with a direct breadth across the stratification of 610 feet, with Glagow bridge a general dip of N. 10° W. $< 35^{\circ} - 50^{\circ}$, giving a thickness of 450 feet ; but on the opposite side, as you are aware, similar rocks stretch much farther down the river and greatly augment the volume of the formation to which the locality has served to give a name.

Another exposure of these rocks occurs at Alma mills bridge on the Middle River, and the following is a detailed section of them in descending order :

SECTION 3.

n

T m 2 w p G

u w m m ar Е ea it th ra ex ru N wi ly ot an a in rea Ri the wa bet

CONGLOMERATES AT ALMA MILLS BRIDGE, MIDDLE RIVES.

1. Red conglomerates and red shaly sandstones alternating in beds of from two	Feet
to six inches thick; the sandstones vary in colour from Indian-red to chocolate-brown and the matter of the sandstones wary in colour from Indian-red to	
chocolate-brown and the matrix of the	
chocolate-brown, and the matrix of the conglomerates is a calcareo- argillaceous sand containing bodies Willing	
argillaceous sand containing besides Millstone Grit pebbles, many of	
green quartizte and altered green congiomerate	13
2. Measures concealed, probably the same	31
	163
	13
	80
	30
 Red coarse conglomerate with pebbles of various sizes up to two inches in diameter. 	
	3
	39
10. Measures concealed.	37
	72
Look could could be with this lenticular hade and mant	
	13
Conditioner and an instanta (trit pablics mostly of the	
and buildstoned, they have a promisigh-red colores	
	9
and the constant congromerate with nehhing up to about these the	
The Gold of Carcarao - a colla carcont in many t	
	4
	16
	16
	5
	5
	5
	29
	36
the could congromerates, with penpies up to eacht inclusion in	
	193
	183
	34
	23

	24
27. Red shales and red sandstones of a similar character, partially concealed.	21

Measures Alma mills bridge. REPORT OF MR. EDWARD HARTLEY.

65

ills bridge on the them in descend-

TER

	Feet.
ds of from two	,
Indian-red to is a calcareo-	,
is a calcareo-	
bles, many of	•
•••••	13
••••••	37
• • • • • • • • • • • • •	163
••••••	13
accous shales;	
eter	80
planes	30
two inches in	
•••••	3
•••••	39
•••••	37
vonian rocks	
•••••	72
s of a brick-	
s. The fine	13
s. The fine	
ed and dark	
argillaceous	
	9
in diameter,	
ces showing	
•••••	4
•••••	16
•••••	16
•••••	5
•••••	5
•••••	5
••••••	29
a constant da cat	36
ameter (not	100
twenty-six	193
f brownish	
glomerates	283
	34
	23
with one	4J
	24
	21
	41

28. Red coarse conglumerate with pebbles up to two inches and a half i	ER. A
diameter	1
our neu coarse congiomerate.	
of blick-reu and chocolate-brown sandstones in hands of shout a finance	
32. Red coarse conglomerate with nehbles up to six inches in the	
 Measures concealed	50
35. Measures partially concealed, probably red shale	26
· · · · · · · · · · · · · · · · · · ·	22
	1,372

The conglomerates of this section are situated on the north side of the narrow mass of Devonian rocks which has been previously described. The exposures extend from a little above the bridge 580 paces along the margin of the river, nearly at right angles to the strata, which dip S. South dip. 20°-30° E. with an inclination gradually diminishing from 74° to 54° as we approach the Devonian strata. These present themselves within twenty Devonian paces of the highest conglomerate bed, with probably a fault between. Going northward from the bridge, after a concealed interval of somewhat under half a mile, possibly underlaid by Millstone Grit deposits, we meet Millstone Grit. with a similar series of conglomerates, with an opposite dip and more moderate inclination, N. 10° E. $< 5^{\circ}-25^{\circ}$, which has a breadth of nearly a mile, giving a thickness of about 1400 feet. We have thus good evidence of Anticlinal form. an anticlinal form. The north limit of the Devonian rocks bears about N. 61° E., which being oblique to the strike of the conglomerates permits a greater extension eastward of the north than of the south slope of the anticlinal ; and it is questionable whether the north side of the Devonian rocks runs so far in the bearing given as to completely interrupt the summit of the conglome- strike of sum rates on the north side. The strike of the summit, as determined by such exposures as have been met with, would seem to carry it to an uninterrupted junction with the summit of the north-dipping conglomerates of New Glasgow bridge. These rocks would thus appear to be connected with an anticlinal form between a northern synclinal on the one hand, synclinate. lying between New Glasgow and Pictou, and a southern one on the other holding the Productive coal measures. Between the conglomerates and the coal measures, as distributed in this part of the country, there runs a great dislocation gradually cutting off the southern slope of the former in its course towards New Glasgow, where the northern slope alone remains; but on the north side of the dislocation, towards the Middle River, the narrow mass of Devonian rocks is singularly thrust up through peropian the exposed south slope of the conglomerates, without apparently in any thrust ur. way affecting the anticlinal form except as being a protruded mass. .

The New Glasgow conglomerate thus occupies a position intermediate Base of produc-tive measures. between the rocks of the Millstone Grit, of the ruins of which it is made up,

and the Productive coal measures, and may be considered as the base of Dr. Dawson's Middle Coal formation.

In tracing this conglomerate west from New Glasgow to the Middle River, it appears along the northern flank of Waters's Hill to directly overlie the altered Devonian rocks of that locality, and to be partially reduced in thickness by unconformity. As no contacts are seen however this appearance may be produced by a series of dislocations bringing up the lower rocks and obscuring the Millstone Grit, which in other portions of the region intervenes between this series and the New Glasgow conglomerate.

Discordance with Millstone Grit.

But if we have here an evidence of a want of conformity between the Carboniferous and Devonian rocks, nearer New Glasgow there appear to be indications of a discordance between two of the subdivisions of the Carboniferous rocks themselves. On the north side of the old road to Frazer Ogg's quarry, running S. 77° W. from the Hopewell road near New Glasgow bridge, and on a small water-run skirting the base of the escarpment of the New Glasgow conglomerate, there is seen just north of the great fault which has been mentioned above, a short section of the red and greenish sandstones, red shales and nodular limestones of the Millstone Grit series dipping N. 47° E. < 67°, and evidences of the same rocks with a similar resulting strike are displayed for 200 paces north-westward. Fifty paces to the northward of this section we have the base of the New Glasgow conglomerate dipping N. 3° W. < 30°. These exposures would seem to give direct proof of the unconformity of the conglomerate with the rocks of the Millstone Grit, which unconformity we should naturally have expected from the presence of pebbles derived from rocks of the latter division in the former.

J

t

ł

W

ta

Ŋ

M

tł

8

P

of

Productive coal measures.

4. PRODUCTIVE COAL MEASURES.

In describing the Productive coal measures, I shall first give the column of strata containing the Albion coal seams, as represented at the Albion and Acadia mines near the East River, with some remarks upon the same series of rocks at other points, and the changes which they undergo, illustrated by short sections.

Main and Deep coal seams.

Black shales.

The coal seams of the Pictou region are widely known, especially the Main and the Deep seams, respectively thirty-six and twenty-four fect in thickness. On the west side of the East River, the Main seam is the highest one worked, being succeeded in ascending order by a great mass of measures barren of coal seams, known in the region as the *black shales*, from the character of the rocks composing it on the East River and at the first series of pits at the Albion mines; though, as will be seen hereafter, partially represented in other parts of the region by sandstones and fireclays alternating with shales.

as the base of

to the Middle o directly overrtially reduced however this oringing up the portions of the conglomerate. y between the re appear to be of the Carbonoad to Frazer road near New of the escarpst north of the of the red and Millstone Grit e rocks with a orth-westward. se of the New xposures would glomerate with nould naturally a rocks of the

first give the represented at some remarks ges which they

, especially the hy-four feet in n is the highest at mass of meacle shales, from and at the first seen hereafter, tones and fireThe following section will approximatively represent the column of strata at the Albion and the Acadia Mine on the East River, and on the Acadia Company's railway. The materials are taken from pit records, where practicable, supplemented by the few exposures of which I have been able to obtain the exact position in the series.

It is to be regretted that the value of pit records is greatly injured by Defects of rethe fact that usually a mere general character is given to the mass mentioned, as for instance rock, sandstone, shale, fireclay, without a statement of the important characteristics of colour and texture. To repair this defect, I have, where possible, examined the material taken from the pits, in company with men employed in sinking them, and will, in such cases, give my own descriptions, taking the record merely for thicknesses. In many casec, where numerous alternations of strata have been met with, Pit debris examined. by means of it might lead to error, and in such cases the record is given word for word, as received, a reduction to the true thickness at right angles to the stratification being the only change made.

Down to the Third seam I am indebted to the records of the General Authorities. Mining Association, as kept by Mr. Henry Poole, while manager, and by Mr. James Hudson, the present manager; below the Third seam and above the Oil coal, the detailed sections are from the Acadia Company's record, as kept by Mr. Hoyt.

The section commences with the highest seam of which the exact Highest coal position is known, as proved in a pit sunk by Mr. Hudson, on the bank of East River. of Coal Brook, and the measures are given in descending order.

SECTION 4.

MEASURES AT THE ALBION AND ACADIA MINES.

Aibion section.

Three-and-o-half feet seam.		In.	Fr.	In.	
1. Coal and brown carbonaceous shale mixed Coal, said to be good, not exposed	2	2			Three-and-a- baif feet seam.
2. Measures partly concealed, the lower part black some out			3	6	Black shales.
accous shale, with a light brown streak 3. Black carbonaceous shale, very compact, giving a nearly black streak		0			Ditter Busice.
bands, not well exposed	:	0			
5. Brown carbonaceons shele	254	0			
		6			
a state a gradeous shale					
9. Brown carbonaccous shale	531	0			

- 1128 7

Main seam. Ft. In 10. Coarse coal	34	. In.
11. Good coal	34	
11. Good coal	34	. 7
12. Ironstone hand	34	. 7
13. Good coal (worked at the Foord pits) 20 6	34	. 7
	34	1 7
14. Coarse coal *	34	17
15. Dark Stigmaria underclay; the thickness is not sucted in the		
record; that here given is not fully exposed 1 9		
16. Black argillaceous shales, with many bands of ironstone of		
from one-half to three-quarters of an inch in thickness, and		
at least two bands of arenaceous shale of about two or		
three inches thick, of a dark gray color		
17. Brown stabonaceous shalet 1 10		
		3 1
Deep seam. Deep or Cage-pil coul agam.		•
18. Bad coal		
	•	
	1	
	1	
23. Good coal 3 9		
24. Coarse coal 0 11	•	
25. Good coal 3		
26. Inferior coal‡ 5 10		2 11
		4 11
97. Medsures concealed, and no pit records	,	
28. Black carbonaceous shale 8 8		
Third seam. Third seam.	106	58
29. Coal, said to be good	,	57
30. Measures concealed, probably shales, and fireclays with thin		
bedded sandstone		
31. Fireclay 9		
32. Hard sandstone 1 (
33. Soft sandstone 4		
34. Fireclay 6 4		
35. Black arglilaceous shale 4	5	
36. Fireclay 2).	
37. Black argillaceous shale 0 10)	
38. Fireclay 2	3	
39. Hard sandstone 1	ł	
40. Soft arenaceous shales 6	3	
41. Fireclay 6	>	
42. Black semi-carbonaceous shale		
43. Hard sandstone	,	
44. Black argillaceous shale	3	
11 writes. 🗰	• 11	3 10

• Nos. 5-14 are reduced from the Foord pit record. † Nos. 10-17 are taken from Mr. Hudson's record of the Dalhousie downcast shaft. ‡ Nos. 18-26 are taken from Mr. Poole's journal.

68

1

ihuft.

Purvis seam.	Ft.	. In.	Ft.	In.	
					Purvis seam.
45. Coal coarse and impure; it increases to five feet six inches					
one mile west			1 2	8	
46. Underclay with Stigmaria, a light colored fireclay	0				
47. Compact gray sandstone	4	-			
48. Fireclay	5				
49. Hard sandstone	2	7			
50. Fireclay	19	-			
51. Blue (bluisb-gray) fireclay	4				
52. Compact sandstone	5	7			
53. Blue fireclay	6	5			
54. Compact sandstone	0	5			
55. Shale	0	5			
56. Fireclay	0	4			
57. Compact sandstope	4	2	1		
58. Fireclay	5	0			
59. Measures unknown	1	6			
60. Black argillaceous shale	7	2			
61. Fireclay mixed with coal (?)	7	7			
62. Fireclay with Sti, naria	5	8			
63. Bluish-gray flaggy sandstone	2	6			
64. Fireclay	0	3			
65. Gray sandstone	0	8			
66. Fireclay	11	8			
67. Black shale [•]	2	3			
68. Measures unknown : from poor exposures they are believed					
to be fireclays and thin heds of sandstone, generally of a					
yellowish-drab or brown color	31	8			
Fleming seam.			130	0	
69. Coal of a fair quality					
70. Black carbonaceous shale			3		Fleming seam.
Mc Gregor seam.			4	3	
Upper coal.					McGregor seam
71. Good coal. First Bench	1	9			
72. Dark brown arenaceous fireclay parting	1	ŏ			
73. Good coal. Second Bench	3	ŏ			
Bottom coal.	0	v			
74. Impure Coal	1	4			
75. Good coal		10			
76. Impure coal	ő	8			
77. Good coal	1	0			
78. Black carbouaceous shale	ō	6			
79. Good coal	1	6			
/	-	-	11	71	
80. Measure unknown, said to contain an impure coal seam of con-			••	•	Impure coal
siderable thickness, not opened	186	0			ream.
81. Sandstone	2	8			
82. Fireclay	9	3			
83. Brown fireclay and brown carbonaceous shale	9	2			
84. Black highly carbonaceous very compact shale	4	7			
			211	7	

* Nos. 31-67 are reduced from trial pits Nos. 1 and 2.

69

Se

Sea

] me cha are coa trai con 400 pits wes sec bro Tra less incl witl som exp we ing thr

Thir

Stellar seam.	Oil coal or Stellar coal seam,	Ft.	In.	Ft.	ln.
	85. Good coal				
	88. Stellar oil coal	1	4		
	87. Bituminous shale. Oil shale bench		10		
		1	10		~
	88. Underclay not stated, included in the next (89)			5	0
	og. Black carbonaceous shale			1.0	
Seam A.	Seam J2.			15	2
	90. Impure coal				~
	or. renowish-drab arenaceous underclay, weathering quickly to			11	0
	a light brown colour and holding Stigmaria	8	0		
	oz. Light brown compact nne-grained sandstone	3	0		
	55. aleasures concealed	66	0		
	or bight brown nne grained very compact maty meethoring	00	v		
	Sandstone	3	•		
	95. Light brown fine grained sandstone, split with cleavage planes	30	6		
	e service of the serv	30	0		
Seam B.	Seam B.		-	110	6
	66. The crop only shows; it has never been opened, but its thick-				
	Less is probably about.			~	
	97. Measures concealed, apparently light drab fireclays and cond-			2	0
	SLOHES				•
Seam C.	Course Ci			75	0
	98. This has not been proved; it is an impure coal at the crop,				
	the thickness is estimated at			10	0
	35. Light yellowish-drab arenaceous underclay with Stimunia	15	0	10	v
	100. Measures conceased	18	0		
	101. Tenowish compact sandstone with Stigmaria (?), weathering		v		
	brownish-yellow and containing hisck shely pertingen	10	0		
	102. Measures concealed	15	õ		
			_	58	0
Seam D.	Seam D.				v
	103. Seen at the crop; the thickness is unknown, say			0	6
	104. Measures concealed	5	0	v	Ű
	105, Furplish of dull claret-red very compact sandstone one	-	•		
	layer is eighteen inches thick	4	0		
	ivo. measures conceased; one or two exposures of arena ceons fine-	•			
	clay of a yellowish-drab color are seen	26	0	•	
Toom T			<u> </u>	35	0
leam E.	Seam E.				•
	107. This is a very small unproved crop, and may be about			0	6
	ive. renowish-drab sandstones; and fireclays alternating with				
	one another, some of the fireclays weathering to a reddish				
	tirge. These beds are partially concealed	23	0		1
·	109. Utaret-red compact fine-grained sandstone, much split in the				
	cleavage planes	3	0		
	110. Light brownish or rust colored fine graited soft sandstone				
	with faise bedding and cleavage joints	5	0		
	111. Light brown sandstone of a similar character, partially con-				
	cealed	8	0		

* Nos. 81-90 are reduced from records. Nos. 91-120 are taken from exposures.

Ft. In.

10 0

0 6

35 £

> 0 6

39 0

0 58

0 0

0

0

0

0

0

0

Seam F.	Fl.	In.	Ft.	In.	Seam F
112. Impure coal seen at the crop, and from the width of the crop estimated at	-		:4	0	
113. Brownish-yellow arenaceous underciay with Stigmaria, passing downwards into a soft crumbling sandstone of the same					
colour			9	0	
114. Coal not proved, estimated at			2	0	Seem G.
115. Measures partiy concealed, apparently yellowish fireclays	13	0			
116. Measures concealed ; the drift shows the wash of a coal seam,	11	0			Coal wash.
117. Measures conceased, including two very indistinct crops of coal seams of small size	72	6			Two small
118. Brownish-yellow crumbling arenaceous fireclay with Stig- maria, immediately overlaid with a little coal wash, as if		-			
of a coal seam of an inch or two in thickness	7	0			Coal wash
119. Duil claret-red sandstone, very compact and fine grained		õ			
120. Brownish coarse grained sandstones and arenaceous fireclays	•	v			
alternating with one another, badly exposed, estimated at	40	0			
		-	150	0	
Total*		•	2452	11	

No single section or column can be given which will fairly represent the Horizontal measures of the entire coal field, as very considerable changes occur in the sures and coal character and size of the coal seams, and changes of a remarkable character are seen throughout the field in the rocks. Special descriptions of the coal seams at the different colleries, with one or two pit sections, will illustrate this. Perhaps the most remarkable instance in this coal field of a complete change in the character of the measures is that which occurs in the 400 feet of strata immediately overlying the Main seam, between the Foord pits near the East River and the Forster pit, about a mile to the Forster pits. west. At the Foord pits, as will be seen by reference to the general section, the Main seam is overlaid by upwards 1,000 feet of black and brown shales, the lower portion cf hich is principally carbonaceous. Tracing this mass of black shales west, on Coal Brook we find the shales less carbonaceous, and many interstratified bands of clay iron-stone are included in the lower portion ; at the Dalhousie pits, they are the same, with some arenaceous black shales included; and on the Forster pit railway. some very thin bedded, light drab sandstones become interstratified. No exposures exist between the Dalhousie and Forster pits, but as we go west we may trace, by means of the rocks brought into the underground working by a crush, a gradation from argillaceous black shales and iron-stones. through arenaceous black shales and arenaceous light coloured shales with

* Between the Deep and McGregor seams there are but few natural exposures, and as neither the Third nor Purvis seams are open at the present time, the general thicknesses as given, are liable to alteration on future explorations.

seams.

Changes be-tween Foord &

black carbonaceous partings, to thin bedded sandstones with similar black or brown argillaceous partings; while at the Forster pit we find the following descending section, including many feet of compact sandstone, often of a pure white colour.

Forster pit sec .

SECTION 5.

MEASURES INTERSECTED IN THE PART OF PIT. Ft. In. Ft. In. 1. Dark grey sandstone, the post of the miners...... 13 2. Yellowish drab fireclay varying to brown...... 2 9 3 3. Black argillaceous shale 4. Yellowish-drab fireclay 5. Llack argillaceous shale 19 S 6. Dark brownish-grey shaly sandstone, passing into argilioarenaceous shale holding calcareous matter; it weathers soon to a rust-brown colour..... 8 6 7. Bluish-grey argillaceous shale 2 8 8. Dark grey sandstones and shales similar to 6 20 2 9. White sandstone, sometimes shaly, often compact, in beds of from three to four inches. The shaly portions have some black carbonaceous partings 1 2 10. Dark brownish-grey sandstones and shales similar to 6 32 12. Brown carbonaceous shale 54 13. Dark brownish argillo-arenaceous shales. They are composed of interstratified layers of black and white arenaceons shales, very thin and loosely hedded. They are strongly calcareous, and in similar shales in other parts of the field, I have seen small lenticular masses of pure white limestone up to an eighth of ar inch in thickness and three or 4 14. Brown carbonaceous shale, the black bat of the miners R 3 15. Light grey argillo-calcareous shale, cont. ding a great deal of iron. It weathers to a very bright iron-red on surfaces of deposition, and rust-brown on fractures. Some portions of this mass may prove a workable ironstone ... 54 0 391 11 Main seam. Coarse coal..... 2 3 Good coal.... 2 3 Dark brown arenaceous fireclay perting Good coal..... 8 Dark brown arenaceous fireclay 2 36 10

Faults bounding the coal field.

Main seam.

The Productive coal measures in the district under consideration are included between two great upthrow faults on the north and south sides, and they are limited on the west by a third. These faults have already been incidentally alluded to in the description given of the distribution of No ne wh rou to lyi eff

Tł

po

fai

ar

SY

eas

the

CE

 \mathbf{br}

Th

the

801

Be

the

SV

the

ex

na

TTe

sea

at

WO

gr

Ea

di

oft

428 9

th

on

su

i similar black t we find the act sandstone,

Ft. In.

In,

9 3

6

3

Q

6

8

2

0

3

0

3

3

1 9 391 11

36 10

428 9

leration are

south sides. ave already

stribution of

One of the dislocations, to which you have given the the lower rocks. name of the North fault, passes through the town of New Glasgow, where, North faulton the west side of the river, it brings the lower portion of the coal measures against a small area of Millstone Grit deposits, just at the base of the New Glasgow conglomerate. Thence it passes in a course of S. 88° W. near to the north-west corner of the General Mining Association's area, in which vicinity it turns more to the south-west, and from the Smoky-town road to the Middle River its course is about S. 72° W. In this bearing, to within a mile of the Middle River, it brings the Devonian series, with outlying patches of Millstone Grit, against the coal measures, but farther on its effect is diminished by the fault forming the western boundary of the coal field. This disturbance it is proposed to designate as the West fault. West fault. The general course of this dislocation, and its position, as well as the position of the great southern upthrow which you have named the South South fault. fault, have been indicated in the description of the limits of the principal areas of Millstone Grit.

Within these boundary lines the coal measures are arranged in two synclinal forms, the axes of which, about a mile apart, run in a general east and west direction. The first and larger of these will be designated the Albion synclinal. It has perhaps a subordinate undulation near its Albion synclicentre, but the exposures which would seem to indicate this may be brought into place by a considerable fault known to exist in their vicinity. The Albion synclinal extends laterally from the town of New Glasgow to the Atbion and Acadia (Fraser) mines, near the East River ; and to the south of this i e second trough, to which will be given the name of the Bear-creek sync al. Both of these are limited at their western ends by the West fault, and while the area of the workable coal in the Bear-creek Bear-creek synclinal. synclinal is limited to the east by a dislocation, probably not throwing out the lower portion of the coal measures entirely, the Albion synclinal* extends eastward across the East River, beyond the region of my examination.

The only important group of coal seams included in the measures on the Albion group of west side of the river, is that of the general section (Section 4), and as these seams have been most extensively worked, and are therefore best known at the Albion mines near the East River, it would seem best to take these workings as a starting point in describing the general distribution of the Distribution. group.

From the oldest workings on the west bank of the Little branch of the Out-crop of East River the out-crop of the Main seam, which in these workings has a ward. dip of N. 22°-30° E. (or N. 45°-53° E. Magnetic) <18°-23°, crosses

. This is the Middle synclinal, and the subordinate undulation gives the North synclinal of the previous Report.

GRM .

letou Mining Company's slope.

the East River, and curving slightly south-eastward enters the area of the Pictou Mining Company. About half-a-mile in a bearing S. 70° E. from the west bank, a slope was sunk by the company mentioned upon the Main seam ; but the coal proving of inferior quality the workings have been abandoned. The dip is here N. 35° E. <19°, and a section of the seam as taken by Mr. Thomas Lawther when in charge of the mine as overman, and given me by him is as follows :----

Shaly coal, known as strong coal by the mine	Fl. 1	In.	
Shaly coal, known as strong coal by the miners Coal and black carbonaceous shale	2	0	
Shaly coal	8	0	
Shaly coal	2	0	
Black carbonaceous shale, with coaly matter in the partings Shaly coal, worked	10	0	
Good coal, worked	1	0	
Shaly coal, worked	2	0	
Poor coal, not worked, about	1	0	
	12	0	
	20	-	

Pit on Grant's farm.

Measures in pit on Main seam,

About twenty-eight chains from the slope, in the bearing S. 73° E. and . 308 yards from the crop across the strike of the strata, which is here S. 25° E., a pit was sunk 350 foet to the top of the Main seam, and a few feet into the coal, which proved of inferior quality, in consequence of which, after boring through the seam, this shaft also was abandoned. As the strata sunk through in this pit shew a change in the character of the measures between this point and the Foord pits, equally remarkable with that between the Foord and Forster pits, the following section is given after an examination of the pit debris in company with Mr. Lawther, who had charge of the sinking, and has furnished the record of the thicknesses of the different beds :--

SECTION 5.

GRANT'S PARM.	A M ,	
Black carbonaceous and argillaceous shales in alternating bands; the only fossil observed is Conduite hermited!	Ft.	In.
fossil observed is Cordaites baras in a ternating bands; the only Dark gray sandstone alternating with white arenaceous shales having black carbonaceous partings, and showing many indeterminate car- bonised plants; in some beds the partings exhibit ripple-marks. In weathering, the arenaceous shales do not change their colour, while the sandstones weather different shades of gray, through brownlab- gray to dark brown, some bands shewing a reddish tinge. The whole mass contains coexistent different shades the formation of the sandstones weather different shades of gray, through brownlab-	94	0
whole mass contains occasional thin bands of clay ironstone Black argillaceous shale.	58	0
Black argillaceous shale Dark gray close grained sandstones with white arenaceous shales similar to the second bed of the section ; near the middle of the mass a hand of dark gray sandstone was sunk through of an exceedingly close grain which weathers to a dull orange-drab	101	0
orange-drab	37	6

Ŀ crop sout

to th

an u only ness ang repr as th I catio has the the T ville sout canr Mcl turn

creel

east be fi tain. shall

• Thi

ers the area of ring S. 70° E. cioned upon the workings have soction of the mine as over-

	Fl	ľn.
	2	0
	8	0
	2	0
	10	0
	1	0
	2	0
	1	0
• • • • •	12	0
•	38	0

S. 73° E. and . ch is here S. a, and a few psequence of hdoned. As racter of the arkable with tion is given awther, who e thicknesses

IN SEAM,

only	rt.	ın.
	94	0
ving		
car-		
. In		
bile		
ish-		
The		
	58	0
• • •	101	0
ilar		
and		
lose		
•••	37	0

Mark and the second sec			Ft.	In.
Black carbonaceous shale Dark gray heavy bedded sandstone interstratified with dark gra sandstone having some black carbonaceous partings	er ah	alv	7	0
Black argillaceous shale	• • • • •	•••	14	0
Main Seam.	Fl.		1	0
Coarsely laminated coal, known as coarse coal by the miners	2	5		
Dark gray fireclay full of Stigmaria	2	10		
Shaly coal and black carbonaceous shale	0	6		
Coarse coal	1	7		
Dark gray fireclay with Stigmaria	2	4		
Bad coal, bored through	6	7		
Dark fireclay, bored through	3	0		
		-		
			28	3

340 3

75

Immediately to the rise of this shaft a trial-pit has been sunk on the crop of the Main seam, but beyond this the seam has not been traced southward. In a few chains however it is probably thrown considerably The McLeod to the eastward by a fault having an east and west bearing and producing an upthrow on the south side. To the south of this fault one ceal seam only is known; it is on the land of Mr. Donald McLeod, and with a thickness of eight feet, strikes S. 15° E., the dip being eastward at a moderate McLeod seam. angle, but it is not at present known what ceal seam of Section 4 this one represents. The dislocation which brings it into place will be designated as the McLeod fault.

In the triangular area between the crop of the Main seam and the dislocation just mentioned, bounded to the west by the East River, only one seam has been opened. It is the Deep or second seam of the Albion group, on Deep seam. the crop of which a trial-pit was sunk by the Pictou Mining Company; but the coal is said to be of very poor quality.

The crop of a seam underlying this is seen on the east side of the Spring-Coal seam. ville road, in a small stream crossing the road about half-a-mile to the south of the crop of the Main seam, but its position in the coal series cannot be stated with certainty at present, as it lies to the south of the McLeod fault. Beyond this disturbance the measures are supposed to turn slightly to the west of south, and then again curving round to a southeastward strike, they will, if not lost on some dislocation as yet unknown, be finally cut off by the great South upthrow fault of McGregor's Mounsouth fault. The westward curve of these measures shows the existence of a shallow synclinal on the eastern prolongation of the axis of the Bear-Bear-creek synclinal* presently to be described.

. This synclinal appears to correspond with the South synclinal of the previous Report.

GEOLOGICAL SURVEY OF CANADA. Returning to the west side of the East River, the workable seams from

the Main to the McGregor are known near the river bank. The underground

workings of the Albion mines prove the exact position of the Main and

Deep seams for about one mile and a quarter west from the earliest work-

ings. From these, now known as the Burnt mines, the strike and the angle

of dip continue regular to the Dalhousic and Cage pits, where the dip is

N. 22° E. <20° at the crop of the Main and Deep seams in the bed of

Coal Brook ; thence the line of the crops of these seams turns to a more

westerly strike, the dip at the crop of the Main seam to the rise of the

Forster pit being about N.<30°. Farther west the strike curves slightly

to the south-westward, while the angle of inclination is considerably reduced, the dip at the McKenzie pit on the Deep scam near McCulloch's

Out-erop of Albion seams westward.

Dalhouse and Cage pit.

McKenzie pit.

Third and Purvis seams.

McGregor seam

Stellar seam.

Brook being N. 23° W. <15°. The Third and Purvis seams are known near the river by trial-pits sunk by the Acadia Coal Company, and to the west nearly as far as McCulloch's Brook by the Third seam slope near the north line of the Fraser area, thirty-nine chains from the north-west corner-post; and by the Purvis pit on the north side of the old post road to the Middle River, about twentytwo chains eastward of the McKenzie pit.

The McGregor seam has been traced from its out-crop on the bank of the East River about 115 chains west by trial-pits and the workings of the McGregor colliery, and a crop on McCulloch's Brook is believed to show the position of the seam still farther west.

The most extensive working of the Oil-coal or Stellar seam is from the Fraser mine of the Acadia Coal Company, near the crossing of that company's railway on Coal Brook, from which opening its crop is known eastward to a point near the New Glasgow and Hopewell road, about forty-five chains. Here the out-crop of this seam approaches the run of the dislocation which has been called the McLeod fault, and it is probable that it cannot be traced much farther in a south-east direction. To the west of the Fraser mine the course of this seam has been proved to the Stellar mine or Oil-coal slope on the east bank of McCulloch's Brook, where it dips W. $<\!13^\circ$, shewing this position to be near the axis of the anticlinal between the Albion and Bear-creek troughs. The seams and the associated measures which are placed below the Stellar in Section 4 are seen only on the Acadia Coal Company's railway, the lowest appearing in the railway cutting about twenty-five chains eastward from the McCulloch's Brook bridge, immediately to the south of which exposures runs the McLeod fault, bringing up still lower rocks. Their position in the Carboniferous series is as yet not accurately known.

A short distance to the west of McCulloch's Brook, and nearly parallel with its course from the Stellar mine to the McKenzie pit, a considerable dislo exter feet will of th that to th to en exist wher many ing t Mills preci lowe have right imm ally nam sean B sync you

> T a su the but east that ther cree flati nea the syn whi 7

> > the

the

sam of th

ble seams from e underground the Main and earliest workand the angle here the dip is in the bed of irns to a more the rise of the curves slightly considerably r McCulloch's

trial-pits sunk s McCulloch's Fraser area. he Purvis pit about twenty-

1 the bank of orkings of the ieved to show

n is from the of that coms known eastbout forty-five 1 of the disloobable that it o the west of o the Stellar ook, where it he anticlinal he associated seen only on the railway loch's Brook the McLeod arboniferous

arly parallel considerable

dislocation exists, having a run S. 22° E, with a western downthrow; the extent of this is not exactly known, but it would appear to be about 1600 feet where the crops of the Albion group of seams are lost. This dislocation will be called the McCulloch-brook fault. A short distance to the south McCulloch-brook fault. of the Stellar mine the break in this fault is considerably increased by that of the McLeod fault. It has already been observed that the measures to the south of the McLeod fault have not been sufficiently examined to enable their horizon to be stated with certainty, and but few exposures exist between this fault and the great South fault; the rocks however, where seen, appear to be light drab and reddish-grey sandstones with many thin beds of black flaky fireclay, some of the sandstones weathering to a deep Indian-red, somewhat resembling the red sandstones of the RedSandstones. Millstone Grit series. The general aspect of these strata, however, is not precisely like any mass of rock known to belong to that series, and as the lowest portion of the strata in question, where exposed near the East River, have a resemblance to some beds of yellowish-white sandstone seen on the right bank of the river below New Glasgow bridge, in geological position Geological immediately overlying the New Glasgow conglomerate, we may provisionally consider the rocks in these two places as occupying a proximate horizon, namely that of measures between the conglomerate and the workable coal seams.

Between the two bounding faults these strata are arranged in a shallow synclinal form corresponding with that to which, as you have informed me, you have given the name of the South synclinal on the east side, and the same as that designated by me as the Bear-creek synclinal on the west side of the East River.

The McCulloch-brook fault cuts off the crop of the Main seam near Break in Main am. a small water run, a few chains to the west of McCulloch's Brook. On the down-throw side of the break the general dip of the measures is changed but little near this point, but on proceeding south we find near the southeastern portion of the Carmichael area of the Acadia Coal Company that the strata pass over an anticlinal, the dip becoming flat, and then southerly, while in the centre of the eastern portion of the Bearcreek area of the Intercolonial Coal Company the measures again flatten, and finally assume a northerly dip as we go south. The anticlinal near the south line of the Carmichael area is the continuation westward of the form on the north dip of which the Albion mines are situated, while the synclinal is in continuation of your South synclinal, and is the form to which I have given the name of the Bear-creek synclinal.

The strata which are brought up by the fault against the Main seam of the Albion mines are believed to represent a series of black shales above the Three and a half feet seam at the summit of Section 4, which have been free seam.

observed elsewhere only to the east of the East River on Potter's Brook. The angles of inclination to the west of the fault are not sufficient to bring the Main seam and those below it to the surface, and thorefore in tracing the McCulloch-brook fault to the south-eastward, out-crops of these seams do not appear until the south rise of the Bear-creek synclinal is reached, where they are supposed to leave the fault with a westerly strike. The exact line of this fault is not known on the No. 8 area of the Acadia Coal Company, which lies to the south of the Fraser area, but it is believed to continue in the general course of S. 22° E., which it is known to have near the Stellar mine.

On the No. 3 area the black shales overlying the Main seam have been proved by a few trial-pits, but no coal seam has been found between the McCulloch brook fault and the stream itself .on the south rise of the Bearcreek synclinal. On this brook, on the Culton area of Messrs. Sinclair and Haliburton, about six chains south of the north line of the area, an opening has been made upon a coal seam locally known as the Culton seam. Here the dip is $N.15^{\circ}$ W. < 15°, which is about the direction of the adit or slope upon the seam, which, according to Mr. Joseph Richardson, who was in charge of the prospecting here, was but two inches in thickness at the outcrop, increasing in forty-five feet to three and a-half feet of very good coal. To the dip of this slope, in a position not now accurately known, a bore was put down upon this seam, which Mr. Haliburton informs me proved its thickness to be six feet, the coal being of very good quality. This seam at the Culton adit, as the slope was called, was directly overlaid by a thin band of highly carbonaceous black shale, known as oil bat by the miners, and then by a band, about six inches in thickness, of black carbonaceous shale, full of Spirorbis and Cythere shells. In the remains from the slope numerous fossils were found, among which may be mentioned well preserved teeth, spines and scales of Diplodus, with Cordaites borassifolia and impressions of Lepidodendron, Antholites and Cardiocarpus, not specifically determined.

A large number of pits and bore-holes have been sunk in the great mass of black carbonaceous and argillaceous shales which overlie this seam by Messrs. Sinclair and Haliburton and the Intercolonial Coal Company, but no seam of coal has-been found. This, together with the fact that it is shewn by the general structure to be in all probability the Acadia seam presently to be described, which again I believe to represent the Main, leads me to the supposition that the Culton seam is the representative of the Main seam of the Albion mines, its small size being partly due to the presence of a fault known to exist in the Culton adit, though there may also be a thinning of the seam in this direction.

One underlying seam is said to have been proved, but of its size, char-

Culton seam.

78

Six feet thick.

Fossils.

Equivalence of Culton seam. ma coa bet and fro suc ton thi in wh vei of in a 1 In an Th 80 cu th Co ate Di < an C٤ \mathbf{gr} < Co tu be th is Se is re

the

act

acter or position no record has been kept, though I am informed by a workman employed in sinking the bore in which it was found that twelve feet of Twelve feet coal were passed through. Still lower seams may crop out in the interval between this bed and the South fault, but no exposures of coal are seen, and the drift being exceptionally deep (its thickness occasionally reaching from eighty to 120 feet) but few attempts have been made to find them, such trials as have been made always resulting in failure.

The Culton seam is traced but a few yards to the westward of the Culton adit, but the general structure would lead us to expect that at about thirty-four chains N. 72° W. its crop would come against the West fault; in this position a pit was sunk by Messrs. Bürkner and Ellershausen, when prospecting in this region, and two feet of a seam were found in the vertical measures of a dislocation which was undoubtedly the West fault.

In passing round the west end of the Bear-creek synclinal the out-crops of these seams do not leave the West fault until, at about thirty-six chains in the bearing N. 35° W. from Messrs. Bürkner and Ellershausen's pit, a large seam of coal is found in trial-pits sunk by Mr. W. Barnes for the Intercolonial Coal Company, which is known locally as the Acadia seam, and which is in all probability the representative of that of the Culton adit. The out-crop of this seam leaves the West fault with a general dip of S. 80° E. about 400 yards south of the slopes at the Drummond colliery, and Drummond colliery, curves gradually north and to the west of north on the anticlinal between the Bear-creek and Albion troughs, till the southern line of the Acadia Company's Carmichael area is reached. Thus far its crop has been accurately ascertained by crop trial-pits and the underground workings from the Drummond colliery. At this colliery the dip is E. (or S. 67° E. Magnetic) <16° at the surface, the dip at the north line of the area being about N.E. and the strike N. 41° W. (N. 18° W., Magnetic) is preserved across the Carmichael (Acadia) area with great regularity as proved by the underground levels from the Acadia (west) colliery, where the dip is N. 49° E. Acadia colliery. <20° near the surface. Thence it is traced by pits to the Nova Scotia Nova Scotia Coal Company's slope were the dip is N. 42° E < 28°. Here the strike turns more to the west for eighteen chains, which is the distance that it has been accurately traced. A short distance farther this strike will intersect the West fault, and the seam will be again concealed. This seam of coal is about eighteen feet in thickness at the Intercolonial, Acadia and Nova Scotia collieries.*

As has already been stated it would seem most probable that this seam Seam equivais the representative of the Main seam of the Albion mines, somewhat seam. reduced in thickness and changed in character, but still furnishing an

otter's Brook. icient to bring fore in tracing these seams do l is reached. strike. The e Acadia Coal is believed to to have near

am have been l between the of the Bear-. Sinclair and a, an opening seam. Here e adit or slope 1, who was in ss at the outof very good ely known, a is me proved 7. This seam aid by a thin the miners. arbonaceous om the slope ell preserved olia and imtspecifically

e great mass his seam by ompany, but t it is shewn m presently leads me to of the Main resence of a e a thinning

size, char-

West fault,

[·] Sections of this seam at different points will be found included in the descriptions of the collieries.

excellent quality of coal. Opinions have differed very much as to which of the lower seams it should be identified with, many miners advocating identification with the Deep or the McGregor seam. Many reasons exist for supposing it to be the Main, and I consider that the following facts will remove all doubts on this subject:

By reference to Section 4 it will be seen that the greatest mass of barren measures between the Main and McGregor seams consists of the strata between the Main and Deep seams, amounting to rather more than 148 feet, while above the Main seam barren measures exist amounting to over 1100 feet. Numerous trial-pits have been sunk on the measures overlying the Acadia seam, in which no trace of coal has been found to my knowledge, and a bore-hole has been sunk to the Acadia seam about fifteen chains from the Drummond colliery in a bearing S. 67° E. by Mr. Barnes, which, according to his record, proved barren black shale directly overlying the seam to a thickness of about 170 feet at right angles to the plane of the strata. These shales as seen in the Drummond colliery air-pit are remarkably like the black carbonaceous shale from the Foord pit at the Albion mines. The six inches of shale immediately overlying the seam at the Drummond colliery contains, Spirorbis and Cythere shells, Antholites, Lepidodendron, Cordaites borassifolia, and markings which I am informed by Dr. J. W. Dawson are Lepidostrobus.

At the Acadia colliery no records exist for an accurate section of the strata. A short section as furnished by the record of the air-pit is given in the description of the colliery, and above this the measures obtained in the railway cuttings and in a number of pits sunk on Red Brook running north-east from the colliery appear to consist of black argillaceous shales, with some thin bands of bluish-grey argillaceous and white arenaceous shales having black carbonaceous partings, the white shales being in beds of from one twentieth to one fortieth of an inch in thickness. Farther west the measures directly overlying the Nova Scotia Coal Company's slope appear to be very thin bedded black arenaceous shales, with bands of carbonaceous and argillaceous black shale.

A second seam has been found underlying the Acadia seam at about 160 feet, which probably represents the Deep seam of the Albion mines; also a third which I believe to represent the Third seam of the Albion group. A fourth is reported, but of this no record can be obtained.

The crops of the Second and Third seams run nearly parallel with that of the Acadia seam. The Second has been proved on the areas of the three companies working the Acadia seam, and is said to be about twelve feet in thickness, of which eight feet are reported to be good coal. The coal from this seam which I have examined, however, is coarse and shaly with about 30 per cent. of ash; but the specimens not having been taken from the

Barren measures over Acadla scam.

Fossils.

Red Brook.

Seam equivalent to Deep seam. sea ber W an the COS tro ser Th on \mathbf{thi} me the rea sei ris de en] an exa ob act his the wi Tł di cie po an

pa

to

to

ex

sid

sid

WE

in

seam by myself, I cannot state that they fairly represent the entire bench of eight feet. The crop of the Third seam, being quite near the West fault, will probably be confined to a short run on the Intercolonial and Acadia (Carmichael) areas.

Continuing the course of the West fault north-westward we find no fur- west fault. ther appearances of the lower coal seams along the western boundary of the coal field, the structure indicating the deepening of the coal measure trough, and that the higher rocks are brought against the Millstone Grit series on the west side of the West fault until we approach the North fault. The position of the intersection of these dislocations is approximately shown on the map, but farther explorations may induce alterations.

The boundary of the coal field now becomes the North fault ; and tracing North fault. this east, we find the altered Devonian rocks brought against barren coal measures, probably representing the black shales, with no appearance of the lower seams until the Sutherland and the Montreal and Pictou areas are Montreal and reached, when the outcrops of at least a portion of the lower group of coal seams leave the fault in a north and south transverse swell on the north rise of the Albion synclinal, the curve of these crops corresponding in some degree with the opposite curve in the crops of the Albion group of seams on the south rise of the trough.

Before reaching the East River the out-crops turn back towards the fault, and meeting it at nearly a right angle, are not again seen in the region examined. The small extent of surface over which these seams can be Difficulties of observed, the almost entire absence of exposures, and the change in the character of both seams and including measures, combined with the high angles of dip and sharp turns in the strata, as seen on the banks of the East River, render the identification of coal seams here with those of Section 4 at the Albion mines, a matter of extreme difficulty. The region for some distance from the great North fault is also much disturbed by minor dislocations, and none of the coal seams have been sufficiently opened to show their characters when in an undisturbed position.

At present the only obtainable facts with regard to the seams at this Evidences. point are in the records of the Montreal and Pictou Coal Company's trial and working-pits, a record of borings made for the Intercolonial Coal Company on the Sutherland area. and such verbal information as Mr. Haliburton, managing director of the Montreal and Pictou Company, has been able to give me concerning the underground work done by that company. The exposures on the banks of the East River give the structure of the eastern side of the tranverse elevation ; the Montreal and Pictou pit gives the south side and turn of the strata to a strike a little south of west ; but for the western dip, we have only the records of two trial-pits, and such facts as the topography and surface rocks can furnish.

81

as to which s advocating sons exist for ing facts will

ass of barren of the strata ore than 148 ting to over res overlying v knowledge, ifteen chains rnes, which, verlying the of the strata. arkably like mines. The Drummond idodendron, Dr. J. W.

ction of the pit is given obtained in ook running eous shales, arenaceous ales being thickness. Coal Comhales, with

m at about ion mines ; the Albion ined.

el with that of the three elve feet in coal from with about n from the

It has been supposed that the seam proved in the working-pit of the Montreal and Pictou Company represents the Main seam of the Albion mines; but the fact that coal crops are connected with measures manifestly overlying this seam a few hundred feet, together with the fact that the seam appears to be within 225 feet of another proved on the old road to Fraser Ogg's quarry, which for reasons to be given hereafter, I am inclined to believe represents the Stellar seam of the Acadia mines (Fraser area), leads me to identify the Montreal and Pictou seam with the McGregor, rather than with the Main or Deep seam, the equivalents of which, in absence of evidence to the contrary, I am inclined to think will be found to overlie it. The following facts may lead to the finding of one or both of these overlying seams. I would first remark, however, that in a region so likely to be broken by faults, mistakes in distances between seams are to be guarded against, as different exposures of the same seam, when it is thrown by faults, may be mistaken for different seams.

(1). On the south-eastern portion of the Intercolonial Coal Company's Sutherland area, a bore-hole was sunk which passed vertically through twenty feet of coal divided into two parts by four and a-half feet of fireclay. The inclination of the strata is not stated, but it is supposed to be about 65°, which would give a thickness of about nine feet to the coal and a foot and a-half to the parting. The position of this would appear to place the seam higher stratigraphically than that of the Montreel and Pictou pit.

(2). On the west bank of the East River, near its intersection with the north line of the General Mining Association's area, there is a mass of coaly shale of considerable thickness, mixed with a black shale so highly curbonaceous as to yield a large amount of gas. It is supported by a *Stigmaria* underclay, beneath which occurs the crop of what appears to be a true coal seam. This, it appears to me, may possibly represent the Main seam.

(3). On the same bank of the river, opposite the town of New Glasgow, Seven-feet scam a pit was sunk on a coal seam stated to be seven feet thick; this, it is said, was lost upon a fault, and as no record of the work was kept, its exact position cannot be given. At the time this was opened it was supposed to represent the Montreal and Pictou seam, but from the structure, which is well shewn on the river bank, I am inclined to think it belongs to measures several hundred feet higher.

Albion group of seams, in relation to the North fault.

Provisionally considering the Montreal and Pictou seam as the McGregor, it would seem probable that the crops of the Albion group leave the North fault, with westerly dips at a moderately high angle, at some distance west of the east line of the Sutherland area, and the seem provisionally considered to be the Oil coal will be not far from this line at the fault.

This westerly dip is preserved by the upper portion of these seams till they approach the Montreal and Pictou corner on the General Mining

Nine-feet coal seam.

Seam equiva lent to Main

Seam equivalent to McGre-

for seam.

Con W.1 and < 6 betv turn with the tren Glas prot \mathbf{I}_{1} a di pits influ not indi illus tion

Ass

blac exis case are lying Bro are i This T two ofa crop of th and west some

that

sout

poin

to th

Т

any

g-pit of the the Albion with meagether with r proved on given herethe Acadia Pictou seam the equivaied to think e finding of wever, that es between same seam. 8.

Company's lly through feet of fireposed to be he coal and ear to place Pictou pit. on with the s a mass of e so highly orted by a ears to be a Main seam. w Glasgow, ; this, it is pt, its exact s supposed ture, which to measures

he McGreleave the t some disprovisiont the fault. seams till ral Mining Association's north line, near which a pit (No. 2 of the Intercolonial Company's Sutherland area record) has proved the dip to be S. 67° W. (or W. magnetic) in hearing, with an inclination of about 65°. The Montreal and Pictou seam at the working pit, dips S. 43° E. (or S. 20° E. mag.) $< 65^{\circ}$; there must therefore be a very abrupt turn or a dislocation between the two pits. At the working pit the seam thus shows a turn toward the northeast, and thence the structure can be given with comparative accuracy from the river exposures. These show the run of the measures to be nearly parallel with the bank of the stream. trending somewhat to the east of north until opposite the town of New Glasgow, where they all come against the North fault again, with a strike probably at about right angles to its course.

In a region so likely to be disturbed by the forces which have produced a dislocation of such great extent as the North fault, records of scattered pits are always unsatisfactory, as the dip in any of these pits may be influenced by a fault, or by a sudden twist in the strata, even if a break has not occurred. The structure of this immediate part of the coal field, as indicated on the map, must therefore be understor ' " merely general and Provisional illustrative, and liable to considerable alteration in i from future explorations.

The presence of the great seams of the Albion group has prevented Few researches any attempts at systematic explorations for coal beds above the barren the black shales. black shales on the west side of the river. A few trial-pits, however, exist in the upper portion of these measures, but of these there is in most cases no record, and the only indications of coal there at present known are believed to belong to a bed which occurs between the black shales overlying the Main seam of Section 4, and certain black shales of Potter's Brook on the east side of the East River ; the only evidences of this seam are in the pits mentioned, and a few exposures far apart from one another. This I have called the Three and a-half feet seam.

The seam is first seen in a cutting on the Nova Scotia Railway, about two chains north of the culvert over Coal Brook in the vertical measures of a fault ; but it is here on the south rise of the Albion synclinal, and its Distribution. crop is known westward about one mile by two pits, one sunk on the side of the New Glasgow and Hopewell road, near the crossing of Coal Brook. and the other on a small branch of the same brook, about one half mile west. Thence the general structure would indicate that its course would be somewhat as shown on the accompanying map, where it is represented that at the McCulloch-brook fault the crop is thrown about seventy chains McCulloch-brook fault the Door succe synchical, the deepest brook fault, south. This seam does not appear in the Bear-creek synclinal, the deepest point in this trough showing only about 800 or 900 feet from the surface to the Acadia (Main) seam. West from the McCulloch-brook fault the

Three and a haif feet seam.

crop turns north-west on the south rise of the Albion synclinal, crossing the old post road to Middle River a short distance west of the Intercolonial Coal Company's railway. Thence it is not known except by a crop on the post road to Truro, near the turning to the private road running south to the Horn farm. This point is shown by the structure of the measures below the seam to be nearly on the axis of the Albion synclinal, and the seam probably crosses the road nearly at right angles to its general course.

Beyond this exposure the course of the crop cannot be followed with accuracy back to the McCulloch-brook fault, and as laid down on the map it must be taken as conjectural, and as merely illustrative of the general structure. The only coal crop known on the north rise of the Albion synclinal between the West and McCulloch-brook faults was met with in laying the foundations for the Intercolonial Coal Company's railway bridge over This is stated to have a thickness of three McCulloch's Brook. feet, and it is probably the seam in question, though it is here carried eastward, and nearer to the centre of the synclinal than might have been expected, by the effect of an east and west fault presently to be described, throwing up the measures on the north side. From this position at the railway bridge the general structure would bring the crop to the McCullochbrook fault, but this being an upthrow on the east side, the plane of the seam is carried by it above the general level of the surface, and the crop does not again appear on the north side of the east and west fault, unless it be represented on the north branch of Coal Brook, which is a considerable distance to the east, by a coal crop a few feet on the north side of the disturbance above alluded to, which it leaves for a few chains, returning to it again.

Farther eastward the north rise of this seam appears to leave the south side of the fault, and on approaching the Albion mines there are indications of its crop on the north side of the Hopewell road about two chains north of the railway bridge near Coal Brook; this, and a similar exposure on the East River at the mouth of the brook, seems to show the general course of the Three and a-half feet seam as far eastward as it is at present known. No other coal seam overlying the black shales has been observed to the west of the East River.

All the greater faults limiting or considerably effecting the distribution of the coal seams, have already been alluded to. Those affecting the underground workings in the different collieries will be mentioned farther on in the detailed descriptions of these workings; but besides these many dislocations of greater or less extent traverse the Productive coal measures, though the greater number of them are of slight importance. These may be divided into three series, those belonging to each preserving a general parallelism in their bearings, thou eral bear and cour know Albi O mea may broo

Rive and west Rive alres sean by v will near been thro the Pott fault

iron whe brid angl nort part nal, belie of th to th

T

In tanc surv

.....

Axis of Albion synclinal.

Coal crop on McCulloch's Brook.

An E. and W. fault.

Coal crop near Coal Brook.

Systems of faults.

nal, crossing Intercolonial a crop on the s south to the res below the he seam prourse.

ollowed with d down on rative of the of the Albion t with in laybridge over ss of three carried eastt have been e described, t the railway McCullochplane of the nd the crop unless it be considerable rth side of s, returning

ve the south e indications wins north of exposure on meral course at present en observed

the distrio. Those ies will be workings; at traverse er of them eries, those r bearings, though a few exceptions are known. They are (A) faults having a general course of N. 33° W. and S. 33° E.; (B) faults having a general bearing E. and W.; and (O) faults having a direction of about N. 67° E. and S. 67° W.; besides these a fourth series (D) may be added having a course of N. 58° W. and S. 58° E., of which several examples have been known, as will be especially seen in the workings of the Deep seam at the Albion mines.

Of these minor dislocations two have been observed affecting the measures near the centre of the Albion synclinal, of which descriptions may be introduced here. The first, which may be called the Potter's- Potter's-brook brook fault, was first noticed on that brook near its junction with the East River. It is a downthrow to the south, apparently of considerable extent, and has an E. and W. direction, the exact bearing from Potter's Brook westward being N. 86° W. It has been traced westward from the East River about a mile and three quarters, and is the same break as has already been mentioned in connection with the Three-and-a-half feet coal seam. My belief is that it will extend across the McCulloch-brook fault, Broken by the by which it would seem to be broken and thrown southward, and thence brook fault. will be found to run across the western portion of the coal field to a point near the intersection of the North and West faults. This supposition has been induced by the fact already stated, that a fault with a southern downthrow seems to affect the crop of the Three-and-a-half feet seam between the Truro post road and the railway bridge on McCulloch's Brook. The Potter's-brook disturbance would thus belong to a more ancient system of faults than that deriving its name from McCulloch's Brook.

The effect of the second of these dislocations is seen at the railway $_{Bridge fault.}$ iron bridge over the East River, just above the town of New Glasgow, where the measures, which, on the right bank of the river above the bridge, are seen with dips somewhat to the south of east at moderate angles, on approaching the fault are suddenly thrown round to a dip of north at a high angle. This turn to the north at this point is probably in part due to an undulation corresponding to a third or subordinate synclinal, which you have observed on the east side of the river, and which, I believe, you have named the North synclinal. But the immediate cause of the sudden turn and high angle of dip in the strata appears to be due to the fault, which has a bearing N. 67° E. at the lower end of the bridge.

ECONOMIC CONSIDERATIONS.

In the treatment of this coal field with reference to its economic importance, it would seem best to divide it up into the different mining areas as surveyed and leased by the Mines Department of the Province, giving

under the heading of each area, descriptions of such collieries as are now in active operation, of workings which have been abandoned, and of railways built and owned by the various coal companies.

Extension of map.

It has therefore been thought proper to extend the map designed to illustrate the region, beyond the area examined, in order to show the connection of the Productive coal field with tide water at Pictou and Merigomish harbours; and with a view of properly filling the topography, a number of roads near the town of Pictou, and a plan of that town, have been taken from a map of the county of Pictou published by Messrs. A. F. Church and Co. of Halifax.

The southern limit of the map will be the parallel 45°.80' of north latitude, while northward it will extend as far as the entrance of Pictou harbour on the Gulf of St. Lawrence; east and west it will reach so far as to include the harbour of Merigomish and the valley of the West River.

The projection of the map is based upon Admiral Bayfield's determination of the geographical position of Pictou light-house at the entrance of Pictou Harbour,^{*} and Betty Point, Merigomish Harbour [†].

GENERAL MINING ASSOCIATION.

General Mining Association.

The history of the acquisition by the General Mining Association of the Royal patent granted to the late Duke of York, giving them possession of all the minerals of the Province of Nova Scotia; of their extended working and exploration in Pictou and Cumberland counties and the island of Cape Breton, and of their final cession of the greater portion of their rights in consideration of certain facilities and franchises granted them by the Provincial Government, is too well known to need rehearsal.

ALBION MINES AREA.

Albion mines

By reference to the map it will be seen that the area of three square miles, selected by this association in the coal field, is the central one of the areas embracing the Productive coal measures. It includes the crops of the two principal seams, the Main and the Deep, both of which have long been worked by the company. Till within a limited period the Albion mines, and some workings on the McGregor seam on what is now called the Fraser area of the Acadia Coal Company, constituted the only regular workings of the Pictou coal field, and upon the coal shipped by this company was established, in the first instance, the reputation of Pictou coal.

Importance of the workings. These workings have now reached a great importance, not only from their considerable extent, but from the number of collieries in active opera-

• Picton light is in 45° 41' 25" north lat., and 62° 39' 19" west long. † Betty Point is in 45° 38' 29" north lat., and 62° 26' 46" west long.

tio cor of ing sep 3, 1 Ma cro abo wor info out (just nor bet 1 oper mac hors box Ί a ve hois and sive pall F and

and oper of comuciter H Stap pose engin Stap abou *Fo* so grithe f

as are now in id of railways

designed to show the conand Merigohy, a number ve been taken A. F. Church

of north latice of Pictou reach so far West River. ld's determie entrance of

iation of the possession of ided working and of Cape eir rights in by the Pro-

quare miles, of the areas crops of the ve long been lbion mines, called the only regular y this comictou coal. t only from ctive opera- .

tion, and from an actual power of production exceeded by very few on this continent. Although these collieries are included under the general term of the Albion mines, it will be necessary to describe them under the following local names, indicating either districts with well marked boundaries or separate working pits: 1, Burnt mines; 2, Crushed mines (abandoned); 3, Dalhousie pit works ; 4, Forster pit works ; 5, Foord pit works, all on the Main seam; and 6, Cage-pit works on the Deep or Cage-pit seam.

Burnt mines .- The Burnt mines inclu le the earliest workings from the Burnt mines. crop of the Main seam, and extend from the west bank of Cast River about one-half mile northwest toward the Dalhousie pits. .aough these workings have long been abandoned in consequence of a fire, I am informed that the pillars have not been crushed, and might still be taken out, should the course of trade require it.


Crushed mines .- The Crushed mines are situated to the deep of those crushed mines just described, their extent being from the east bank of the East River northwest to the Dalhousie pits, a powerful barrier of coal being left between them and the Burnt mines.


Dalhousie pit works .- The Dalhousie pit works are at present in actual Dalhousie pit operation and capable of producing about 800 tons of coal per diem. The machinery at the Dalhousie Bye pit, or drawing pit, consists of one 50 horse-power beam engine, single cylinder, drawing cages containing one box or car holding 1500 lbs. of round coal, by a 4-inch flat wire rope.


The arrangements at bank, shutes and railway near the pit head are of a very complete, substantial and convenient description, and the celerity of hoisting, dumping and screening the coal at the pit head evinces a system and management worthy of imitation elsewhere. This pit has been extensively worked during the past summer, the coal raised being taken principally from the pillars.

Forster pit works .- The Forster pit is a late working of this company, Forster pit and during last season was only irregularly in operation. When in full operation it will be capable of producing from about 500 to 700 tons of coal per diem. The arrangements at the pit head and elsewhere are much the same as those at the Dalhousie pits. The workings of the Forster pit, Dalhousie pit and Crushed mines are pumped from the Engine and Staple pits at the Crushed mines, communication being made for this purpose. The water is lifted by a large double-acting Cornish pumping engine of about 100 horse-power driving the top lift of the pumps in the Staple pit, and the bottom lift in the main or Engine pit, the lifts being about 250 feet each.

Foord pit works .- The Foord pit works, when in full operation, will be of Foord pit so great importance to the coal field that I may be excused for giving the full description which follows of the pits and machinery in so far as







complete at the time of my return from field work. In size and in the perfection of design in the machinery, and in fact of the entire plant, these works will compare most favourably with any on this Continent, and may be considered an important addition to the wealth of the Dominion.

Two principal pits.

Drawing engines. 88

Two principal pits, known respectively as the Foord drawing and pumping pits, have been sunk to the Main seam at a horizontal distance of 960 yards from the crop, reaching a depth of 878 feet; and a third to a depth of 330 feet for the first or top lift of the pumps, the drawing pit being about 40 yards to the deep of the other two.

The drawing engines are two high-pressure horizontal cylinders 36 inches in diameter and 5 feet stroke, or as connected, of about 160 nominal English horse-power. The crank-shaft connecting these engines is 15 inches in diameter and carries a 20-feet drum, included between two 22 feet fly-wheels, which are fitted with powerful friction brakes, by means of which the engines can be stopped almost instantly, should circumstances require. The engines are fitted with slide-valves, moving on anti-friction rollers, and the arrangement of weigh-bars for the throttle, links and brakes is such that one engineer has them under perfect control. The cages in the pits are made of bar steel, weigh about 900 lbs. apiece, and are double decked, carrying four cars or boxes holding 1500 lbs. round coal each. With the moderate piston speed of 250 feet per minute, and allowing full time for all ordinary delays and stoppages, these engines ought easily to deliver 1000 tons of coal on the platform, per day of ten hours, which, with coal from the banks, would make the ordinary production in full operation about 1500 or 1600 tons of coal per diem. The engine house (61 by 35 feet) and all fittings in the pits and around

Engine house.

the pit head are of the most substantial character, the engine house being of cut stone and brick, the foundations of cut stone and concrete, the pillars for the platform of brick, and the timber work of frames, platform and pittimbering, of the best southern pine, a ship load of which was especially selected for these works. The pumping engine is a single cylinder, high-pressure Cornish engine.

the cylinder being 62 inches in diameter and of 9 feet stroke, or 240 nominal English horse-power. This engine is set upon a massive column of cut stone, resting on the solid rock below. The height of this pillar is as follows :--From the foundation (at the surface of the ground) to the top of cylinder pillar 21 feet 6½ inches; thence to the top of the beam pillar 22 feet; and from the top of the beam pillar to the centre of the bearings 4 feet 6 inches; or about 50 feet from the surface of the ground to the bearings.

The cylinder is set over the top-lift pit, the piston-rod, 8 inches in diameter, coming through the cylinder bottom, driving the top set of pumps

umping ngine. dir the is its inc in 91 41

is ix lon cyl safe fire pas is s 400 from

har men tive The 186 J and slop wor the and bar

By

direct, as in the Bull engine, the second and third sets being driven through the beam, which is of wrought iron plates riveted to iron castings. This beam is 34 feet long, 7 feet deep in the middle and 2 feet 4 inches at the ends, its weight being 18 tons, without gudgeons, these being of wrought iron 14 inches in diameter for the central one at the bearings, increasing to 16 inches in the middle, the end gudgeons being 3 inches in diameter, increasing to 94 inches in the middle, and the intermediate for parallel motion rods being 44 inches in diameter.

The pumps, etc., are of the following patterns and sizes :

l'umps.

First or top set lifting pumps, working-barrel, 18 inches diameter. Second or middle forcing pumps, working-barrel, 18 inches diameter. Third or bottom set lifting pumps, working-barrel, 18 Inches diameter. Column pipe, inside diameter, 19 inches.

Both drawing and pumping engines are supplied with steam by a suite of six cylindrical boilers, high pressure, $5\frac{1}{2}$ feet in diameter and 85 feet Bollors. long, fed with water by two donkey engines and pumps of 7-inch steam cylinder, and fitted with the latest appliances for convenience and safety. Flues, furnaces and stacks, are substantially built and lineal with fire-brick.

The General Mining Association own a fine railway, six miles long, from Ballway. the Crushed mines to the loading ground, with branch lines, sidings and passings amounting probably to four miles additional. The loading wharf wharf. is situated on Pictou Harbour, at the mouth of the East River, and extends 400 yards from the shore to 22 feet of water.

Vessels of greater draught than 20 feet are generally loaded with coal from lighters owned by the Company, who also keep a powerful tug in the harbour for the convenience of vessels consigned to them. The arrangements at the wharf and the amount of rolling-stock, including five locomotives, appear to be ample for a shipment of about 3000 tons per dism. The largest amount thus far regularly shipped was during the summer of 1867, when shipments averaged for some weeks 2,400 tons per diem.

The locomotive, car, and blacksmiths'shops are well stocked and arranged, Work shops. and at the machine shop and foundry all small machinery, and even some slope engines of considerable size, (24 inch cylinder), and of very creditable workmanship have been manufactured. In addition to the works described, the Association have built a large number of houses for overmen, workmen and others, and have a full complement of repair and carpenters' shops, barns and other buildings, all upon the property area of the company.

UNDER-GROUND WORKINGS MAIN SEAM.

The first pits at the Albion mines known as the Stair, Store, Engine and Burnt-mines Bye pits, gave access to the workings of the Burnt mines, which extended pits.

bize and in the entire plant, his Continent, wealth of the

ing and pumplistance of 960 hird to a depth pit being about

cylinders 36 bout 160 nomie engines is 15 etween two 22 s, by means of circumstances on anti-friction uks and brakes to cages in the und are double oal each. With wing full time asily to deliver ich, with coal peration about

its and around the house being ete, the pillars tform and pitwas especially

ornish engine, , or 240 nomicolumn of cut pillar is as folto the top of eam pillar 22 the bearings 4 the bearings. , 8 inches in o set of pumps

on the lower level about 250 yards southeast, and 300 yards northwest toward the Dalhousie pits, the deepest pit being the Logine or drawing pit, 199 feet to the bottom of the Main spam. These pits are now entirely crushed in and filled with *debris*. Separated from these workings by a barrier of about thirty yards of coal are the Crushed mines, which were worked from the following pits:

Crushed-mines

Engine pit for pumping	ft,	6	in.	10	Mein	seam.	
bye or No. 1 pit for drawing	"	6	**	**	**	**	
No. 2 pit	"	0	"	42	65	66	
No. 3 plt	"	0	"	46	"	"	
No. 4 pit	**	0	"		"	u	
Up-cast plt	**	0	**	"		**	

Pits Nos. 1, 2, 3 and 4 correspond to the four railway bords or main levels, in former times a pit being sunk for every six working bords.

The lowest level of the Crushed mines extends about 1000 yards southeast from the Bye pit, or about 180 yards beyond the meeting of the three roads near the Big branch bridge, East River ; and from this level at 600 yards from the pit a slope was sunk, running eastward at half across dip, or at an angle of 10°, and from this slope, workings were in successful operation until the fire occurred which exused the Crushed mines to be abandoned. Westwardly the lower level extends about 1200 yards to the barrier of the Dalhousie pit workings, and at about 100 yards from the pit a slope has been driven about N. 48° W. 700 yards.

Foord pits.

Dalhousie pits.

Fears have been entertained by the workmen employed in Foord pits that danger might exist of *holing into* these old work. Now full of water; but according to careful plans, as kept in the office, no point of these deep workings approaches nearer than about 400 yards, or nearly a quarter of a mile, to the Foord pits.

The Dalhousie pits are four in number: 1, Dalhousie Bye pit 250 feet deep; 2, Engine pit of the same depth; 3, Top pit 130 feet deep to the Main seam; and Dalhousie Down-cast pic 440 feet deep through the Main to the Deep seam.

tion of Main seam. The section of the Main seam at the Dalhousie pits is as follows, reduced from the records of the Engine pit :

Coarse coal.	Fl.	In.	
Good coal	. 0	2	
Iron stone	- 4	8	
Good coal.	0	6	
Iron stone	13	3	
Coarse coal, of good quality	0	4	
Coarse coal	0	4	
Iron stone	2	9	
	0	4	

of To wo CO inc at wo ing in WO to 8 8 whi tho witi trai WAS 160 I Carl fron tion wes trav

T desc press The gas, have injut a po repa (Ma:

ards northwest or drawing pit, re now entirely workings by a es, which were

in seam. 6 " " ... " ..

bords or main g bords. 0 yards southng of the three is level at 600 If across dip, in successful i mines to be) yards to the s from the pit

: > Foord low full , no point of , or nearly a

pit 250 feet t deep to the gh the Main

ws, reduced

	Fl.	In.
	0	2
	4	8
	0	6
	13	3
	0	4
	7	0
•••••	0	4
	2	9
	Ð	4

a	r	In.
Coarse coal	2	7
Iron stone	0	5
Coarse coal	4	5
		-
	36	9

To the east of the Dalhousie pits the upper twelve or fourteen feet only of the seam was worked, the bottom coal not being considered marketable. To the north-west, however, the whole seam is worked in the Dalhousie workings, giving some twenty-eight fect of excellent coal, the bottom being coarser merely in appearance. The six-inch parting of ironstone increases going west and encroaches on the fall coal, which is not worked at the Forster pit. Farther west, at the western face of the Forster pit workings, the whole seam appears to deteriorate somewhat, the coal becoming of a dull lustre and shaly texture, and several of the partings increasing in thickness. About twenty-two feet of the lower part of the seam is there worked.

The lower levels of the Dalhousie pit extend 1,100 yards north-west Lower levels. to the Forster pit, dip workings having also been extensively wrought from a slope, the head of which is near the Dalhousie Engine pit, through which steam is supplied to the slope engines. These engines, and also those of the two Crushed mines slopes, are horizontal drawing engines, with connected 24-inch cylinders and 48-inch stroke. They hoisted coal trains of twelve boxes each. The bearings and distances to which this slope was driven are N. 48° W. 920 yards, then, the dip increasing, N. 66° W. 160 yards farther.

From the Forster pit the lower railway bord or main level has been Forster pit. carried 480 yards west, giving an entire length of working of 3,600 yards from the eastern face of the Crushed mines. On account of the deterioration of the seam going west very little coal has yet been taken from the western workings of the lower levels; a slope 150 yards to the dip and a travelling way driven to the crop constitute their extent.

The Foord pit workings under ground consist of the three pits already described and a small amount of narrow work, the levels extending at present about 100 yards north-east and south-west from the pit bottom. The progress of the workings has lately been delayed by an explosion of Explosion gas, which, but for previous precautions and promptness of action, might have proved disastrous. Fortunately however, the men were got out without injury, the loss being that of the horses under ground and the burning of a portion of the timbering and guides of pits. The damage having now been repaired, work will be resumed at once. At the time the explosion occurred (March 27th, 1869) eighty four men were employed under ground.

UNDER-GROUND WORKINGS DEEP SEAM.

Deep seam.

Cage pit.

92

The Deep seam workings are reached by Cage (drawing) and Success (pumping) pits. The capacity of these works is similar to that of the Dalhousie pits, and the over-ground works are of the same design and extent, with the exception of the pumping machinery, consisting of a large horizontal engine driving two lifting pumps.

Levels have been driven about 2,300 yards west of the Cage pit, and for about one mile of this distance the coal above the bottom level, about 250 yards from the crop, is standing in pillars, with the exception of a portion 1500 yards from the pit, where pillar working has been commenced. Eastwardly from the pit the workings have been carried only about 170 yards, where gas becomes so troublesome that work was stopped.

Deep seam sec-

The section of the Deep seam, near the eastern face, is nearly as follows :---

Dark brown carbonaceous fireclay		Fl	In.
Dark brown carbonaceous fireclay		. 4	0
Dark brown carbonaceous shale		0	6
Coarse coal		2	9
Coarse coal		0	-
Coarse coal	worked	2	9
Good coal		1	4
Shale or shaly coal, not exposed		53	-
		3	<u> </u>
		20	1

Cage pit sec-

Going westward the character of the coal materially improves. At three quarters of a mile from the Cage pit the section is :

Good anal		In.
Good coal.	6	6
Very coarse coal holding much iron pyrites, called stone parting	1	6
Good coal	11	9
	-	_
	19	9

Here the seam is at its best, and was all worked, yielding, with the exception of the coarse coal parting, most excellent coal. From the fourth counterbalance to the western face, the bottom bench, ten feet of good coal is worked; the upper portion of the seam has not been proved lately.

SYSTEMS OF WOBEING AT THE ALBION MINES.

System of working.

Piller and bord.

With slight modifications the post and stall, or pillar and bord system of working has been used in the Albion mines since the first openings were made. The practice of this system involves long bords, or working places, and gate roads or inclines, running diagonally across the bords to the main level, at such an angle to the full dip, that the coal can be easily taken to the r runni from stout track. head The t yards Du

baland ful op Engla Gene In level, upper the ba the to Upon loaded cage i ear (s round on the with s In worki on the to 200 interv bords runs d

> on to f the ca it can be req At car is weight crriva

is laid

positio

the railway bord by sleds drawn upon the floor of the seam; by cars running on railway tracks, drawn up to the bords by horses, and withheld from too great a velocity in descending by a drag chain running around a stout post at the head of the incline; or by cars running on a three-rail track, with passings, a drum with a friction brake being so arranged at the head of the incline that the loaded cars in descending draw up the empty ones. The bords are in most cases about 6 yards wide, the pillars from 8 to 12 yards.

During the past two years the new back-balance or self-acting counter- Back-balance. balance system has been introduced at these mines, and is now in successful operation in the Cage-pit workings. This was first used in Lancashire, England, and was introduced into this province by Mr. Hudson of the General Mining Association.

In this system an incline about 10 feet wide is started from the main level, and driven direct to the rise, either to the next level, or above the upper level, as far as it is intended to work the coal. Two tracks are laid in the back-balance, extending from the the main level to within about 20 feet of the top of the incline, where a drum fitted with a friction-brake is firmly set. Upon one of the tracks (say the left for illustration) runs a car or box so loaded with stone as to rather more than counterbalance the weight of a cage running on the right track when loaded with the weight of an empty ear (supposing them to be connected by a wire rope or chain, passing round the drum at the head of the incline) while the weight of a full car on the cage will cause it to descend, raising the weight of the car loaded with stone.

In getting the coal a barrier is left for the main level, and then the first working bord is turned from the back-balance (to the right) and continued on the strike toward the next counterbalance, a distance varying from 150 to 200 yards. Farther to the rise working bords are turned off at regular intervals, the system in the Cage-pit working being, main barrier 21 feet, bords 18 feet, pillars 18 feet. The platform of the back-balance cage runs down to a level with the floor of the main level, and a section of track is laid upon it (as in a pit cage) which is continous (when the cage is in position), with the rise track of the level. An empty car now being run on to this cage, and the brake of the drum being slackened, it is evident that the car will be drawn up the incline by the counterbalance weight, and that it can be stopped by the brake opposite to any of the bords where it may be required.

A temporary track being kept to the working face of all the bords, the car is run into the bord, filled, and again run into the cage, when its increased weight causes it to descend, the speed being regulated by the brake. On its crrival at the main let al. it is pushed from the cage by an empty car, which

and Success that of the and extent, large hori-

age pit, and level, about ception of a been comcarried only vas stopped. s nearly as

	Fl	In.
	4	0
	0	6
	2	9
	0	9
ked	2	9
	1	4
	5	0
	3	0
	20	1

s. At three

Ft	ln.
 6	6
 1	8
 11	9
	-
19	9

s, with the the fourth f good coal ately.

d system of nings were ing places, o the main ly taken to Economy of the in

in its turn goes through the same process. As an example of the expedition and economy of this system, I may mention that one boy, at \$0.60, can at the Albion mines brake down from 275 to 800 boxes of coal, holding 1500 lbs. of coal each, per day of ten hours.

Fire damp.

In the working of both the Main and Deep seams fire-damp or light carburetted hydrogen gas is sometimes given off the coal, in quantities which not only prove troublesome in requiring safety-lamps and other precautions, but also sometimes cause explosions disastrous to life and property, in spite of all precautionary measures. Soveral serious explosions have occurred in the older workings, in which not only have men been seriously injured, but the coal in the seams has been ignited, threatening the entire workings with destruction. In fact, so alarming did one fire from this cause become that it was deemed necessary to turn the water from the East River into the workings (the present Crushed mines) as the only possible means of extinguishing the flames. The greatest care is taken to prevent these disasters, to which all the mines of this region are liable, stringent rules being provided with regard to the use of the lamps; and by order of the Inspector of Mines, danger signals are posted, beyond which open lamps cannot be taken.

Precautions at the Albion mines.

At the Albion mines the greatest precaution is observed; barrels of water being kept in every working bord, and several small cannon are kept constantly loaded when gas is feared, to extinguish it if possible by concussion of the air. With all this care a blower of gas will sometimes ignite, generally from a blast, and become troublesome. Into the crack from which one of these blowers appeared, an inch copper tube was driven, and the gas ignited, when a flame was produced two feet long, which burnt continuously for six weeks. Against these explosions the only safeguards appear to be the most perfect ventilation, and cutting instead of blasting the coal.

The working of seams of coal of the size of the Main and Deep is at best a very difficult problem, requiring great care and experience. The explosions, fires and inundations to which the greater portion of the Crushedmines workings have been subjected have proved the immediate causes of the *crushes* extending over these workings, and also over a portion of the workings of the Dalhousie pits, resulting in the loss of several of the Crushed-mines pits, and a large amount of pillar coal. The original cause of these crushes, however, has been from an inadequate scale of pillarage, the large size and considerable angle of the seams requiring pillars of an extent proportionally much greater than those required in most of the English coal fields, where, as a rule, the seams are of moderate size and the angle of dip quite low.

Difficulties of

working great

Inadequate pillarage.

Faults.

Very few faults have been struck in the workings of the Albion mines. Three were met in the Crushed mines dip-workings of the east slope. The

first h dip slo secon it is a first a downt distan Was st a few be ar S. 889 ant di The small though is N. (some :

The lows : The Carmi No. 3

Wo first b Fraser sent co Att the wo been o which description

In t slope, Adi bank o

t \$0.60, can holding 1500

amp or light n quantities ad other prend property, blosions have en seriously g the entire m this cause m the East nly possible to prevent e, stringent by order of which open

els of water be kopt conconcussion nite, generom which nd the gas ontinuously opear to be coal.

p is at best The exploe Crushedcauses of tion of the al of the ginal cause pillarage, lars of an f the Enge and the

ope. The

first has a course of N. 21° W, being a downthrow east of 40 feet at the dip slopes and running out to 3 feet at the lower level of Engine pit. The second is still farther, being at the end of the slope; its course is N. 10° W.; it is a downthrow castward of 14 feet. The third is one connecting the first and second and not cutting the first; its course is S. 78° E.; it is a downthrow to the northeast of about 50 feet, where proved at about half distance between the first and second faults. Near these faults the gas Gas near taults. was struck which caused the fire in the Crushed mines. Besides these three a few small faults are found in the workings of both seams, which appear to be arranged in two systems, the one running N. 33° W., the other S. 88° E., which, it will be observed, are the courses of several of the important disiocations affecting the general distribution in the coal field.

The parallelism of the cleats or joints of the coal, and also of numerous Cleats. small faults of a few inches throw, in the Deep seam, is quite noticeable though by no means exceptional. With very few exceptions their course is N. 58° W., while in the Main seam no marked parallelism is observed, some running N. 67° E., others S. 88° E., N. 38° W. and N. 58° W.

ACADIA COAL COMPANY OF NEW YORK, U. S.

The Acadia Coal Company own three mining rights, which are as fol-Acadia Coal lows :

The Fraser area, south of the General Mining Association's area; the Carmichael area, southwest of the General Mining Association's area; and No. 3 area, lying to the south of the Fraser area.

FRASER AREA.

Workings have been carried on for many years upon the Fraser area; Fraser area, first by the General Mining Association, and more lately by Mr. J. D. B. Fraser, of Pictou, from whose possession it passed by lease to the present company.

Attempts have been made by former owners to work the Deep seam on McKenzle pit. the western portion of the area at the McKenzie pit, and a slope has also been driven some distance on the crop of the Third coal seam, both of Deep and which workings are now abandoned, and therefore require no special ^{Third seams.} description. The present workings are confined to the McGregor seam and two openings on the Oil-coal.

MCGREGOR COLLIERY.

In the McGregor colliery the openings consist of No. 1, an adit, No 2, a McGregor colslope, and No. 3 a pair of slopes.

Adit No. 1 was opened by the General Mining Association on the left No. 1 Adit. bank of Coal Brook, near the crossing of the Middle River road, and driven

N. W. a distance of about 800 yards. The seam was irregularly worked by the General Mining Association and Mr. Fraser, but is, I believe, for the present abandoned.

No. 2 slope.

No. 8 slopes.

Slope No. 2 is a single slope to the lower level of No. 8 slopes, and was formerly the working slope, but is now used only as a travelling way. It stands on the left bank of Coal Brook near the mouth of No. 1. Slopes No. 8 are the principal working. Their situation is 170 yards S. E. of No. 2, on the right bank of the brook. Their total depth is 510 feet. Main levels extend 260 yards N. W. and but 20 yards in the contrary direc-The dimensions of the slopes are : Drawing slope (a double railtion. way track) 9 feet post, 9 feet cap and 14 feet ground sill. The tracks are all of T iron 25 lbs. to the yard. The second slope, a travelling way for horses and men, is separated from the drawing slope by a 14 feet barrier of coal; its height is the same as that of the drawing slope, with 6 feet cap and 8 feet ground sill. A temporary engine is of 14 nominal English horse-power, with a horizontal single cylinder, driving the hoisting drum by shafting with clutch gearing; and also pumping through the Fleming pump pit by a wire rope running over sheave pullies to the pump bob.

In working the McGregor seam the upper coal (included in the upper six feet of the seam) is the only portion taken out, the lower bench being unsaleable. The seam is found to rapidly improve going west, as will be seen from the following sections:

Upper coal.

McGregor seam, upper coal.

Good and	At No. 2 slope. Ft. In.	At west Ft.	tern face
Good coal		-	9 6
Good coal	3 0	-	0
	5 9	7	2

Near the western face, the bord and pillar system with incline gate roads has been commenced. Elsewhere in the working the back-balance system is used.

OIL-COAL WORKINGS.

Oil-coal.

Two slopes have been sunk upon the Oil-coal scam, namely the Fraser mine on Coal Brook, near No. 3 slopes, and the Stellar mine on McCulloch's Brook. The principal value of this scam consists in the large quantity of oil contained in the bench mentioned as oil-coal in the general section, which in former years was extensively worked, the oil coal or *stellarite*, as it has been named by Professor Henry How, who first described it, selling for a high price for gas-making and distillation. The present low price of coal-oil from the extensive working of petroleum in this country and the United States, combined with the high tariff on imported coal i ing of doned As

Appen large of From and qu thickn Grovo duced Fraso

For MoCul though no coa in prot seam o lent to was on point i distrib

The near th of We McGre 140 ya The sured

> Bro Bla Bro

Go Go Lig Go Co

> Go Co Co

arly worked ieve, for the

es, and was ig way. It 1. Slopes ds S. E. of feet. Main rary direcdouble rail-The tracks ing way for t barrier of 6 feet cap nal English ig drum by e Fleming p bob. the upper ench being , as will be

cline gate ck-balance

the Fraser on McCule quantity al section, *ellarite*, as cribed it, to present m in this a imported coal imposed by the United States, have combined to render the working of this seam unprofitable, and both workings are for the present abandoned.

As the quality of this peculiar coal will receive especial attention in the Appendix to this report, I will merely state in conclusion- that from the large content of oil this seam must at some time prove of considerable value. From pits sunk by the Acadia Coal Company it would appear that the size and quality of the Oil-coal bench improves towards the east, the greatest thickness (1 foot 10 inches) being procured in a pit sunk at the corner of Grove street and Pennsylvania avenue in Acadia village, which coal produced 120 gallons of crude oil to the ton; the average obtained from the Fraser mine being about from 60 to 65 gallons per ton.

CARMICHAEL AREA.

For many years no workable coal was known to exist to the west of the carmichael McCulloch-brook fault, on which the Albion coal seams are lost; and though many attempts were made to ascertain the position of these seams no coal was found until the 18th April, 1865, when Mr. Truman French, in prospecting for the Nova Scotia Coal Company, discovered the fine seam of coal now known as the Acadia seam, and presumed to be equiva-Acadia seam. lent to the Main seam of the Albion mines. The first opening of this seam was on the area under consideration, near its western boundary, from which point it was traced north and south, as described in treating the general distribution of the coal seams.

ACADIA COLLIERY.

The Acadia colliery, locally known as the Acadia west slope, is situated Acadia colliery. near the south-western corner of the Carmichael area, and within the village of Westville. Two slopes, corresponding in dimensions to the No. 3 McGregor slopes, have been sunk on the Acadia seam to a depth of about 140 yards from the crop.

The soction of this seam and the strata immediately overlying, as measured in the air shaft of this collicry, is as follows:

				Ft	ln.	
Brown carbonaceous shalo			••	4	6	
Black bituminous oil shale			••	0	7	
Brown carbonaceous shale			••	6	6	
		Ft. 1	n.			
Good coal, (1st bench) Good coal, (2nd bench) Light arenaceous fireclay or holing Good coal, (3rd bench)	Fall seal	2	9			
Good coal, (2nd bench)	S Fait coat	3	6			
Light arenaceous fireclay or holing		0	3			
Good coal, (3rd bench)	1	3	8			
Coarse hard coal with iron pyrites, easily separated by dressing from the other coals	Damah and	0	1			
Goou coal, (41b bench) Coarse coal of fair quality	> Bench coal	32	3			
Coarse coal of fair quality		2	4			
Coarse coal not taken out	j	2	4			
				18	2	
				29	9	

Above the section given, no details for a column of strata can be procured, no record having been preserved of the numerous pits in the overlying measures. The remains from these pits, however, will enable me to state that at this colliery the seam is overlaid with a great mass of barren measures, consisting of black and brown carbonaceous and argillaceous shales, with occasional bands of dark arenaceous shale, and at least two thin bands of thinly laminated sandstones of a general white colour with black partings, as in the sandstones described in the Forster pit section. Under the seam there is a yellowish-drab *Stigmaria* underclay of at least four feet in thickness. The measures are then concealed for forty-two feet, at which point a heavy bedded sandstone appears, of a light brownish-drab colour, containing, where exposed in a quarry near the Acadia slope, large *Stigmaria* roots well preserved, as well as occasional stems of *Lepidodendron*.

No faults.

Counter-balance system.

Black shales

At this colliery the seam has been proved to be without fault, by the main level, which now extends about 500 yards south and 400 yards north, the exact direction across the area being N. 41° W., (or N. 18° W. magnetic) corresponding to the dip of the seam, N. 49° E. (or N. 72° E. magnetic), which varies only in inclination, being 19° at the surface and about 28° at the lowest level. The under-ground workings are on the counterbalance system, and are remarkably regular and well laid out. Counterbalances are driven 15 feet wide and 100 yards apart, throughout the workings. An air course 8 feet wide is also driven up at 10 yards to the left of each counterbalance. Working bords are 15 feet in width, with 15 feet of pillar, 75 feet of barrier being left above the main level.

MACHINERY.

Machinery.

Drawing engines. The platforms at the head of the slope are roofed in. They extend from the mouth of the slope to the banks, and also to the shutes over the railway track. At this mine the fine slack is not sold, being carefully screened out, the rest of the coal being divided into two sizes, round and chesnut. The drawing engines were built in New York, and are fair specimens of the best type of American engines, being compact and casily handled, with none of the slightness of design usually observable in American machinery. They are horizontal high-pressure connected engines, 16 by 48 inch cylinders, working by a 24-inch pinion into a 16fect spur-wheel on a 14-feet drum. The engine house is of brick and cut stone, with a corrugated iron roof. Pumping is effected by a small donkey engine, which is also arranged to hoist bank coal to the screening platform, the quantity of water in this mine being so insignificant that a twoinch column-pipe is sufficient to deliver it. I seco Aca four

T to b sales now

U pressoan occu fault with is th it m

T abou Wes Mine collie railw Acad bour feet in he up o

Tl Acad aven class Tl macl

REPORT OF MR. EDWARD HARTLEY.

SHCCND SHAM.

The discovery of the Acadia seam was followed by the discovery of a second seam. second seam, underlying at about 160 feet, by Capt. Blacker of the Acadia colliery. At the pit sunk by him the following thickness was found :---

	r.,	In.	
Shaly coal		10	
Good coal	7	8	
	-	-	
	11	6	

The bench known as good coal seems, from the specimens I have seen, to be of a shaly character, and none that has come before me would be saleable. On the Carmichael area this is opened by only one trial-pit, now filled up.

AREA NO. 3.

Upon the No. 3 Acadia area no coal has been found, but from the Area No. 3. presence, as proved by trial-pits, of the black shales overlying the Main seam, it is probable that the representatives of this and underlying seams occur beneath a portion of this area to the west of the McCulloch-brook fault. Of the size or character of the coal no information can be obtained without extensive prospecting. The only opening which is near this area is the Culton adit, and from the strike of the Culton seam at that point, it may be presumed that it will continue on to No. 3 area.

RAILWAY.

The Acadia Coal Company have built a fine single-track railway of Railway. about three and a half miles in length, the main line extending from the West slope to the track of the government railway at a point near Coal Mines station, and passing through the Acadia village near the McGregor colliery, with which it is connected by sidings. From the junction at the railway station the coal is conveyed over the government railway to the Acadia loading ground at Fisher's Grant, on the east side of Pictou har- Loading bour, near the entrance. The shipping wharf extends into the harbour 850 feet to 26 feet of water at low tide. It is a well built structure, 20 feet in height, with shutes at both sides and end, empty trains being made up on a centre track.

BUILDINGS.

Thirty double houses have been provided for miners and labourers at the Buildings. Acadia village, which is very tastefully laid out in regular streets and avenues, the houses being very substantially built, and of a much better class than it is usual to provide for like purposes.

The rest of the plant at both slopes, including the blacksmith and machine shops, office building and overmen's houses, is very complete.

ta can be proits in the overil enable me to mass of barren ad argillaceous cleast two thin our with black ction. Under least four feet feet, at which h-drab colour, slope, large of Lepidoden-

It, by the main rds north, the W. magnetic), E. magnetic), nd about 23° the counterroughout the) yards to the ridth, with 15 el.

They extend ates over the ng carefully 3, round and ck, and are compact and observable in connected on into a 16rick and cut mall donkey cening platthat a two-

INTERCOLONIAL COAL MINING COMPANY OF MONTREAL.

Intercolonial Coal Company. Two mining areas are owned by this company, the Bear Creek area to the south of the Carmichael area of the Acadia Coal Company, and the Sutherland area, which lies to the north of the area of the General Mining Association.

BEAR CREEK AREA.

Bear creek area.

The Acadia seam was opened upon this area soon after its discovery in 1865, at a point known as Campbell's pit, near the north line of the area, and from this pit, as worked by the then owners of the area, and subsequently by the agents of this company, a considerable amount of coal was taken for consumption in the immediate neighbourhood. After a careful survey by Mr. William Barnes of Halifax, a competent mining engineer, (which survey will again be alluded to) the company decided upon the location of the present colliery.

DRUMMOND COLLIERY.

Drummond colliary. The erection of buildings and machinery at this colliery and the first work at the present slopes was commenced about November, 1867, since which time works of considerable importance have been erected, a railway has been built, and a large amount of coal (about 70,000 tons) has been shipped.

The section of the Acadia seam at this point is as follows, the measurement being taken in the air shaft of the colliery :

Good coal with a smooth parting two feet nine inches from the bottom,	- /*.
(Juli Coul)	9
angle gray sold precisely; it varies slightly in thickness (holing)	3
Good coal, top bench	6
Gray hard coal, giving a pink ash. 5 Good coal, second hench 0	6
Good coal, second bench	6
Coarse coal, not worked	1

18 7

UNDER-GROUND WORKINGS.

Under-ground workings. The present workings consist of two working slopes driven about 900 feet from the crop of the seam, the dip being about 16° at the surface, decreasing to 14° at the lower level, at 730 feet from the surface. The size of these slopes is 9 by 9 feet, with a central barrier of coal between them of 28 feet, each slope having a single track and travelling-way. Main levels for two lifts have been driven from the slopes *north* and *south* upon the seam, the north levels being worked from No. 1 slope and the south from No. 2; thus far I believe the lower levels have been most extensively worked, a considerable amount of coal being left

nea det to reg get pan bal

wa

ha or siz on por coa nu for in s fro lift sav noi fitt me en

> the Poisin join the B. ball ting tree

REPORT OF MR. EDWARD HARTLEY.

near the crop for safety. I have not had an opportunity of examining a detailed plan of the workings, but my inspection of them would lead me to believe that the system of pillarage is planned with more than usual regard for safety. Both the post and stall and counterbalance systems of *getting* the coal were at first tried with a view of ascertaining their comparative economy, and I believe that Mr. Dunn has selected the counterbalance system for the future working of the mine.

But little water has as yet been met with, and it is at present raised by water cars, no pump having been found necessary.

OVER-GROUND WORKS.

The arrangements at the surface seem exceptionally well planned and Over-ground have given great satisfaction. At the head of the slopes a large heapstead or covered screening platform is creeted for the separation of different sizes and qualities of coal, and for banking ou. The coal boxes are drawn on to this platform in trams of from five to twelve (holding from 500 to 600 pounds each) and thence delivered by dumps on to the screens, where the coal is separated, as at the Acadia colliery, into three sizes : round coal, nut coal and slack. The platform extends over eight railway tracks, four for each slope; its floor is level with the top of the bank, for banking out, and in shipping bank-coal a railway track is run along the foot of the bank, and from this level the bank cars are raised to the main platform in a cage lifted by a small donkey engine, which is also arranged to drive a circular saw for the car shop of the colliery.

The drawing engines are horizontal connected engines of about 50 Engines. nominal English horse-power; they are of Scotch manufacture, and are fitted with an extremely ingenious arrangement of friction gearing, by means of which the two slopes may be worked independently, by one engine, a matter of great convenience.

RAILWAY.

The railway of this company extends from the Drummond colliery to Railway. their shipping wharf at Granton on the Middle River, near Abercrombie Point, the position of which will be seen on the map. The main line of single-track railway is laid with 56-pound rails, with the new steel scabbard joint, which has proved so successful on the Pictou and Truro branch of the Nova Scotia railway. This railway was built in 1868 by Mr. Joseph B. Moore, contractor, in the most complete manner, the track being well ballasted with broken sandstone and a coarse conglomerate from the cuttings near Waters's Brook, the culverts of cut stone, and the bridge of trestlework with cut stone foundations.

The rolling stock of this railway consists of three locomotives, miscel- Rolling stock. laneous platform and construction cars, and sixty new coal waggons carry-

REAL.

ear Creek area pany, and the Jeneral Mining

ts discovery in ne of the area, rea, and subseint of coal was After a careful ning engineer, ided upon the

y and the first r, 1867, since ted, a railway ons) has been

the measure-

bottom,	Ft.	In.
	5	9
•••••	0	3
	5	6
• • • • • • •	0	6
•••••	4	6
••••••	2	1
	18	7

n about 900 the surface, urface. The coal between welling-way. s north and No. 1 slope levels have al being left

ing from six to seven tons of round coal each, twenty of which were built at the Drummond colliery car shop. In connection with the railway are provided at the collicry, car shops, locometive-sheds and weigh-houses. The length of the main line of railway from the colliery to the wharf is about seven and one quarter miles, which, with sidings, turn-outs and standing tracks at the colliery, will probably raise the total length of single track to about ten miles.

Shipping wharf.

f. The shipping wharf of the Intercolonial Coal Company is a fine structure of wood upon stone and crib-work piers, extending in a curve into the channel of the Middle River to about 22 feet of water. The arrangement at the platform of the wharf is such that there is a slight incline of one track downward from the shore to the end of the wharf, and thence a further down grade on a second track back to the shore, the design being that as fast as coal is required at the shipping places or *shutes*, the full cars are allowed to run by their own gravity to the point required, whence, on being emptied, they will again return by their own weight to the shore, to be made up into *empty* trains. They are switched back at the end of the wharf on to the *empty* or inside track, running parallel to the *full* track, upon which they are pushed by the locomotive in coming from the colliery. This arrangement has, I believe, given great satisfaction, as it results in a saving of the horses usually necessary for handling coal cars at the shipping wharves.

The railway and wharf were opened for traffic about the 1st of October, 1868, and before the close of navigation several thousand tons of coal were shipped. During the present season the colliery has been in successful operation, and a considerable quantity of the coal has found a market in the provinces of Ontario and Quebec.

In the description of the general distribution of the coal in the Bear Creek synclinal it has been stated that at a few hundred yards to the south of the Drummond Colliery the crop of the Acadia seam comes against the West fault. The fact that the crop of the seam was here lost upon a fault "with a S. W. upthrow and a bearing of N. 10° W." magnetic, (or N. 33° W. astronomical) was proved and stated by Mr. Barnes. A few yards to the west of the spot where the coal of the Acadia seam was lost another seam of inferior coal, about three feet in thickness, wa found, and beyond it, to the south-west, a second fault with a south-west upthrow was observed, bringing up red and gray sandstones. These sandstones I have examined and believe to belong to the Millstone Grit series.

The first fault mentioned appears to coincide in position and bearing with the general run of the West fault, and, as it will certainly be the western boundary of the workable coal, I have in the map shown it as that fault, but it is quite possible that here the great West dislocation may turn

West fauit.

a fo

pro tha of t 70 rea col the

bee it, pro Mo wil few tion Fan

in

are the lar rais the abo

REPORT OF MR. EDWARD HARTLEY.

a few yards, leaving a small patch of the lower portion of the coal measures to the west of Mr. Barnes' first fault, its throw being completed by the second fault found by Mr. Barnes, bringing up the Millstone Grit.

The amount of coal of the Acadia seam removed by this fault, as at present understood, will be unimportant. This is known from the fact that the measures overlying the seam have been traced along the east side of the fault, and as they dip at very low angles it is probable that only some 70 or 100 yards of coal next the crop will be cut off by the fault. No reason is at present known why the second levels from the Drummond colliery should not run around regularly to the south-eastern portion of the area.

SUTHERLAND AREA.

But little work has been done upon this area, and no coal has as yet sutherland been opened. It will be seen that the North fault runs diagonally through it, cutting it into two portions. To the south of this fault the area is probably underlaid with the lower seams or a portion of them. The Montreal and Pictou seam, and any seams which may be found above it, will, if no dislocation exist, turn to a westerly dip upon this area, and at a few chains from the east line their crops will come against the fault.

The coal in this area might, perhaps, be successfully worked in connection with the Montreal and Pictou area, and a small portion of the northern part of the area of the General Mining Association.

NOVA SCOTIA COAL COMPANY OF NEW HAVEN, CONNECTICUT, U. S.

This Company own one mining right of three and one-half square miles Nova Scotia in extent, known as the French Area.

FRENCH AREA.

This mining area is situate to the north and west of the Carmichael French area. area of the Acadia Coal Company. The workings consist of a slope upon the Acadia seam, driven 236 feet from the crop, from which a few irregular working places have been opened and several hundred tons of coal raised. The angle of dip is here 28° at surface, increasing to 35° at the bottom of the slope. A soction of the Acadia seam was measured about 140 feet down the slope, and is as follows, the measurements being reduced to thicknesses at right angles to the plane of the seam:

ACADIA SEAM.

Ft. In. Acadia seam.

Good coal, not seen, the thickness and quality being on the anthority of	f		
Mr. T. French, agent of the Nova Scotia Coal Company		2	6
Good coal		4	8

hich were built railway are proh-houses. The wharf is about and standing single track to

fine structure into the channgement at the of one track ence a further being that as full cars are , whence, on the shore, to the shore, to the shore, to the end of the te *full* track, a the colliery. as it results al cars at the

t of October, of coal were in successful a market in

Dark brown arenaceous fireclay, compact and hard ; the thickness varies,	Ft.	. In
the average being	0	10
Shary coar and dark prown coarse arenaceous firectay in this hada known	2	9
as stone parting	0	9
Dark brown arena ceone finealan	2	3
Dark brown arenaceous fireclay	0	01
Coarse good coal, giving a reddish ash	1	0
Dark brown soft fireclay parting	0	0
of the coal is given on the authority of Mr. French	2	4
	17	2

SECOND SEAM.

Second seam.

The section of the second seam at the pit a short distance west of the Nova Scotia slope, is stated by Mr. French to be as follows:

Shale and cost	Ft.	In.	
Shale and coal	3	0	
Good coal	9	0	
	_	_	
	12	0	

NOVA SCOTIA COLLIEBY.

Nova Scotla Colliery.

Rallway and wharf.

West fault.

Until the present season the opening on the Acadia scam has lain idle, but the crection of works is now in progress, and it is hoped that the colliery will be in active operation by the opening of the season of 1870. A survey has been made and ground broken for a railway, and a wharf is being built near the Intercolonial Coal Company's shipping wharf on the Middle River. It is designed that the colliery shall be capable of shipping some 600 or 700 tons of ceal per day.

The exact position of the spot where the crop of the Acadia seam will be lost upon the West fault, upon this area is still an uncertainty. The seam has already been found 396 yards to the north-west of the working slope, and could probably be traced a short distance farther. As the angle between the strike of the seam and the bearing of the fault is very small, the dislocation will encroach but little on the deep coal at this mine, for a considerable distance from the slope. In this connection may be mentioned an adit on the right bank of McLeod's Brook near its junction with the Middle River, locally known as French's Tunnel. This was driven for some distance eastwardly upon a bed of several feet in thickness of black shale and shaly coal, which, at one time, was imagined to represent the Acadia This bed is however situated to the west of the West fault, and seam. it would appear to belong to the Millstone Grit. As it is supported by a Stigmaria underclay it may, in spite of its impurity, be considered a true coal scam, but is not likely ever to prove of any value.

M

Mining Compa The n line of mence pit up seam. Direct Brain pit are Acin sinl S. 43 upon

> Co Bl Sa Fi Bl Co

Bl

At drive measu

> Fi C Fi C

Ac meas 30° (shaft

REPORT OF MR. EDWARD HARTLEY.

MONTREAL AND PICTOU COAL COMPANY OF HALIFAX, NOVA SCOTIA.

The Montreal and Pictou area is situate to the north of that of the General Montreal and Mining Association, to the west of the Sutherland area of the Intercolonial Company, and is bounded on the east by the east bank of the East River. The northern limit of the Productive coal measures upon this area is the line of the great North Ault. As yet no regular works have been commenced, though the company have been at considerable expense in sinking a pit upon what has been known as the Montreal and Pictou, or Haliburton seam. From verbal information given me by Mr. Haliburton, Managing Director of the company, and a journal of progress kept by Mr. William Brain, former agent of the company, the following facts with regard to this pit are submitted.

According to Mr. Brain's record, the following strata were intersected section vertical in sinking; the thickness being given vertically to horizon, the dip being S. 43° E. (or S. 20° E. mag.) < 65°. The descriptions of strata are based upon a personal examination of the pit debris:

	Ft.	In.	
Bluish-gray argillaceous shale	13	0	j
Compact light-gray sandstone	0	10	j .
Black arglilaceous shale and fireclay interstratified with one another	10	0	
Coal (bench a)	10	6	
Black carbonaceous fireclay	10	6	
Sandstone, the colour not given	3	0	
Fireclay with arenaceous bands	3	0	
Black carbonaceous shale	3	0	
Coal (bench b)	9	0	
Coarse coal and shale (bench c)	2	0	
	64	10	

At a depth of 100 feet from the surface, a cross-cut or stone drift was driven on the underlying measures, intersecting the following strata, the measurements being taken on a horizontal line : Horizontal

	Ft.	
Fireclay	9	0
Coal (bench d)	2	6
Fireclay	9	0
Coal (bench e)	15	0
•	35	6

According to the record these strata must have been in the disturbed measures of a fault, as the section of the shaft shows angles varying from 30° to 85° of overturn or northerly dip. From the level at 100 feet, the shaft was sunk to a depth of 177 feet, without getting the benches of coal shaft sunk.

17 2

west of the

Ft. In. 3 0 9 0 12 0

as lain idle, hat the col-1870. A a wharf is harf on the ble of ship-

cam will be he seam has slope, and etween the dislocation posiderable an adit on he Middle for some plack shale he Acadia fault, and rted by a red a true 105

section.

d and e, and in the bottom of the shaft a bore-hole was put down 27‡ feet further, passing through sandstones, shales and fireclays only. At a depth of 163 feet from the surface a cross-cut was then driven from the shaft to bench a, passing through bench b, which was only five feet in thickness. With regard to work done in this bench, the following information was obtained from Mr. Haliburton; the workings, being full of water at the time of my visit, could not be examined.

"The upper bench (a) where cut by the stone drift from the pit was ten feet six inches in thickness, yielding three and a-half feet of workable coal; upon this bench a level was driven seventy yards south-west. The thickness was at one timo reduced to two and a-half feet, after which it increased to twenty-five feet, yielding fourteen and a-half feet of workable coal, the size increasing and quality improving going westward."

Cross-out and bore-hole.

Level

ross-out.

"At sixty yards west of the pit a stone drift was driven across the dip through the underlying measures eighty-four feet, and a bore driven thirty-four feet farther without meeting any of the lower benches (b, c, d, e) of coal. The strike at the western face was due west (or S. 67° W. astronomical) and turning rapidly toward the north-west."

Fireclay.

In driving the western drift twelve feet of dark brown carbonaceous fireclay were intersected, of which some 300 tons were taken out and sold to the Crown Brick and Pottery Company, of New Glasgow, at \$0.75 per ton, and I am told proved of very good quality. Eastward from the Montreal and Pictou pit the upper bench (a) was found to rapidly thin and deteriorate, and work in that direction was soon stopped.

In explanation of the facts just given it can only be said that it is probable an east and west dielocation runs quite near the Montreal and Pictou pit, bringing the lower benches (b, c, d, e) into the position in which they were found, the exact direction and dowthrow of which have not been properly observed while the workings were in progress.

A small seam has been proved upon this area upon the old road to Fraser Ogg's quarry, the thickness of which is given by the Montreal and Pictou Company's record as eighteen inches. The coal from this pit resembles the Stellar oil-coal from the Frazer mine of the Acadia Coal Company, and burns in much the same way, igniting with ease and throwing off small sparks or jets of flame ; and it is possible that it is the representative of the Stellar seam on the north rise of the Albion trough. Its stratigraphical distance from the Montreal and Pictou seam appears to be about 200 feet, but with the possibility of intervening dislocations this may be far from correct.

I have already alluded to the possibility of coal beds being found overlying the Montreal and Pictou seam, and to several unproved crops which

Oil-coal.

are kn seam . to the

> Of or par

notice Coal (The hole n where probab cated, repres portion McCu no sta Inc prepar region their e to mal lished Repor in Pic

season

are known to underlie the supposed Oil-coal; one, probably representing seam A of Section 4, is seen upon the old quarry road, near the brick-yard to the north of the Montreal and Pictou pit.

MESSRS. SINCLAIR AND HALIBURTON'S CULTON AREA.

Of the mining areas lying to the west of the East River, either wholly Sinciair and Haliburton's or partially underlaid with the workable coal seams, there remains to be Culton area. noticed only one, the Culton area, lying to the south of the Intercolonial Coal Company's Bear Creek area.

The Culton adit has already been described. This opening, with a bore- Culton adit. hole near it, seems to prove the existence of a seam of six feet in thickness, where undisturbed, of good coal, on the northern portion of the area. The probability of a second seam has already been alluded to, and if, as indicated, the Culton seam is the equivalent of the Main or Acadia seam, representatives of the lower seams of Section 4 should underlie a small portion of the area probably bounded by the West, the South, and the McCulloch-brook faults; but as no openings exist upon any such seams no statements can be given of their size or quality.

In conclusion I would state that an Appendix to this Report is in course of Appendix with preparation, in which descriptions and analyses of the different coals of this coals. region will be given, together with the results of such practical trials of their economic value as steam and gas producers as I have been enabled to make ; together with a collation of many facts and analyses already published which could not be conveniently introduced into the body of the Report. In the Appendix will also be noticed several deposits of iron ore Notice of iron in Pictou county, which have received examination during the past two seasons, with assays and analyses of the specimens obtained from them.

I have the honour to be,

Sir,

Your w + obedient servant,

EDWARD HARTLEY.

lown 271 feet . At a depth m the shaft to in thickness. ormation was water at the

e pit was ten of workable -west. The fter which it et of worktward."

ross the dip bore driven 105 (b, c, d, S. 67° W.

irbonaceous ut and sold \$0.75 per I from the apidly thin

t it is prontreal and position in hich have

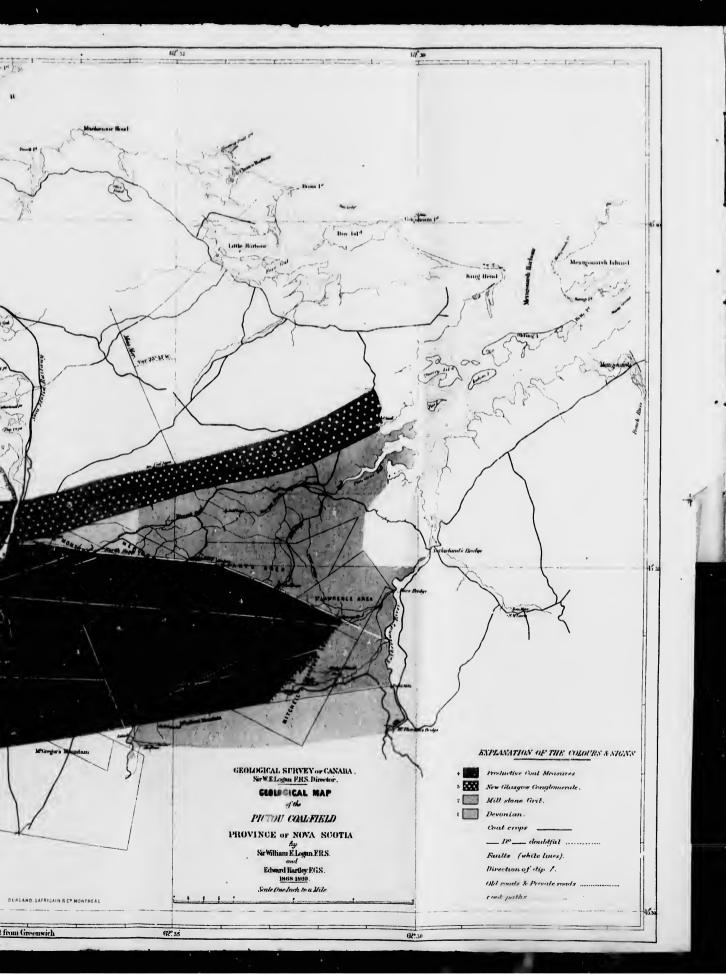
id to Frantreal and n this pit adia Coal nd throwthe repreugh. Its ears to be tions this


und overps which











REPORT

ON THE

COALS AND IRON ORES

07

PICTOU COUNTY, NOVA SCOTIA,

BEING AN APPENDIX

REPORTS ON THE PICTOU COAL FIELD,

BY.

MR. EDWARD HARTLEY, F.G.S.,

MINING ENGINEER TO THE GEOLOGICAL SURVEY.

The following Report will furnish information concerning the economic value of the coals of Pictou County, Nova Scotia, together with a notice of some localities of iron ore likely to become of interest from their proximity to the Pictou coal-field; these deposits of iron ore having received examination during my field work o^c the years 1868-69. It will be divided into three sections :—(I) Descriptions and analyses of Pictou coals; (II) Reports of practical trials of Pictou coals as steam and gas-producers, and for other purposes of the mechanic arts;—(III) Iron ores and their occurrence in Pictou County.

I.

DESCRIPTIONS AND ANALYSES OF PICTOU COALS.

A number of published papers and reports contain analyses of coals rom the Pictou region; but with few exceptions, these publications are out of print, or otherwise inaccessible to the general public. In this section it is proposed to bring these scattered analyses together, supplementing them by a series made by myself during the spring of 1869, in the laboratory of Dr. T. Sterry Hunt, F.R.S., chemist to the Survey, and a few more careful determinations made still later, in Dr. Hunt's laboratory, by his assistant, Mr. Gordon Broome, F.G.S., Associate of the Royal School of Mines.

Classification of analyses.

110

Analyses of coal may be divided into three classes; (a) practical analyses in the large way, or the determination of the proximate constituents of the coal, that is, the moisture, volatile matters, coke and ash, by burning a large quantity; (b) proximate analyses in the laboratory, or the result of the drying, coking, and incineration of a few grains in a small crucible ; and (c), ultimate analyses, being the careful determination of the ultimate elements of a coal or other fuel, such as carbon, hydrogen, oxygen and nitrogen ; the class (o) being, of course, the most satisfactory for calculations of the theoretical value of a coal.

Of the analyses now given, by far the greater number belong to the second class, (b) in which may be included all those made in the Survey laboratory, as the great expense and amount of time necessary for their completion has rendered both practical and ultimate analyses out of the question. Although far from satisfactory as accurate measures of the true value of coals, the crudest analyses enable us to form some idea of their character, and, in the absence of practical trials, furnish us with elements on which to base an approximate opinion as to what practical service they are best fitted to perform.

The method of analysis pursued in the examination of the samples of

coal obtained in the Pictou coal-field by myself, was somewhat as follows :

Drying in a water-bath at a temperature of 212° Fahrenheit, to expel moisture; heating to bright redness in a closed crucible to obtain the per-

centage of volatile combustible matter; and finally incineration in an open

crucible to obtain the amount of ash. In most cases two different samples of each coal were examined, one being coked by a sudden application of a

high heat, to obtain the largest possible amount of volatile matter or gas,

irrespective of its character, the quantity of coke being thus reduced to a

minimum; while in treating the second, the heat was applied with the

greatest care, and raised very gradually, by which treatment the gases

obtained are more highly carburetted, and in smaller quantity than when the heat is suddenly applied. In a few cases, determinations of sulphur

have been made, but from this impurity the greater part of the coals now

worked in the Pictou region are quite free. The general very light colour

of their ashes attests their freedom, when properly selected, from sulphur in

combination with iron, as pyrites, and among the coals examined, the ashes

of but few contain an appreciable amount of sulphate of lime, being generally very silicious or sandy in the best coals, and therefore not inclined to

No full analysis of the ashes

form a clinker adherent to the grate-bars.

analysis.

Theoretical evaporative powers.

The calculations of the theoretical evaporative power of the different coals analyzed, are based upon the fact, that in burning bituminous coals of the class under consideration, in an ordinary furnace, such as has always been

of any of these coals has yet been made, so far as I am aware.

Method or

m

10

la

٧ŧ

N

va

-

bu

eff a.

na

88

ex

u

ci

n

ti

p

iı

a

e:

tl

XX m on er

of

used for comparing their results in steam production with those of anthracites and other fuels, the combustion of the volatile matters of the coal does not, in most instances, produce more than enough heat to effect their volatilization, and therefore theoretically, the value of the coals for steam purposes, depends on their content of fixed carbon, or the carbon remaining in their coke when the coal is heated in close vessels.*

The calculation may be made as follows :- Let the weight of coke, less Method of calash, in parts of one unit of coal-that is, the percentage of fixed carbon-be expressed by C ; the co-efficient of the heating power of carbon by c, and the co-efficient of the latent heat of steam at 212° F., by l,-then :--

 $\frac{\mathbf{C} \times \mathbf{c}}{l} = \mathbf{x}$

x being the theoretical evaporative power of the coal, or the number of pounds of water which one pound of coal should evaporate from a temperature of 212° Fahrenheit, theoretically.

The values given to the co-efficients used, vary with different authors. To Values of coc-expressing the number of units of water which the combustion of one unit of pure carbon will raise 1° Fahrenheit-Regnault gives the value of 13,268, while by Dulong[†] it is given as 12,906.

To the co-efficient l, Regnault gives the value 965.7°; while the experiments of Professor W. R. Johnson indicate for it a value as high as 1030°.±

In my own calculations the values of Regnault have been used, although later experiments have shown a further modification, § inasmuch as these values have been used in the Reports of the British Commissioners on the Official reports Naval Steam-Coal Enquiry, ¶ with whose results a comparison will be most valuable, although in the American reports, (published before Regnault's

†Vide Comptes Rendus, tom. 7, page 871, et seq.

tW. R. Johnson's Report on American Coals, 1844, p. 22.

5The late researches of Favre and Silbermann (vide Ann. Ch. Phys. (3) xxxiv, 357xxxv. 15-xxxvil. 405.), and of Andrews (Phil. Mag. (3) xxxii. 321, 425), have slightly modified Regnault's values. For a full digest of their results, see the admirable article on FUELS, by Prof. B. H. Paul, in Watt's Chemical Dictionary, 1864, vol. II., p. 718, et acq.

"Reports of Sir Henry T. De la Beche and Dr. Lyon Playfair to the Lords Commissicaers of the Admiralty, on trials of coals, 1848 and 1852. See also Johnson's Coal Trace of British America, 1850, p. 78

practical e constitud ash, by ry, or the in a small ination of nydrogen, tisfactory

ng to the e Survey for their es out of res of the e idea of us with practical

imples of follows : to expel the peran open t samples tion of a or gas. iced to a with the he gases an when sulphur oals now it colour lphur in he ashes g generclined to he ashes

ent coals ls of the ys been

[•]Practical experiments have already shown that North Country (or Newcastle) coals, burnt in proper furnaces calculated to prevent smoke, give a practical evaporative effect higher than the theoretical power based on this supposition, and I hope to be able a: some future time to show a similar result with our coals; but as, with an ordinary fur. nace, the method of calculation to be given approaches correctness, and more especially as I wish to compare the theoretical values of these coals with results obtained from experiments conducted some years since, I still, for the time, adhere to the old rule,

exhaustive memoir^{*} appeared,) the values of Dulong for c, and Johnson for l, have been adopted.

a

a

U

 \mathbf{r}_i

0

ti

0

e:

m

I

W

se

th

by

1

1

1

Value of theoretical results.

The results obtained by these different values do not differ as greatly from each other as they will be found to differ from actual results, and they are useful only in the absence of reliable practical trials. In coals of this class, *i.e.* bituminous coals with 25 % to 35% of volatile matter, these theoretical indices are generally slightly higher than figures obtained from furnaces of low-pressure boilers where no special arrangements are made for "*smoke-consumption*"—as it is called, or more properly, smoke-prevention, for smoke once formed cannot be consumed.

Values from ultimate analyses. In cases where ultimate analyses are to be obtained, the theoretical value of *all* the combustible matter in a coal may be obtained by the following formula:—

$$\left(\frac{C \times 13268}{965.7}\right) \quad \left(\frac{H - h \times 62470}{965.7}\right) = x$$

in which C represents the entire carbon content, both fixed and volatile, H the quantity of hydrogen in a unit of fuel, and h the quantity of hydrogen which will correspond to the oxygen in the coal; x expressing, as before, the number of pounds of water theoretically convertible into steam, from 212°, by one pound of coal, provided all the combustible constituents of the coal could be rendered available; or, in a word, the highest possible evaporative power of the fuel under any circumstances.

Expression of mechanical force. The values of x, as used in the two preceding formulæ, or an evaporative value given by practical trial, may be converted into an expression of mechanical force by the formula :—

 $(Wn) \times 965.7 \times 782 = y,$

in which W represents water, of which n pounds are evaporated by one pound of coal, (thus giving Wn the value of x in the preceding formulæ), and y representing the number of *foot-pounds* of work theoretically possible.[†]

[†] This formula is deduced from the fact that a pounds of water, multiplied by 965.7°, or the co-efficient of the latent heat of steam at 212° F., indicates the number of pounds of water which would be raised 1° Fahrenheit by the combustion of one pound of coal. The number 782 arises from experiments on the mechanical force denoted by the elevation of temperature of a pound of water 1° F., that force being equal to 782 lbs, raised one foot high, according to the careful experiments of Mr. Jonle on the friction of oil, water and mercory.—(Extract from Report of British Commissioners, from which the formula is taken.)

[•]REGNAULT. Relations des experiences entreprises • • • pour determiner les principales lois et les données numériques qui entrent dans le calcul des machines d vapeur. Paris, 1847. See also a translation of the portion on the latent heat of steam at different pressures, in the Works of the Cavendish Society, vol. I.

It should be distinctly understood that no calculations based upon mere Theory and analyses can take the place of trials of the coals in the large way as steam and gas-producers, for smelting, heating iron, or for any other practical use; for though, as a rule, these theoretical values furnish us with a general idea of the use to which a coal is best fitted, it is of not unfrequent occurrence that theory and practice differ greatly. For further information on practical values of fuel, I would refer the reader to the works of Prof. W. R. Johnson, and to the second section of this Report.

COALS OF THE WEST SIDE OF THE EAST RIVER.

COALS FROM THE MAIN SEAM, ALBION MINES.

No favourable opportunity offered during my stay in this district for an examination of samples of the coal of the Main seam, which would enable me to satisfactorily separate the peculiar varieties of the different benches. I therefore reproduce the careful section prepared by Dr. Dawson, which well illustrates the character of all the different descriptions of coal of this seam.*

This section was prepared from an examination of a column of coal from the Main seam, extracted for the New York Industrial Exhibition of 1852 by Mr. Henry Poole, then manager of the Albion mines.

SECTION OF MAIN SEAM, BY DR. J. W. DAWSON.

 Roof shale; vegetable fragments and attached Spirorbis (in specimen)03 Coal, with shaly bands	1 Dealer 1	Ft.	In.	
2. Coul, with shary bands	1. Roof shale ; vegetable fragments and attached Spirorbis (in specimen)	0	3	
3. Coal, faminated i layers of mineral charcoal and bright coal; band of ironstone balls in bottom	2. Cout, with shary bands	•	61	Dawson's sec-
 Coal, laminated and cubical; a form the coal is in the coal in the coal is in the coal is a form the coal is in the c	5. Cour, laminated; layers of mineral charcoal and bright coal; hand of		-	
 Coal, laminated and cubical, as above	4. (Cool fine ophical and family is a	2	0	
 (holing stone), remains of large fishes and coprolites. This bed varies much in thickness	5. Sin Gesternovical and Isminated ; much mineral charcoal	3	2	
6. U Cool imministed and cubical; coarse towards bottom	(holing stone), remains of large fishes and coprolites. This			
7. Ironstene and carbonaceous shale in the coaly layers, and trunks of Lepidodendron, Ulodendron, Sigilaria, etc., all prostrate	BO Gellentett at a thickness	0	41	
Lepidodendron, Ulodendron, Sigillaria, etc., all prostrate	6. Cool laminated and cubical; coarse towards bottom	9	3	
9. Coal, laminated as in No. 6; line of ironatone balls in bottom	7. Ironatone and carbonaceous shale in the coaly layers, and trunks of			
9. Coal, laminated as in No. 6; line of ironatone balls in bottom	Lepidodendron, Ulodendron, Sigillaria, etc., all prostrate	0	8	
9. Coal, laminated and cubical; a few small ironstone balls; many vascu- lar bundles of ferns in this and underlying coal	S. Coal, laminated as in No. 6; line of ironstone balls in bottom	1	2	
10. Ironstone and pyrites	9. Coal, laminated and cubical; a few small ironstone balls; many vasca-			
11. Coal, laminated and cubical, as above	lar hundles or ferns in this and underlying coal	6	7	
11. Coal, laminated and cubical, as above	10. Ironstone and pyrites	0	3	
12. Coal, coarse layers of bituminous shale and pyrites	11. Coal, laminated and cubical, as above	10	3	
 Coal, laminated, with a fossil trunk in pyrites	12. Coal, coarse layers of bitaminons shale and pyrites.	1	0	
14. Uoal, laminated and cubical, with layers of shale passing downwards	13. Coal, laminated, with a fossil trunk in pyrites.	2	ĩ	
into black slickensided underclay, with coaly bands 2 3	14. Coal, laminated and cubical, with layers of shale passing downwards		•	
	into black slickensided underclay, with coaly bands	2	3	

* Acadian Geology, second edition, pp. 331-32.

d Johnson

as greatly and they als of this ter, these ined from are made ce-preven-

ical value following

volatile, of hydroessing, as to steam, estituents t possible

evaporaession of

l by one ormulæ), ossible.†

les princiur. Paris, rent pres-

.7°, or the s of water oal. The ovation of d one foot vater and formula is

15. Underclay, to bottom of specimen	Ft. O	In. 10
Total	40	8
Vertical thickness	38	6

"

the

WO

me be

Coal of Main

The general character of the coal from the Main seam is that of a highly bituminous caking coal, generally of a laminated structure, and showing much mineral charcoal on the planes of deposition. Although much impurity exists in the form of shale, ironstone, and arenaceous material carrying pyrites, these may be easily separated from the good coal in taking out the different floors of the seam. The coal raised is also carefully examined at the shutes, any refuse or shale being thrown aside before the coal is put into railway cars for shipment.

Specific gravity.

The specific gravity of this coal is stated by Dr. Dawson to be from "1.288 (which is that of the best coal extracted,) to 1.447 (which is that of the coarsest coal that has been worked)."*

The mean specific gravity of six samples, taken from the top, middle and bottom of the seam, in the central part of the mines, is stated, on the same authority, as 1.325, which agrees exactly with the result of some trials made for the American Government; by Prof. W. R. Johnson, whose researches will receive attention in the second section of this Appendix.

The following, being an abstract of the statements of Dr. J. W. Dawson in his Acadian Geology, is extracted from Prof. How's late work on the Mineralogy of Nova Scotia, published by authority of the Provincial Government :---

" Numerous analyses were made by Dr. Dawson in 1854, shewing the character of the Albion Mines coal from different parts of the upper floor of the mine, and also the varieties existing throughout the whole thickness of their Main seam, in a series of assays of coals taken at distances of one foot in thickness. The general results were that the best coal was found on the N. W. side of the old workings, deterioration taking place at either extremity of the workings of the upper floor. In all parts of the mine the lower coal was inferior to that of the middle of the seam, and still more so to that of the upper part (above the " holing stone"), or " fall coal" of the miners. On the west, this fall coal disappeared, or was reduced to insignificant thickness. The assays made to show the variations in thickness of the whole seam were on coal taken at this western part. This valuable series of assays of the coal of this seam, so familiar to the world, is here given.

* Acadian Geology, p. 333.

"Assays of Samples taken at the distance of one foot in thickness in the Dawson's Main Seam of coal of the Albion Mines, Pictou, by Dr. Dawson.

	Volatile by rapid coking.	Volatile by slow coking.	Fixed carbon.	Ashes.
1, Coal		19.9	63 . 8	16.3
2. do		24-1	63 . 8	12.1
3. do		25 . 7	60.0	14.3
4. do		25.0	65.5	9.5
5. do		25.1	64 . 8	10.1
6. do		24.9	62.5	12.6
7. do		22.0	68.5	9.5
8. do		22.9	66 • 7	19.4
9. do		23.9	61.3	14.8
10. Carbonaceous shale		15.9	26.3	58.8
11. Coal		25 .8	59.7	14.5
12. do		25.4	62.5	12.1
13. do		24 . 7	62 . 5	9.8
14. do		23.9	61.0	15.1
15. do		23.1	65.1	11.8
16. do		24.9	62.3	12.8
17. do		26.0	65.0	9.0
18. do		26.1	63.0	10.9
19. do		25.0	66.3	8.7
20. do		22.7	63.6	13.7
21. Coarse coal		23.3	58.3	18.4
22. do		22.5	60.3	17-2
23. Coal		22.6	64.3	12.1
24. Coarse coal		22.4	57.6	20.0
25. do		23.1	60.2	16.7
26. do		21.9	54-8	23.3
		24.3	65.5	10.2
	25.6	22.4	65.0	12.6
29. do	25.8	22.7	62 . 7	14.6
30. do	27.2	23.1	67.4	9.5
31. do		22.4	66.5	11-1
32. Coarse coal		21.5	50 • 4	28 . 1

"The coal above the "holing stone" is not found at the part from whence these coals were taken, as before explained. At the N.W. side of the old workings it is three feet thick, and has this composition :---

	DAWSON.
Molsture (hygroscopic water)	1.550
Volatile combustible matter	27,988
Fixed carbon	60.837
Ash	9.625
	100.000

"In these assays we have a most instructive and interesting set of experiments, the most complete of the kind, so far as I know, ever made on any bed of coal of considerable thickness. 'All the coals afford a fine vesicular

Ft. In. 0 10 ... 40 8 ... 38 6

of a highly d showing nuch impurial carrytaking out examined coal is put

o be from h is that of

niddle and on the same ome trials on, whose opendix. V. Dawson

ork on the ncial Gov-

ewing the upper floor thickness ces of one was found a at either mine the ll more so al" of the to insigniickness of s valuable d, is here 115 .

coke, and their ashes are light-gray and powdery, with the exception of those of the coarse coals, which are heavy and shaly. The worst defect of this coal is its containing rather a large quantity of bulky ashes, which causes it to be less esteemed for domestic use than, on other grounds, it deserves. It is very free from sulphur, burns long, and with a great production of heat, and remains alight, when the fire is low, much longer than most other coals.""*

oord-pit coal

These analyses, it will be seen, are of coals from the older workings of the Crushed mines and Dalhousie pits. Of the coal obtained from the new Foord pits, I have made the following analyses :---

	HART	LEY.
Hygroscopic water,	By fast coking. 1.73	By slow coking. 1.80
volatile combustible matter	28.18	25.12
Fixed carbon	62.94	65.70
Ash (light-gray)	7.15	.7.38
	100.00	100.00
Coke	70.09	73.08
Theoretical evaporative power	8.62 lbs.	9.03 lbs.
Sulphur (in average of coal)		0.32 per cent.

The specimens analyzed were hand-samples from the bank at the Foord pits, and believed to fairly represent the whole mass, which supposition is confirmed by the agreement of my assays with the following analysis by Prof. How, of King's College, Windsor, Nova Scotia, of a sample of one barrel, sent him by Mr. Hudson, Chief Manager of the General Mining Association.

How's analysis.

"Coal from Foord pits, Main seam. An average of the large sample sent, gave :---

Molatum	How.
Moistur.	1.48
Volatile combustible matter	24.28
r ixed carbon	66.50
Ash	7.74
	100.00
Coke	74.24
Sulphur	0.55
Theoretical evaporative power	9.13 lbs.
Specific gravity, average of three specimens	1.294

"It follows that this is, for various reasons, a valuable coal. The volatile combustible matter is such in amount and character as to promise well in

*H. How, Mineralogy of Nova Scotia, p. 18-20.

pra pro ant bai civ fro two Da ligl con but to s abc sta 4 abo han ŋ of from from tak ver

gas

rat

COS

that ined tion

۰E

Adm †A

exception of worst defect ashes, which r grounds, it a great prolonger than

workings of rom the new

Now coking. 1.80

0.32 per cent.

the Foord pposition is analysis by aple of one cal Mining

rge sample

·. 3

lbs.

e volatile se well in

gas-making. The coke is firm and abundant, and the high theoretical evaporative power, shewing the number of pounds of water which one pound of coal ought to evaporate from a temperature of 212°F., (rather above the practical average of 37 Welsh coals), places the coal very high as a steam-The amount of sulphur is decidedly low, obviously an importproducer. ant fact as regards domestic use, gas-making, and preservation of grate bars. The coal lights up readily in a parlour stove, cakes moderately, and gives a hot lasting fire ; the ash is nearly five per cent. less than in coal from the same seam examined by Prof. Johnson, in 1842-43, and one or two per cent. less than coal from the best parts of the seam, tested by Dr. Dawson, in 1854. This is an important feature, as the large quantity of light bulky ash was then considered the worst defect of the coal. The ash consists chiefly of sandy matters ; there is so little lime that there will be but little tendency to form clinkors. The specific gravity is high enough to show good storage character. One cubic foot broken for use should weigh about 524 lbs., and one ton of 2,240 pounds should occupy, in the same state, about 421 cubic feet space in storage.

"From its hardness, and the appearance of the contents of the barrel after about 100 miles of railway carriage, I conclude that the coal would bear handling and land-carriage without making much *small*, or dust."*

These remarks and analyses comprehend all that can be theoretically said of the value of the Foord-pit coal. I may, however, state that the coke from this coal is of exceptionally good character, and though all the coals from this seam furnish good coke, that from the Foord-pit coal seems to take the first rank, from its coherent and yet very porous texture. It is very light, of a silvery-gray colour, and a metallic lustre.

COALS FROM THE DEEP, OR CAGE-PIT SEAM, ALBION MINES.

In general appearance, the coal of the Deep seam much resembles Deep-seam coal. that of the Main. A section of the different beds of this seam was examined by Dr. Dawson, in 1854, of which he publishes the following description, with assays of the different beds.[†]

SECTION OF DEEP SEAM, BY DR. J. W. DAWSON.

1. Gray argillaceous shale (roof).

2. Tender laminated coal ; much mineral charcoal.

3. Laminated compact coal ; less mineral charcoal.

4. Laminated compact coal ; less mineral charcoal.

5. Carbonaceous lronstone, crusts of Cyprids.

*Extract from letter of Prof. H. How, of King's College, (late chemist to the British Admiralty Coal Enquiry), to James Hudson, Esq., G.M.A. †Acadian Geology, p. 335-336.

Dawson's section of the Deep seam,

- 6. Laminated compact coal ; much mineral charcoal.
- 7. Laminated coarse coal.
- S. Laminated compact coal.
- 9. Laminated coarse coal.
- 10. Laminated compact tender coal.
- 11. Laminated compact coal.
- 13. Laminated compact bard coal.
- 14. Laminated compact hard coal ; thick layer of mineral charcoal.
- 15. Laminated compact coal.
- 16. Laminated compact coal ; much mineral charcoal.
- 17. Laminated compact coal; much mineral charcoal,

18. Shaly coal ; impressions of plants.

The results of assays of the above samples of coals taken, at distances of one foot, in the Deep seam are given in the following table :---

	DAWSON.					
2)	Volatile by rapid coking.	Volatile by slow ooking.	Carbon fixed.	Ashes.		
2. 3. Good coal	\$ 24.8	21.0 25.2	67.6	11.4		
4.) 5. Ironstone and coal	28.4	23.9	67.3 70.8	7.5 5.3		
6. Coarse coal	26.8	27.5 20.5	18.5	54.0		
B. Good coal.	23.6	20.4	59.1 48.0	20.4 31.6		
9. Coarse coal	25.2	22.4 21.1	70.3 49.3	7.3		
10. 11. Good coal	· \$ 24.8	20.4 22.3	68.9	10.7		
12. 13. Coarse coal	§ 23.4	20.5	64.3 51.2	13.4 28.3		
14.5		20.1 23.9	55.3 68.1	24.6		
14. 15. 16. 17.	29.0	22.9	71.5	5.0 5.6		
	24.6	21.9 19.9	69.6 63.8	8.5 16.3		
18. Shale and coal	. 17.6	21.1	23.0	55.9		

Coal now worked.

Analyses.

The following analysis of a small sample of the coal now being worked at the western face, has been made by Mr. Broome :----

	BROOME. Coking.		
Volatile matter	Rapid.	Slow.	
Coke	28.1	25.5	
	71.9	74.5	
	100.0	100.0	
Hygroscopic water		1 000	
volatile compustible matters			
Fixed carbon	•••••	25.443	
Sulphur	••••	61.650	
Ash	• • • • • • • • •	.861	
Азь		10.250	
inecific gravity		100.000	
Specific gravity		1.33	

Ί hyd mat met to e cen evid lime is u by i 1 nati

than " sam

As and pro end it w at : thou 66 mu the sho 6

61

The ash from this sample contained 75 per cent. of matter insoluble in character of hydrochloric acid, which was chieffy aluminous silicate. Iron was estimated in the soluble portion, which, by the volumetric method, gave of metallic iron equal to 2.762 per cent. of the ash. Supposing all the iron to exist in this coal as pyrites, this amount would correspond to 0.4243 per cent. of sulphur in the coal. As experiment gave a larger proportion, it is evident that some of the sulphur present exists as a sulphate, probably of lime. The ash was gray, with a faint tinge of pink. This colour of ash is usual with the coal of this seam. Coke, by rapid carbonization, hard; by slow coking, a pulverulent mass was obtained.

To this analysis may be added the results of Prof. How, from an examination of a large sample; probably a better average of the whole seam than the specimen examined by Mr. Broome :---

" Coal from Deep, or Cage-Pit Seam.—An average of the large How's analysis. sample sent, (one barrel), gave :—

	How.
· Moisture	2.54
Volatile combustible matter	20.46
Fixed carbon	
Ash	
	100.00
Coke	77.0
Sulphur	1.39
Specific gravity (average of three specimens)	1.345
Theoretical evaporative power	9.41 lbs

"This is an excellent coal, especially for domestic and steam purposes. As compared with that of the Foord pit, it gives a larger quantity of coke, and its theoretical evaporative power is decidedly higher, so that it must prove a valuable steam coal. It burns well in a stove, affording a strong enduring heat; its ash not being much above that of the Foord-pit coal, it will also be found superior for domestic uses to the coal formerly raised at your mines. The sulphur is not high, as compared with many coals, though it is rather above the average of that in Welsh steam coal.

"The ash is chiefly sand; there is very little lime, so there will not be much clinker formed. From the high specific gravity, one cubic foot of the coal should weigh about 53 lbs., when broken, and a ton of 2,240 lbs. should be stored in about 42 cubic feet.

" The coal is harder and less easily broken than that from the Foord pit."*

rcoal,

at distances

Ashes. 11.4 7.5 5.3 54.0 20.4 31.6 7.3 28.6 10.7 13.4 28.3 24.6 8.0 5.6 8.5 16.3 55.9

ng worked

^{*} Extract from a letter from Prof. How to James Hudson, Esq., G.M.A.

COALS OF THIRD AND PURVIS SEAMS, ACADIA MINES.

Third and Purvis seams.

McGregor seam.

These seams are now abandoned, and no analyses have been made of the coal from them, as no samples lately taken from the seam could be procured.

COAL OF THE MO GREGOR SEAL, ACADIA MINES.

The following extract is from the Report of Mr. Hoyt to the Acadia Coal Company, 1866 :--

"It has been found that the thickness of this coal (the McGregor seam) increases as we progress westwardly, but diminishes as we work to the east." The same remark will also apply to the quality of the coal. At present, only the upper divisions of the seam are worked. The bottom coal, which is of a coarse nature, is ursaleable, but would be very suitable for iron-smelting†; and in case of the developement of the iron deposits on the East River of Pictou, a good market would be created for it. The slaty band, between the top benches, is a source of much inconvenience and expense in mining; and with all the care exercised in picking, this foreign matter will, to some extent, get mixed with the good coal, which is thereby injured in character for gas purposer.

"The quantity of ash produced by the two tor benches presents a marked contrast in the character of the coals, as will be seen by the following analyses, which have been obtained from the former proprietor, Mr. J. D. B. Frazer :"‡

Analyses.

Voiatile matter Fixed carbon Gray ash	First bench. 22.50 65.70 11.80	Second bench. 23.30 70.00 6.70
	100.00	100.00
Coke	77.50 1.834	76.70 1.301
From these analyses the theoretical evaporative power would be	9.03	9.62

This coal cokes well when the better portions of the seam are selected. A very large amount of iron pyrites exists in the slaty portions of the seam, which, if not most carefully removed, makes the coal worthless as a gas coal. Careful attention in hand-picking, will probably obviate this objection to the coal.

• See p. 96 of my Geological Report.

† I have not analyzed this coal from the bottom of the McGregor seam, but it appears to contain too much sulphur and ash to be very suitable for iron smelting.

‡ Name of analyst unknown to me.

The above pyrite

> On seam

The charac Prof. bench oil-cos from i bench

> Vo Fi: As

Mc Sp Cod

an un thin, t stellar *Stel* mines appear muck earthy rally.

• Ho † Act ‡ Sec et seq.

121

The theoretical evaporative power resulting from the second analysis above given is large; it should render the coal a good steam coal, if the pyrites were removed.

COAL AND OIL-COAL FROM THE STELLAR SEAM.

On page 70 of the Geological Report, it is stated that the Stellar coal Stellar oil-coal seam of the Acadia mines has the following section :---

	Ft. In.	
Good coal	1 4	Section.
Stellar oil-coal	1 10	
Bituminous shale	1 10	
	5 0	

These three divisions of the seam are quite separate and distinct in Divisions of character. The substances from each were examined some time since by Prof. How, who first described the peculiar substance forming the middle bench, to which, from a likeness in some of its qualities to the so called oil-coals, torbanite and albertite, he has given the name of stellarite, from its throwing off sparks or stars of fire when lighted. From the three benches Prof. How obtained the following results:---*

Volatile matters	Coal.	How. Stellarite.	Shale.	Analyses.
Fixed carbon	33.58	66.56	30.65	
	62.09	25.23	10.88	
Ash	4.33	8.21	58.47	
	100.00	100.00	100.00	
Moistnre		.23		
Specific gravity		1.103		

Coal. The coal appears to be merely an ordinary fat caking-coal, with Coal bench. an unusually small percentage of ash for this region, but the bench being thin, the value of the seam depends principally on the two lower divisions, stellarite, and cil-st ele.

Stellarite. This peculiar substance was first known and worked at these stellarite bench. mines by the former owner, the late Mr. J. D. B. Frazer, of. Pictou. It appears to be an earthy bitumen, or, to quote Dr. Dawson, "a fossil swampmuck or mud," \dagger which he has elsewhere \ddagger shown, is the character of the earthy bitumens and highly bituminous shales of the coal formation generally.

3.

een made of seam could

the Acadia

McGregor we work to of the coal. The botld be very of the iron created for nuch inconed in pickgood coal,

s presents by the folrietor, Mr.

23.30 70.00 6.70 100.00 76.70 1.301

9.62

selected. as of the aless as a riate this

it appears

^{*} How, Mineralogy of Nova Scotla, p. 24.

[†] Acadian Geology, p. 339.

t See Dawson, " On the conditions of accumulation of coal." Journal Geol. Scc. xxii. p. 95 et seq.

Oil-shale bench.

122

Bituminous shale or oil-shale. This is a rather heavy brownishblack shale. The following analysis and remarks thereon, include both this bench and the stellarite.

The first series is taken from Mr. Hoyt's Report to the Acadia Coal Company for 1866. Analyses under the heading of No. 1 refer to stellarite, No. 2 to the oil-shale :--

WALLACE.*

Analyses for oll, etc.

	No. 1.	No. 2.
Volatile matters	68.38	38,69
Fixed carbon	22.35	8.26
Asb	8.90	52.20
Sulphur	.05	.25
Molsture	.32	.60
	100.00	100.00
Specific gravity	1.079	1.568
Weight per cubic foot	671 lbs.	97 lbs.
Crude oil per ton	126 gallons.	63 gallons
Gravity of oil	.844	.850
Coke, per cent	31.25	60.46
Ash in the coke of stellarite, 28.48 per cent		
	PENN	
	No. 1.	No. 2.
Volatile matter	67.26	34.16
Fixed carbon	24.03	12.30
Ash	8.40	52.00
Sulphur	.11	.74
Water	.20	.80
	100.00	100.00
Specific gravity	1.069	1.612
Weight per cubic foot	661 lbs.	100 lbs.
Crude oil per ton	123 gals.	601 gals.
Gravity of oil	.844	.850
		-
QUARTITY OF OIL BY VABIOUS TRIALS.		(per ton.)
(1) Trial by J. De W. Sparr, St. John, New Brunsw		
crude oil		74 gals.
(2) " by J. Howarth, Boston, Mass., by steam proc		65 "
(3) " by F. Macdonald, Portland, Maine, (No. 2)	crude oil.	50 "

Comparison with other oilcoals. For comparison, the following results from these and other oil-coals are introduced; the table is taken from How's Mineralogy of Nova Scotia:

• Prof. Wallace, of Glasgow, Scotland.

† Prof. Penny, Andersonian University, Glasgow, Scotland.

In of cn It bani best pare to co diffe tigat clusi appr com valu "

ralty dend mine shire the o of th been met in tl resu from those and Scot diffe anal most

ry brownishinclude both

Acadia Coal refer to stel-

CE.* No. 2. 38.60 8.20 52.20 .25 .60 100.00 1.568 97 lbs. 63 gallons. .850 60.46 No. 2. 34.16 12.30 52.00 .74 .80 100,00 1.612 100 lbs. 601 gals. .850 (per ton.) 74 gals. 65 " 50 11

oil-coals are a Scotia :

Tinian a	11		THE	1P1	~		Crude oil pe	
Union o	H-CON	I OI	weat	virginia	allor	ds	32 (gals,
Elk Riv	PE 66	44	4.6	66	- 64		54	
Kanawh	B 11	66	4.5	66	"		88	
Leshmat	agow	CAI	anel, S	scotland	"		40	
Albertite	, New	Br	unswi	ck,			92 to 10	
Torbanit	e, Sco	tlar	ad,			**************	116 to 12	-
Stellarit	0,					******	53	
**	No.	2 (1	hale)					
64	No.	1,					123 to 120	-
44	pick	ed	ample	s gave	n Bo	ton	199	

In practical working at the Frazer mine the result was about 60 gallons of crude, and from 30 to 35 gallons of fine clarified oil to the ton.

It will be noted that the three oil-coals, or bitumens, known as torbanite, albertite, and stellarite, in the list just given, appear to afford the best results in oil-manufacture. It will, therefore, be of interest to compare full analyses of these three, forming a class by themselves, and again to compare this class with other mineral combustibles from which they differ to a greater or less extent. This subject has been thoroughly investigated by Prof. How, and the following tabulation of analyses, and conclusions drawn therefrom, are taken from his late work. Although most appropriately introduced here, many of the facts will be found useful for comparison with coals of other seams, and the remarks on the theoretical value of fuels is also of general interest.

"Having, on account of my former connection with the British Admi- Dr. How's on othralty Coal Enquiry, been one of those engaged to furnish chemical evidence in the famous first trial in Edinburgh of the question whether the mineral known as "Boghead coal," found at Torbane Hill, Linlithgowshire, should properly be called a coal, I was naturally much interested on the discovery of the stellar oil-coal, and got ultimate analyses made of it and of the "Albert coal," also the subject of a trial on the ground that it had been improperly called coal. These analyses were very kindly made for me through Prof. Anderson of Glasgow, who generously met my deficiency in the necessary apparatus, which I had not brought out with me. The results were most interesting, especially when compared with those obtained from bituminous and cannel coals. As to the former, I selected from those I had made in the Admiralty Enquiry, analyses of English, Scotch, and Welsh bituminous coals, and as to the latter, analyses of English and Scotch cannels made by other chemists. The following table shews the differences which obtain between these minerals in proximate and ultimate analysis, and in specific gravity, and the ratio existing between the two most important constituent elements :---

coals.

fel lik wei wh cost outs unit irrehas

bui sta wh

Fu Se

ind

ma

pro

Re

yet

the spe loce in i len Sur fou

Gee

beli

seat

this

rest

1

			Prox	imate	anal	ysie.	Ultin	nate	anal	ysis.	rbon ogen.		
MINBRAL.	Locality.	Locality. ojjoods		Fixed Carbon.	Ash.	Carbon.	Hydrog.	Nitrogen.	Suiphur.	Oxygen.	Ration	to hydrogen.	Authority.
Welsh bitumi- nous coals.	Duffryn. Newydd Ehbw Valo	1.810	15.70 25.20 22.50	81.04 71.56	3.24	88.26 84.72 98.79	6.76	1.56	1.21	8.02	100:	6.79	
Scotch bitumi-		1.290	43.40 47.97	53.08 48.08		79.85 79.58		1.35 1.13	$1.42 \\ 1.46$	8.58 8.83	100: 100:	6.61 6.93	
English bitu- minous coals.	Lydney	1.288	40.80 42.20	47.80	10.00	78.52	5.69	2.04	2.27	6.48	100 :	7.73	
Eng. cannel. Scotch can-	Wigan Lesmahagow Capledrae	1.251	89.64 56.70	87.26	6.03	80.07 78.44 56.70	17.62		1.14		100:	10.43	Vaux. Miller. A. Fyfe.
Torbanite.	Torbanehill, Scotland	1.170	71.17	7.65	21.18	66.00	ð.58	0.55	0.70	2.99	100:	18.00	H. How
Albertite.	Hillsboro, New Brunswick }		54.39									11.02	& How.
Stellarite.	N. Glasgow, Nova Scotia}	1.103	66.58	25.28	8.21	80.96	10.15	0.68	••••	+	100:	12.53	"

* Nitrogen and oxygen 11.76. | Salphur (if any) and oxygen, 1.21, 1N, S, and oxygen .68.

"In the paper in question I pointed out that the true comparative value of combustible minerals, while partly indicated by the relative amounts of volatile matter and fixed carbon, is only truly shewn when account is taken of the oxygen; which is sometimes large in quantity, as is seen above, and is reckoned as volatile matter, to the credit of the mineral, while its real effect is reduction of value. I showed that when the hydrogen equal to the oxygen present is deducted, taking only those cases where there is an apparent equality in the ratio of carbon to hydrogen, the last three minerals in the table above, stand apart from the rest, thus :---

Ratio of carbon to hydrogen after deducting hydrogen equal to ox	ygen pre	sent.
Cannel coal from Wigan	100 to	5.65
" " Lesbmabagow	100 to	8.71*
Capeldræ	100 to	10,05
Torbanite from Scotland	100 to	12.43
Albertite " New Brunswick	100 to	10.85
Stellarite " Nova Scotia	100 to	12.43

* Allowing two per cent. for nitrogen.

and that theoretically they should be excellent ' oil-coals,' as is abundantly shewn by experience."*

Description of stellar seam.

The size of the stellar-coal bench in the oil-coal seam varies from our or five inches in thickness to some two feet, and its content of oil varies also. As a rule, this seam appears to improve going eastward, as stated by Mr. Hoyt. The general appearance of the stellar coal is peculiar; it is irregularly bedded, the different layers seemingly interlaced, giving it a sort of an entangled appearance, or a structure like

. How, Mineralogy of Nova Scotla, p. 25-28.

felt. Sometimes the layers are much curved, and have smooth surfaces like slickensides, which appear to have been produced by lateral movements, corresponding very nearly with the plane of the bed, rather than by vertical motion, the better portions generally possessing this peculiarity, whence the statement in many notices of this substance that the *curly* oilcoal is the best. The surfaces of these curved faces have a bright, resinous lustre, and a brownish-black colour, while a block sawn across shews a uniform *dead*-brown surface. It breaks with a splintery fracture, very irregularly, but approximately with the surfaces of deposition; the streak has a brown colour and a dull resinous lustre.

A large sp¹ nter of this mineral may be easily lighted with a match, and burns with a very bright, carbonaceous flame, throwing off sparks like stars, (whence the name), and leaving but a small amount of coke, from which, on burning off the fixed carbon, a grayish-white ash is obtained. Further remarks on the use of this mineral in gas-making, will be found in Section II of this Report.

COAL OF THE ACADIA SEAM, ACADIA COLLIERY.

ACADIA STEAM COAL. The principal value of this coal, is (as its name Acadia steam indicates) as a steam-coal, though a portion of the seam at this colliery may be suitable for gas-making. As the character of the coal as a steamproducer will receive the fullest attention in the second section of this Report, it has been deemed unnecessary to make any analyses of it as yet, though when time permits I hope to obtain a full series of analyses of the coals from different benches of the seam, by examination of a series of specimens presented by Mr. Hoyt. In the meantime I offer my practical locomotive and steamer-trials, with some other tests of considerable interest, in Section II, which I consider will give abundant evidence of the excellence of the Acadia steam-coal.

Only one analysis of this coal has been made in the laboratory of this Third bench. Survey, that of samples of the coal taken from the third bench, or the four feet immediately underlying the fireclay parting. (See page 97 of my Geological Report.) These specimens were selected for analysis, because I believe this bench to be better fitted for gas purposes than the rest of the seam, being apparently the softest coal afforded by the Acadia seam at this colliery.

The analysis has lately been made by Mr. Broome, with the following results :---

		Coking.		
Coke Volatile matters		Slow. 69.70 31.30	Analysis	
	100.00	100.00		

Ratio of carbon to hydrogen.	Authority.
100: 4.82 100: 6.79 100: 5.73 100: 6.61 100: 7.55 100: 7.73 100: 10.43 100: 11.99 100: 11.02 100: 12.53	H. How
oxygen .6	8.

parative value we amounts of count is taken en above, and while its real ogen equal to re there is an three minerals

en present. 00 to 5.65 00 to 8.71° 00 to 10.05 00 to 12.43 00 to 10.85 00 to 12.43

is abundantly

a varies from ts content of ing eastward, stellar coal is paingly interatructure like

ĸ

Hygroscopio moisture	2.100
Volatile combustible matter	32.274
Fixed carbon	
Sulphur	
Ash, (pinkish white)	7.550
4	100.000
Specific gravity	1.32

The coke by rapid carbonization was firm, but by slow heating a pulverulent mass was obtained.

This analysis shows that a portion of the seam at the Acadia colliery will coke well, and that it contains sufficient volatile matter to make a gascoal. The greater part of the seam is a much harder coal than the specimen examined, and, when all the benches are mixed, does not coke satisfactorily in open heaps, and is therefore sold only as a *free-burning* or steam-coal. Were it desirable, however, I think the third bench could be easily separated in the working of the seam.

The coal of this seam is rather more compact in appearance than that from the Main at the Albion mines, and shows but little mineral charcoal on the deposition-planes. The cleat planes and cross fractures of the coal are usually very brilliant, and do not show the laminæ or deposition-planes very clearly.

COAL OF THE ACADIA SEAM, DRUMMOND COLLIERY.

Drummond coal.

Description of seam worked.

From a careful examination of the different benches of coal in the working, and subsequent examinations of a series of large samples of the coals presented by Mr. Dunn, manager of the Intercolonial Coal Company, I am enabled to present the following description of this fine seam of coal, as worked at the Drummond Colliery. With my description of the benches, analyses will be given, forming what I believe to be the most careful and complete series of assays ever made of different benches of any seam of considerable thickness. These analyses have lately been made in the Survey laboratory by Mr. Gordon Broome, F.G.S., chemical assistant to Dr. T. Sterry Hunt, chemist and mineralogist to this Survey.

Description and analyses of the benches of the Acadia seam at the Drummond Colliery, Pictou County, Nova Scotia.

Roof-shale.

Roof shale; black, highly carbonaceous shale, giving a dark brown streak, and containing Spirorbis and Cythere shells, with Antholites, Lepidodendron, Lepidostrobus, not specifically determined, and Cordaites borasifolia.

Top coal.

1. Top coal; not taken out in the workings. This is left in as a support for the roof. Coal good, principal partings show mineral charcoal, and have

126

rath

2. being dead brigh two is as it joint the s Th

rather a dull lustre. On cleat surfaces the general lustre is brilliant, but the laminæ of deposition show plainly in lines of brilliant and dead black. The joints are rather irregular, generally inclined about $< 80^{\circ}$ to 85° to the deposition-planes, but the surface next to the lower parting, (a smooth parting,) shows two regular sets of joints at right angles, giving the coal a cubical appearance.

Thickness of top-coal bench, 2 feet, 6 inches.

ANALYSIS NO. 1; TOP COAL.

Volatile at 100 C., (moisture)	.72	Analys
Voiatile at 220° C.,	7.83	- animy c
Total volatile, 1. By slow coking	27.56	
" " 2. By fast coking	30.19	
Coke, 1. By slow coking	72.44	
" 2. By fast coking	69.81	
Volatile matter	29.928	
Fixed carbon	60.350	
Ash, (gray)	9.460	
Sulphur	.262	
0 10 II	100.000	
Specific gravity	1.309	

2. Fall Coal; immediately above the fireclay parting, or holing, this Fall coal. being the first bench taken down. Coal good; surfaces of deposition show dead-black patches of mineral charcoal, with bright points, and patches of bright bituminous matter. Cleat surfaces brilliant, the joints running in two systems, giving this bench in some parts of the workings, a cubical, or as it is technically called, *dicey*, structure. The surfaces of one system of joints show oblong or oval scars, as of *shrinkage*, while of the second system the surfaces are quite regular and brilliant.

Thickness of fall-coal bench, 3 feet, 3 inches.

ANALYSIS NO. 2; FALL COAL.

Volatile at 100° O., (moisture)	1.56	
Volatile at 220° C	13.61	Analysis.
Total volatile, 1. slow coking	29.78	
" " 2. fast coking	31.92	
Coke, 1. slow coking	31.92	
11 2 fast colving		
" 2. fast coking	68.08	
Volatile matter	31.694	
Fixed carbon	51.094	
Ash (may)		
Ash (gray)	7.560	
Sulphur	.426	
• •		
n	100.00	
Specific gravity	1.328	

.32

ting a pul-

colliery will nake a gaste specimen atisfactorily steam-coal. easily sepa-

e than that al charcoal of the coal ition-planes

n the workof the coals apany, I am of coal, as he benches, careful and eam of conthe Survey at to Dr. T.

eam at the

lark brown lites, Lepidaites bora-

a support al, and have

Firstibench.

128

3. First bench; (below the holing.) Coal good; all of the surfaces, whether of cleat and fracture, are brilliant, and the deposition-planes show very little mineral charcoal. The joints are irregular in direction and angle, cutting the coal up into oblique prisms. This is a remarkably clean and bright coal.

Thickness of first bench, 4 feet.

ANALYSIS NO. 8; COAL OF FIRST BENCH.

Analysis.

Volatile at 100° C., (moisture)	1.80
Volatile at 220° C	16.45
Total volatile, slow coking	26.49
" " fast coking	34.11
Ceke, slow coking	73.51
" fast coking	65.89
Total volatile matter	33.526
Fixed carbon	55.390
Ash, (gray)	10,500
Sulphur.	.584
-	100,000
Specific gravity	1.327

Second bench.?

4. Second bench; (so marked in specimens sent me.*) Good coal, laminated and cubical ; in some parts of the seam the cubical structure is very distinct. On the surfaces of the deposition-planes, there is some mineral charcoal, but all the other surfaces are of a brilliant black.

Analysis.

ANALYSIS NO. 4; COAL OF SECOND BENCH.

Volatile at 100° C., (moisture)	1.31
Volatile at 220° C	14.61
Total volatile, slow coking :	28.73
" fast coking	31.02
Coke, slow coking	71.27
" fast coking	68.98
Total volatile matters	29.973
Fixed carbon	60.310
Ash. (grav)	8.670
Sulphur	1.047
	100.000
Specific gravity	1.343

Third bench

5. Third bench ; the lower two feet of good coal, next above the coarse coal ; forming the bottom of the seam. Coal good, laminated distinctly ; it is not so bright as the first and second benches, though an excellent coal. Deposition-planes are a dull black, showing much mineral charcoal. Cleat

"In my Geological Report, p. 100, I have associated this bench with the one below it, which is now called the third bench.

plan are

6. Coal Coal surfa

Th coal i by slo boniza silver prope single have No. 6 Th

he surfaces, -planes show irection and remarkably

Good coal, structure is ere is some lack.

	1.31
	14.61
	28.73
	31.02
	71.27
:	68.98
	29.973
	80,310
	8.670
••	1.047
-	100.000
	1.343

ve the coarse Jistinctly; it collent coal. rcoal. Cleat

a one below it,

planes show laminæ of deposition plainly, and in the joints, in many cases, are seen scales of calc-spar.

ANALYSIS NO. 5; COAL OF TEIRD BENCH.

Volatile at 100°C., (moisture,)	1.43	
Volatile at 220°C	13.12	Analysis.
Total volatile, slow coking	29.14	
" " fast coking	31.32	
Coke, slow coking	70.86	
" fast coking	68.68	
Total volatile matters		
Fized carbon	30.756	
Ach (man)	59.890	
Ash (gray).	8.790	
Sulphur	.564	
	100.000	
Specific gravity	1.335	

6. Coarse-coal bench, bottom of seam ; thickness about 2 feet, 9 inches. Coarse-coal Coal coarse and shaly ; deposition-planes show uniform dead-black surfaces. bench. Coal breaks with irregular fractures in all directions, giving fracture surfaces of a dull lustre and brownish black colour. Not worked.

ANALYSIS NO. 6; COAL OF THE COARSE-COAL BENCH.

Volatile at 100°C., (moisture)	1.58		Analysi
Volatile at 220°C.,	nndet		
Total volatile, slow coking	29.89		
" " fast coking	21 91		
Coke, slow coking	70 44		
" fast coking	20.01		
		فقعت	
Total volatile matters	32.81		
Fixed carbon	37.16		
Ash, (red)	31.03		
Sulphur	undet		
	undor.		
	100.00		
Specific gravity	17,65		

The cokes of Nos. 1, 2, 3, 4, 5, obtained by the carbonization of the Cokes. coal in the small way, (in a crucible), were all strong and light, whether by slow or rapid heating, though of course more compact with a slow carbonization. When heated rapidly the coke swells greatly, and is of a silvery-gray colour and metallic lustre. All these benches should, if properly managed, furnish an excellent coke in the large way. With the single exception of the Foord-pit coal, no coal from this region which I have examined has given as good a coke in the crucible. The coke from No. 6, or coarse coal, is soft and brittle.

The amount of ash in the different samples is lower than the average Ash.

of Pictou coals, and the sulphur-content is, in samples I., II., IV., V., decidedly low. The coal of the second bench appears to give the greatest amount of sulphur, being somewhat over the average of the best Welsh coals, but in the coal of the whole seam, when mixed together, the amount of sulphur will be found to be exceptionally small.

Drummond coal for gas-making.

From the amount of volatile matter, as shown by these analyses, these coals, (*i. e.* the good coals of the seam,) should all belong to the class of gas-coals; in the first bench, No. 3, the content of volatile matter is very large, and about equal to the average of Newcastle coals, when rapidly carbonized. A reference to the report of Mr. Thompson, of the Pictou gas-works, on this coal, (which is published in Section II of this Report,) will show that in this case the conclusions of theory agree with practical results.

With regard to their use as steam-producers, theory gives the following indices of their evaporative powers :---

Theoretical evaporative powers.

Ι.	Fixed carbon	60.35 per	cent	=	8.29	Ibs.	water to 1 o	of coal.
II.	**	60.32	"	=	8.29	lbs.	66	"
III.	44	55.39	"	=	7.61	1bs.	"	"
IV.	"	60.31	"	=	8.29	lbs.	**	"
v.	u	59.89	ų	=	8.27	lbs.	"	"

It will be seen that a remarkable uniformity exists between the coals of I., II., IV., V., and that their theoretical evaporative powers are rather high for coals of this class, while III. falls rather below the average in fixed carbon. In this connection, however, I would draw attention to the fact that coals of this class are now burnt so as to give an evaporative power considerably above the theoretical index calculated from the fixed carbon of the coal alone. This subject has already been incidentally referred to in the introduction to this Section,* and will also receive special attention in Section II.

COAL OF THE ACADIA SEAM FROM THE NOVA SCOTIA COLLIERY.

Nova Scotia Co.'s Coal.

Sil

A section of this seam, giving details of the character of the coals of the different benches, has been included in the Geological Report, † and the following analyses of three specimens of the coal, by Prof. B. Silliman, of Yale College, New Haven, Connecticut, have been sont me by Mr. F. W. Northrop, Secretary of the Nova Scotia Coal Company :--

			BILLIMAN.	
	Volatile matters	(1) Top. 32.68	(2) Middle. \$2.39	(8) Bottom. 23.45
illiman's nalysis.	Fixed carbon	62.08	62.40	61.41
	Ash	5.24	5.21	5.14
		100.00	100.00	100.00

* See note on North Country coals, page 111.

† Pages 103-104 of the Geological Report.

san O I foll , nea giv, sulj ren I actic coll if t ples

]

the to p follo preples an a

the '

give anc was

, II., IV., V., re the greatest e best Welsh r, the amount

nalyses, these to the class of matter is very when rapidly of the Pictou this Report,) with practical

the following

of coal.

**

en the coals of ers are rather the average in ttention to the an evaporative from the fixed n incidentally l also receive

COLLIERY.

the coals of the port, † and the B. Silliman, of by Mr. F. W.

5.21	5.14
.40	61.41
idle. 1,39	(8) Bottom. 23.45

From these analyses the theoretical evaporative power of the different samples would bo :---

Of No. 1, 8.53 lbs.;-of No. 2, 8.57 lbs.,-of No. 3, 8.44 lbs.

In the letter accompanying these analyses, Prof. Silliman makes the following statements :---

"The coke is firm and strong, while the ashes are light coloured, and so nearly free from oxide of iron as to warrant the belief that they will not give much clinker when the coal is used in a furnace. The amount of sulphur in the coal was not determined, as the quantity is too slight to render an experiment in the small way of any practical value."

It would appear from these analyses that there is a change in the char- Change in the acter of the coal of the Acadia Seam between the Acadia and Nova Scotia collieries similar to that between the Acadia and Drummond collieries, and if the specimens analyzed by Prof. Silliman were fair representative samples of the whole seam, this should be, theoretically, a good gas-coal.

COAL OF THE MONTREAL AND PICTOU SEAM.

MONTREAL AND PICTOU COLLIERY.

The works of this company having been abandoned before my visit, and Montreal and the pit being full of water, during my stay in the region I was unable oval. to procure samples of the seam or seams met with in the workings. The following note by Prof. How is, I believe, the only reliable information at present attainable concerning this coal :---

"Coal of the Montreal and Pictou Mines. I examined several sam- How's analyses. ples of the coals raised on the first opening of the seams; the following is an abstract of my Report made to the company as respects the qualities of the coals.

" Sample No. 1, from the first bench, gave :---

First bench.

131

Moisture	4.40 24.95
Fixed carbon	61.07
Ash	9.58
	100.00
Coke	70.65
Theoretical evaporative power	8.39

"This coal has considerable evaporative and heating power, and would give a moderate amount of gas of good illuminating quality. The appearance of the coal is much in its favour; some that I saw taken from the seam was very clean and bright.

" Sample No. 2, from the second bench, gave :--

Second bench.

132

Moisture	5.47
Volatile combustible matter	19.93
Fixed carbon	68.55
Ash	6.05
•	7 0.00
Coke	74.60
Theoretical evaporative power	9.41
Specific gravity	1.36

"This was an extremely bright and clean coal. Its very high evaporative power makes it occupy a good position among British and American coals for steam purposes.""

COAL OF THE MONTREAL AND PICTOU OIL-COAL SEAM.

Montreal and Pictou oil-coal seam. On page 106 of the Geological Report, mention is made of a small seam known on the Montreal and Pictou area, which I am inclined to identify with the Stellar seam of the Acadia mines. I have been unable to procure a good sample of the oil-coal from this seam, but a small specimen taken from the out-crop on the quarry road, much weathered and by no means fairly representing the seam, has been analysed by Mr. Broome with the following result :--

nalysis.

. 1	BROOME.
Volatile at 100° C., (moisture)	2.40
Volatile at 200° to 250° C	
Fotal volatile matter	47.35
Fixed carbon	34.05
Asb, (very red and ferruginous)	18.60
	100.00

Description.

This substance is, in external character, very much like the stellarite. It presents the same dead-brown fracture, and shows glistening points of bituminous matter, which, on being ignited, melt and drop from the forceps. The facility of its ignition and continuity of combustion of a small piece, when removed from the flame in which it has been lighted, is only equalled among the oil-coals of the region, by the stellarite, and these facts, together with the results of Mr. Broome's analysis, tend to confirm my identification of the seams.

COAL OF THE CULTON SEAM ; CULTON ADIT.

Coal of the Culton seam.

I have been unable to obtain a specimen of the coal of this working. Its character has been described to me by several who have burnt it, as that of an exceptionally good, and very highly bituminous coal.

* How, Mineralogy Nova Scotia, p. 27-8.

F T ing 1 and resul

Th appar hot ff iron, ered So In to be tre o the s joints smoo

Ba T no m Frac very the g

36

gh evaporad American

small seam to identify able to proall specimen and by no Ar. Broome

.20 .35 .05 .60

te stellarite. ng points of om the forn of a small ited, is only these facts, confirm my

vorking. Its

APPENDIX TO REPORTS ON THE PICTOU COAL FIELD.

COALS OF THE EAST SIDE OF THE EAST RIVER.

COALS FROM MCBEAN'S EIGHT-FEET SEAM, MCBEAN'S SLOPE.

First Bench. Upper twelve inches of the seam.

The coal is a bituminous coal, with dead-black planes of deposition, show- Coals of ing little mineral charcoal. It is inclined to be a little shaly, but the cleat scam. and cross-fracture surfaces are brilliant. The following analysis is the First bench. result of an examination of two specimens from quite near the out-crop :--

	HAR	TLEY.	
	I.	11,	Analyses
Hygroscopic water	1.57	2.67	
Volatile combustible matter	29.29	28.65	
Fixed carbon	52.38	49.66	
Ash (white)	16.76	19.42	
	100.00	100.00	
Coke	69.14	65.08	
	Volatile combustible matter Fixed carbon Ash (white)	I. Hygroscopic water	Hygroscopic water. 1.57 2.67 Volatile combustible matter. 29.29 28.65 Fixed carbon. 52.38 49.66 Ash (white). 16.76 19.42 100.00 100.00 100.00

These samples analysed were taken by myself from the seam, and were apparently an average of the bench. The coal burns well, forming a very hot flaming fire, and the ash, though bulky, is perfectly white, free from iron, and would fall at once through grate bars. No sulphur was discovered by ordinary tests. The coke does not hold together well.

Second bench, (about twelve inches below first bench.)

In appearance this coal is similar to the last, except that there appears Second bench. to be no mineral charcoal visible on the planes of deposition, and the lustre of the cleat planes is very brilliant. The specimens analysed are from the slope about 40 feet from the crop, and show scales of calc-spar in the joints. Analysis I is from the top of the bench. Six inches below is a smooth parting, and analysis II, is from coal just below the parting.

	HARTLE	¥.	
I. To Hygroscopic water	p of Bench. 2.67	II. Bottom. 1.94	Analy
Volatile combustible matter	27.20	23.95	
Fixed carbon	. 54.86	57.17	
Ash (white)	15.27	16.94	
	100.00	100.00	
Coke	70.13	74.11	

Bottom bench (lower six feet of seam).

Bottom bench.

This coal shows but little tendency to break with the lamination, and no mineral charcoal is seen, even the deposition-planes being brilliant. Fracture conchoidal. It burns freely, giving a very hot fire; the ash is very light, sandy and not inclined to clinker; it would fall at once through the grate bars of a furnace. No sulphur was found by ordinary tests.

The samples analysed were taken about 50 feet from the crop. The coke, if the coal is properly carbonized, is very fair. The following analyses of averages have been made :---

Analyses.

	IXAB	
	I.	11.
Hygroscopic water	2.22	3.00
Volatile combustible matter		29.61
Fixed carbon		59.51
Ash (white)		7.88
	100.00	100.00
Coke	67.55	67.39

This coal should make an good gas coal, as the percentage of volatile matters is quite large in comparison with many of the coals of the district. I am not aware that any practical trial has ever been made of it as a gas-producer. From its rapidity of combustion and freedom from sulphur, it would also appear to be well fitted for ordinary steam purposes.

COAL OF THE GEORGE MACKAY SEAM, MARSH COLLIERY.

George Mackay

Coal of Marsh Colliery. This coal is coarsely laminated ; the deposition-planes have a very dull lustre, and show a great many patches of mineral charcoal. The cleat planes are inclined <83° to the bedding; the joints show many scales of calc-spar, which is not adherent to the coal, but crumbles under the finger. The following analyses of two specimens from the Marsh pit, 240 feet deep, and striking the coal seam about 1,900 feet from the crop, show this coal to be of very good quality, notwithstanding its rather coarse appearance :—

Analyses.

	HAR	TLEY.
	I.	п.
Hygroscopic water	none.	none.
Volatile combustible matter		29.98
Fixed carbon		62.15
Ash, (buff coloured)		7.87
	100.00	100.00
Coke	70.28	70.02

The percentage of ash is decidedly low. A trace of sulphur was found, but being, probably, under one-half of one per cent., was not estimated. As the specimens examined do not coke particularly well, it would appear that this coal is best fitted for a steam-coal.

COALS OF LAWSON'S SEAM ; LAWSON'S SLOPE.

Lawson's seem.

The specimens examined were taken from the slope sunk by Mr. J. P. Lawson, M.E., for the Montreal and New Glasgow Coal Company, on the left l work benc

C home conce becce dull pyri the bence

т gas, Δ brig exa in n show with Not (with to b and gree mas bur bull 1 Day

left bank of Potters' Brook, near the Merigomish telegraph road. At this working, the seam, as measured by me, was divided into the following benches:-

	rt.	11.	
Cannel coal, (varies in thickness,) about	0.	6	Section at Lawson's
Mineral-charcoal bench	0	2	L'ANNOLL D
Good coal	2	7	
Coarse (but good) coal	0	5	•
	-		
	3	8	67

Cannel-coal bench.—This coal appears to be a true cannel, being of a Cannel-coal homogeneous texture, and dead grayish-black colour. The fracture is conchoidal, lustrous, streak brownish-black. In some places this cannel becomes shaly, breaking roughly with the deposition-planes, which are a dull black and in many cases tinged dark rod with iron rust from iron pyrites, which occurs in small lenticular masses ; cleat planes vertical to the bedding. One specimen shows a coprolite. A picked sample of this bench gave :—

	HARTLEY,	
Hygroscopic water	.47	Analysi
Volatile combustible matter	41.18	
Fixed carbon	48.19	
Asb, (reddish or purple)	10.16	

This specimen gave a very large quantity of very highly carburetted gas, but the coke is not of the best quality.

Mineral-charcoal bench. Interlaminations of mineral charcoal and Mineral charbright bituminous coal form the material of this bench. The specimens coal bench. examined show small veins of calc-spar in the joints of the coal, which are in many cases inclined at an angle of only 45° with the bedding. This bench shows a great deal of iron pyrites, coating the patches of mineral charcoal with a bright film, and giving them the appearance of having been gilded. Not analysed.

Good-coal bench. Colour of coal dull black, very compact and heavy, Good-coal bench. with occasional patches of mineral charcoal. It shows but little tendency bench. to break with the planes of deposition, and has generally a sub-conchoidal and sometimes a ragged fracture. The specimen examined contains a great deal of sulphur, in the form of iron pyrites, which if present in the mass of the coal, would altogether unfit it for steam or domestic uses. It burns, however, with a very bright and hot fire, though the ash is very bulky, and sometimes chokes the fire if not properly cleaned.

The following analysis of this coal is given in a report by Dr. J. W. Dawson, to the owners of the East liver coal area :--

crop. The owing analy-

11. 3.00 20.61 59.51 7.88

100.00 67.39

tage of volaals of the disn made of it reedom from am purposes.

ERY.

e a very dull l. The cleat lany scales of ler the finger. pit, 240 feet he crop, show rather coarse

r. II. 29.98 62.15 7.87 100.00 76.02

ur was found, not estimated. would appear

by Mr. J. P. mpany, on the 135

100.00

slope.

Dawson's analysis. 186

	DAWSON.
Volatile matter, (moisture included)	25.4
Fixed carbon	50.0
Ash	24.6
	100.0

The ash from this coal is generally red or reddish-gray.

Coarse-coal bench.

Coarse-coal bench. The coal of this bench is very coarse in texture, having two sets of cleavage joints, very distinctly marked, which, with the planes of deposition divide it up into small cubical blocks, giving it the appearance known technically as dicey. The surfaces of the coal along the joints are generally rendered very dull in colour from the presence of fire-clay from the underclay of the seam, which softens when exposed to the atmosphere or percolating water, and is forced by the superinoumbent pressure up into the open joints of the coal, presenting the phenomena of a creep, on a very small scale. This coal, were it not for its tendency to crumble (from its open texture), would be an especially good coal, as may be judged from its extreme lightness. The following analysis of a specimen from this bench presents a most remarkable contrast in content of ash (in spite of the fireclay in its joints) to the overlying bench :--

Analysis.

Hygroscopic water	
Volatile combustible matter	28.47
Fixed carbon	63.93
Asb, (buff-colonred)	5.78
	100.00

A determination of ash in another sample, gave 6.07 per cent.

COAL FROM THE "OLD FRAZER MINE." *

Foster seam.

I have not examined the coal from this seam, but on the authority of Dr. Dawson, it is stated to be "a good coal of uniform quality." † He distinguishes the seam in his Report, as the *Foster seam*, and gives the following analysis of the coal:—

Dawson's analysis.

* Report of Sir William E. Logan, p. 44.

+ Report of Dr. J. W. Dawson to East River Coal Company.

C Ir ency black anal brilli thing of th that teste whit On repr my 1 whic lowin

N will anal: Rich prob fair of fin work Crov

Tl chara ton's McL

.

COAL OF THE RICHARDSON SEAM, (PIT AT THE CROWN POTTERY.)

In appearance this coal is rather coarsely laminated, and its only tend-Richardson ency to break is roughly with the deposition-planes. In colour it is jetblack, the only perfectly black coal examined, and in the specimens analysed, all the surfaces, whether of deposition-planes or fracture, were brilliant, showing no trace of dead-black mineral charcoal, a very unusual thing with coals of this district. It is the most highly bituminous *true* coal of the district (so far as I am aware,) and I should judge from the analysis that it would be an admirable gas-coal, for which purpose it should be tested. It gives a very good coke, and the ash is very light, perfectly white, and silicious or sandy, and therefore will not be inclined to clinker. On the whole this seems to be a coal of remarkable purity, if fairly represented by the specimens I have seen. The pit not being open during my visit, samples were taken from a small heap of coal lying beside it, which however, had been for some time exposed to the weather. The following is an analysis of an average of these samples :—

	HARTLEY,	
Hygroscopio matter	.76	
Volatile combustible matter	38.84	
Fixed carbon	55.81	
Ash, (white)	5.09	
	100.00	
Coke	60.90	

No sulphur was detected by ordinary tests. The content of ash, it will be observed, is lower than in any other coal of the district of which an analysis is given in this Report, with a single exception. Should the Richardson seam be proven over any considerable area, it would seem probable that, although quite small, it might be profitably worked with fair prices of coal, especially if taken out in connection with a valuable bed of fireclay, which underlies it a few feet, and which has already been worked to a small extent for pottery and fire-brick manufacture, by the Crown Brick and Pottery Company of New Glasgow.

UPPER OIL-COAL OR OIL-SHALE SEAM.

The substance included in this seam varies very greatly in external Oil-shale seam.⁴ character between the two extreme points where it is known, at Haliburton's pit on the Marsh Brook, and at Andrew Patrick's old slope on McLellan's Brook, a chort distance below the Fulling-mill bridge.

DAWSON. .. 25.4 .. 50.0 .. 24.6 100.0

se in texture, hich, with the giving it the the coal along he presence of exposed to the perincumbent phenomena of s tendency to a coal, as may of a specimen ent of ash (in

HARTLEY. 1.82 28.47 63.93 5.78 100.00

cent.

e authority of ity." † He and gives the

DAWSON. 29.0 53.4 17.6

100.0

187

Analysis.

OIL-COAL FROM ANDREW PATRICK'S MINE.

Andrew Patrick's oilcoal. The oil-coal from this mine occurs both shaly and *curly*, the latter description appearing to be the most valuable. That portion having the curly texture much resembles the stellarite in appearance, but is much heavier, and has a lighter brown colour. It weathers a very dark gray. The following analysis has been made by Mr. Broome of some large samples selected by Sir William E. Logan in 1868 :--

Volatile below 200° Centigrade, water and some oil Volatile at 200° C., (oil)	
Total volatile matter Fized carbon Ash (grayish-brown)	33.91 6.11
Coke	

This oil-coal has been used in the manufacture of burning-oil, I believe, but I am not aware of the quantity of oil produced per ton.

OIL-COAL OR SHALE, FROM THE MARSH BROOK.

Oil-coal from the Marsh Brook. This substance appears to be an argillaceous shale, of a grayishblack colour, giving a brownish streak; the bedding is not well marked, except on surfaces of fracture, where the lamination can be traced by numerous small brilliant points, apparently bituminous, which are included between the laminæ. A thin section of this oil-shale under the microscope presents the appearance of a dark brown or black ground, nearly opaque, with numerous spots of yellow, which are translucent; the black ground being the shale, and the yellow points the included hydrocarbonaceous matter. The following analyses of this substance have been made, the first being of a specimen procured in 1868, by Sir William E. Logan, from the pit on the Marsh Brook known as Haliburton's pit:—

Analysis,

	ABTLEY.
Hygroscopic water	1.02
Voiatile combustible matter	27.44
Fixed carbon,	9.26
Ash, (grayish-brown, shaly)	62.28
	100.00
Specific gravity	. 1.68

Sin from t result

The volatil the ra results

Since the above analysis was made, I have procured other specimens from the same pit, one of which was analysed by Mr. Broome, with this result :---

Volatile at 100° C, (water and some oil)	Ввооме
Volatile at 200° C	11.250
No. 1, Rapid coking.	
Total volatile matter	40.600
Fixed carbon	.400
Ash, (grayish-brown)	59.00
	100.000
No. 2, Slow coking.	
Total volatile matter	
Fixed carbon	5.260
Ash	

The above results show that this shale is composed almost entirely of volatile matter and ash, the amount of fixed carbon being dependent on the rapidity of carbonization. This shale has been tested for oil, but the results I have not heard. Theoretically, it should be a valuable oil-shale.

the latter desving the curly nuch heavier, ay. The folarge samples

3ROOME. .67 14.73 33.91 6.11 59.89

oil, I believe,

36.09 1.747

f a grayishwell marked, be traced by a are included ne microscope early opaque, black ground pearbonaceous en made, the

m E. Logan,

HARTLEY. ... 1.02 ... 27.44 ... 9.26 ... 62.28 100.00 1.68 139

Analyses.

140

II.

PRACTICAL TRIALS OF PICTOU COALS.

Value of practical results,

> Lian adop e : for ster ntrials

In the first portion of Section I, I have already drawn attention to the great importance of practical trials of coals as steam and gas-producers, and for other purposes of the industrial arts; and I have incidentally mentioned that several series of experiments on coals, with a view of ascertaining their evaporative value, had been carried out, so far as the coals of Great Britain and the United States were concerned, by the British and American governments, respectively. My attention was especially called to this matter during my examination of the Pictou district, while endeavouring to collect materials for a report on the coals of that region; by the almost total ignorance prevailing, of what work the coals could practically perform, or for what work they were best fitted. With one exception no figures could be obtained which would prove any of the coals to be valuable as steam-coals, that exception being the values furnished by a trial incidentally made (for comparison) by the American Government, during the series of trials of United States coals ;--of the Albion-mines coal shipped in 1843 or 1844, when the upper twelve feet of the Main seam was the only coal worked. Although fully satisfied, from observing the success with which the coals were burnt, in the region, under stationary, locomotive, and marine boilers, that many of the coals were well fitted for steam-producers, I was, at the same time, aware that a report merely giving my own opinion, would not have the value that would attach to a report of systematic trials, of which the results could be stated in figures. Being aware that no experiments could be undertaken similar to those of the Admiralty and American navy trials, it became necessary to devise some plan by means of which the use of the necessary apparatus could be obtained without great expense. The proper method would have been, of course, the use of the same boiler for all coals, which boiler should be fitted with proper grates, flues, etc., for burning each coal in the most economical manner. As this would have entailed the erection of such an apparatus at the public expense, it appeared out of the question, and the only plan seemed to be to make such trials on locomotives and steamers as could be carried out with a small expenditure, through the liberality of the coal-owners, or other parties interested in knowing the true value of the coals.

Having obtained the consent of Sir William E. Logan, then Director of this Survey, I broached the subject to the agents of the several collieries which were in active operation, about the middle of the month of October last, Thro perm or N of th and r the J made the t Th Islam was t Comp

> of th A above order experis in fav Co

> brand had b engin been resul of we burn

Mr. Comp train Craw engin very A proby st of the and C

• I receiv † A presen

last, and, through their kindness, several trials were at once arranged for. coal trials. Through Mr. Jesse Hoyt, Manager of the Acadia Coal Company, I was permitted to make a trial of the Acadia steam-coal on the Provincial or Nova Scotia) Railway, by Mr. Lewis Carvell; General Superintendent of the railways of the provinces of Nova Scotia and New Brunswick, and many facilities were granted me by him, and all the other officials of the Railway Department.* At Mr. Carvell's request, another trial was made, shortly after, on the same railway, with wood, for a comparison of the two fuels.

Through Mr. Hoyt, and Mr. Hales, Manager of the Prince Edward Island Steam Navigation Company, a second trial of the Acadia coal was then made, on the steamer "St. Lawrence," of the P. E. I. Navigation Company's line. As before, I was granted every facility by all the officers of the line, and especially by Mr. Hales.

A third trial was that made with wood on the Provincial Railway, as Wood utal. above referred to. This was undertaken at Mr. Carvell's request, in order to institute a comparison between wood and coal by practical experiment. B reflexence to that portion of this section headed 'Comparison of Coal and Wood,' it will be seen that the results were greatly in favour of coal.

Coal from the Acadia West colliery had been used on the Windsor branch of this railway, for some months, but, so far as I am aware, no train had been run over the main line from Pictou to Halifax with a coal-burning engine previous to my experimental train—the fuel hitherto used having been wood, furnished the railway by contract. I believe that the final result of my comparative experiments will be the complete abandonment of wood as a fuel on this railway, (so soon as the engines can be fitted for burning coal.) with very considerable saving in expense and time.[†]

The fourth trial was made on December 3rd., through the kindness of Mr. Dunn, Manager of the Intercolonial Coal Mining Company, on that Company's railway, with a Scotch coal-burning engine, and a loaded coaltrain. In this experiment I was materially aided by Mr. William Crawford, C.E., the Company's Chief Engineer, who accompanied me on the engine, and noted the times of passing many points, by means of which a very complete record of the performance of the engine was obtained. A previous trial had been attempted on this railway, but it was stopped by stormy weather (rain and sleet), which prevented a proper adhesion of the driving wheels to the rails. I ammuch indebted to Messrs. Dunn and Crawford for the facilities given me in these trials.

L

LS.

n attention to n and gas-prohave incidenwith a view of t, so far as the cerned, by the tion was espeu district, while of that region; he coals could Vith one excepof the coals to s furnished by n Government, e Albion-mines the Main seam 1 observing the der stationary, ere well fitted a report merely uld attach to a be stated in lertaken similar ame necessary ssary apparatus method would ls, which boiler ig each coal in ed the erection of the question, ocomotives and re, through the in knowing the

hen Director of everal collieries onth of October

[•] I would especially acknowledge my obligations, for courtesies and information received, to Mr. Alex. MacNab, C. E., Chief Engineer of the Nova Scotia Railway.

[†] A detailed Report on these experiments will be made to Mr. Carvell, during the present season, by permission of the Director of this Survey.

Trials postponed. A number of similar trials were planned for the middle of the month of December. Mr. Hudson, General Manager of the General Mining Association, planed the railway of that company, and a fine 26-ton English coal-burning engine at my disposal, for experiments on coals of the Main and Deep seams. Trips on the Association's steamer "Dragon," for a trial of Dalhousie-pit and Cage-pit coals, were arranged for, but continued stormy weather prevented these trials until it became necessary for me to return to Montreal, when it was decided to postpone them until the coming season, during which it is intended to complete the investigations.

In all of these experiments the greatest care was taken to burn the coals as economically as possible, and in notes of the performance of the engines and furnaces, the system of minute-blanks, first instituted, I believe by Messrs. Bunning and Richardson, in their experiments (at Devonport, and on the steamer "Weardale,") on North Country coals, was adopted. As my experiments are not yet complete, it is not deemed advisable to publish these notes in full, at present, and therefore, in the present Report, only an abstract of the principal facts of interest obtained, is given, the detail being reserved for future reports, when the series of trials for this region shall be completed.

To my own experiments on Acadia and Intercolonial coals, are added an abstract of the experiments on Albion-Mines coal, by Prof. W. R. Johnson, in 1843-1844, for the American Government; and a variety of statements concerning the value of the different coals of this region for gas-making and other purposes, which need not be here named in detail.

TRIAL No. 1, ACADIA STEAM COAL.

Railway trial of Acadia coal.

Experimental

Date :- Nov. 3rd, 1869. On Nova Scotia Railway. Trip :- From Pictou Landing to Richmond (Halifax). Distance :- 112 miles.

DETAILS OF EXPERIMENTAL TRAIN.

Locomotive used : -No. 7, N. S. Railway.

Comotive used there if the or and the of the	
Description Coal-burner altered from wood-burner. Built 1857, by Ne	
Co., Glasgow. Tender-engine, four driving-wheels, 5' in diameter ; cy	linders
(2) 164" diameter × 21" stroke. Has a rocking grate, (six bars 2'9"]	
716" wide;) hung with #" clearance, making grate 3' 8" wide, and givin	
10 square feet fire-surface. In each bar there are sixteen openings 15"	× 74",
which, with openings between bars, and at sides and ends, give at	out 8.5
square feet air-passage in grate. Grate is rocked by movable bar.	
Weight Train.	Pounds.
Engine The total weight of Engine No. 7, without tender is	66,130
(Of this 35,650 lbs. is effective weight on drivers.)	
Weight of tender, with water, without coal	40,340
1 supply platform-car, (coal); weight at start	35,380
3 box-cars, each carrying 100 barrels of flour	181,890

The truck, length mond The

The difficu mile; to a ri encou betwe was 9 Wind only ' Du as for 51.90 speed feet p steam makir Th field from

reache to be remov taken

* Pu

f the month of Mining Asso-6-ton English ls of the Main Dragon," for but continued cessary for me hem until the investigations. burn the coals mance of the instituted, I periments (at ntry coals, was s not deemed erefore, in the erest obtained. the series of

als, are added Prof. W. R. d a variety of his region for med in detail.

857, by Neilson & ameter; cylinders bars 2'9" long × , and giving about enlngs $\frac{1}{6}$ " × 74", ds, give about 8.5 ble bar. Pounds. er ls.... 66,130

 40,340
 35,380
 181,890
 ,

APPENDIX	TO	REPORTS	ON	THE	PICTOU	CONI	FIELD.	14

6 coal (platform) cars, (loaded)	205,090
1 first-class passenger-car	28,260
Officers and passengers	1,820
Total weight of train at start	558,910
Or about 249 tons, 2	10 cwt.

The length of this train, from front of leading-wheels of engine, (forward truck,) to rear wheel of last car, was 457 feet.

This train started from Pictou Landing at 10h. 23m. A.M., and with Trip. lengthy stoppages to pass up-trains, at several stations, arrived at Richmond station at 9.17 P.M.

The account of actual time and stoppages is as follows :---

Time of train on road Length of stoppages	н. м. 10.54 4.44
Actual running time	6.09

The character of the line run over, may be briefly described as being Line passed difficult for the first 39 miles, with up-grades as great as 67.58 feet to the mile; easy, from 39 miles to 52 miles; and with grades ranging from level to a rise of 50 feet to the mile, for the rest of the distance. The resistance encountered on these grades was materially increased by numerous curves, between Pictou Landing and Riversdale (39 miles), the sharpest of which was 955 feet radius; and also by soveral sharp curves on the line between Windsor Junction and Richmond, the sharpest of which has a radius of only 792 feet.

During the trip, the coal had several severe tests as a steam-producer, as for instance between mile-posts 17 and 29, where the grades range from 51.90 to 67.58 feet per mile. These grades were ascended at an average speed of 10 to 13 miles per hour, and on the steepest, (Summit grade,) 67 feet per mile, with a curve of about 1000 feet radius, the engine kept up steam well, losing only $4\frac{1}{2}$ lbs. in 6 minutes, with both pumps on; * and making 59 revolutions per minute at the top of the grade.

The grate was shaken but three times; at Glengarry (24 miles), Brookfield (60 miles), and Elmsdale (83 miles). No inconvenience was felt from ash, although the engine had a tight ash-pan, until Elmsdale was reached, when the throats of the dampers, forward and back, were found to be slightly choked with ash, and were cleaned, about 20 lbs. of ash being removed. The smoke-box was also opened, and about a bushel of cinders taken therefrom, which had covered a few of the lower tubes. With an

^{*} Pumps of Engine No. 7, are two 2" plungers ; 21" stroke.

ordinary train, it is probable that neither of these cleanings would be needed, but this experimental train was, I believe, the heaviest ever run over the road.

STATEMENT OF COAL BUENT.

Coal consumed.

The following is a statement of the amount of coal consumed on this trip :---

	Pounds.
Weight of supply car at Pictou Landing	35,280
" " Richmond	29,530
Coal put on tender	5,850
Deduct coal left on tender	214
	5,636

Or in round numbers 2 tons, 10 cwt. = 50.3 ibs. per train-mile, or 3.87 ibs. per car-mile.

Ash and clinker.

The amount of ash and clinker from this coal was 552 lbs., or about 8.3 per cent. The ash was gray, with a reddish tint, the clinker brittle, with a flesh tint, in some places inclining to reddish. No clinker was observed adherent to the bars, and no pieces of clink or of a size exceeding three or four pounds.

Water evapo-rated.

The water evaporated was estimated by carefully gauging the tani: of the tender at each water-station, and calculating the weight of the numl er of cubic feet passed into the boiler, as given by the gauge-marks. Although liable to errors, it is probable, from the number of gaugings, that these errors will nearly balance one another, and that the general totals will be correct. The following is the calculated weight of water evaporated between stations :---

Between	Pictou Landing and Glengarry.	24	mile	8	10,542
	Glengarry and Riversdale				4,869
66	Riversdale and Pollybog				5,873
**	Pollybog and Windsor Junction	35	61		10,291
**	Junction and Richmond	12	u		8,137
	Total, between Pictou and	i Ri	chw	ond.	34,712

Pounds.

Result

This is equal to 6.159 pounds of water evaporated, to one pound of coal burnt. The average temperature of the feed-water, for the trip, was about 40° Fahrenheit, and the evaporative power of the coal for water from this temperature being equal to 6.159 lbs., its evaporative power in pounds of water from 212° F., would equal 7.24 lbs., to one of coal. *

This a picke of the ten pla before tons.

Date gation Trin Edwar Dist

This saloon her pa

He

He The d

Engi stroke) Boil length details diamet and 5

> Ste any v lbs. o put (start

[.] This result is obtained without taking pressures of steam into consideration, which would involve a lengthy discussion of varying presences at different points on the road. It is only an approximation.

This result, which I consider remarkably good, was obtained, not from a picked sample of the coal, but from a fair average sample of the product of the colliery. The supply-car was taken as an average of a train of ten platform-cars of coal raised at the colliery on November 2nd, the day, before the trial; the weight of coal on these cars being somewhat above 100 tons.

TRIAL NO. 2. ACADIA STEAM COAL.

Date :- November 5th, 1869.- On Prince Edward Island Steam Navi- Steamer-trial gation Company's steamer "St. Lawrence."

Trin :- From Pictou Landing, Nova Scotia, to Charlottetown, Prince Edward Island.

Distance :- About 59 miles.

DETAILS OF STEAMER " ST. LAWRENCE."

This vessel is a side-wheel coast steamer, of the American pattern, with steamer "St. saloon and promenade decks above the huli. Her tonnage, according to her papers, is as follows :---

		Tons.
Tonna	ge under deck	. 382.61
**	for propalling power	
"	houses, over deck	
Gross	t nnage	

Her dimensions are :---

	Leet.	
Length, total	201.5	
Main breadth, (amidships)	30.2	
Depth from deck	9.9	

Her engine is a vertical-cylinder beam-engine of the American pattern. The details of engine, boiler, etc., are as follows :---

Engine .- Cylinder 44" by 11' stroke with Steven's cut-off; cutting off at 51 feet (half Machinery. stroke). (250 Nominal H. P.)

.

Boiler -Compound hoiler, (return flues and tubes). Breadth across three fires 13 ' 6"; length at furnace S' 6"; cylindrical shell, 15' 6" long, and 11' 6" in diameter. The details of the flues are :- Outside furnaces, three flues, respectively, 10," 17", and 19" diameter; centre furnace, four 14" flues. Above these flues are 96 tubes, 17 feet long and 5" diameter."

Steam was up at the commencement of the trial, but before putting on any weighed coal the furnaces were cleaned of coal and ash, about 300 lbs. of fire being left for the start. At 11.30 A.M. 1200 lbs. of coal were put on to the fires, making in all 1500 lbs. put on before starting. The start at full speed was made at 12 h. 35 m. P.M., and the engines were then

ngs would be viest ever run

umed on this

ounds. 35,290 29,530 5,850 214 5,636 or 3.57 ibs.

., or about 8.3 brittle, with a r was observed eding three or

ing the tank of t of the numl er arks. Although ings, that these al totals will be ater evaporated

Pounds. 10 840

10,042	
4,869	
5,873	
10,291	
8,137	
34,712	

ne pound of coal r the trip, was e coal for water aporative power

one of coal. *

onsideration, which points on the road.

Behaviour of coal under marine boilers. 146

run at regular speed during the entire trip to Charlottetown. The accompanying table shows all the detail of firing and performance of the engines. and gives almost all the information of value obtained during the trial. It shows the regularity with which the engines were run, and pressure of steam kept up with but little trouble on the part of the stoker. The reason that this table is given, is that in several published reports relating to Provincial coals, it has been stated that in using these coals a great amount of trouble is given to the fireman, through the coal clinkering and adhering to the bars, requiring perpetual raking and slicing to break up the fire in order to keep up a good draught. These statements are completely refuted by the notes given in the table, which shows that during the three hours commencing with 1, 2, and 3 o'clock, while the steamer was running regularly, no breaking up of the fire was needed; that the fires in all three furnaces were raked only four times, and that so far from the draught being obstructed, the fire-doors were frequently open for a number of minutes each hour, to admit air above the fires. The table is to be regarded simply as a transcript of the notes; and as no similar trials have yet been made with which the results night be compared, any farther discussion of these notes will be of no practical value.

M

EE

lette

rt, (as t each

Coal consumed.

. The weight of coal consumed upon this trial was as follows :---

P	ounds.
Left on fires at start, about	300
Fires banked before starting, witb	1,200
Actually consumed during trip	6,441
Total	7,941

of which 1326 lbs., or 16.69 per cent., was ash, clinker, and unburnt coal; the unburnt coal would probably equal about 100 lbs. No piece of clinker was observed of a size over four inches cube, and none adhered to the grate bars. The bars in the furnaces of the "St. Lawrence" had been in use for eight months, at the time of my trial, during which time Acadia coal has been burnt, and they showed no sign of fire-mark, and were every way in as good condition as when put in. I was informed by Mr. Turner, Chief Engineer of the P. E. I. Steam Navigation Company, that the bars in the "Princess of Wales," of the same line with the St. Lawrence, and also burning Acadia coal, had been in for some two seasons, (the running season being about eight months,) and that they were still in good condition. The importance of these facts will be appreciated by all engineers.

The officers of the steamer St. Lawrence, are : — Master, E. Evans; Chief Engineer, Jas. Turner; first assistant, Arch. Livingston; to all of whom I am indebted for their courtesies during my experiment. I was

6 rate

The accomf the engines, the trial. It d pressure of r. The reason ts relating to ese coals a coal clinkerlicing to break ents are comat during the steamer was the fires in all far from the en for a numtable is to be lar trials have , any farther

unds. 300 1,200 6,441 7,941

1:-

and unburnt No piece of adhered to the e "had been g which time ire-mark, and s informed by on Company, the St. Lawseasons, (the e still in good ciated by all

er, E. Evans; ton; to all of ment. I was AMER "S

E ENGINES.

	43	44	45	46	
•	• • • •	• • • •	• • • •	• • • •	•
	••••	271 15			:
		15			•
Ŀ			_		
ŀ	••••	• • • •	• • • •	•••••	•
				‡ 16	
	••••		271	16	•
•			16	••••	•
Ľ					ľ
h					•
			,		
				• • • •	•
ŀ					:
•				27 15	
ŀ	••••	••••	••••	161	•
-					
1		*	*	•	ľ
	•••		•	*	•
ł			• • • • •		:
ŀ.					
Ŀ					L
Γ					
ŀ	• • • •	• • • •	R	F	
ŀ			• • • •	• • • •	•
•					
Ľ					
F	-				•
ŀ					•
ŀ	•••		••••	•••	•
• • • •					
ŀ	• • • •		••••	• • • •	•
h					1
Þ	lette	r F i	ndice	ates t	ł
PI	t, (a	s the	Case	may ion.	ì

TRIAL No. 2, ACADIA ST

NOVEMBER 5TH, 1869

PN PRINCE EDWARD ISLAND STEAM NAVIGATION

TABLE SHOWING FIRING, AND PERFORM

Minut	es after each hour.	1	2	1		4	6	6	7			10	11	1	2 3	8 1	4 1	5 1	16 1	7 18	19	20	21	22	28	24	25	26	87	28	29	80	81	82	83	84	85	86
Hour. 12 o'el Noon.)Centre "								••••								: :	•••						••••	• • • • •	••••	••••		••••					Ť	Ť	27	Start full speed.	F 271 14)
l ø'ci.	Starboard furnace Contre " Port No. revol. per minute Vacuum gauge, inches Steam " pounde.	:	:	1		- 1	-					1					** **					1								I				·	164		F	····· ····· ····
l utai. Se	Starboard farnace Contre " Port " No. rovol. per minute. V.cusur: gauge, inches., Stass " pounds.	R	F				***									×				F								× 271 161	× 151					16				×
o'el	Starboard furnace Centre "Port No. revol. per minute Vacuum gaage, inches Steam pounds.	·		 27 15		6 . 			B	F	*			· · · · · · · · · · · · · · · · · · ·		. F				F	•	271	17		••••			2 				· · · · · · · · · · · · · · · · · · ·		F 161	273	18		F
oʻci.	Starboard furnace Centre " Port " No. revol. per minate. Vacuum gauge, inches Steam " pounds.	F		•••	•	•	•	•	F	274 15		16			16	~		· · · ·		F		27	43° ••••• •••• ••••	18	•	•••	•	•	 16j	273		F 16j	·····	R 271 16			:	
o'cl.	No. revol. per minute.	FB	F 973	16				•••	Mand's	5	5	· • •	···· • • •		· · · · · · · · · · · · · · · · · · ·		Jacaing Area	Pamp started.								••••			••••			 	1					

GREERAL NOTES AND REFERENCE.-The number heading the narrow columns indicates the minutes after the hour named in the first, (right) column. In each hour three lines are devoted to the iminicates slicing, or lifting the fire from the bars, and breaking it up with a slicer, and R indicates raking. The tar (*) placed under a minute indicates that during that minute the fire-door of the furnaceis placed under. The figures upon the three lines in each hour, marked " revolutions," " vacuum gauge," and " steam gauge " will be at once understood. They are placed in the minute column correspondence of the first steam gauge " will be at once understood.

L No. 2, ACADIA STEAM COAL,

NOVEMBER 5TH, 1869,

STEAM NAVIGATION CO.'S STEAMER " ST. LAWRENCE."


FIRING, AND PERFORMANCE OF THE ENGINES.

10

29	80	81	82	88	84	85	86	87	88	89	40	41	42	43 44	45	40	47	48	49	50	61	52	53	54	86	56	57	58	59	00	BRNARKS.
			+	·		Start full speed.	F 27.1 14.1	14		8 37 14	8	· · · · · · · · · · · · · · · · · · ·		27 16					•	271	• • 16j	•	•	•	•	37) 16	17		•	•	Commenced firing at 11.30 A.M., the fires banked with 1500 ibs of coal. † Slow, turning engines by hand. ‡ Weather-barometer 29.65".
	ו•																														
		F 271 16	16	*	· · · · · · · · · · · · · · · · · · ·	:x• :::	×	· × · · · ·	· · · · · · · · · · · · · · · · · · ·	::::	×	 IF 		•	•	27 15	F	16]			F			271	16‡						
· · · · · · · · · · · · · · · · · · ·				100 2 1	16	••••	F						i.].			1	••••			F 271	16	R		† †]		F	· · · · · · · · · · · · · · · · · · ·			Taking out aches.
· · · · · · · · · · · · · · · · · · ·	. F 16j		H 271 16	8 271	•	:		15			 17 15j	8	R		. R	F	8 27 15)	‡K 16‡		#R #R	· · · · · · · · · · · · · · · · · · ·			RR	R			F 271 15]	15j		t Raking out ashes. 2 Preparing fires to onter Charlotte own.
· · · · · · · · · · · · · · · · · · ·			1		••••		••••	••••	· · · · · ·	· · · · ·		• • • •					· · · · · · · · · ·				· · · · · · · · · · · · · · · · · · ·			••••						••••	Stopped at Charlottstown dock as 5.14 P.M. 5 Haifspred. ** Full speed. † Turning engines by hand. B. Blowing off steam.

each hour three lines are devoted to the furnaces. In these lines the letter F indicates that at the minute under which it stands, the starboard, centre, or port furnace, (as the case may be,) was fired. In the same way 8 g that minute the fire-door of the furnace-starboard, centre, or port, (as the case may be,) was fired. In the same way 8 y are placed in the fire-door of the furnace-starboard, centre, or port, (as the case may be,) was fired at the open; or j followed by the sign × that the door was one half open, continuing to, as many minutes as the sign × y are placed in the minute column beaded " Remarks," on the same horizontal line in which each sign cours.

TRIP FROM PICTOU LANDING, N. S., TO CHARLOTTETOWN. P. E. I.



assisted by Mr. Thos. Lawther, of the Albion Mines, who took notes in the tire-room, of the firing and weight of coal used.

Beside the notes given in the table, minute-notes were taken, during several hours, of the smoke emitted from the funnel of the steamer, from Smoke. which the smoke equivalent of the Acadia coal, as burnt in the furnaces of the St. Lawrence, appears to be about 120; showing that the coal is not burnt by any means as economically as is possible.*

It was first my intention to include the notes of the smoke, or smokemarks, in the table of firings, but as the notes were taken by a person with but little experience in this matter, I reserve them for a future report, if corroborated by subsequent experiment's.

TRIAL No. 8 WOOD.

(FOR COMPARISON WITH A MANNA BURAM COAL.)

Date :-- Nov. 10th, 1869. On Nova Scotia Hailway. Trip :-- From Pictou Landing to Richmond (Halifax).-Distance :-- 112 miles.

DETAILS OF EXPERIMENTAL TRAIN.

Locomotive used :- No. 19, N. S. Railway.

W

Description :---Wood burner by Nellson & Co., Glasgow. This engine is of the same pattern and dimensions as No. 7, and before the alterations in furnace and draught arrangements of No. 7, the two engines were precisely similar. This engine was not weighed, but the weight may be safely taken as the same as that of No. 7.

	Polines.
Teinht of Tra	in Weight of engine without tender 66,130 Exp
	Weight of tender with water, (without fuel) 40,340
	5 box-cars, each carrying 100 barrels of flour
	7 coal (piatform) cars, (loaded)
	1 first-class passenger car (same as No. 1 Trial) 28,260
	Officers and passengers 1,820
	Total weight of train, not including wood on tender, which
	amounted to 14 cords, or about 3 tons, 3 cwt., at start547,260
	. Or about
u	Add fuel, at start 3 4 3 4
64	Total weight with fuel about 247 " 10 "

*For discussions of the subject of the economical use of bitumiaous coals as steam-producers, see the Reports of Messrs. Richardson and Buoning, "On the experiments at Keyham, on the use of mixed Hartley (Newcastle) and Weish coals in Marine bollers," Trans. North of England Institute of Mining Engineers, Vol. XIV; — the "Report of a Committee on the Smoke Question," Ibid., Vol. XVIII, p. 37 et seq.; and Mr. Bunning's Report on Experiments on Hartley coal, on the steamer Weardale, Ibid. 'Vol. XVIII, p. 105. These experiments will be again referred to, and some notes on this subject given, in the latter portion of this Section of this Report.

Railway trial of wood.

erimental

Or only about two tons less than the train in Trial No. 1. The length of train was, as before, 457 feet, the same number of cars of each class being used.

This train started from Pictou Landing, at 8 h. 34 m. A.M., and after many stoppages, as before, to pass up-trains, and to allow regular downtrains to pass, reached Richmond station at 9. h. 18¹/₂ m., P.M.

The account of actual time and stoppages is as follows :---

	п.	
Time of train on road	.12.	444
Length of stoppages	. 5.	557
Actual running time	6.	481

The character of the line has already been described, under Trial No. 1. and the conditions of weather, track, etc., under which the two trials were made were as nearly as possible similar. Steam was kept up well by the engine, but with much greater labour of the fireman than during the previous trial. It is difficult to make a proper comparison between the two experiments in this particular, without a table showing the varying pressures on the different grades throughout the entire length of the line. Such a tabulation has been made in manuscript, but will not be here given, as it would necessarily extend the size of this Report. It shows no important difference between coal and wood. It has already been noted that on the Summit grade (67.58 feet to the mile, with a curve of about 1000 feet radius), the engine in the coal-trial made 59 revolutions per minute, with both pumps on. Under precisely similar conditions, the wood-engine, with a train of about two tons less weight, made 47 revolutions. Thus, in the severest test during the experiments, the coal gave the best result.

With wood, as may be expected, no attention to ash or cinder was necessary.

STATEMENT OF WOOD BUENT.

Wood con-

The following is a statement of the wood taken on to the tender during the trip :----

Wood	taken	00	at	Pictou Landing		Cords.
"	"	"	"	Glengarry 24 mil	les 1	"
"				Riversdale		"
"				Pollybog		u
"				Windsor Junction 99 4		"
Total	taken	on	to	tender during trip	4	Cords.
Rema	ining d	on t	en	ler at Richmond		"
Total	boow	COR	su	ned on trip		Cords.

cor cw lbs way

bur ren con nun qua

I com circ at t dur bab stop ime All the imp use 1 diffe two city whie

148

Trip.

This wood (dry), weighs about 2 tons 1 cwt. per cord ; the total quantity consumed would thus amount to about 17.210 lbs., equalling 7 tons 14 cwt., nearly. This is equal to 153.66 lbs., per train-mile, or 11.88 lbs. per car-mile.

The weight of water evaporated was estimated as in the previous rail- Water evapoway trial. The calculated amounts used between stations are :---

		Pounds.
Between Pictou Landing and New Glasgow, 8	miles.	2,761
New Glasgow and Glengarry	**	7,891
Glengarry and Riversdale 15	**	5,175
Riversdale and Pollybog	"	7,530
Pollybog and Elmsdale	"	5,330
Elmsdale and Windsor Junction		6,024
Junction and Richmond 12	**	2,886
Total between Pictou and Richmond		37.537

This is equal to 2.181 pounds water evaporated for one pound of wood Results. burnt, the temperature of the feed-water being, as before, about 40° Fahrenheit. The quality of the wood used on this trial, was, in my opinion, considerably better than the average supplied to the railway; at least in a number of trips between Pictou and Halifax, I have never scen as good quality used; it was principally hard-wood, birch, etc.

COMPARISON OF COAL AND WOOD.

(DEDUCED FROM TRIALS OF ACADIA COAL AND WOOD, ON THE N. S. RAILWAY.)

In regard to length of trip, condition of track, and weight of train, the comparison comparative trials may be said to have been made under nearly similar circumstances. The weight of train in the wood-trial was two tons less at the start than the train in the coal trial, but the amount of wood added during the wood-trial at different points, and carried varying distances, probably equalled two tons carried the entire distance. The length of stoppages during the wood-trial was 1h. 1½m. longer than in the coal experiment, which would result, though to only a small extent, in favour of coal. All things considered, however, the conditions in each were practically the same, and it now only remains to compare the results, in the most important particulars of time, labour of men, first cost and expense in use of the two fuels.

Time.—It has been remarked on the preceding page that no important Time. difference has been shown by the notes taken of the steam-gauge during the two trials. That there must be some difference in favour of coal, in capacity for keeping steam, will be seen by a comparison of actual running time, which stands as follows :—

he length s of each

, and after gular down

rial No. 1, trials were rell by the g the pren the two e varying f the line. ere given. no importd that on 1000 feet nute, with gine, with us, in the lt. inder was

ler during

ds.

ds.

ds.

	H.	м.
Actual running time, wood trial		
		081
Difference in favour of coal	0	39

ez by tr

po

di

m

ro

an

for

Tı

of

an

bu

at

La

tra

sta an an no th

the

ac

Co

tria

mo

COS

per

mil

poi

C.]

par

he,

the

the

I

A saving of time might be effected if coal were used, from the fact that enough coal might be put on to the tender at the start from either terminus of the railway, for the entire trip. This could not be done in using wood, for several reasons:—first, because the capacity of the tender would not be sufficiently great; and second, even if the tender were of sufficient capacity, the great weight carried, (7 or 8 tons of wood, to say nothing of the greatly increased weight of tender,) would be a material objection.

In the first of the experiments under consideration, the greater part of the coal consumed was put on the tender at Pictou Landing, a small portion being added from the supply-car during the last 25 miles. As the entire quantity *might* have been added, without inconvenience, at the start, we may assume that no time was lost in coaling.

At	Glengarry 3	men employed	in wooding	9	minutes
**	Riverdale 3	"	**	7	44
"	Pollybog2	"	**	6	44
	Windsor Junction3		"	ð	44
-					

Total time employed in wooding 27 minutes.

As it was generally known along the line that this train was an experimental one, it is but reasonable to suppose that, at least, the usual celerity in wooding was attained. The account includes only the actual time employed in throwing the wood on to the tender. Probably several minutes might be added for time consumed in getting the train in position at the wooding-station, starting, etc. If we suppose this extra time to amount to three minutes, we then have one half hour of time lost in taking in wood, between Pictou and Halifax.

abour.

Labour of men.—It will be evident from the last paragraph that a considerable amount of labour would be saved at the various stations were all the fuel for a trip carried from each terminus. This, however, properly comes under the head of expenses, and the only point to be here considered is the difference in labour of the fireman, which is very considerable, as will be seen by a comparison of the two fucls burnt :—coal, 5,636 lbs.; wood, about 17,210 lbs.; divided into, respectively, 76 and 136 firings.

Comparative expense.

Comparative expense .--- Not being connected with this railway, I have no means of estimating, except in the rudest manner, the comparative

150

ŧ.

Time lost in wooding-up.

140 2 200

expense in the use of the two fuels. An approximate idea can be gained by a moment's consideration of the general management required to supply trains at the termini, and at various points along the road.

Wood.—After being cut, the wood is generally corded at or near some point on the main line, from whence it is taken on extra wood-trains to the different wooding-stations, to be used as need be. This not only requires many extra hands, but extra trains, with consequent wear and tear of rolling-stock and permanent way.

Coal.—With coal, but two coaling-stations would be required; at Pictou and Richmond (Halifax). The coal could be put into coal-cars at the mines, for transportation to the two termini, or, should a third station be required, to Truro also. At these stations a system of shutes could be arranged, by means of which the coal could be put into the tender very quickly, and without any handling. I shall not attempt to estimate the cost of running the line, but for general information it may be stated that the cost of coal, delivered at Coal Mincs station, is about \$2.25 per ton, (or, say \$2.50 at Pictou Landing, and \$3.00, without profit in carriage, at Halifax;) while the contract price of wood is, I believe, \$3.50 per cord, delivered at the wooding stations. During about eight months in the year two regular passenger and freight trains are run each way per day, on this railway, between Pictou and Halifax, and two each way between Truro and Halifax (61 miles); to say nothing of the extra and coal trains. During the winter months, only one through-train is run, each way, per day.

TRIAL NO. 4; DRUMMOND COAL.

This trial was made on December 2nd, 1869; a previous trial, in Drummond coal the latter part of the month of November, having been abandoned on account of bad weather. The length of the Intercolonial Coal Mining Company's railway (about 64 miles) not being sufficient for a proper trial with a single trip; three round trips (from the colliery to the Drummond wharf at Granton, and back—134 miles) were made with a loaded coal train. During these trials the usual careful notes were taken of the performance of the engine, and the line being staked out in miles and halfmiles, the time of passing the stakes, as well as a number of other points on the road, were also taken, to a second, by Mr. William Crawford, C.E., Chief Engineer of the Intercolonial Company, who kindly accompanied me, and to whom I would express my obligations for the interest he has taken in my experiments, and the valuable aid he has afforded me.

The notes of this trial furnish a complete record of the performance of the engine upon each grade, and when time permits they will be given to the public, with a proper discussion of the facts elicited.

For the purpose of the present Report, however, it will be sufficient to

fact that terminus ng wood, would not sufficient nothing objection. er part of small por-As the the start,

oding-up

n experil celerity cual time l minutes n at the o amount in wood,

at a cons were all properly considersiderable, 686 lbs.; firings. ilway, I nparative

give the general results, and the trial will be divided into two experiments; the first, (experiment A), from an improper arrangement of the ash-pan and grate-bars, not having been as successful as the second (experiment B). The same train was used in both.

Intercolonial Coal Company's railway. 152

Description of line.—The down-trip from the colliery to Granton was comparatively easy, as it included only about one and a-half miles of upgrade, ranging from 44 feet to $53\frac{1}{2}$ feet per nile. The average grade on the return-trip was about 50 feet up, per mile, for the first three miles; down about 45 feet per mile, for one and a-half miles, and then up, with grades ranging from $23\frac{1}{2}$ feet to 98 feet per mile, and averaging, perhaps 65 feet per mile. Some of the curves were very sharp; one of 600 feet radius, and one more than one-quarter of a mile long of 655 feet radius, besides a number ranging from 702 feet to 1,433 feet radius.

DETAILS OF TRAIN IN BOTH EXPERIMENTS.

Locomotive used :- No. 3, Intercolonial Coal Mining Company's Railway.

Description --Coal burner by Dûbs & Co., Glasgow, Scotland-Tank-engice, six drivers, 5' diameter (coupled). Cylinders (2) 14" diameter × 22" stroke, --with 75 per. cent. of steam on piston when in full gear. Fibegrate area 12.12 square feet. 152 brass tubes, 12" outside diameter-superficial area of which is 680.48 square feet. Wheel-base of engine, 11 feet.

Experimental train.

Weight of Train .-

Tons.	cwt.
-Weight of engine No. 3, empty	0
Equipment	0
12 coal cars, loaded, (75 tons coal)116	17
Officers and passengers0	7
Total weight of train	4

The length of this train from tread of forward driver was 196 feet. The coal consumed was carefully weighed on a Fairbanks scale, and the water evaporated estimated as in previous trials. The two tanks of the engine were rectangular, and being exactly filled each time of taking-in water, the estimate of water may be relied upon.

EXPERIMENT A.

First trial.

In this experiment the grate-bars in the furnace of Engine Nc. 3 were not properly arranged, every other grate-bar having been removed, leaving about 2 inches between the bars, through which a considerable amount of unburnt coal fell, choking up the dampers of the ash-pan (which was very small), and thereby obstructing the draught. Added to this, the day was so intensely cold that the steam-gauge was frozen on the up-trip, and the fir

fir los sta

.

lbs

lbs

(a

ev

ste do 9 on an pr fir wh en

we

asl (o

Th

fires could not be properly regulated. The record of distance, time, etc., is as follows :---

Trlp 1. Down to wharf at Granton distance 6.60 ml	los. Distanc
" 2. Back to upper siding at colliery " 6.84 "	4
Total distance ; round trip	les.
Min.	Sec.
Trip 1. Time on road, no stoppage	48
" 2. " " " 52 m. 20 s. stoppage 18 m., actual time	20 Time,
Actual running time (13.44 miles)	06

During experiment A, trip No. 2, the steam-gauge was frozen, and the fire could not be properly managed ; the 18 minutes stoppage was time lost in thawing the gauge. and getting up steam with the blower, while standing.

STATEMENT OF COAL BURNT AND WATER _VAPORATED.

The amount of coal burnt, while running and during stoppage, was 658 Results. lbs; the water evaporated being 3,423 lbs. This is equal to 5.202 lbs. of water, evaporated from the temperature of the feed water, (about 35° F.), to the pound of coal consumed, or 6.15 lbs. of water evaporated from 212°, to one pound of coal, not taking pressures of steam into consideration. The coal was divided into 12 firings; 3 on the down-trip and 9 on return-trip to the colliery. The fire-door was open 9 minutes on the down-trip and 7 minutes on the return. The engine was on a down grade 18 minutes, during the down trip (and not using steam), and about 4 minutes during the return. The fire was broken up with the pricking-bar, once on each trip, which was all the attention it required, save firing. The coal steamed well, except at the close of the second trip, when the ash-pan damper became cheked with ash and unburnt coal, (the engine being designed for Scotch coal, which gives very little ash.)

EXPERIMENT B.

This trial was far more successful than the first, as the full set of bars second trial. were put in, leaving spaces of but $\frac{3}{4}$ of an inch between them. The ash-pan was removed, and the steam-gauge properly protected. Four trips (or two round trips) were made with the same train as in experiment A. The record of distance, time, etc., is as follows :---

Trlp 3. Colliery to wherfdis	stance	6.65	miles.	
" 4. Wharf to upper siding at colliery	"	.6.80	"	
" 5. Upper siding to points near wharf	"	6.62	"	
" 6. Wharf to upper siding at colliery	"	6.74	u	
Total distances four tring				

Distance

tal distance; four trips...... 26.21 miles.

ments ; ash-pan eriment

on was of upgrado t three hen up, raging, one of 55 feet s.

gine, six 1 75 per. 52 brass neel-base

t. Ind the

king-in

3 were leaving ount of as very lay was and the 158

e.

I. Min. Sec.

-	-						а.	MID.	280
Trip	3.	Time	on	road	27m. 40s., stoppage 4m. 15s., actual	time.	0	23	25
"	4.	"	"	"	35m. 00s., " 7m. 38s., "	"	0	27	3.3
	5.	"	"	"	21m. 05s., no stoppage "	"	0	21	05
"	6.	"	u	**	41m. 25s., sloppage Sm. 10s., "	"	0	33	15
							-		
		Actu	al r	unnin	ng time, (261 miles)	••••	1	45	07

STATEMENT OF COAL BURNT AND WATER EVAPORATED.

Results.

Time

Steam being up at the commencement of this experiment, the amount of coal consumed was 1,236 lbs., during the four trips. The mount of water evaporated was 8,253 lbs.; thus the result was: --6.67 lbs. of water evaporated from 35° F., by one pound of coal, equal to 7.69 lbs. evaporated from 212° , without taking steam-pressures into consideration. This result not only proves the coal to be an excellent steam-coal for locomotive use, but also indicates that the coal was very economically burnt by the locomotive. In concerning this result with the results of railway trial No. 1, of Acadia coal, the fact should be taken into consideration that the result in the Drummond coal-trial was obtained with an engine built expressly for burning this class of bituminous coals, whereas the engine used in the Acadia steam-coal trial was a wood-burner, bat slightly altered, and in all probability not burning the coal in the most economical manner.

The notes of the second experiment (B) give the following facts, which are, perhaps, worthy to be included here :-During the four trips, the number of firings was 17; the fire-door was open for draught above the grate, 62 nainutes; and the engine was on an up-grade—or using steam—during 81 minutes.

Ash of coal

Portion of seam used. The ash from the coal burnt was gray, with a faint reddish tinge. The coal clinkered somewhat, but no inconvenience was felt from that cause, as the clinker did not adhere to the grate bars.

The coal used was believed to be a fair average of the 16 feet of the seam worked; being a mixture of all the benches except the *top-coal* and *coarse-coal* at the bottom of the seam.

AMERICAN NAVY TRIALS OF PICTOU COALS.

American coaltrials by Prof. In a very complete series of trials undertaken for the American government by Professor W. R. Johnson, in 1843 and 1844, were included experiments on two samples of Pictou coals, both from the Obstation mines, and taken, I believe, from the upper twelve feet of the Main soam. These experiments were conducted with the greatest care, and with the exception of the British experiments, made by Sir Henry T. De in Beche and Dr. Lyon Playfair, for the Lords Commissioners of the Admiralty, the

Am tria A of I this ("] coal been т in d fire esca dam from boile end, dam only lowe trave throu John a par 66. the c

feet

openi

30 fe

and]

benea

feet.

the a and o

point the lo

feet,

comb

throu

the h

the e

when

squar

American trials are probably the most complete and accurate series of trials of steam-coals ever made.

As the results of Professor Johnson are of great value to the consumers Report of Prot. of Pictou coals, I shall take the liberty of including an abstract of them in this Report, especially as the volume in which they are contained (" Report to the Navy Department of the United States on American ceals applicable to Steam Navigation, etc.," by Walter R. Johnson,) has been for years out of print.

The boiler employed in these experiments was 30 feet long and 31 feet in diameter ; set over a furnace, and the heated gases after passing from the fire through two interior return-flues, each of 10 inches interior diameter, escaped either through an opening, known in the Report as the lower damper, into the chimney, or when this damper was closed, it ascended from the ends of the two return-flues into an exterior flue on the left of the Apparatus emboiler, and passed along this once more to the rear of the boiler, crossed the end, and entered a right hand exterior flue, by which, through the upper damper, it arrived at its exit into the chimney, entering the latter at a level only 14 inches higher than when it passed by the direct exit-flue to the lower damper. The details of heating-surface, and lengths of flues traversed, together with the arrangements for heating the air before passing through the grate, are given in the following quotation from Professor Johnson's report. It follows the detailed description of the boiler and flues, a partial abstract of which I have just given :---

" From this description, it will be observed that the air which supplies the combustion, passes first into a chamber beneath the ash-pit, about 7 feet long, and 3 feet 3 inches wide, along the sides of which are several openings, by which it finds its way into the two longitudinal side chambers, 30 feet long, 6 feet high, and 9 inches wide, between the two side walls; Draught and having arrived, by these, at the rear of the boiler, passes 25 feet beneath the flue, arriving at the centre of the grate after a course of 60.5 feet. Thence a course of 58.5 feet brings the products of combustion to the aperture through the passage, by the lower damper, into the chimney ; and of 62.5 feet farther, or 121 feet from the centre of the grate, to the point where they finally quit the boiler by the exterior flue. The part of the lower arch of the boiler, exposed to the action of heat, is 130 square feet, and that of the two return-flues is 157 square feet; so that when the combustion was conducted by allowing the products to make their exit Surfaces. through the lower passage, or after passing twice the length of the boiler, the heated surface was 287 square feet. The boiler-surface exposed in the exterior flue, or second circuit, is 90.5 feet ; making the entire-surface, when the products traversed four times the length of the boiler, 377.5 square feet. The grate being 5 feet long, and 8 feet 3 inches wide, when Grate.

rrangements.

mount mnt of water orated This notive by the r trial a that engine s the ightly omical

which ımber te, 62 ng 81

The 186, 28

of the l and

vernluded bion. suam. the the Seche r, the

at its full dimensions, its area was 16.25 square feet; and the ratio of the grate surface to the heated surface, when the combustion was carried on through the lower damper, was 1:17.66; when through the upper damper, making the circuit 121 feet long, this ratio was 1:23.23.

"When the air-plate bridge was introduced, it covered 8 inches of the length of the grate, reducing its area to 14.07 square feet, and increasing the ratio of heated to grate surface to 14.07 = 26.83 to 1.

"During a few trials the grate was still farther reduced in area, by the introduction at the front end, next to the fire-doors, of a plate of iron 3 feet 3 inches long, 11⁴ inches wide, and one-fourth of an inch thick. This is termed the "coking-plate," and was used while burning some of the samples of bituminous coal, which were so fine that large portions were liable to pass through the grate. With this plate in place, and the airplate in its usual position, the size of the grate was reduced to 11.375 square feet, and the heated to the grate surface increased to $\frac{13.775}{1.375} = 33.18$ to 1.

"On one occasion, instead of contracting the area of the grate by means of the coking plate, it was diminished by placing a row of bricks flatwise along each side of the furnace, reducing the grate surface to 10.291 square feet, and the ratio of *heated* to grate surface to $\frac{10.751}{1.000} \pm 36.68$ to 1.

Depth of fire.

Air-plate bridge,

Coking-piate.

Grate-bars.

Capacity of boiler.

"The grate was, in general, about 9 inches at the front, and 10 inches at the back end, below the lower arch of the boiler. On one or two occasions, however, which are noted in the tables of experiments, it was varied a little from this distance; but as no advantage appeared to attend the change, it was restored to this, as the most convenient working distance for all the varieties of fuel employed.

"The grate-bars used were three-fourths of an inch thick, and the spaces between them half an inch wide. They were supported at the centre, as well as at each end, by a cast-iron bar $2\frac{1}{2}$ inches thick, and 4 inches deep. Hence, when the grate was at its full size, the total amount of air passages through the grate was nearly $5\frac{1}{2}$ square feet.

"The interior capacity of the boiler was such as to contain, when filled to the centre of the gauge-tube, or *normal* level of the experiments, with water of 66° temperature, 12,795 lbs. This is the result of an experiment made after clearing out and wiping dry the interior of the boiler, and refilling it through the measuring-cistern. Of this quantity, 403 pounds were then withdrawn, leaving 12,302 pounds, filling the boiler to within 1.1 inch of the normal level. On subsequently heating this to 230°, the water in the gauge, after taking all due precaution to withdraw the cold water from the glass tube, and filling it with that which was hot, stood once more at the normal level. Hence the apparent expansion of water in iron, by an addition of 164 degrees of heat, is equivalent to $f_{1,3,5,4} = 0.0407$, or a little more than one twenty-fifth part of its bulk at 66 ."*

• Report on American Coals, pp. 12-13.

The of cooccup result the or and w Un "For Alleg

In many The r someting faces of ignitic constitution of from s the ter render forming

Bitum La This

part o inclined matter genera tures a and fin article

• Clas neighbo

The details of supply of water, gauges and discussions of the method Other details of conducting the experiments, though of very great scientific interest, occupy too much space to be given here. I shall therefore proceed to the results of the experiments, using as nearly as possible the arrangement of the original report. All the facts which follow, are taken from Johnson, and where advisable, his report is quoted verbatim.

Under Class IV, (p. 452) of the Report, Professor Johnson includes : Classification of Pictou coals. " Foreign bituminous coals, and those of similar constitution West of the Alleghany Mountains." Among the foreign coals, he includes :----

- 1. Picton, (purchased in New York.)
- 2. Sydney.
- 3. Pictou, (Cunard's.)
- 4. Liverpool.
- 5. Newcastle.
- 6. Scotch.

Johnson's Class

In description of the general characters of these coals, he says :--- "In many respects this class of coals bears a strong analogy to the preceding.* The ratio of the fixed to the volatile combustible matter is, however, General charsomething less. The exterior presents often a resinous lustre. The surfaces of deposition are easily developed by fracture. Great facility of ignition and a high degree of activity in the combustion of their volatile constituents, are also general properties of this class. Their high proportion of volatile combustible matter renders these coals, when nearly free from sulphur, eminently suitable for the production of illuminating gas ; and the tendency of their cokes, with few exceptions, to intumesce strongly, renders them, in common with the preceding class, highly serviceable for forming large hollow fires for smithing purposes."

(Copy.)

No. 1.

Bituminous coal from Picton, Neva Scotia, procured from Messre. Laing & Randolph, in New 1 .:, for comparative experiments.

This coal has a glimmering lustre, or a dull aspect, according to the Trial of the part observed. The surfaces of deposition are, in some specimens, New York. inclined at an angle of 83° to the main partings; thin scales of earthy matter are occasionally found in the joints, or vertical seams; but, in general, little impurity is observable on the exterior. Conchoidal fractures are of unfrequent occurrence. The coal was of average size, lumps and fine being intermixed in due proportion, to constitute a merchantable article for ordinary use in smith's fires, and for domestic purposes. The

· Class III. Bituminous coking coals from the eastern coal-fields of Virginia in the neighbourhood of Richmond. (Report, pp. 308-541.)

io of the rried on damper,

es of the creasing

, by the iron 3 k. This e of the ons were the air-5 square 8 to 1. y means flatwise l square 1.

0 inches or two , it was) attend working

e spaces ntre, as es deep. assages

en filled ts, with eriment ler, and pounds , within 0°, the the cold t, stood vater in 0.0407,

powder of this coal is of a dul brown colour, and its streak on a white earthern ground is of the same birt.

The specific gravity of one specimen (a) was 1.3546; that of another, (b) 1.2807: from the mean of which, the calculated weight per cubic foot is 82.35 pounds.

By 39 trials in the charge-box, the greatest weight of any one charge was 112.25 pounds, or 56.125 lbs. per cubic foot. The least weight was 97.5 lbs. per charge, or 48.75 lbs. per cubic foot; while the average of the whole was 58.548, or 0.6502 of the above calculated weight. The space for the stowage of one ton of the coal is 41.882 cubic feet.

The moisture in specimen a was 0.97; and that in b, 0.935 per cent.

The volatile matter, other than moisture, in a, was 27.51; the sulphur, 0.7689 per cent.

The volatile matter, other than moisture in b, 20.105.

Four incinerations of a, gave of ashes 2.38; and the same number of b, 2.65 per cent. Hence the composition is as follows, viz :—

Moisture		Specimen b. 0.935
Sulphur	0.769	(not tried.)
Other volatile matter	26.741	20.105
Earthy matter		2.650
Fixed carbon		76.310
	100.	100.
min 1-tile to fined combustible	1 . 2 5132	1 : 3,7955

The volatile to fixed combustible..... 1 : 2.5132 1 : 3.79

Two specimens of this sample of coal were assayed by Dr. King, and yielded, the one 36, and the other 33, per cent. of volatile matter, including moisture. These, combined with the above, give a mean of 29.63, which may probably be assumed as a pretty near approximation to the average yield of this ingredient.

By exposure for four days in the steam-drying apparatus, 28 pounds of this coal lost 0.71875 lbs. of moisture, or 2.567 per cent.

During the four trials of evaporative power, 4158.875 pounds were burned, and yielded 302.4 lbs. of ashes, (including those of 408.62 lbs. of pine wood,) 258.475 pounds of clinker, and 19.5 pounds of soot. The ashes lost by re-incineration 5.907, and the soot 65.42, per cent. of their weight.

Hence the absolutely incombustit ma ials are-

-				
	From the	ashes	284.540	pounds.
	44	cliuker	253.475	
		sout	6.743	44
		Total	544.758	"
	Deduct fo	or wood ashes	1.227	"
		Leaves	543.531	41

Analysis.

spe of ear I bus proo I easi able link the

of

ex

ma

SOL

cul lea

per fles that

Т

of f

four of st unbu

• E tions Johns

a white

another, er cubic

e charge sight was verage of ht. The

r cent. sulphur,

aber of b,

n b.

d.)

55 Xing, and including 38, which average

8 pounds

nds were 08.62 lbs. oot. The . of their

ls.

which is 13.389 per cent. of the coal burned.

By these data we may assign the following as the proximate constituents practical analy of this sample, viz. :--

Moisture, (from 28 lbs.)	2.567	per cent.
Other volatile matter, (mean of 4 specimens)	27.063	16
Earthy matter (from 4153.87 lbs.)	13.389	"
Fixed carbon	56.981	46
1	00.	

Volatlle to fixed combustible 1 : 2.1054

The above result in earthy matter, derived from a sample of two tons, exhibits a striking contrast with the analyses of single haud-specimens.

The clinker is of a dark reddish-' cown colour, in sheets of considerable clinker magnitude, somewhat porous; small shaly fragments are intermixed, and sometimes adhere to the vitrified masses. It weighed 43.12 pounds per cubic foot, and gained weight by calcination equal to 0.84 per cent., leaving the powder of a light brown, with its finer parts bright red.

The weight of the ashes, as they came from the furnace, was 38.56 lbs. per cubic foot; and the residue of their re-incineration had a colour nearly Asb. flesh-red, while that from the soot was reddish-groy—a shade lighter than that from the ashes.

The ashes from specimens a and b are of a purplish-red colour, with specks of white.

Tried with the oxide of lead, 20 grains of specimen a gave 544.8 grains of metalli lead, or 27.24 times its weight. Deducting moisture and earthy mate, this gives to one of combustible matter 28.184.

In a smith's fire for ordinary work, this coal afforded a rather dull combustion; made a good hollow fire; left a fair coke, not unusually hard; produced a large quantity of cinder, and gave a tolerably fair heat.

In the chain-shop, it gave a heavy flame; formed a coke too hard to be Trial for chain easily broken up, as the work requires; was rather hard and unmanageable, and left a large proportion of einder. Sixty pounds made but 11 links of a chain 13 inch in diameter; while several other coals, tried by the same workman on the same chain, were found adequate to the making of from 13 to 20 links, by the same weight of coal.

The ignition of this coal is easily effected. It took, on an average of four trials, only 0.937 hour, or 56‡ minutes, to bring the boiler to a state of steady action. In conformity with this fact, is that relative to the unburnt coke, which was, on an average, only 5.689 lbs. at each trial.*

00

[•] Here follow tables giving the details of all the experiments; from which the deductions in the table on the next iwo pages are taken. It is extracted *rerbatim* from Johnson's Report.

DEDUCTIONS FROM TABLES CLV, CLVI, CLVII.

Experiments on Pictou

C -

0

1

		Nature of the data furnished by the respective tables.	lst Trial. (Table CLV.)	2d Trisl. (Table CLVI.)
			August 30.	August 81.
Results of Trial	1	Total duration of the experiment, in hours	21.033	23.95
No. 1, Class IV.	2	Duration of steady action, in hours	6.333	6.333
	3	Area of grate, in square feet	14.07	14.07
	4	Area of heated surface of boiler, in square fiet	377.5	877.5
	5	Area of boiler exposed to direct radiation, in square feet.	18.75	18.75
	6	Number of charges of coal supplied to grate	9.0	10.0
	7	Total weight of coal supplied to grate, in pounds	978,50	1071.75
	8	Pounds of coal actually consumed	974.88	1069.012
	9	Pounds of coal withdrawn and separated after trial	3.62	2.138
	10	Mean weight, in pounds, of one cubic foot of coal	54.301	53.5875
	11	Pounds of cosl supplied per hour, during steady action.	120.77	119 69
	12	Pounds of coal per square foot of grate surface, per hour.	8.583	8.506
	13	Total waste, ashes and clinker, from 100 pounds of coal.	13.714	
	14	Pounds of clinker alone, from 100 pounds of coal	6.6911	12.984 6.2139
	15	Ratio of clinker to the total waste, per cent	48.788	48.0095
	16	Total pounds of water supplied to the boiler	7759.0	8340.0
	17	Mean temperature of water, in degrees Fahrenheit	82°.8	830.0
	18	Pounds of water supplied at the end of experiment, to restore level	782.0	
	19	Deduction for temperature of water supplied at the end	104.0	550.0
		of experiment, in pounds	99.0	co 0
	20	Pounds of water evaporated p. bour, during stendy action	882.36	69.0
	21	Cubic feet of water per hour, during stendy action	14.12	908.88
	22	Pounds of water per square foot of heated surface per	19.14	14.54
	23	hour, by one calculation Pounds of water per square foot, by a mean of several	2.337	2.407
	24	observations	2.347	2.397
	25	finni result	7.858	7.783
	40	Water evaporated by 1 of coal, from initial temp. (b) during steady action		
	26	Pounds of fuel evaporating one cubic foot of water	7.301	7.5936
	27	Mean temperature of air entering below ash-pit, during	7.9537	8.0823
		steady pressure	920.59	920.31
	28	Mean temp, of wet-bulb thermo., during steady pressure	790.08	80°.69
	29	Mean temperature of air, on arriving at the grate	2540.92	259°.125
	30	Mean temp. of gases, when arriving at the chimney	3010.25	3340.6
	31	Menn temperature of steam in the boller	2290.54	2299.5
	32	Mean temperature of attached thermometer	84°.88	80.94
	33	Mean beight of barometer, in inches	30.161	30,079
	34	Mean number of volumes of air in manometer	5.225	5.210
	35	Mean height of mercury in manometer, in atmospheres.	0.5342	0.5366
	36	Mean height of water in syphon draught-gauge. in inches	0.2907	0.3077
	37	Mean t-mperature of dew-point, by calculation	750.9	770.525
	38	Mean gala of temp. by the air, before reaching grate	162° 61	166°.535
	89 40	Mean difference between steam and escaping gases Water to 1 of coal, corrected for temperature of water	710.71	105°.1
	-	in clatern	7.8258	7.7013
	41	Water to 1 of coal, from 212°, corrected for temperature of water in cistern	P 9070	9 0010
	42	Pounds of water, from 212°, to 1 cubic foot of coal	8.8059 478.74	8.6658
	43	Water, from 212°, to 1 pound of combustible matter of	410.14	464.38
		the fuel	10.2055	9.9532
	44	Mean pressure, in atmospheres, above a vacuum	1.4213	1,4288
	45	Mean pressure, in pounds p. sq. inch, above atmosphere	6.2219	6.3324
	40	Condition of the air-plates, at the furnace-bridge	Open.	Closed.
	47	Inches opening of damper, (U. upper)	U. 8	U. 8.

OLVIII, OF JOHNSON'S REPORT, PAGES 456-463.

coal (from New York.)

CLVII.

d Tris1. ble CLVI.) agust 81. 23.95

23.95 6.333 14.07 877.5 18.75 10.0 071.75

071.75 069.612 2.188 53.5875 119 69 8.506 12.934 6.2139 48.0695 340.0 339.0

33°.0 69.0 08.88 14.54 2.407 2.397 7.783 7.5936 8.0823 30°.69 30°.69 30°.69 30°.5

29°.5 86.94 30.079 5.210 0.5366 0.3077 7°.525 36°.535 95°.1

7.7013 8.6658 84.38

9.9532 1.4288 8.3324 Nosed. J. 8.

.

\$

•

on Pictou

3rd Triai. Table CLVII.)	4th Trial. (Table CLVIII.)	Averages.	Remarks.
September 1.	September 2.		
23.05	23.05		
10.00	7.083		
14.07	14.07		
377.5	377.5		
18.75	18.75		
11.0	9.0		
1179.5	947.0		
1166.61	942.89		
12.89	4.11	5.6895	
53.614	52.611	53.5434	
96.9	104.01		
6.887	7 392	110.342	
13, 195	13.842	7.842	
5.2321	6.3657	6.1257	
39.651	46.658	45.7916	
8743.0	6661.0	40.1910	
840.1	820.7		
575.0	547.0		
72.0	69.0		
721.9	684.59	799.432	
11.55	10.953	12.7908	
1.912	1.813	2.1172	
1.893	1.794		
7.432	7.009	7.508	With damper drawn 8 inches, the first tria
7.449			Kave, with a clean surface of boiles and
8.4096	6.5802	7.231	uues, and the air-plate open. 7.858 of wate
0.4080	8.9171	8.3407	I U I UI COAL: the second with the same
899.8	000 00		plate closed, and surfaces with one day' impurity on the flues, 7.733, or 1.6 pe
790.21	909.33		Impurity on the flues, 7.733, or 1.6 pe
2829.05	78°.87 278°.8		cent. less.
315°.42	3060.71	2889.724	
2310.0	2280.8	3089.702	
85°.71	830.0		
30.080	30.104		
5.227	5.247		
0.5343	0.5323		
0.2845	0.2443	0.2818	
75°.53	759.7	0.2018	
1910.72	1899.0	1779.466	
85°.33	770.77	849.69	
7.4009	6.9803	7.4771	
0.0005			
8.3207	7.8545	8.4117	
446.10	413.23	450.612	
9.5855	9.0953	9.7099	In the fourth trial, the decided inferiority of
1.4219	1.4122	1.421	effect to the preceding is probably to be as-
6.231	6.0876	6.2182	cribed to the coating of scot upon the flues
Open.	Closed.		and the want of sufficient draught to burn
U. 4.	U. 4.		completely the products of combustion.

161

.

q

(Copy.)

No. 3.

Bituminous coal from Pictou, Nova Scotia, sent by Mr. Cunard, agent of the General Mining Association of London.

frial of sample from agents.

Analysis,

The coal of this sample is, in every external character, entirely similar to that from the same mining district obtained from New York. The specific gravity of one specimen (a) was 1.3155; that of another, (b,) 1.3852. The mean of these makes the weight of the cubic foot in the solid state 82.835 pounds. The actual weight, determined by 20 trials in the chargebox, is for the least 45.5, for the greatest $52 \cdot 125$, and for the average 49.25 pounds per cubic foot, or 0.5945 of the calculated weight. Hence the space to receive one ton is 45.482 cubic feet.

The moisture expelled by thoroughly drying specimen b was 1.079.

The coking of a caused a loss, including moisture, of 26.413 per cent. The process having been conducted very slowly, the powder did not become agglutinated; but another portion of the same powder suddenly exposed to a bright red heat, became converted into a well-formed mass. Of specimen b, a portion coked so slowly, and at so low a heat, that the gas did not take fire, exhibited a loss of 27.1 per cent. Another portion of the same powder, coked rapidly, so as to become completely coalescent, lost 29.34 per cent.

The earthy matter in a was 10.09, in b 11.404 per cent. Hence the proximate constituents of these two specimens are—

Spectmen a.		Specimen b.	
Moisture (not separately deter	mined)	1.079	
Volatile matter 26.413	other than { moisture }	26.021 by slow coking.)	
Earthy matter 10.090	,	11.404	
Fixed carbon 63.497		61.496	
100.		100.	
		*	
Volatile to fixed combustible 1:2.404		1:2.3633	

The moisture expelled from 28 lbs., dried in the steaming-apparatus, amounted to 0.7812 per cent. The volatile matter, including moisture, from the mean of the two specimens above given, is 26.756.

During the two experiments on evaporation, there were burned 1962.5 pounds of this coal, and the—

Weight of ashes withdrawn was	116.00 lbs.
of clinker	121.75 "
of soot	8.75 44

inci for the

١ ligh soot fron 1 por the V met 0.8 26.0 F acco saril inst the iden be fe Т tion the ; seco long clink to re

The ashes lost 0.04077 of their weight, and the soot 0.60144, by reincineration. Reducing the weights of these two, and deducting 1.029 lbs., for the ashes of 355.25 lbs. of pine wood, we have left 245. 481 lbs., for the total waste from the above weight of coal, or 12.508 per cent.

From these data it would seem that the coal is composed of-

Moisture, (from 28 lbs.)	-	0.781
Other volatile matter, (from two specimens)	-	25.975
Earthy matter (from 1962.5 lbs.) -	-	12.5085
Fixed carbon, (calculated by difference)	-	60.735
		100.

Practical ana-

Volatile to fixed combustible 1: 2.5929. The ashes weighed 39.01 lbs. per cubic foot. The clinker " 38.00 " " The soot " 3.82 " "

When re-incinerated or calcined, the clinker became of a dark drab or clinker. light brown colour, the ashes of a light reddish-gray, and the residue of the soot a light drab colour. The ashes from analysis of a were pure white; from b, dirty white.

The clinker, as it came from the furnace, was black, vitreous, and porous, in masses tolerably friable, and not apparently prone to adhere to the grate. Much shaly matter attaches itself to the vitrified portions.

With the oxide of lead, specimen b gave 23.355 times its weight in metallic lead. Deducting moisture and earthy matter, we have left 0.87517 of combustible; by which, dividing the above, we get $\frac{2}{3}$; $\frac{2}{3}$;

For the reason assigned in regard to the preceding sample which accompanied this, the trial in smith's forges and in open grates was necessarily dispensed with. This is the less to be regretted in the present instance, as the sample of Pictou coal already described has been tested in the forge; and as the action of the two samples is in other respects almost identical, there is no reason to doubt that in this particular also they would be found to coincide.

The mean time required to bring the boiler to a steady rate of evaporation was 0.85 hour, or 51 minutes. The weight of coke left unburnt on the grate was very small, being on the first trial, 5 pounds, and on the second 2.5. The combustion commenced promptly, and the flame was long, and accompanied by considerable smoke. The large amount of clinker (more than 50 per cent. of the total waste) rendered it necessary to remove the heavier masses within a few heurs after the fire was kindled.

agent of

imilar to e specific 1.3352. olid state e chargeaverage Hence

.079.

per cent. did not suddenly ned mass. , that the portion of palescent.

Ience the

ing.)

pparatus, moisture.

d 1962.5

Ļ

DEDUCTIONS FROM TABLES CLXIII, CLXIV 78

Experim	ents o	ł
---------	--------	---

OF Pic

10

22 31

15 8

4

N 3. Ciae 17. 2 Duration of steady sciton, in hours. 5. 267 5. 3 A reas of grate, in square feet. 371.5 377.5 A reas of heated surface of builter, in square feet. 377.5 A reas of heated surface of builter, in square feet. 377.5 A reas of heated surface of builter, in square feet. 377.5 N mber of charges of coal supplied to grate, in pounds. 987.25 Pounds of coal actually consumed. 987.25 Pounds of coal actually consumed. 987.25 Pounds of coal actually consumed. 987.25 Pounds of coal supplied to grate, in pounds. 987.25 Pounds of coal supplied per hour, during steady action 149.212 12 Pounds of coal per square foot of grate surface, per hour 10.6 13 Total waste, ashes and clinker, from 100 pounds of coal. 5.655 16 Total pounds of water supplied at the end of experiment, to rearce level. 70.5 17 Mean temperature of water, in degrees Fhorehieti. 70.6 18 Pounds of water supplied at the end of experiment, to rearce reel. 270.0 20 Pounds of water per square feet, by a mean of several 2 200.0 21 Dounds of water per square feet, by a mean of several 2 200.0 22 Pounds of fuel erap		Nature of the data furnished by the respective tables	. 1st Trial. (Table CLXIII)	2d Trial. (Table CLXIV
N 3. Class IV. 2 Duration of steady action, in hours. 5. 367 5. 37.5 3 Area of grate, in square feet. 37.0 377.5 4 Area of heated surface of boller, in square feet. 377.5 377.5 5 Area of heated surface of boller, in square feet. 377.5 377.5 6 Number of charges of coal supplied to grate, in pounds. 987.25 977.7 7 Pounds of coal actually consumed. 987.25 977.7 9 Pounds of coal actually consumed. 987.25 977.7 10 Mean weight, in pounds, of one cubic foot of coal. 40.6125 48.8 11 Pounds of coal supplied to grate surface, per hour 10.6 9.015 11 Pounds of coal expanse from 100 pounds of coal. 5.655 6.6 12 Pounds of water supplied at the end of experiment, to row store supplied at the end of experiment, to row store supplied at the end of experiment, to pounds of water supplied at the end of experiment, to row store supplied at the end of experiment, to pounds of water per square feet, by a mean of several 20.0 11.22.86 936.6 12 Pounds of water per square feet, by a mean of several 20.0 11.22.86 936.6 12 Pounds of water per square feet, by a me			September 27.	September 28
N 3. Class IV. 2 Duration of steady action, in hours. 5. 367 5. 37.5 3 Area of grate, in square feet. 37.0 377.5 4 Area of heated surface of boller, in square feet. 377.5 377.5 5 Area of heated surface of boller, in square feet. 377.5 377.5 6 Number of charges of coal supplied to grate, in pounds. 987.25 977.7 7 Pounds of coal actually consumed. 987.25 977.7 9 Pounds of coal actually consumed. 987.25 977.7 10 Mean weight, in pounds, of one cubic foot of coal. 40.6125 48.8 11 Pounds of coal supplied to grate surface, per hour 10.6 9.015 11 Pounds of coal expanse from 100 pounds of coal. 5.655 6.6 12 Pounds of water supplied at the end of experiment, to row store supplied at the end of experiment, to row store supplied at the end of experiment, to pounds of water supplied at the end of experiment, to row store supplied at the end of experiment, to pounds of water per square feet, by a mean of several 20.0 11.22.86 936.6 12 Pounds of water per square feet, by a mean of several 20.0 11.22.86 936.6 12 Pounds of water per square feet, by a me	Bassits of Trial	Total duration of the experiment in house	25 083	24 383
3 Area of prate, in square fet	N 3. Class IV.			5.333
4 Area of heated surface of boiler, in square feet. 377.5 377.5 377.5 5 Area of hoiler exposed to direct radiation, in square feet. 18.75 18.75 6 Number of charges of coal supplied to grate. 10.0 10.0 7 Total weight of coal supplied to grate. 987.25 977.5 9 Pounds of coal netually consumed. 987.25 975.2 9 Pounds of coal supplied per hour, during steady action 149.212 127.6 10 Dennds of coal supplied per hour, during steady action 149.212 127.6 11 Pounds of coal supplied per hour, during steady action 149.212 127.6 11 Pounds of coal supplied per hour, during steady action 16.6 9.0 12 Pounds of water aupplied at the end of experiment, in pounds. 700.5 677.3 13 Pounds of water supplied at the end of experiment, in pounds. 700.5 677.3 14 Pounds of water per square foot of heated surface per there hour, during steady action. 1122.86 936.6 15 Deduction for temperature of water supplied at end of experiment, in pounds. 70.0 70.0 12 Pounds of water per				
5 Area of boilsr exposed to direct radiation, in square feet 18.75 18.75 6 Number of charges of coal supplied to grate				
6 Number of charges of coal supplied to grate. 992.25 977.7 7 Total weight of coal supplied to grate, in pounds 992.25 977.7 8 Pounds of coal supplied to grate, in pounds 987.25 977.7 9 Pounds of coal supplied per hour, during steady action 198.212 149.212 127.6 10 Mean weight, in pounds, of coal of coal 49.6125 488.8 11 Pounds of coal supplied per hour, during steady action 116.6 9.0 12 Pounds of coal supplied to the hoiler 49.341 62.9 13 Total mounds of water supplied at the end of experiment, to restore level. 70°.5 67°.3 14 Pounds of water per phour, during steady action 1122.86 936.6 14 Pounds of water per square foot of headed surface per hour, by ooe calculation. 17.96 14.9 12 Pounds of water per square foot of headed surface per hour, by ooe calculation. 7.6049 7.52 12 Pounds of water per square foot of headed surface per hour, by ooe calculation. 7.6049 7.522 7.522 12 Pounds of water per square foot of headed surface per hour, by ooe calculation. 7.6049 7.522<				
7 Total weight of coal supplied to grate, in pounds				
8 Pounds of coal actually consumed				
9Pounds of coal withdrawn and separated after trial Mean weight, in pounds, of one cubic foot of coal 49.61255.02.511Pounds of coal supplied per hour, during steady action 12126.612548.612Pounds of coal per square foot of grate surface, per hour 10.610.69.013Total waste, ashes and clinker, from 100 pounds of coal 49.34752.65.765514Pounds of water supplied to the holler restore level				
10Mean weight, in pounds, of one cubic foot of cal Pounds of cal supplied per hour, during steady action 10.649.612548.811Pounds of cal per square foot of grate surface, per hour 10.610.69.013Total waste, ashes and clinker, from 100 pounds of coal. Total waste, ashes and clinker, from 100 pounds of coal. 11.62127.614Pounds of clinker atone, from 100 pounds of coal. Total pounds of water supplied to the boiler restore level. restore level. restor		Dounds of coal actually consumed	. 901.20	
11Pounds of coal supplied per hour, during steady action Pounds of coal per square foot of grate surface, per hour 10, 6149, 212 9, 10, 6127, 612Pounds of coal per square foot of grate surface, per hour 1310, 69, 013Total waste, ashes and clinker, from 100 pounds of coal entroper the supplied to the boiler restore level.49, 347 7545, 07204, 013Pounds of water supplied at the end of experiment, to restore level.70°, 567°, 314Pounds of water supplied at the end of experiment, to restore level.37, 057, 015Pounds of water per square foot of heated surface per hour, by one calculation.112, 286 122, 2869366, 614Pounds of water per square feet, by a mean of several observations.2, 974 2, 9742, 4424Water evaporated by 1 of coal, from initial temp. (b) during steady action final result.7, 6049 7, 522 7, 27, 522 7, 225Mean temperature of air entering below sath-pit, during steady pressure.55°, 055°, 629Mean temperature of air entering below sath-pit, during steady pressure.55°, 0300, 230°, 030Mean temperature of air entering below sath-pit, during steady pressure of air entering below sath-pit, during steady pressure.50, 64°, 55°, 630Mean temperature of air entering below sath-pit, during steady pressure.50, 646 650°, 030Mean temperature of air entering below sath-pit, during steady pressure of air, on arriving at the grate.209°, 15 230°, 030Mean				
12Pounds of coal per square foot of grate surface, per hour Total waste, ashes and clinker, from 100 pounds of coal 11.6210.69.0013Total waste, ashes and clinker, from 100 pounds of coal to pounds of coal to all pounds of water supplied to the holler traction of water supplied to the holler traction of water supplied at the end of experiment, to restore level to maker exponated p. hour, during steady action to pounds of water per hour, during steady action to pounds of water per square foot of heated surface per hour, by one calculation to shervations.37.057.020Pounds of water per square feet, by a mean of several observations.7.60497.321Water evaporated by 1 of coal, from initial temp. (a) during steady action7.60497.322Pounds of water per square feet, by a mean of several observations.7.5027.523Water evaporated by 1 of coal, from initial temp. (b) during atendy action7.5227.324Water evaporated by 1 of coal, from initial temp. (b) during atendy action7.5227.325Water evaporated by 1 of coal, from initial temp. (b) during atendy action55°.0855°.0825Mean temperature of air entering below sab-pit, during steady pressure.55°.0855°.0826Mean temperature of sit, on arriving at the grate.30.148302.430Mean temperature of air antering manometer.50.2465.031Mean temperature of air antering below ash-pit, during steady pressure.550.0855°.0832Mean temperature of air antering below30.				
13Total waste, ashes and clinker, from 100 pounds of coal.11.6212.514Pounds of clinker to the total waste, per cont.5.76556.615Ratio of clinker to the total waste, per cont.4.8.34752.916Total pounds of water supplied at the onlo of experiment, to restore level.70.567.319Deduction for temperature of water supplied at end of experiment, in pounds.270.0406.010Deduction for temperature of water supplied at end of experiment, in pounds.37.057.020Pounds of water per square foot of heated surface per hour, by one calculation.37.057.021Cubic feet of water per square foot of heated surface per hour, by one calculation.2.9742.422Water exaporated by 1 of conl, from initial temp. (a) final result.7.60497.523Water exaporated by 1 of conl, from initial temp. (b) during atedy action7.5227.526Pounds of fuel exaporating one cubic foot of water.55°.0855°.0829Mean temperature of air entering below sah-pit, during steady pressure.64°.1564°.1530Mean temperature of air, on arriving at the chinney.30.14830.148310.030.14830.14830.14830.1483210.02329.02329.02329.02329.03210.02329.15239.130.14830.14830.14830.14830.14830.148311.623Mean temperature of attached thermometer.5024650.0 </td <td></td> <td></td> <td></td> <td></td>				
14Pounds of clinker nione, from 100 pounds of coal5.76556.615Ratio of clinker to the total waste, per cent49.34752.916Total pounds of water supplied at the holler70°.567°.317Mean temperature of water, in degrees Fabrenheit70°.567°.318Pounds of water supplied at the end of experiment, to restore level270.0408.019Deduction for temperature of water supplied at end of experiment, in pounds				9.072
15Ratio of clinker to the total waste, per cent49.34752.916Total pounds of water supplied to the boiler				
16Total pounds of water supplied to the boiler7545.07204.017Mean temperature of water, in degrees Fahrenheit.70°.567°.318Pounds of water supplied at the end of experiment, to restore level.270.0406.019Deduction for temperature of water supplied at end of experiment, in pounds.270.0406.020Pounds of water eraporated p. hour, during steady action.1122.86936.621Cubic feet of water per square foot of heated surface per hour, by one calculation.2.9742.423Pounds of water per square feet, by a mean of several observations.2.9882.424Water eraporated by 1 of coal, from initial temp. (h) final result.7.60497.52225Water eraporated by 1 of coal, from initial temp. (b) during steady pressure.7.5227.52226Pounds of wet-bulb thermometer, during steady pressure.55°.0655°.527Mean temperature of air on arriving at the grate.209°.15232°.128Mean temperature of air, on arriving at the grate.30.14630.229Mean temperature of stached thermometer.30.14630.24631Mean temperature of attached thermometer.30.14630.232Mean temperature of attached thermometer.30.14630.231Mean temperature of attached thermometer.30.14630.232Mean temperature of attached thermometer.30.14630.233Mean temperature of attached thermometer.30.14630.2				6.6199
17Mean temperature of water, in degrees F.brenheit				1
18Pounds of water supplied at the end of experiment, to restore level.270.0408.019Deduction for temperature of water supplied at end of experiment, in pounds.37.057.020Pounds of water vaporated p. hour, during steady action 1122.86336.621Cubic feet of water per hour, during steady action 1122.8611.22.8622Pounds of water per square foot of heated surface per hour, by one ealculation.1.10.023Pounds of water per square feet, by a mean of several observations.2.9742.424Water evaporated by 1 of coal, from initial temp. (a) final result.7.60497.325Water evaporated by 1 of coal, from initial temp. (b) during steady pressure.7.5227.326Pounds of fiel evaporating one cubic foot of water.8.21748.527Mean temperature of air entering below ash-pit, during steady pressure.64°.1564°.528Mean temperature of air, on arriving at the grate.209°.15233°.130Mean temperature of stateched thermometer.30.14630.24631Mean temperature of stateched thermometer.30.14630.24633Mean temperature of aux phond raught-gauge, in inches30.14630.14634Mean height of water in synhon draught-gauge, in inches30.14630.14635Mean height of water in synhon draught-gauge, in inches30.14630.14636Mean height of water in synhon draught-gauge, in inches30.14630.14636Mean height of				
19Deduction for temperature of water supplied at eud of experiment, in pounds		8 Pounds of water supplied at the end of experiment, t	lo	
20Pounds of water evaporated p. hour, during steady action. Uubic feet of water per hour, during steady action. 17.901122.86936.621Pounds of water per hour, during steady action. theated surface per hour, by one calculation. observations.17.9014.923Pounds of water per square foot of heated surface per hour, by one calculation. observations.2.9742.424Pounds of water per square feet, by a mean of several observations.2.9742.425Water evaporated by 1 of coal, from initial temp. (b) during atendy action7.00497.326Pounds of fuel evaporating one cubic foot of water. bean temp: of wet-bulb thermometer, during steady pressure.8.21748.649.328Mean temp: of wet-bulb thermometer, during steady pressure.55°.0855°.0855°.0829Mean temp: of gases, when arriving at the grate. 30.418231°.0232°.031Mean temp: of stached thermometer.30.14830.2434Mean temp of of tached the during transpheres.55465535Mean beight of barometer, in atmospheres.55465536Mean beight of water in splion draught-gaage, in inches324155°.6835Mean beight of water in splion draught-gaages.67°.66107°.636Mean beight of water in splion draught-gaages.67°.66107°.637Mean temperature of attached thermometer.62°.155566556636Mean temperature of steam in the solor.67°.66107°.637		9 Deduction for temperature of water supplied at end	of	
21Gubic feet of water per hour, during steady action17.9614.922Pounds of water per square foot of heated surface per hour, by once calculation17.9614.923Pounds of water per square feet, by a mean of several observations2.9742.424Water evaporated by 1 of coal, from initial temp. (a) fual result7.60497.325Water evaporated by 1 of coal, from initial temp. (b) during atendy action				
22 Pounds of water per square foot of heated surface per hour, by one calculation. 2.974 2.4 23 Pounds of water per square feet, by a mean of several observations. 2.988 2.4 24 Water evaporated by 1 of coal, from initial temp. (n) fusl result. 7.6049 7.5 25 Water evaporated by 1 of coal, from initial temp. (b) during atendy action 7.6049 7.5 25 Pounds of fuel evaporating one cubic foot of water 8.2174 8.5 26 Pounds of fuel evaporating one cubic foot of water 8.2174 8.5 27 Mean temperature of all entering below ssh-pit, during steady pressure 55°.08 55°.5 29 Mean temp. of wet-bulb thermometer, during steady pressure 209°.15 232°.1 30 Mean temperature of all, on arriving at the grate 209°.15 232°.1 31 Mean temperature of attached thermometer. 30.148 30.2 31 Mean temperature of attached thermometer. 50.246 5.0 32 Mean temperature of attached thermometer. 50.246 5.0 33 Mean temperature of attached thermometer. 5.0246 5.0 34 Mean tengbt of marouter in suphon				
23Pounds of water per square feet, by a mean of several observations.2.9882.424Water vaporated by 1 of coal, from initial temp. (a) fual result.7.60497.325Water vaporated by 1 of coal, from initial temp. (b) during atendy action7.5227.326Pounds of fuel evaporating one cubic foot of water steady pressure.8.21748.527Mean temperature of air entering below ash-pit, during steady pressure.64°.1564°.1528Mean temperature of air, on arriving at the grate.209°.15233°.030Mean temperature of statached thermometer, during steady pressure.55°.0855°.0831Mean temperature of statached thermometer.210.0232°.032Mean temperature of statached thermometer.30.14630.2434Mean height of mercury in manometer, in atmospheres.5546504635Mean height of water in syphon draught-gauge, in inehes3241324136Mean temperature of atta, before reaching grats.67°.66107°.636Mean temperature of a stem and escaping grass.67°.667.58647.586436Mean gin of temp. by the air, before reaching grats.67°.66107°.637Water to 1 of coal, corrected for temp, of water in cistern of water in eistern.7.58647.586438Water to 1 of coal, from 212°, to one cubic foot of coal.427.9407.539Water, from 212°, to one cubic foot of coal.427.9407.540Water, from 212°, to		2 Pounds of water per square foot of heated surface p	er	
24 Water evaporated by 1 of coal, from initial temp. (n) final result. 7.6049 7.3 25 Water evaporated by 1 of coal, from initial temp. (b) during steady action 7.522 7.3 26 Pounds of fuel evaporating one cubic foot of water 8.2174 8.5 26 Mean temperature of air entering below sah-pit, during steady pressure 64°.15 64°.5 27 Mean temperature of air, on arriving at the grate 209°.15 233°.1 28 Mean temperature of steam in the boiler 209°.15 233°.0 30 Mean temperature of steam in the boiler 201°.0 232°.0 31 Mean temperature of steam in the boiler 30.46 30.2 34 Mean number of volumes of air in manometer, in antospheres. .5546 55 35 Mean beight of mercury in manometer, in atmospheres. .5546 55 36 Mean beight of water in syphon draught-gauge, in inhes .2324 .2346 37 Mean temperature of dpoint, by calculation .46°.78 48°.4 36 Mean beight of water in applon draught-gauge, in inhes .2324 .2346 .5546 38 Mean tempere steat and ecaping grates		3 Pounds of water per square feet, by a mean of sever	al	2.481
25 Water evaporated by 1 of coal, from initial temp. (b) during atendy action 7.522 7.5 26 Pounds of fuel evaporating one cubic foot of water 8.2174 8.5 27 Mean temperature of air entering below sub-pit, during steady pressure 64°.15 64°.2 28 Mean temperature of air entering below sub-pit, during steady pressure 64°.15 64°.2 29 Mean temp. of wet-bulb thermometer, during steady pressure 55°.08 55°.08 29 Mean temperature of air, on arriving at the grate 290°.15 233°.1 30 Mean temperature of attached thermometer 290°.15 232°.0 31 Mean temperature of statached thermometer 30.148 30.24 31 Mean temperature of attached thermometer 50.246 5.0246 32 Mean height of mercury in manometer, in atmospheres. .5546 .5241 33 Mean tengerature of d-would they calculation		4 Water evaporated by 1 of coal, from initial temp. (a)	2.498
26Pounds of fuel evaporating one cubic foot of water Mean temperature of all entering below ssh-pit, during steady pressure		5 Water evaporated by 1 of coal, from initial temp. (1	b)	7.328
27Mean temperature of air entering below ash-pit, during steady pressure				7.338
steady pressure				8.529
pressure55°.0855°.0855°.0855°.0855°.08233°.130Mean temperature of air, on arriving at the grine209°.15233°.130Mean temperature of gases, when arriving at the chinney.209°.15233°.131Mean temperature of stached thermometer.231°.0232°.132Mean height of barometer, in inches62°.11559°.633Mean height of barometer, in inches5.02465.034Mean height of mercury in manometer, in atmospheres.5.52465.035Mean height of water in syphon draught-gauge, in inches.3241.536Mean height of water in syphon draught-gauge, in inches.3241.537Mean temperature of d-w-point, by calculation.46°.7848°.038Mean difference between steam and escaping gases145°.0168°.640Water to 1 of coal, corrected for temp, of water in cistern7.58647.341Water to 1 of coal, for 212°, corrected for temperature of water in cistern8.62498.542Pounds of water, from 212°, to one cubic foot of coal.427.9407.543Water, from 212°, to one cubic foot of coal.427.9407.543Water, from 212°, to one cubic foot of coal.427.9407.5		steady pressure	. 64°.15	649.33
30Mean temp. of gases, when arriving at the chinney295°.0330°.031Mean temperature of steam in the boiler		pressure		550.8
31 Mean temperature of steam in the boiler				
32 Mean temperature of attached thermometer. 62°.115 59°.6 33 Mean temperature of attached thermometer. 30.148 30.2 34 Mean number of volumes of air in manometer. 5.0246 5.02 35 Mean height of mercury in manometer, in atmospheres. .50246 5.02 36 Mean height of mercury in manometer, in atmospheres. .5046 .50 36 Mean height of mercury in manometer, in atmospheres. .546 .50 37 Mean temperature of d-w-point, hy calculation. .46°.78 .48°.6 38 Mean gin of temp. by the air, before reaching grats. .67°.66 .107°.6 39 Mean difference between steam and escaping gases. .67°.66 .107°.6 40 Water to 1 of coal, corrected for temp, of water in cistern 7.5864 7.5 41 Water, from 212°, to one cubic foot of coal. 427.9 407.5 42 Pounds of water, from 212°, to one cubic foot of coal. 427.9 407.5 43 Water, from 212°, to one pound of combustible matter 9.7589 9.75				
33 Mean height of barometer, in inches				
34 Mean number of volumes of air in manometer, 5.0246 5.0 35 Mean height of mercury in manometer, in atmospheres. .5546 .5 36 Mean height of mercury in manometer, in atmospheres. .5546 .5 36 Mean height of water in syphon draught-gauge, in inches. .3241 .3 37 Mean temperature of d-w-point, by calculation				
85 Mean beight of mercury in manometer, in atmospheres. .5546 36 Mean beight of water in sphon draught-gauge, in inches .3241 37 Mean temperature of d-w-point, by calculation				30.249
36 Mean height of water in syphon draught-gauge, in inches .3241 37 Mean temperature of d-w-point, by calculation				5.004
37 Mean temperature of d-w-point, by calculation				.5572
28 Mean gain of temp. by the air, before reaching grats 145°.0 168°.5 39 Mean difference between steam and escaping gases 67°.66 107°.0 40 Water to 1 of coal, corrected for temp, of water in cistern 7.5864 7.5 41 Water to 1 of coal, for 212°, corrected for temperature of water in eistern				.3520
39 Mean difference between steam and escaping gases 67°.66 107°.6 40 Water to 1 of coal, corrected for temp, of water in cistern 7.5864 7.5 41 Water to 1 of coal, for 212°, corrected for temperature of water in cistern 8.6249 8.5 42 Pounds of water, from 212°, to one cubic foot of coal. 427.9 407.5 43 Water, from 212°, to one pound of combustible matter of the fuel 9.7589 9.5				
40 Water to 1 of coal, corrected for temp, of water in cistern 7.5864 7.5 41 Water to 1 of coal, from 212°, corrected for temperature 8.6249 8.5 42 Pounds of water, from 212°, to one cubic foot of coal. 427.9 407.5 43 Water, from 212°, to one cubic foot of coal. 427.9 407.5 43 Water, from 212°, to one pound of combustible matter 9.7589 9.7				
41Water to 1 of coal, from 212°, corrected for temperature of water in eistern.8.624942Pounds of water, from 212°, to one cubic foot of coal.427.943Water, from 212°, to one pound of combustible matter of the fuel.9.7589		9 Mean difference between steam and escaping gases	670.66	
42 Pounds of water, from 212°, to one cubic foot of ceal 427.9 407.5 43 Water, from 212°, to one pound of combustible matter of the fuel		Water to 1 of coal, from 212°, corrected for temperatu	re	7.3148
43 Water, from 212°, to one pound of combustible matter of the fuel				8.3446
of the fuel				407.94
		13 Water, from 212°, to one pound of combustible matt	er 9.7589	9.5373
				1.4408
				6.5104
46 Condition of the air-plates at the furnace-bridge Closed. Oper		6 Condition of the air-plates at the furnace-bridge	. Closed.	Open. U. 8.

OF JOHNSON'S REPORT, PAGES 478-481. Pictou (N. S.) coal, (Cunard, agent.)

II, CLXIV

periments on 2d Trial. able CLXIV.) ptember 28. 24 383 5.333 14.07 377.5 18.75 10.0 975.25 2.5 48.8875 127.648

9.072 12.505 6.6199 52.935 7204.0 670.3 406.0 57.0 936.68 14.987 2.481 2.498 7.328 7.338 8.529 649.33 55°.8 2330.13 330°.0 2320.0 590.67 30.249 5.004 .5572 .3525 48°.63 168°.8 107°.06 7.3148 8.3446 407.94 9.5373 1.4408 6.5104 Open. U. 8.

Averages.	Remarks.
ø	
$\begin{array}{r} 3.75\\ 49.25\\ 138.43\\ 9.836\\ 12.0625\\ 6.1927\\ 51.141\end{array}$	In a very close approach to total combustion, as well as in many other o its properties and modes of action, this sample manifests its affinity with the Pictou coal procured in New York.
1029.77 16.4735 2.7275	The rate of evaporation with air-plate open is 165 per cent. less rapid than with the plate closed.
7.4664 7.43 8.3732	
221°.14 312°.5	With the air-plate open, as in the second trial, the gases going to the cblmney had a temperature 35° higher than with the same plate closed, as in the first experiment. The considerable coating of soot on the flues may have helped to keep the gases at their high temperature, and to diminish the evaporative effect, as seen in lines 41 and 43.
.3383 156°.9 87°.33 7.4506 8.4848 417.92 9.6481 1.4398 6.4962	The second trial had the advantage of a stronger draught than the first.

.

165

Ť

DRUMMOND COAL ON QUEBEC STEAMERS.

Drummond coal on Quebec steamers.

No opportunity for making a steamer-trial of the Drummond coal offered during last season, but a few facts concerning the success with which it is used on the Quebec and Gulf Ports Steamship Company's steamers, "Secret," "City of Quebec," and "Gaspé," may not be out of place here. These steamers run from Quebec to Pictou, touching at Gaspé, Baie des Chaleurs, and several other points on the Gulf of St. Lawrence. The following information was obtained through Mr. A. P. Ross, of Pictou, agent Q. and G. P. SS. Co., (to whom my thanks are due for his interest in this matter,) by sending blank forms to the engineers of the different steamers, including questions and suggestions, which forms, being filled up with the requested information, were returned to me. Without including the questions, or adhering to the words of the original blanks, a general abstract will be given of their contents.

STEAMSHIP "SECRET."

Form filled up and signed by Thomas D. Finegan, engineer.

SS. "Secret."

Steamship "Secret" is 622 tons register. Her engines are oscillating, two cylinders 50 inches diameter, 54-inch stroke. Two boilers; close bottom; return tubes. Working pressure of steam from 17 to 20 lbs.

This steamer has used Drummond coal about five months (Nov., 1869.) The quantity taken on board per trip is from 105 to 137 tons, and about 27 tons are used per day. In comparison with other coals, Mr. Finegan states :--- " I have found in practice, 20 tons of best Welsh coal, in evaporative power, are equal to 27 tons Intercolonial (Drummond) coal, and 27 tons Intercolonial coal equal to 30 tons Scotch. All things considered, I would rather have Intercolonial coal." His further statements indicate :----That if the opening between the grate-bars of the steamer-furnace are only from \$ to 1 inch apart, no slack is wasted by falling through the grate unconsumed; that the coal cakes but little on the grate; that but little clinker is formed, but that what there is, is in sheets of some thickness; and that compared with the English and Scotch coals as used on the steamer, this coal gives " considerably more" ash. In answer to the final question : "Is there anything else you can think of, either for or against the coal ?" Mr. Finegan states : " Intercolonial coal has given me good satisfaction, all things considered. I look upon it as good quality steamcoal. Leaving so large an amount of ash occasions much extra work, but this is more than compensated by the saving in grate-bars, which are no small item of expense, and they last much longer with this coal, than when Welsh (or many other) coals are used."

Fo collid Ocea Mon

STEAMSHIP "CITY OF QUEBEC."

Information received from Thomas Palaquie, engineer.

Steamship "City of Quebec" is 499 tons register. Engines oscillating, ss. "City o with two cylinders 57 inches diameter \times 56 inches stroke. Two boilers with eight fires. Working pressure of steam, 18 lbs.

The Drummond coal has been used on this steamer since 17th May, 1869, (Nov., 1869.) The quantity taken on per trip is about 130 tons, and with eight fires and running at full speed, about 36 tons are used per day.

The coal generally burns well, not falling to pieces when thrown on a hot fire, and not caking. It forms elinker in sheets, but this elinker does not stick to the bars, and the ash, which is white, is about twice the quantity produced by English or Scotch coal.

STEAMSHIP "GASPE."

Form filled up and signed by John Campbell, engineer.

The steamship "Gaspé" is of 231 tons register. She has oscillating S.S. "Gaspe, engines (two cylinders 32 inches diameter × 3 feet stroke), and one tubular boiler. When this information was furnished (Nov., 1869), the Drummond coal had been used but two trips on this steamer. The quantity of coal taken in per trip stands as follows:—At Quebee, 70 tons Seotch; at Pictou, from 63 to 65 tons Intercolonial (Drummond); the amount of the last burnt per day, equalling about 12 tons.

In comparison with other coals, Mr. Campbell states :----

"I find that Intercolonial coal lasts longer than Scotch; in proof of this: 4th trip from Quebec, 65 tons Scotch, 109 hours running time; 4th trip up, 58 tons "Intercolonial," 118 hours running time; 5th trip down, 62 tons Scotch, 98 hours. You will see that we ran 118 hours with 58 tons Intercolonial, against 65 tons Scotch coal in 109 hours."

Further statements indicate that no inconvenience is felt from the slack falling through the grate, when the bars are properly pitched; that the coal cakes on the grate when damp; that it forms whitish-brown clinker in sheets which does not adhere to the bars; and that it leaves a considerable quantity of yellowish-gray ach, which is "sometimes nearly black."

PICTOU COALS ON OCEAN STEAMERS.

For some months pact, coals from the Acadia-West and Drummond Trials on the collieries have been used on the large ocean-steamers of the Montreal Steamship. Ocean Steamship Company (Allan's line), on the homeward voyages from Montreal in summor and Portland in winter, to Liverpool and Glasgow.

mond coal uccess with Company's not be out ouching at Julf of St. Mr. A. P. ks are due e engineers hich forms, ted to methe original

oscillating, lers; close 20 lbs. ov., 1869.) , and about Ir. Finegan , in evaporoal, and 27 considered, indicate : ce are only the grate t but little thickness; sed on the to the final or against en me good lity steama work, but hich are no than when

The regular supply of coal has, I believe, been furnished by the Acadia colliery (Acadia steam-coal), though several thousand tons of Intercolonial (Drummond) coal have also been used. Through the kindness of Messrs. H. & A. Allan, I have been allowed to examine the reports of the engineers of a number of their steamers, concerning comparative trials of these coals (as supplied at Montreal and Portland), with the Welsh steam-coals supplied for the outward voyages, at Liverpool, and have permission to include the more important results of these trials in this Report. The general result appears to be satisfactory, except in one particular, viz. :--the large amount of ash produced; but the inconvenience felt from this cause is in most cases counterbalanced by the small amount of sulphur in the coals, the absence of adherent clinker, and the consequent preservation of grate-bars.

Daily consump-

168

Consumption, as compared with Welsh .- The record of comparative daily consumption of these and Welsh coals during some of the trials, is as follows :---

- 1. S.S. " Peruvian," (Report Jan., 1869.)
 - 63 tons 10 cwt. Acadia = 50 tons 10 cwt. Welsh = 57 tons 10 cwt. mixture of the two coals = 124:100:115.
- 2. S.S. "Nestorian," (Report 1st Feb., 1869.)

68 tons Intercolonial = 55 tons Welsh = 123:100.

- 3. S.S. "Hibernian," (Report 9th Feb., 1869.)
 - 62 tons Pictou (principally Intercolonial.) = 50 tons Welsh = 124:100.
- 4. S.S. "Nestorian," (Report 17th Feb., 1869.)
 - 69 tons Intercolonial = 59 tons Welsh, (pressure of steam being as 18:25.) This (taking steam-pressure into consideration,) = 162:100.
- 5. S.S. "Hibernian," (Report 1st March, 1869.)

 $58\frac{1}{2}$ tons mixed Acadia and Intercolonial = (estimated) 51 tons Welsh as received in Portland, or 48 tons as received in Liverpool = 121:106:100.

- 6. S.S. "North American," (Report has no date.) It states that 45 tons of Acadia coals are consumed per day, being same consumption as with Welsh, but pressure of steam is 4 or 5 lbs. less than with Welsh. If pressure of steam with Welsh = 25 lbs. (?). then ratio of Acadia and Welsh would = 118:100.
- 7. S.S. " Nestorian," (Report of 28th March, 1870.)

66 tons Acadia = 59 tons Welsh coal, steam-pressure being 221:25 lbs. This indicates the ratio of 122:1-00, taking steampressures into consideration.

A in his from fires the \$ clink other Inter this : softes that s it is p bable the fi 10 3q keepi plaine as is to cal Th ously bucke 18; 1Sm in the Nesto steam the fu arrang suppli from great • W

† Th

so disc

AVERAGE BATIOS OF DAILY CONSUMPTIONS, FROM ABOVE TRIALS.

1.	Welsh*	to Acadia	100.0 : 121.3
2.	66	" Intercolonial, including trial No. 4.†	100.0 ; 136.3
3.	- 4	" Intercolouial, rejecting trial No. 4	100.0 : 123,5
4.	**	" mixture, Welsh and Acadia	100.0 : 115.0
5.		" Acadia and Intercolonial	100.0 : 121.0
6.	u	" Welsh as delivered in Portland	

Ashes and Clinker .- Mr. Flett, chief engineer of the S.S. Peruvian, in his Report of June, 1869, says :-- " There is a large quantity of ashes from the Acadia coals, but little clinker, which enables us to clean the fires easily, as nothing sticks to the bars." Mr. Dick, chief engineer of the S.S. Hibernian, says :-- "The fires are easily cleaned, that is, the clinkers do not stick to the bars, neither do they burn the bars." The other engineers complain of more or less clinker from both Acadia and Intercolonial coal ; the Acadia, however, appears to give the least trouble in Ashandelloker. this respect. This is owing to the fact that the Intercolonial coal is the softest, and if not properly stoked would be inclined to clinker. The fact that some engineers burn these coals without clinker, is sufficient proof that bable that, if these coals are burnt with a fire, at the bridge, deep at the fire-door, with proper perforations in the door, (equalling at least 8 or 10 square inches per square foot of door,) there should be no difficulty in keeping good steam, and avoiding the large flat clinkers which are complained of; but attempts to burn these caking coals on a thin flat fire such as is generally made in burning Welsh steam-coals, which are not inclined to cake, will never result in success.

The amount of refuse from these coals in proportion to Welsh, is variously estimated by the different engineers; the average seems to be, in buckets thrown overboard perwatch of four hours:--Welsh, from 15 to 18; Pieton, from 35 to 45.

Smoke, etc.-The only mentions made of snoke in these reports occur in the reports of Messrs. Jack, of the *Hibernian*, and McMaster, of the *Nestorian*, both of whom complain that when urging the fires to get all the steam possible, large volumes of smoke and flame are seen coming from the funnel. I need hardly say that this manifestly results from an improper smoke. arrangement of the draught, and it would appear from this that no air is supplied above the fire, to assist in burning the volatile matters passing off from the coal in coking, previous to combustion. This must result in a great loss of coal, and can be partially remedied by the same change in

the Acadia Intercolonial s of Messrs. of the engirials of these steam-coals ermission to eport. The ular, viz.:---elt from this f sulphur in preservation

comparative the trials, is

= 57 tons 10

ns Welsh =

steam being sideration,)

received in

ates that 45 no consumpbs. less than 25 lbs. (?),

ssure being king steam169

Comparison Pleton and Welch coals.

[·] Welsh, " beat Welsh steam-coal, delivered in Liverpool."

[†] The low result of trial No. 4 is probably due to bad management of the coal. It is so discordant with other results that I think it should be rejected.

management mentioned above, viz. :- proper stoking, and perforated doors. This subject will be further considered under the next heading, paragraph " Smoke consumption."

GENERAL REMARKS ON STEAM-TRIALS.

General remarks on steam trials.

Former pre-judices against bituminous coals, as steam

producers.

The general result of all the trials above described has been to demonstrate the fitness of the coals used, for steam production, whether under stationary marine or locomotive boilers. As the result of each separate trial can be compared with similar trials of foreign coals, by reference to any work on standard coals or engineering practice, it seems unnecessary to make any such comparison here.

A few remarks on late experiments on the consumption of such coals, however, may not be out of place, but though of very great importance to our coal trade, a full discussion of the subject will not be practicable, without extending this Report far beyond the limits to which it must be necessarily confined. A prejudice existed for a long period against using bituminous coals as steam-producers, especially in the Navy, on account of the large amount of smoke produced in burning them, and their low evaporative power, as compared with anthracites, or the so-called freeburning coals of the Welsh coal-fields. The heavy black smoke cmitted from the funnel of a steamer burning these coals rendered them quite unfit for the use of ships of war, and in towns and cities became a serious nuisance. Their evaporative powers, as has already been stated, were supposed to be dependent on their content of fixed carbon, which supposition seemed to be quite justified by practical experiments. The most careful trials with the old style of furnaces failed to give them the value of the Welsh steam-coals, in proof of which I may cite the final results of the British experiments (De la Beche and Playfair's), in evaporative powers :---

Average of	37	samples	from	Wales	9.05	lbs.
**	17	"	**	Newcastle	8,37	"
66	28	**	46	Lancashire	7.94	"
**	8	"	u	Scotland	7.70	"
"	8	**	**	Derbyshire	7.58	16

tesemblance of

Of the above list of coals, the coals of the Pictou district approach nearer North Country to the Newcastle Hartley, or North Country coals than to any other class well known, and it will be, therefore, of the greatest interest to show the change of opinion which has taken place with regard to these coals within the last few years ; to mark how all the old prejudices have disappeared, and to ascertain with what success these coals are now consumed as steam-producers.

To accomplish this object in the most direct manner, I cannot do better

than Eng (dat appo 66 reall imp burn

smol been were Long give. from Mr. expe give from and clusiv fire consi possi Your highe quest ordin const would men e

can b speed chemi most they a neces alread thered

" I

onas

"I

ited doors. paragraph

to demonier under arate trial ce to any cessary to

uch coals. ortance to acticable, h it must od against Navy, on and their alled freece emitted quite unfit a serious ated, were h supposi-The most ie value of ults of the oowers:-

lbs. " " u "

ch nearer other class show the als within appeared, sumed as

: do better

than quote from the "Report of a Committee appointed by the North of England Institute of Mining Engineers, to investigate the smoke question" Smoke con-(dated Oct. 24th., 1860.) After mentioning the causes that led to the umption. appointment of this committee, they state :----

"They (the Committee) cannot, however, forbear remarking that there is really very little left for them to do. A few years ago, in 1855, there was an impression that North Country steam-ceal not only made smoke when burnt, but was of an inferior evaporative power to that of the so-called smokeless Welsh coal. Since then, on two subsequent occasions, this has been proved, most satisfactorily, to be an error. In 1856-7, experiments were made at Elswick, conducted by Sir William Armstrong, Mr. J. A. Longridge and Dr. Richardson, which fully demonstrated that Hartley could Lake experigive, without smoke, 12.9 lbs., and Welsh 12.35 lbs. of water evaporated from 212°, per pound of coal, in an ordinary marine boiler; and in 1864, Mr. Miller, at the request of the House of Commons, made a series of experiments which proved again most satisfactorily that Hartley could give without smoke 10.68 lbs., and Welsh 10.13 lbs. of water evaporated from 100 per pound of coal. Again, at Wigan, in 1867, Messrs. Fletcher and Dr. Richardson conducted a series of experiments proving most conclusively that a bituminous coal, more difficult even to manipulate in the fire than the coal of this district, can be economically and smokelessly consumed. All these results have been accomplished with the smallest possible alteration of the furnace and bars of ordinary marine boilers. Your Committee, therefore, have, from many and various sources, the highest authority for stating that, as far as experiments can do so, the question is practically solved, and more particularly in connection with any ordinary quality of round coal, and in Cornish or marine boilers of ordinary construction. It could hardly be expected that any further experiments would produce better or more conclusive results, or be attested by genilemen of higher reputation and position.

"Believing, as they do, that the semi-bituminous steam-coal of this district can be burnt without smoke, so as to give as high, if not a higher and more speedy evaporative power, than Welsh (as might be expected from its chemical composition), your Committee can by no means aver that this most important fact is comprehended by the great bulk of consumers ; but they are not of opinion that any further experiments in this direction are necessary, as it seems to them that data on this subject are so numerous already, that the public may be properly left to draw their own inferences thereon.

" If your Committee were asked for the reason for so much incredulity on a subject so important to the interests of the Northern coal-owners, they

would suggest that it, to a certain extent, arises from the fact that the steamships built in the neighbouring ports are not, as a rule, by any means successful either in their attempts to prevent smoke, or to obtain the highest results from the coal of the district. These steamers, going from port to port, and from country to country, assist in advocating the views of those who refuse to recognise the value of the Northern steam coals, and your Committee regret that the boilers of these ships at least are not constructed so as to bear out the results so laboriously obtained at such great cost."*

Many of the statements in the above extract will apply with almost equal force to our own coals. It is scarcely possible that we shall obtain the very high results in evaporative power above indicated, from the P cton coals, from the fact that the amount of ash in these coals almost invariably exceeds that in the coals of the North of England; but it is certain that with proper furnaces, the evaporative power of our coals may be materially increased, probably to the extent of from twenty-five to thirty per cont., and there seems no reason to doubt, that, in the matter of smoke, our coals may be as successfully burnt as those of the North Country.

Mr. Bunning's experiments.

In this connection it will be interesting to examine into the success with which the Newcastle coals are burnt without smoke, and to this end, an abstract of the experiments of Mr. T. W. Bunning, of Newcastle on-Tyne, on the stepser " Weardale," will most conclusively show the wonderful improvements made from the results of the old system of burning the coals, by a very slight change in the furnaces and bars. A series of smoke-trials were made on this steamer with the ordinary furnace, fitted with grate-bars five feet long, and the exact amount of smoke produced by Hartley coal was obtained by a method presently to be described. An alteration was then made in the furnaces, which consisted simply in shortening the bars to three feet six inches, and introducing an air-plate (of fire-bricks with open spaces between them, hung on iron bars), at the back of the fire. Underneath this air-plate was a flue, or open space, separated from the ashpit of the furnace by a cast-iron plate, carrying the brick forming the bridge proper of the furnace. This cast-iron plate was pierced with a hole giving communication between the ash-pit and air-plate flue, when open, and thus admitting air between the fire and the chimney, through the spaces between the fire-brick forming the air-plate ; or this hole could be closed by a shovelfull of ashes and cinder. Beside these simple alterations the furnace-doors were fitted with perforated firsh-plates, through which the air was allowed to pass into the furnace, in front of the fire, but above the grate. After the alteration, another series of experiments was tried with the steamer, and with the most signal success. The results were published in the Transactions of the North of England Institute of Mining Engineers, and accom-

* Transactions North of England Institute of Mining Engineers, vol. xviii, pp. 37-38.

174

‡" 105 et

pany

act that the y uny means o obtain the , going from g the views steam coals, least are not ned at such

almost equal obtain the a the Pictou t invariably ce tain that e materially er cont., and ur coals may

success with this end, an le on-Tyne, e wonderful ig the coals, moke-trials 1 grate-bars lartley coai eration was ng the bars bricks with of the fire. om the ashg the bridge hole giving n, and thus ces between y a shovelrnace-doors was allowed . After the eamer, and he Transacand accom-

iii, pp. 37-38.

pany a short paper by Mr. Bunning, a portion of which will subsequently be quoted. As it will be impossible to reprint in full, the tabulated results of these trials, it will be necessary to explain the method adopted (and now, I believe, agreed to as the standard by the Imperial Government), for estimating the exact amount of smoke produced by a given coal, consumed in the furnaces of any particular steamer. It is this :- Let the smoke issuing from the funnel of a steamer be noted every minute for an hour, upon a blank table, subdivided into minute-columns, similar to the table published with the Acadia coal-trial on the steamer "St. Lawren " (Trial te-space, indi- Rule for estim-No. 2, of this Report). Let the figure 1, placed in a cate that the very faintest possible smoke, a mere ation of lightcoloured gas was visible ; 2, that this was increased, and so on to 6, indicating the densest black smoke. Having obtained these smoke-marks for an lour, the addition of them gives the smoke-equivalent for that time. This understood, the extract from Mr. Bunning's paper above referred to, will become intelligible to the reader. After referring to the tabulated record showing the smoke-marks for every minute during his experiments, he states :---


"It will be seen that before the alteration, this smoke-equivalent Experiments on averaged 107.9 over 25 experiments; that frequently, and for several dale." Wearconsecutive minutes, dense black smoke was issuing from the chimney, and that there was rarely any actual cessation from smoke; while after the alteration no smoke of greater intensity than 2, was ever visible, and this only nine times in eighteen hours, for a minute each time; and that during the same eighteen hours the average smoke-equivalent was 7.7, each mark so rarely exceeded 1. This indicates that the very faintest possible smoke was visible only for 7.7 minutes in each hour, no smoke whatever being visible for the other 52.3 minutes. It would be vain to look for, nor indeed can any better results be found, even when the best of the so-called smokeless coals are burnt; for all practical purposes, therefore, good Hartley coal, as consumed in the Weardale, may be considered as smokeless as any other known coal. The plate* shows the alteration made to the firebars and bridge ; the former were reduced from 5 feet to 3 feet 6 inches. The doors were not changed, and those shewn are those used by the Admiralty, admitting air at the bottom.†


" The secret of burning the North Country steam coal, and in fact all other Rule for burgood steam-coal, is to put it on as large as possible, as thick as possible, ning North Country steamand to have as great a draft as possible, so as to burn off as large an coal. amount per square foot of grate-surface as possible."‡

[·] Published with Mr. Bunning's paper.

[†] That is, the bottom of the door; the air passing into the fire through a perforated flash-plate.

^{‡ &}quot; On Experiments on the Weardale." Trans. N.E. Inst. Mining Engineers, vol. xviii., pp. 105 et seq.







Farther trials and alterations

Since these trials, which were carried out in the winter of 1868-9. farther experiments have been made by Mr. Bunning on the Weardale, and some slight alterations made, among which may be mentioned the placing of a door at the hole piercing the plate between the ash-pan and air-plate flue, which being moved by a bar extending to the front of the furnace, permits the admission of air, at will, behind the fire. Under date of 14th April, 1870, Mr. Bunning (to whom I am indebted for much information on this subject, which I would here gratefully acknowledge, writes me :---

"We consider the Weardale, now perfect; she makes absolutely no smoke, and keeps her steam well."

A proper discussion of the rationale of these experiments, and of their importance to our coal-trade, must be postponed to some future occasion. Much more might be said in favour of the use of steam-coals of the class under consideration, and it can be clearly proved, that, if properly burnt, they are at least as economical, as smokeless, and as easily stoked as any other class of coals.

The experiments above quoted, in connection with Government trials

made at Devonport, already mentioned, have produced a material change

of opinion with regard to Newcastle coal, and it has now taken a position

second to none, among coals for the Navy, where it is chiefly used in

Use of Ne castle coal i the Navy.

of our coals

Succe

admixture with Welsh coal, and the testimony of the very highest authority, is that a very large saving has already been effected by itsuse. It is hoped that enough has already been said to call the attention of. Necessity for steam and smoke-trials

our coal-owners and consumers to the urgent necessity of practical trialsof a similar character to those above mentioned. Such experiments could be carried out at a very trifling cost, on any stcamers, without interfering with their regular voyages; and though the great results of the North Country experiments might not be obtained, still, a great addition would be made to our knowledge of the coals, and that a very material improvement in the matter of steam and smoke would be made, cannot be doubted.

I shall close these remarks, which have already exceeded the length originally assigned to them, by an extract from a circular of the Coal Trade Association of Newcastle-on-Tyne, just received from Mr. Bunning. It is of interest as showing the results of the very latest trials.

RESULT OF EXPERIMENTS AT PORTSMOUTH, 1809-70.

Experiments at Portsmouth 1869-70.

"A very comprehensive series of experimental trials have been carried ont during the past twelve months on board Her Majesty's steamers "Urgent" and "Lucifer," at Portsmouth, with Welsh and North" T furi latte Pow

" In 14.2 a pos

66 fui fur in rea

d S N 8 A to fo 01 m bι an sir ev be

(

0

ť

of 1868-9; o Weardale, ntioned the ash-pan and front of the Under date ed for much cknowledge,

bsolutely no

nts, and of some future steam-coals red, that, if and as easily

nment trials erial change en a position efly used in ery highest ected by its

attention of. actical trials experiments without interesults of the reat addition ery material e, cannot be

the length of the Coal Ir: Bunning. Is.

been carried y's steamers and North-

Country coal mixed, and burnt in two forms of furnace, for the purpose of ascertaining the best proportions in mixed coal, and form of furnace for the consumption of smoke. The trials have been carried out under the direction of Captain E. Rice, A.D.C. to the Queen, commanding the Steam Reserve at Portsmouth, and the superintendence of Mr. G. Murdock, Chief Inspector of Machinery to the Reserve ; and the results are considered to be so important, that orders have been issued from the Admiralty for the furnaces in the boiler-rooms of her Majesty's ships Change of her to be altered according to the plan finally adopted in the trials as the best nave. for the consumption of smoke. When the comparative trials between the ordinary and the new form of furnace commenced, the proportions of the mixed coal burnt were one-third North-Country and two-thirds Welsh ; but in all the later trials the coals have been burnt in equal proportions, and under these latter conditions less smoke has been emitted from the smoke-consuming furnace funnel than has been emitted from the funnel over the ordinary form of furnace, when the latter was burning the very best description of Welsh coal. The last three trials made on board the " Urgent " afford conclusive ovidence of the success of the new form of H. M. S. " Urfurnace over the old. In the trial made a the 27th ult., both sets of sent. furnaces were used, the coal burnt being Ferndale and Cowpen's Hartley, in equal proportions. The report of this trial gave the following results :---

Smoke Coal burnt per hour		1 68	Old Furnace. 4.55
Producing	••••	2,940 108.	3,294 lbs.
Ash	••••	23.14	32.75
Soot Clinker	••••	2.82	5.16
		35.08	25.00

"The last two trials made were on the 2nd and 11th insts., the new furnaces only being used on the former, and the old furnaces only on the latter trial, the coal burnt in each instance being equal quantities of Powell's Duffryn and Cowpen Hartley, with the following results :---

Coal burnt per hour	Furnace. 2,912	Old Furnace. 3,397.3
Asb	17.73	24.34
Soot Olinker	1.94 31.0	4.06 40.6

"In these two trials, the new furnaces exhibited a saving upon the old, of 14.28 per cent. in fuel, an increase of 7.56 per cent. in horse-power, and a positive gain in the consumption of smoke, of 21.84 per cent."

She .

PRACTICAL TRIALS IN GAS MAKING.

Requisites of a gas-coal.

The most important requisites of a gas coal are :—1st. That it contains a large amount of volatile combustible matter (gas);—2d. That this volatile matter be of good illuminating power, and as free as possible from sulphur, and—3d. That the coke furnished by the carbonization of the coal be bulky, and at the same time firm, (*i. e.* not inclined to be granular.)

The importance of the first requisite, will be evident to all. The percentage of volatile matter in true coels usually employed in gas-making, is from 25 to 40 per cent., and in cannels it rises to 60 or 70 per cent.

The true bituminous coals of this district which are now being worked, average, according to the latest analyses, as givon in the first Section of this Report, about 28 or 29 per cent. of volatile matter ; the content of the hardest being 20.46 per cent., and of the softest being 38.84 per cent. The oil coals, oil shales, and a single cannel range higher in gas-content, the stellarite reaching 68.38 per cent., and Lawson's cannel 41.18 per cent., which last figure is not, however, a high percentage of volatile matter for a cannel. That the percentage of volatile matter, given by analysis in the small way, is not always a true index of the value of a gascoal, will be seen by a reference to the analyses of the Foord-pit coal, which stands nearly at the head of the list of Pictou (true) coals, as a gasproducer. The percentage of volatile matter appears rather low in this case, in fact so much below what would be expected from so good a gas-coal, that I am inclined to suspect that the same in analysed in the small way. were not fair averages of the produce of colliery.

Gas-content.

Quality of gas.

That the gas produced from the coal be of good illuminating power, is most important, will also be seen, though from the fact that the standard of illuminating power can easily be raised by the addition of a few per cent. of some rich cannel, or substance of the character of the stellarite, many coals, which produce gas of a low standard, but in large quantity, (if they coke well,) are often used as gas coals. The stellarite has been used to raise the standard of illuminating power of gas from other coals; as are also, torbanite, albertite, cannels, and many oil shales. To instance a case of this kind, 1 may state that Mr. Thompson, of the Pictou Gas-works informs me that when using a coal giving per se 15-candle gas, he adds 10 per cent. of Leshmahagow cannel, in order to raise the gas to the standard of 18 candles.*

coa Gr

in

th

co

co

ra

I

WC

be

co

an

tor

fay

A

dif

de

av

Gı

ral

wh has the pour (18 15from

[•] The standard candle in testing gases, is of spermaceti, burning at the rate of 120 grains to the hour. To compare the illuminating powers of gases, the light given by a standard burner burning five (5) cubic feet per hour of the gas under examination, is compared with the light of one of these standard candles, the result giving the candle-

The majority of the coals of the Pictou region furnish an excellent coke core. in the gas-retorts, if properly carbonised, as will be abundantly proven by the statements to be given below from some of the first gas-chemists of this continent. Statements have recently been published to the effect that coke from these coals is worthless. In a single case this may be warranted; in the majority of cases it is not, as from a number of the coals I have seen most excellent coke made in the gas-retorts of the Pictou works. It is true that if the heat is not properly applied, the coke cannot be properly formed, and a few of these coals will never be successfully coked, but the testimony of our first gas-chemists, such as Buist of Halifax, and the engineer of the Boston Gas works, who have used many thousand tons of the coals, is that some of them furnish good merchantable coke.

The greater number of the coals of this district will, I believe, compare favourably with those of any district of the world in regard to sulphur. A number of analyses in the first section show the sulphur-content of the different coals, which in most cases is considerably below 1.00 per cent. These determinations of sulphur may be compared with the following table, giving sulphur. averages of determinations of sulphur in a large number of the coals of Great Britain, from the analyses given in the reports of the British Admiralty Trials : —

							Per cent.
1.0	erage o	1 37	samplee	from	Wales. gave	of sulphus	r1.42
	**	17		"	Newcastle,	"	
	66	28		46	Laucashire,	64	1.42
	46	8		**	Scotland,	**	1.45
•	"	8		"	Derbyshire.	**	1.01

Further statements concerning the small amount of sulphur in Pictou coals, will be found in the extracts of letters from Messrs. Buist and Greenough, given below.

GAS TRIALS AT THE PICTOU GAS-WORKS.

Mr. Alex. Thompson, of the Pictou Gas-works, has used all the coals Gastrials at which have been worked to any considerable extent in this region, and he has been kind enough to supply me with notes of his experience, from which the following tabulation has been compiled.

power of the gas. Thus if we suppose a gas hurnt in a five-foot hurner to give fifteen (15) times the amount of light furnished by one standard candle, the gas is said to have 15-candle power or to be 15-candle gas. The standard of gas in our large cities ranges from 13 to 18-candle power.

it contains at this volaossible from tion of the obe granu-

The permaking, is cent.

ng worked, t Section of ntent of the 4 per cent. gas-contert, 41.18 per olatilo maten by anaof a gasrd-pit coal, is, as a gaslow in this a gas-coal, small way,

ting power, he standard we per cent. arite, many ty, (if they een used to bals; as are instance a 1 Gas-works us, he adds gas to the

t given by a samination, is g the candle-

PRODUCTION OF GAS, AND QUALITY OF GAS AND COME, FROM VARIOUS COALS AT THE PICTOU CAS WORKS.

(FROM NOTES OF MR. ALEX. THOMPSON, MANAGER.)

	Company shipped by, and name of mine.	Cabic feet of gas (per ton of 2240 (be.)	Illeminating power (candles.)	Bushels of coke per ton.	Character of coke.	Bemarks.
ults of triels lictou.	GENERAL MINING ASSOCIATION. Foord Pits, (1869 slipments.) Albion (014) Mines. Forster 1914 Dalhouste Pit. Cage Pit, (old shipments)	8.000 7,700 6,000 7,500 7,800	18 16 13 15 17	85 84 82 82 84	Good, " Not good. Good, Good,	Coke unsalenbie.
	AGADIA COAL COMPANY. MoGregor workings Frasor Mine, stellar coal oil-shale Acadia Colliery, west slope.	7.600 11.000 8,000 7,000	14 86 80 18	84 82	Fair. Not good.	Coke firm, but sulphurous. Coke worthless. Coke granular.
	INTERCOLONIAL COAL COMPARY. Drummond Colliery NOVA SCOTA COAL COMPARY.	7,700	15	84	Good.	•
1	Nova Scolla slope	7,000	14	82	Fair.	Coke saleable.
	PICTOU COAL MINING COMPANY. Marsh Colliery	6,000	18	28 28	Not good.	

Of the coals named in the above list, that from the Foord pits appears to give the best result in gas-making, from its large gas-content, the high illuminating power of the gas, and the superior coke produced in its carbonization.

Value different coa.s.

Rea at]

The Drummond coal, and the coals of the Old mines, Dalhousie and Cage pits, appear to stand next, the value of the other coals for gas purposes falling slightly below these. The stellarite and oil-shale of the Acadia mines are most valuable for mixing with the coals, to increase their illuminating power, but would not be of great value if used alone, for two reasons: because their cokes are worthless, (being merely a cinder, with but a few per cent. of fixed carbon, and therefore useless in heating the retorts); and because the gases produced in carbonizing them are too carbonaceous for use with ordinary burners. Good coke is not only valuable to the gas-manufacturer as a merchantable product, but also is used for heating the retorts, and therefore cannels, and substances like torbanite, stellarite, and albertite, though producing a large amount of highly carbonretted gas, are seldom used in gas-manufacture, except in mixture with coals furnishing a good coke.

I shall now proceed to give such facts as it has been possible to procure concerning the value of the different coals of this district in gas-manufacture, been made

Th and Man myse by th Ming

Edwa

I be Pictor I th gas, c

The coals.

Edwar

reache We i The p separat The retorts gas—o quality value o casily j

- • Th

Ö

ture, some of which facts have already been published, while others have been obtained by correspondence, and in one case a special trial has been made at the Picton Gas-Works.

COALS OF THE ALBION MINES.

The following extracts are from letters by Mr. George Buist, Manager Athion-Mines and Chemist of the Halifax Gas Company, and Mr. W. W. Greenough, Manager of the Boston (Mass.) Gas Company, in answer to letters from myself, soliciting information for this Report. The companies represented by these gentlemen, have been for years large consumers of the Albion Mines coal.

> LETTER OF MR. GROAGE BUIST. (Copy.) GAS OFFICE, HALIFAR, N.S., Feb. 24th, 1870.

Edward Hartley, Esq.,

DRAR SIR .-

I beg to acknowledge receipt of yours of 8th instant, making enquiries regarding Pictou coal.

I think the following statement may be taken as giving the correct quantities of the Mr. Buist's gas, coke and tar produced from one (1) ten of 2,240 ibs.

	The quantity of gas will average about	7,300 cubic feet.
	Illuminating power, about	154 to 16 candles.
	Weight of coke, about	1.450 lbs.
	Quantity of coal-tar, about	91 to 10 gallons.
The	sulphur in the Pictou coal is very much less than is any	of the other Nova Scotia

coals. The quality of the coke is very good indeed. I remain.

Yours truiy.

(Signed.) GEORGE BUIST.

LETTER OF MR. W. W. OREENOUGH.

(Copy.)

OFFICE OF BOSTON GAS LIGHT COMPANY, No. 20 West Street, Boston, Feb. 7th, 1870.

Edward Hortley, Esq., DEAR SIR,-

Your letter of inquiry of the 4th instant

reached me We use the caking coals of Pictou and Cape Breton, in combination with richer coals. Mr. Greenough's The proportions of these combinations are based upon experimental triais of each coal letter. separately.

The best results in gas-making with the Picton coals, are obtained by working the retorts at a cherry-red heat. One then gets from each ton of 2240 lbs., 7280 feet of gas-of strong 15-caudie illuminating power, with a yield of 1325 lbs. of coke of fair quality. Higher heats will give more gas of an inferior grade, and with a diminished value of coke. This coal contains but a small proportion of sulphur compounds, is easily purified, and may be safely stored without daoger from spontaneous combustion. •

> Yours truly, (Signed,) W. W. GREENOUGH.

. The rest of this letter refers to Cape Breton coals, and need not be quoted here.

opears to the high its car-

ulphurous.

THE PICTOR

it.

usie and gas purof the ase their for two er, with ting the carbonuable to used for rbanite, r carbnire with

procure anufac179 .

I would take this opportunity to thank Messrs. Buist and Greenough for the above facts, and for other valuable information they have kindly given me.

The ststements in the following memorandum, sent me by Mr. Jas. Hudson, Chief Manager of the General Mining Association, are partially a repetition of the above facts :---

"Extract from letter of W. W. Greenough, Esq., Treasurer of Boston Gas Light Company, December, 1869.

"'We have made no recent analysis of gas made from Pictou cosl, but the experience of several years working shews a uniform result :--with cherry-red heats, of 3‡ cubic feet to the pound, of 15-candle gas ; with a condensation by bromine of 6.75 ; a specific gravity of 4.75 ; and the smallest per centage of sulphuretted compounds of any coal called caking. Coke fair. Higher heats will give more gas, at the expense of the illuminating power of the gas, and the quality of the coke."

MCGREGOR COAL (ACADIA MINES).

McGregor coal.

. The following statements are from the published report of Mr. Jesse Hoyt, Manager of the Acadia Coal Company, 1866 :---

"On the 9th. of February, 1865, one ton of this coal, a mixture of both benches, was tested in the works of the Manhattan Gas Company, New York, with the following results:---

Trial at New York, U. S. "'One ton of 2,240 lbs. yielded 9,500 feet of 13.03-candle gas, and 41 bushels of coke, weighing 1,640 lbs. The coke is good; it contains rather much ash, and makes some clinker, but it burns well, keeping up a good strong fire. The coal seems to deserve a trial on a larger scale, as it is very readily carbonized, yielding a good volume of gas and coke.'"

Analysis of the coal.

Volatile matter	0
Fixed carbon	3
Ash 8.	7

100.0

"A subsequent trial was made by the same company, but the result was not so favourable, as will appear by the following report :---

Second trial.

" One ton of 2,240 lbs. yielded 9,500 feet of 13.34-candle gas, and 38 bushels of coke, weighing 1,744 lbs. The coke is poor; it clinkers badly, and does not keep up the fire under the retorts. It requires 4 bushels of lime to purify a ton.'"

Analysis of the coal.

Volatile matter
Fixed carbon
Ash15.3

100.0

tria ma

Co upp The wor ave foll

8

and Re

E.da

the

No. No. No. T suc of tak

I sold re-J

Mr. Hoyt remarks that he believes the unfavourable result in the latter trial, to have been caused wholly by the admixture with the coal, of foreign matter from the *shale-band* or fire-clay parting, between the first and second benches of the McGregor seam.^{*}

DRUMMOND COAL.

Through the kindness of Mr. Dunn, Manager of the Intercolonial Coal Drummord Company, I procured a special gas-trial of three coals, from the three coal. upper divisions of the Acadia seam, as worked at the Drummond colliery.

This trial was made under the superintendence of Mr. Alexander Thompson, Engineer and Manager of the Pictou Gas Company, at their works. The samples were of two barrels each, and believed to be fair special gas. averages of the different benches. They were marked and numbered as ^{trials}. follows:---

Sample No. 1,-Top of seam, (2 feet 6 inches thick) left in the workings.

" No. 2,-From the fireclay holing, 2 feet up to the smooth parting. (Fail coal.)

" No. 3,-First bench. Below the holing, and 4 feet thick.

. The numbers of these samples correspond to the numbers of the divisions and analyses of this seam at the Drummond colliery, in Section I. of this Report.

The following is a copy of Mr. Thompson's Report :---

SIR,-

(Copy.)

GAS WORKS, PIOTOU, N.S. December 4th, 1869.

Mr. Thompson's Report.

Edward Hartley, Esq., Geological Survey,

(Signed,)

At your request I have carefully examined the contents of six (3) barrels of coal from the Drummond collecty, marked respectively Nos., 1, 2, and 3, with the following results :-

No. 1,-Yields at the rate of 7,000 cubic feet of gas and 32 bushels of coke to the ton. No. 2, " " " 7,500 " 15 14 32 # 11 ... ** 44 44 36 " No. 3,-8.500 - 44 64 . 41 u

The gas has an liluminating power of 15 candice. The volatile combustible matter is such in amount and character as to promise well in gas-making. The coke is firm and of good quality, well adapted for heating the retorts in gas-making, and can thus take the place of coal for that purpose.

I am, Sir,

Your obedient servant,

ALEX. THOMPSON,

Engineer and Manager.

Beside their use as steam and gas-producers, several Pictou coals are sold extensively for various other purposes, among which may be mentioned, re-heating iron, blacksmithing and domestic purposes. The cokes of one

Freenough we kindly

Mr. Jas. partially

of Boston

a coal, but alt:--with s; with a ; and the alled caknse of the

Mr. Jesso

re of both any, New

s, and 41 ins rather p a good e, as it is

.0

esult was

s, and 38 ors badly, oushels of

.8 .9 .3

[•] See Geological Report, Section 4, pp. 67-et seq., beds 71-73, See also page 96 of the same Report, and the first Section of this Report.

or two of the coals have also been, to a certain extent, successfully used in iron-smelting and founding. I am not at present able to furnish any exact data concerning the success with which they are used in rolling mills etc., and no iron-smelting is at present carried on at any point near the Pictou district; but I am aware that in the Eastern United States, the coals are used in various forges and rolling, mills, with very good success, and I am assured by Mr. E. A. Jones, Manager of the Acadian Iron Works at Londonderry, Nova Scotia, that he has used Albion Mincs coke in iron-smelting, and finds it better suited to this work than any other Provincial coal he has used.

For domestic purposes these coals are well and favourably known; they light casily in the grate and burn well and long with very little attention, except in the few cases where the content of ash is very large.

III.

IRON ORES OF PICTOU COUNTY.

Localities of aron ore.

A number of localities are known in the vicinity of the Pictou coal-field, where ores of iron have been found. None of these have ever been developed te any extent; and the few trial-pits upon the deposits, afford very unsatisfactory evidence as to their size and value. The ores of iron which have been recognized in this vicinity are; specular iron, limonite or brown hematite, and spathose ores (crystalline carbonates of iron); besides the clay-ironstone, or argillaccous carbonate of iron of the coal measures.

In the following paragraphs, montion is made of those localities only which I have personally examined, though a large number of others exist, of greater or less value. My field-work in this district was confined to the productive coal-field, except in the few cases where examinations beyond its boundaries were made at special request. The samples analysed, where no statements to the contrary are made, were taken by myself from the deposits, and are believed to be the averages of the ores. The analyses have been made in the laboratory of this Survey, by Mr. Broome.

SPECULAR IRON.

Specular iron

Several deposits of specular iron were examined; these all occurred in a range of metamorphic rocks lying ten or twelve miles to the south of the coal field. The ore of the variety known as micaceous iron ore, was noted at Battery Hill, near Glengarry station, and proceeding east from this point at a number of localities near the line of the Provincial Railway, the range of rocks including it finally crossing this railway and the East River of Pictou, several miles above Springville. Of the age of this formatic rocke black givin but a distir the I Picto Hill,

been seems his A are in fossils doubt Th siders

> holdin pact s often the en sidere I hav River McDo exist as the its siz often granu sampl avera taken

Fro amoun

mation, I cannot speak with certainty, but it is probably Upper Silurian ; the rocks consist of quartzites, of light and dark green, purplish, brown and black colours, and slates highly altered, generally of a black colour and giving a white streak. The quartzites are sometimes coarsely granular, Ageofinciading but as a rule, compact and fine grained. This formation appears quite distinct in lithological character from the series which has been described in the Reports of Sir William E. Logan and myself, as occuring near the Pictou coal field, at McLellan's and McGregor's Mountains, and at Waters' Hill, and which are believed by Dr. Dawson to be of Devonian age.

I have made no attempt to obtain fossils in these rocks, nor has any bed been observed likely to contain them, at the few localities examined ; but it seems probable that the fossiliferous beds mentioned by Dr. Dawson in Fossiliferous his Acadian Geology, (pages 568-570), as occurring near Springville, are included in this series. These beds, from which a large number of fossils have been collected by Mr. D. Frazer of Springville, are of undoubted Upper Silurian age.

The specular iron appears to exist in true fissure-veins, but of no considerable size, at any locality which I have seen. In many cases the rocks holding it appear to be much shattered, and the specular iron, with a compact granular quartz as a veinstone, appears to fill the fissures, which are often confined to a particular bed of rock, and sometimes so numerous that the entire bed contains a large per centage of the ore, and may be considered as a single deposit. The most important deposit of this class which character of the I have observed, occurs on the west side of the East Branch of the East River about three and a-half miles above Springville, on the lots of John McDonald and Archibald Thompson. Here the specular iron seems to exist over a considerable area, some portions being quite pure, but as the deposit is opened by two shallow pits only, it is impossible to state its size, or exact relations to the including rocks. The minor veins are often of several inches in thickness, and are included in a light greenish-drab granular quartzite, which they traverse in the most irregular manner. A sample of this ore was taken by me, which appeared to represent an average of what might be mined, provided all the larger lumps of quartzite taken out in mining were rejected. This sample gave on analysis :----

Sesquioxide of iron	85.14
Sillca	.32 50
Hygroscopie moisture	91
and a second	98.50
Total amount of metallic iron per cent.	45.60
Specific gravity	4.607

Se

From the amount of silica present this ore would require a considerable amount of limestone as a flux, or it could be advantageously smelted

y used in inv exact aills etc., e Picton coals are and I am at Lonmelting. l he has

n; they tention,

al-field. r been , afford ores of imonite iron); he coal

s only xist, of he proond its where m the alyses

red in of the noted n this v, the East is for183

Analysis.

with a calcarcous sparry iron ore like that used for mixture with hematites at the Acadian Iron Works at Londonderry. The locality is well worth a careful exploration, as the deposit seems continuous, and of a considerable width. It is, in common with many other of those deposits, easily traced upon the ground, from the bright rust colour of the soil, and the presence on the surface of a large amount of partially decomposed ore; or gozzan, which is easily recognised. The appearance of this substance is very deceptive to the inexperienced eye, and I have frequently had specimens of it brought to me, by parties who, from its uniform rust-red appearance, had been led to imagine it a very rich iron ore. Attention to its low specific gravity will often show how small an amount of iron it contains. The following is the result of a partial analysis of a sample of one of the best of these gozzans which I have seen. It was sent me from Rockland fulling-mills, on Middle River, by Mr. Robert Frazer, and in appearance was quite equal to some of the pure ochrey gszzans which are found in some other localities, but analysis shows it to be merely a porous mass of granular quartzite, deeply stained with iron-oxyd.

Analysis of a gozzan.

flotsons from these deposits

Sesquioxide of iron		
Silica		. 20.48
Hygroscopic moisture	• • • • • • • • • •	. 62.61
Volatile at a red heat	•••••	81
Amount of matality :		93.33
Amount of metallic iron	per cent.	17.64

The remaining constituents were lime, magnesia and manganese, which were not determined.

LIMONITE OR BROWN HEMATITE.

Limonite.

Numerous boulders of a very pure variety of limonite, have been found in the vicinity of Springville, on the East River, but so far as I can learn, the ore had not been found in place until Oct. 15th, 1868, when a bed was discovered, on James Frazer's land, about 14 miles above Springville, (on the east side of the East Branch of the East River), by Mr. A. P. Ross, of Pictou, and myself, while visiting the locality. The only exploration we were enabled to make, was a shallow pit, sunk in a few hours by one man, but this was sufficient to expose a mass eight feet in thickness, of a pure limonite of the mammillary, stalactitic, and fibrous varities. It was overlaid by a close grained altered sandstone or granular quartite of a light greenish-gray colour, and appeared to be conformable to the stratification. The bottom of the bed was not exposed ; it was hidden by a high drift bank ; neither was the deposit traced for any dist a m sav defi y will cen

T serie desc

C sout of i app spal cart little land has first atti V mati catio Sev my if fo fron Sutl west

distance on the strike. Should it prove to be a persistent hed, it would be a most valuable deposit, as the ore is one of the purest known. No substance save the pure mineral was discovered in the bed, the roof appearing well defined.

The following analysis is of an average specimen taken by myself. It will be observed that the silicious residue does not equal half of one per cent :--

SesquioxHe of iron	84.94
Combined water	15.43
llygroscopic moisture	.92
	101.70
Amount of metaliic iron per cent.	50.46

The rocks including this deposit appeared to belong to the same sories as those further south, holding the specular iron deposits above described.

SPATHOSE ORES.

On the land of Neil McLaurin, about one and three-quarter miles Spathose ore south-west of Sutherland's bridge on Sutherland's river, a peculiar deposit ion. of iron ore occurs, included in Indian-red and greenish-drab sandstones, apparently of the Millstone-Grit series. This ore, which I designate as spathose iron ore, appears to be a mixture of spathic iron, or crystalline carbonate of iron, and red hæmatite, or anhydrous peroxyd of iron, with but little impurity. The ore is seen in place, on the south bank of Sutherland's brook, where it is exposed by a number of costeening-pits, and it has also been traced for about 100 feet west of the point where it was first opened, the strike appearing to be very nearly E. and W., and the attitude nearly vertical.

Whether this deposit should be considered a bed or a vein, is still a Size of deposit matter of uncertainty, but it appears to be comformable with the stratification. Its thickness, where exposed, varies from eleven to fourteen feet. Several attempts had been made to trace it farther westward at the time of my visit, but the pits sunk had failed to penetrate the drift. That this deposit, if found to be persistent, would be of considerable value, may be judged from the following analyses. No. 1 is of a specimen from the outcrop, on Sutherland's Brook, and No. 2, from a costeening pit, about 75 feet farther westward.

with homalocality is s, and of a o deposita, ie soil, and posed ore; substance ently had in rust-red Attention of iron it sample of it me from er, and in which are merely a

se, which

een found as I can h, 1868, 1‡ miles the East iting the shallow expose a alactitic, andstone ed to be exposed ; for any 185

Analysis

Sesouloxide of iron	I:	M.
Sesquioxide of iron	16.98	20.52
Carbonate of iron	65.61	57.40
Carbonate of manganese	7.98	8.29
Carbonate of lime	2.67	4.02
Carbonate of magnesia.	3.23	5 66-
Hygrosconic molstore.	3.76	2.38
Hygroscopic moistare Sulphur	.78	1.43
Phosphorus.	none.	undet.
Organic matter	.013	"
	trace.	none.
	01.003	99.70
Amount of metallic iron	43.56	42.07

Dr. T. Sterry Hunt has kindly furnished me with the following note on these specimens:---

Dr. Hunt's' opinion on the Spathose ore.

"The iron ores from Merigomish, Nova Scotia. consist of an admixture of red hæmatite and sparry carbonate of iron, with considerable manganese and but little lime, magnesia and silicious matter, and they appear, moreover, from the results of their analysis, to be remarkably free from sulphur and phosphorus. Their composition is such as to make them very readily reducible with a small amount of fuel in the blast furnace, while the presence of manganese, and their comparative freedom from sulphur and phosphorus, should make them peculiarly well fitted for the production of steel, either by puddling or by cementation."

ELAY-IRONSTONE.

Clay-ironstone.

A large number of bands of clay-ironstone were noted during my examination of the Pictou coal-field, but none of a size generally considered workable. Some thirty years ago, however, a cross-cut was driven by the General Mining Association upon the measures underlying the Main seam at the Albion mines, and several beds of ironstone were intersected. No reliable record remains of their size and quality, and the attempts which were then made to smelt them are known to have failed, but whether from mismanagement, or from the poor quality of the ore, is not certain.

At the present day these ores are better understood, and it would seem probable that some of these beds could be worked in connection with one of the seams, and smelted with some of the richer ores of the upper East River.

MONTREAL, P.Q., 22nd June, 1870.

E. H.

