
IMAGE EVALUATION TEST TARGET (MT-3)



Photographic Sciences Corporation

23 WEST MAIN STREET WEBSTER, N.Y. 14580 (716) 872-4503 BIM STATE OF THE S

CIHM/ICMH Microfiche Series.

CIHM/ICMH Collection de microfiches.



Canadian Institute for Historical Microreproductions / Institut canadien de microreproductions historiques



C) 1986

# Technical and Bibliographic Notes/Notes techniques et bibliographiques

The

The post of film

Ori beg the sion oth firs sion or i

The sha TiN whi

Maj diffi enti beg righ requ met

orig copy which	inal copy aveilably which may be in the control of		tures of this inique, the tly change	de d	estitut a microfiln ii lul a été possib cet exemplaire qu nt de vue bibliogi image reproduit dification dans la t indiqués ci-des:	le de se procu ul sont peut-è raphique, qui e, ou qui peu méthode nor sous.	rer. Les détails tre uniques du peuvent modifier vent exiger une
_	Couverture de d	ouleur			Pages de coule	ur	
	Covers demege Couverture end				Pages demaged Pages endomm	i/ agées	
	Covers restored Couverture rest	end/or laminated aurée et/ou pellic	l/ ul <b>ée</b>		Pages restored Pages restaurée	and/or lamina s et/ou pellic	ated/ ulées
	Cover title missi Le titre de couve	ing/ erture manque		V	Pages discolour Pages décolorée	red, stained or es, tachetées	foxed/ ou piquées
	Coloured maps/ Cartes géograph	iques en couleur		V	Pages detachée Pages détachée		
	Coloured ink (l.e Encre de couleu	o. other than blue r (i.e. autre que bi	or black)/ eue ou noire)		Showthrough/ Transparence		
	Coloured pletes Planches et/ou i	and/or liiustretlor llustrations en co	ns/ uleur		Quality of print Qualité inégale	varies/ de l'impressio	n
	Bound with othe Relié avec d'autr	er materiel/ es documents			includes suppler Comprend du m	mentary mate etériel supplé	rial/ mentaire
	along interior ma La re llure serrée	by Cause shedows argin/ peut causer de l'o g de le merge inté	embre ou de le		Only edition ave Seule édition dis	ollebie/ sponible	
	Blank leaves add appear within th have been omitte Il se peut que ce lors d'une restau	led during restora e text. Whenever	tion may possible, these nches ajoutées		Pages wholly or slips, tissues, etc ensure the best p Les pages totale obscurcies par u etc., ont été film obtenir la meilles	c., have been possible imag ment ou parti n feulliet d'en lées à nouvea	refilmed to e/ ellement rata, une pelure, u de facon à
	Additional comm						
This is Ce do 10X	tem is filmed at t cument est filmé 14	he reduction ratio au taux de réduc X	checked below/ tion indiqué ci-de: 18X	ssous. 22X	26X		30X
			1				
	12X	16X	20X		24X	28X	32X

The copy filmed here has been reproduced thanks to the generosity of:

Library of the Public Archives of Canada

The images appearing here are the best quelity possible considering the condition and legibility of the original copy and in keeping with the filming contract specifications.

étails

s du

nodifier

Image

rrata o

elure.

Original copies in printed paper covers are filmed beginning with the front cover end ending on the last page with a printed or illustrated impression, or the back cover when appropriate. All other original copies are filmed beginning on the first page with a printed or illustrated impression, and ending on the last page with a printed or illustrated impression.

The last recorded frame on each microfiche shall contain the symbol → (meaning "CONTINUED"), or the symbol ▼ (meaning "END"), whichevar applies.

Meps, plates, charts, etc., may be filmed at different reduction ratios. Those too large to be entirely included in one exposure are filmed beginning in the upper left hend corner, left to right and top to bottom, as many frames as required. The following diagrams illustrate the method:

L'exempleire filmé fut reproduit grâce à la générosité de:

La bibliothèque des Archives publiques du Canada

Les imeges suiventes ont été reproduites evec le plus grand soin, compte tenu de la condition et de la netteté de l'exempleire filmé, et en conformité avec les conditions du contrat de filmage.

Les exemplaires originaux dont la couvarture en papier est imprimée sont filmés en commençant par le premier plat et en terminent soit par la dernière pege qui comporte une empreinte d'impression ou d'illustration, soit par le second plat, selon le cas. Tous les eutres exemplaires originaux sont filmés en commençant par la première page qui comporte une emprainte d'impression ou d'illustration et en terminant par la dernière page qui comporte une telle empreinte.

Un des symboles sulvants epparaîtra sur la dernière image de chaque microfiche, selon le cas: le symbole → signifie "A SUIVRE", le symbole ▼ signifie "FiN".

Les cartes, planches, tableaux, etc., peuvent être filmés à des taux de réduction différents. Lorsque le document est trop grand pour être reproduit en un seul cliché, il est filmé à partir de l'angle supérieur gauche, de gauche à droite, et de haut en bas, en prenant le nombre d'Images nécessaire. Les diagrammes suivants illustrent la méthode.

1	2	3

1	
2	
3	

1	2	3
4	5	6

## GEOLOGICAL SURVEY OF CANADA.

ALFRED R. C. SELWYN, F.R.S., F.G.S., DIRECTOR.

### REPORT

ON AN

EXPLORATION OF THE EAST COAST

0F

# HUDSON'S BAY

1877

BY

ROBERT BELL, M.D., C.M., F.G.S., C.E.



PUBLISHED BY AUTHORITY OF PARLIAMENT.

Montreal:
DAWSON BROTHERS.
1879

MICDO QE 196 48B4 1879

840671

MONTREAL, May 9th, 1878.

A. R. C. SELWYN, F.R.S., F.G.S.,

Director of the Geological Survey.

Sir,—I beg to submit the following report on the results of the exploration of the eastern coast of Hudson's Bay (including James' Bay) which I was instructed to make during the season of 1877.

I have the honor to be,

Sir,

Your obedient servant,

ROBERT BELL.




-

Public Archives Canada Archives publiques Canada

Gift of

Offert par

Alexander MacDonald
Collection





THE NORTH BLUFF, LITTLE WHALE RIVER, WITH HUDSON'S BAY CO.'S POST.

DVERFLOWS OF COLUMNAR TRAP, RESTING ON DOLOMITES AND QUARTLITES.

# OVERFLOWS OF COLUMNAR TRAP, RESTING ON DOLOMITES AND QUARTZITES.

### REPORT

ON AN

### EXPLORATION OF THE EAST COAST OF HUDSON'S BAY,

IN 1877,

BY

ROBERT BELL, M.D., C.M., F.G.S., C.E.

In order to commence operations, I proceeded from Montreal by the the easiest route (namely that by way of Michipicoten on Lake Superior) to Moose Factory at the southern extremity of James' Bay. Thence I followed the eastern coast as far north as possible, allowing sufficient time to return to Moose Factory during the season of navigation. The Minister having sanctioned the suggestion that on my return to the post, I should if possible proceed by the Hudson's Bay Company's ship to London, England, with a view of gaining some reliable information respecting the navigation of Hudson's Bay and Strait, the directors and other officers of the Company readily agreed to allow me a passage by their vessel for which they proposed to make no charge. I may be here allowed to add that we were indebted to all the officers and employés of this Company with whom we met during the season, for rendering us any assistance in their power and for many acts of kindness and hospitality.

No arrangements having been made for obtaining supplies on James' Transport of Bay, it became necessary to take along with us everything we might supplies.

need for the whole season. Four causes with an average of three men in each were required to transport this material from Michipicoten to Moose Factory. Leaving the former place on the 11th of June, we reached Moose Factory on the 30th of the same month, the journey having occupied nineteen days. The distance by the canoe route is 400 miles. Our loads, which amounted to between 6,000 and 7,000 pounds, and the four canoes to about 1,500 more, required to be carried on the men's backs twenty-seven times, past falls, chutes and the height of land, and the whole or the greater part of the load upwards of a dozen times more, making in all some forty portages or "demi charges." No accident of any consequence occurred on the trip, and the whole of our supplies were delivered at Moose in perfect condition

In order to save expense, immediately on arriving at Moose Factory five of the party were paid off and sent back in one canoe to Michipicoten.

As it was considered very desirable to have a geological "traverse" made of the country between James' Bay and Abittibi Lake, to which the explorations of the Survey had already extended from the southward, Mr. A. S. Cochrane, one of my assistants, was instructed to make a track-survey of the Abittibi River to the lake of the same name, while I proceeded with the rest of the party to explore the east coast of James' and Hudson's Bays. Mr. Cochrane performed this duty successfully, and returned home in the month of September.

Boat and crew for coasting voyage.

Survey of Abittibi River.

Through the courtesy of S. K. Parson, Esq., the gentleman in charge of Moose Factory, I obtained the use of a schooner's jolly-boat for the coast journey. My crew consisted of four voyageurs from Lake Superior, and one assistant. Two Indian guides belonging to the country were tried in succession, each for a short time, but as they proved to be worse than useless, we were obliged to depend entirely upon ourselves both in going and returning; and having taken uneeasing care to provide against every contingency, we met with no mishap whatever during the whole of the round trip.

Furthest point

Starting from Moose Factory on the 7th of July, we worked northward till the 24th of August, when we turned to come south again. We reached the south-eastern extremity of Portland Promontory—the most conspicuous point or headland on the east coast of Hudson's Bay, and which having as yet no name, I propose to call Cape Dufferin, in honor of the Governor-General of the Dominion. This Cape is situated at about 600 miles from Moose Factory, or nearly two-thirds of the distance from that place to Hudson's Strait. While going northward, as we followed the coast closely the whole way from Rupert's House, our track was probably upwards of 800 miles in length. In returning we touched at many points and islands which we had not an oppor-

tunity of examining on the way up. Altogether, I think I have succeeded in obtaining a good general knowledge of the geology of the whole coast as far as we went. .

Cape Jones, in about lutitude 55° and directly opposite Cape Henrictta Maria, is considered the point at which we pass from James' Bay into Hudson's Bay, proper. From this point northward the geology became more interesting than it had been to the south, and I made a survey from track-survey of the topography, as well us a careful record of the northward. geology of the coast and islands to our turning point, a distance of nearly 300 miles from Cape Jones. In making this survey the distances were ascertained by means of Walker's patent ship log, the rate of speed of our boat, estimation of short distances by the eye, rough triangulation, and by observations for latitude, while the bearings were taken by compass, the variation of which was determined by numerous observations of the pole star.

Having made a reconnaisance of the coast from Moose Factory as fur Continuation of as the north shore of Rupert's Bay in 1875 (see report of the Gool. Survey for that year), the geological work of the present season only properly began where that of 1875 terminated. I may here recall the fact that during that season I made a track-survey of the route which we followed the present year from Michipicoten to Moose Factory, which proved to differ less than one per cent, from the correct distance as determined by the latitude and longtitude of each extremity. In New surveys. passing over the same ground again the present season, a considerable improvement was accomplished in the topography of the large straggling sheet of water called Lake Mattagaming, and a survey was made of Brunswick Lake and River on the west side of the Missinaibi\* branch of the Moose. These as well as our surveys of the Abittibi River and of the mouth of the Moose (to be noticed further on) will appear upon the map of the work of 1875. Many additional details Map. which were noted in regard to the geology, cannot be given in the limits of this report, but a few of the more important facts require a passing notice. A narrow band of Huronian rocks crosses Crooked Lake at "the jog" near the middle. They consist of greenish silicions hornblendic and dioritic schists running N. 25° W., and dipping to the westward at an angle of 70°. From the Split-rock, or St. Peter's Portage, for a distance of about a mile down the Missinaibi River, felsites and mica schists are exposed which may belong to a narrow

Huronian rocks

n d

<sup>\*</sup>The name of this lake and of the river which flows from it to the main Moose River is frequently called Missimbi (Big Water) and it was so written in my report for 1875. Last year, however, I was informed by Mr. John Sanders, a native missionary in that region, and by Mr. Thomas Richards, in charge of the Hudson's Bay Company's post at Brunswick Lake, that the name meant Pictured Water, and that therefore the word should be written Missinaibi.

belt of the Huronian series. The only solid rocks found on the shores of Brunswick Lake and River consisted of Laurentian gneiss.

Lignite beds.

The existence of lignite on the Missinaibi River was referred to in my report for 1875, page 326. During the past season I found it in situ in several places on this river between the Long Portage and its junction with the Mattagami. The first or highest of these was in the Coal Brook bed. West bank of Coal Brook, three quarters of a mile from its mouth. Coal Brook is a small discharge or channel which leaves the main river opposite the head of the fourth or River-side Portage, and rejoins it at five-and-a-half miles below Round Bay at the foot of Hell's Gates. This bed of lignite is about three feet thick, and is underlaid by soft sticky blue clay and overlaid by about seventy feet of drift-clay or "till," full of small pebbles and passing into gravel towards the top. Much of the lignite retains a distinct woody nature; some of the embedded trunks are two feet in diameter. When dry it makes a good fuel, but contains a little iron pyrites.

Lignite two miles above Woodpecker Island.

On the south east side of the river, at nineteen miles below Coal Brook or two miles above Woodpeeker Island, a horizontal seam of lignite was found in the midst of a bank of "till" 125 feet high. It is from  $1\frac{1}{2}$  to  $2\frac{1}{2}$  feet thick, and is made up principally of sticks and rushes. Below the lignite are 80 feet of yellow-weathering grey clay, and above it 45 feet of blue clay. Both varieties of clay are full of pebbles, and they also hold some striated boulders of Laurentian gneiss, Huronian schists and unaltered Devonian limestone.

6 feet of lignite five miles from

At three miles below Woodpecker Island, or nine miles above the month of the Opazatika (Poplar) River, another bed of lignite occurs in the bank on the same side. It is six feet thick but diminishes to the eastward, and is of a shaly character, being made up of lamminæ of moss and sticks. Immediately beneath the lignite is a layer, one foot thick, of irregularly mingled clay and spots of impure lignite. Next below this are 40 feet of unstratified drift full of small pebbles, under which are a few feet of stratified yellowish sand and gravel. Resting upon the lignite are five feet of hard lead-colored elay with seams and spots of a yellow color, and layers of red, grey, drab and buff. Above all and forming the top of the bank 65 feet high, are ten feet of hard drab clay with striated pebbles and small bonders and holding rather large valves of Saxicava rugosa, Macoma calcarea (Tellina proxima) and Mya truncata.

Smaller seams of lignite.

Small seams of lignite were seen in two places in the bank on the same side, at, and again half-a-mile below, the foot of a rapid which occurs about six miles above the Opazatika.

"Bubbling Water.

In the interval between one and two miles above this stream the whole bed of the river appears to be underlaid by lignite. When

sounded with a heavy pole, it has an elastic feel and gives off large volumes of gas, which may also be seen at any time bubbling up spontaneously here and there all along this part of the river. This phenomenon has been observed by the Indians from time immemorial, and the locality has received the name of the "Bubbling Water." A box of specimens of the lignites of the above localities was brought to specimens. Montreal for examination. A number of rock-specimens for the museum were also obtained in different parts of the route from Michipicoten to Moose. I also collected a considerable number of Devonian fossils. fossils between the Long Portage of the Missinaibi Branch and Moose Factory. These have been examined by Mr. Whiteaves, who gives the following provisional list of the species, which shows that the formation from which they are derived is of Devonian age. In my report for 1875, page 316, Mr. Whiteaves gives a list of twelve species of Devonian fossils from similar rocks on the Mattagami branch of the Moose River.

Provisional list of fossils collected between the Long Portage of the Missinaibi branch of the Moose River and Moose Factory.

### PROTOZOA.

Stromatopora. (N. Sp.) Apparently undescribed, but possibly an extreme form of S. concentrica, Goldfuss. It differs materially from any of the species of Stromatopora from the Devonian Rocks of Ontario described by Dr. H. A. Nicholson.

### CÆLENTERATA.

Favosites Winchelli, Rominger. Two specimens.

Favosites hemispherica, Troost, var. turbinata. Of the usual turbinate form of this well marked variety, but with exceptionally small corallites.

Favosites polymorpha, Goldfiss. A portion of a branch.

Alveolites. Two species. One a massive form, perhaps identical with A. vallorum of Meck from the Mackenzie River; the other a branched, spreading species.

Cladopora cryptodens? Billings. One badly preserved example.

Syringopora Maclurei. Billings. A single specimen.

" Hisingeri. Billings. Two or three examples.

Aulopora? (Sp. undt.) Possibly the young state of a species of Syringopora.

Cyathophyllum (Heliophyllum) Halli, Edwards & Haime. One specimen.

" (Acervularia) Davidsoni, " " " "

Cystiphyllum. (Sp. undt.) A fragment, shewing only the internal and generic characters.

Diphyphyllum (Eridophyllum) Simcoense, Billings. A typical but rather small form of this species.

Phillipsastrwa Vernueili, Edwards & Haime. Two characteristic fragments.

Zaphrentis cornicula? Nicholson. Apparently the same as a species of Zaphrentis figured and described under this name by Dr. Nicholson on page 75 of his second "Report upon the Paleontology of the Province of Ontario," but most

es in

in its he

oal er et es.

oft or op. he

ok ite om

ve nd an

he irs to næ ne te.

es, el. th nd

ina lhe leh

nd

he

likely distinct from the Z. cornicula of Lesuer, which, as Mr. Billings pointed out long ago, is probably a Heliophyllum. Dr. Rominger, who regards Heliophyllum as syronymous with Cyathophyllum, refers Lesuer's species to the latter genus.

### POLYZOA.

Dictyonema. (Sp. undt.) A portion of a frond, showing the non-celluliferous side.

### BRACIIIOPODA.

Strophomena (Strophodonta) concava, Hall. A east of a ventral valve.

demissa, Conrad. One imperfect specimen, but with both valves and most of the test preserved.

Streptorhynchus? (Sp. undt.) A east of a ventral valve. 4

Orthis Vanuxemi, Hall.

" N. Sp. A small species, with a shallow sinus in the dorsal valve. Abundant and tolerably perfect, but always with the onter layer of the test exfoliated.

Atrypa reticularis, Linnæus. Common.

Spirifera sculptilis? Hall. Two detached valves, one dorsal, the other ventral. The hinge area is not visible, but in almost every other respect the specimens correspond with the description and figures of S. sculptilis.

Cyrtina Hamiltonensis, Hall. One nearly perfect example, with an unusually elongated foramen.

Rhynchonella pleiopleura, Courad. Two specimens.

### LAMELLIBRANCHIATA.

Leptodomus. (Sp. undt.) An immature left valve.

Conocardium trigonale, Conrad. Abundant.

Pterinea textilis, var. arenaria, Hall. A east of a left valve.

### GASTEROPODA.

Pleurotomaria. Two species. Too imperfect to be identified with any certainty.

### CEPHALOPODA.

Orthoceras. Two species. One, which is marked with narrow, rather distant, longitudinal ridges, may be a cast of O. profundum, Hall. The other has a nearly central, moniliform siphunele, and an apparently smooth surface.

### CRUSTACEA.

Phacops rana? Green. A east of the head of a trilobite which appears to belong to

The age of the rocks from which these fossils were collected is obviously Devonian and the horizon is probably nearly identical with that of the Corniferous formation of Ontario.

J. F. WHITEAVES.

Glacial phenomena.

Numerous additional observations were made in regard to the glacial phenomena on the route to Moose Factory. Although the strice are generally well preserved and conspicuous on rock-surfaces which have been protected by a covering of earth or water, yet in ings pointed egards *Helio*ecies to the

erous side.

ut with both

e. Abundant exfoliated.

ventral. The he specimens

sually elong-

certainty.


ather distant, e other has a n surface.

s to belong to

nsly Devonian niferous forma-

TEAVES.

gard to the although the rock-surfaces vater, yet in



Printed by GEO, E. DESBARATS.

From a Sketch by DR. BELL.

THE GREAT STONE "CONJURING HOUSE," MISSINAIBI RIVER,

SHOWING POST-GLACIAL DENUDATION.

several places there are evidences that a considerable destruction of Rock the solid rock has taken place since the glacial period. Probably the most remarkable of these locations is the Conjuring-house Rapid, where the river passes through a crooked gorge with rugged sides, excavated in the garnet-bearing micaceous gneiss, which here strikes N. 80° E. A curious angular pillar forty or fifty feet high stands perpendicularly in the middle of the rapid. Its proportions resemble, on a large scale, those of the Indian medicine-man's conjuring-house, from which circumstance it derives its name, and the Indians regard it with superstitious veneration. This gorge and pillar are represented in the sketch on the next page.

lisintegration.

In the bed of the Moose River, near the north side and just below Jaw of the forks, 46 miles from Moose Factory, a mastodon's jaw with one of the teeth was found by an Indian, who broke out the tooth with his axe and carried it to Moose Factory. Loose pieces of lignite are very abundant in the bed of the river at this locality, and it probably exists here in situ under the debris forming the bottom of the stream.

As mentioned in my report for 1875, marine shells were observed in Marine shells. the drift clays in various places all along the river from its mouth to Round Bay at the foot of the great Laurentian and Huronian plateau, 127 miles from Moose Factory, and elevated about 300 feet above the Upwards of a dozen species were found at the mouth of the river, but the number diminishes in ascending the stream, and only two appear to persist to Round Bay, namely, Saxicava rugosa and Macoma fragilis (Tellina grænlandica).

SOIL OF THE COUNTRY BETWEEN LAKE SUPERIOR AND JAMES' BAY.

In my report for 1875, I gave a general account of the soil, &c., in the region between the great lakes and James' Bay. Following soil. the canoe-route from Michipicoten to Moose Factory, the country is more or less rocky as far as Missinaibi Lake, yet even in this section the proportion of rock-surface to the whole area may be comparatively Rock-surface. small. But after passing the "Swampy Grounds," north of Missinaibi Lake, the traveller cannot fail to be struck by the abundance and the general fertility of the soil exposed in the banks of the Missinaibi and Moose Rivers all the way to Moose Factory. It consists mostly of a brownish, somewhat gravelly loam or earth, resting upon "till," and sometimes upon stratified clays or the solid rock, which, however, is seldom seen, except at the principal rapids and falls. But in the central third of the section between Lake Superior and James' Bay, or from the Brunswick to the Long Portage, a light-colored clay Light-colored usually forms the surface. I examined the country for a mile or two clay. back from the river in several places for the special purpose of ascer-

taining the nature of the soil, and found it excellent in all cases, but tending to become more swampy in receeding from the river in the Devonian region below the Long Portage. Samples of the soil were collected in a few places for subsequent examination. In traversing such a great extent of almost unbroken wilderness, one is apt to forget the possible value of this vast region for agricultural purposes. But the examples of the farms at New Brnnswick House and Moose Factory shew, upon a small scale, what might be extended over a great part of the country. I have no doubt that at some future time this territory will support a large population.

Agricultural

### RETURN JOURNEY.

As already stated, Cape Dufferin was the most northern point which we reached on our voyage up the Eastmain coast. Turning southward on the 24th of August, we again reached Moose Factory on the 22nd of September, and learned that the Hudson's Bay Company's ship had tailed for London two weeks before our arrival, which was somewhat carlier than the usual date of leaving. While the necessary preparations for our return by Michipicoten were being made, I surveyed the mouth of Moose River and the vicinity of Moose Factory, and made daily observations for latitude at this post. Leaving Moose on Monday, October 1st, we reached Michipicoten on Monday the 22nd of the same month (having occupied just three weeks on the trip), and I arrived at Montreal on the 1st of November. Having thus briefly sketched our journeys in connection with the season's operations, I now propose to give a short account of the principal results in reference to the Eastmain coast. The great object of the expedition was of course to ascertain the nature and geographical distribution of the rock-formations in the region explored, and to determine the probability, or otherwise, of the existence of valuable minerals. But as already mentioned, I also made what topographical surveys were possible, and obtained, in addition, a large amount of information in regard to the soil and general contour of the country, the characters of the rivers and coasts, the climate, timber, and vegetation, fisheries, natural history and botany of the regions visited, the aboriginies, and, in fact, in regard to all matters which might, at any time, be of interest to the public.

Summary of results.

Survey of

mouth of Moose River.

### GEOLOGY OF THE EASTMAIN COAST.

Laurentian series. Laurentian Gneiss.—From Rupert's Bay to Cape Jones the geology of the coast is comparatively uninteresting: The rocks consist of Laurentian gneiss with a belt of Huronian schists at Cape Hope, and another at the Paint Hills. The gneiss presents a great variety of

characters in this distance, and although I noted descriptions of these , but for reference in many places, they may not be worth giving at length Average strike. the in the present report. The average strike at Rnpert's Bay was westwere north-westward, but in going towards Cape Jones it gradually changed rsing to north-west and north-north-west. The following examples of the Examples of orget character of the gneiss (briefly stated) with the strike at a number of character and strike. But localities, arranged from south to north, may serve instead of a more **I**oose extended description. The directions refer to the magnetic meridian: great this

•	STRIKE.	
1. On S. W. point of Sherrick's Mount Island, gneiss is	O a little.	
composed of coarse white felspar and quartz with		
garnets, interstratified with silicious and micaecous		
beds; general appearance, light-colored	N. 70° W.	
2. 30 miles northward of Rupert's River, very massive coarse		
greenish and yellowish holding twisted masses of a		
hard black micaceous character. On the large scale it		
has a striking barred appearance	N. 70° W.	
3. 22 miles, bearing N. by E. from N. point of Sherrick's		
Mount Island (the interval being occupied by grey		
gneiss), it is hard, micaceous and hornblendic, with		
beds of white felspar and numerous disseminated crys-		
tals of the same minerals	N. 60° W.	
4. The prevalance of felspar characterizes the gneiss all the		
way from the last locality to the mouth of the East-		
main (or Slude) River, where the strike is	W.	
5. From 5 miles N. of Cape Hope to Paint Hills, 39 miles N.		
of it, grey and reddish grey	Cortorted.	
6. 11 miles N. of Paint Hills light pinkish grey massive		
gneiss	N. 60° W.	
7. 40 miles S. of Big River (Fort George) grey finely-marbled	NT 000 117	
gneiss, dips N. 70° E. < 25°	N. 20° W.	
8. From Big River for 10 miles southward, the gneiss is	N. 45° W.	
usually contorted. Average strike about	N. 40 W.	
9. (lovernor's Island in mouth of Big River, grey gneiss dips S. 35° W. < 45°	N. 55° W.	
10. Esquimaux Point, 1½ mile N. W. of Fort George and near	11. 55 11.	
the last locality, grey gneiss dips S. 80° E. $< 9^{\circ}$	N. 10° W.	
11. 14 miles N. of Governor's Island, reddish gneiss	N. 55° W.	
12. 18 miles N. of Governor's Island, reddish grey gneiss	N. 50° W.	
13. Islet 184 miles N. of Governor's Island; the lamination		
of grey gneiss is well marked. It holds black patches		
like embedded boulders	N. 65° W.	
14. 20 miles N. of Governor's Island, grey gneiss	N. 65° W.	
15. 21 2 " " " " "	N. 70° W.	
16. Wind-bound Point on N. side of North Fishing Creek and		
36 miles N. of Governor's Island, grey and red	N. 70° W.	
17. Extremity of Cape Jones, three varieties of gneiss; general		
strike	N. 33° W.	

parareyed r, and se on 22nd ), and riefly ons, I refervas of f the pro-But as

vhich ward **22**nd o had what

on in icters eries, , and, terest

were

ology ist of e, and ety of Huronian band of Cape Hope.

Huronian Bands.—On the extreme western point of Cape Hope (island), the rock consists of dark grey hornblendic schist with some lighter and more silicious belts. Most of the schist is divided into small lenticular forms, each surrounded by granular white calespar, which also occurs in patches and short veins. The rock is cut by numerous straggling veins of mixed calespar and quartz, intercalated with schist. Some of them are wide, but short. They run in various directions. No metallic ores were obtained in any of them.

Huronian band of the Paint Hills.

The Paint Hills occur on a point with several islands lying off it a a distance of about 39 miles north of Cape Hope. The most western or ontermost hill on the point appears to be the highest. It has an elevation of about 150 feet above the sea. Here the rounded rocks are in some places, especially along the north-west side, stained reddish and brownish and resemble smooth oxidized surfaces of metallic iron. In some parts they weather to a green color. The rocks at the hills themselves consist of micaecous and hornblendic silicious schists with epidote in crystals and patches and epidosite in masses of varying size. The schists are full of disseminated specks of white iron pyrites which also occurs in small veins of white quartz. They also contain a good deal of white ealespar in the form of partings in the joints and cleavage-planes and also as isolated patches, which might be called granular crystalline limestone. The cleavage runs in two directions—S. 60° W. and S. 40° W., and dips to the north-westward.

Schist conglemerates. On an islet half-a-mile north of the point, the rock is a dark grey mica-schist full of rounded pebbles of light grey fine grained granite, and of different varieties of silicious schists. The pebbles are mostly small, but some larger than the rest measured about eight inches in diameter. The cleavage runs east and west but the bedding strikes N. 10° W. This is clearly shown by a belt of large rounded pebbles and small boulders (the largest being two feet in diameter) closely crowded together; and also by a parallel band close by consisting of soft green schist, which cuts the cleavage of the schist-conglomerate like a vein. A vein of granite composed of reddish-white quartz and very large crystals of white felspar traverses the islet in the same direction. At about six miles northward of Paint Hills, the cleavage of a greenish schist, occurring on an islet, strikes N. 30° W., and dips to the northeastward at an angle of 70°. The breadth of this Huronian band at right angles to its course may be two or three miles.


Islands off Paint Hills. On the outermost islands, several miles to the south-eastward of the extremity of the point at the Paint Hills, the rocks consist of fine-grained dark greenish-grey hornblendic schist, with fine-grained silicious portions. Small veins of whitish granite also occur following the stratification which runs N. 30° W.

Cape Hope it with some divided into ite calespar, ek is ent by intercalated in in varion

ing off it a
nost western
It has an
ed rocks are
ned reddish
cetallic iron.
at the hills
schists with
arying size.
rites which
tain a good
joints and
t be called
lirections—

a dark grey and granite, are mostly at inches in g strikes N. sebbles and aly crowded soft green like a vein. very large section. At a greenish the northmu band at

ard of the ist of finene-grained following



VIEW OF EASTMAIN COAST, HUDSON'S BAY, LOOKING N. E., FROM A POINT TEN MILES S. W. OF LITTLE WHALE RIVER. Printed by Ggo. E. DESBARATS.

COLUMNAR TRAP RESTING ON DOLOMITES, QUARTZITES, &C., ALL DIPPING UNDER THE SEA.

In the above interval of the coast between Rupert's Bay and Cape Trap Dykes Jones, dykes of dark-colored heavy trap were observed in numerous places entting the gneiss. They varied from a few feet up to 80 feet or more in width. In all cases where their direction was taken it was found to be due north and south (magnetic). I have elsewhere referred Influence on to the influence of trap dykes in shaping out the present natural features of the regions to the northward of the great lakes (See Reports of the Geol. Survey, 1870, page 331, and 1875, page 315), and I have little doubt that these north-and-south dykes had something to do with producing the coast-line along which they occur.


General Character of the Coast .- The outline of the land from Ru- From Rupert's pert's Bay to Cape Jones is undulating and rather low. The coast is Jones fringed with a great number of islands with long points and peninsulas of the mainland among them. The water between these islands and points and for some distance out to sea is shallow. The majority of the islands are rather low and composed of boulders and shingle with few or no trees, but the solid rock occurs upon a large proportion of No regularity can be detected in the general arrangement of these islands. They present a kind of labyrinth, which it would be very difficult to map with accuracy, and which is not unlike that of the northern shore of the Georgian Bay, Lake Huron, except that on the east coast of James' Bay the water is shallower and shews evidence of receding rapidly, and the islands are, as above stated, mostly covered by boulders and shingle.

From the neighbourhood of Cape Jones, all the way to Cape Dufferin, From Cape Jones to Cape the coast is of a different character and the rocks are more varied and bufferin. interesting. The general outline of the land is higher and more uneven and it rises gradually as we go north all the way to the head of Manitounuck Sound. Here it becomes bold, rugged and often precipitons, and maintains this character nearly to the point at which we turned back.

The islands along this part of the coast run in regular chains, Chains of nearly parallel with the shore, of which the principal are the Manitounnek, Nastapoka and Hopewell chains. Long Island, which begins a few miles north-east of Cape Jones, and measures about thirty miles from one extremity to the other, also lies parallel to the shore.

Manitounuck Group of unaltered rocks.—The rocks of these islands Manitonnuck and of the main shore from Manitounuck Sound to a point north of group of rocks. Richmond Gulf, consist of an unaltered stratified series, in which I could detect no fossils, and which resemble the Nipigon rocks more closely than any other yet described in the Dominion. They might for convenience at present be called the Manitonnuck group. They are made up mostly of limestones (generally silicious and argilla-

ceons), sandstones and quartzites, shales, ironstones, amygdaloids and basalts. The strike corresponds with the general course of the shore and with the chains of islands. The dip is at a low angle (generally 4° or 5°) to seaward and consequently all the escarpments of the islands are on the side next the main shore, and those upon the latter all face inland. Many of the latter rise to a height of 700 feet or more above the level of the sea. At Little Whale River, a grey quartz conglomerate of great thickness occurs below these rocks; but the limestones, which are blaish-grey and generally silicious or argillaceons, are found in most localities at the base of the series. They usually occur in thick beds and contain cherty concretions having a concentric structure. The quartzites and sandstones come next in ascending order and also occur in massive beds. They vary in color from very light to very dark grey, and a few beds are reddish. Associated with the quartzites and overlying them is a series of cherts and shales mostly darkly colored. These are surmounted by a great thickness of amygdaloids of various kinds and by diorites of a basaltic character. The last mentioned rocks occur in patches on Long Island and as an almost continuous capping on top of the islands of the Manitounuek chain. From Manitounuek Sound to Richmond Gulf, the main shore consists of very massive beds of amygdaloid with the underlying basalts, shales, quartzites and limestones appearing in the cliffs at a greater or less distance inland.



Section near south-west fathemity of Long Island.

a. Overflow of columnan trap.

b. Ferruginous beds, slightly uncenformable to trap.

Nastapoka and Hopewell Islands.

The Nastapoka and Hopewell chains of islands consist of quartzites and shales with ironstone bands capped by basaltic diorites in some places. The general run of all these rocks is interrupted by numerons very low transverse anticlinals. The effect of this structure, under the powerful glacial demudation to which the whole country has been subjected, has been to cut out the channels between the islands and to give to each of the latter a crescent-like form, the convexity of each island being towards the main shore. The gaps through which Little

oids and
he shore
cenerally
of the
he latter
or more
quartz
but the
argilla-

They wing a next in color reddish. cherts a great pasaltic Island of the

Gulf, with ing in

zites some crous c the been

trap.

d to each ittle



HILLS ON SOUTH SIDE OF LITTLE WHALE RIVER, EASTMAIN, HUDSON'S BAY.

TRAP., POLOMITES, QUARTILIES AND SHALES. RESTING ON SANDSTONES AND FONGLOMERATES.

Whale River and other streams find their way to the sea, have also had a similar origin. There are also many similar gaps in the hills, which were at one time occupied by water, but which are now more or less filled up with sand or shingle, and some of them are elevated to a considerable height above the sea-level.

Instead of describing the rocks of the various islands of the Nastapoka chain and of the mainland opposite to them, I shall give a few representative sections, which will be more convenient for reference. Other details of the geology are given on the accompanying map.

The following is an approximate ascending section of the rocks Section north exposed in the cliffs in the vicinity of the lead mine, three miles Whale River. north-eastward of the Hudson's Bay Company's establishment at Little Whale River:-

	FEET.
Massive compact bluish dolomites, with chert, of which are exposed	
about	70
The lead-bearing band of a similar character to the last, but somewhat	
drnsy	30
Thick-bedded bluish-grey dolomite	20
Interval concealed, about	100
Dark flaggy argillites and shales	40
Flesh-colored, pink and grey quartzites	60
Trap-overflow in five layers, about 250 feet in all, of which there are ex-	
posed near the lead mine about	50
	370

The general appearance of these cliffs, and the great trappean overflow which surmounts them, is shown in the accompanying view. The above section begins on high ground, and the total elevation of the top of the cliff of rudely columnar basalt, followed by amygdaloid, is probably upwards of 700 feet above the sea.

On the opposite or south side of the Little Whale River, some of the Section south hills appear to be over 1,000 feet high. An approximate ascending whale River. section of the cliffs shown in the accompanying view would be as follows:-

	FEET.
Coarse grey and reddish-grey somewhat altered sandstone with conglo-	
merate layers, and conglomerate with sandstone layers; the	
pebbles are mostly quartz. The total thickness is probably	
double that exposed at the base, namely	150
Concealed, but probably a continuation of the last, overlaid by bluish-	
grey dolomite	350
The lead-bearing band of compact bluish-grey dolomite	35
Massive blue dolomite	30
Concealed about	300
9	

Yellow-weathering compact blue dolomite	FEET.
Single band of solid grey sandstone	5
Thinly-bedded grey sandstone, with ripple-marks, and hard flaggy	
and shaly argillite	100
Bluish-grey diorite, porphyritic in parts—least thickness	50
	1060

Castle Peninsula.

In the south-western part of Richmond Gulf, and on the north side of the outlet, a remarkable castle-like peninsula rises to a height of seven or eight hundred feet. The lower part consists of coarse grey sandstone passing into conglomerate, with white quartz pebbles, like that of Little Whale River, while the upper part consists of limestones slightly unconformable to the sandstones, and all capped with trap. On the same side, and between the Castle Peninsula and the narrowest part of the outlet, a boss of Laurentian gneiss, about 100 feet high, protrudes through the sandstones and limestones, as shewn in the accompanying section.






SECTION ON SOUTH SIDE OF CASTLE PENINSULA.

a. Overflow of columnar trap.
b. Dolomite, upturned in approaching gneiss.
c. Sandstone and conglomerate, unconformable to dolomite.
d. Boss of gneiss with sandy bay to east.

On the south side of the outlet of the gulf the following approximate Section at Richmond Gulf ascending section of rocks is seen rising from the level of the sea:—

	FEET.
Coarse greyish sandstones, upwards of	400
Amygdaloidal trap	150
Bluish, grey and drab dolomites	60
The lead-bearing band of bluish drusy dolomite	20
Thick-bedded bluish dolomite	30
Grey quartzites and argillites	100
Basaltic diorite (followed elsewhere by amygdaloids)	200
	060




Printed by GEO. E. DESBARATS.

From a Sketch by DR. BELL.

CASTLE PENINSULA AND OUTLET OF RICHMOND GULF, HUDSON'S BAY, LOOKING WESTWARD.

COLUMNAR TRAP. RESTING ON DOLOMITES AND QUARTZITES WITH CONGLOMERATES AND SANDSTONES AT THE BASE.



Upon some of the islands in Richmond Gulf, and on its south-eastern shores, reddish-grey quartzites occur, which are generally thinly-bedded and somewhat disturbed. The group of rocks above described appears to overlie them unconformably. These quartzites may, perhaps, be of Huronian age. On the southern side of the gulf a massive crystalline supposed greenish diorite is exposed, which may also be classified as Huronian.

In the high hills to the southward, the upper rocks, at a distance of about two miles from the outlet, dip about N. W. < 6°, while those below them, supposed to be the coarse sandstones, dip about S.  $< 5^{\circ}$ , shewing a want of conformity, with an angle between the stratification of the two sets of 11°.

The lead-bearing band appears to be frequently exposed in the Lead-bearing band. escarpments from Manitounuck Sound to Richmond Gulf, and along the west side of the latter. Although comparatively thin, it is probably continuous in the above interval, and from its richness in galena may prove of economic importance.

The last of the above sections may be taken as a fair representation of the rocks which form the high and narrow tongue of land, which separates Richmond Gulf from the open sea, and also the first ridge or range of hills all along the coast to the southward as far as the head of Manitounuck Sound. The dip to the westward is very uniform at Uniform dip. an angle of about 5°, and the upper beds, which slope under the water all along the outside shore of this narrow peninsula, as well as the continuation of the similar coast to the southward nearly to Mannitonnuck Sound, are amygdaloidal and usually thickly studded with coarse agates, many of which are very large. They also hold occasional patches of iron pyrites of a enrious vesicular variety. Isolated masses Epidetic conof epidosite, from two to twenty feet in diameter, are very common m these amygdaloids. \*They appear to be of a seggregated or concretionary character. The proportion of the epidote and the intensity of the green colour gradually increase from the circumference to the centre of each mass. On the extensive bare rock-surfaces along the sea-shore, they generally break up, under the weather, into angular fragments which become removed by some natural process leaving round pits or holes to mark the former positions of the epidotic masses.

The Nastapoka chain of Islands begins near Little Whale River and Nastapoka runs northward, nearly parallel to the coast, for about ninety miles. It consists of fourteen principal islands, all of a crescent-like form, narrow and destitute of trees, with numerons smaller islands between them. Some of them are five or six miles long. Their distance from the main shore varies from two and one-half to five miles. The general dip is westward towards the open sea at angles varying between about 3° and 6°. The structure of each island resembles that of all the

Section at Belanger's Island. others, the rocks of the whole chain belonging to one set, illustrated by the sections which follow. The first represents approximately, in ascending order, the strata of Belanger's Island, lying off the entrance to Richmond Gulf, the most southern large island of the chain.

	FEET.
1. Bluish dolomite, weathering yellow, all in large concentric masses	
with olive-green slate between. These large masses are again	
formed of small concentric concretions, two to six inches in	
diameter	10
2. Olive-green silicious slate	20
3. Interval of coneealment, thirty or forty chains wide, between the	
eastern edge of the island and the base of the talus, occupied	
by numerous small ridges and ancient beaches of coarse	
shingle up to forty feet above the sea, which with a dip of 5°	
would represent a thickness of about	200
4. Greenish silicious, shale with grey quartzose sandstone	150
5. Single band of light grey sandstone	10
6. Grey quartzose sandstones interstratified with greenish silicious	
shales	105
7. Black slate, some of which splits into good flags	15
8. Highly ferruginous impure dolomitic band	10
9. Drab-colored manganiferous spathic ironstone in thin bands, some	
of which weather brown and others black	18
	F00
	538

The upper part of this section forms a cliff rising nearly perpendicularly to a height of 348 feet above the sea. A few chains north of the position of number two in the line of section, some grey arenaceous beds hold small veins of a beautiful olive-green chalcedony resembling jade.

Flint Island.


Iron Ore.

Flint Island, which is of small size, lies three-quarters of a mile south of Belanger's Island. The rocks here dip S. 80° W. (mag.) < about 7°, and consist of forty feet of grey sandstone, overlaid by sixty feet of felsitic slates and argillites, all capped by thirty feet of beds of manganiferous spathic iron interstratified with greenish argillaceous sandstone. The iron ore, which is in great abundance, divides into thin beds, generally weathering black, and the surfaces have a curions finely reticulated appearance resembling honey-comb. One of the specimens of this ore collected on Flint Island, is found by Dr. Harrington to contain 25.44 per cent. of metallic iron and over twenty-four per cent. of earbonate of manganese. These ores are found in great quantities throughout the whole of the Nastapoka chain of islands and will be again referred to in the section on economic minerals. The lower strata of Flint Island are cut by a vein of white quartz from two to twelve inches thick containing much coarsely crystalline siderite which turns black on exposure to the weather.

c-of a-ny

le <br/>ty of us to

us
ocon
nt.
ies
be
rer
to
ch



VIEW OF THE OUTER AND INNER "BARNS," LAKE NIPIGON, FROM THE MOUTH OF THE WABINOSH RIVER. From a Sketch by DR. RELL. FOLUMNAR TRAP, RESTING ON POLOMITES, QUARTZITES AND SHALES.

The southern point of the second Nastapoka Island, between four Sections at and five miles west of the outlet of Richmond Gulf, presents the poka Island. following ascending section:-

	FEET.
Greenish-grey felsitic slate	20
Greenish sandstone. The surfaces are so completely stained with oxide	
of iron that the debris resembles a pile of hematite	50
Yellow-and-black weathering manganiferous and spathle ironstone beds.	10
Grey calcareous sandstone with chert	40
	120

This section represents the uppermost strata of the island. At the highest point on its eastern side the following approximate ascending section is presented in a cliff facing the mainland:—

Hard grey, rather thinly-bedded sandstones, with greenish shaly	FEET.
partings	120
Dark greenish-grey massive felsite slate	40
Dark-green argillaceous sandstone, with glossy black surfaces	50
Greyish sandstones with shales—say	90
	300

About three-quarters of a mile north of this place an isolated rock, Islet of dolowhich we called Gull Islet, rises a few feet above the level of the sea. It consists of massive grey dolomite, full of patches of black chert, and may occupy a place near the horizon of the dolomite at the base of the section of Belanger's Island.

COLUMNAR | HAP, HESTING ON POLOMITES, CUARTZITES AND SHALES

Total thickness

Since the strata of the Nastapoka Islands and of the mainland opposite are comparatively undisturbed and have the same strike and dip, it may be assumed that the measures conecaled under Nastapoka Sound are conformable, and would amount to about 1,000 feet in vertical thickness. This, with a minimum of 1,200 feet to represent the strata around Richmond Gulf, and 600 for the rocks of the Nastapoka Islands, would give a total of 2,800 feet as the thickness of the whole (Manitounuck) group on this part of the coast. Not only do the rocks of this group, as a whole, bear a lithological resemblance to those of the Nipigon series, but there is a similarity in the landscapes Nipigon series. to which they give rise, which is especially noticeable in the style of cliffs formed by the rudely columnar traps of the two sets, as may be seen by comparing the accompanying sketch, taken at the mouth of the Wabinosh River, on Lake Nipigon, with those representing the escarpments at Little Whale River.

On one of the islands of the Nastapoka group, which we called Section at Davieau's Island, about sixty miles north of the inlet of Richmond Island. Gulf, the following approximate ascending section was measured.

The greatest vertical height of the island is 270 feet. It lies two and a-half miles from the main shore, which here consists of Laurentian gneiss:—

Greenish-grey tine-grained quartzose sandstone	FEET.
Black slates	50
Grey sandstone	
Black slates	
Band of red chalcedony	7
Black slates and dark greenish-grey shaly sandstone, with magnetic	
irou	130
Manganiferous spathle ironstone beds, weathering yellow	20
	322

In continuation of the Nastapoka group is an island lying between two and three miles off the main shore, with a length of six or seven miles, beginning opposite the mouth of the Langlands River. About fifteen miles further north is a somewhat smaller island, lying about two miles off shore. These two islands and the northern half of the Trappean overlast Nastapoka Island, to the south of them, are capped by a considerable thickness of trap, which would apparently occupy a higher place in the series than any of the strata of the preceding sections.

Gneiss begins on mainland. The unaltered rocks, above described, terminate on the mainland (in going northward) between Richmond Gulf and the Nastapoka River, and beyond this limit, Lanrentian gneiss holds the shore all the way to Cape Dufferin.

Hopewell Islands. The Hopewell chain consists of ten principal islands lying between Hopewell Point and Cape Dufferin. They resemble the Nastapoka Islands in form and appearance, but are not so high, and most of them lie closer to the mainland. The rocks of which they are composed appear to be equivalent to the upper strata of the Nastapoka chain. The characters and arrangement of these rocks will be best illustrated by a few sections taken in different parts of the group. The following represents an approximate ascending section on the landward side of the first large island, at a point two miles north-west of the extremity of Hopewell Point:—

Sections on Hopewell Islands.

	FEET.
Black slate	30
Dark-grey thinly-bedded sandstone	30
Massive light-grey sandstone	10
Black shale with two bands of dark-grey quartzite and one band (three	
feet thick) of iroustone	40
Fine-grained dark greenish grey trap (maximum of this locality)	40
	150

On the largest island in the centre of Hopewell Sound, between the


middle of the second island of the chain and the mainland, the following ascending section occurs:—

Black slate and grey quartzite—about	60
	160

At a point, on the landward side of the fifth large island of the group, about three-quarters of a mile north-west of a very narrow strait separating it from the main shore, the following approximate ascending section was measured:—

	FF
Black slates and grey quartzose sandstone	3
Light-grey quartzose sandstone	4
Black slate	
Massive dark-grey quartzite	
Very dark coarsely columnar trap,	4
	- 1 '

All the islands of the group have a similar structure, but the relative proportions of the different strata vary somewhat in passing from one to another. The appearance of the inner side of these islands is illustrated by the accompanying sketch, which represents a view northwestward up the first island from near Hopewell Point.



VIEW OF NORTH-EAST SIDE OF FIRST HOPEWELL ISLAND.

a. Overflow of columnar trap.
 b. Quartzites and black slates.

c. Hopewell Sound. d. Main shore—Gneiss.

#### ECONOMIC MINERALS.

Owing to the undisturbed nature of the rocks above described, Metalliferous mineral veius are of rare occurrence among them. The few which we

nd an

een zen out

the sidher and

all

een
oka
em
esed
uin.
eted
ing

rity r.

the

observed were generally small and consisted principally of quartz and calespar, with either no metallic minerals at all or only crystals and patches of iron pyrites and siderite and occasional specks of copper pyrites.

Lead.

Lead. In the lower part of the magnesian limestone portion of the series, there is a band about twenty-five feet in thickness of an open or drusy character in which galena, in bunches, occurs in sufficient quantities to be of economic value. In 1858-59, the Hudson's Bay Company obtained nine tons of this ore from numerous small openings which were made about three miles north-east of their establishment at Little Whale River: but it appears to be equally or more abundant in some spots in the same band of limestone on the south side of the river. This band is traceable to Richmond Gulf, at the entrance of which I found banches of galena in it, which would weigh upwards of a hundred pounds. Specimens from 'the mine' on the north side of Little Whale River which I brought to Montreal in 1875 were found by Dr. Harrington to contain 5.104 onnces of silver to the ton of ore. That from the south side of the inlet of Richmond Gulf he finds to contain, when separated from the gangue, 12.03 ounces of silver in every 2,000 lbs of the ore.

Copper.

Copper. I was presented with some specimens of pure copper pyrites, associated with calcspar and quartz crystals, said to have been collected in the vicinity of Richmond Gulf, and 1 found specks of the same mineral in small calcspar veins about one mile north of the entrance to the Gulf. On the landward side of Long Island, about three miles from its south-western extremity, numerous small veins of calcspar and other minerals, which cut the trap, contain specks and small patches of copper pyrites.

Gold.

Gold. Dr. Harrington has found traces of this metal in the iron pyrites which I collected from a small vein cutting the gneiss on a point about one mile south of Great Whale River and also in that from other small veins in the dolomite which forms Dog Island close to the main shore a few miles north of Cape Jones. The drift of the Little Whale River valley appeared to show indications of alluvial gold, but numerous pannings at the first fall and elsewhere failed to bring any of the precious metal to light.

Silver.

Silver. Besides the silver in the galena already referred to, this metal was found by Dr. Harrington in the proportion of 0.145 of an ounce to the ton, along with the traces of gold, in the pyrites from both of the above localities. Small veins of pyrites similar to those of Dog Island occur in the similar dolonites in numerons places along the coast. The dolonite on the sonth-western side of the southernmost of the two islands which form Teska Harbour is

traversed by a group of small parallel veins of white calespar with iron pyrites all lying close together and measuring from twenty to flfty feet in width. The group runs N, 35° W, and S, 35° E. (mag.) and underlies to the S. W, at an angle of 10° from the perpendicular. The dolomite between the veins of the group is broken into small angular pieces.

Zinc. Blende is found with calespar in small veins entting the Zinc. dolomites on the south side of Little Whale River, and in crystals along with the bunches of galena in the lead-bearing band in other localities. Although it was nowhere seen in economic quantities, its existence is worth noting, as it may be found to occur in larger abundance on this part of the coast.

Iron. The spathic iron-stone bands which have been shown to form Iron. the uppermost rocks (with the exception of the trap in the three northern islands) of the whole of the Nastapoka chain are found by Dr. Harrington to constitute valuable ores of iron. An average specimen of a compact variety from Flint Island, he finds to contain 25.44 per cent. of metallic iron and newards of twenty-four per cent. of earbonate of manganese. A crystalline variety from Davieau's Island gave 27.83 per cent. of metallic iron. These spathic ores form a band which would average not less than twenty feet in thickness throughout the whole group of islands, which, as already stated, have a length of about ninety miles exclusive of the more northern islands. The band is divided into layers of a few inches in thickness. The colonr, on fresh fracture, presents various shades of drab, buff and brown. The surfaces weather black and various shades of brown. All the beds may not be equally rich but the greater part of them on all the islands visited appear to be sufficiently so to constitute a valuable ore for the manufacture of spiegeleisen. The enormous abundance of the ore is its great feature. Forming the appearmost band on nearly all these large islands, where the dip is so low and the underlying strata confined to the cliffs along their eastern sides, the iron-stone beds are spread over the greater part of their area, which, in the aggregate amounts to many thousands of acres. The islands being destitute of timber and the rocks much shattered by the frost, &c., the ore, ready broken, may be gathered up in inexhaustible quantities. The islands offer good shelter for vessels and the ore might be conveniently loaded in many places.

Along the landward side of Long Island for three miles from its sonth-western extremity, highly ferruginous beds, varying from ten to fifty feet thick, some of which may be valuable as ores of iron, are seen near the water's edge, overlying sandstones and shales and underlying compact trap. On an island about one mile long and situated half a

ron

a

om

the

ttle

but

my

ind

und

per

the

01

ent

lay 1ga

ent

the

of of

of'

md

re.

to

in

lel.

een

the

the

out s of

 $\operatorname{md}$ 

his of ites ilar ons

of is

20

mile south-west of the southern extremity of Long Island, a ferruginous band is seen in a similar position and another higher up, between two thick layers of trap.

Loose masses of a shaly, somewhat argillaceous, bright red hematite were found along the coast in the vicinity of Richmond Gulf and they may have been derived from some of the red bands interstratified with the sandstones, quartzites, &c., among the lower strata around the Gulf.

Magnetic iron-sand is washed out of the drift, in considerable quantities at various places along the coast, such as Great and Little Whale Rivers, near Little Cape Jones and near Langlands River.

Manganese. The spathic iron ores above described being so rich in carbonate of manganese, the black oxide of the metal may be reasonably looked for in some parts of their distribution. The high percentage of manganese in these ores, as already stated, will render them valuable for the manufacture of spiegeleisen, and owing to their abundance and accessibility they may some day be found worth carrying to Europe or the United States.

In my report for 1875, page 324, it was stated that a specimen of black crystalline siderite from near Little Whale River, which had been given to me, contained rather a large amount of manganese.

Molybdenum. At Great Whale River I was presented with a specimen of molybdenite said to have been found in the neighbourhood.

Pyrites. Veins of iron pyrites, in several places along the coast, were mentioned in reference to the occurrence of gold and silver. I also found it in patches in the amygdaloids in the neighbourhood of Richmond Gulf. In 1875 specimens of massive and other varieties of iron pyrites from the region about Little Whale River were presented to me.

Ornamental Stones.—Among the stones fit for polishing for ornamental purposes may be mentioned the agates, earnelians, epidosites and porphyries of the trappean rocks between the Manitounuck and Nastapoka Sounds. The agates are very abundant in the amygdaloids, and are often of large size, but they are mostly coarse, poorly coloured, and, on trial by different lapidaries, it is found difficult to give them a high polish. The red chalcedony, which occurs as a bed on Davieau's and other islands of the Nastapoka chain, and the olivegreen chalcedony, resembling jade, which was found in small veins on Belanger's Island, are suitable for polishing as ornamental stones. The rare mineral axinite, which had never before been observed in situ in the Dominion, was discovered in small veins in the trap on the coast, about one mile and a-half south of the mouth of Little Whale River, in crystals, along with quartz, calcspar, epidote, chlorite and asbetsos, and also in the granular form. Both forms are of a purple colour,

Manganese.

Molybdenum.

Pyrites.

Ornamental Stones. rug-

ween

atite they

with

Gulf.

rable

ittle

eh in ason-

ıtage nable

e and

pe or

en of

had

imen

coast,

r. I od of

es of

ented

orna-

osites and

ygda-

oorly ılt to

a bed

olive-

ns on

The

itu in

coast, River,

etsos,

olour,

and the granular variety takes a high polish. Red jasper, with "floating" particles, like that of the Nipigon series near Thunder Bay, Lake Superior, is found on Long Island. A greyish-green argillite with black streaks, like that which was used by the ancient Indians of Canada for making ceremonial and other implements, was found in a eliff on the north side of Little Whale River. The transparent quartz crystals which abound in the druses of the lead-bearing band of Little Whale River, &c., may be mentioned in this connection. A soft green stone, like serpentine, which the Indians carve into tobacco pipes, is said to be obtained a few miles north of Fort George, but I was unable to find the spot. The rocks in the neighbourhood are Laurentian gueiss.

Dolomite for calcining.—The bluish and greyish dolomites, which are calcining. so abundant towards the base of the Manitounuck group, are found by Dr. Harrington to contain very little insoluble matter, and to be pure dolomites, well-snited for the manufacture of lime and mortar.

Hydraulic Cement-stone.—On Belanger's Island and also on White Hydraulic Bear Island I found a very dark-grey compact rock in rather thin beds, having a conchoidal fracture, and weathering to a bright yellowishbrown colour, which would apparently make an excellent hydraulic cement. Beds, which appear to be suitable for the same purpose, are found in several of the Nastapoka Islands.

Building Stones.—Good building stones, in considerable variety, are Building Stones met with on the islands all the way from Cape Jones to Cape Dufferin, and on the mainland from Great Whale River nearly to the Nastapoka River. The more massive kinds are found among the dolomites and sandstones or quartzites already described. Although there is little probability of building stones ever being required to any considerable extent on the Eastmain coast, I montion them, and also the materials for making mortar and eement, as there is a possibility of their being wanted in other parts to which they might be most conveniently shipped from this region.

Brick Clays .- For the reason just stated, I may also mention that Brick Clays. elays, apparently well-suited for making bricks, occur on the banks of the Little and Great Whale Rivers, and in the valleys of some of the smaller streams entering the sea along this part of the coast, as well as in those of nearly all the rivers further south.

Asbestos was found in small quantities with the axinite, already Asbestos. referred to, about a mile and a-half south of Little Whale River. It was described as occurring in larger quantities elsewhere on the coast, but the localities were not ascertained.

Soapstone .- The Esquimaux of the east coast and the islands of Soapstone. Hudson's Bay use a grey soapstone for making all their kettles and

lamps, which are frequently more than two feet in length. It is of a tough and durable variety. I have seen holes in several of their kettles, after long use, successfully patched by inserting new pieces of stone cemented with clay. As nearly as I could ascertain from them, the soapstone is obtained not far from Mosquito Bay, latitude 60° 45′.

Flagstones.

Flagstones.—The black slates and flaggy felsites which abound in the Nastapoka Islands, and some of the thinly-bedded sandstones of the Manitounuek Islands and Richmond Gulf, would make excellent flagstones.

Anthraeite.

Anthracite.—The existence of this valuable mineral on Long Island was referred to in my report for 1877, page 325. It has a conchoidal fracture and bright lustre, and was found by Mr. Hoffmann to contain 94.91 per cent. of fixed carbon and only 0.35 per cent. of ash. It is probable that it does not occur as a seam of altered bituminous coal like ordinary anthracite, but rather as resulting from hardened pitch or a mineral like Albertite, by the loss of its bitumen; and may not exist in large quantities. I was prevented by circumstances from visiting the locality at which it is found, which is said to be on Long Island, at four or five miles from its south-western extremity.

Petroleum.

Petroleum.—On the Abittibi River, which was explored by one of my assistants in connection with the work of the season, bituminous limestones and earbonaceous shales were found, belonging to the Devonian formation, which have a strong resemblance to the petroleum-bearing strata of the same age in the Athabaska-Mackenzie valley. These rocks occur all along the Abittibi between twenty-nine and thirty-nine miles from its mouth, and in one place the limestone contains a little free petroleum.

#### SOIL OF EASTMAIN.

Soil.

Along the east side of James' Bay, from the vicinity of Rupert's House to Cape Jones, there is a strip of country, averaging perhaps twenty to thirty miles in width from the sea shore, which, from all that I could learn from others or observe myseif, appears as if it might, some day, have a certain agricultural value. Viewed from the bay, it has a gently undulating aspect, and slopes gradually down to the shore. It is wooded with spruce, tamarac, poplars, and small white birch. At Fort George I saw a quantity of good spruce logs which had been brought down the Big River for building purposes. Many of them measured two feet in diameter at the butt, and their average age, judging by the rings of growth, was nearly 100 years. The soil of the strip of country just described is generally sandy, often underlaid by stratified greyish clays, which occasionally come to the surface; with boulder-drift, or solid rock beneath all, but either of these also sometimes forms the

Logs.

surface show t Hudso the pu were i

As s from t worse, possib the co the ac

The mostly old sp on an distribution of the control of the control

Augutime.
The was v
Lake who with journ of M

our Sept aturfive surface. The gardens of Rupert's House, Eastmain and Fort George Gardens. show that potatoes and all the ordinary vegetables thrive well. The Hudson's Bay Company's establishment at Eastmain is maintained for the purpoe of raising stock. The eattle and sheep which we saw there Cattle. were in excellent condition.

#### CLIMATE AND TIMBER.

As stated in my report for 1875, the climate, in going northward Climate and from the height of land beyond Lake Superior, does not appear to get worse, but rather to improve, till James' Bay is reached. Among other possible causes, this is owing to the constantly decreasing elevation of the country, the greater length of the summer day in the north, and the accumulation of warm river-water in the head of James' Bay.

The original timber along the lower stretch of Moose River has been mostly burnt within the last fifty or sixty years, but whenever the old spruces have escaped, they are of a larger growth than those seen on any other part of the route from Michipicoten. In regard to the distribution of the timber, it is a curious fact that small white elms Northern appear below the Long Portage of the Missinaibi branch of the Moose, after having been last seen on the lower parts of the Miehipicoten River near Lake Superior. The northern limit of the white eedar is just south of Rupert's House. At Great Whale River, the white birch exists only as a large shrub. The poplars disappear between Fort George and this river. The tamarac was found nearly as far north as the spruce, which is last seen on the coast near the northern part of Richmond Gulf. The latter tree, however, is said to extend much further north at a distance back from the sea.

During our journey up the coast and back, in the months of July, Weather. August and September, we enjoyed very fine weather the most of the time. There was very little rain and only two or three days of fog. The prevailing winds were from the southward and the temperature was warm and pleasant. The superiority of the weather over that of Lake Superior was a subject of frequent remark among my "voyageurs," who had been accustomed to that lake all their lives. We saw no ice, with the exception of a little "bay ice" at the commencement of our journey, which had been driven in to the neighbourhood of the mouth of Moose River after northerly winds had prevailed for many days.

ıt.

ıe

I took the temperature of the sea upwards of twenty times during Temperature of our voyage, which extended over the greater part of July, August and September, and found it to average 53° Fah. I also noted the temperature of the rivers which we visited, and found that of the average of five of them to be 61° Fah. We bathed in the salt water almost daily, Sea bathing. and found the temperature agreeable.

Table of temperatures. The following table gives the result of the above observations and also the temperature of the air at the different times at which they were made. The Fahrenheit thermometer was used, and whenever the sea happened to be calm the instrument was lowered to a depth of three or four feet below the surface:—

Temperature of the Sea, Rivers and Air along the Eastmain Coast in 1877.

		DAT	E.	Н	our.	River.	SEA.	Air in Shade.
2	Eastmain River, two miles up	July "	11 15	10 9.3	A.M.	61° 59°		48° 66°
3	Middle of great bay south of Cape	"	15	2	P. M.		59°	$72^{\circ}$
4	Hope Twenty-five miles north of Cape Hope	"	16	12.3	10 a		47°	65°
5	Eight miles south of Big River	44	17	5	и		47°	57°
6	Month of Big River	16	17	7	"	63°		63°
7	Twenty miles north of Big River	"	18	4	ш		57°	62°
8	Wind-bound Point, thirty-five miles				"	ļ	53°	70°
	north of Big River	"	19	2	"		45°	58°
9	Ten miles E. N. E. of Cape Jones	"	$^{24}$	4			45	<b>J</b> O
10	Thirty-six miles north-eastward of	"	25	7	"		52°	73°
	Cape Jones		40	١,			"-	
11	Fifty-three miles north-eastward of	и	26	12.	30 "		48°	$82^{\circ}$
12	Cape Jones Black Whale Harbour	"	26	9	"		53°	ł
13	Great Whale River opposite H. B. Co's							
13	Post	٠.	28	1	".	68°		82°
14	Do after two cold windy days	"	30	9	"	59°	İ	48°
15	Open sea, forty miles N. of Great							700
•	Whale River	Aug	ς. 1	6	"		53°	70°
16	"Second" River at fifty-one miles					200		1
	north of Great Whale River	6	2		A.M	. 63°	52°	
17	Off do	"	2 9		10		61°	68°
18	South side Richmond Gulf	1	υ	111.	30 .		"	"
19	South point Cairn Mountain Island Richmond Gulf	" "	9	3	P.M		62°	$72^{\circ}$
12.0	Opposite Last or northern Nastapoka		·	Ţ		"	1	
20	Island		16	3	44		50°	
21	Land-locked Harbour	6	17	111.	30 А.м		55°	
22	South-east of last Nastapoka Island .	"	25	12	.30 р.м		53°	65°
23	Middle of Nastapoka Sd. between N	.]		1			1	
	River and Salmon Fishery Cove.		26	3   2	44		53°	70°
24	Midway between Inlet of Richmone	1			"		579	65°
	Gulf and Belanger's Island	. "	27	7   6	•••		31	1 00
25	Open sea between Great Whale River	r	ot.	ı   11			52	53°
	and Manitounuck Sound	Ser	π.	'   ' '	A.B	11	102	00
26	Great Whale River opposite H. B. Co	"		2 2	P.1	r. 54°		59°
0.7	Post Off Esquimaux Harbour	. !			.30 "		53	56°
27		y		6 3			51	58°
$\frac{28}{29}$		. 1 4	1:			1. 59°		51°
30		f						
.)()	Fort George	• "	1				50	
31		. "	2	1 7	,	1	55	°   50°
.,,						Of five		
						rivers.	53	° 624°
	Average		• • •	• • • • •		. 91	1 33	1022

and

1ey

the

ı of

377.

RIN

ADE.

18° 18°

72° 35°

57°

63° 62°

70°

58°

73

 $82^{\circ}$ 

82°

 $48^{\circ}$ 

70

68°

 $72^{\circ}$ 

55°

65

 $70^{\circ}$ 

65°

59°

56

58° 51°

49° 50°

623

The average temperature of the air between the 11th of July and Averages. the 21st of September, from the above observations, would appear to be  $62\frac{1}{2}^{\circ}$ , which is very nearly the mean temperature of the rivers; while the average for July and August would be  $65\frac{1}{2}^{\circ}$ . As most of these observations were taken in the morning or the evening, and as the nights were generally warm, owing to the prevalence of southerly winds, this is perhaps not far from the true mean temperature for these two months, and it is only  $\frac{\pi}{4}^{\circ}$  above the average of the mean temperatures, for these months, of ten principal stations from Halifax, N.S. to Fort Simpson on the McKenzie River.

On our return to Moose Factory, in the end of September, we found No summer that there had been no frost there all summer and the most tender plants, such as melons and cucumbers, beans, balsams, tobacco, the eastor-oil bean, etc., growing in the open air, were still quite green and flourishing. Last summer was, however, probably a finer one than pound

From all that I could gather, from personal observation and Rain-fall. information from others, it would appear that the climate of the Eastmain coast, especially beyond the limits of timber, is rather dry in all years. Considerable rain falls in the spring and autumn, but little in the summer, and little snow in winter. I was informed by Mr. Spencer and Mr. Clark of the Hudson's Bay Company that the iee in Great and Little Whale River and the Nastapoka River, which flow through the Barren Grounds,' breaks up in the spring about two weeks earlier Breaking-up of than in the rivers passing through the wooded regions further south.

### RIVERS OF EASTMAIN.

Kitchi-sipi or Big River, which enters James' Bay at Fort George, Principal rivers is the largest stream on the coast. It appears to be fully as large as the Ottawa. It is navigable for boats to the first fall, about twenty-seven miles from the mouth. Next in size is the Eastmain River, which seems little inferior to the Big River. The following are the next largest rivers in the order of their apparent volumes: Rupert's River, Great and Little Whale Rivers, Nastapoka River, Seal River.

#### FISH AND MAMMALS.

The water about the head of James' Bay is so muddy that fishes of Muddy water. all kinds seem to be scarce, still the porpoises resort to certain parts, even here, for the purpose, it is said, of feeding on small fish. In the rivers and brooks flowing into this part of the bay, the fishes most commonly caught are a species of whitefish (smaller than that of the Kinds of fish. great lakes), pike, pickerel, carp, chub and, in some places, speckled

trout. The last-named fish is found here and there in the months of streams as far north as our journey extended.

Clear sea-water

In coasting northward, the muddy water disappears on rounding Sherrick's Monnt, but the sea has a slightly yellowish tinge nearly as far as Cape Jones. Here it becomes perfectly bright and transparent, and some forms of marine animal life were observed for the first time. The common sea-urchin (Echinus granularis, Lam.), which had not been seen to the son's, now became extremely abundant, and continued so as far as we was The common six-rayed startish (Asteracanthion polaris, Mûil.), of the Gulf of St. Lawrence, was found in a few places to the north of Cape Jones.

Sea-fishing.

In the channels among the islands between the Eastmain P.ver and Cape Jones, the Indians were catching abundance of fish in gill-nets set in from one to three fathoms of water. These consisted of the whitefish, above referred to, and a large and fine species resembling that of Lake Superior, sea-trout and "rock-cod." The last-named species seldom weighed more than two or three pounds, and was altogether inferior to the common cod, of the existence of which in Hudson's Bay I could get no reliable information. The favourite fishing ground of the natives is at the mouth of Scal River, a short distance south of Cape Jones.

Seal River.

A few miles north of Cape Jones we found the Indians engaged in fishing with gill-nets, set in about two fathoms of water, close against the shelving rocks of the sea coast. They were taking considerable numbers of a fish which is called salmon in this country, and which has a strong resemblance to the common salmon (S. Salar) in outline, fins, head and mouth, and the flesh has the same colour and flavour. The average size is, however, smaller, the largest which we saw during the summer weighing only about ten pounds, but many were nearly as heavy. We saw the same fish amongst those caught at Seal River, also in a stream entering Richmond Gulf, and in considerable numbers in the hands of the Esquimaux, near Cape Dufferin. These people had killed them (with spears like those used by the Mic-Mac Indians) in the mouths of small rivers and in narrow arms of the sea. Sea-trout and the "sea-toad," or sculpin (Cottus), were also among the fish taken by the Esquimaux on this part of the coast. The common capeling (Mallotus villosus, Cuvier) was occasionally found cast ashore by the waves. Small trout were abundant in the brooks from Cape Jones, northward as far as we went.

Salmonidæ.

Capeling.

Marine mammals. In regard to the marine mammals, so valuable for their oil, one would require to spend at least a twelvementh on the coast and to have special facilities for obtaining information, before speaking with much confidence on the subject. During our coast voyage, the common

shore seal were seen about as abundantly as one observes them in the Gulf of St. Lawrence in the summer time, but they may be in much larger number in the breeding season, as is the case in the Gulf, where two vessels have just made a good catch (March, 1878), while most of those who went to the open sea fared but indifferently this year.

Besides the common seal we often saw much larger ones, which, from the descriptions I obtained, I judge to belong to the various seals. species of the large seals of Newfoundland. I may here mention that while making my survey of the month of Moose River in the end of September I killed a grey seal which measured eight feet three inches between extremities, and would weigh upwards of 700 pounds.

White porpoises were seen in considerable numbers all along the The white coast. In former years they were killed in the months of the Great and Little Whale Rivers by raising a barrier of netted rope (previously concealed in the bottom of the river) after a shoal of them had ascended the stream a short distance during high tide. Once secured in this way, a portion of the shoal, at a time, was imprisoned in a smaller barrier and the animals shot from the bank. Of late years, however, they appear to have learned the danger of passing over the submerged barrier and refuse to enter Great Whale River so long as the barrier remains, and this mode of capturing them has consequently failed.

The walrus is killed by the Esquimaux, principally about the The walrus. entrance to Hudson's Straits and around the Belcher Islands. In former years this animal is reported to have been seen occasionally as far south as Little Whale River. On the opposite side of Hudson's Bay walruses are said to have be a seen near Cape Henrietta Maria. The narwhal. The narwhal is occasionally killed by the Esquimaux in the northern part of Hudson's Bay.

In the spring, soon after the shore-ice disappears, the polar bear The polar bear. occasionally comes ashore on Long Island and the smaller islands between it and Great Whale River. In the winter they have been known to range as far south as the head of James' Bay.

## SUPERFICIAL GEOLOGY.

In the southern part of the Eastmain coast the glacial strice have a Glacial strice. south-westerly course, but in going northward the direction gradually changes till it has become nearly west at Cape Jones. From this point, as far as we went, the course continued to be about west and north of west, or towards the centre of the bay. The grooving is remarkably well preserved on the bare hills and on the rocks generally from Great Whale River northward. In this region one cannot help

s) in rout aken eling the mes,

of

ng

as

nt.

ne.

en

80

ion

ces

ınd

ets

 $_{
m the}$ 

ing

ned

vas

in

rite

ort

lin

inst

ıble

rich

ine,

our.

ring

y as

ver,

bers

had

one d to with mon being struck by the more modern appearance of the glaciated surfaces, than in the inhabited parts of Canada to the south. The following Table of striæ, table shows the course of the striæ in sixty-six localities between Sherrick's Mount and Cape Dufferin:

# Directions of the Glacial Striw on the East Coast of James' and Hudson's Bay.

[The localities are arranged in their order from south to north, and the bearings are all referred to the magnetic meridian.]

	all referred to the magnetic meridian.			
1.	South-west point of Sherrick's Mount	s.	55° W.	
$^2$ .	Coast 22 miles north of north point of Sherrick's Mount	S.	70° W.	
3.	Governor's Island, mouth of Eastmain River		W.	
4.	Coast 9 miles north of Eastmain River	s.	45° W.	
5.	Western extremity of Cape Hope	S.	50° W.	
6.	Coast 5 miles north of Cape Hope	S.	50° W.	
7.	Between 5 and 28 miles north of Cape Hope-increasing			
	from S. 45° W. to	s.	$55^{\circ}$ W.	
8.	Paint Hills, 39 miles north of Cape Hope. Two sets—older (?)		W.	
	Do, do. do. Newer (?)	S.	$50^{\circ}$ W.	
9.	About 3 miles north-west of Paint Hills. Three sets-			
	oldest(?)			
	About 3 miles north-west of Paint Hills. Intermediate	s.	70° W.	
	Do. do. Newest (?)	S.	45° W.	
	Coast 45 miles north of Paint Hills			
	Coast 50 miles north of Paint Hills	s.	55° W.	
12.	Between 40 and 60 miles south of Big River, increasing			
	from S. 50° W. to	S.	60° W.	
13.	Kimishoo's Bay, 39 miles south of Big River, and islets in			
	vicinity	s.		
	Between 5 and 35 miles south of Big River—S. 70° W. to Esquimaux Point, Big River, 1½ mile north-west of Fort		W.	
15.	George	e	90° W	
10	Coast 20½ miles north of Big River		W.	
	Coast 245 miles north of Big River			
	Wind-bound Point, 35 miles north of Big River			
	North Fishing Creek			
	Last island off south-west Point of Long Island. Three		00 W.	'
20.	sets—S., S. 60° W., and		80° W	
21.	South-west extremity of Long Island. Strice in every			•
	direction from S. 20° E. (round by S. W.) to W. The			
	two prevailing directions are about S. 5° W. and		65° W.	
22.	Long Island, 3 miles from the south-west extremity			
23.	-			
24	Long Island, 15 miles from the north-east extremity			
	. Cape Jones—extremity			
	. Narrows 10 miles east-north-east of Cape Jones			
	. Shipastik, 27 miles north-east of Cape Jones			
	. Red Head Island, 57 miles north-east of Cape Jones			
	•			

Glacial striæ.

	0.1
29. Red Head—main shore	N ogo W
30. Top of White Bear Island	N. 80 W.
31. Rocky Point, between Red Hend and Limestone-block	N. 80 W.
Point Detween Red Head and Limestone-block	
Point	N. 75° W.
32. Limestone-block Point, 64 miles north-east of Cape Jones.	
Older (?) set	N. 70° W.
Limestone-block Point, 64 miles north-east of Cape Joues.	
Newer (?) set	N. 80° W.
33. Near Dead Dog Cove, 2 miles south of Teska Harbour.	
Older (?) set	N. 70° W.
Near Dead Dog Cove, 2 miles south of Teska Harbour.	
Newer (?) set	N. 85° W.
34. South side of Dead Dog Cove	8. 75° W
35. West side of Dead Dog Cove	N 75° W
36. Teska Harbour, 67½ miles north-east of Cape Jones	N 70° W
37. Black Whale Harbour, 69½ miles north-east of Cape Jones.	N 70° W
38. Esquimaux Harbour, 71 miles north-east of Cape Jones	N CO2 W
39. Coast 80 miles north-cast of Cape Jones	N. 60 W.
40. Point at south side of mouth of Great Whale River	N. 55 W.
41. Sides of Boat's Opening, head of Manitounuck Sound	N. 60° W.
42. Second River, 51 miles north of Great Whale River	N. 65° W.
43 Black Boar Pivor 50 miles north of Great Whate River	N. 60° W.
43. Black Bear River, 58 miles north of Great Whale River	N. 60° W.
44. Coast for several miles south and north of Little Whale	
River	N. 60° W.
45. Shore at Narrows on south side Cairn Mountain Island,	
Richmond Gulf. Strice with same bearing run up to	
top of hill, 400 feet or more in height	N. 45° W.
46. Southern point of Cairn Monntain Island, Richmond Gulf,	
S. 70° W. to N. 55° W., N. 45° W. and	N. 35° W.
47. North-east side of Cairn Mountain Island	N. 45° W.
48. Main shore, half-a-mile north of entrance of Richmond	
Gulf	N. 70° W.
49. Most southern island of the N stapoka chain, 5 miles from	
entrance of Richmond Gulf	N. 80° W.
50. Belanger's Island, landward side, but south of the centre of	
the island	6. 60° W.
51. Belanger's Island, landward side, and opposite the centre of	
the island	N. 65° W.
52. Gap in hills about 1 mile north of entrance of Richmond	
Gulf. Striæ slope up wall of rock	5 50° W
53. Sedmon Fishery Cove, 6 miles north of the entrance of	
Richmond Gulf. Older (?) set	V cos W
Salmon Fishery Cove, 6 miles north of the entrance of	00 11 .
Richmond Gulf. Newer (?) set	J 90° W
54. Coast 25 miles north of entrance of Richmond Gulf. Older	1.00 11.
(?) set	W
Coast 25 miles north of entrance of Richmond Gulf. Newer	W.
(?) set	ros W
55. Coast between Nastapoka and Langlands River N	. 10 W.
A source and Langlands Liver N	. 00 W.

wing ween

faces,

gs are

7. 7. **v**.

r. r. 7.

7. 7. 7. 7.

V. V. V.

v. v. v.

V. V. V. V.

Glacial	strim.

56. White Whale Point, 54 mlles north of entrance of Richmond	
Gulf N. 70° W	
57. Canon Point, 72 miles north of entrance of Richmond Gulf. N. 55° W	
58, Coast south-east of last (most northern) Nastapoka Island. N. 65° W	
59. Coast opposite last Nastapoka Island, 109 miles north of	
entrance of Richmond Gulf N. 65° W	
60. Coast midway between last Nastapoka Island and Land-	
locked Harbour W.	
61. Two islets 5 miles south of Land-locked Harbour N. 80° W.	
62. Seaward side of first (or easternmost) large island north-	
west of Hopewell Hend and on main shore opposite W.	
63. Porpoise Cove, Hopewell Sound S. 65° W	
64. Landward side of third island of Hopewell chain. The	
striæ run up and over brink of eliff 160 feet high S. 70° W.	
65. Islands off Five-mile Inlet—average course, W.	
66. Head of Five-mile Inlet N. 80° W.	

Shells in the

The boulder-clays contain numerous shells, of which the most abundant species are Tellina Grænlandica (Beek,) Saxicava rugosa (Linn., Mya arenaria (Linn.,) M. truncata (Linn.,) Pecten Islandicus (Mûll.,) Cardium Islandicum, (Linn.,) C. Grænlandicum (Chem.) (small), Astarte lactea (Brod. and Sby.,) A. Laurentiana (Lyell) and Mytilus edulis (Linn.)

Subsidence of the sea.

" Raised"

Drift-wood.

Effect on harbours

Record of present level of the sea.

There is abundant evidence that the sea-level is falling at a comparatively rapid rate in Hudson's Bay. Since the Hudson's Bay Company's Posts have been established at the mouths of the various rivers, there has been an increasing difficulty in approaching them with large eraft. On the islands and shores all along the Eastmain coast the 'raised' beaches are very conspicuous at all heights up to about 300 feet immediately near the sea, but, no doubt, higher ones would be found further inland. Drift-wood (mostly spruce) is found almost everywhere, above the highest tides, in a more and more decayed state the higher above the sea, up to a height of at least thirty feet, and in some places up to forty and fifty feet, above which it has disappeared by the long exposure to the weather. Judging by the rate of decay of spruce-wood in this climate its preservation in large quantities, during an 'elevation' of the land, or rather a fall in the water, to the extent of thirty feet, would indicate a change in the relative level of the sea. amounting to perhaps between five and ten feet in a century. The probability that this fall in the sea-level will continue to go on in the future is worth considering in any proposals which may hereafter be entertained of navigating Hudson's Bay or forming harbours on its coasts.

Should Hudson's Bay continue to subside in the future, the rate of fall may hereafter be ascertained by recording its present level in relation to existing features in such a manner as that it may be easily recognized, even after the lapse of hundreds of years. I shall, there-

fore, mention its actual condition in two places, convenient for this purpose, and which are shewn on the accompanying map. The first is at a narrow strait between the eastern side of the fifth island of the Hopewell chain and a point of the mainland which runs up from the south-eastward. The channel is about twenty yards wide. At high tide our jolly-boat, drawing two feet of water, passed straight through without touching, in a course bearing N. 10° W. (mag.), but returning, at low tide, it was necessary to pilot our way with care in a curving channel in the centre. A short distance northward of this narrow passage, the bearing, by compass, up the bay on the north side of the above point, and which is about three miles deep, is east-south-east. Sailing N. 20° W. (mag.) up the centre of Hopewell Sound, at about four miles from the strait, we passed close to the right side of a high island capped with trap, which lies about two miles east of the northern extremity of the large island on our left whose shore had gradually receeded north-westward from the strait, to that distance. Keeping on in the same course, at twelve or thirteen miles from the narrows we were off the entrance of what I named the Five-mile Inlet, from its estimated length.

Turning north-east and passing between two high islands, we entered Five-mite the above arm of the sea, which has a large bay on the left a short distance in. In ascending the inlet, its course turns a little more to the right and at the end of about four miles, it narrows very much, at the same time curving regularly round in the form of a fish-hook, till it has a westward course and then emerges in a lagoon, which runs north-eastward about one mile and terminates at a rapid brook, on which there is a narrow lake a short distance up. The rocks rise steeply on either side of the passage whose narrowest part is at its entrance to the lagoon, where at low tide, it is only five to six yards wide and so shallow that it was necessary for us to disembark in order to pole the jolly-boat through. On the east side of the mouth of the brook at the head of the lagoon, the Esquimaux have built several stone "caches." A second brook enters the northern bight of the lagoon, close to the first, and a third falls in directly opposite. Owing to the narrow connection of the lagoon with the sea, these brooks dilute its waters so that they have only a brackish taste.

# SURVEY OF THE ABITTIBI RIVER.

As mentioned in the beginning of this report, a track-survey of the Survey of Abittibi River as far as the lake of the same name, was made by one Abittibi River. of my assistants, Mr. A. S. Cochrane, who has plotted his work on a scale of four miles to one inch. The following short account of the

xtent e sea, The n the er be on its

Γ.

abun-

Linn.,

lûll.,)

starte

/inn.)

npar-

Com-

ivers,

large

t the

t 300

ld be

lmost

state

nd in

eared

ay of

uring

ite of relaeasily thereDistances.

river and the geology of its banks is drawn up from Mr. Cochrane's personal description, nided by his notes, map and specimens. The position of the month of the river is taken from my own plan of the Moose, and that of the outlet of Abittibi Lake from the late Mr. Walter McOuat's survey of that sheet of water. The distance, in a straight line, between these two points, as thus laid down, is 165 miles bearing S. 12° E. (ast.), while, according to Mr. Cochrane's map, it is 160 miles with the same bearing—a difference of only three per cent. The Abittibi River joins the Moose about eighteen miles above Moose Factory or twenty-five from the open sea. In following the stream itself the total distance to Abittibi Lake was found to be 212 miles, but taking the corrected length of each of the five stretches into which the river may be divided, the aggregate is 186 miles, as follows:

1.	From	the mouth	to the S	Sextant	Rapids		S.	$27^{\circ}$	W.,	39	miles.
						W . A					

<sup>2.</sup> Sextant Rapids to mouth of Frederick House River S. 5° E., 60 "

5. Black River to outlet of Abittibi Lake...... N. 89° E., 52½ "

Levels.

Abittibi Lake is about 857 feet above the level of the sea and as the junction of the river with the Moose is about fifty feet above the same level, the total rise in the Abittibi River would be about 807 feet. The first stretch has a swift current like that of the main Moose. A rapid rise takes place in the ten miles about the end of this stretch, or from the fort of the Clay Falls to the head of The Otters. Beginning at fifteen miles higher up the stream, there is a rapid rise for another ten miles, or from the foot of the Long Portage to the head of the Little Long Portage. At the Couchiching Falls, seven miles below the ontlet of Abittibi Lake, there is a rise of about fifty feet. In other parts of the river, there are considerable stretches of smooth water between the rapids, in which the current is not too strong for paddling canoes up-stream. The longest of these is between the Long Sault and Duck Deer Rapids, a distance of twenty-eight miles. The following table describes the various portages in their order from the mouth upward to Abittibi Lake:

Portages.

Portages on Abittibi River.

NUMBER.	NAME OF ORSTRUCTION.	LENGTH OF TRAIL IN YDS.	NATURE OF ORSTRUCTION.	How Onstruction 18 OVERCOME.
	Moose River Portage	225	Rapid,	Demi-charge. Pole upward Run down.
2	Clay Falls do	1031	do.	Deml-charge, Pole neward
	Sextant Rapid	913	do.	Run down, Demi-charge, Pole upward Run down.
-1	The Otters Portage	4129	Falls and chutes.	By the east side trail.
	The Long do	3442	do.	Portage both ways,
	Oil Can do	238	Chute,	do do.
	Birch do	715	Rapids and chutes.	
	A Portage do	146	Rapid,	Portage. Pole up. Run down.
	Rocky do	392	do.	Portage npward. do.
10	Little Long do	942	do.	Portage both ways.
	Lop-stick do	140	do.	Portage upward. Run down.
	Island do	(say) 200	do,	Pole up. Ran down,
13	Three Carrying Places			Zenir down,
	Portage	(one) 730	Chute.	Portage both ways.
14	Kettle Fall Portage	150	Fall.	do. do.
	Island do	(say) 112	Rapid.	Pole up. Rnn down.
16	The Long Santt			1
a les :	(Lower Portage)	130	do.	Portage up, do.
1	The Long Sault			•
	(Upper Portage)	112	do.	Portage both ways.
10	Iroquois Portage	150	Fall,	do, do.
10	The Two Portages		***	
,,	(Lower) The Two Portages	74	Chute.	do. do.
	(Upper)	100	p. 11	Run down by large canoes
, 1	(Upper)	130	Rapid.	only.
1	Couchiching Portage .	564	Fall and chute.	Portage both ways,

The first or lowest stretch flows through a level country overspread character of with an even covering of drift, and the banks of the river, which are not high, consist of boulder-clay overlaid by more or less sand or gravel and brownish loamy and gravelly earth. In the second stretch as far up as the Three Carrying Places Portage, a distance of forty-five miles, the river runs in a narrow valley with a clayey bottom and rocky hills, varying from 50 to 200 feet, but averaging 100 feet in height, on each side. No high ground was observed near the river throughout the rest of its upward course, except at the Duck Deer Rapids and at a bend nineteen miles, in a straight line, from the outlet of Abittibi Lake, where hills rise on either side to heights of 80 and 120 feet respectively.

rane's The

of the e Mr. , in a miles

, it is · cent.

Moose tream

es, but which

es.

as the same The

. rapid r from ing at er ten Little

ontlet urts of etween

canoes Duck table table

pward

#### GEOLOGY.

Geology.

A finely granular buff-colored dolomite occurs in the rapids at the mouth of the river. No rock in situ was observed from this point for twenty-nine miles, at which distance a brownish-black carbonaceous shale is met with in the west bank. It has a low specific gravity, splits with a conchoidal fracture, is easily cut with a knife, yielding a

Black shale,

brown powder, and is eapable of a high polish. On being sufficiently

Devonian lime-

heated it burns for a short time, and emits a sulphurous odour. This earbonaceons shale appears to be associated with the Devonian limestones, which crop out about a mile further up, and are seen here and there at the water's edge, under banks of boulder-clay fifty feet high, all the way to the Sextant Rapids, a distance of about nine miles. The limestones, which occur in almost horizontal beds, consist of almost pure earbonate of lime. They are characterized by a prevailing yellowish colour, which, however, is modified with various shades of light grey, buff and pink or red. They are all very soft, have an open or porous texture and low specific gravity and contain the remains of corals. They are more or less bituminous and one of the specimens collected holds a little free petroleum. At the foot of the Sextant Rapids a very light reddish-grey, soft, porous limestone is

Reddish-brown underlaid by about twenty feet of a reddish-brown or dark chocolatecoloured calcarco-arenaceous marl with irregular green spots.

The southern boundary of the Devonian basin crosses the Abittibi River in a north-easterly direction at the Sextant Rapids, which are at the end of the first stretch of the river. Beyond this point, Laurentian and other crystalline rocks are found all the way to Abittibi Lake. From the commencement of the second to the end of the fourth stretch, the general course of the river may correspond nearly with that of the dividing line between the Laurentian series to the west and the Hnronian to the east. Most of the rocks observed along the second stretch consist of different varieties of gneiss, which need not be here described in detail, but at the Long Portage and the Oil-can Portage, which is the next above it, the rocks are dark-grey (more or less erystalline) felsites; while between Lop-stick Portage and the Three Carrying-places Portage they consist of greenish-grey felspar and mica sehists, having calcareous slicken-sided surfaces, and olive-green calcareous quartziferous hornblende sehists. A soft blackish semicrystalline diorite occurs at the head of the Sextant Rapids, but whether in beds or as a dyke was not ascertained. The felsites of the Oil-ean Portage are ent by dykes of dark compact diorite. Towards the upper extremity of the second stretch, Mr. Cochrane met with rocks which appear to be light-red and light-grey varieties of granite

Laurentian and Huronian.

Granite.


rapids at the this point for carbonaceous cifie gravity, fe, yielding a g sufficiently odour. This vonian limeeen here and y fifty feet about nine beds, consist rized by a vith various y soft, have contain the one of the foot of the imestone is chocolate-

ts. lie Abittibi hich are at nt, Laurenttibi Lake. th stretch, that of the t and the the second ot be here n Portage, re or less the Three lspar and live-green ish semiipids, but tes of the Towards met with of granite

of medium texture, but, judging from the hand specimens, one cannot be eertain that they are not massive gneiss. Tender grey mica schists, with rusty partings, were the only rocks met with along the third stretch, and also along the fourth, as far as the Duck Deer Rapids, above which gneiss was found for a few miles. In the neighbourhood of the upper extremity of the fourth stretch fine-grained greenish-grey calcareous diorite, with speeks of iron pyrites, was found two miles Diorites, below the Iroquois Portage and again one mile above the junction of the Black River at the end of this stretch. Compact dark-green diorite with conchoidal fracture occurs on the fifth or last stretch at twelve, and again at nine miles below Abittibi Lake. It holds oeeasional spots of white chalcedony, and the joints are lined with thin partings of ealcspar. In some parts the rock is cut by numerous reticulating silicious strings containing grains of iron pyrites. These diorites are probably a westward continuation of similar varieties described by the late Mr. McOuat as extending westward, past the south side of Abittibi Lake, and which he mentions as occurring at the first (or Couchiehing) falls about seven miles below the lake. (See Report of Geological Survey for 1872, page 128.) Along the fifth stretch at the Two Portages, and at three other places in the twelve miles above them, Mr. Argillaceous Cochrane found grey argillaceous sehists, slightly calcareous and having thin partings of ealcspar in the joints.

Drift. It has been already mentioned that drift elays similar to Drift. those of the main Moose River extend up the Abittibi as far as the Sextant Rapids at the end of the first stretch. Marine shells were observed in these clays for some miles from the junction of the two rivers. At Moose Factory, I was informed that some years ago a party of Indians had found some large bones in the bed of the Abittibi in this part of its course. From the description, I judged them to be those of an extinct elephant. I have already referred to the discovery of the jaw of a mastodon where the Missinaibi and Mattagami Rivers join to form the main Moose River.

Some loose pieces of lignite were found on the west bank of the Lignite. Abittibi a short distance above Big Cedar Creek, about twenty-three miles from the mouth.



í