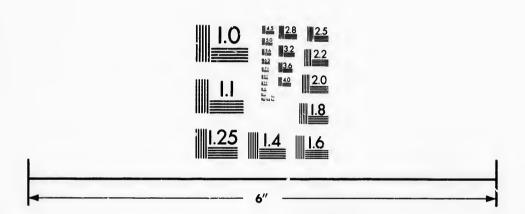


### IMAGE EVALUATION TEST TARGET (MT-3)



Photographic Sciences Corporation

23 WEST MAIN STREET WEBSTER, N.Y. 14580 (716) 872-4503

CIHM/ICMH Microfiche Series. CIHM/ICMH Collection de microfiches.



Canadian Institute for Historical Microreproductions / Institut canadien de microreproductions historiques



(C) 1986

#### Technical and Bibliographic Notes/Notes techniques et bibliographiques

١.							1 1		
			· -	1.2/	T T	T - T -			
This Ce de	item is filmed at the ocument est filmé a 14X	reduction ratio che u taux de réduction 18X	eckeú below/ indiqué ci-de	ssous. 22X		26X		30 X	
	Additional commentaires supp								
	Blank leaves added during restoration may appear within the text. Whenever possible, these have been omitted from filming/ II so peut que certaines pages blanches ajoutées lors d'une restauration apparaissent dans le texte, mais, lorsque cela était possible, ces pages n'ont pas été filmées.				slips, tissues, etc., have been ensure the best possible image Les pages totalement ou partie obscurcies par un fauillet d'err etc., ont été filmées à nouveau obtenir la meilleure image possible.			ige/ rtiellemen errata, un eau de faç	t e pelure,
	Tight binding may along interior marg Lare liure serrée pe distorsion le long d	in/ ut causer de l'ombi	re ou de la		Seule édi Pages wh	nolly or p	onible artially ob	scured by	v errata
		Bound with other material/ Relié avec d'autres documents		/	Includes supplementary material/ Comprend du matériel supplémentaire				
	Coloured plates and Planches et/ou illus					if print va négale de	ries/ l'impress	ion	
	Colcured ink (i.e. o Encre de couleur (i	ther than blue or b .e. autre que bleue	lack)/ ou noire)	~	Showthr Transpar				
V	Coloured maps/ Cartes géographique	ues en couleur			Pages de Pages dé				
	Cover title missing Le titre de couvert			$\vee$	Pages di Pages de	scoloured scolorées.	l, stained tachetée	or foxed/ s ou piqu	ées
	Covers restored an Couverture restaur	d/or laminated/ ée.et/ou pelliculée					id/or lami et/ou pell		
	Covers damaged/ Couverture endom	magée				amaged/ ndommag	jėes		
	Coloured covers/ Couverture de cou	leur				pages/			
orig copy which reps	Institute has attempinal copy available for which may be bible the may alter any of oduction, or which is usual method of film	or filming. Features iographically uniqu the images in tha may significantly ci	of this e, nange	qu'i de d poir une mod	stitut a mi I lui a été cet exempi nt de vue l image rep dification de t indiqués	possible laire qui s bibliograp produite, uans la m	de se proc sont peut- phique, qu ou qui pe ethode no	eurer. Les être uniqui i peuvent uvent exig	détails ues du modifie ger une

The copy filmed here has been reproduced thanks to the generosity of:

D. B. Weldon Library University of Western Ontario (Regional History Room)

ails

du

une nage

rata

elure.

difier

The images appearing here are the best quality possible considering the condition and legibility of the original copy and in keeping with the filming contract specifications.

Original copies in printed paper covers are filmed beginning with the front cover and ending on the last page with a printed or illustrated impression, or the back cover when appropriate. All other original copies are filmed beginning on the first page with a printed or illustrated impression, and ending on the last page with a printed or illustrated impression.

The last recorded frame on each microfiche shall contain the symbol → (meaning "CONTINUED"), or the symbol ▼ (meaning "END"), whichever applies.

Maps, plates, charts, etc., may be filmed at different reduction ratios. Those too large to be entirely included in one exposure are filmed beginning in the upper left hand corner, left to right and top to bottom, as many frames as required. The following diagrams illustrate the method:

L'exemplaire filmé fut reproduit grâce à la générosité de:

D. B. Weldon Library University of Western Ontario (Regional History Room)

Les images suivantes ont été reproduites avec le plus grand soin, compte tenu de la condition et de la netteté de l'exemplaire filmé, et en conformité avec les conditions du contrat de filmage.

Les exemplaires originaux dont la couverture en papier est imprimée sont filmés en commençant par le premier plat et en terminant soit par la dernière page qui comporte une empreinte d'Impression ou d'illustration, soit par le second plat, seion le cas. Tous les autres exemplaires originaux sont filmés en commençant par la première page qui comporte une empreinte d'impression ou d'illustration et en terminant par la dernière page qui comporte une telle empreinte.

Un des symboles suivants apparaîtra sur la dernière image de chaque microfiche, selon le cas: le symbole → signifie "A SUIVRE", le symbole ▼ signifie "FIN".

Les cartes, planches, tableaux, etc., peuvent être filmés à des taux de réduction différents. Lorsque le document est trop grand pour être reproduit en un seul cliché, il est filmé à partir de l'angle supérieur gauche, de gauche à droite, et de haut en bas, en prenant le nombre d'Images nécessaire. Les diagrammes suivants illustrent la méthode.

1	2	3
---	---	---

1	
2	
3	

1	2	3
4	5	6

FI

#### CORNELL'S

### FIRST STEPS IN GEOGRAPHY.

 $\mathbf{B}\mathbf{Y}$ 

S. S. CORNELL,

CORRESPONDING MEMBER OF THE AMERICAN GEOGRAPHICAL AND STATISTICAL SOCIETY.



NEW YORK:

D. APPLETON & COMPANY,

1, 3, AND 5 BOND STREET.

#### PREFACE.

This little work has been prepared at the request of numerous teachers, expressly for the use of Primary Schools.

It will be found, upon examination, exceedingly simple and easy to be committed to memory. The definitions of the Natural Divisions of the Earth's Surface are as brief as possible, and they are fully illustrated by means of pictures and diagrams: the former showing the object as it appears in nature, the latter the manner of representing it on a map. The definitions are also given in the form of a review. This double method is designed to assist the memory of the youthful student and enable him thoroughly to master the subject.

The Maps are clear and beautiful, and all that they contain is asked about in the accompanying lessons.

#### LIST OF MAPS

- THE WORLD, showing the Land and Water.
- THE WORLD, showing the Continents.
- THE WORLD, showing the Grand Divisions.
  THE WESTERN HEMISPHERE.
  THE EASTERN HEMISPHERE.

- NORTH AMERICA.
- SOUTH AMERICA.
- EUROPE.
- ASIA.

- AFRICA.
  BRITISH AMERICA.
- UNITED STATES.
- 13. THE EASTERN STATES.
  THE MIDDLE STATES.
- THE SOUTHERN STATES.
- THE WESTERN STATES.
- THE TERRITORIES.

ENTERED, according to Act of Congress, in the year 1858, by S. S. Connell, in the Clerk's Office of the District Court for the South-

ENTERED, according to Act of Congress, in the year 1876, by D. APPLETON & Co., in the Office of the Librarian of Congress, at Wash-

Spell

What The we live

## CORNELL'S FIRST STEPS IN GEOGRAPHY.



#### LESSON I.

Spell the following words:

Earth, Plan'et, Ge-og'ra-phy, De-scrip'tion,

Sci'ence,

Com-posed'.

What is the Earth?
The Earth is the plane

The Earth is the planet on which we live.

What is the shape of the Earth?

The Earth is round, like an orange or a ball.

What science teaches us about the surface of the Earth?

Geography.

What is Geography?

Geography is a description of the surface of the Earth.

pressly

nmitted e are as grams; of rep-


l enable

r. This

t in the

the South-

s, at Wash-



What do you mean by the surface of the Earth?

The outside of the Earth.

Do you live on the surface of the Earth? Yes.

Of what is the surface of the Earth composed?

Land and water.

#### LESSON II.

Spell the following words:

Draw'ings, Di-vi'ded, Prin'ci-pal, Di-rec'tions, To'ward,

Be-tween'.

How is the Earth's surface shown in books? By drawings called Maps.

What is a Map?

A Map is a drawing of the Earth's surface.

What do Maps show?

Maps show how the Earth's surface is divided.

What are the principal directions on a Map? North, East, South, and West.

What part of a Map is North?
The part toward the top.
What part of a Map is East?
The part toward the right hand.
What part of a Map is South?
The part toward the bottom.
What part of a Map is West?
The part toward the left hand.

#### LESSON III.

What other directions are there on Maps? North-east, South-east, North-west, and South-west.

What part of a Map is North-east?

The part toward the right-hand corner at the top.

What part of a Map is South-east?

The part toward the right-hand corner at the bottom.

What part of a Map is North-west?

The part toward the left-hand corner at the top.

What part of a Map is South-west?

The part toward the left-hand corner at the bottom.

Between what points is North-east?

Between the North and the East.

Between what points is South-east?

Between the East and the South.

Between what points is North-west?

Between the North and the West.

Between what points is South-west?

Between the South and the West.

Spell

Who A M

Wha
It s
the Es

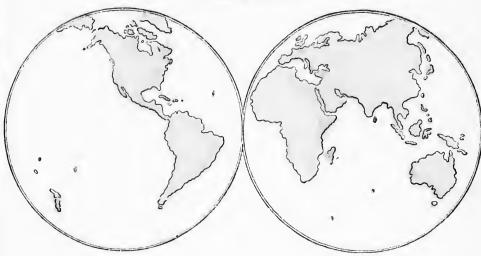
What The

Wha:

How Thr

#### MAP OF THE WORLD,

Showing the Land and Water.



The Western Hemisphere.

The Castern Hemisphere.

#### LESSON IV.

Spell the following words:

Col'ored,

Hem'i-sphere,

Un-col'ored, Sphere, Be-cause',

Globe.

What is the above Map called?

A Map of the World.

What does it show?

It shows the Land and Water on the Earth.

What does the colored part of the Map show?

The Land.

What does the uncolored part show?

The Water.

How much more Water is there than Land? Three times as much.

How is the above Map divided?

Into two parts.

What are they called?

One is called the Western Hemisphere, and the other the Eastern Hemisphere.

Of what two words is Hemisphere composed? Hemi and sphere.

What does Hemi mean?

Hemi means half.

What does Sphere mean?

Sphere means a round body.

What, then, does Hemisphere mean?

Hemisphere means half a sphere.

What is the Earth sometimes called?

A Sphere or Globe.

n Maps?

hand.

m.

nand.

st! ght-hand

ght-hand

st? hand cor-

st? hand cor-

he East.

e South.

he West.

he West.

t?

Why?

Because it is round like a Sphere or Globe.

What is a Map of the Western half of the Earth called?

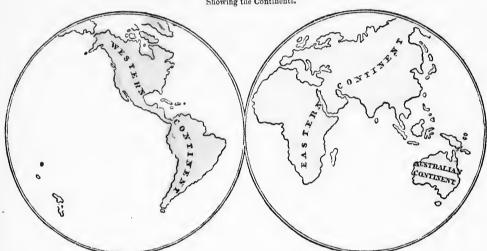
The Western Hemisphere.

What is a Map of the Eastern half of the Earth called?

The Eastern Hemisphere.

#### MAP OF THE WORLD,

Showing the Continents.



The Western Hemisphere.

The Eastern Hemisphere.

#### LESSON V.

Spell the following words:

Con'ti-nent, Aus-tra'li-a, Aus-tra'li-an, Sur-round'ed.

What is the above Map called?

A Map of the World.

What does it show?

It shows the names of the three largest bodies of Land on the Earth.

What are their names?

The Western, the Eastern, and the Australian Continent.

What is a Continent?

A Continent is a large body of land surrounded by water.

How many Continents are there?

There are three Continents.

What Continent is in the Western Hemisphere?

The Western Continent.

What Continents are in the Eastern Hemisphere?

The Eastern and the Australian Continent.

In w the We

part.

In the Ea

In part.

Sp.

E

W. It divid

half of the

ly of land

ts.

stern Hemi-

stern Hemi-

Australian

In what parts of the Western Hemisphere is the Western Continent?

In the northern and the eastern part.

In what parts of the Eastern Hemisphere is the Eastern Continent?

In the northern and the western part.

In what part of the Eastern Hemisphere is the Australian Continent, or Australia?

In the south-eastern part.

In what direction from the Western is the Eastern Continent?

It is east.

In what direction from the Eastern Continent is Australia?

It is south-east.

#### MAP OF THE WORLD.

Showing the Grand Divisions and the Oceans. OUTHERN

The Western Hemisphere.

The Eastern Hemisphere.

#### LESSON VI.

Spell the following words:

America, a-mer'e-ka. Africa, af're-ka. Europe, u'rope. Ocean, o'shun.

Asia, a'she-a.

What does the above Map show?

It shows how the Continents are divided.

How is the Western Continent divided? Into North America and South

America.

How is the Eastern Continent divided?

Into Europe, Asia, and Africa.

What are these divisions called?

Grand Divisions of the Earth.

How many Grand Divisions are there in the Western Hemisphere?

Two.

How many Grand Divisions are there in the Eastern Hemisphere?

Four.

How many Grand Divisions of land are there on the Earth?

Six.

Mention them.

North America, South America, Europe, Asia, Africa, and Australia.

Of these, which is the largest?

Asia.

Which is the smallest?

Australia.

What clsc is shown on the Map, besides the Grand Divisions of the land?

The Grand Divisions of the Ocean.

What is the Ocean?

It is a very large body of salt water.

#### LESSON VII.

Spell the following words:

Atlantic, at-lan'tik.
Arctic, ark'tik.

Pacific, pa-sif'ic. Indian, in'de-an.

How is the Ocean divided?

Into five parts.

What is each part called?

Each part is called an Ocean.

What are the names of these five Oceans?

The Arctic, the Pacific, the Indian, the Southern, and the Atlantic Ocean.

Where is the Arctic Ocean?

In the northern part of the Western and the Eastern Hemisphere.

Spe

Here is

W

Α

wate

Where is the Pacific Ocean?

In the eastern part of the Eastern Hemisphere, and the western part of the Western Hemisphere.

Where is the Indian Ocean?

In the central part of the Eastern Hemisphere.

Where is the Southern Ocean?

In the southern part of the Eastern and the Western Hemisphere.

Where is the Atlantic Ocean?

In the eastern part of the Western Hemisphere and the western part of the Eastern Hemisphere.

In what direction from North America is the Arctic Ocean?

North.

In what direction from Europe and Asia is the Arctic Ocean?

North.

In what direction from Asia is the Pacific Ocean?

East.

In what direction from Africa is the Indian Ocean?

East.

In what direction from Africa and Europe is the Atlantic Ocean?

West.

In what direction from North and South America is the Pacific Ocean?

West.

he Westhere.

Eastern ern part

Eastern

Eastern

Western n part of

crica is the

nd Asia is

the Pacific

the Indian


Europe is

and South

#### LESSON VIII.

Spell the following words:

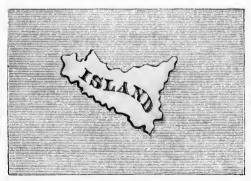
Island, i'land. Isthmus, ist'mus.
Peninsula, ren-in'shu-la. Connecting, kon-nekt'ing.



Here is a Picture of some land surrounded by water. It is called an Island.

What is an Island?

An Island is land surrounded by Peninsula to the main land. water.



Here is a Map of an Island.

By what is an Island surrounded?

By Water.



Here is a Picture of a portion of land something like an Island, only it is not quite surrounded by water. It is called a Peninsula.

What is a Peninsula?

A Peninsula is land not quite surrounded by water.

What is an Isthmus?

An Isthmus is land which joins a Peninsula to the main land.



Here is a Map of a Peninsula and an Isthmus,

What is land called which is almost surrounded by water?

What is land called when quite surrounded by water?

#### LESSON IX.

Spell the following words:

Pro-jects', Moun'tain,

Vol-ca'no, La'va.



Here is a Picture of a Cape.

What is a Cape?

A Cape is a point of land which projects into the water.



Here is a Mnp of a portion of some country, and on its coast you see three Capes.

What is a point of land which projects into the water called?



Here is a Picture of some Mountains.

What is a Mountain?

A Mountain is land much higher than the surrounding country.

What is a Mountain Range or Chain? Many Mountains joined together.

What is a Volcano?

A Volcano is a mountain which sometimes sends forth fire, smoke, ashes, and lava.

nex



Here is a Map of a Mountain Chain.


Mention the names of the Natural Divisions of the land.

Continent, Island, Peninsula, Isthmus, Cape, and Mountain.

#### LESSON X.

Spell the following words:

Sea, In-closed,' Strait, Ex-tend'ing, Gulf, Sep'a-rates.



Here is a Picture of a body of water called a Sea.

What is a Sea?

higher

in?

ether.

which

smoke,

Divisions

a, Isth-

A Sea is a large body of water, next in size to an Ocean.



Here is a Map of a Sea.

What bodies of water are larger than Seas? Oceans.


By what is a Sea partly inclosed? By land.



Here is a Picture of a body of water. It is called a Gulf or Bay.

What is a Gulf or Bay?

A Gulf or Bay is a body of water extending into the land.



Here is a Map of a Bay.

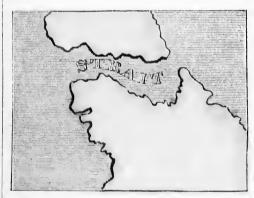
What is a body of water extending into the iand called?



Here is a Picture of a narrow body of water between two larger bodies of water. It is called a Strait.

What is a Strait?

A Strait is a narrow passage which connects two larger bodies of water.



Here is a Map of a Strait.

What does a Strait separate?
It separates two bodies of land.
What does a Strait connect?
It connects two bodies of water.

Is a Strait narrower or wider than the bodies of water which it connects?

#### LESSON XI.

Spell the following words:

Lake, Riv'er, Chan'nel, Source, Mouth, Shal'low.

What is a Channel?

A Channel is a wide Strait.

What is a Sound?

A shallow Strait or Bay.



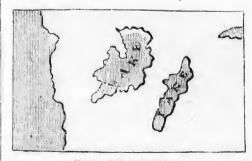
W

ing


Here is a Picture of a body of water. It is called a Lake.

What is a Lake?

A Lake is a body of water almost, or quite, inclosed by land.



Here is a Map of two Lakes.



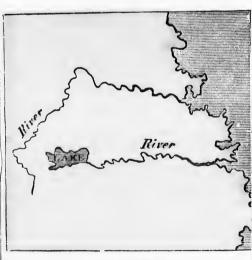
Here is a Picture of a pretty stream of water. It is called a

What is a River?

a Lake.

almost.

A River is a stream of water flowing through the land.



Here is a Map of two Rivers.

What is a stream of water called?
A River.

What is the Source of a River?

The Source of a River is where it rises.

What is the Mouth of a River?

The Mouth of a River is where it empties.

What are the names of the Natural Divisions of the Water?

Ocean, Sea, Gulf or Bay, Strait, Channel, Sound, Lake, and River.

#### LESSON XII.

Review of the Principal Definitions.

GEOGRAPHY is a description of the Earth.

THE EARTH is the Planet or body on which we live.

THE EARTH'S SURFACE is composed of Land and Water.

A MAP is a drawing of the Earth's Surface.

THE PRINCIPAL DIRECTIONS ON A MAP are North, East, South, and West.

THE OTHER DIRECTIONS ON A MAP are North-east, South-east, Northwest, and South-west.

Norrh is toward the top of a Map.

South is toward the bottom of a Map.

East is toward the right-hand side of a Map.

West is toward the left-hand side of a Map.

#### LESSON XIII.

Review of the Principal Definitions-Continued.

THE EARTH is sometimes called a Sphere.

A SPHERE is a round body.

A Hemisphere is half of a round body.

A MAP OF THE WORLD contains two Hemispheres; one is called the Western, and the other the Eastern, Hemisphere.

A MAP OF THE WESTERN HEMI-SPHERE is a Map of the western half of the Earth.

A MAP OF THE EASTERN HEMI-SPHERE is a Map of the eastern half of the Earth.

#### LESSON XIV.

Review of the Principal Definitions-Continued.

A CONTINENT is a large body of land surrounded by water.

An Island is land surrounded by water.

A Peninsula is land not quite surrounded by water.

An Isthmus is land which joins a Peninsula to the main-land.

 $\mathbf{A}$ 

inclo

ing 1

it ris

is w

 $\mathbf{T}$ 

T

W

W

T

H

H

E

Nat

been

F

of the


on w. W

A CAPE is a point of land which projects into the water.

A MOUNTAIN is land much higher than the surrounding country.

A MOUNTAIN RANGE OR CHAIN is many mountains joined together.

A Volcano is a Mountain which sometimes sends forth fire, smoke, ashes, and lava.



A Volcano.

#### LESSON XV.

Review of the Principal Definitions-Continued.

An Ocean is a very large body of salt water.

A SEA is a large body of water, next in size to an Ocean.

A GULF OR BAY is a body of water extending into the land.

h joins a

nd which

h higher v.

Снаіn is ther.

in which smoke,

Continued.

body of

water,

of water

A STRAIT is a narrow body of water.

A CHANNEL is a wide Strait.

A Sound is a shallow Strait or Bay.

A LAKE is a body of water almost inclosed by land.

A RIVER is a stream of water flowing through the land.

THE SOURCE OF A RIVER is where

it rises.

THE MOUTH OF A RIVER is where it empties.

#### LESSON XVI.

#### CENERAL QUESTIONS.

What is the name of the planet on which we live?

What is the Earth like in shape?
What does Geography teach?
What is the Earth's surface?

The outside part.

Of what does the surface of the Earth consist? How much of the Earth's surface is Land? About one-fourth.

How much of the Earth's surface is Water?
About three-fourths.

How much more Water is there than Land? What are the names of the Natural Divisions of the Land?

Why are these Divisions called Natural?
Because they have been formed by
Nature.

What are the Divisions called which have been formed by man?

Political Divisions.

Mention some Political Divisions. States, Cities, Towns, etc.

The boy in the picture is trying to find out which way is East, West, North, and South. His arms are extended straight out from his body; his right hand points toward that part of the heavens where the sun rises—that is East; his left hand, to that part where the sun sets—that is West; before him is North, and behind him is South. These are called the Cardinal Points of the Compass.



How can you tell the Points of the Compass?
By noticing where the Sun rises and sets.

Where does the Sun rise?

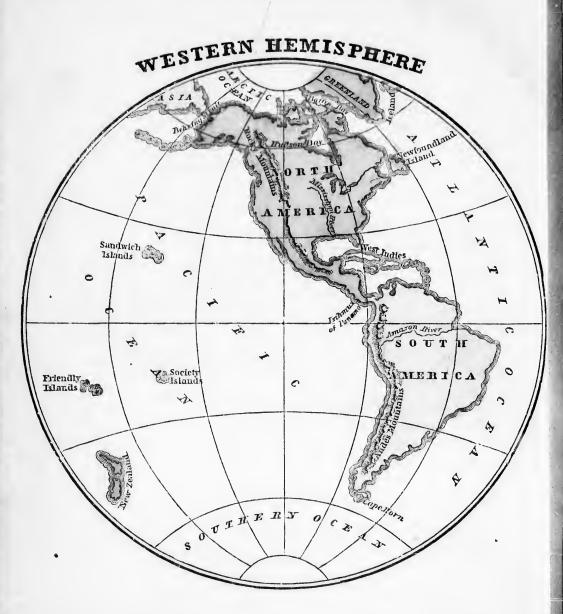
In the East.

Where does it set?

In the West.

If you extend your arms, like the boy in the picture, so that your right hand points to the East and your left to the West, where will the North be?—Where will the South be?

What part of a Map do we call North? What part of a Map do we call South? What part of a Map do we call East? What part of a Map do we call West?



Spell Greenl Baffin,

Baffin. West Newfo

Who Hemisp No

Whi Ameri

Ameri No

Who Ameri Gre

In a

Who

Who South

Th Wh

Pacific

Zeala

Spel

Pana And Rock

Who Ameri

2

#### LESSON XVII.

Spell the following words:

Greenland, green'land. Baffin, baf'fin.

Society, so-si'e-te. Sandwich, sand'wich. New Zealand, nu ze'land.

West Indies, in'deez, Newfoundland, nu'fund-land. Friendly, frend'le.

What Grand Divisions are on the Western Hemisphere?

North America and South America.

Which is larger, North America or South America?

North America.

What large Island lies north-east of North America?

Greenland.

In what part of the Western Hemisphere is Greenland?

What Island lies east of North America? Newfoundland.

What group of Islands is between North and South America?

The West Indies.

What four groups of Islands are there in the Pacific Ocean?

The Sandwich, the Society, New America? Zealand, and the Friendly Islands.

#### LESSON XVIII.

Spell the following words:

Panama, pan-a-mah'. Andes, an'deez.

· Hudson, hud'sun. Behring, be'ring.

Rocky, rok'e.

Mississippi, mis-sis-sip'pe.

Amazon, am'a-zon.

What Isthmus connects North and South America?

The Isthmus of Panama.

What Cape is south of South America? Cape Horn.

What Mountains are in South America? The Andes.

In what part of South America are they? In the western part.

What Mountains are in North America? The Rocky Mountains.

In what part of North America are they? In the western part.

What Oceans are in the Western Hemisphere? The Arctic, the Atlantic, the Southern, and the Pacific Ocean.

Which one is north of North America? Which one is east of North and South

America? Which one is south of South America?

Which one is west of North and South America?

What Bay is west of Greenland?

Baffin Bay.

What Bay is in the northern part of North

Hudson Bay.

What Strait is between North America and Asia?

Behring Strait.

Between what two Oceans is Behring Strait?

The Arctic and the Pacific Ocean.

What River is in North America?

The Mississippi River.

What River is in South America?

The Amazon River.



Spell Japan, ja Philippin

Philippin Celebes, Borneo,

What Hemisp

Eur Whie

Aus Whice Afr Wha

The Wha

ippine . Bor

Wha Wha

Wha Wha Sun

Sur Wha Mac

Spell Ural, u'r

Altai, ahi Himalay Kong, ko

> Wha The

#### LESSON XIX.

Spell the following words:

Japan, ja-pan'. Philippine, fil'ip-pin. Celebes, sel'e-beze.

Van Diemen's Land, van de'menz. Java, jah'va.

Sumatra, su-mah'tra.

Madagascar, mad-a-gas'kar.

Borneo, bor'ne-o. New Guinea, nu ghin'ne.

What Grand Divisions are on the Eastern Hemisphere?

Europe, Asia, Australia, and Africa.

Which two are furthest north?

Which one is furthest south-east?

Australia.

Which extends furthest west?

Africa.

What two groups of Islands are east of Asia? The Japan and Philippine Islands.

What large Island is south-west of the Philippine Islands?

Borneo.

What Island is east of Bornco? What Island is east of Celebes?

What Island is south of Australia?

What Island is south of Bornco?

What Island is north-west of Java?

Sumatra.

What Island is east of Africa?

Madagascar.

#### LESSON XX.

Spell the following words:

Ural, u'ral,

China, chi'na.

Altai, ahl-ti.' Himalaya, him-a-la'ya. Nile, nile.

Mediterranean, med-i-ter-ra'ne-an.

Kong, kong.

Niger, ni'jer.

What Islands are off the west coast of Europe? The British Isles.

What Cape is in the southern part of Africa?

The Cape of Good Hope.

What Mountains are between Europe and Asia?

The Ural Mountains.

What Mountains are in the northern part of Asia?

The Altai Mountains.

What Mountains are in the southern part of Asia?

The Himalaya Mountains.

What Mountains are in the western part of Africa?

The Kong Mountains.

Where are the Ural Mountains?

Where are the Altai Mountains?

Where are the Kong Mountains?

What Occans are in the Eastern Hemisphere?

The Arctic, the Pacific, the Indian, the Southern, and the Atlantic Ocean.

Which Ocean is north of Europe and Asia?

Which Occan is cast of Asia?

Which Occan is south of Asia?

Which is south of the Indian Occan?

Which Ocean is west of Africa and Europe?

What Sea is west of the Philippine Islands?

The China Sea.

What Sca is between Africa and Asia?

The Red Sea.

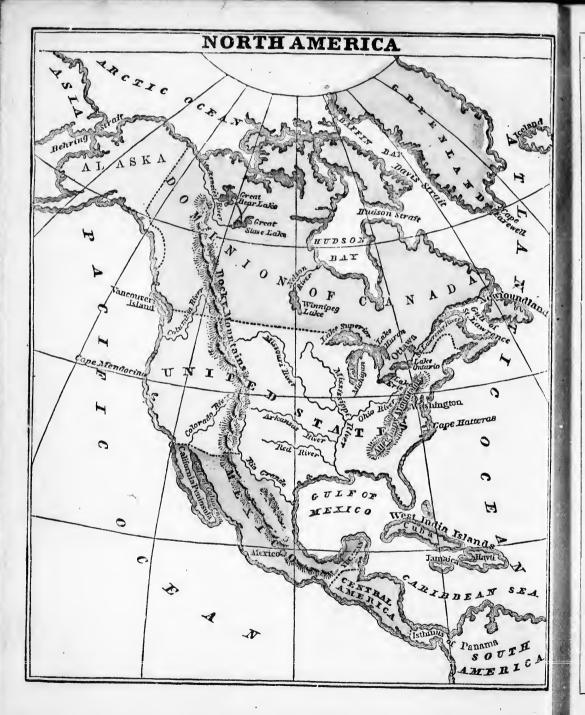
What Sea is between Africa and Europe?

The Mediterranean Sea.

What two Rivers are in Africa?

The Nile and the Niger.





Spel Al

Nonorti east

and
M
D

Stat
In
T

To To

In T In ica?

T:

A hous

Re the U mark will be

> No O

#### LESSON XXI.

Spell the following words:

Alaska, a-las'ka, Ottawa, ot'ta-wa.

Washington, wash'ing-tun. Mexico, mex'e-ko.

How is North America bounded?

North America is bounded on the north by the Arctic Ocean, on the east by the Atlantic, and on the south and west by the Pacific Ocean.

Mention the countries of North America.

Dominion of Canada, United States, Mexico, and Central America.

In what part of North America is Alaska? The north-western part.

To what country does it belong?

To the United States. .

In what part is the Dominion of Canada? The northern part.

In what part are the United States?

The central part.

In what part are Mexico and Central Am rica?

The southern part.

What is a City?

A City is a large collection of houses and inhabitants.

What is the Capital of a State or Country? The city where its laws are made.

Remark.-Look upon the map, and you will see in the United States the name Washington with this mark \* near it. In this manner the Capital Cities will be marked on the maps.

Name the Capital of the Dom. of Canada. Ottawa.

Mention the Capital of the United States. Washington.

What City is the Capital of Mexico? Mexico.

#### LESSON XXII.

Spell the following words:

Cuba, ku'ba. Hayti, ha'te.

California, kal-e-for'ne-a. Hatteras, hat'te-ras,

Jamaica, ja-ma'ka.

Mendocino, men-do-se'no. Vancouver, van-koo'ver. Alleghany, al-le-ga'ne.

What Island is north-east of the Dominion of Canada?

What Island is east of the Dominion?

What Islands are south-east of the United States?

The West India Islands.

What Island is west of Canada?

Vancouver Island.

What Peninsulas belong to Mexico? California Peninsula and Yucatan.

What Isthmus connects North and South America?

What Cape is in the eastern part of the United States?

Cape Hatteras.


What Cape is on the west coast of the United States?

Cape Mendocino.

What Cape is south of Greenland? Cape Farewell.

What Mountains are in the eastern part of the United States?

What Mountains are in the western part of the United States?



Capitol at Washington.

#### LESSON XXIII.

Spell the following words:

Caribbean, kar-rib-be'an. Saint Lawrence, law'rence. Huron, hu'ron. Winnipeg, win'ne-peg.

Superior, su-pe're-or. Ontario, on-ta're-o.

What Oceans nearly surround North America?

The Arctic, the Atlantic, and the Pacific Ocean?

Which Occan is north of North America? Which Ocean is east of North America? Which Ocean is west of North America? What Sea is east of Central America? The Caribbean Sea.

What Bay is west of Greenland?

Baffin Bay.

What Bay is in the Dominion of Canada? Hudson Bay.

What Gulf is east of the Dominion?

The Gulf of St. Lawrence.

What Gulf is south of the United States? The Gulf of Mexico.

What Gulf cast of California Peninsula? The Gulf of California.

What Strait is west of Greenland? Davis Strait.

What Strait in the cust of the Dominion of Canada?

Hudson Strait.

What two Lakes are in the northern part? Great Slave and Great Bear Lake.

What Lake in the Dominion of Canada, south-west of Hudson Bay?

Lake Winnipeg.

Si

Can

Don $\mathbf{T}$ 

rise I

of A

Mis

anoi

the .

the

What Lakes are between the Dominion of Canada and the United States?

Superior, Huron, Erie, and Ontario.

#### LESSON XXIV.

Spell the following words

Mackenzie's, mak-ken'zeez. Rio Grande, re'o grahn'da. Missouri, mis-soo're. Arkansas, ar'kan-saw.

What River is in the northern part of the Dominion of Canada?

The Mackenzie's River.

In what Lake does it rise?

Great Slave Lake.

Into what Ocean does it empty?

The Arctic Ocean.

What River rises in Lake Winnipeg?
Where does the Nelson River empty?
Into Hudson Bay.

In what Lake does the St. Lawrence River rise?

In Lake Ontario.

Into what Gulf does it empty?

What two large Rivers empty into the Gulf of Mexico?

The Mississippi and the Rio Grande.

What River empties into the east side of the Mississippi River?

The Ohio River.

What is a River called which empties into another River?

A Branch.

What three Rivers empty into the west side of the Mississippi River?

The Missouri, the Arkansas, and the Red River.

#### LESSON XXV.

Spell the following words:

Colorado, kol-o-rah'do. Columbia, ko-lum'be-a. Esquimaux, es'ke-mo. Indians, in'de-anz.

What River is between the United States and Mexico?

The Rio Grande.

What River empties into the Gulf of California?

The Colorado River.

What River in the United States empties into the Pacific Ocean?

The Columbia River.

What is North

North America is one of the Grand Divisions of the Western Continent.

By whom is the northern part of North America inhabited?

It is inhabited chiefly by Indians and Esquimaux.

How do these people live?



They live by hunting and fishing.

Describe the Climate, or weather, in the northern part of North America.

It is very cold.

In what part of North America is the Climate very warm throughout the year?

In Mexico and Central America.

nion ? ce.

ed States?

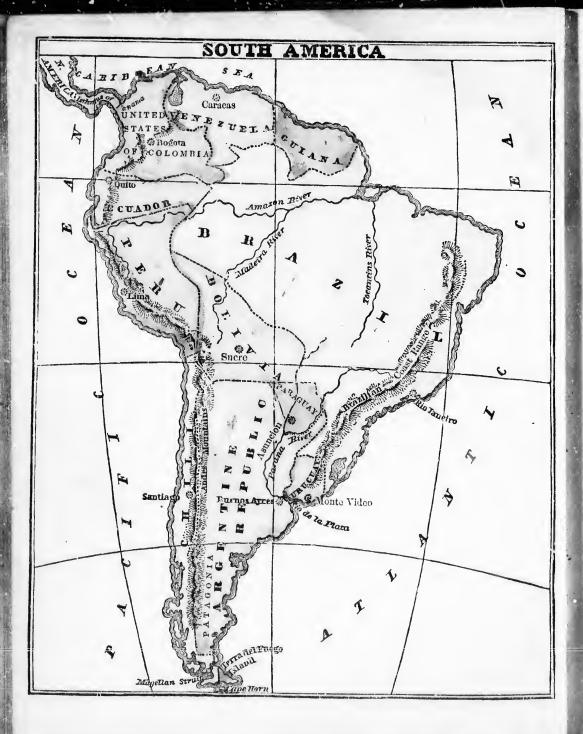
Peninsula?

id ?

Dominion of

thern pårt? Bear Lake.

of Canada,



Mag Cole Ver Gui Bra Uru Arg

nort east sout on t

zuel gent Per agor Sou

Chil pub O W W

dor,
W
G
Arg

Para W of C

#### LESSON XXVI.

Spell the following words:

Magellan, mah-jel'lan. Colombia, ko-lom'be-a. Venezuela, ven-ez-we'la. Guiana, ghe-ah'na. Brazil, bra-zil'. Uruguay, oo-roo-gwi'.

Argentine, ar'jen-teen.

Patagonia, pat-a-go'ne-a. Chili, chil'le. Bolivia, bo-liv'e-a. Peru, pe-roo'. Ecuador, ek-wa-dor'. Paraguay, pah-rah-gwi'. Bogota, bo-go-tah'.

How is South America bounded?

South America is bounded on the north by the Caribbean Sea, on the east by the Atlantic Ocean, on the south by the Strait of Magellan, and on the west by the Pacific Ocean.

Mention the Countries of South America.

United States of Colombia, Venezuela, Guiana, Brazil, Uruguay, Argentine Republic, Chili, Bolivia, Peru, Ecuador, and Paraguay. Patagonia, the southern extremity of South America, belongs partly to Chili, partly to the Argentine Republic.

Of these Countries, which is the largest?
Which is the smallest? Uruguay.
Which four border on the Pacific Ocean?
United States of Colombia, Ecuador, Peru, and Chili.

Which four border on the Atlantic Ocean? Guiana, Brazil, Uruguay, and the Argentine Republic.

Which two are in the interior? Paraguay and Bolivia.

What City is the capital of the United States of Colombia? Bogota.

#### LESSON XXVII.

Spell the following words:

Caracas, kah-rah'kas. Rio Janeiro, ri'o ja-ne'ro. Monte Video, mon'te vid'e-o.

Buenos Ayres, bo'nos a'riz.

Santiago, sahn-te-ah'go. Sucre, soo'kra.

Lima, le'mah. Quito, ke'to.

Asuncion, ah soon-se-own'.

What Country is east of U.S. of Colombia? What city is the capital of Venezuela? Caracas.

What Country is south of Venezuela and Guiana? What City is the capital of Brazil? Rio Janeiro.

What Ocean bounds Brazil on the east?
What two Countries lie between Brazil and
the Argentine Republie?

Paraguay and Uruguay.

What City is the capital of Paraguay? Asuncion.

What City is the capital of Uruguay?
What Country is east of Chili?
What City is the capital of the Argentine
Republic?

Buenos Ayres.

What Ocean bounds Chili on the west?
What City is the capital of Chili?
What Country bounds the Argentine Recrui

What Country bounds the Argentine Republic on the north?

What City is the capital of Bolivia? Sucre.

What Countries are west of Bolivia?
What City is the capital of Peru?
What two Countries are cast of Peru?
What Country is north of Peru?
What City is the capital of Ecuador? Q.
What Country is north of Ecuador?



Catching wild Cattle in South America.

#### LESSON XXVIII.

Spell the following words:

Terra del Fuego, ter'rah del fwa'go. Tocantins, to-kan-teens'.

Brazilian, bra-zil'e-an. Madeira, mah-da'ra.

"o de la Plata, re'o da lah plah'tah. Parana, pah-rah-nah'.

What Island is south of Patagonia? Terra del Fuego.

By what Isthmus are North and South America connected?

What Cape is at the south of South America? Cape Horn.

What Mountains are in the castern part of Brazil?

The Brazilian Coast Range.

What Mountains are in the western part of South America?

#### The Andes Mountains.

What Ocean is east of South America? What Ocean is west of South America? What Sea is north of South America? The Caribbean Sea.

What Strait is between Patagonia and Terra del Fuego?

The Strait of Magellan.

What large River rises in Peru?

The Amazon River.

What course does the Amazon River flow?

It flows an easterly course.

Into what Ocean does it empty?

Into the Atlantic Ocean.

What large River rises in Bolivia?

Withe M

In T]

W/ W/ zilian Tl

 $W_{t}$   $T_{t}$   $B\epsilon$  the~P

B tine

Oj the lo

 $egin{array}{c} \mathbf{T} \ W \ popu \end{array}$ 

R Oj W

 $O_{j}$ 

0.

 $I_{n}$  And

I

Into what River does it empty? The Amazon River.

What River in Brazil is east of the Madeira River?

The Tocantins River.

What course does it flow?

What River rises in the Brazilian Coast Range?

The Parana River.

What is its lower part called?

The Rio de la Plata.

Between what two countries does the Parana River flow?

Between Paraguay and the Argentine Republic.



Of the Rivers in South America, which is the longest?

The Amazon River.

What City in South America is the most populous?

Rio Janeiro.

Of what Country is Rio Janeiro the capital? What City ranks next to Rio Janeiro?

Buenos Ayres.


Of what is Buenos Ayres the capital? Of the Argentine Republic.

On what River is Buenos Ayres?

On the Rio de la Plata.

In what Countries of South America are the Andes Mountains?

In Venezuela, U.S. of Colombia,



Animals of North and South America.

Ecuador, Peru, Bolivia, Argentine Republic, and Chili.

What is South America?

South America is one of the Grand Divisions of the Western Continent.

What are the most important productions of South America?

Sugar-care, coffee, cocoa, oranges, pine-apples, indigo, rose-wood, India-rubber, drugs, wheat, and corn.

Describe the Climate of the central and the northern part of South America.

It is very warm.

Describe the Climate of Patagonia.

It is very cold.

What Country in South America is noted for its rich mines of gold and diamonds?

Brazil.

What Country is noted for its mines of silver and gold?

Peru.

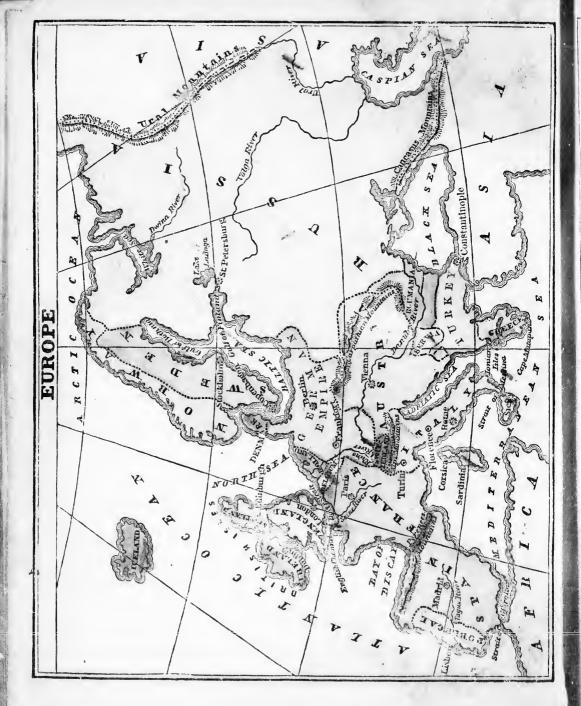
nerica ? nerica ? erica ?

ia and Terra

River flow ?

ia?

se.



What Empire is south of Denmark? The Gorman Emnire

Where is Italy?

LESSON XXX.

F



# LESSON XXX

Roumania, roo-ma'ne-a-Portugal, por'tu-gal. Adriatic, re-at'ik. Austria, aws'tre-a. Italy, it'a-le. Spell the following words: Caspian, kas'pe-an. Sweden, swe'den. Norway, nor'wa. Russia, rush'a. Turkey, tur'ke.

How is Europe bounded?

the east by Asia and the Cas-Sea, and on the west by the pian Sea, on the South by the Black and the Mediterranean north by the Arctic Ocean, on Europe is bounded on the Atlantic Ocean.

What three countries are in the northern part of Europe?

the southern Norway, Sweden, and Russia. Turkey is in Where is Turk 1? part of Europe.

Austria is in the central part What Country is south of Turkey? On what River does Roumania lie? What Sea is east of Turkey? Where is Austria? of Europe.

What three Countries bound Austria on the east?

Italy is in the southern part Where is Italy?

of Europe.

What sea is east of Haly? Where is France?

of Europe.

Spain is in the south-western Where is Spain? part of Europe.

What Ocean is west of Porlugal? What Country is west of Spain?

# LESSON XXXI.

Switzerland, swit'zer-land. Spell the following words:

Stockholm, stok'holm. Scotland, skot'land. England, ing'gland. Ireland, ire'land. Saint Pctersburg, pe'terz-berg. Belgium, hel'je-um. Holland, bol'land. German, jer'man. Prussia, prush'a. Baltic, bawl'tik.

Where is Belgium?

What Country bounds Belgium on the North of France.

What Country bounds it on the north? Holland

What Sea is north of Holland?

What Empire is south of Denmark? The German Empire.

How is the German Empire situ-

In the central part of Europe, France is in the western part north and west of Austria

Switzerland is in the central What Country east of the Baltic? What Sea is west of Denmark? What Sea is east of Sweden? Where is Switzerland?

part of Europe, between France

and Austria.

Portugal is in the south-west-How is Portugal situated? ern part of Europe. What Countries are in the British

Scotland, England, and Ireland.


What City is the capital of Sweden and Which is furthest north? Norway?

What City is the capital of Russia? In what part of Sweden is it?

Stockholm.

In what part of Russia is it?

St. Petersburg.



Trafalgar Square, London.

#### LESSON XXXII.

Spell the following words:

Vienna, ve-en'na. Madrid, mad-rid'.
Danube, dan'ube. Seine, sane.
Paris, par'ris. Tagus, ta'gus.
Constantinople, kon-stan-te-no'pl. Lisbon, liz'bun.

What City is the capital of Turkey? Constantinople.

Where is Constantinople?
In what direction from Turkey is Austria?
What City is the capital of Austria?
Vienna.

On what River is Vienna?

What Country is south of Switzerland? Italy.

 $H_0$   $W_0$ 

Or Oj Oj

Ger

What City is the capital of Italy?
Rome, in the western part of Italy.

What City was formerly the capital? Florence, on the River Arno. What Sea is south of France? What City is the capital of France? Paris.

On what River is Paris?
What City is the capital of Spain?
Madrid.

How is Madrid situated?

What City is the capital of Portugal? Lisbon.

On what River is Lisbon?

Of what Country is Lisbon the capital?

Of what Country is Paris the capital?

#### LESSON XXXIII.

Spell the following words:

Frankfort, frank'fort.
Copenhagen, ko-pen-ha'gen.
Berlin, ber'lin.
Edinburgh, ed'in-bur-ruh.
London, lun'd'n.

Dublin, dub'lin.
Sicily, sis'e-le.
Corsica, kor'se-ka.
Sardinia, sar-din'e-a.
Iceland, ice'land.

On what Sea does Denmark border? What City is the capital of Denmark? Copenhagen.

How is it situated?

On an island of Denmark.

What Country is south of Denmark?
What are included in the German Empire?
Prussia and other States.

What City is the capital of Prussia and the German Empire? Berlin.

How is Frankfort situated?

In the west of the German Empire.

Mention the Countries of the British Isles. What City is the capital of Scotland? Edinburgh.

What City is the capital of England? London.

What City is the capital of Ireland? Dublin.

What three large Islands are there in the McLiterranean Sea?

Sicily, Corsica, and Sardinia. Which two of these are west of Italy?
What Island is west of Norway?
Iceland.

In what Ocean is Iceland? What Peninsulas are in Europe?

Norway and Sweden, Greece, Italy, Spain and Portugal, and Denmark.

#### LESSON XXXIV.

Spell the following words:

Matapan, mat-a-pan'. Caucasus, kaw'ka-sus. Pyrenees, pir'en-eez. Carpathian, kar-pa'the-an.

What Cape is in the southern part of Greece?

Cape Matapan.

What Mountains are between Europe and Asia?

The Ural and the Caucasus Mountains.

Where are the Pyrenees Mountains?

The Pyrenees Mountains are between France and Spain.

What Mountains are in Central Europe?

The Carpathian Mountains and the Alps.

In what Country of Europe are the Carpathian Mountains?

In what Countries of Europe are the Alps?

The Alps are chiefly in Switzerland and Northern Italy.

What Ocean is north of Europe?

zerland?

y? n part of

pital? Arno.

ance?

.... 2

ain ?

What Ocean is west of Europe? What Sea is north of Russia!

The White Sea.

What Sea is south-east of Russia?

The Caspian Sea.

What Sea is south of Russia?

The Black Sea.

Where is the Mediterranean Sea?

The Mediterranean Sea is south of Europe.

What Sea is between Italy and Austria? The Adriatic Sea.

Where is the North Sea?

The North Sea is east of Scotland and England.

Where is the Baltie Sea?

The Baltic Sea is north of the German Empire, and west of Russia.

In what direction is it from Russia?

#### LESSON XXXV.

Spell the following words:

Biscay, bis'ka. Finland, fin'land.

Bothnia. both'ne-a. Messina, mes-se'na.

Gibraltar, je-brawl'ter.

Dover, do'ver. Ladoga, lah'do-ga. Dwina, dwi'na. Volga, vol'ga.

Rhine, rine.

Where is the Bay of Biscay?

The Bay of Biscay is west of France.

What two Gulfs are west of Russia?

The Gulf of Bothnia and the Gulf of Finland.

Which one is further north?

Where is the Strait of Messina?

The Strait of Messina is between Italy and Sicily.

What Strait is between Spain and Africa? The Strait of Gibraltar.

Where is the Strait of Dover?

The Strait of Dover is between England and France.

What Channel is between England and France?

Where is Lake Ladoga?

Lake Ladoga is in the western part of Russia.

What River in Russia empties into the White Sea?

The Dwina River.

What Rivers empty into the Caspian Sea?

The Ural and the Volga River.

Through what three Countries does the Danube River flow?

The Danube flows through the German Empire, Austria, and Roumania.

Into what Sea does it empty?

Through what two Countries does the .
River flow?

The Tagus River flows through Spain and Portugal.

Into what Ocean does the Tagus empty?

Through what Country does the Seine flow? The Seine flows through France.

Into what Channel does it empty?

Through what Countries does the Rhine flow?

The Rhine flows through the German Empire and Holland.

L:

B

B

In

docs

and

Gra Eas

E

W large L

R city

> H H

Eur I

И Eur I

· W prod I

and W

gre

is between

and Africa?

is between

England and

estern part

into the White

aspian Sca?
a River.
s does the Dan-

igh the Ger-Roumania.

does the

ws through

rus empty?
the Seine flow?
th France.

pty? the Rhine flow? 1gh the **Ger**- Between what two Countries does it flow?

Between Switzerland and the German Empire.

Into what Sea does it empty?

#### LESSON XXXVI.

What is Europe?

Europe is one of the Grand Divisions of the Eastern Continent.

What City in Europe is the largest?

London.

REMARK.—London is the largest and richest city in the world.

What City ranks next to London?

Paris.

What is the Climate of the northern part of Europe?

It is, for the most part, cold.

What is the Climate of the southern part of Europe?

It is warm.

· What are some of the most important mineral productions of Europe?

Iron, lead, tin, copper, quicksilver, and coal.

What are some of the most important vegetable productions of Europe?

Wheat and other grains; also a great variety of delicious fruits.



Animals of Europe.

What Country in Europe is noted for its delightful climate and beautiful scenery?

Italy.,

For what is Turkey noted?

For the manufacture of carpets and silk goods.

What Country in Europe is noted for its lofty mountains and beautiful lakes?

Switzerland.

For what productions is France noted? For wines, brandy, and silk.

For what is England noted?

For the manufacture of cotton and woolen goods, and hardware.

What is the Island on which Scotland and England are situated, called?

It is called Great Britain.

Of what does it form a part?

It forms a part of the British Isles.

Where is Hindostan? 1 . . . . . LESSON XXXVII.

What City is the capital of the Chi-

moso Finning ?



# LESSON XXXVII.

Spell the following words:

Siberis, si-bo're-a. Hindostan, hin-doo-stan'.
Anam, a-nam'.
Afghanistan, ahf-gahn-is-tahn'.
Beloochistan, bel-oo-chis-tahn'.
Burmah, ber'ma. Arabia, a-ra'be-a.

How is Asia bounded?

Asia is bounded on the north by the Arctic Ocean, east by the Pacific Ocean, south by the Indian Ocean, west by the Red Sea, Africa, the Mediterranean, and Europe.

Where is Siberia?

Siberia is in the northern part of Asia.

What two Countries are south of Siberia?

Where is the Chinese Empire? In the eastern part of Asia. What is the south-eastern part of this Empire called?

It is called China, or China Proper.

What two Countries are south of China?

What Country is west of Siam?

Anam and Siam.

nese Empire.

Where is Hindostan?

Hindostan is in the southern part of Asia.

What two Countries bound Hindostan on the west?

Afghanistan and Beloochis-

Which is further north?
Where is Arabia?

Arabia is in the south-western part of Asia.

# LESSON XXXVIII.

Spell the following words:

Persia, per'shes. Calcutta, kal-kut'ts. Pekin, pe-kin'. Teheran, teh-her-rahn'. Turkestan, toor-kes-tahn'

Where is Turkey?

Turkey is in the western part of Asia, north of Arabia.

What Country is east of Turkey?
Persia.

What two Countries are east of Per-

Where is Turkestan?
Turkestan is in the western part of Asia, west of the Chi-

What City is the capital of the Chinese Empire?

Pekin.

In what part of the Empire is Pekin?
Pekin is in the eastern part of the Chinese Empire.

What City is the capital of Hindo-

Calcutta.

What City is the capital of Turkey? Constantinople.

REMARK.—The City of Constantinople is the capital of Turkey in Europe and Turkey in Asia.

What City is the capital of Persia? Teheran.

In what part of Persia is Teheran?
What Country in Asia borders on the
Arctic Ocean?

What three Countries border on the Pacific Ocean?

Siberia, Japan, and the Chinese Empire.

What one borders on the Black Sea? Turkey.

What one borders on the Mediterranean Sea? Of what Country is Pekin the capital?

Turkey.



Animals of Asia.

#### LESSON XXXIX.

Spell the following words:

Chinese, chi-neze'. Ceylon, se'lon. Suez, soo'ez. Comorin, kom'o-rin.

Where are the Japan Islands?

The Japan Islands are east of the Chinese Empire.

Where are the Philippine Islands?

The Philippine Islands are southeast of China.

What Islands are south of the Philippine Islands?

What Island is west of Borneo? What Island is south of Hindostan? Ceylon. What Peninsulas are there in Asia?

TI

W

T

W

 $\mathbf{B}$ 

W

W

T

In

W

T

pian

Hindostan and Arabia.

What Isthmus connects Africa and Asia?

The Isthmus of Suez.

What Cape is in the southern part of Hindostan?

Cape Comorin.

Where are the Ural Mountains?

The Ural Mountains are between Europe and Asia.

Where are the Altai Mountains?

They are between Siberia and the Chinese Empire.

Where are the Himalaya Mountains?

They are between Hindostan and the Chinese Empire.

What Ocean is north of Asia? What Ocean is east of Asia? What Ocean is south of Asia?

#### LESSON XL.

Spell the following words:

Arabian, a-ra'be-an. Bengal, ben-gawl'.

Obe, o'be.

Aral, ar'al. Persian, per'shan. Lena, le'na.

What Sea is west of the Japan Islands? The Sea of Japan.

s are there

nd Ara-

onnects Af-

of Suez.

the southern

Ural Moun-

**Iountains** urope and

Altai Moun-

tween Si-Chinese

iins ? ostan and

shan.

slands?

What Sea is west of the Philippine Islands? The China Sea.

What Sea is between Hindostan and Arabia? The Arabian Sea.

Where is the Red Sea?

Between Asia and Africa.

What Sea is west of Turkey?

The Mediterranean Sea.

What Sea is north of Turkey?

The Black Sea.

What Sea is north of Persia?

The Caspian Sea.

In what direction from Turkestan is the Caspian Sea?

What Sea is north of Turkestan?

The Aral Sea.

What Bay is east of Hindostan?

The Bay of Bengal.

What Gulf is south of Persia?

The Persian Gulf.

What two Rivers are in Siberia?

The Obe and the Lena.

#### LESSON XLI.

Spell the following words:

Amoor, ah-moor'.

Hoang Ho, ho-ang-ho'. Cambodia, kam-bo'de-a. Ganges, gan'jeez.

Indus, in'dus.

Turquoises, tur-keez'ez.

Yang-tse-kiang, yahng-tse-ke-ahng'.

What two Rivers are in China?

The Hoang Ho and Yang-tse-kiang.

What River flows between Anam and Siam?

The Cambodia River.

What two Rivers are in Hindostan?

The Ganges and the Indus.

What is Asia?

Asia is one of the Grand Divisions of the Eastern Continent.

What is the Climate of Asia?

In the northern part it is cold, but in the southern part it is warm.

For what is Siberia noted?

Siberia is noted for its metals and its fur-bearing animals.

What are the chief productions of China?



An Arab.

Rice and tea.

What are the chief productions of Hindostan?

Precious stones, spices, drugs, and valuable woods.

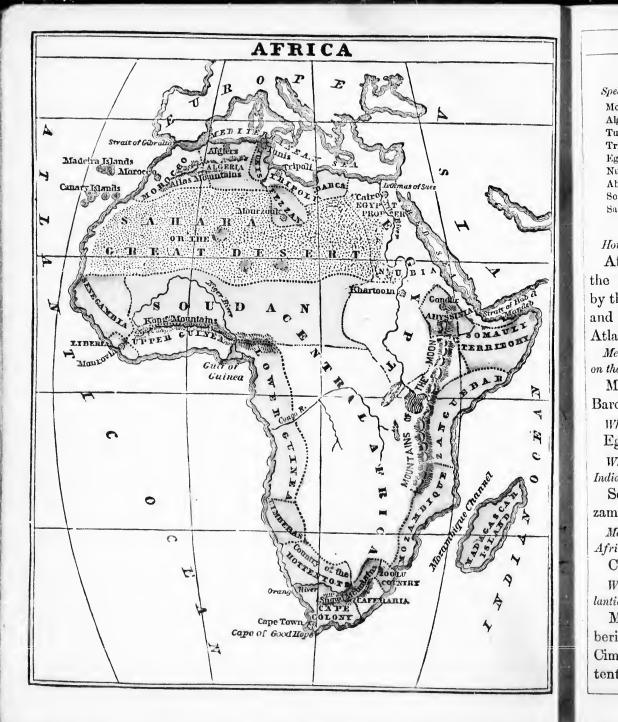
For what production is Arabia noted? Coffee.

For what productions is Turkey noted? Olives and figs.

For what is Persia noted?

For the manufacture of beautiful shawls and carpets.

What precious stones do we get from Persia? Pearls and turquoises.



Spe Mα Alg Tu

 $\mathbf{Tr}$ Eg Nu Λħ

Sa

Hor A the by tl and Atla Me

M Baro W

 $\mathbf{E}_{\boldsymbol{\xi}}$ W India S zam

Me AfriW lanti

M beri Cim

tent

#### LESSON XLII.

Spell the following words:

Morocco, mo-rok'ko. Algeria, al-je're-a. Tunis, tu'nis. Tripoli, trip'o-le. Egypt, e'jipt. Nubia, nu'be-a. Abyssinia, ab-is-sin'e-a. Liberia, li-be're-a. Somauli, so-maw'le. Sahara, sah-hah'ra.

Zanguebar, zang-gha-bar'. Mozambique, mo-zam-beek'. Caffraria, kaf-fra're-a. Hottentots, hot'ten-tots. Cimbebas, sim-ba'bas, Guinea, ghin'e. Senegambia, sen-e-gam'be-a. Soudan, soo-dahn'.

How is Africa bounded?

Africa is bounded on the north by the Mediterranean Sea, on the east by the Red Sea and the Indian Ocean, and on the south and west by the Atlantic Ocean.

Mention the Countries of Africa bordering on the Mediterranean Sea.

Morocco, Algeria, Tunis, Tripoli, Barca, and Egypt.

What Country borders on the Red Sea? Egypt.

What Countries in Africa border on the Indian Ocean and the Mozambique Channel?

Somauli Territory, Zanguebar, Mozambique, Zoolu, and Caffraria.

Mention the most southerly Country of Africa.

Cape Colony.

What Countries in Africa border on the Atlantic Ocean?

Morocco, Sahara, Senegambia, Liberia, Upper Guinea, Lower Guinea, Cimbebas, the Country of the Hottentots, and Cape Colony.

What Country is south of Tripoli? Fezzan.

Where is Soudan?

Soudan is in the central part of Africa.

What lies north of Soudan? Sahara, or the Great Desert.

#### LESSON XLIII.

Spell the following words:

Cairo, ki'ro. Monrovia, mon-ro've-a. Madeira, ma-da'ra, Khartoom, kar-toom'. Canary, ka-na're. Gondar, gon'dar. Bab-el-Mandeb.

What City is the capital of Morocco? Morocco.

What City is the capital of Algeria? Algiers.

What City is the capital of Tunis? Tunis.

What City is the capital of Egypt? Cairo.

On what River is Cairo?


What City is the capital of Nubia? Khartoom.

On what River is Khartoom?

What City is the capital of Abyssinia? Gondar.

What City is the capital of Cape Colony? Cape Town.

In what part of Cape Colony is Cape Town? What City is the capital of Liberia? Monrovia. -



Animals of Africa.

What Island is east of Mozambique? What Islands are west of Moroceo?

The Madeira and the Canary Islands.

What Cape is in the southern part of Cape Colony?

The Cape of Good Hope.

Where are the Atlas Mountains?

The Atlas Mountains are in the northern part of Africa?

What Mountains are in the southern part of Africa?

The Snow Mountains.

What Mountains are in the western part of Africa? Kong. What Mountains in the eastern part of Africa? Mountains of the Moon.

#### LESSON XLIV.

What Ocean is east of Africa? What Ocean is west of Africa? What Sea is between Africa and Europe?

What Sea is between Africa and Asia?

What Gulf is west of Africa? The Gulf of Guinea.

What Strait connects the Mediterranean Sea with the Atlantic Ocean?

The Strait of Gibraltar.

What Strait connects the Red Sca with the Indian Ocean?

The Strait of Bab-el-Mandeb.

What Channel is between Mada-

gascar Island and Africa?

Through what Country does the Nile flow? Into what Sea does the Nile empty?

What River flows through Lower Guinea? The Congo River.

What River in Africa empties into the Gulf of Guinea?

The Niger River.

What is Africa?

Africa is one of the Grand Divisions of the Eastern Continent.

What is the Climate of Africa?
It is hot.

For what is Africa noted?

For its great sandy deserts.

What are some of the important productions of Africa?

Ivory, dates, gold-dust, and palm-oil.

For what is Egypt noted?

For its pyramids and temples.

Tor Kir Que Hai

In Am

of C T bec

and

THE SOUTH-EASTERN BRITISH PROVINCES. HUDSON BAY P

#### LESSON XLV.

Spell the following words:

Toronto, to-ron'to. Kingston, kingz'tun. Quebec, kwe-bek'.

Frederickton, fred'er-tk-tun. Nova Scotia, no'va eko'she-a. New Brunswick, nu brunz'wik. Cape Breton, kape brit'un.

Halifax, hal'e-fax.

Montreal, mon-tre-awl'. Prince Edward, prince ed'ward.

Where are the British Provinces?

In the southern part of British America.

What Provinces, belonging to the Dominion of Canada, are shown on the Map?

The Provinces of Ontario, Quebec, New Brunswick, Nova Scotia, and Prince Edward Island.

What three Cities are in Intario? What two Cities are i.: Quebec? How is Montreal situated?

On an Island in the St. Lawrence.

What City is the capital of New Brunswick? What City is the capital of Nova Scotia? What City is the capital of Newfoundland? What Ocean is east of Newfoundland? Where is Cape Breton Island?

North-east of Nova Scotia.

Where is Prince Edward Island? What River is in New Brunswick? Where is the Ottawa River?

What City is the capital of all British America? Ottawa.

Divisions

een Africa

een Africa

f Africa?inea.

ts the Medihe Atlantie

ibraltar. ts the Red can?

Bab-el-

ween Madu-

Vile flow?

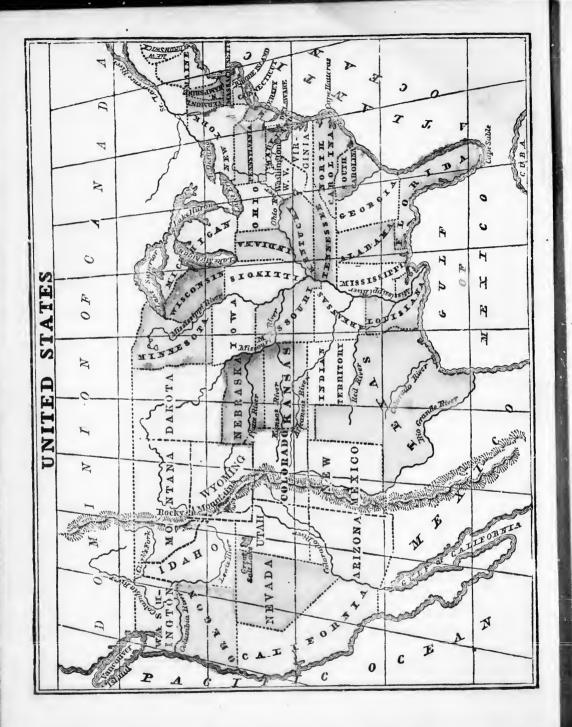
Guinea?

to the Gulf

s. productions

palm-oil.

oles.



Mention the Eastern States.

The Pastorn States are in the Where are the Eastern States?

XLVI

LESSON

# K

## LESSON XLVI.

Spell the following words:

Maryland, ma're-land. Alabama, al-a-bah'ma. Virginia, ver-jin'ya. Florida, flor'e-da. Georgia, jor'je-a. Louisiana, loo-e-ze-an'a. Texas, tex'as. New Jersey, nu jer'ze. Delaware, del'a-ware. New York, nu york'. Vermont, ver-mont'.

New Hampshire, nu hamp'shir. Massachusetts, mas-sa-chu'sets. Pennsylvania, pen-sil-va'ne-a. Connecticut, kon-net'te-kut. North Carolina, kar-o-li'na. Rhode Island, rode i'iand.

The United States are bound- and Texas. of Canada, on the east by the Atlantic Ocean, on the south by the Gulf of Mexico and Mexico, ed on the north by the Dom. and west by the Pacific Ocean. How are the United States bounded?

The United States comprise thirty-eight States, ten Terri-What do the United States comprise? How are the States divided? tories, and one District. Into four sections.

ern, and Western States. Mention them.

Maine, Massachusetts, Rhode Vermont, New Hampshire, Island, and Connecticut. Mention the Eastern States. Mention the Middle States.

New York, New Jersey, Delaware, and Pennsylvania.

Virginia, North Carolina, South Carolina, Georgia, Florida, Ala-Maryland, West Virginia, bama, Mississippi, Louisiana, Which are the Southern States?

# LESSON XLVII.

Colorado, kol-o-rah'do. Nebraska, ne-bras'ka. Minnesota, min-ne-so'ta. Missouri, mi--soo're. Indiana, in-de-an'a. Nevada, na-vah'da. Illinois, ii-le-noi'. Spell the following words: Wisconsin, wis-kon'sin. Tennessee, ten-nes-se'. Kentucky, ken-tuk'ke. Arkansas, arkan-saw. Michigan, mish'e-gan.

The Eastern, Middle, South- Illinois, Indiana, California, Ore- the Potomac River, in the Dis-Minnesota, Wisconsin, Mich- Virginia. see, Arkansas, Missouri, Kanigan, Ohio, Kentucky, Tennessas, Colorado, Nebraska, Iowa, Name the Western States. gon, and Nevada.

The Eastern States are in the north-eastern part of the United Where are the Eastern States? States.

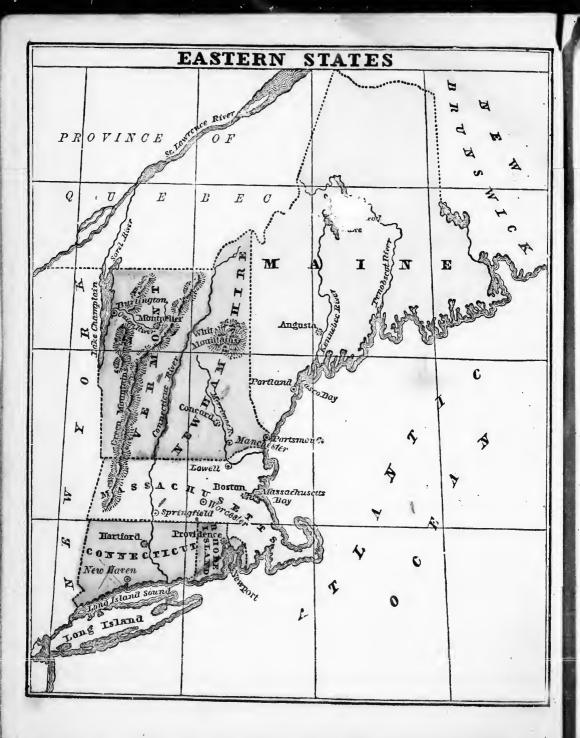
The Middle States are west and south-west of the Eastern Where are the Middle States?

The Southern States are in the southern part of the United Where are the Southern States? States.

The Western States are west Where are the Western States? Mention the Territorics. of the other sections.

ico, Arizona, Utah, Wyoming, It is between Maryland and Washington, Idaho, Montana, Dakota, Indian, New Mex-Where is the District of Columbia? and Alaska.

What City is the capital of the United Washington is situated on States? Where is Washington? trict of Columbia.



 $/H_0$ east?

by t the  $H_0$ 

west? V

by I by N In

Hamp Ho and e

N nort and

Atla  $H_0$ 

and u N sout

west W/TI

Brun W N

W Tł

No of Q

#### LESSON XLVIII.

How is Vermont bounded on the north and east?

Vermont is bounded on the north by the Province of Quebec, and on the east by the Connecticut River.

How is Vermont bounded on the south and west?

Vermont is bounded on the south by Massachusetts, and on the west by New York and Lake Champlain.

In what direction from Vermont is New Hampshire?

How is New Hampshire bounded on the north and east?

New Hampshire is bounded on the north by the Province of Quebec, and on the east by Maine and the Atlantic Ocean.

How is New Hampshire bounded on the south and west?

New Hampshire is bounded on the south by Massachusetts, and on the west by the Connecticut River.

What bound Maine on the north?

The Provinces of Quebec and New Brunswick.

What bound Maine on the east?

New Brunswick and the Atlantic.

What bounds Maine on the south?

The Atlantic Ocean.

What bound Maine on the west?

New Hampshire and the Province of Quebec.

How is Massachusetts bounded on the north and east?

Massachusetts is bounded on the north by Vermont and New Hampshire, and on the east by the Atlantic Ocean.

How is it bounded on the south and west?

Massachusetts is bounded on the south by the Atlantic Ocean, Rhode Island, and Connecticut, and on the west by New York.

#### LESSON XLIX.

Spell the following words:

Montpelier, mont-peel'yer. Burlington, bur'ling-tun. Onion, un'yun. Champlain, sham-plane'.

In what direction is Massachusetts from Vermont and New Hampshire?

What bounds Rhode Island on the north and east?

Rhode Island is bounded on the north and east by Massachusetts.

What bounds it on the south?

The Atlantic Ocean.

What bounds it on the west?


Connecticut.

How is Connecticut bounded on the north and east?

Connecticut is bounded on the north by Massachusetts, and on the east by Rhode Island.

How is it bounded on the south and west?

Connecticut is bounded on the



View of Boston

south by Long Island Sound, and on the west by New York.

Which one of the Eastern States is the largest?

What City is the capital of Vermont? Montpelier.

On what River is Montpelier?
In what part of Vermont is Burlington?
What is Burlington?

Burlington is the Chief City of Vermont.

On what Lake is Burlington?
What is meant by Chief City?

The Chief City is the largest City in the State.

#### LESSON L.

W A OnW Po of M W7 Po W Masse  $\mathbf{B}$ Ha $\mathbf{B}$ Mass W · Lo field OnOnIn W

Pı

 $W_{\ell}$ 

Pi

 $W^{7}$ 

H

W

N

On

In

Spe

M

W7

Spell the following words:

Concord, kong'kurd.
Merrimac, mer're-mak.
Manchester, man'ches-ter.
Augusta, aw-gus'ta.
Kennebec, ken'ne-bek.
Portland, port'land.

Boston, baws'tun.
Lowell, lo'el.
Springfield, spring'field.
Providence, prov'e-dence.
Newport, nu'port.
Hartford, hart'furd.

What City is the capital of New Hampshire?
Concord.

New Haven, nu ha'ven.

On what River is Concord?

In what part of New Hampshire is Manchester?

What is Manchester?

Casco, kas'ko.

Manchester is the Chief City of New Hampshire. Whe : City is the capital of Maine?

Augusta.

On what River is Augusta?

Where is Portland?

Portland is in the southern part of Maine, on Casco Bay.

What is Portland?

Portland is the Chief City of Maine.

What City is the capital and Chief City of Massachusetts?

Boston.

How is Boston situated?

Boston is in the eastern part of Massachusetts, on Boston Bay.

What other Cities are there in Massachusetts? Lowell, Worcester, and Springfield.

On what River is Lowell?

On what River is Springfield?

In what part of the State is Worcester?

What Cities are the capitals of Rhode Island?

Providence and Newport.

Which is the Chief City?

Providence.

What city is the capital of Connecticut?

Hartford.

Which is the Chief City of Connecticut?

New Haven.

On what River is Hartford?

In what part of Connecticut is New Haven?

#### LESSON LI.

Spell the following words:

Moosehead, moos'hed. Penobscot, pe-nob'skot.

What Island is south of Connecticut?

To what State does Long Island belong?

To New York.

What Mountains are in Vermont?

The Green Mountains.

Where are the White Mountains?

The White Mountains are in New Hampshire.

What Ocean is east of the Eastern States?

Where is Casco Bay?

Casco Bay is south of Maine.

Where is Massachusetts Bay?

Massachusetts Bay is east of Massachusetts.

Where is Long Island Sound?

Long Island Sound is south of Connecticut.

Where is Lake Champlain?

Lake Champlain is between Vermont and New York.

Where is Moosehead Lake?

In the northern part of Maine.

What River empties into Lake Champlain?

The Onion River.

In what Mountains does it rise?

The Green Mountains.

What two Rivers are there in Maine?
Which one rises in Moosehead Lake?

Through what States does the Merrimac flow?

Through New Hampshire and Massachusetts.

What River flows between Vermont and New Hampshire?

The Connecticut River.

What two States does it cross?

Into what Sound does it empty?

un.

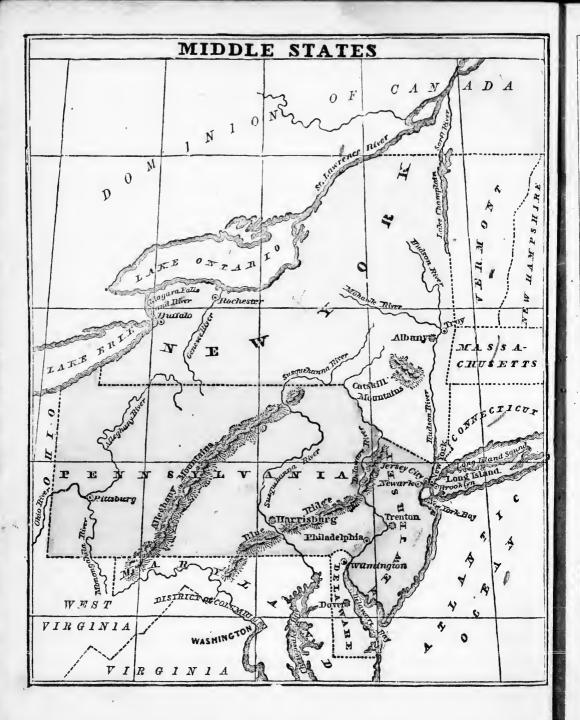
pring'field. prov'e-dence. port. b'furd.

nu ha'ven. Iampshire?

s Manches-

o Municitio

City of



Hotel New Lands Rendered Property Property New York (New York) New

No No by V necti

Ho west?

by I and Niag

In Easter

WA No

Th Windows

W7 Tl

In sylvan Ho De

by F

W7 De

#### LESSON LII.

How is New York bounded on the north? New York is bounded on the north by Lake Ontario, the River St. Lawrence, and Canada.

How is New York bounded on the east?

New York is bounded on the east by Vermont, Massachusetts, and Connecticut.

How is New York bounded on the south and west?

New York is bounded on the south by New Jersey and Pennsylvania, and on the west by Lake Erie, the Niagara River, and Lake Ontario.

L S/S A-

In what direction is New York from the Eastern States?

What bounds New Jersey on the north? New York.

What bounds New Jersey on the east The Atlantic Ocean.

What bounds New Jersey on the south? Delaware Bay:

What bounds New Jersey on the west? The Delaware River.

In what direction is New Jersey from Pennsylvania?

How is Delaware bounded on the north?

Delaware is bounded on the north by Pennsylvania.

What bounds Delaware on the east? Delaware Bay.

How is it bounded on the south and west?

Delaware is bounded on the south and west by Maryland.

#### LESSON LIII.

Spell the following words:

Albany, awl'ba-ne.

Buffalo, buf'fa-lo. Rochester, roch'es-ter. Genesce, jen-e-se'.

Troy, troi. Brooklyn, brook'lin.

How is Pennsylvania bounded on the north? Pennsylvania is bounded on the north by Lake Erie and New York.

What bounds Pennsylvania on the east?
The Delaware River.

How is Pennsylvania bounded on the south? Pennsylvania is bounded on the south by Delaware, Maryland, and West Virginia.

What bound Pennsylvania on the west? West Virginia and Ohio.

In what direction is Pennsylvania from New York?

What City is the capital of New York? Albany.

On what River is Albany?


What City is on the Hudson River, a few miles above Albany?

Troy.

In what part of New York is New York City? In the south-eastern part.

What is New York City?

New York is the Chief City of the State of New York, and the largest city in the United States.



Memorial Hall, Centennial Exhibition, Philadelphia.

How is New York situated?

New York is situated mainly on an Island between the Hudson and the East River.

What City is on Long Island, near New York? Brooklyn.

Where is Buffalo?

Buffalo is in the western part of New York.

On what Luke is Buffalo?
Where is Rochester?

Rochester is in the western part of New York.

On what River is Rochester?

#### LESSON LIV.

Spell the following words:

Harrisburg, har'ris-berg. Monongahela, mo-non'ga-he'la.
Trenton, tren'tun. Philadelphia, fil-a-del'fe-a.
Pittsburg, pita'berg. Newark, nu'ark.

What City is the capital of New Jersey? Trenton.

On what River is Trenton?

Where is Jersey City?

Jersey City is in the

Jersey City is in the north-eastern part of New Jersey.

Pen On In T H tion

SI

 $\mathbf{T}$ 

W

T

In

W

N

W

D

W

and

Pen

Mou

ware

Yor

east

On what River is Jersey City?

The Hudson River.

Mention the Chief City of New Jersey.

Newark.

In what part of New Jersey is Newark?

The north-eastern part.

What City is the capital of Delaware? Dover.

Mention the Chief City of Delaware.

Wilmington.

In what part of Delaware is Wilmington situated?

What City is the capital of Pennsylvania? Harrisburg.

On what River is Harrisburg? Where is Philadelphia?

Philadelphia is in the south-eastern part of Pennsylvania.

What is Philadelphia?

Philadelphia is the Chief City of Pennsylvania.

On what Kiver is Philadelphia?

In what part of Pennsylvania is Pittsburg?

The western part.

How is Pittsburg situated?

Pittsburg is situated at the junction of the Alleghany and the Monongahela River.

#### LESSON LV.

Spell the following words:

Catskill, kats'kil. Blue Ridge, blu rij. Niagara, ni-ag'a-ra. Mohawk, mo'hawk.

Where are the Catskill Mountains?

The Catskill Mountains are in the eastern part of New York.

What Mountains are in Pennsylvania?

The Blue Ridge and the Alleghany Mountains.

In what direction from New Jersey and Delaware is the Atlantic Ocean?

Where is New York Bay?

New York Bay is south of New York City.

Where is Delaware Bay?

Delaware Bay is between Delaware and New Jersey.

What Sound is north of Long Island?

Where is Lake Erie?

Lake Erie is north of Ohio and Pennsylvania.

Where is Lake Ontario?

Lake Ontario is between New York and the Province of Ontario.

Where is Lake Champlain?

Lake Champlain is between New York and Vermont.

What River runs from Lake Erie to Lake Ontario?

The Niagara River.

What River crosses Western New York?

The Genesee River.

Into what Lake does it empty?

What River rises in Lake Ontario?

The St. Lawrence River.

Where is the Hudson River?

The Hudson River is in the eastern part of New York.

What course does it flow?

A southerly course.

What Branch empties into the Hudson River near Troy?

The Mohawk River.

What River is between New Jersey and Pennsylvania?

In what State does the Delaware River rise?
Into what Bay does it empty?

Through what three States does the Susquehanna River flow?

The Susquehanna River flows through New York, Pennsylvania, and Maryland.

What two Rivers in Pennsylvania unite and form the Ohio River?

The Alleghany and the Monongahela River.

th-eastern

Tersey.

Tewark?

ware?

are.

Wilmington

nsylvani**a ?** 

h-eastern

North Carolina is bounded on

LESSON LVII.

LESSON LVI.



## LESSON LVI.

Spell the following noords:
Potomac, po-to'mak. Savannah, savan'na.
Chesapeake, ches'a-peek.

How is Maryland bounded?

Maryland is bounded on the north by Pennsylvania, on the east by Delaware and the Atlantic Ocean, and on the south and west by the Potomac River.

How is West Virginia bounded?

West Virginia is bounded on the north by Pennsylvania and the Potomac River, on the east and south by Virginia, and on the west by Kentucky and the Ohio River.

How is Virginia bounded?

Virginia is bounded on the north by the Potomac River, on the east by the Potomac and the Atlantic, on the south by North Carolina and Tennessee, and on the west by Kentucky and West Virginia.

How is North Carolina bounded on the north and cast?

North Carolina is bounded on the north by Virginia, and on the east by the Atlantic Ocean.

How is North Carolina bounded on the south and west?

North Carolina is bounded on the south by South Carolina and Georgia, and on the west by Tennessee.

What bounds South Carolina on the north?

North Carolina.

What bounds it on the south-east?
The Atlantic Ocean.

What bounds it on the south-west? The Savannah River. How is Georgia bounded on the north and east?

Georgia is bounded on the north by Tennessee and North Carolina, and on the east by the Savannah River and the Atiantic Ocean.

What bounds it on the south? Florida.

What bounds it on the west?

Alabama.

## LESSON LVII.

How is Florida bounded on the north and east?

Florida is bounded on the north by Alabama and Georgia, and on the east by the Atlantic Ocean.

How is Florida bounded on the south and west?

Florida is bounded on the south by the Gulf of Mexico, and on the west by the Gulf of Mexico and Alabama.

How is Alabama bounded?


Alabama is bounded north by Tennessee, east by Georgia and Florida, south by Florida and the Gulf of Mexico, and west by Mississippi.

How is Mississippi bounded on the north and east?

Mississippi is bounded on the north by Tennessee, and on the east by Alabama.

What bound it on the south?

The Gulf of Mexico and Lou-



Nes Orleans.

What bound it on the west?

The Pearl and the Mississippi River.

What bound Louisiana on the north? Arkansas and Mississippi.

What bound Louisiana on the east?

The Mississippi River, the Pearl River, and the Gulf of Mexico.

What bounds Louisiana on the south? The Gulf of Mexico.

What bounds Louisiana on the west? Texas.

What bound Texas on the north and east?
Texas\* is bounded north by New
Mexico and Indian Territory, east by
Indian Territory and Louisiana.

What bound Texas on the south and west?
Texas is bounded on the south by

the Gulf of Mexico and the Rio Grande, and on the west by the Rio Grande and New Mexico.

#### LESSON LVIII.

Spell the following words:

Annapolis, an-nap'o-lis.
Baltimore, bawl'te-more.
Richmond, rich'mund.
Norfolk, nor'fok.
Raleigh, raw'le.

Wilmington, wil'ming-tun.
Charleston, charlz'tun.
Congarce, kong-ga-re'.
Atlanta, at-lan'ta.
Oconee, o-ko'ne.

N

pa

So

cia

What City is the capital of Maryland? Annapolis.

Mention the Chief City of Maryland. Baltimore.

What City is the capital of West Virginia? Wheeling.

What City is the capital of Virginia? Richmond.

<sup>\*</sup> See Map of the United States, page 42.



the Rio

t, wil'ming-tun. charlz'tun. ong-ga-re'. an'ta.

yland?

yland.

t Virginia?

inia ?

On what River is Richmond?
In what part of Virginia is Norfolk?
Mention the Chief City of Virginia.
Richmond.

What two States are south of Virginia? What City is the capital of North Carolina? Raleigh.

On what River is Wilmington?
What is Wilmington?

Wilmington is the Chief City of North Carolina.

What City is the capital of South Carolina? Columbia.

On what River is Columbia?
Where is Charleston?
Charleston is in the south-eastern
part of South Carolina.

What is Charleston?

Charleston is the Chief City of South Carolina.

What State is west of South Carolina? What City is the capital of Georgia? Atlanta.

In what part of the State is Atlanta?

#### LESSON LIX.

Spell the following words:

Baton Rouge, bat'un roozh.
St. Augustine, aw-gus-teen'.
Austin, aws'tin.
Tallahassee, tal-la-has'se.
Montgomery, mont-gum'er-e.
New Orleans, nu or'le-anz.
Jackson, jak'sun.
Galveston, gal'vez-tun.

On what River is Savannah?
What is Savannah?
Savannah is the leading Commercial City of Georgia.

What State is south of Georgia?
What City is the capital of Florida?
Tallahassee.

In what part of Florida is St. Augustine? What State is east of Alabama? What City is the capital of Alabama? Montgomery.

On what River is Montgomery?

Mention the Chief City of Alabama.

Mobile.

In what part of Alabama is Mobile? What State is west of Alabama? What City is the capital of Mississippi? Jackson.

On what River is Jackson?
In what part of Mississippi is Vicksburg?
On what River is Vicksburg?
What is Vicksburg?

Vicksburg is the Chief City of Mississippi.

What State is partly south of Mississippi? What City is the capital of Louisiana? Baton Rouge.


On what River is Baton Rouge? What City is south-east of Baton Rouge? On what River is New Orleans? What is New Orleans?

New Orleans is the Chief City of Louisiana.

What State is west of Louisiana? What City is the capital of Texas? Austin.

On what River is Austin?
Where and what is Galveston?

Galveston, the Chief City of Texas, is situated on Galveston Island.



A Cotton Plantation.

#### LESSON LX.

Spell the following words:

Great Pedee, grate pe-de'. Altamaha, awi'ta-ma-haw'. Santee, san-te'. Tombig'by, tom-big'be.

Where is Cape Hatteras?

Cape Hatteras projects from the eastern coast of North Carolina.

Where is Cape Sable?

Cape Sable projects from the southern coast of Florida.

What Mountains cross the Southern States?

Where is Chesapeake Bay?

Chesapeake Bay is in Maryland.

Where is the Gulf of Mexico?

The Gulf of Mexico is south of the Southern States.

Where is Mobile Bay?

Mobile Bay is south of Alabama.

Min

emp

Stat

Stat

What iwo Rivers flow into Chesapeake Bay? The Potomac and the James River.

Which one of these Rivers is on the boundary between Virginia and Maryland?

What two Rivers are in North Carolina?

The Cape Fear and the Great Pedee River.

Through what two States does the Great Pedee River flow?

What Capital City is on the Congaree River?
Into what River does the Congaree empty?
Into the Santee River.

What River is between Georgia and South Carolina?

Into what Ocean does the Savannah River empty?

#### LESSON LXI.

What City is in the north-west of Georgia?
Into what River does the Oconee empty?
Into the Altamaha River.

Into what Ocean does the Altamaha empty? What Rivers are there in Alabama? On what River is Montgomery situated? Where is the Pearl River? In Mississippi.

What two Rivers are in Louisiana?
Where does the Mississippi River rise?
The Mississippi River\* rises in
Minnesota.

What course does it flow?
A southerly course.

bama.

ake Ray?

s River.

he bound-

eat Pe-

Great Pe-

ce River?

nd South

th River

mpty?

olina?

Into what Gulf does it empty? The Gulf of Mexico.

What Capital City is on the Colorado River?
Into what Gulf does the Colorado River
empty?

#### LESSON LXII.

Questions for Review.

How many States are in the United States? How many Territories? How many Districts?

What Capital City is situated in this District?
Of what is it the Capital?

What States are ealled the Eastern States?

Mention the largest City of the Eastern
States. Boston.

What States bound New York on the east?

Mention the largest River of the Eastern
States. C.

\*See Map of the United States.

What Mountains are in Vermont?
What Mountains are in New Hampshire?
Mention the largest City in the United
States. N. Y.

Where is New York?

What Cities are capitals of the Middle States? A., T., D., H.

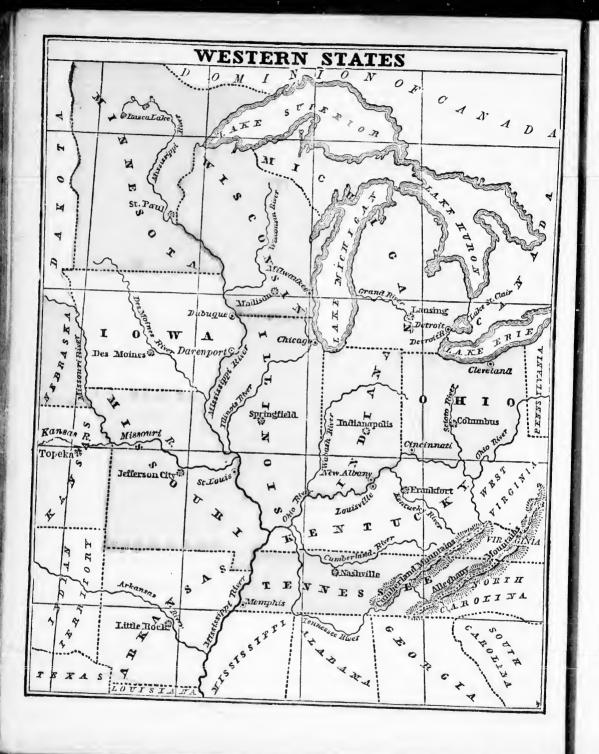
Where is Brooklyn? Where is Buffalo?
Where and what is Philadelphia?
What Mountains are in New York?
Where is Maryland?
What Bay extends into Maryland?
Mention the Chief City of Maryland. B.
Of what State is Richmond the Capital?

#### LESSON LXIII.

#### Questions for Review-Continued.

Of what State is Columbia the capital? What Capital is on the Pearl River? What Capital is on the Colorado River? What Gulf is east of Texas? What State is east of Mississippi? What State is east of Alabama? What River and Ocean are east of Georgia? Mention the chief City of Georgia. A. Name the Chief City of South Carolina. Ch. Of what State is New Orleans the Chief City? Of what State is Mobile the Chief City? How is New Orleans situated? What State is north of North Carolina? What State is south of Georgia? What States are north of Florida? What State is north of Alabama? What Mountains are in Virginia? Of what State is Raleigh the capital? Mention the largest State in the United States. Texas.

Mention the smallest. Rhode Island.



eas

by ea

]

wes

by Mi

La

1

Mi by on

on

#### LESSON LXIV.

How is Minnesota bounded on the north and east?

Minnesota is bounded on the north by the Dom. of Canada, and on the east by Lake Superior and Wisconsin.

What bounds it on the south?

Iowa.

D

What bounds it on the west?

Dakota Territory.

What bound Wisconsin on the north?

Lake Superior and Michigan.

What bound Wisconsin on the east?

Michigan and Lake Michigan.

How is Wisconsin bounded on the south and west?

Wisconsin is bounded on the south by Illinois, and on the west by the Mississippi River and Minnesota.

What Lake bounds Michigan on the north? Lake Superior.

What Lakes bound Michigan on the east?

Lake Huron, Lake St. Clair, and

Lake Erie.

What States bound Michigan on the south? Indiana and Ohio.

What bound Michigan on the west?

Lake Michigan and Wisconsin.

How is Ohio bounded?

Ohio is bounded on the north by Michigan and Lake Erie, on the east by Pennsylvania and the Ohio River, on the south by the Ohio River, and on the west by Indiana.

#### LESSON LXV.

How is Kentucky bounded on the north and east?

Kentucky is bounded on the north by the Ohio River, and on the east by West Virginia and Virginia.

How is Kentucky bounded on the south and west?

Kentucky is bounded on the south by Tennessee, and on the west by the Mississippi River and the Ohio River.

How is Tennessee bounded?

Tennessee is bounded on the north by Kentucky, on the east by North Carolina, on the south by Georgia, Alabama, and Mississippi, and on the west by the Mississippi River.

How is Arkansas bounded?

Arkansas is bounded on the north by Missouri, east by Missouri and the Mississippi River, south by Louisiana, and west by Indian Territory.

How is Missouri bounded?

Missouri is bounded north by Iowa, east by the Mississippi River, south by Arkansas, and west by Indian Territory, Kansas, and Nebraska.

How is Iowa bounded?

Iowa is bounded on the north by Minnesota, east by the Mississippi River, south by Missouri, and west by Dakota and the Missouri River. How is Kansas \* bounded?

Kansas is bounded north by Nebraska, east by Missouri, south by Indian Territory, and west by Colorado.

How is Nebraska \* bounded?

Nebraska is bounded north by Dakota, east by the Missouri River, south by Kansas and Colorado, and west by Colorado and Wyoming.

#### LESSON LXVI.

Spell the following words:

Wabash, waw'bash. Wyoming, wi-o'ming. Idaho, i'da-ho. Arizona, ar-e-zo'na.

What bounds Illinois on the north? Wisconsin.

What bound Illinois on the cast?
Indiana and the Wabash River.

How is it bounded on the south and west? Illinois is bounded on the south by the Ohio River, and on the west by the Mississippi River.

How is Indiana bounded?

Indiana is bounded north by Lake Michigan and Michigan, east by Ohio, south by the Ohio River, and west by the Wabash River and Illinois.

How is Colorado \* bounded?

Colorado is bounded north by Wyoming Territory and Nebraska, east by Nebraska and Kansas, south by Indian Territory and New Mexico, and west by Utah.

How is Nevada \* bounded?

Nevada is bounded north by Oregon and Idaho, east by Utah and Arizona, south and west by California.

How is Oregon \* bounded?

Oregon is bounded north by Washington Territory and the Columbia River, east by the Lewis River and Idaho, south by Nevada and California, and west by the Pacific Ocean.

How is California \* bounded?

California is bounded north by Oregon, east by Nevada and Arizona, south by Mexico, and west by the Pacific Ocean.

What City is the eapital of Minnesota? St. Paul.

On what River is St. Paul?

#### LESSON LXVII.

Spell the following words:

Columbus, ko-lum'bus. Cleveland, kleve'land. Cincinnati, sin-sin-nat'e. Frankfort, frank'fort. Louisville, loo'is-ville. Nashville, nash'vil. Memphis, mem'fis. Jefferson City, jef'fer-sum. St. Louis, saint loo'e. Scioto, si-o'to. of (

Ohi

Ker

W

01

H

11

What City is the capital of Ohio? Columbus.

On what River is Columbus? Where is Cleveland?

Cleveland is in the northern part of Ohio, on Lake Erie.

<sup>\*</sup> See Map of States and Territories, page 64.

h by Ore-Utah and by Cali-


by Wash-Columbia Liver and and Cali-Pacific

Arizona, by the

sota ?

ch'vil. n'fis. y, jef'fer-sum. t loo'e.

ern part



Where is Cincinnati?

Cincinnati is in the southern part of Ohio, on the Ohio River.

What is Cincinnati?
Cincinnati is the Chief City of Ohio.

What River is between Ohio and Kentucky?
What City is the capital of Kentucky?
Frankfort.

On what River is Frankfort?

What City in Kentucky is on the Ohio River? What is Louisville?

Louisville is the Chief City of Kentucky.

What State is south of Kentucky? What City is the capital of Tennessee? Nashville.

On what River is Nashville?

Mention the Chief City of Tennessee.

Nashville.

What City in Tennessee is on the Mississippi River?

Memphis.

What State is south of Missouri? What City is the capital of Arkansas? Little Rock.

On what River is Little Rock?

Mention the Chief City of Arkansas.

Little Rock.

What State is south of Iowa? What City is the capital of Missouri? Jefferson City.

What and where is St. Louis?

St. Louis, the Chief City of Missouri, is situated in the eastern part of Missouri, on the Mississippi River.

#### LESSON LXVIII.

Spell the following words:

Des Moines, de-moin'. Davenport, dav'en-port. Indianapolis, in-de-an-ap'o-lis. Milwaukee, mil-waw'ke.

Dubuque, du-buke'.

St. Clair, saint klare.

Chicago, she-kaw'go.

Itasca, i-tas'ka.

What is the capital and Chief City of Iowa? Des Moines.

On what River is Des Moines?

Mention two other large Cities of Iowa.

Dubuque and Davenport.

On what River are these Cities?

What River separates Iowa from Illinois? What City is the capital of Illinois?

Springfield.

On what Lake is Chicago?

What is Chicago?

Chicago is the Chief City of Illinois.

Name the eapital and Chief City of Indiana. Indianapolis.

What City is the capital of Wisconsin? Madison.

Mention the Chief City of Wisconsin. Milwaukee.

On what Lake is Milwaukee? What City is the capital of Michigan? Lansing.

On what River is Lansing? On what River is Detroit?

What is Detroit?

The Chief City of Michigan.

What Mountains are between Tennessee and North Carolina?

The Alleghany Mountains.

Where is Lake Superior?

Lake Superior is between Michigan and the Dominion of Canada.

Where is Lake Huron?

Lake Huron is south-east of Lake Superior, between Michigan and the Dominion of Canada.

What Lake is between Lakes Huron and Erie?

Lake St. Clair.

Where is Lake Erie?

Lake Erie is between Ohio and Canada.

Where is Lake Michigan?

Lake Michigan is between Michigan and Wisconsin.

Where is Itasea Lake?

Itasca Lake is in Minnesota.

#### LESSON LXIX.

on

flor

Riv

and

and

T

И

and

What River in Michigan empties into Lake Michigan?

Where is the Detroit River?

The Detroit River is between Lake St. Clair and Lake Erie.

What River in Wisconsin empties into the Mississippi River?

Where is the Illinois River?

The Illinois River is in Illinois.

Of what River is it a branch?

The Mississippi River.

What River empties into the Mississippi, between Illinois and Kentucky?

The Ohio River.

Michigan da.

t of Lake n and the

Huron and

Ohio and

Michigan

ta.


s into Lake

een Lake

s into the

nois.

Iississippi,



A Prairie on Fire.

What two Rivers empty into the Ohio River on the north?

The Scioto and the Wabash River.

In what State is the Scioto River?

Between what States does the Wabash River
flow?

Between Indiana and Illinois.

Mention the southern branches of the Ohio River.

The Kentucky, the Cumberland, and the Tennessee River.

Which one of these flows through Kentucky and Tennessee only?

The Cumberland River.

Which one flows through Keniucky only? The Kentucky River.

Which one flows through Tennessee, Alabama, and Kentucky?

The Tennessee River.

What River empties into the Mississippi River from Iowa?

The Des Moines River.

Where does this River rise?

In Minnesota.

What River empties into the Mississippi River from Missouri?

The Missouri River.

Where does the Missouri River \* rise?

In the Rocky Mountains.

What River crosses Arkansas?

The Arkansas River.

Of what River is the Arkansas a branch?

Where does the Arkansas River \* rise? In the Rocky Mountains.

<sup>\*</sup> See Map of States and Territories, page 64.

LESSON LXX.

What City is the capital of Oregon?

## LESSON LXX.

Spell the following words:

Willamette, wil-lah'met. Montana, mon-tab'na. Corvallis, kor-val'lis. Omaha, o'ma-haw. Lincoln, lin'kun. Topeka, to-pe'ka.

Leavenworth, lev'en-wurth.

What States are shown on the Map on the opposite page! Nebraska, Kansas, Colorado, Oregon, California, and Nevada. What City is the capital of Nebraska? Lincoln.

Mention the Chief City of Nebraska. Omaha, on the Missouri.

Leavenworth is the Chief What City is the capital of Kansas? On what River is Leavenworth? Topeka, on the Kansas. What is Leavenworth?

Through what State do the Rocky Mountains run? Col.

City of Kansas.

of Colorado.

Denver.

What two States border on the Pacific Ocean? O. and Cal.

What City is the capital of Oregon? Salem.

What City is the capital of California? | Idaho, and west by Idaho. What other Cities are on this River? On what River is Salem? Sacramento.

On what River is Sacramento? San Francisco.

What City is the capital of Nevada? What State is east of California? Carson.

# LESSON LXXI.

How is Washington Territory bounded? Washington Territory is bounded on the north by the Dominion of Canada, east by Idaho, south by Oregon, and west by the Pacific Ocean.

vada, and west by Oregon and | Mexico, south by Mexico, and Idaho is bounded on the north ming, south by Utah and Ne-Mention the capital and Chief City by the Dominion of Canada, east by Montana and Wyo-Washington Territory. How is Idaho bounded?

Montana is bounded on the north by Canada, east by Dakota, south by Wyoming and How is Montana bounded?

Dakota is bounded on the Mention the Chief City of California. | north by the Dom. of Canada, south by Nebraska, and west east by Minnesota and Iowa, by Wyoming and Montana. How is Dakota bounded?

Indian Territory is bounded on the north by Colorado and Kansas, east by Missouri and Arkansas, south by Texas, and west by Texas and New Mexico. How is Indian Territory bounded? How is New Mexico bounded?

New Mexico is bounded on the north by Colorado, east by Indian Territory and Texas, south by Texas and Mexico, and west by Arizona.

Arizona is bounded on the north by Utah, east by New west by California and Nevada. How is Arizona bounded?

How is Utah bounded?

Utah is bounded on the north by Idaho and Wyoming, east by Wyoming and Colorado, south by Arizona, and west by Nevada.

How is Wyoming bounded?

Wyoming is bounded north by Montana, east by Dakota and Nebraska, south by Colorado and Utah, and west by Utah, Idaho, and Montana.

#### LESSON LXXII.

Spell the following words:

Olympia, o-lim'pe-a.

Helena, hel'e-us. Cheyenne, shi-en'.

Platte, plat. Santa Fé, san'ta fa'.

Boisé, bwan-za'.

What City is the capital of Washington? Olympia.

What City is the capital of Idcho? Boisé City.

What City is the capital of Montana? Helena.

What City is the capital of Dakota? Yankton.

What City is the capital of Wyoming? Cheyenne.

What City is the capital of New Mexico? Santa Fé.

What City is the capital of Arizona? Prescott.

What City is the capital of Utah? Salt Lake City.

What Territories are traversed by the Rocky Mountains? By the Missouri River? What two Rivers form the Colorado?

The Green and the Grand River.

What River is in California?

The Sacramento River.

What Rivers are in Oregon?
What Rivers are in Washington Territory?

#### LESSON LXXIII.

#### Questions for Review.

What State is west of Ohio?
What State is west of Indiana?
Where is Cincinnati? Where is St. Louis?
What River bounds Illinois on the west?
What large City is in Illinois? C.
What State is north of Illinois?
What Lake is between Michigan and Wisconsin? Where is Milwaukee?

Of what State is Nashville the capital? Which is further north, Iowa or Missouri? What large River rises in Minnesota? Into what Gulf does it empty?

Of what River is the Ohio a branch? What three States border on the north bank of the Ohio River? Ill., I., O.

What two States border on the south bank of the Ohio River? Where is Detroit?

Of what State is Louisville the Chief City?

On what River is it? Where is Memphis?

Where is California? What bounds Cali-

of

in

ca

M

in

fornia on the north?

What bound Utah on the north?

Of what River is the Missouri a branch?

What Capital Cities are on the Missouri
River? Yankton and Jefferson City.

What City is on the Cumberland River? What City is on the Scioto River? Of what State is Springfield the capital?

lo ? River.

Cerritory?

St. Louis? e west?

and Wis-

pital? Missouri? ota?

eh? iorth bank

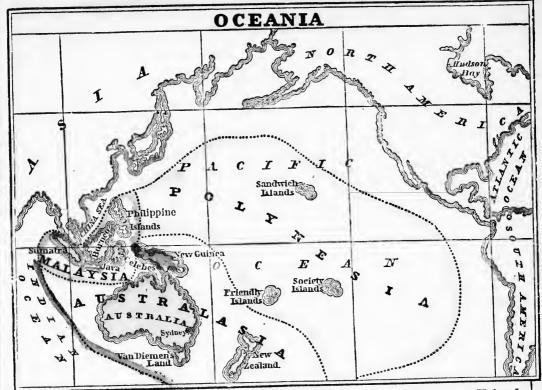
outh bank it? ief City?

Memphis? unds Cali-

ranch? e Missouri

River?

apital?



#### LESSON LXXIV.

Spell the following words:

Polynesia, pol-e-ne'she-a. Australasia, aws-tral-a'she-a. Malaysia, ma-la'she-a. Sydney, sid'ne.

What does Oceania comprise?

Oceania comprises the Continent of Australia, and most of the Islands in the Pacific Ocean.

How is Oceania divided?

Oceania is divided into three parts, called Polynesia, Australasia, and Malaysia.

Mention the most important groups of Islands in Polynesia.

The Sandwich, Society, and Friendly Islands.

What Continent is in Australasia?

What is Australia sometimes called? An Island.

Mention some Islands of Australasia.

New Guinea, New Zealand, and Van Diemen's Land.

Mention some Islands of Malaysia.

The Philippine Islands, Celebes, Java, Sumatra, and Borneo.

What City is the capital of part of Australia?

Sydney.

#### GENERAL REVIEW.

TE

NO TH EA

SC W M

SC E B C

In what Hemisphere is—			Japan Islands? Madagascar?	Newfoundland? Cuba?	Greenland? Canary Isles?
North America?	South America?	Africa?	Sardinia?	Ceylon?	Corsica?
Europe ?	Asia?	Australia?			
What is the Capital City of, and in what Grand			In what State is each of the following Cities—		
Division is-			Philadelphia?	Memphis?	Louisville?
			New Orleans?	Rochester?	New York?
Dom. of Canada?	German Empire?	France	St. Louis?	Newark?	Savannah?
Brazil ?	Denmark ?	Peru	San Francisco?	Milwaukee?	Buffalo?
United States?	Liberia?	Prussia?	Cleveland?	Lowell?	Baltimore?
U.S. of Colom-	Argentine Repub-	Persia?	Portland?	Cinelnnati?	Springfield?
bia ?	lic?	Austria?	Pittsburg?	Mobile?	Brooklyn?
Chinese Emplre?	Beotland?	Egypt?	Troy?	Detrolt?	Burlington?
Venezuela?	Russia?	England?			
Turkey?	Spain?	Chili?		~	
Hindostan?	Ireland?	Portugal?	Where are the following Seas-		
0 2. 4. 64. 4		landa a Oldina the	Caribbean?	Baltie?	China?
	s each of the fol	lowing Cities the	Black ?	Red?	Mediterranean
Capital—			Japan?	Casplan?	Adriatic?
-	Daton Dongo	Austin?	North?	Arabian?	Aral?
Albany?	Baton Rouge? Columbia?	Montpelier?			
Raleigh?	Jefferson Clty?	Tallahassee?	1777 A? - C	Mary Davis	
Sacramento?	Augusta?	Atlanta?	where are the fo	ollowing Bays—	
Frankfort?	Columbus?	Dover?	Hudson?	Massachusetts?	Mobile?
Madison?	Des Moines?	Richmond?	Bengal ?	Biscay?	Baffin?
Harrisburg?	Indianapolis ?	Springfield?	Chesapeake?	Casco?	Delaware?
Jackson?	Trenton?	Annapolis?	Chesapeane.	Custo (	200000000
St. Paul?	Hartford?	Providence and			
Boston?	Montgomery?	Newport?	Where are the following Lakes-		
Lansing?	Concord?	Salem?			
Lincoln ?	Wheeling?	Topeka?	Superior?	Erie?	Great Slave?
Carson ?	At Heering t	10pena:	Great Salt?	Moosehead?	Itasca?
	0 4 1	17 . 4.27	Champlaln?	Ontario?	Winnipeg?
In what Country	y o <b>r</b> Countries (	are the following	Michigan?	Great Bear?	Huron?
Mountains-					
Carpathian?	Green?	White?	On what River	is each of the foll	owing Cities situ
Andes?	Nevada?	Alps?	ated-		
Pyrences?	Altal?	Catskill?		Mary Orleans 9	Albany?
Kong?	Alleghany?	Rocky?	Paris?	New Orleans? Vlenna?	Hartford?
Himalaya ?	Ural?	Brazilian ?	New York?		Cairo?
			Lisbon ?	Rochester? Natehez?	Austin?
Through what Co	ountry or Countri	es do the following	Buenos Ayres?	Columbia?	Cincinnati?
Rivers flow-			Columbus?	Touth Carolina 9	Trenton?
Accoura Juan			Wilmington, in N	TOTAL Carolina !	Troy?
Hudson?	Great Pedee?	Ganges?	Augusta, in Main	le r	Lowell?
Amazon ?	Ural?	Tagus?	Augusta, in Geor		Sacramento?
Nile?	Wabash?	Tennessee?	Springfield, in M	assaciusetts (	Daniamenn;
Mississippi?	Missouri?	Penobseot?			
Rhine?	Danube?	Savannah?	With and one of a fe	Marsing Gulfo	
Kentueky?	Ohio?	Niger?	where are the fo	ollowing Gulfs—	
Seine?	Connecticut?	Indus?	Mexico?	Guinea?	Persian?
James?	Volga?	Arkansas?	St. Lawrence ?	Bothnla?	Finland?
Whoma come the for	lloring Telande				
Where are the following Islands—			Where are the following Straits-		
Borneo?	Long?	Terra del Fuego?	Magellan ?	Glbraltar?	Bab-el-Mandeb
	Iceland?	Unilinaina Islas V	I NEGOTOTIAN Y	THURBILAT	Trancelentanden
Sicily? British Isles?	Java?	Phllippine Isles? Madeira Isles?	Dover?	Messina?	Behring?

## CORNELL'S OUTLINE MAPS.

REVISED TO DATE.

13 Maps, mounted on Muslin. Price, per set, with Key, \$13.25; separately, single Maps, 90 cts.; double, \$1.75. Key, separately, 45 cts.

THE SERIES CONSISTS OF THE FOLLOWING MAPS:

THE WORLD. Size, 32 by 52 inches. Comprising the Eastern and Western Hemispheres, Diagrams of Meridians and Parallels, Tropics and Zones, Northern and Southern Hemispheres, and Heights of the Principal Mountains.

NORTH AMERICA. Size, 27 by 32 inches.

THE UNITED STATES AND CANADA. Size, 32 by 52 inches.

EASTERN AND MIDDLE STATES. Size, 27 by 32 inches. With enlarged plans of the Vicinities of Boston and New York.

SOUTHERN STATES. Size, 27 by 32 Liches.

WESTERN STATES. Size, 27 by 32 inches.

MEXICO, CENTRAL AMERICA, AND WEST INDIES. Size, 27 by 32 inches. With enlarged plans of the Isthmus of Nicaragua and the Great Antilles.

SOUTH AMERICA. Size, 27 by 32 inches.

EUROPE. Size, 27 by 32 inches.

BRITISH ISLANDS. Size, 27 by 32 inches.

CENTRAL, SOUTHERN, AND WESTERN EUROPE. Size, 27 by 32 inches.

ASIA. Size, 27 by 32 inches. With enlarged plans of Palestine and the Sandwich Islands.

AFRICA. Size, 27 by 32 inches. With enlarged plans of Egypt, Liberia, and Cape Colony.

#### CORNELL'S MAP-DRAWING CARDS.

For the study and practice of Map-drawing. Price, per set, 45 cts.

Correspondence in reference to our standard text-books respectfully invited. Full descriptive catalogue of all our standard educational works sent free on application.

Address D. APPLETON & CO., Publishers,

1, 3, & 5 Bond Street, New York.

lland? y Isles? ca?

ville? York? nah? lo? nore? gfield?

ies-

clyn? ngton?

terranean ? tic ?

le ? 1 ? vare ?

Slave? ? ipeg? n?

Cities situ-

oy? ford? ? in? nnati? ton?

? ell? mento?

an? nd?

el-Mandeb? ing?

#### LATEST AND BEST.

#### APPLETONS'

## AMERICAN STANDARD GEOGRAPHIES.

TWO BOOKS, ELEMENTARY AND HIGHER.

POINTS OF EXCELLENCE.

#### ELEMENTARY.

- 1. Prepared in accordance with the views of the best teachers and educators.
- 2. The subject is treated objectively; the concrete precedes the abstract.
- 3. No formal definitions; new and necessary ideas are imparted in reading-lessons.
- 4. Geographical facts are linked with striking facts of history, natural history, and social life.
- 5. Illustrations are furnished on which to base questions leading up from things familiar.
- 6. The pupil is taught to appreciate distance, to apply the scale of the map, and to draw simple outlines by the use of the scale.
- 7. The maps are distinct, unencumbered, accurate, and attractive.
- 8. A sufficient number of questions are presented to familiarize the pupil with the contents of the map without overburdening the memory.
- 9. This book is Elementary in the style and quality of its matter, and in its development of the subject, as well as in name.
- 10. The system of reviews, the written exercises, the paragraphs in heavy-faced type, and the occasional references to standard works, are worthy of special attention.

Price, 65 cents.

D. APPLETON & CO., Publishers,

1, 3, & B Bond Street, New York.

1

APPLETONS'

## AMERICAN STANDARD GEOGRAPHIES.

POINTS OF EXCELLENCE.

#### HIGHER.

- 1. This book is not a mere reproduction or expansion of the Elementary; the subject is treated subjectively.
- 2. Generalization in the descriptive matter is a distinctive feature of this book.
- 3. Great prominence is given to the leading industries, and especially to commerce.
- 4. PECULIAR INDUSTRIES of general interest are explained and illustrated with graphic designs.
- 5. Introduction of occasional references to standard books is an entirely new feature.
- 6. Unsatisfactory meagerness has been avoided on the one hand, and cumbrousness of detail on the other.
- 7. Suggestive Questions requiring independent thought are introduced.
- 8. Pronunciation of difficult proper names is given where they occur, as well as in the Reference Tables.
- 9. The Study Maps challenge comparison in point of correctness, distinctness, and artistic finish. By the use of both black and brown lettering, a convenient study map is combined with a Reference Map.
- 10. The Physical Maps are unequaled in usefulness, comprehensiveness, and beauty; the Commercial Map of the World, the Historical Maps, and the Map of the Arctic Regions, will be found of great value for reference.
- 11. THE ILLUSTRATIONS are fresh, graphic, and instructive works of art.

Price, \$1.50.

A Descriptive Catalogue, embracing ail our reliable and popular Text-Books, will be mailed, post-paid, on application.

Teachers, Professors, and friends of education, are respectfully invited to make our "EDUCATIONAL DEPARTMENT" their headquarters while in the city. When calling, please inquire for this Department.

D. APPLETON & CO., Publishers,

1, 3, & B Bond Street, New York.

ES.

s. lessons.

ery, and things

, and to

with the

s devel-

*vy-faced* f special

York.

#### APPLETONS'

### SCHOOL READERS,

Consisting of Five Books.

WM. T. HARRIS, LL. D.,

Superintendent of Schools,
St. Louis, Mo.

A. J. RICKOFF, A. M.,

Superintendent of Instruction,
Cleveland, O.

MARK BAILEY, A. M.,

Instructor in E'ocution,
Yale College.

APPLETONS' FIRST READER......Child's Quarto, 90 pages. APPLETONS' SECOND READER......12mo, 142 

#### CHIEF MERITS.

THESE Readers, while avoiding extremes and one-sided tendencies, combine into one harmo-These Readers, while avoiding extremes and one-sided tendencies, combine into one narmonious whole the several results desirable to be attained in a series of school reading-books. These include good pictorial illustrations, a combination of the word and phonic methods, careful grading, drill on the peculiar combinations of letters that represent vowel-sounds, correct spelling, exercises well arranged for the pupil's preparation by himself (so that he shall learn the great lessons of self-help, self-dependence, the habit of application), exercises that develop a practical command of correct forms of expression, good literary taste, close critical power of thought, and ability to interpret the entire meaning of the language of others.

#### THE AUTHORS.

The high rank which the authors have attained in the educational field and their long and successful experience in practical school-work especially fit them for the preparation of text-books successful experience in practical school-work especially fit them for the preparation of text-books that will embody all the best elements of modern educative ideas. In the schools of St. Louis and Cleveland, over which two of them have long presided, the subject of reading has received more than usual attention, and with results that have established for them a wide reputation for superior elocutionary discipline and accomplishments. Feeling the need of a series of reading-books harmonizing in all respects with the modes of instruction growing out of their long tentative work, they have earefully prepared these volumes in the belief that the special features enumerated will commend them to practical teachers everywhere.

Of Professor Bailey, Instructor of Elocution in Yale College, it is needless to speak, for he is known throughout the Union as being without a peer in his profession. His methods make natural, not mechanical readers.

natural, not mechanical readers.

D. APPLETON & CO., Publishers,

1, 3, & 5 BOND STREET, NEW YORK.

S,

A. M., cution, e.

ages.

\*\*

44

harmobooks. ethods, ds, corne shall ses that critical

ong and tt-books t. Louis received putation of readeir long tial feat-

k, for he

YORK.

