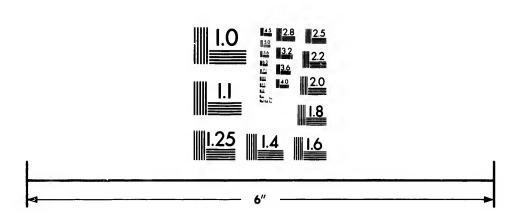


IMAGE EVALUATION TEST TARGET (MT-3)



Photographic Sciences Corporation

23 WEST MAIN STREET WEBSTER, N.Y. 14580 (716) 872-4503

SINGLE STREET, STREET,



CIHM/ICMH Microfiche Series. CIHM/ICMH Collection de microfiches.



Canadian Institute for Historical Microreproductions / Institut canadien de microreproductions historiques



(C) 1982

#### Technical and Bibliographic Notes/Notes techniques et bibliographiques

The Institute has attempted to obtain the best original copy available for filming. Features of this copy which may be bibliographically unique, which may alter any of the images in the reproduction, or which may significantly change the usual method of filming, are checked below.				qu'il de c poin une mod	L'Institut a microfilmé le meilleur exemplaire qu'il lui a été possible de se procurer. Les détails de cet exemplaire qui sont peut-être uniques du point de vue bibliographique, qui peuvent modifier une image reproduite, ou qui peuvent exiger une modification dans la méthode normale de filmage sont indiqués ci-dessous.					
	Coloured covers/ Couverture de coul	eur			Coloured Pages de					
	Covers damaged/ Couverture endomi	nagée			Pages da Pages en	maged/ dommage	ées			
	Covers restored and Couverture restaure	.,					d/or lamii at/ou pelli			
	Cover title missing/ Le titre de couvertu							or foxed/ s ou piqué	ies	
	Coloured maps/ Cartes géographiqu	es en couleur			Pages de Pages dé					
	Coloured ink (i.e. o Encre de couleur (i.		••		Showthre Transpare					
	Coloured plates and Planches et/ou illus					f print va négale de	ries/ l'impress	ion		
	Bound with other material/ Relié avec d'autres documents				Includes supplementary material/ Comprend du matériel supplémentaire					
	Tight binding may cause shadows or distortion along interior margin/ La re liure serrée peut causer de l'ombre ou de la distortion le long de la marge intérieure				Only edition available/ Saule édition disponible  Pages wholly or partially obscured by errata slips, tissues, etc., have been refilmed to					
	Blank leaves added during restoration may appear within the text. Whenever possible, these have been omitted from filming/ Il se peut que certaines pages blanches ajoutées lors d'une restauration apparaissent dans le texte, mais, lorsque cela était possible, ces pages n'ont pas été filmées.				ensure the best possible image/ Les pages totalement ou partiellement obscurcies par un feuillet d'errata, une pelure, etc., ont été filmées à nouveau de façon à obtenir la meilleure image possible.					
	Additional commer Commentaires supp									
	item is filmed at the ocument est filmé a									
10X	14X		18X	22X	T - T -	26X	<del></del>	30X		
	12X	16X	20X		24X	1	28X		32X	

The to th

The i poss of th filmi

Original begind the last sion, other sion, or illest sion,

The I shall TINU whic

Maps differentire begin right requirements The copy filmed here has been reproduced thanks to the generosity of:

> Library of the Public **Archives of Canada**

The images appearing here are the best quality possible considering the condition and legibility of the original copy and in keeping with the filming contract specifications.

Original copies in printed paper covers are filmed beginning with the front cover and ending on the last page with a printed or illustrated impression, or the back cover when appropriate. All other original copies are filmed beginning on the first page with a printed or illustrated impression, and ending on the last page with a printed or illustrated impression.

The last recorded frame on each microfiche shall contain the symbol - (meaning "CON-TINUED"), or the symbol ▼ (meaning "END"), whichever applies.

Maps, plates, charts, etc., may be filmed at different reduction ratios. Those too large to be entirely included in one exposure are filmed beginning in the upper left hand corner, left to right and top to bottom, as many frames as required. The following diagrams illustrate the method:

L'exemplaire filmé fut reproduit grâce à la générosité de:

> La bibliothèque des Archives publiques du Canada

Les images suivantes ont été reproduites avec le plus grand soin, compte tenu de la condition et de la netteté de l'exemplaire filmé, et en conformité avec les conditions du contrat de filmage.

Les exemplaires originaux dont la couverture en papier est imprimée sont filmés en commençant par le premier plat et en terminant soit par la dernière page qui comporte une empreinte d'impression ou d'illustration, soit par le second plat, selon le cas. Tous les autres exemplaires originaux sont filmés en commençant par la première page qui comporte une empreinte d'impression ou d'illustration et en terminant par la dernière page qui comporte une telle empreinte.

Un des symboles suivents apparaîtra sur la dernière image de chaque microfiche, selon le cas: le symbole → signifié "A SUIVRE", le symbole ♥ signifie "FIN".

Les cartes, planches, tableaux, etc., peuvent être filmés à des taux de réduction différents. Lorsque le document est trop grand pour être reproduit en un seul cliché, il est filmé à partir de l'angle supérieur gauche, de gauche à droite, et de haut en bas, en prenant le nombre d'images nécessaire. Les diagrammes suivants illustrent la méthode.

1	2	3

1	
2	
3	

1	2	3
4	5	6

errata to

étails s du nodifier


r une


ilmage

pelure, on à



SIR PTULIP STEPTIESS, Barthur.





## VOYAGE

TO THE

# SOUTH ATLANTIC

AND ROUND

## CAPE HORN

INTO THE

### PACIFIC OCEAN,

FOR THE PURPOSE OF EXTENDING THE

# SPERMACETI WHALE FISHERIES,

AND OTHER OBJECTS OF COMMERCE.

BY ASCERTAINING

THE PORTS, BAYS, HARBOURS, AND ANCHORING BIRTHS,

IN CERTAIN ISLANDS AND COASTS IN THOSE SEAS

AT WHICH THE SHIPS OF THE BRITISH MERCHANTS MIGHT BE REFITTED.

UNDERTAKEN AND PERFORMED

## BY CAPTAIN JAMES COLNETT,

OF THE ROYAL NAVY, IN THE SHIP RATTLER.

LONDON.

PRINTED FOR THE AUTHOR,

BY W. BENNETT, MARSHAM STREET, WESTMINSTER.

SOLD BY A. ARROWSMITH, CHARLES STREET, SOHO; STOCKDALE,
PICCADILLY; EDGERTON, CHARING CROSS; ELMSLY,
STRAND; AND WHITE, FLEET STREET.

1798.

F 22 3 C7/

# CONTENTS.

								Page.
Dedication	~	-	-	-	•	-	1	to 4
Introduction	-	-	-	-	-	-	ı	- 18
		C	HAP	TER	I.			
Passage of the	Ratt	ler fro	m En	gland	to Rio	Janei	ro 1	- 7
		C	HAP.	rer	II.			
Attempt to di	Cover	Isle (	Grand	; and	Paffa;	ge Rou	ind	
Cape Ho		-	-	-	-	-	8	- 18
		CI	<b>HAPT</b>	ER I	II.			
Remarks on th	e Nar	igatio	n roun	id Caf	e Horn	n -	19	- 20
		CF	IAPT	ER I	V.			
Route from Ca	ipe H	orn to	makin	g the	Coast	of Chi	ili,	
and the 1	fles Si	t. Feli.	x ana	St. A	mbrofe	-	21	- 37
		CF	IAPT	ER V	r.			
Route of the 1	Rattler	r from	the .	Isles S	Saint 1	Felix a	nd	
Saint Am								- 46
		CH	IAPT:	ER V	Ί.			
The Galapago	e Isles	s	-		-	200	47	- 6L
							P	assa s

#### CHAPTER VII.

Passage from the Galapagoe Isles, to Isle Cocus
62 to 74
CHAPTER VIII.

Route from Isle Cocas, to the Coast of Mexico; and
Isles Santo Berto, and Rocka Partido, from
thence to the Coast of California, and account of
our cruize in the Gulf of California, with our
return to Socoro after searching for Isle St.
Thomas - - 75 - 121

#### CHAPTER IX.

The Rattler quits the Isle of Socoro for the Coast of

Mexico: some account of our transactions there,
and while we lay at anchor before the Island of

Quibo, in the Gulf of Panama, to our arrival
at the Isles of the Galapagoes, on and near the

Equator - 122 - 160

#### CHAPTER X.

The Rattler leaves the Galapagoe Isles and Coast of
Pern, for the Isles Saint Felix and Saint
Ambrose, on the Coast of Chili: from thence she
rounds Cape Horn, on her Passage to Isle Saint
Helena, in the Atlantic Ocean - 161 - 176

#### CHAPTER XI.

From Isle Saint Helena to England - - 177 - 179

TO

# SIR PHILIP STEPHENS, BART.

ONE OF THE

LORDS COMMISSIONERS OF THE ADMIRALTY.

MEMBER OF PARLIAMENT FOR SANDWICH,

F. R. S. &c. &c. &c.

SIR,

In dedicating to you the voyage, which is the subject of the following pages, my gratification would indeed be sincere, (did the work possess an importance which might sully claim your regard:) humble, however, as it's pre-

pretentions are, the opportunity, it gives, must ferve to testify my fincere respect, my lasting gratitude, for your favors; and I repose with some security, on an extension, of that protection, towards this volume, which has so often been the encouragement, of my professional exertions.

The difficulties which navigators have experienced, in traverfing the South Seas and Pacific Ocean, have evidently, from the commencement of your connection with the Admiralty, excited your particular confideration: and it is certain, in all the changes to which that Board has been fubject, that the explorer of remote feas,

feas, has found in you, a zealous advocate to represent his claims to those, with whom it remained, to bestow the reward due to his endeavours and merits.

As far as I am individually concerned, it is with fincerity I aver, that in all fituations of trial and difficulty on unknown and unfriendly coafts, I have found an unceasing consolation in the hope that I possessed your good opinion; and that in the end, my services would obtain, through the channel of your faithful explanation, a liberal requital.

If any diffinct praise can confer an honor on your name, (beyond what it bears for the general ability, zeal and integrity,

integrity, which have been invariably manifested, during the extensive period of your official services), it is most assuredly due for your public, as well as private acts of friendship to those, who like me, have embarked for the purpose of enlarging the bounds of Navigation and Commerce; and I feel a decided conviction, that every follower of the able Captain Cook, will give a cordial assent to this tribute.

I am,

SIR,

Your truly obliged and most obedient humble Servant,

No. 17, Millman Street, Bedford Road.

JAMES COLNETT.

## INTRODUCTION.

IT will not, I prefume, be confidered as altogether unnecessary or uninteresting, if I offer to the public attention a summary account of my voyages previous to that which is the subject of this volume.

I had been already engaged in various commercial undertakings on the North-West coast of America, during a period of seven years: But I never ceased to blend the zeal of my naval character with the spirit of commercial enterprize,

and accordingly fearched the coast from 36° to 609 North; the inland part of which was before little known to European navigators. I also furveyed feveral bays, harbours and creeks, and difcovered many confiderable inlets, particularly between 50° and 53° North, which were supposed to communicate with Hudfon's Bay\*. I likewife made two voyages to China, but, on my return from the first of them, was unfortunately captured by the Spaniards at Nootka-Sound, and fent a prisoner to the port of St. Blas in the Gulph of California. From thence I was permitted to go to Mexico, to make my appeal to the Viceroy; a journey, including my return to St. Blas, of eighteen hundred miles. Buc after being detained as a prifoner thirteen months, and having lost four of my five vessels, with most of my Officers and half the crew, who had become the victims of difease, I was at length indebted

<sup>\*</sup> These inlets have since been more particularly examined by Capt, Vancouver of the Royal Navy, by order of the Board of Admiralty.

indebted for my liberty to the fpirited conduct of the Court of Great-Britain, as foon as it was officially informed of the infult offered to her colours, of the piracy committed on her merchants, and the cruelty exercised towards her subjects.

I now returned to Nootka, in the only veffel which remained to me; and, after fuffering incredible hardships from a want of provisions, and the ship getting several times on shore, I procured another valuable cargo of furs and proceeded to China. A prohibition, however, of the fale of these articles, having taken place at that port during my absence, I did not remain there, but, in a fhort time, fet fail, and, at the request of those gentlemen who were joint agents with me, coasted for a market to the West side of Japan, and East side of Corea; a coast which had never before been vifited by an European veffel. Here an encouraging profpect of a new and valuable commerce for my country unfolded

itself before me; when, in a typhoon, in the Latitude of 38? North, on the coast of Corea, I was fo unfortunate as to lose my rudder, which obliged me to put back into the port of Chusan in the Northern parts of China, where my loss was repaired, as well as could be contrived, without the professional aid of a carpenter. At this place, I was, by no means, well treated by the Chinese: indeed, to prevent the being plundered of our cargo, and to fave ourselves from the illusage which we might personally suffer, if we should fall into their hands, we cut from our anchor, and, baffling the purfuit of thirty-fix armed junks, returned to Canton\*. Here I was threatened with still greater evils, for being obliged from the wretched flate of the fhip, which was almost a wreck, to pass the Bocca Tigris, without stopping to obtain the necessary passport,

the

<sup>\*</sup> I communicated the track of this voyage to Mr. Arrowsmith, Geographer, and it may be seen in his chart of the Pacific Ocean which will be soon published.

the Chinese made this act of necessity on my part, an official pretext on theirs to feize the veffel and cargo; and having contrived by stratagem, to get me out of her, detained me as a prisoner in Canton during five days: But when the various unfortunate circumstances which had befallen me were explained, and the truth of them duly attested, before the judicial Mandarins, I was ordered to be enlarged, while my veffel was fent for me, at the expence of the Chinese Government, to Macao to be fold, and myself and cargo, by the same superior interposition, put on board the East-India Company's ship, General Coote, bound for England. On my arrival there, the India Company purchased my cargo for nine thousand seven hundred and fixty pounds sterling. A full account of this voyage and the circumstances connected with it, together with the charts and drawings made to illustrate it, were left in England when I proceeded on my last voyage; a narrative of which, as well as of that I made to Japan and

and Corea, will hereafter, I truft, be communicated to the public.

In a fhort time after my arrival in England, an application was made to me by different merchants to undertake another voyage to the countries I had lately vifited, on a falary of fix hundred pounds per ann. and the reimbursement of all my expences, which were the conditions of my former voyages, or to go on my own terms.

So long an absence from my country as a period of seven years, had occasioned a very considerable change in my situation. During that interval, death had deprived me of my nearest relations: many of those friends also whom I left in England, when I departed from it, and whom I hoped to see again on my return to it, were now no more; so that sew or no objects were left to check or interrupt the honest ambition I had never ceased to possess of rising in the Royal Navy, which

which was my original and favourite profession. I had ferved on the Quarter-deck of a man of war from the year 1769, and performed the fecond circumnavigating voyage with Capt. Cooke as a midshipman, on board the Resolution: I had also enjoyed for fixteen years the rank of a lieutenant. I accordingly addressed a letter to the Right Honourable the Lords Commissioners of the Admiralty, in which, after fetting forth my fervices and fituation, I requested their Lordships, if the professional exertions of my past life did not appear, in their opinion; to merit profesfional promotion, or if they had no employment to offer me in order to obtain it, that they would be pleafed to grant me permission to re-engage in my commercial pursuits. Captain Marshall, one of the Commissioners of the Victualling Office, under whose command I had the honour to ferve, during feveral years, in the rank of first lieutenant, fupported me in this application, which was effectually forwarded by Mr. Stephens; who

was uninfluenced by any claim in my favour, but fuch as my fervices, whatever they might have been, fuggested to the justice and generosity of his character.

In consequence of this application, I was informed that the Board of Admiralty had nominated me to undertake a voyage, planned in consequence of a memorial from merchants of the City of London, concerned in the South Sea Fisheries, to the Board of Trade; for the purpose of discovering such parts for the South Whale Fishers who voyage round Cape Horn, as might afford them the necessary advantages of refreshment and security to resit.

This memorial stated the calamitous situation of the ship's crews employed in this trade, from the scurvy and other diseases, incident to those who are obliged to keep the seas, from the want of that relief and refreshment, which is afforded by intermediate harbours.

The

The Spaniards, it is true, had, of late, admitted fhips into their ports for the purpose of refitting; but, from the latest accounts received before I failed from England, this permission was fo refiricted as to amount almost to a prohibition, in which it was continually expected to end. It became therefore an object of great importance to obtain fuch a fituation as our commerce required, independant of the Spaniards; as it would, in a great measure, lessen their jealousy, and, at the fame time, accomplish the fanguine wishes of Impelled by these views and our merchants. interests, those gentlemen made a proposal to Government to carry out an Officer in one of their fhips, in order to discover such a situation, for a gratuity of 500/. fterling. This propofal was accordingly accepted, and Meffrs. Enderby and Sons, merchants of great property as well as commercial character in London, and who possessible posses the Whale Fishery, were pleated to express their

fatisfaction at my being named to conduct the intended voyage.

There being at this time, no private vessel in the Thames for fale, which was properly constructed for the purposes of this expedition, a proposition was made to the Lords Commissioners of the Admiralty to lend one of his Majesty's fmall fhips of war for the fervice, to be returned in the same state, at the conclusion of the enterprize. This plan was favoured with their Lordthips approbation; and feveral veffels being proposed and examined with this view, the Rattler floop of three hundred and feventy-four tons burthen, was felected, then laying at his Majesty's yard at Woolwich, for considerable It was, however, found, on more repairs. mature confideration, that the alterations necessary to be made for the whaling trade, would render her unfit for his Majesty's future service. An offer was therefore made to the Lords of the Admiralty Admiralty to purchase the said sloop; and their Lordships thought proper to savour it with their acquiescence; a proof of their indulgent attention to any proposal that may tend to advance the interests or extend the limits of the British commerce, and sisheries An official order was accordingly given for the delivery of the sloop, on the purchase-money being paid, according to her valuation; and, on the following day, she was received from the Officers of the King's yard, and transported to Mr. Perry's dock, at Blackwall, in order to be repaired and sitted for the particular service it which she was to be employed.

Of this veffel I was appointed fole Commander, which, however, was a mere complimentary nomination, as no pecuniary advantage whatever was attached to it; exclusive of what I might derive from the fubfequent generofity of Government. A whaling mafter and a crew, confifting

of twenty-five perfons, men and boys, were alfo appointed; and with the advice and affiftance of my kinfman Mr. Binmer, first assistant surveyor of the Navy, who had fuperintended the original construction of the sloop, such alterations were made, as, without diminishing her strength, or leffening her powers of failing, were perfectly adapted to the commercial undertaking in which she was about to be employed: so that she was equipped and ready to leave the river by the eleventh day of November, 1792. Every nautical instrument, necessary for determining the longitude and making other useful observations, were also put on board: and I purchased of Meffrs. Enderby's one half of the ship, which must at once have checked any apprehension on their part, that their private concern would be interrupted or receive any detriment from the attention I might pay to fuch inftructions as were communicated to me by Mr. Stephens.

Meffrs.

Meffrs. Enderby and Sons had fitted out the ship: but nevertheless, I spared no expence in providing myself with all things which my experience of long voyages, as well as my knowledge of the feas, I was preparing once more to traverse, fuggested to me as necessary for preserving the health of those who were to fail with me. I also purchased the various voyages of former navigators, and fuch books on the subjects of natural history, as might affift me in my pursuits, and enable me to furnish instruction in those branches of science connected with my own; and which remote navigation might tend to advance. In fhort, I determined to spare no exertion in fulfiling every object of the voyage, which had been entrusted to my care and direction.

As my inftructions were not ready by the eleventh of November, the ship was ordered round to Portsmouth, to wait for me. But while I was in daily expectation of receiving my dispatches, the unexpected

unexpected and alarming conduct of the French Nation, demanded the whole attention of Government, and occasioned an unavoidable suspension of my final inftructions. At this delay, however, the fhip's company, who engaged in the voyage on proportionable fhares of the profits refulting from it, began to express their diffatisfaction; while the owners of different properties in the South Seas, particularly Meffrs. Enderby's, Meffrs. Champion and Meffis. Methers, being anxious to convey early intelligence to their veffels, of the fituation of our domestic affairs, and the change that appeared to be taking place in Europe, earneftly and anxiously recommended me to proceed on the voyage, without any other inftructions than fuch as had been verbally communicated to me, and the maps with which Mr. Stephens had been fo kind as to furnish me. It was, however, thought necessary that, previous to my departure, I should apply for the usual letter of leave of absence, which I immediately obtained.

After

After this long detention, and the great expences which accompanied it, I should not have been induced to undertake such a voyage, for the mere casual advantages which the fishery might produce, if I had not received the strongest assurances from the beginning, that, if I executed the commission assigned me by the Board of Admiralty, I should not fail of particular promotion; and that in any general promotion which might take place, during my absence, I should not be forgotten.

Though my former voyages were principally undertaken with the views of commercial advantage, I was never inattentive to the advancement of nautical fcience: my observation was always awake to every object which might instruct myself and enable me to instruct others; and I constantly committed my thoughts to paper as they arose in my mind from the appearance of things around me, or the circumstances, whatever they might be, in which I happened to be involved. I cannot be supposed

fupposed to possess any claim to literary qualifications, which are only to be obtained in the calm of life, while so many of my years have been past amid the winds and waves, in various climes and distant oceans. Nevertheless, I possess the hope that my work may contain some portion of professional utility, or I should not have presumed to present it to Mr. Stephens, as a testimony, humble as it may be, of my gratitude for his condescending kindness to me.

The owners, Messirs. Enderby and Sons, being perfectly acquainted with the intention and basis of the plan on which the voyage was to be conducted, made out their orders in a manner altogether comformable to the views of Government; and as a proof of their confidence, furnished me with full powers to act as I should think best for our common interest.

her in the contract of the party of the contract of the contra

I accord-

I accordingly joined the ship on the 24th of December, 1792, but was unfortunately detained by contrary winds. During this accidental delay, a bounty of five pounds was offered for feamen to enter into his Majesty's service, which proved too great a temptation for all my crew to withfland, as it afforded a favourable opportunity to those who felt no compunction at robbing their employers of the advance given them to perform a long voyage, to shelter themselves under the proclamation. I employed every possible precaution to prevent the defection of any of my people; nevertheless, three of them contrived to make their escape: and I could not obtain any to supply their place, but by paying a bounty equal to that of the Royal Navy. On this condition I procured three men, natives of the Isle of Wight.

The first day of January, 1793, at length arrived, and by this delay, we lost the prospect of obtaining the premium given by the British

Government to whalers failing round Cape Horn, without clearing out again, for which I received the owners inftructions: but the collector at Cowes informed me, that it could not be allowed.

On the fecond day of January, in the afternoon, the weather promifing to be fair, and the wind inclining to the North, I dropped down to Yarmouth Roads. We had a thick fog and Southerly wind all night, and during the next day and following night, there was an heavy gale to the South, with drizzling rain. At noon on the fourth, the wind shifted to the Northward and brought clear weather, with which we failed.

#### CHAPTER I.

PASSAGE OF THE RATTLER FROM ENGLAND TO RIO JANEIRO.

THE flant of wind with which we fet fail continued to be fair 1793. no longer than midnight, and we were obliged to ply to windward until the feventh of January at noon; when, being close January 7. in with the Start, and threatened with a gale of wind from the Southward, we bore up and anchored in Torbay for the night. The wind at day-light flifting to the North North West, we weighed and stood out of the bay. This spirt carried us as far as the Eddystone Light-house, when it again shifted to the Southward and blew fresh. We had now to beat off a lee-shore, and, by the press of sail which we were obliged to carry, in order to accomplish that object, and to get ten leagues to the Southward and Westward of the Lizard, we had three seet water in the hold from a leak in

Α

the

the trunks that were funk to the hawfe for the cables, in 1793. consequence of a spar-deck being fixed to join the fore-castle and quarter-deck, and bringing the cables on the upper deck. At this time the gale had so increased, as to reduce our fails to the three from flay-fails; and, at times, during the twenty-four hours it lasted, we could not carry all of them, from the rain, hail, fnow and blowing weather which we had experienced more or lefs every day, fince we failed: while our crew confifted of no more than feventeen, officers and feamen, with three landmen and five boys, to work a ship that, in his Majesty's service, had a complement of 130 men: and all the alteration I had made was cutting four feet off the lower yards, two feet off the top-fail yards, and reducing the fails in proportion. Thus weak handed, we were all obliged to be on deck when there was an extra duty, which our fituation and the state of the ship often required. The crew also, at this time, began to grow weary, and, in addition to our other exertions, it was necessary to keep the pump in continual employment. We were, however, greatly indebted to the marine barometer, as it warned. me against making sail when there was an appearance only of moderate, and to shorten fail on the approach of foul and fanuary 13. tempestuous, weather. At length, however, on the thirteenth at noon, when we were within a few leagues of the Lizard, the wind shifting to the North West, and from thence to

the

1793.

the North East, a strong wind and great swell carried us to Madeira in fix days; on one of which alone we had fair weather. On the twentieth I had run that diffance by two January 20. of Arnold's time-pieces and account: it also blew a strong gale, very variable, with dark cloudy weather and heavy rain. I had not made any observation this day to be relied on, but fuch as pointed out to me the Isle was not far diffant, and that it became absolutely necessary for me to ascertain our true fituation before night. I depended on the qualities of the ship for clearing the land if eaught on a lec-shore, and accordingly thortened tail to clofe-reefed main-top-fail and fore-fail. We then hove too and housed our boats: but we had no fooner bore up, than, half a mile on the leabeam, we deferied the Deferters Rocks: and as it was impossible to weather them on the tack we were then on, we wore and stretched out between Porto Sancto and the East end of Madeira; while it blew fo heavy at intervals, that the ship lurched three streaks of the main-deck under water: at the fame time, fhe made a better way through the water than we could expect or would generally be believed. When the gale had ceased, calms, light winds, and baffling weather, prevented our clearing the West end of Madeira, until the evening of the twenty-second of January.

My present intention was to pass in fight to the Westward of the Canaries; and at noon, on the twenty-

A 2

20.

ninth

ninth instant, had the weather not been so dark and clouded, 1793. we ought, by our observations, to have seen some of them. At four in the afternoon we got fight of the Island Ferro, distant about five or fix leagues. From hence I was perfuaded to get in the Longitude of 21° West, in the Latitude of the Isle of Sal one of the Cape de Verds, and run down in that parallel for the Isle with an expectation of catching whale. This was not merely a curious inclination, but a fense of duty, which inspired the wish to begin my acquaintance with that business, at as early a period of the voyage as possible. Dark, hazy and cloudy weather accompanied us all the way from the Canaries, and our rigging was covered with dust of the colour of brown fand, as if it had been laying on shore. We ran the distance by watch and reckoning to a few miles, but the continuance of hazy weather prevented our seeing it: and as it blew strong with a heavy sca, it was the whaling master's opinion, with fuch weather we could do nothing with fish, if we fell in with them: I accordingly bore up, and run down the lee-fide of Bonavista. Light winds prevented our ' Feb. 10. croffing the Equator until the tenth of February, at midnight, in Longitude 24° 30' West of Greenwich, and all the fish we had as yet caught, were a shark and a porpoise.

In the Latitude of 19° South, and Longitude 25° West, we lost the South East trade wind, which had accompanied us

from 4° North: when a wind from the North East fell in with us, and continued until we reached the Latitude 21? 30', and Longitude 36º West. At this time we had changeable weather, with lightening, heavy rain, and a fwell from the South West. The wind then shifted to the Southward and Eastward, and blew in that direction until the twenty-third of February, when, at midnight, we made Feb. 23. Cape Frio: bur calms and light winds prevented our getting into Rio Janeiro, until the twenty-fourth. We there found Governor Phillips on his homeward bound paffage from Botany Bay, in the Atlantic Transport; and, on the following day, a South Whaler came in to stop a leak.

The rigging of the Rattler was in fuch a state as to require confiderable repairs: the new work also wanted caulking; and that no further time might be loft, the feafon being already far advanced for doubling Cape Horn, I hired natives to fupply me with water, as well as a couple of caulkers to affift our carpenter in caulking the ship and stopping our leak, which was under the hawfe-pieces. At length, all our repairs being compleated, and our flock of provisions, including two live bullocks, being got on board, by the fifth of March 5. March, we fet fail with the Mediator, the whaler already mentioned. We parted, however, with her, on getting out of the harbour, and passed, between the Rasor and Round Isles, to the Sea.

Governor

Governor Phillips failed the day before me, and was to kind, among other civilities, as to be the bearer of a table of the rate of the time-keepers to Phillip Stephens, Efq. as well as of letters to the owners and my friends. On my return from taking leave of him, and at the diffance of about two cables length of his ship, I struck with an harpoon the largest turtle I ever saw: it weighed at least sive hundred weight. Governor Phillips, on observing our exertions on the occasion, immediately sent a boat to our affistance, and I requested his acceptance of the prize.

On the arrival of a hip off Santa-Cruz at the mouth of Rio Janeiro, the Patrimore or harbour mafter comes on board, takes charge of the vessel, carries her into the harbour and moors her in a good birth. Sometimes the mate is first taken out, as was the ceremony with me, to undergo an examination; but the captain is not suffered to leave the ship without orders; neither will any supplies be admitted until a visit has been made by the officers of police, to enquire into the health of the crew, from whence you come, whither you are bound, what is the particular object of your voyage, and the time you wish to stay. The mates are then taken on shore to be examined, when their declaration with that of the commanding officer, is laid before the Viceroy whose official permission must be given before any commercial intercourse

intercourse can take place between the ship and the shore: the captain and officers must also sign a declaration, acknowledging that they and their crew consider themselves as amenable to the laws of the country, while they remain in it.

fo

ble

lq.

On

of ar-

ve

er-

ſt.

th

'n

ır

is

o e d 793.

The land-breeze, at this place, commences in the evening, and generally continues until the morning; the length of time it blows, as well as its ftrength, depends on the different feafons of the year; and all veffels leaving this port must take the advantage of the land or leading wind, the mouth of the harbour being too narrow to turn out. We had no fooner lest the harbour, than the Patrimore took his leave of us. It may be proper, however, to remark in this place, that the commanders of merchant vessels are required to give one day's notice, previous to their failing from this port.

CHAP.

#### CHAPTER II.

ATTEMPT TO DISCOVER ISLE GRAND; AND PASSAGE ROUND CAPE HORN.

ON leaving Rio Janeiro, I stood away to the Southward and \$793. Eastward to search for the Island Grand, which is faid to lay in the Latitude of 45° South, and was the first object recommended to me by the Board of Admiralty. On March 17. the feventeenth of March, at noon, Latitude by observation 39° 33' South; Longitude by the mean of chronometers 34° 21' West; and by account, 34° 25'; variation, 9° East. The sea appeared of a pale green, and we faw many birds, fome of which were faid by feveral of my people, to be of those kinds which are supposed to indicate the vicinity of land; fuch as fand-larks, and a large species of curlew; but neither of the latter kinds of birds were feen by me. From noon of the feventeenth, until fix in the evening, the wind blew from the South, South East, and we flood away to the Southward and Westward: it then became calm

calm and continued fo till midnight; when it blew from the North West, being, at this time, in the situation which I had often heard my old commander, Captain Cook, mention, as the position of the Isle of Grand: I accordingly entertained great expectations of feeing it; more especially as the birds appeared in great numbers during the whole of the day. In the evening we flood away to the Southward, in which direction I continued my course for the night. At day-light, on the eighteenth, the furface of the water was March 18. covered with feathers; and frequently in the forenoon we passed several birch twigs, as well as quantities of drift-wood and fea-weed. These appearances continued until noon of the fame day, when our observation was in Latitude 40° 12' South: Longitude by observation of Sun and Moon, 35° 34' West; and by mean of chronometers 34° 8'. At this time the appearance of the fea had changed to a dirty green; which could not be the effect of the fky, as it was very clear: those tokens of land induced me to heave to and try for foundings with an hundred and fifty fathoms of line, but got no bottom, we had no fooner got the lead in, when to our great aftonishment, at three or four miles distance from us, the whole horizon was covered with birds of the blue peterel kind. At the fame time black whales were feen sponting in every direction, and the boats pursued one to harpoon

 $^{\mathrm{id}}$ 

to

ſŧ

1793

harpoon it, but without fuccess. Indeed, we were not very folicitous to kill black whales, and willingly gave up the chase at this time, to make all the sail we could, and to exert our utmost efforts in order, if possible, to discover the land before night; which every one on board had possessed themselves with the idea of seeing, although at such a considerable distance from the Latitude in which it was supposed to lay.

During this afternoon we paffed feveral fields of spawn, which caused the water to wear the appearance of barely covering the surface of a bank. At sun-set we could see as far as twelve or fourteen leagues; but did not perceive any other signs of land than the great slight of birds which continued to accompany us, and they were so numerous at times, that had they all been on the wing together, and above us, instead of rising in alternate slocks and skimming after the whales, the atmosphere must have been altogether darkened by them. And the number of whales in sight presented a fair opportunity of making a prositable voyage in the article of black oil; but my predominant object was to sulfill the particular services recommended to me by the Lords of the Admiralty; and in one point I had at this moment, the most flattering hopes of succeeding.

Towards

Towards the evening, the barometer fell, and the weather began to be cloudy: but I continued standing to the Southward with a fresh breeze till midnight, when we hove to and founded; but did not find ground, with one hundred and feventy fathoms of line. The gale was increasing every hour with an heavy fea; and, by day-light, we could only carry closerecfed top-fails and fore-fail. The weather was dark and hazy, the fea affumed a deep lead-colour, many birds and whales remained with us, and we passed large quantities of sea-At noon we were in the Latitude of 43° 3' South, and Longitude 35? 38' West. Here we sounded, but found no bottom: nevertheless, every circumstance strengthened our conjectures that we were nearing the land, which induced me to proceed on my course, although it continued to blow hard from West North West. At midnight we hove to, and founded with one hundred and feventy fathom of line, but found no bottom. At day-light we founded again with two hundred fathoms of line, and were equally unfuccefsful. We now made fail, and at noon our Latitude was 44° 51'; Longitude by observation, 34° 59'; and by mean of chronometers 33° 53' 30" West.

The birds leffened greatly in numbers, and with them our hopes of finding the land which was the object of our fearch. I continued, however, to cruize about for feveral B 2 fucceffive

1793.

fucceffive days near this Longitude, but faw nothing to encourage any further endeavours.

The season was now far advanced for doubling Cape Horn, and it appeared to me, that the most rational course I could take, would be to run down West to the main land of Patagonia, in the Latitude in which the Isle of Grand is placed; as we were now to the Eastward of Mr. Dahymple's position of it\*: so that if it was not found in that Latitude, I might,

#### Extract from Mr. DALRYMPLE.

\* In the Latitude of 45° South, there is a very large, pleasant island, discovered by Ant. La Roche, a native of England, in his passage from the South Seas, in the year 1675. The Spanish author who gives the abstract of La Roche's voyage, printed according to him, in 1678, says, "That La Roche, leaving the land, (discovered by him in 55° South, and which was since seen by the Leon, in 1756.) and failing one whole day to the North West, the wind came so violently at South, that he stood North for three days more, till they were got into 46° South, when thinking themselves then secure, they relate, that directing their course for the Bahia de Todos Santos, in Brazil, they sound, in 45° South, a very large, pleasant island, with a good port towards the Eastern part; in which they sound wood, water and fish, they saw no people, notwithstanding they stayed there six days." The size of this island is not mentioned in the Spanish abstract; but the expression, May Grand, very large, and the expectation of sinding inhabitants, seemed to indicate that it is of great extent.

The existence of this island, and, in some measure its extent, is confirmed by other authorities: for Halley, near this Longitude, in about 43° South says, "the colour of the sea was changed to pale green, and in 45° South he saw abundance of small sea-sowl and beds of weeds." Funnel, in his passage, into

might, on my return, fearch for it in the Latitudes of 40° and 41°, having strong reason to believe, that there is land in or near those Latitudes, but to the Eastward of the Longitude which I crossed; as otherwise, I am at a loss to account for such a quantity of birch twigs, sea-weed, drift-wood and birds as were seen in that situation. Some of these birds appeared to be quite young, from the difficulty with which they seemed to use their wings; though that circumstance, it is possible, might have proceeded from their being gorged with sea blubber, with which the surface of the water was covered.

From the land discovered by Monsieur La Roche, in Latitude 55° South, which I touched at with Captain Cook, in the year 1771, who named it Georgia, I am disposed to believe, that the Isle of Grand also exists, and that my not being able to find it, arose from an error in copying the Latitude

the South Sea, also mentions figns of land from about 40° South, near this Longitude. The Naffau fleet, 1624, had also figns of land here, so as to think themfelves near the Southern continent.

These testimonies and the Leon, in 1756, finding the other land mentioned by La Roche, leave very little reason to doubt his veracity: and, if there is such at island, situated in the middle of the ocean, in 45° South Latitude, it cannot fail sof being a very temperate and pleasant country, in a situation very savourable for carrying on the whale sishery and others, and also for the prosecution of any commerce, which may be found in the countries to the South.

of whales I perceived near its supposed situation, that it would prove a much greater acquisition than the Island Georgia, to which many profitable voyages had been made for seal skins alone.

This route, however, will be of forme advantage to British navigators; even if no land should be discovered according to our expectations, as it will tend to undeceive the masters and owners of whalers, who have entertained an opinion that the black whale was never to be found in bodies, so far to the Eastward: for, if half the whalers belonging to London had been with me, they might have filled their vessels with oil.

March 23. The autumnal equinoctial gale came on us the twenty-third of March, and held upwards of four days, with frequent claps of thunder, accompanied by lightening, hail and rain. It blew as hard as I ever remember, and, for feveral hours, we could not venture to fliew any fail. At the fame time a whirlwind or typhoon arose to windward, from whence in one of the squalls, two balls of fire, about the fize of cricket balls, fell on board. One of them struck the anchor which was housed on the fore-castle, and bursting into particles, struck the chief mate and one of the seamen, who

fight

fell down in exeruciating tortures. On examining them feveral holes appeared to have been burned in their cloaths which were of flannel: and in various parts of their bodies there were small wounds, as if made with an hot iron of the fize of a fixpenny piece. I immediately ordered fome of the crew to perform the operation of the Otaheiteans, called Roro mee \*, which caused a considerable abatement of their pains, but feveral days clapfed before they were perfectly recovered. The other ball ftruck the funnel of the caboofe, made an explofion equal to that of a fwivel gun, and burned feveral holes in the mizen-stay-sail and main-sail which were handed. At the height of it the barometer was 28°. The alarm which we may be supposed to have experienced during the whirlwind. was not allayed by the noise of the birds, who, not considering the ship to be a place of safety, as is the case in common gales, appeared, by the violence of their shrieks and the irregularity of their flight, to be fensible of the danger: for as the fquall approached them numbers plunged into the fea, to avoid it; while those who could not escape its influence, were whirled in a spiral manner out of sight in an instant. It very fortunately reached us only within two cables length of each beam, and fo passed a-head of the thip to the North. From our first seeing, to our losing

<sup>\*</sup> Roro mee. It confifts in graiping the fleshy parts of the body, legs, and arms, and working it with the fingers.

1793. fight of it, was about half an hour. In this gale, I lost the greatest part of my live stock, together with all the vegetables that hung at the stern of the ship.

April 8. On the eighth day of April, in Latitude 50°, we struck foundings of the North West end of Falkland's Islands. The whole way I faw plenty of black whales; and two days before striking foundings, we perceived a shoal of spermaceti whales, apparently bound round Cape Horn; but our boats being all housed and well secured for doubling the Cape, we did not purfue them. In this course I ran directly over the fituations in which the Isle of Grand is placed in all the charts, without discovering any appearance of land. On the ninth, in the afternoon, we struck foundings in fixty-five 9. fathoms off the West end of Falkland's Islands; but the violence of the wind and the thick weather prevented me from making an accurate observation. The shallowness of the bottom induced me to believe, that I was not fo far to the West as the watch gave me. When by my calculation I was to the South of Falkland's Isles, I stood away for Cape Saint John, Staten Land. The winds were variable North West, South, South East, East, and North The greatest depth at which I found bottom, was ninety fathoms; and then no bottom at one hundred and fifty fathoins.

On the eleventh at midnight when I fupposed myself off Cape Saint John, we founded and struck ground at ninety sathoms, small dark stones. In this depth of water I did not consider myself as far to the Eastward of the Cape as I wished, for which reason, I hauled on a wind, and beat to windward, with the wind at North East and East North

12.

13.

windward, with the wind at North East and East North East, till seven o'clock in the morning, when having no soundings at one hundred and fifty fathoms, I bore up for Cape Horn. On the twelfth at noon, the wind drew round to the South, South East, as the preceding night indicated, by the cold being so severe, that some of the crew were frost bitten for several hours, and the ship and rigging covered with snow and ice. After this, the wind inclined to the West of South, which was soon succeeded by moderate weather and smooth water; this was also of short duration, for it changed gradually round, until it got to the East, and at midnight on the thirteenth, it shifted suddenly in a squall of rain to the South, and brought me on a lee-shore.

At day-light we saw the Isles of Diego Ramieres, bearing

At day-light we faw the Isles of Diego Ramieres, bearing North by East, three or four leagues; and I make them by observations corrected, in Longitude 68? 58' West; and in Latitude 56° 30' South. They appeared to lay in an East and West direction. The Western Isle, which is the highest, is surrounded with small islets; and the circumference of the

C

whole

whole may be nine or ten miles. With the affiftance of telescopes, it appeared to be entirely barren, though it may be an asylum for seals; there being many about us at this time, as well as white crows. These birds resemble in size and sigure, the dun crow, which I have frequently seen in Hampshire, in the winter season, and is probably a bird of passage. We daily saw these crows, from the Latitude of the Falkland Islands, until we had doubled Cape Horn. They all appeared to come from the Eastward and Southward; perhaps from Sandwich land, and to be bound to the main land of America. Several of them were caught, but could not be preserved alive. It may be remarked, that I never saw any of these birds at Cape Horn in my former voyages.

CHAP.

### CHAPTER III.

BEMARKS ON THE NAVIGATION ROUND CAPE HORN.

I HAVE doubled Cape Horn in different feafons; but were I to make another voyage to this part of the globe, and could command my time, I would most certainly prefer the beginning of winter, or even winter itself, with moon-light nights; for, in that season, the winds begin to vary to the Eastward; as I found them, and as Captain, now Admiral, Macbride, observed at the Falkland Isles. Another error. which, in my opinion, the commanders of veffels bound round Cape Horn commit, is, by keeping between the Falkland Isles and the main, and through the Straits Le Maire; which not only lengthens the distance, but subjects them to an heavy, irregular sea, occasioned by the rapidity of the current and tides in that channel, which may be avoided, by paffing to the Eastward. At the same time, I would recommend them to keep near the coast of Staten Land, and Terra del Fuego, because the winds are more variable, in with the shore, than at a long offing.

If it should be observed, that a want of wood and water may render it necessary for vessels to stop in the Straits Le Maire, I shall answer, that there is plenty of water at the Falkland Isles; and Staten Island, not only abounds in both, 1793.

C .2

but

but possesses feveral excellent harbours. I first visited this place with Captain Cook, in the year 1774; and, on my outwardbound paffage to the North West coast of America, in the year 1786, as commander of the merchant ship, Prince of Wales\*, I wooded and watered there, and left a party to kill feals. For my own part, I do not perceive the necessity, according to the opinion of different navigators, of going to 60° South. I never would myfelf exceed 57: 30', to give the Isle of Diego Ramieres a good birth, or, if winds and weather would permit, make it, for a fresh departure, had I not taken one at Cape Saint John, Staten Land, or the East end of Falkland Isles. Staten Land is well fituated as a place of rendezvous both for men of war and merchant ships; while the harbours on the North and South fides, which are divided by a fmall neck, would answer the purpose of ships bound out, or home. But the North fide offers the best place for an establishment, if it should ever be in the view of our government to form one there+.

<sup>\*</sup> To the owner of this thip I was first introduced by one of the most eminent merchants of the City of London.

<sup>†</sup> If the navigation round Cape Horn should ever become common, such a place we must posses; and agreeable to the last convention with Spain, we are entitled to keep possession of it, and apply it to any purpose of peace or war. Great advantages might arife from fuch a fettlement, from whence the black whale fitheries might be carried on to the South Pole, in the opinion of all the North Greenland fishermen, with whom, I have converfed on the subject. Besides, it is one of the cafiefi land-falls a failor can make. In order to render this place a defensible, and protecting fettlement, many experienced men, licutenants, in his Majesty's navy, might be found, at very little extra expence to government, to live in a fituation, which would be far preferable to many stations in Norway, that I have feen. The officer placed there, should be invested with full powers to regulate all fishers, fishing in those parts, or navigating round Cape Horn, that flop at the port.

# CHAPTER IV.

ROUTE FROM CAPE HORN TO MAKING THE COAST OF CHILL, AND THE ISLES ST. FELIX AND ST. AMBROSE.

WE doubled Cape Horn on the 11th of April, the day three April 11. months on which we departed from England, after having ftopped at Rio Janeiro, during the fpace of ten days; and proceeding from thence, four hundred leagues to the Eastward, in search of the Island of Grand. On making Diego Ramicres Isles, we stretched well into the Westward of them, with the wind at South, SouthWest; and, at midnight, tacked to the Southward and Eastward. During the following five days, we had the wind from West, and South West, and mostly with an heavy gale, and a tremendous fea, and as bad weather as could be produced by hail, rain, frost and snow, which drove us as far to the Southward as 59°, and back to the East as 69°. We nevertheless strove well against it, and the crew being in good health

health and spirits, we made fail, if it became moderate, only for half an hour; and, at length, fairly beat round the land of Terra del Fuego. No sooner had we attained this object, than we had sine weather, with a Southerly wind; which promised savourably, to my present intention of examining Wager Island, on the West coast of Patagonia, which we saw on April 28. the twenty-eighth, at midnight.

Wager Isle is high and rugged, and may be feen at the distance of fourteen or fifteen leagues. It is about five or fix leagues in length, and lays, by compass, nearly in a North and South direction, with many iflets off both North and South ends. I place the body of it in Latitude 46° 30', and Longitude 76° West. On the western side, where nothing grows but a fmall quantity of green mofs, it wears a very barren appearance, and the diftant hills, bearing East 25° North, I believe, were mountains on the main land, covered with fnow. Capt. Cheap, who commanded the Wager, one of Lord Anfon's fquadron, has given a full description of this island, where he was unfortunately cast away\*. My design in making it, was to obtain fome knowledge of Anna Pink Bay and Harbour, but the coast was so forbidding, and the weather of fuch a dark, hazy, and wintry afpect, as to discourage me from persevering in it. Besides, having doubled Cape Horn at the precise time of the year when Lord Anson went round it, and being at Wager Isle, within a fortnight of the time, when Captain

<sup>\*</sup> In the year 1741.

Captain Cheap was shipwreeked there, I was discouraged from paying any further attention to it. The inlet, which was the object of my search, is not a mile wide; a space, which can be descried, but on a very near approach. The Anna Pink did not see it, until she was within a mile or two of the rocks and breakers, among which it lies; and although they may shew themselves, the depth of water is so great in the bay, that when found, no whaler will attempt to make it, because he cannot trust to his anchors. I tried for sounding several times off Wager Isle, but got no bottom; neither was the colour of the water so much changed here, as the day before we made the land.

By the Anna Pinks supposed Latitude of that place, and my own observations, I have no doubt, as was conjectured, at the time, that the crew of the Wager heard the Anna Pinks guns; and that she lay under the main to the East of Wager Island\*. If the design proposed by Captain Cheap had been adopted, of coasting in the boats, it is more than probable that it would have succeeded; and the well-known distresses of that officer and his crew would then have been avoided. The many escapes and voyages which, from shipwreck, views of gain, and other causes, have been made and performed in boats within these few years,

are.

<sup>\*</sup> The Anna Pink was a victualler belonging to Lord Anfon's fquadron, and driven into this port in diffrefs.

are, I prefume, pretty generally known. My long-boat, which was not more than twenty-eight feet in the keel, coasted it in the depth of winter and in a tempestuous clime, from 38° North to 50° North; and part of the same course back to rejoin me. The greatest part of the eargoes of ships voyaging to the North West Coast of America, have been collected in The long-boat of the flips I commanded in my first voyage thither, coasted from 60° North, many leagues to the Southward, as well as in various bays and inlets which the fhip could not enter; whereby a more particular knowledge of that country has been obtained, as will appear on the publication of Capt. Vancouver's voyage. The known spirit of enterprise and speculation, possessed by the British merchants, and which is not equalled, by those of any other nation, will again shew itself, when a peace takes place; and the inland countries in the Southern parts of America, including the East and West coasts of Patagonia, Straits of Magellan, and Terra Del Fuego, will, I doubt not, be traverfed and explored, from the information of Mr. Falkner, who refided near forty years in that country, and published an account of his travels in 1774. He remarks, that the Eastern coasts abound with oftriches, whose scathers are known to be so valuable, besides otters, hares, rabbits, and other animals, yielding fur. likewife mentions the articles of trade necessary for the Indians, and describes the Western side as abounding also with offriches, as well as hares of an extraordinary fize, and

and black rabbits; whose fur is superior to that of the beaver. The otters and hares I have seen, and their skins would be a valuable article of commerce in China.

He further declares, as his decided opinion, that it would prove very difadvantageous to the Spaniards, if the English were to form any settlement to the South of Brazil; there being several rivers, which communicate with the Western side of America; and he gives a particular description of the bay St. Fondo, and river Colorado.

This idea, however, had not awakened the attention of any court, till disputes arose about Nootka Sound, in which I unfortunately, had so great a share\*. I cannot pass over in silence the

very

<sup>\*</sup> Mr. Thomas Falkner was the fon of a furgeon of eminence at Manchefter, and was brought up in his father's profession, for which he always manifested the most promising dispositions. To complete his professional studies, he was sent to London to attend Saint Thomas's Hospital; and, happening to lodge in Tooleystreet, on the Surry bank of the Thames, he made an acquaintance with the master of a ship, employed in the Guinea trade, who perfuaded the young surgeon to accompany him in his next voyage in his professional capacity. On his return to England, he engaged to go in the same situation on board a merchant ship to Cadiz, from whence he continued his voyage to Buenos Ayres, a Spanish settlement on the River La Plata. Here he fell sick, and was in so dangerous a state when his ship was ready to depart, as not to be in a condition to be carried on board, so she failed without him. The Jesuits, of which there was a college at Buenos Ayres, nursed him during his illness with the greatest care and kindett to attiduity;

every port in the Atlantic, as far South as the Straits of Ma-

very fingular circumstance, that while the Spaniards were negotiating with Great-Britain, for arranging the difference between them, in an amicable manner, they actually settled

gellan;

affiduity; and perceiving the very great advantage which they would derive, in their mislious, from possessing a brother who was so well skilled in medicine and furgery, fpared no pains to win his affection and fecure his confidence. In fhort, they so worked upon his mind, as to persuade him to enter into their college and finally to become one of their order. He now entered upon his ministry among the Indians, who inhabit the vast track of country between the River La Plata and the Straits of Magellan. His skill in the cure of discases, and in performing chirurgical operations, together with his knowledge of mechanics, rendered his mission successful beyond example. In this country he remained near forty years, and was among the persons appointed by the Spanish Government, to make a furvey of the coasts between the Brazils and the Terra del Fuego, Falkland's Islands, &c. When the fociety of Jesuits was diffolved, he was fent back to Spain, and after an absence of near forty years, arrived in his native country. Soon after his return to England, he became domestic chaplain to Robert Berkeley, Esq. of Spetchley, near Worcester, a Roman Catholic gentleman of diftinguished knowledge, most respectable character, and large fortune. There he wrote the account of Patagonia, which has been quoted in this volume, and was afterwards published with a map corrected from that of D'Anville, according to his own observations. Mr Falkner possessed a very acute mind, a general knowledge and most retentive memory. Of his medical experience and practice, I have heard physicians of eminence fpeak in the highest terms of commendation. His manners, as may be supposed, from the tenor of his life, were at once fingular and inoffenfive: and he retained fomewhat of his Indian habits to the laft. He died, as I have been informed, about the year 1781.

gellan; and attempted it at New Year's Harbour, Staten Land. At that place I left a factory in my first voyage, in 1786; but the ship which was sent to carry them supplies being cast away, they quitted it in boats. Another body of English merchants, engaged in a similar establishment, and was there, when the Spaniards arrived, which induced the latter to abandon their design, and, by a violent gale from the Eastward on the night after their arrival, their ship was either wrecked or driven to sea between the New Year's Isles.

This was not the only political manœuvre of the Spaniards; for they intimated to Lord Saint Helens, as his Lordship informed me, that their fettlements in the Californias, extended a long way to the North of Port St. Francisco. This circumstance, I represented to his Lordship to be altogether untrue, as my long-boat had coafted from Saint Francisco to Nootka, and faw no fettlements. I have no doubt, nevertheless, of its being their design to settle the intermediate space, as well as the Sandwich Isles, for which they had made every preparation, at the time I was released from their naval port of Saint Blas, in the Gulph of California. Indeed, while I was on my present voyage, they settled the Port of Sir Francis Drake, where I wooded and watered, in my preceding voyage. But it is probable that Captain Vancouver, whose voyages are now preparing for publication, vill give a more particular account of this fettlement.

D 2

If

If fuch an enterprize has not commenced, the period, however, cannot be diftant, when a commercial fearch after furs, feals and whales, will lead adventurers to traverse the Coasts of Terra del Fuego and Patagonia, for them. The whales and seals are grown fly, and become searce in other parts where they have been hitherto taken, so that new haunts must be resorted to, in order to keep up the spirit of our fisheries; and those coasts will probably employ sifty or fixty sail of merchant ships, as they abound not only with black whales and seals, but the sea elephant, and the sea lion.

The Southernmost settlement of the Spaniards, known on the Western side, is Brewers, or English Harbour, in Latitude 44° 20′ South\*. To the South of it, is a great archipelago, and many deep inlets, which perhaps, are unknown to the Spaniards.

As from the circumstances already mentioned, I had given, up all search after Anna Pink Bay, I was, from the same cause, induced to relinquish my design of looking into Brewers Harbour, and did not make land again, till we were in the Latitude 38° 39′, when we saw the Isle Mocha.

In 40° South, we saw spermaceti whales, but did not take
May 1. any till the first of May, when we made the Isle, the sea being
then

<sup>\*</sup> This Harbour is named from Mr. Henry Brewer, who commanded a fquadron of Dutch fhips in 1642, belonging to the Dutch West-India Company on an expedition to the coust of Chili, who found in this port refreshments of every kind, and also secure and good anchorage.

then covered with them: but of fix which we killed, and of four feeured along fide, the weather proved fo bad, that we could only fave the bodies of two fish, and one head.

We beat to windward off Mocha for feveral days, during which time we faw a great number of whales, but killed no more than two, of which we faved one. Several of my people getting hurt in flinching them\*, and others breaking out in boils from the bad state of the weather, I was obliged to pursue my voyage; but, by ordering the sick two oranges every day each person, with a large glass of lime juice and water every morning, they soon recovered, as well as those also who were hurt in whaling.

! place Mocha Isle in Latitude 38° 24′, and Longitude 75° 00′. It is of an height to be seen at the distance of sisteen or sixteen leagues, in clear weather, and on approaching it, its summit appears rugged. It is about three or sour leagues in length, laying in a North and South direction by compass. The Northern part of the island descends gradually into a low, sandy point, or long tongue of land, on which is a rock or cross, that has the semblance of a sail. The South point, at the distance we were, appeared to end in a more abrupt manner, and there extends

<sup>\*</sup> This expression is used for taking off the fat from the fish.

extends from it, for a confiderable diffiance, a range of fmall rugged rocks, some of them on a level with the water; while others rose boldly from it, so that it was a matter of some doubt with me, whether they composed an actual part of the island. Breakers also run off from it a great way to the Westward, at least three leagues. There is a bare, white spot on one part of the island, having the appearance, at an offing, of eight or nine miles, as if not belonging to it. From the great number of seals, which I saw off this Island, I should suppose that it must abound with them. The main land of Chili, within the

The only account I have been able to obtain of this Island is from Mr. Waser's voyage, who was there, with Capt. Davis, in the year 1686, at which time, they lay there during the space of eight days. He relates, that they wooded, watered and stored themselves with fresh provisions, particularly the guanaco\*. In short, he gives a very interesting account of the necessaries.

ifle, is of a moderate height, and as it appeared to me, about

fix or feven leagues diftant.

Extract from Mr. WAFER.

call

<sup>\*</sup> The ifland afforded both water and fresh provision for our men. The land is very low and flat, and upon the sea coast sandy; but the middle ground is good mould, and produces maize, wheat and barley, with variety of fruits, &c. Here were several houses, belonging to the Spanish Indians, which were very well stored with dunghill sowl. They have here also several horses: but that which is most worthy of note, is a fort of sheep they have, which the inhabitants

necessaries which they procured. He says the land is low and flat; but he must certainly speak only of the East side, or North and South points: If whales are as plentiful in the offing in the sine season, as at the time when I was there,

. .

cail Cornera de Terra. This creature is about four feet and an half high at the back, and a very flately beaft. These theep are so tame, that we frequently used to bridle one of them, upon whose back two of the luffiest men would ride at once round the itland, to drive the reft to the fold. His ordinary pace is either an limble or a good hand-gallop; nor does he care for going any other pace, during the time his rider is upon his back. His mouth is like that of a hare; and the hair-lip above opens as well as the main-lips, when he bites the grafs, which he does very near. His head is much like an antelope, but they had no horns when we were there; yet we found very large horns, much twifted, in the form of a finail-shell, which we supposed they had shed; there laid many of them scattered upon the fandy bays. His ears refemble those of an ass, his neck finall, and refembling a camels. He carries his head bending, and very stately, like a fwan; is full chefted like a horfe, and has his loins much like a well fhaped greyhound. His buttocks refemble those of a rull grown deer, and he has much such a tail. He is cloven-footed like a sheep, but, on the inside of each foot has a large claw, bigger than ones finger, but sharp, and resembling those of an eagle. These claws fland about two inches above the division of the hoof; and they serve him in climbing rocks, holding fast, by whatever they bear against. His flesh eats as like mutton as can be: he bears wool of twelve or fourteen inches long upon the belly; but it is shorter on the back, shaggy, and a little inclining to a curl. It is an innocent and very ferviceable beaft, fit for any drudgery. Of these we killed fortythree; out of the maw of one of which I took thirteen Bezoar stones, of which fome were ragged, and of feveral forms; fome long, refembling coral; fome round, and fome oval; but all green when taken out of the maw: yet by long. keeping they turned of an afh colour.

it is an excellent whaling ground; and the Isle itself very convenient for the purposes of refreshment. For although Mr. Waser, on his return, found that the Spaniards had destroyed all the produce of the Island, of which they could possess themselves, to prevent its affording relief to the Buccaneers; so long a period has since elapsed, that it is no wild con-

jecture to suppose, it may now have regained its former

plenty.

We kept the land of Chili in fight, from the mast-head or deck, until we reached the Latitude of 26° 20'; in which parallel, the Islands of Saint Felix and Saint Ambrose, were fupposed to lie, but at the distance of one hundred and fifty leagues from the main. When I first sitted out, my intention was to visit the Isles Juan Fernandes, and Masa Fuero: but, before I left England, Europe was in fuch an unfettled state, as to induce me to confider a rupture between Great Britain and Spain, as no improbable event, when the cruizers, of the latter nation, would certainly be stationed off these islands: befides, I had every reason to believe, that, at the Saint Felix and Saint Ambrofe Isles, I should find refreshments equal to, those which Masa Fuero is known to afford. Besides, having learned, at Rio Janeiro, that Lieutenant Moss, of the royal navy, whose nautical abilities are known and approved, had been lately fealing at Mafa Fuero, and taken great pains to ascertain their situation, I conceived it unnecessary, for me to go there fc. that purpose only.

All

All the way to the Latitude of Saint Felix and Saint Ambrose, and also running down the Longitude to those isles, we never faw a fingle spermaceti whale, except a flinched one, the day before we quitted fight of the main; but there were a great number of feals along the whole coaft.

On the twentieth day of May, at day-light, we faw one of the May 20. Isles of Saint Felix and Saint Ambrose; and soon after the other. By four in the afternoon, we were within fix or feven miles of the Easternmost; when, accompanied by the whaling master, I made an attempt to land, as well as to find an anchoring ground. The ifle proved to be a rugged, perpendicular, barren rock, fixty or feventy fathoms in height; and, in its craggy breaks and shelvings, seals had found a resting place. There was, indeed, an appearance of verdure on its fummit, which induced me to conjecture, that it is, by fome means or other, fupplied with moifture. But night coming on, and it beginning to fniffle and rain, with the wind far to the North, and no place to shelter the boat, or where we could land, on the North side, we returned on board. It was a fqually night, with showers of rain; and, on the twenty-first, at day-light, as much wind blew from West North West, as would admit of double recfed top-fails, with very heavy showers, which continued the whole of the forenoon; fo that we were obliged to pass to the Southward of the Easternmost isle, which presents the same inhospitable aspect as that of the North side. At noon, the rain ceased, and the wind became variable with cloudy E

weather

weather and much fea. By fun-fet, we got well up with the Western isle, and being moon-light, I sent the chief mate, in one of the boats, to fish during the night, as well as to take foundings round the ifle for the best anchoring place; and in the morning to make an attempt to land. At noon, on the following day, he returned with plenty of fifh of the species of cod and bream, weighing from four to fix pounds each; and informed me he had taken foundings round the ifle, and that the only bay was on the South fide; but that he could not find any bottom except close to the shore, which was at eighteen fathoms depth and rocky: That he had also founded, on the North fide, round the ifle, to eight fathoms, within half a mile of the shore, and found a fandy bottom; but beyond that, could find no ground, at thirty fathoms; and, that the late gale had occafioned fo great a furf as to render it impossible to land. He added, that the island appeared to be covered with seals. I had by this time furrounded the ifle, with the ship, and frequently tried for foundings, but no bottom could be found, with one hundred and feventy fathoms of line, at the diftance of from four to fix miles from the shore.

The whaling mafter and fecond mate attempted to land in the evening, the fwell having confiderably abated; but they could not accomplish their defign. They fet out again, at four May 22. o'clock the next morning, twenty-second, with a similar defign;

and, having with great rifk and difficulty effected a landing, they traverfed the ifle, which produced nothing but a plant, refembling the common nettle, of a falt tafte and difagreeable odor. They could find no fresh water, and the soil was mere fand, from one to six inches deep on a solid rock, and washed into surrows, as it appeared, by heavy rains. No land-bird, quadruped, or even insect, except slies, were seen on the island; but great numbers of birds-nests, containing addled eggs: nor was there any kind of shell-sish. On the island, were the remains of seals and a quantity of decayed feal-skins, supposed to have been left there by Mr. Ellis, (who visited this place in the year 1791,) and probably, from the difficulty of taking them away.

Of the danger, of getting from this island, we had a very melancholy experience; as our people were upset several times, before they got from the surf, and one of our best seamen, was unfortunately killed, having his back broken, by the jollyboat falling, upon him.

The only landing place, is on a fandy beach on the North fide of the isle; and the tide ebbed on it, while they were on shore, between fix and seven feet, and the ebb and flood runs to the Northward and Eastward. At the time they landed, which was at fix in the morning, it was near

E 2

high

high water, and when they got off, at two o'clock, P.M., it was low water. Neither, of these isles is more, than five or six miles in circumference, and they are distant from each other sour leagues and an half. The Easternmost isle, appearing to be inaccessible, can never be of much use, except as a place for catching sish or taking seals: But the other isle, might be made to answer, as a place of rendezvous in war or peace. It contains a space, where tents might be pitched, and the sick accommodated, if the want of wood, water and vegetables, could by any means, be surmounted. As to the first, an hull or two, of a prize, would afford a sufficient supply; and as for the second, a still, might be provided, to distil salt-water; and a small quantity of soil, would be sufficient, to raise sallad herbs.

A whaler, indeed, never wants wood or water; of the latter, she has always a very large quantity; because, all her empty casks, which she carries out for oil, are filled with water, by way of ballast; and as it is to be hoped, that the fisheries will not be discontinued, she might always leave her surplus quantity here, by starting it into a tank. A few buts of earth, might also be brought, and several kinds of small herbs, be raised. Should this retreat be discovered, by the capture of any vessel, it is so situated, that a small force would be enabled to desend it against a large one. In the winter season, however, I cannot suppose, that any cruizer,

as the prevailing winds are Northerly and tempestuous, will attempt to anchor on a lee-shore; but, during the summer, when the winds are changeable, moderate and Southerly, I have no doubt, but ships might remain here in perfect security.

1793.

When South of the Western isle, the whole has the appearance of a double-headed shot; but the Eastern hummock is separated from it, by a very narrow reef, which divides it, as it were, into two isles; the lowest land, commencing from the reef, and joining the hummock to the West. There is also a remarkable small rock off the North West end, which, in most points of view, shews itself, like a ship under fail. These isles I place by observation corrected of Sun, Moon, Stars, and chronometer, between the Latitude of 26° 19', and  $26^\circ$  13'; and Longitude,  $79^\circ$  4', and  $79^\circ$  26' West.

CHAP.

## CHAPTER V.

ROUTE OF THE RATTLER FROM THE ISLES SAINT
FELIX AND SAINT AMBROSE, TO THE COAST
OF PERU.

MR. Dalrymple conjectures, that, to the West of the Isles Saint Felix and Saint Ambrose, there are others, of the same name, which were called Saint Felix and Ambrose Rocks. To ascertain the truth of this opinion, I ran as far to the Westward, as 84°, when seeing neither land, birds or seals, to justify a belief that any such isles existed near this situation, I hauled on a wind for the coast of Peru, intending to make it, in Latitude 17° South; but, the wind hanging to the Eastward, I did not get on the sishing ground, until I was in the Latitude of 15° 30°.

There was now so large an extent of coast, in every part of which, I might meet with those British ships, employed in spermaceti

fpermaceti whaling, to whom, I was inftructed, to communicate, the circumftances and fituation of Europe, when I quitted it, that I did not think it necessary to beat again to the Southward. I was indeed, persuaded, that the greatest body of fishermen was to the Northward; as they would find the best season there, and might then return with the Sun, without being liable to the uncertainty of getting sish to the Southward, in the winter season; from whence, if they were not successful, they would be obliged to proceed to the Northward, and thus have two winters to encounter.

June 2.

On the third of June, P. M. we were, within fix or feven leagues of the Isle Lobas or Seals, near the port of Pisco, where we saw great numbers of that animal, and we had even fallen in with them, as far as sifty or fixty leagues from the land. Mr. Fresier says, that this isle is only one league and an half from the main land; but to me, it appeared to be twice that distance. He also adds, that the channel, between it, and the main land, is dangerous; but that, to the Northward of the isles, there is a smooth slat bank of sand, which forms a creek, where the sea is so still, that a ship can anchor there, in eight sathoms water, and might careen in safety. This island is of a moderate height, but, from the best observations I could make, in hazy weather, its coast appeared to be altogether barren to the Westward. This place offers a good port for whalers, or in time

June 6.

time of war, for veffels of fmall force, to lay at, in order to watch an enemy; the land, being of sufficient height, to afford security and concealment.

I continued my route along the coast to the Northward, running under an easy fail, or standing off and on in the day, and laying to at night. I never distanced the land, more than fourteen or sisteen leagues, and was sometimes as near it, as two or three leagues. I cruized several days off Lima, at a small distance from the Isle Saint Lawrence, which forms the road of Callo\*. I kept near this situation, in hopes of meeting some vessel, which might afford me information, whether any English sishermen were in the road, and without any apprehension, of being known by the Spaniards, as the superior failing of my ship, always left it to my own option, to speak with whom I pleased.

On the fixth of June, at fun-fet, I faw the dangerous rocks and shoals of Ormigas, appearing like a fail, and laying nearly East and West of Isle Saint Lawrence. At noon our Latitude observed was 11° 48′, the Isle Saint Lawrence East, 80° North, and the rocks of Ormigas, North 28° West, at the distance of seven or eight miles. These rocks are very dangerous; the lostiest part being little higher than the hull of a small ship; and the sea breaks, for several leagues, around, and off, them. They are quite barren, and I observed with my glass, two crosses creected on them, which in a short time disappeared,

<sup>\*</sup> In 1624, the Dutch fortified themselves at this isle, when they were making Preparations to attack Lima.

peared. I concluded, therefore, that they were placed by fishermen, who are faid to refort here from Lima, as fignals, to engage in some kind of contraband trade: but I had taken the necessary precautions, at the outfit of my vessel, that no commodities should be put on board which could promote fuch a defign, being determined, to adhere strictly to the articles, entered into by the courts of Great-Britain and Spain, respecting vessels, voyaging round Cape Horn. I accordingly shewed no colours, and as I kept my course, the fishermen, I prefume, removed their fignals.

On the eleventh day of June, at noon, I had got up the June 11. main, as high as the Isles Lobas le Mar\*. I accordingly stood close in, within a mile or two of the shore, and then bore up for the ifle, which we foon made, and got well in with it before it was quite dark, and then brought to, with our head to the Southward.

This ifle, by my log, is fixteen leagues from the main, which, is a much greater distance, than is laid down, in most of the charts. My expectation was enlivened, in common with every one on board, by the opinion, that we should see some of our countrymen in the morning; and when we bore up at break

<sup>\*</sup> This ifle was formerly the refort of the Buccaneers, but there is no fresh water on it.

of day, a confiderable quantity of tar was feen floating on the furface of the water; a circumftance, which ftrengthened our hope, that we should find a vessel resitting there.

I had some intention of anchoring here myself, and having hove to, off the South West part of the isle, I sent the chief mate to sound for a dangerous rock under water, over which, the seas seldom or never breaks. It lays somewhere, in the middle of the roads, and several whalers had struck on it; but I had not been able to procure the bearings of it. There was but little wind throughout the day, and the ship set considerably to the Northward and Westward, which opened the bay to us, when we were greatly disappointed, at not perceiving any ship at anchor in it. However, before the boat returned in the evening, we saw a sail standing down on us, and it being hazy, as it generally is on this coast, the boat had at one time mistaken her for the Rattler.

The chief mate returned on board by feven in the evening, and informed me, that he had not been able to discover the rock, or to eatch any thing but one turtle; but from the fresh carcasses of seals which he had seen, he very reasonably supposed, that a vessel could not have left the island more than sour or sive days.

The fail, already mentioned, kept standing towards us, and, as night advanced, fliewed a light; at eight, being within a couple of miles of us, the whaling-mafter fet out to board her, but, discovering on a near approach, that she was a Spanish vessel, he thought it right to return; I hauled on a wind for the night, as did the Spaniard, with a view of continuing together till morning; but the thick weather, which was not dispersed on the return of day, prevented us from feeing each other again; nor did we perceive the land till ten A. M. when we found ourselves set, during the night, within a few leagues of the Isles of Lobas le Terra, which, in certain positions, bear such a resemblance to each other, that it was difficult to diffinguish any difference between them: while, from the uncertainty of the currents on this coast, it might have been as naturally conjectured, that the current had fet us as much one way as the other. As I had no inducement to beat back again nor any probability of accomplishing it, without taking a great offing, I continued on my course, but never failed to confult with the whaling-mafter, before I shifted my ground.

The Isle Lobas le Mar, is divided into two parts, by a small channel, which will only admit the passage of boats, and where the tide is very rapid.

F 2

The

The Isle Lobas le Terra, appears, towards the Eastern point, to be much broken into small hillocks, while the land, or main near it, is low and visible, only on a near approach.

During the short time I remained off these isles, the weather was so hazy, as to prevent my making any accurate observations concerning them.

- June 16. On the fixteenth of June, I reached Cape Blanco, the South Cape of the Gulf of Guiaquil, which is level land, of a moderate height, and, by feveral observations taken off it, I make it in Latitude 4? 8' South, and Longitude 82° 20' West. Off this cape, there is a strong, westerly current, making out of the Gulf of Guiaquil; and afterwards, in crossing the gulf, I was in twenty-four hours, set forty miles to the Westward.
  - On the nineteenth, I faw Point Saint Helena and Isle
    Plata, where Admiral Sir Francis Drake divided his plunder.
    By feveral observations taken off the isle, I place it in
    Latitude 1° 16' South, and Longitude 82° 42' West; and
    Point Saint Helena in Latitude 2° 0' South, and Longitude
    82° 20' West.

The

The winds had now began to Western on me, and knowing it, to be an object of the board of Admiralty, that I should visit the Gallipagoes Isles, it became me to exert my best endeavours to do so, before I got further to the Northward; when, if the wind should Western more upon us, which it frequently does in this Latitude, I should not have been able to setch them.

On the same day I took my departure from Cape Saint-Helena for Gallipagoes Isles, for the reasons already mentioned; the wind westing on us; but, at thirty leagues distance from the coast, it returned to the South East quarter, and continued there, till we made the isles. On the second day, after we had left the coast, we fell in with a large slinched whale, which could not have been killed, more than three days. On the twenty-fourth, at four A. M., we made one of the Gallipagoe Isles, bearing West by North, six or seven leagues.

June 24.

In the course of our passage, we sell in frequently with streams of current, at least a mile in breadth, and of which there was no apparent termination. They frequently, changed the ship's course, against her helm, half the compass, although running, at the rate of three miles and an half an hour. I

never

never experienced a fimilar current, but on the coast of Norway. The froth, and boil, of these streams, appear, at a very finall diftance, like heavy breakers; we founded in feveral of them, and found no bottom with two hundred fathoms of line. I also tried the rate, and course of the stream, which was, South West by West, two miles and an half an hour. These treams are very partial, and we avoided them, was we'it was in our power. Birds, fish, turtles, feals, fun-the than other marine animals kept constantly on the edge of them, and they were often seen, to contain large beds of cream-coloured blubber, of the fame kind as those of a red hue, which are observable on the coast of Peru. The only feals, we faw, were in herds fishing, or in their passage, between the Gallipagoes, and the main. I do not affirm it as a fact, but as we faw no feals in my route back, and as the few, we killed there, were with young, I am disposed to conjecture, that the herds of them, just mentioned, were on their passage to whelp.

CHAP.

## CHAPTER VI.

THE GALLIPAGOE ISLES.

AT day-break, 24th June, the land bore from W 107 South, to West 109 North by compass, having the appearance of two isses. It was my first design, to get round the Southernmost land, which was visible, and I accordingly housed on a wind, but was induced, to alter my intentions, from a mistaken opinion, that I was further South than it afterwards appeared. I was led into this error, from having a North East current, during the two preceding days, setting at the rate of from twenty to thirty miles in the twenty-sour hours. On rounding the North East point, which we passed at noon, the Latitude from observation was 40' South, the East point bearing South East; and South West point South, 35° West. The soundings were ninety sathoms, and the distance, from the nearest land, eight or nine miles. The land,

1793. June 24.

towards the East, was covered with small trees or bushes without leaves, and very few spots of verdure were visible to us; a few feals were feen on the shore. The land rifes at fhort intervening distances in small hills or hillocks, of very fingular forms, which, when observed through a glass, and at no great diftance from the shore, have the appearance of habitations, while the prickly pear-trees, and the torch thiftles, look like their owners, flanding around them. In other parts, the hills rife fo fudden on the low land, that, having a small offing, they appear to be so many separate islands. About four miles off the North East end, there is a fmall islet, which is connected by a reef with the main isle: it is covered with feals, and the breakers reach fome distance from the shore. The highest land, at this part of the isle, is of a very moderate height, descending gradually to the shore, which consists, alternately of rocks, and fand: some, of the rocky parts, being much infulated, they form winding inlets, of two or three miles in depth, and from one to two cables in breadth.

At the distance of two or three miles, to the Westward of the islet, I hove to, and sent the chief mate on shore to sound and land. At eight, P.M. he returned with green turtle and tortoises, turtle doves and guanas; but they saw no esculent vegetable,

vegetable, nor found any water that was sufficiently palatable to drink. He run four miles along the coast, at three quarters of a mile from the shore, without getting any soundings; at that length, found bottom at ten fathoms. This was near the distance we had fallen to leeward, from the time the boat had left us. I had sounded, several times, with the deep sea lead, at sour or five miles from shore, and got no bottom, with one hundred and sifty fathoms of line. We stood off and on during the night, the wind being between the South and South East. At break of day, we discovered, that the current had taken a different direction, and had set us considerably to the Northward and Westward, and we could not setch our situation of the preceding night. At noon, we were by observation, in latitude 37' South.

I now thought it prudent to come to an anchor, in order to refresh the people, and to determine the situation of the isle. As we drew in with the shore, I kept the deep sea lead going, and at the distance, of about five or six miles, we obtained soundings, from thirty-eight, to thirty-six sathoms, which continued to diminish, till we were within a mile of the shore, when we got into nineteen sathoms water, sine sand bottom, and near the center of the isle; in which depth we came to anchor.

G

The

1793.

The land forms a kind of bay, the extremes of which bore, from South 43° West, an high bluff; to East 34° North, a low point; there is a distant high rock, off the South West point, West 33° South, which lays off the East part of a deep commodious bay. South by East of us, was a small bay, formed by two rocky points; in the East part of which, was one of those small creeks, already mentioned. I founded round the ship with two boats, as well as between us, and the shore: here we found a good bottom, the foundings increasing or decreasing, as we distanced or neared the land.

Two boats now landed abreast of the ship, and the crews dividing, took the separate courses of East and West, in search of water and vegetables: a third boat I sent off to the large bay, which is distinguished by the high rock, on a similar pursuit, but they all returned in the evening, without having attained the objects of their search. The boat from the West, had sound an uncommon kind of sand; we supposed it, from its weight, to contain some kind of ore, and which we afterwards found, to be small topazes.

This ifle is of a moderate height, the highest parts being to the Westward. All the North side descends gradually to the sea, forming low points. Many parts are well wooded, but as it was winter, there was no appearance of verdure,

but

but from the evergreen trees and plants, fuch as the box and the prickly pear, with the torch thiftle, and the mangrove. The middle of the ifle is low land, and at a very finall distance has the appearance of being divided into two parts, particularly on the South fide. On the Western part of the bay, in which we anchored, the land is barren and rocky; in fome parts, it has the appearance of being covered with cinders; and in others, with a kind of iron clinker, in flakes of feveral feet in circumference, and from one to three inches thick: in passing over them, they found like plates of iron: the earth is also frequently rent in cracks, that run irregularly from East to West, and are many fathoms deep: there were also large caves, and on the tops of every hill, which we afcended, was the mouth of a pit, whose depth must be immense, from the length of time, during which, a ftone, that was thrown into it, was heard. Many of the cavities on the fides of the hills, as well as on the level ground, contained water, but of fuch a brackish taste, as to render it unsit to be drank. In most of them, there were confiderable flocks of teals, which were by no means fly, and were eafily caught: they are of the fame kind as those known in England.

This ifland contains no great number, or variety, of land birds, and those I saw, were not remarkable for their G 2 novelty

fize.

novelty or beauty: they were the fly-catcher and creeper, like those of New Zealand; a bird, resembling the small mocking bird, of the fame ifland; a black hawk, fomewhat larger than our sparrow hawks, and a bird of the fize and shape of our black-bird. Ringdoves, of a dusky plumage, were feen in the greatest number: they seldom approached the sea till sun-set, when they took their slight to the Westward, and at sun-rise returned to the Eastward; so that if there is any water on the ifle, I should suppose it would be found in that part. Besides, it is the highest land, and a fmall quantity of water, lodged in the hollow of a rock, would fupply these birds for a considerable time. My fecond vifit, to these isles confirmed, my supposition, as fmall oozings, were then found, at the foot of two or three hills, which may be occasioned by pools of rain water collected on the tops of them, as is frequently feen on the North West coast of America. An officer and party, whom I sent to travel inland, faw many fpots, which had very lately contained fresh water, and about which, the land tortoises appeared to be pining in great numbers. Several of them, were

feen within land, as well as on the fea coast, which, if they had been in flesh, would have weighed three hundred weight, but were now scarcely one third of their sull

I was

I was very much perplexed, to form a fatisfactory conjecture, how the fmall birds, which appeared to remain in one fpot, fupported themselves without water; but the party on their return informed me, that, having exhausted all their water, and repofing beneath a prickly pear-tree, almost choaked with thirst, they observed an old bird in the act of fupplying three young ones with drink, by fqueezing the berry of a tree into their mouths. It was about the fize of a pea, and contained a watery juice, of an acid, but not unpleasant, taste. The bark of the tree, produces a considerable quantity of moisture, and, on being eaten, allays the thirst. In dry seasons, the land tortoise is seen to gnaw and fuck it. The leaf of this tree, is like that of the bay tree, the fruit grows like cherries, whilst the juice of the bark dies the flesh a deep purple, and emits a grateful odor: a quality in common with the greater part of the trees and plants in this island; though it is foon lost, when the branches are separated from the trunks, or stems. The leaves of these trees also absorb the copious dews, which fall during the night, but in larger quantities at the full and change of the moon; the birds then pierce them with their bills, for the moisture they retain, and which, I believe, they also procure from the various plants and ever-greens. But when the dews fail in the fummer feafon, thousands of these creatures perish; for, on our return hither, we found great numbers dead in their 1793.

their netts, and some of them almost fledged. It may, however, be remarked, that this curious instinctive mode, of finding a substitute for water, is not peculiar, to the birds of this island; as nature has provided them with a similar resource in the sountain tree, that flourishes on the Isle Ferro, one of the Canaries; and several other trees and canes, which, Churchill tells us in his voyages, are to be found, on the mountains of the Phillipine Islands.

There is no tree, in this ifland, which measures more than twelve inches in circumference, except the prickly pear, some of which were three feet in the girth, and fifty feet in height. The torch thistle, which was the next in height, contains a liquid in its heart, which the birds drank, when it was cut down. They sometimes, even extracted it from the young trees, by piercing the trunks with their bills.

We searched with great diligence for the mineral mountain, mentioned by Dampier, but were not so fortunate as to discover it; unless it be that, from which the heavy fand or small topazes were collected, and of which, I ordered a barrel to be filled, and brought it away.

The great rock, bearing from our anchoring place, South 43? West, makes the East point of a large bay, in which, I anchored,

anchored, at our return. The winds that prevailed, while I lay here, were from South, South East, to South, South West, always moderate weather, but the tide runs very strong, particularly the flood, which comes from the Eastward: so that we were never wind rode; the ebb returns the same way, but not so strong; it is high water here, at the sull and change of the moon, at half past three, and its rise twelve or thirteen feet. I place this isse between Latitude 45' South, and 1° 5' South, and Longitude 89° 24', and it bears from Cape St. Helena, West 5° North, by compass, one hundred and thirty-sive leagues. It lays in a North East and South West direction; and its greatest extent is thirteen leagues in length, and ten miles in breadth.

The various kinds of fea-birds, which I had feen on the Coast of Peru, we found here, but not in equal abundance. There were also flamingos, fea-pies, plovers, and fand-larks: The latter, were of the same kind, as those of New Zealand. No quadruped was seen on this island, and the greatest part of its inhabitants appeared to be of the reptile kind, as land tortoises, lizards, and spiders. We saw also dead snakes, which probably perished in the dry season. There were, besides, several species of insects, as ants, moths, and common slies, in great numbers; as well as grass-hoppers, and crickets.

-193.

On the fliore were fea guanas and turtles; the latter, were of that kind, which bears a variegated shell. The guanas are fmall, and of a footy black, which, if possible, heightens their native uglinefs \*. Indeed, fo difgufting is their appearance, that no one on board could be prevailed on, to take them as food. I found the turtles, however, far fuperior to any I had before tafted. Their food, as well as that of the land tortoife, confifts principally, of the bark and leaves of trees, particularly of the mangrove, which makes them very fat; though, in rainy feafons, when vegetation is more seneral, their food may be of a more promiseuous nature. The green turtles are extremely fat, and would produce a large quantity of oil. Their shell is also very beautiful; and if that should be an article of any value, a small vessel, might make a very profitable voyage, to this place. The land tortoife, was poor at this feafon, but made excellent broth. Their eggs are as large, and their shell as hard, as those of a goose, and form a perfect globe. Their nests, are thrown up in a circular form, and never contain more than three eggs, which are heated by the Sun,

ar

<sup>\*</sup> The sea guana is a non descript: it is less than the land guana and much aglier, they go to sea in herds, a fishing, and fun themselves, on the rocks, like seals, and may be called alligators, in miniature.

an hole, being so contrived, as to admit its rays through its daily course. The shell is perfectly smooth, and when highly polished, receives a beautiful and brilliant black.

We faw but few feals on the beach, either of the hairy or furry species. This circumstance, however, might be occasioned, by its not being the season for whelping; as those, which were killed by us, had some time to go with young; but a few hundreds of them, might at any time be collected without difficulty, and form, no inconsiderable addition, to the profits of a voyage.

Dampier mentions, that there is plenty of falt to be obtained here, at this feafon, but I could not find any; though that article does not appear to be abfolutely necessary; as the fkins will be more profitable, by drying and cleaning them, and then taking them to a China market; as I managed with the otter-fkins, which I collected in a former voyage.

The rocks are covered with crabs, and there are also a few small wilks and winkles. A large quantity of dead shells of various kinds, were washed upon the beach; all of which were familiar to me; among the rest, were the shells of large cray-fish, but we never caught my of them alive.

H

On

Inger fize, than any of the trees, that grow on the island: also bamboos and wild sugar canes, with a few small cocca nuts at full growth, though not larger than a pigeon's egg. We observed also, some burnt wood, but that might have drifted from the continent, been thrown over-board from a ship, or fired by lightening on the spot.

The deep-water fish, were of every kind, that is usually found, in the tropical Latitudes, except spermaceti whale, and of them we saw none, but sharks were in great abundance.

The dip of the needle I found here to be at 84°, and the variation of the compass 8° 10′. The thermometer was never higher than 73½, and in the morning, evening and night, it was below summer heat in England. I consider it as one of the most delightful climates under heaven, although situated, within a few miles of the Equator. The barometer generally stood at 29-8-4. The evening, night, and morning, were always clouded; and during the nights, there generally sell, as heavy dews, as off the main.

Every

Every one was charmed with the place; but, as all apprehentions of the feurvy or any other difease was at an end, and we had got a large provision of turtle on board, the anxiety of my people, to commence the fishery, in which, they all had a proportionate interest, began to shew itself; nor was I disposed to check their spirits, or delay their wishes; being well assured, that they would be overjoyed to return hither, at no very distant period, when I should have an opportunity to visit the rest of these islands.

Iune 28.

On the twenty-eighth of June we weighed anchor, and failed round the East point, with a view of beating a small distance to the Southward, in order to determine the particular isle, we had visited, according to the description of the Buccaneers and the Spanish map, but my endeavours were not successful. While we were at anchor, it was supposed, that we saw land in the North West, at the distance of sourteen or sisteen leagues; but this was by no means ascertained; though, according to Dampier, most of the isles ought to have been in sight of us, by allowing the difference of a few miles of Latitude between us and him.

On the first of July, we saw a small isle which I beat up July :. to; and, taking observations within a few miles of it, place

H g

it

it in Latitude 1? 24' South, and Longitude 89° 47' West. It bears, from the East point of the isle, before which we had anchored, South, distance five leagues, and lays in the direction of North, North West, and South, South East, and may be fourteen miles in extent. The side we saw, resembles the East point of the large isle, but is enlivened with an higher degree of verdure: we also saw a greater number of scals, off this, than off the other island. I do not hesitate to consider it, as the Southernmost and Easternmost of the Galapagoe Isles. In the accounts of Wood, Rogers and others, the Spaniards are said to be acquainted with an island in the Latitude of 1° 16' South, which has plenty of water on it. This may be true during a rainy season, or for some time after it; but I am not in the habit of giving an implicit saith to Spanish accounts.

As I could not trace these isses, by any accounts or maps in my possession, I named one Chatham Isle, and the other Hood's Island, after the Lords Chatham and Hood.

CHAP.

## CHAPTER VII.

PASSAGE FROM THE GALAPAGOE ISES, TO ISLE COCAS..

FROM the Southernmost Galapagoe Isle, we stood over again for the main, keeping between the Latitude of 2? South, and the Equator, and had a strong Easterly current constantly against us: but it was not so perceptible, as on our passage from the main, although we fell in with several beds of cream-coloured blubber: we did not, however, see so many small fish, birds, or seals; of the latter, we only saw two, and they were not at any considerable distance from either isle or main. Porpoises and black fish were continually around us, with a sew albecores and bonettas.

The winds were much the fame, as on my paffage to the Galapagoes, blowing fleadily from between the South and Eastward, after twenty-four hours fail from the ifles; and, and, when within the fame diffance from the main land, they inclined to the Westward: the weather was generally cloudy, and fometimes accompanied with an heavy, South West swell, and at the change and sull of the moon, with a drizzling rain.

July 10. On the tenth of July, P.M., we saw the Isle of Plata, bearing East North East, nine or ten leagues, and, on the following day, in the morning, we saw spermaceti whales, but did not get up with them until the afternoon, the Isle Plata bearing East by South, at the distance of sive or six leagues. One of them was struck, but the boat was accidentally stove to pieces, and we beat off for several days, but never got another view of them.

The Isle Plata\* had been a favourite place of refort to the Buccaneers, it being most conveniently situated to watch the Plata sleets to and from Lima; but all traders, either to or from the coast of Mexico, or between Panama and the coast of Peru, make the land a little to the Northward of it. If we may believe the Buccaneers, this island has plenty of water and turtle, and abounded with goats, till the Spaniards destroyed them. The watering and anchoring places are said to be on the Eastern side, in a small sandy bay, half a mile from the shore, in eighteen or twenty sathoms water.

Ιt

<sup>\*</sup> So named by the Spaniards, from Admiral Sir Francis Drake dividing his plunder at it.


It is of a moderate height, and of a verdant shaggy appearance, from the large bushes or low trees that cover it. Its length is from fix to seven miles; and the Western side is an entire cliff of an inaccessible appearance. A sew small islets appear off the South end of it.

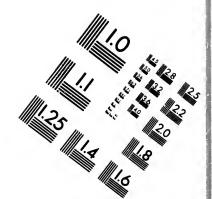
1793.

In a war with Spain this island would form an excellent station, as well as a place to look out and accommodate the sick, as it lies four leagues from the nearest main land, which is Cape Lorenzo. A ship getting in there, when it was dark, would not be discovered, if her fails were handed, the land being much higher than her mast head; unless the people on board betrayed her situation by some act of indiscretion, as making too much fire, the smoke of which might discover them. It is true that a vessel might escape by keeping an offing; but in so fine a climate as this, the long boats might form a chain to the Galapagoes, which is as far West as any ships are known to pass.

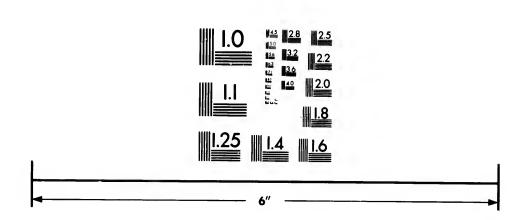
We continued a very affiduous fearch up the coast for whales, carrying an easy sail by day, and laying too at night, with an hourly expectation that we should fall in with them; but no whales shewed themselves, except some of the humpbacked species.

On






## IMAGE EVALUATION TEST TARGET (MT-3)



Photographic Sciences Corporation

23 WEST MAIN STREET WEBSTER, N.Y. 14580 (716) 872-4503

OTHER THE STATE OF THE STATE OF



1793. July 16. On the fixteenth, at noon, off Cape Passado, the land being invisible from the hazy weather, we were, by observation, in fifty-seven miles South. On the same day, we gave chace to, and came up with, a Spanish show, from Acapulco to Lima, from whom we procured some fresh beef, and two cocks; for which we returned a few bottles of wine and porter, with some sweet-meats, the master being sick.

18.

On the eighteenth, the weather became clouded and threatening, and I was every hour expecting to fall in with the heavy rains, which happen on the coast of Mexico, from November to July. The air also became hot and sultry, and we had frequent showers of rain. The thermometer now rose to 80°, and we may be said to have selt, at every pore, that we had left the most delightful climate in the world, to encounter the parching airs of the torrid zone \*. The seals and birds, which are inhabitants of the frigid zone, but which I have seen as far South, as 70°, appearing to be delighted on the coast of Peru, as if instinct had forbidden them to venture no farther, now left us.

At this time it became necessary to determine, what route we should take, whether we should return to the Southward, or proceed to the Northward; but, as the whaling

<sup>\*</sup> On the coast of Peru it never rains.

whaling mafter and mates were in favour of a Northern Latitude, it was foon refolved to take our departure from Cape Passado; which, from several observations, I place in Latitude ten miles South, and Longitude 82° West.

1793.

I now flood across the gulf, and, on the twentieth of July 20. July, fell in with the Isle Malpelo; I had no description of this place, and I was not induced from its name, which figuifies bald head, to expect any advantage from it. calculated its Latitude to be 4° 20' North, and its Longitude 80° 45' West, distant from Cape Passado eighty-six leagues. It is a barren, and high, perpendicular rock, which may be feen, in clear weather, at the diftance of twenty leagues. A fmall quantity of green moss, and a few dwarf bushes, which grow in its cracks or gullies, afford the only verdure that it possesses: It is surrounded with islets, and the whole may extend about nine or ten miles from North to South. The center, of this island, bears a resemblance, in several points of view, to the crown of an head; and its being barren, accounts naturally enough for the name, which the Spaniards, have bestowed upon it. Had I seen any seals off this place, I should have considered it as a good situation for them.

The

The Island of Malpelo, can be of no use, but as a place of rendezvous; it is surrounded, as it were, by a strong current, having much the appearance of breakers, which, setting into the gulf and being accompanied by light winds, with thick and hazy weather, I did not think it deserving of any further attention. We tried the current and sound it to set North East by East, by compass two miles and an half in the hour.

From the Island Malpelo, we firetched away, to the Westward for Isle Cocas, which we made on the twenty-sifth July 25. at midnight. The whole of the passage thither, we had threatening, squally and showery weather, with incossant and heavy rain, and, at intervals, thunder and lightning: we had a short, irregular head sea, with winds from South, South West, to West South West. Porpoises accompanied us in great numbers; and as we approached the Isle Cocas, there appeared large slights of boobies, egg-birds, and man of war hawks. We also saw a fin-back whale, and two grampuses, with innumerable bonettas, dolphins, and albecores.

At break of day, the weather was thick and rainy; and, though the land was covered by the fog, we dif-

cerned feveral islands that lay around it. When we had got within four or five miles of the North East end, I fent a boat away with the chief mate, to fearch for an anchoring place; though, at times, I could not fee the jib-boom end, fo thick and frequent were the showers. At noon, the boat returned, having been in a bay near the North end of the ifle, which was finall, and open to the North East, with great depth of water, within three quarters of a mile of the shore. As this description did not answer to that of Mr. Wafer's bay, I flood in to examine it, as I could not have ventured to anchor in deep water, with a crippled windlass that occupied two hours, in a ftart calm, to heave in nineteen fathoms of cable: besides, the tide, which I found afterwards fetting on both points of the bay, was fo ftrong, that if the boats had not been very ready, the ship must have gone on shore; and, if in fuch a fituation, there had been an anchor to heave up, it must have been cut away. I therefore ordered the boats to examine more to the Westward, and they accordingly difcovered Mr. Water's harbour \*. The land of this

Extract from Mr. WAFER's Voyage, who was at Anchor in this Bay, in 1685.

I 2

<sup>\*</sup> Some or other of our men went on shore every day; and, one day among the reft, being minded to make themselves very merry, they went on shore, and cut down a great many cocoa trees, from which they gathered the fruit, and drew

this island is high, but that, on the West side, is the highest and presents itself in the form of a round hill. The Eastern side appears to be much broken, the land sloping in most parts, abruptly to the sea, but in others, presenting bold and perpendicular cliss. There are also many surrounding islets whose tops are generally covered with trees; but the soil nevertheless is shallow, and the lower part is, as if it were a ring of white barren rock, down to the surface of the sea.

The main island does not appear to possess a spot, where trees can grow, that is not covered with them, or some kind of bushy plant, which when blended with the barreness of intervening rocks, produces a picturesque effect; while the streams, that pour down from their various sountains to the sea, greatly heighten the beauty of the scene. It is Otahcite on a small scale, but without the advantage of its climate, or the hospitality of its inhabitants.

Here

about twenty gallons of the milk: then they all fat down, and drank healths to the King, Queen, &c. They drank an excessive quantity, yet it did not end in drankenness; but, however, that fort of liquor had so chilled and benumbed their nerves, that they could neither go nor stand: nor could they return on board the ship, without the help of those, who had not been partakers in the frolic; nor did they recover it under sour or sive days time.

Here are two anchoring places at this island; one, a small bay, near the North point of the isle; but the anchorage is in deep water, within three-quarters of a mile of the shore, from whence the bottom deepens almost immediately, to no foundings at fixty fathoms. It is also entirely open to the Northerly wind; but as Captain Vancouver anchored here after I left it, a more exact description may be expected from the promised publication of his voyage. I found the prevailing wind to be to the Southward and Westward; but, it often varied; and I had it frequently blowing ftrong from North East and North. The other bay, or harbour, is three miles to the Westward and Southward of the North point, and is eafily known by a fmall rugged, barren rock, about the fize of a large boat, bearing West of the body of the bay, about five or fix miles: The bay also lies East and West; its greatest depth is not two miles, nor is it one in breadth: but I would not venture into it, in a veffel of more than two hundred tons. Its anchorage is from feven to fifty fathoms, and is nearly sheltered from all winds; this bay is also preferable to the one at the North point, because the shore of the first is steep; while that of the latter, consists of a beautiful valley and fandy beach,

beach, where cocoa trees appear in greater numbers, than I have feen in any other place. There is also a rivulet of water eighteen or twenty feet in breadth, which is supplied from a bason, one mile distant within land, in which our crew, to avoid the fharks, went and bathed. Although this bay is fo fmall, it is very convenient, and as fecure, as the anchoring places generally are, which are not entirely sheltered. Its principal inconvenience arises from the constant rains; as out of the four days we were beating off it, it rained during three of them, in the offing, and fometimes with heavy ftorms of lightning and thunder. Those, who were on thore, experienced an equal continuance of the wet weather; and fo thick was the rain, that, for eight hours together, we have not been able to fee twice the length of the ship: but this may not be the cafe at all feafons. The wollen clothes of those who went on fhore, which, had been predicularly moift from perspiration, and were hung on the bushes to dry, were foon fly-blown, in the different parts that had stuck nearest to the body, and covered with maggots. Should a veffel touch here to recover her fick, or to water, or to wait any time, fire would remove theflies; and, as no tent would be fufficient to keep out the water, I would recommend the crection of an house, wood being in great plenty, and at hand, with cocoa tree leaves in abundance, to thatch it. I faw no plant, bufh

bush, or tree, but such as are quite samiliar to my eye; they chiefly consisted of the mangrove, the cocoa nut, and cotton tree.

Fish were in great abundance, but would not take the bait, which we attributed to the great number of sharks off this island. Some of them followed the boat until the water left them almost dry: those we caught, were full of fquid and cray-fish, as were the porpoises which we struck. These were innumerable, and we took them, whenever we pleafed. Eels are plenty, and very large: we caught feveral of them among the rocks, as well as fome toad fish. Shell-fish, were scarce, though we collected very large limpets, of a new kind, and a few dead conches. The latter were feen in great numbers on the beach, and mostly inhabited by the Diogenes erab. Common land crabs were in great plenty, and fea-birds of every kind, common to tropical Latitudes, in the Atlantic, were in great abundance here; particularly the Saint Helena pigeon, and white-headed noddy. They all perched on trees, like land-birds; and, at a fmall distance, gave the tree on which they fat, the appearance of being covered with white bloffoms. Of the land-birds, we faw fome, forme, which refembled the thrush and blackbird, in shape, colour, and size, with a few herons and a variety of smaller birds.

The tide must be an object of particular attention, in anchoring at, or failing from, this place: it cbbs and slows from fixteen to eighteen feet, perpendicular, and, from the observations made by myself and the officers in the boats. it flows seven, and ebbs sive hours; the ebb setting to the Eastward, and the flood to the Westward: but the flood runs not near so strong, as the ebb, which runs at the rate of sour or sive knots an hour. The time of weighing and anchoring must also be attended to, as both sets are right on the points of the bay; and, if its rise and falls are regular, it will be high water at full and change, at four, A. M.

The rats, which are numerous, in this island, exactly resemble the common rat in England, and were, probably, left here by the Buccaneers. As we found their nests in the top of most of the trees which we cut down. I am disposed to conjecture, that this is a very humid spot, at all times and seasons.

I was

I was much disappointed, at not being able to procure turtles; for we saw but two, and they escaped us. That there should be so sew turtles here, must be owing to the great number of sharks that insest the coast, or the chilling rains, which destroy the eggs, when laid on the shore, which, in itself, is very savourable to their becoming productive. There is as sine and soft a beach, as I ever saw, and there are sew vessels, but might lay a-ground on it, and repair and clean their bottoms. Whoever may, hereafter, wish to anchor in this bay, will do well, to come round the South and West points of the isle, and hug the South point of the bay, close on board, and when in the bay, to moor head and stern.

We were much wearied, during the four days, we passed off this island, and prepared to quit it. We therefore took on board, two thousand cocoa nuts; and, in return, left on shore, in the North bay, a boar, and sow, with a male and semale goat. In the other bay, we sowed garden seeds, of every kind, for the benefit and comfort of those who might come after us. I also lest a bottle tied to a tree, containing a letter. Over it, I ordered a board, with a suitable inscription, which Captain Vancouver thought proper to remove, when he anchored at this isse, some time after me. The letter gave only an

1793.

account of my arrival and departure. Having made the necessary arrangements, we set sail for the Northward.

Isle Cocas lays in a North East and South West direction; its greatest length does not exceed twelve miles, nor breadth four miles.

It may be proper to remark, in this place, that, in all parts of the East Indies, a vinegar is made of the milk of the cocoa nut, equal to our strong white wine vinegar. I am unacquainted with the particular process, but am disposed to think it at once short and simple. The old cocoa nut left in water for two hours, and then strained, produces a liquid, in colour and taste, little inserior, if not equal, to skim milk, which removed all scorbutic complaints from among the crew, and preserved them in health, for many months.

## CHAPTER VIII.

ROUTE FROM ISLE COCAS, TO THE COAST OF MEXICO;
AND FROM THENCE, TO THE ISLES SOCORO,
SANTO BERTO AND ROCKA PARTIDO.

THE Isle Cocas, was the farthest point to the Northward, to which it was recommended to me, by the Board of Admiralty, to extend my researches; but an anxiety and emulation to ascertain every part, and describe the whole surface of the seas, where the fishery could be extended, would have enlarged the circle of my voyage, if my stock of provisions and stores had been sufficient for such a design: I was therefore obliged to check my intentions, having, for the reasons above-mentioned, time only to examine as far as 24° o' North, on the coast and guls of California, down the coast of Mexico to Isles Socoro, Santo Berto and Rocka Partido, and off the North West point of the gulf of Panama.

-/95

K 2

This

This was an undertaking that few, who had fuffered as I had done, from the yeliow fever, in the prisons of New Spain, as well as from all the horrors of a rainy season on that coast, would have encountered; but I was persuaded, within myself, that there must be plenty of spermaceti whales on this coast; and it was very evident, that if successful in killing them in the rainy season, it must be much more easily done in the dry season. At all events, I was determined to make the experiment.

On leaving the Isle Cocas, we stood away to the Westward and Northward, in the hope of, avoiding the rain in some degree, by keeping at a small distance from the land.

August 1. On the first of August we were in Latitude by observation 9° 2', and Longitude corrected 90° 0' West. We bettered our weather greatly; but the heat was almost intolerable; the thermometer standing at 86°, and the barometer at 29-7-8; the wind now began to vary to the Eastward.

3. On the third of August our Latitude was 9? 30' and Longitude corrected 89? 44'. The bad weather returned and continued with frequent tornados and heavy rain.

On the seventh of August, we saw the samous burning August 7. mountain of Guata-mala. From that time, to our croffing the gulf of Tecoantepeak, and reaching point Angels in Latitude 16° and Longitude 100°, there was, for nine days, little or no ceffation of calms, and the change that followed was a feries of tornados, torrents of rain and tremendous thunder and lightning, more violent than any I ever heard or faw on the coast of Guinea, or off the capes of Virginia in North America. If there was any difference, in the fervid feverity of the feafon, during the twenty-four hours, it was in favor of the day; for in the night the lightning and thunder were most violent. From fun-fet till fun-rise, the heavens were one entire flame, which was heightened, by the frequent explosions of the burning mountains. This awful and alarming state. of the weather, was accompanied with an almost insufferable heat, and a suffocating, sulphureous air. From the light airs, calms and variable currents, we had little hopes to flift our fituation. Thus furrounded, as we were, with these oppressive circumstances, and divided only by a few leagues across the main, from the bay of Honduras, it was impossible to suppress an occasional with that we were there. A traveller that had visited Peru or its coafts, (where the dews of bounteous Heaven supply every call of rain, and where thunder and lightning are feldom or

neves

never known, and nature rests in perfect tranquility), would 1793. when here, naturally remark, that Providence had bleffed the coasts of Peru, by exempting that country from all convulfions to be dreaded from the aerial elements, and doubly bestowed them as a curse on this; unless they are to be considered as a bleffing, to imprefs the untutored Indian inhabitanr, "by feeing God in clouds and hearing him in the winds", with a due idea of his Almighty power. It is also to be hoped, that a native and refident in Peru, feels, fometimes, ideas of gratitude and thankfulnes towards his maker, for his goodness. We founded frequently, in the gulf, at twelve or thirteen leagues distance from the shore, and found no bottom with one hundred and fifty fathoms of line: but when in Latitude 14º 57', and at ten or eleven leagues diffant, we got bottom, at one hundred and five fathoms, which was muddy.

August 19. On the ninetrenth of August, when two papps over point Angels, bore North East, and our Latitude was 16° 13' North, we saw a large body of spermaceti whales, and though the spirits of my people, were in some degree depressed, by reslecting on the immense body of water over which we had failed, the little success which we had hitherto experienced, and our being at least a seven months voyage from England, they were now elated, with all the eagerness of sanguine expectation. The boats accordingly gave chace, and soon came up with

with the whales, though they were running fast to the Southward, and appeared to be larger than any that had been seen by those in pursuit of them. There being light airs, and calms alternately, the ship followed but slowly: the fishers struck several whales, but were not so fortunate as to kill any of them.

The people in the boats, had now been away feven hours, and were fo far diftant, that the ships top-fails, to them, were in the horizon; the day also was far advanced, and pursuing the whales, in the direction they were running, would be still increasing their distance, without a flattering hope, of faving

the fish, if they killed them; feveral water-spouts were visible in the horizon, accompanied by distant thunder and lightning, with a threatning sky; all these circumstances combined, obliged them, for self-preservation, reluctantly to give up the chace, and by the time they reached the ship, from the vast quantity of water they had drank, and the excessive heat of the weather, (which was in no small degree increased by the fatigue undergone, and cisappointment occasioned by their fruitless exertions) the whole of my crew were seized with a severe sickness, and one of them was so cramped, that he

would certainly have expired, if he had not almost instantly, on his return, been immerged in warm water. Another broke out in a violent rash from head to foot, which, by his pluaging

in

in that state into the sea, was thrown into his head, and deprived him of his sight for several days; I was very apprehensive, that he would never recover it, but by placing him in warm water, frequently, in the course of the day, the rash returned to his thighs and legs, and by degrees, his sight was restored.

The hope of more favorable weather, and of better fuccess, in our commercial objects, induced me to remain cruising here fixteen days; during which period, we saw whales, three different times, and killed three of them. One was a small one, measuring 15 feet, which we hoisted on board, and of which I made a drawing; its heart was cooked in a sea-pye, and afforded an excellent meal. These whales were very poor, having scarce blubber enough, to float them on the surface of the water, and when slinched, their carcases sunk like a stone. They yielded altogether but sisteen barrels of oil.

The weather remained unpleafant, there being scarcely any interval for the better, for twenty hours, with a strong Southerly current of half a mile an hour. The whole crew had been, more or less, affected by the yellow sever, from which horrid disorder, I was, however, so fortunate, as to recover them, by adopting

adopting the method that I saw practised by the natives of Spanish America, when I was a prisoner among them. On the first symptoms appearing, the fore-part of the head was immediately shaved, and the temples, and pole, washed with vinegar and water. The whole body, was then immersed in warm water, to give a free course to perspiration; fome opening medicine was afterward administered, and every four hours, a dose of ten grains of James's powders. If the patient was thirsty, the drink was weak white wine and water, and a flice of bread to fatisfy an inclination to eat. An increasing appetite was gratified by a small quantity of foup, made from the mucilagenous parts of the turtle, with a little vinegar in it. I also gave the fick, sweetmeats and other articles from my private flock, whenever they expressed a distant wish for any, which I could fupply them with. By this mode of treatment, the whole crew improved in their health, except the carpenter, who, though a very flout, robust man, was, at one time, in such a state of delirium, and so much reduced, that I gave him over; but he at length recovered.

As the yellow fever feldom attacks any one twice, while he remains near the fame place, my apprehensions were now confined to the scurvy and other incidental disorders; 793

but

but they were fufficient to quicken my anxiety, to find a place for refreshment, whenever it might be wanted. For though my crew were at present in good health and spirits, I had learned by my former expeditions, that there is no circumstance which operates more favourably on the temper and disposition of sailors in long voyages, (whenever they are attacked with those diseases to which they are so subject and of course most frequently dread) than the certainty of a port or harbour to which they may be taken; experience having also taught them, that the smell of the shore and change of sea diet, in general, remove the greatest part of their complaints\*.

We brought plenty of cocoa nuts from Isles Cocos, and there was never wanting a fresh meal of turtle; for they were

<sup>\*</sup> I do not pretend to any other medical knowledge, but fuch as I may have acquired, by fome little reading on medical fubjects, and the attention I was obligated to pay to the difeases and complaints of seamen, in the various voyages I have made, as it frequently became a nice point to judge, whether a man neglected his duty from idleness or sickness. I also paid particular attention to the practice of the different Indian rations, when an opportunity was afforded me, and from the circumstance of having no surgeon on board, it became a duty in me, to make part of my study, such an important subject, as the health of my crew; and I was so fortunate as to succeed in the applications I used, as to restore health through means, which the suggestions of the moment only distated to me.

were in fuch numbers floating on the furface of the water, as to be taken whenever they were required. To this food, we may be faid to owe the prefervation of our healths, and the crew, in general, grew fat upon it.

Other voyagers have alledged, that living on turtle, causes the flux, feuryy and fever; I can first account for such a confequence, by its not being fufficiently boiled, or cooked in unclean utenfils; and, fecondly, every man who has experienced a long voyage, is well informed, that a fudden change of food, and particularly from an ordinary fea or falt diet, to an entirely fresh one, will produce the flux, sickness of stomach and other complaints. My method, to prevent fuch effects, was to allow the crew as much vinegar as they could use, and superintend myself the preparation of the feamen's meal. I used to taste the broth, in order to know if it was properly done, that it contained a fufficient quantity of pearl barley, and was duly feafoned by boiling with it falt beef or pork. I also ordered that the proportion of the falt meats cooked with the turtle, should be previously towed and freshened, and when the crew were tired of soup, I gave them flour to make their turtle-meat into pies, and, at other times, fat pork to chop up with it, and make faufages. But in most of their messes, I L 2 took

1793.

September. took care that so powerful an antiseptic, as sour crout, should not be forgotten.

For the reasons already mentioned, I determined to stretch off to the Westward, to search for Isle Socoro, Santo Berto, and Rocka Partida, but, although I thought it right to leave the coast for the present, I did not give up my opinion, that a whaling voyage might be made in the dry season, which would probably commence within less than two months; at the expiration of which time, I was determined to return. Nothing, indeed, would have deterred me from it, at present, if we had possessed sufficient wind to shift our situation, and keep the run of the fish, or clear weather, to ascertain the true Latitude and distance, from the land, at which, we fell in with them.

There were many ports near this, into which I wished to have entered, particularly the samous one of Guatalco, where Sir Francis Drake, got a bushel of money, out of one house, in 1579; and, in 1587, Sir Thomas Cavendish, possessed himself of great riches: but being naturally led to believe, that the above circumstances would not be forgot by the natives, and my ill treatment at Nootka, and St. Blas, being also fresh in my memory, I though it most prudent to give up, for the present, all ideas of going into any harbour on the Spanish coast.

On

On the ninth of September, in Latitude 17° 16', and 1793. Septemberg. Longitude 102° 32', we met with as irregular a swell as I ever faw, off Cape Horn, accompanied with very changeable weather, faint lightning round the compass, frequent showers of rain, and light variable winds, blowing North West by West, round the compass, to East South East, and continually shifting till the 17th of September, at midnight; when, in a heavy fquall of wind from the North West by West, there fell as great a torrent of rain, as I had feen, with tremendous thunder and lightning, which I concluded was the forerunner of the equinoctial gale: on the 17th at noon, our Latitude was 18° 27' North, Longitude, 109° o' West; thermometer 30?, barometer 29 6 4; at this time blowing a strong breeze, and unsettled weather, which, by the eighteenth, at noon, had increased to a perfect storm, from the West North West, with a very heavy sea, that we could flew little or no fail, till eight o'clock the fame evening; when the weather moderated, thunder, lightning, and rain ceased, and the wind settled in the Western quarter.

At day-break, on the twentieth, we saw the Island of Socoro: a number of those birds that generally follow the

the spermaceti whales, as well as others, of a different species, accompanied us. At five o'clock in the evening, when we were within feven or eight miles of the fhore, it being a moon-light night, I fer 's chief mate to fish, found for an anchoring place, and, if possible, to land, in order to discover what this island pro-We stood on and off during the whole night, and, at break of day, found that the current had fet us confiderably to the Southward and Westward. In the morning, we passed great quantities of pumice stone, and the fea was covered with small shrimps, the common food of the black whale. It being calm, or light winds all night, and the first part of the day, we did not get in with the fhore, till two o'clock in the afternoon. We founded within five miles of it, but found no bottom, with one hundred and fifty fathoms of line.

In the evening, the boat returned, when the mate informed me, that he had founded off the lee-fide of the ifle, and could not find a place of fafety for the ship to lay in, or a landing for the boat, except in a small cove, near the South point. They had caught a sufficient quantity of fish for all hands, consisting of a kind of cod, snapper, and silver-fish; and they might have taken more, but the sharks, which were very numerous, ran away with the hooks. On the island they

had gathered a large quantity of beans, known, I believe, by the name of the Spanish broom: they also brought with them a considerable number of prickly pears. As foon as it was light, I sent the boat, with cocoa nuts and garden seeds of every kind, which I caused to be sown in the small cove, at the South point, and stood with the ship off and on till they returned. In the afternoon, being within three or sour miles of the cove, we got bottom, at forty-eight sathoms, sine sand. I then sent a boat, to sound between us and the land, as well as to the Westward, when bottom was found at ten sathoms depth, at half a mile from the shore, to sitty sathoms, at three or sour miles distance.

By ten the next day, I had coasted the South and West parts of the isle, and sounded frequently, particularly in a small bay, at the North Vest, where we found good bottom, but it was exposed to the North West winds, which are represented to be the prevailing ones: though I found the winds, in general, Easterly. The unsettled weather we had lately experienced, was sufficient to prevent my anchoring at this season, although in with the isle, unless in a more securely sheltered bay, then I had as yet discovered.

₩c

793

We saw Isle Santo Berto from the West end of this 1793. ifle, bearing North 20° East. Having made Socoro and Santo Berto, by the Spanish manuscript chart, which I procured, while a prisoner at St. Blas, and got a fufficient store of beans and prickly pears; I streehed away to fearch for Rocka Partida and St. Thomas's, by the Two of the crew were affected with a fame chart. violent purging and vomiting, from eating too much of the fruits just mentioned. It lasted twenty-four hours, and, in the end, proved beneficial to them. Indeed, we were all in perfect health, except the fecond mate, who had a lameness and contraction in one of his kneess and had been in an viling state, ever since we left Rio Janciro.

Sept. 24. On the twenty-fourth, at nine, A. M. we faw Rocka Partida, on our weather bow, which had the appearance of a fail. By four o'clock, we worked up with it, and found it a dangerous barren rock, laying North, North West, and South, South East, by compass. Its greatest length, is sifty or sixty sathoms: and its breadth, about twenty-sive or thirty: both ends are sifteen or twenty sathoms in height. The North West end is forked; the South and East end, is like a ragged hay-cock. The two heights are separated by a ragged saddle, that rises about three or

four fathoms from the furface of the fea, and is nearly perpendicular. On founding all around, at a boats length, we had thirty-five fathoms; and, at half a mile distance, fifty fathoms; and then no bottom, with an hundred fathoms of line. It shews itself, on every bearing of the compass, from a small to a great distance, like a fail This rock is fituated in Latitude under a jury-mast. 198 4' 30", and Longitude, by observation of Sun and Moon, and chronometer, corrected, 111º 6' 30", bearing from the South West end of Isle Socoro, West 15° North, by compass; distant forty-eight miles: the variation, 7º East. I leave the further descriptions of Isles Socoro and Santo Berto, to my return and anchoring at the first mentioned isle, when I had a better opportunity, and more time to make remarks.

At Rocka Partida was a prodigious quantity of fish, but we caught only few, as the sharks destroyed our hooks and lines, and no one on board, but myself, had ever before seen them so ravenous. One of our men reaching over the gun-whale of the boat, a shark of eighteen or twenty seet in length, rose out of the water to seize his hand, a circumstance not uncommon at the Sandwich Isles, where I have seen a large shark take hold of an outrigger of a canoe, and endeavour to overset it. This was in some degree the case with our boat; a number of them continually seizing the steering oar, it became of no use, so that we were obliged to lay it in. The inhabitants of the rock were,

 $\mathbf{M}$ 

as many man-of-war hawks as could find a resting place, and a few seals.

Having found the Isles Socoro, Santo Berto, and Rocka Partida, by my manuscript chart, I had every reasonable expectation of seeing also the Isle St. Thomas, which was discovered by a Spaniard, Diego Hurtado, in the year 1533, and by him placed in Latitude 21° 30'; and it was visited afterwards by Gaeten Bestrad, in the year 1542, who places it tifteen miles more to the Northward, than Hurtado; and by all the information I had collected, it lay a small distance to the Westward and Northward of Socoro.

I shaped my course for the situation in which it was placed in my chart; but when I had run the distance, I did not perceive any thing like land, nor any signs of my being near it, except the birds and seals which we frequently saw. I did not, however, entertain the least doubt of its existence, but concluded that I had missed it by failing two much in a right line from Rocka Partida. The weather being too unsavourable for me to return to the coast of Mexico, I discontinued my search, for the present, after the Isle St. Thomas; and, from the quantity of whales frequenting the coast of California, as mentioned by Mr. Dalrymple, in his history of that country, as well as from the number seen by myself in my preceding voyage,

and the information I received from the Spaniards, while I I refided among them, I was determined to make a trial of fishing there, till the fair weather came on to the Southward; which might reasonably be expected to begin at Cape Corientes, the latter end of October, or beginning of November. In my route to the coast, I endeavoured to make Clipperton's Isle from the best accounts I possesse; but they differed so widely in Latitude, that I was at a loss where to look for it; and, as it was not in my design to come this way when I sailed from England, I had left behind me my manuscript chart of the seas, &c. laying North of Isle Socoro, with all the information I had received from the Spaniards concerning them.

From the twenty-ninth to the thirtieth, we beat to Sep. 29-30. the Northward, in fhort tacks, with the hope of deferying Clipperton's Isle; we saw frequently man-of-war hawks, and at times a few solitary seals. As we had some expectation of seeing land, every cloud that rose in the horizon was declared, by the seamen, to be the object in search: but as I could not be persuaded it was, I did not think proper to pursue the various momentary opinions which frequently were started,

On the fourth of October, in Latitude 23° 15', we October 4. made the coast of California. The winds from the time of our leaving Socoro, blew from North North East, to North North West, westing as we made the land of California, with very pleasant weather, but sometimes cloudy. On our passage we saw a sew turtles, with killers, porposites,

poifes, and black-fish: the latter were innumerable as we approached the land.

We cruized off this coast till the twelsth, seeing only the kind of fish already mentioned, with the addition of some fin-back and hump-back whales; fo that we had no inducement to remain there, after we had afcertained that the species of whale on this coast is of no value. Our cruizing ground was between the Latitudes 23° and 25°, and Longitude 112° and 113°, off a remarkable mountain near Cape St. Lazarus; to which I have given the fame name: I make it to be in Latitude 25° 15', and Longitude 1129 20'. To the South of it, is very low land, till within a few leagues of Cape St. Lucas, which makes the South point of California, when the land rifes to fuch an eminence, as to be feen at the distance of twenty leagues: but the Cape itself is of a very moderate height. Though the weather was fair and pleafant, it was fo hazy while we were on this low and dangerous coast, as to require a continual employment of the lead. We frequently got foundings with seventy fathoms of line at the distance of nine leagues from the shore.

> I am ready to confess, that I was deceived respecting the species of whale which I saw when I was

on the coast before; and at this time the hump-back whale was fo much larger than generally believed, and spouted in a manner so different from their usual mode of throwing up the water, that the most experienced fishermen I had on board believed them to be black whale, and purfued them as fuch; and I very much doubt whether that species of whale, which the Spaniards call the small whale, is any other than black fish. This opinion was confirmed by a whaler, with whom I fell in company fome time after. He had come down the coast of California, and boasted of the number of fpermaceti whales which he had feen. I was very much aftonished that, provided as he was for the purpose, he had not even attempted to kill one of them. But he foon fatisfied my doubts on the fubject: for being with me on board the Rattler, and feeing a shoal of black fish, he insisted that they were spermaceti whales. While I thus discovered his ignorance, I had reason to be satisfied with myfelf, in having been able to afcertain, from the deck of my ship, the difference between these two species of whale, but this I must acknowledge, that black fish, in their feeding and mode of spouting, resemble the spermaceti whale nearer than any other fish hitherto known.

On the twelfth at noon, Cape St. Lucas, the North Cape to the gulf of California, bore North twelve or thirteen leagues. I make this cape by the mean of a number of observations, of Sun, Moon, and Stars, in Latitude 22°, 45', and Longitude 110°. The sea, at this time, was almost covered with turtles, and other tropical sish. At four, A. M. we saw a large spermaceti whale, which we struck and got sast: but night coming on, the irons drew, and it was lost. We cruized between the Cape Corientes, the South cape of the gulf of California, and the northernmost of Maria Isles, till the seventh of November, and saw great numbers of spermaceti whales, some of them the largest we had ever seen, but we may be truly said to be unfortunate, as we only killed two of them.

Two of the crew, who complained of some scorbutic Nov. 1. symptoms, on the first of November, were now growing worse; and, as several others were apprehensive of being attacked by this terrible disorder, it became necessary for me to repair to some port, where a proper attention might be paid to the invalid part of my people.

Our cruizing was generally at the distance of from three to seven leagues to the Westward of the Isles Tres Marias, the largest of which has been said to have have a good road, and to afford various articles of refreshment: but the French navigator, Monsieur Sauvage le Muet, who visited these isles in this month, in the year 1741, mentions, that his crew grew worse while he remained there.

The healthy feafon, which was now only beginning at St. Blas, fituated in the mouth of the river St. Jago, at little more than twenty leagues from them, might not extend to those isles so early as November; and, in the bad feafon, at that place, it is not uncommon for fix or feven of the natives to die in the course of a day, out of the small number of five or fix hundred inhabitants. Befides, I could not help recurring, with many a melancholy thought, to the fate of my crew, in my former voyage, when we were captured by the Spaniards at Nootka, carried to St. Blas, and treated with the greatest inhumanity. I was determined, therefore, not to risk a second capture and imprisonment by the Spaniards, which would not have been improbable, if we had anchored at the Tres Marias: the launches from the royal dock at St. Blas, frequently visiting these isles, in order to get flax and lignum vitæ: nor have I the least doubt of their attempting it, if they

793.

they had found me there in so capital a ship as the Rattler, and in so defenceless a state as she then was, armed with only two three-pounders, and half a dozen old musquets \*.

The

\* As there have been various mifrepresentations of the real state and progress of the transactions between Don Martinez, commander of certain ships in the service of his most Catholic Majesty at Nootka Sound, and several trading vessels belonging to subjects of Great Britain, which threatened to produce a rupture between the two courts; and, as those misrepresentations may be hereaster repeated, I shall beg leave to give a fair and correct statement of those transactions, so far as I was unfortunately, involved in them: the rest of that unpleasant business is detailed at large, and accompanied by authentic documents, in the Appendix to the voyage of Captain Mears, published in London, 1790.

It is unneceffary upon this occasion, to have recourse to any circumstances in that unfortunate voyage, prior to the time when I appeared off Nootka, viz. the third day of July, 1789. At nine in the evening, when it was almost dark, we hailed a boat; and the persons in it defiring to come on board, their request was immediately granted. It proved to be a Spanish launch, with Don Estevan Martinez, commodore of some Spanish ships of war, then lying in Friendly Cover we were visited at the same time by another Spanish launch, and the boat of an American ship. I had no sooner received Don Martinez in my cabin, than he presented me a letter from Mr. Hudson, commander of the Princess Royal Sloop, which was under my orders. The commodore then informed me, that the vessels under his command were in great distress, from the want of provisions and other necessaries; and requested me, in a very urgent manner, to go into port, in order to afford him the necessary supplies. I hesitated, however, to comply with this demand, as I entertained very reasonable doubts, of the propriety of putting myself under the command of

The Tres Marias, or the islands, so named by the Spaniards, off which we had been cruizing, are four in number, if the Isle Saint John is included, which is not

two Spanish men of war. The Spaniard observing my unwillingness to comply with his request, affired me, on his word and honor, in the name of the King of Spain, whose fervant he was, and of the Viceroy of Mexico, whose nephew he declared himself to be, that, if I would go into port and relieve his wants, I should be at liberty to fail whenever I pleased. He also added, that his business at Nootka was for no other purpose, than merely to prevent the Rushians from settling on that part of the coast, and that it formed a leading principle of his instructions, as it was his private inclination, to pay all becoming respect and attention to every other nation. I am ready to acknowledge that the flory of his diffresses, and the letter of Mr. Hudton, which appeared to be deferving of credit, had very confiderable weight with me: befides, I was an officer in his Britannic Majesty's service; and might be, in some degree, influenced by a professional sympathy. I therefore suffered myself to be persuaded to enter the harbour; and, as it was a calm, to let the Spanish boats assist in towing the Argonaut into Friendly Cove; where we arrived by twelve at night and found an American ship ealled the Columbia, riding at anchor, commanded by Mr. Kendric, and a floop of the fame nation, called the Washington, commanded by Mr. Gray; with two Spanish ships of war, called the Princessa, and Den Carlos. The next morning, after I had ordered fome provisions and stores for the relief of Don Martinez to be got ready, I went to breakfast with him, in confequence of his invitation. After breakfast he accompanied me on board my ship, the Argonaut; I gave him a list of the articles I intended to fend him, with which he appeared highly pleafed. I then informed him it was my intention to go to sea in the course of the day: he replied, he would fend his launch to affift me out of the harbour,

more than fix miles diffant from the Northernmost. There are also many small rocks, whose heads just rise above the water. All these islands are covered with wood, and

lav

and that I might, on the return of the boat, fend him the promited fupply. The launch not coming fo early as I wished, I fent one of the mates for her, but instead of bringing me the boat, I received an order from Don Martinez, to come on board his ship and bring with me my papers. This order appeared strange, but I complied with it, and went on board the Princessa. On my coming into his cabin, he said he wished to see my papers: on my presenting them to him, he just glanced his eyes over them, and although he did not understand a wood of the language in which they were written, declared they were forged, and threw them dissainfully on the table, saying at the same time, I should not sail until he pleased. On my making some remonstrances at his breach of saith, and his forgetfulness of that word and honour which he had pledged to me, he arose in an apparent anger, and went out.

I now faw, but too late, the duplicity of this Spaniard, and was converting with the interpreter on the subject, when having my back towards the cabin door, I by chance cast my eyes on a looking-glass, and saw an armed party rushing in behind me. I instantly put my hand to my hanger, but before I had time to place myself in a posture of desence, a violent blow brought me to the ground. I was then ordered into the stocks, and closely confined; after which, they seized my ship and cargo, imprisoned my officers, and put my men in irons. They sent their boats likewise to sea and seized the sloop Princes's Royal, and brought her into port, for trading on the coast.

It may not be amiss to observe, that the Spaniards consider it contrary to Treaty, and are extremely jealous, if any European power trades in those seas, but this cannot justify Don Martinez, who, not content with securing me and my people, carried me from ship to ship, like a criminal,

lay between the Latitude of 21? 15' and 229 and Longitude 107° West. The center isle is the largest; the Northernmost, which is named Saint John, is low and tabling,

rove a halter to the yard-arm, and frequently threatened me with inflant death, by hanging me as a pirate. This treatment, at length, nearly cost me my life; and threw me into so violent a fever, that I was delirious for several days: After recovering, I was fent in my own ship prisoner to St. Blas a Spanish port in the Gulf of California. On my passage thither, I was confined in the Mate's-Cabin, (a place not fix feet square) for two and thirty days, with a feanty fupply of miferable provisions, and a short allowance of water. The British part of my ship's company, with two officers, were confined in the fail room with their feet in irons, and kept in a state too shocking to relate, and which decency forbids me to describe. In going into the harbour, the Spaniards ran the ship aground and damaged her bottom. On landing, few of my people had any change of clothes, for the Spaniards had broke open their chefts and plundered them; however, when under the care of the Governor of St. Blas, we were better treated, being permitted to walk about the town, in charge of a guard of foldiers, and allowed fufficient provisions. About this time the Princeis Royal and crew arrived, and thared the same fate. Soon after, under a promise that our detention could not be long, they perfuaded us to heave down and repair the Argonaut, new copper her bottom, and fit new rigging. The idea of release stimulated us to work on the ship with great alacrity, so much so, that our exertions threw feveral into fevers; and on the veffel being nearly ready, the Governor threw off the mask, informing us she was to be employed for their use, and laughed again at our credulity. This treatment, added to little thefts committed on us with impunity, worked on the minds of the fickly part of the crew, feveral of whom took it to heart and died, and one destroyed himself in despair. Not being Catholics, we were ordered to inter them on the fea-beech. After we had buried them, the Native Creoles dug up the bodies of one

but of the most pleasant appearance. The others are of great height, and may be seen at the distance of sixteen or eighteen leagues. The Northernmost is distant from Cape

or two, and left them to be devoured by the dogs and vultures. the fame day the Spaniards failed with our vessels, we were removed to Topeak, a place fixty miles up the country: here we were allowed great liberty, and better treatment; and more particularly fo on the arrival of Don Bodega Quadra, who was commander of his Catholic Majetiy's fquadron, on the Coaft of California. To this officer I am greatly indebted for his kind attention, and obtaining permission for me to go 'o Mexico, to claim redress for our past treatment. On my arrival at Mexico, and during my refidence there, I was treated by the Viceroy, Don Rivella Gigeda, with great politencis and humanity, and indeed by all ranks of people in that City. This Viceroy, in the most handsome manner, gave me an order to take possession of my vessel, and a passport directed to all classes of his subjects, to render me every service I stood in need of whilst in his government: and fuch was his noble and generous treatment during my continuance of fome months in Mexico and his subsequent correspondence, that I am bound to acknowledge my lafting gratitude to him. I also understood the conduct of Martinez had, upon its being investigated, occasioned him very severe difgrace. On my return to St. Blas, I found the Spaniards were unloading my veffel, which had been laden with corn; and during my absence, they had sent her to Acapulco for guns and broke her back; the was not only hogged, but otherwife greatly damaged, and they had also made use of every part of the stores, cargo and provisions useful to them. For these they made out an account on a partial valuation of their own, and with an affected display of liberality, calculated and allowed wages to my people, which they counterbalanced by charging them with maintenance, travelling expences, medical affifiance, &c. &c. and also for an allowance of eight months stores and provisions, in which were included our beef and pork, which we were obliged to falt before we put to fea under a vertical fun. After all, our departure was retarded, by their infifting I should fign a paper, expressing my complete and entire satisfaction of their usage to me and my people.

Cape St. Lucas, which is the North Cape of the Gulf of California, fixty-five leagues; and the fouthernmost is distant from Cape Corientes, which is the South Cape

0

As the fever began again to make its appearance among fome of my crew, and the reft being extremely clamorous to depart, I was obliged, however, reluctantly, to fubmit. At length after thirteen months captivity, we obtained permiffion to fail, with orders to go to Nootka, and take possession of the Princes Royal, whose crew I had with me, although the Spaniards must have well known it was impossible for me to have fallen in with her there, as appeared by the orders which the Spanish commander had on board, when I met with him by accident some time afterwards at the Sandwich Isles. Thus on the approach of winter, in a miserable vessel, badly equipped, and worse visqualled, we sailed from St. Blas, altogether in such a situation, that from the numberless accidents we suffered in consequence of our bad outsit, my arrival at Macao appeared almost miraculous.

On my arrival at China, the refident agent D. Beal, Efq. who had taken no fmall degree of pains to inform himfelf of every particular concerning my capture, paid fuch of the crew as furvived the wages due to them, and requested me once more to embark in the same concern, on a voyage to Japan and Corea. I readily confented, and he fitted me out at a great expense, and in his instructions to rue, dated

Canton, July 25, 1791,

He fays—" After the mortifications and disappointments you have already experienced, from the capture of your veriels by the Spaniards, it may be an additional circumstance of regret, should disappointment and ill-fortune still pursue you: you must, however, confole yourself, by reflecting that no imputation refls against your character or conduct, for the violence and depredations committed by the Spaniards". This language from so respectable a character, was truly pleasing, and as an additional proof of his considence, he sent his brother with me as supercargo. But afterwards how great was my superize, on hearing Mr. Mears had taken an advantage of my absence, and published in England an account of me so contrary

of that Gulf, fixteen leagues. Between these isses, and about half-way to the main, are other small isses, called the Isabellas, which are remarkable for appearing, in all situations.

to truth! In his appendix to his voyage, speaking of the sever and delirium with which I was afflicted whilst in the hands of the Spaniards, he had stated on Mr. Duffin's ill-sounded authority, that the delirium attending that sever was a samily infirmity, and after wounding the seelings of all connected with me published the following by way of apology and reparation:

January 1, 1791.

"It is with particular fatisfaction that I posses the opportunity of contradicting the mis-information of Mr. Dussin, relative to Captain Colnett's illness, in his letter to me from Nootka Sound, published in my memorial to the House of Commons, No. 9, and in the appendix to my voyages, No. 13: Mr. Dussin there mentions, but I am sure very innocently, that Mr. Colnett's infanity is supposed to be a family disorder; it therefore becomes my duty to declare, from the best authorities, that such a report is distant of any soundation whatever."

On my return to England in 1792, part of the money produced by the fale of the furs, mentioned in my introduction, was placed in one of the first banking houses in London, in the names of Messrs. Mears and Etches, to pay the amount ascertained at that time which was due to the heirs or assigns of such of the seamen as died on the voyage. If there are any monies remaining due to their representatives, &c. for loss of clothes and private property not yet settled, I am not accountable.

The most particular papers relating to the transaction at Nootka, being lost in his Majesty's frigate the Hussar which I had the honour to command in December, 1796, I have here given as circumstantial a detail as I can remember, from so long a period as nine years past.

fituations, when at a small distance, like ships under fail. That part of the gulph, which lies between the Tres Marias and the main, forms a deep bay of fifteen or twenty leagues, and affords a good and safe anchorage, having regular soundings from the shore, and at the distance of four or five miles, five fathom; but whether the soundings extend to the Tres Marias, I have had no opportunity to inform myself: but when the Isabellas bore North, half East, distant five miles, I had good anchorage in twenty fathom water, muddy bottom.

The native Indians have a large establishment in this bay, known, in most of the charts, by the name of Mazatlan, but pronounced by the Creole Spaniards, Mauskelta town. It is remarkable for the great quantity of large sish, not unlike salmon in size and shape, which, during the summer season, are taken in the mouth of a small river near it: but previous to the capture of the vessels under my command, the inhabitants were unacquainted with a proper method of salting them. In this useful science they were instructed by some of my crew, who had been employed in the Newsoundland sisheries\*.

\* The falting of this fifb proved, however, a very unpleafant elecumflance to us, as it occasioned our being employed to falt beef and pork for

Several

a fleet,

Several other shallow rivers empty themselves into this the principal of which is called Saint Jago, on whose Southern side, at the distance of two or three miles from the month, is fituated the town of Saint Blas, that contains the grand arfenal and dock-yard of the province of Mexico, and is the chief depot for all the riches collected in the Californias. The principal ftore-houses and treasury are built on a small mount, that rises in the middle of the marth which joins, the dock-yard, and is about two miles from it. The face of the mount towards the fea is a perpendicular rock of one hundred fathom, and prefents a very formidable appearance; but, on the land fide, gradually finks in feveral places to the plain. In the rainy feafon, when I was there, the marsh was fo overflowed, as to render it a matter of difficulty to pass on foot to the dock-yard. There are not even at spring tides, more than ten or twelve feet water on the bar,

a fleet, then fitting out in the fpring, at Saint Blas; with which the Spaniards were fo well fatisfied, that they took for themfelves all the European falt provisions they found on board the vessels which they had captured; as having no doubt, but we could falt our own provisions when we should be released, which happened at the time the Sun was vertical; in consequence of which, though we did contrive, by cutting the meat in small pieces, to make it take the falt, yet, when we got out to sea, it was totally spoiled, and we were threatened with famine.

at

at the entrance of the river, and the frigates belonging to the station in the Gulf of California, though they are capable of carrying fifty guns, are constructed so, as to pass over the bar, and to protect the settlements on the gulf, from the attacks of the native Indians; who are continually at war with the Spaniards, particularly on the East side, which is said to contain the richest mines of gold, that have been yet discovered; besides several of silver.

The deepeth water at the entrance of this river is close along fide the North point: where, on a gentle afcent, there is an irregular battery of fourteen or fifteen pieces of cannon, of different bores, which they fetched from Acapulco. in one of my veffels.

If I am correct in my recollection, for I have lost all the manutes I made on the subject, it is high water on the bar of the river, at sull and change, at ten o'clock, and the tide flows only eight or ten seet\*.

When

<sup>\*</sup> The shore in the bay is low; but the in-land mountains are very lofty; one of them which has the most fingular appearance, is called Tepeak, and may be seen at the distance of thirty leagues. Here, myself and those of my officers and crew who survived the yellow sever at St. Blas, patied the six latter months of our captivity.

When the marine stores, &c. were brought by the way of Europe and Vera Cruz, a distance of eighteen hundred miles, on the backs of mules, Acapulco was the grand dock-yard; but fince these supplies for the navy have been procured at a far cheaper rate by the way of China and Manilla, the naval arienal has been removed to Saint Blas; before I left that place, the Viceroy of Mexico was fo alarmed, leaft the Court of Great-Britain should revenge the infult offered her by the capture of my veffels, that, fearful of trufting to his flat-floored veffels, &c. &c. he had ordered two heavy frigates of a sharp construction, to be built in the valley of Banderra, which is fituated a few leagues to the East of Cape Corientes, for the better protection of the arfenal.

As I conceived it would be an act of the greatest imprudence to anchor even near a Spanish port, I determined to return to the Isle Socoro, in order to recover the health of the erew. Nov. 12. We made the isle on the twelfth day of November, and by the evening got well up with the North end; the Isle Santo Berto being only eight leagues distance, and my not having had opportunity to afcertain whether it afforded a better anchoring place than Socoro, determined me to examine it. We lay too all night for day-break, to make fail, and by noon, got within three or four miles of the South end of

Santo Berto, when our Latitude by observation was 19° 15', and Longitude corrected, 109° 54'. At this point, the island had a barren appearance, with little or no vegetation. It lay in a North East, and South West direction, is about fix miles in length, and two or three in breadth, with a few rocks just appearing above water off different parts of it. Its furface is uneven, and its appearance romantic; and, at the distance of nine or ten miles, has the femblance of two feparate isles. We saw some feals there, and a great number of men-of-war hawks on the bluff, at the South end. On the West side, is a small bay, but, as it disappointed my expectations, I did not land, or try for foundings in it. As the hurricane month and unfettled weather were not as yet over, and I knew of no fecure anchoring place at Socoro, where I could with fafety over-haul my rigging, and break up the hold, which we stood in great need of, prepondering at the fame time in my mind, that the Isle St. Thomas's did actually exist, and was not far distant: Istretched away to the Westward in fearch of it, till we made 7° westing, and reached the Longitude 118º West, in Latitude 20º 30'. I administered to the crew who were afflicted with the feurvy, twenty drops of clixir of vitriol, and half a pint of wine, three times a day, with fome preferved fruits, fresh bread, and pickles, from my own O 2

1793.

793

flores, and they began to mend. In our course, land birds. frequently flew on board, particularly small grey owls, about the fize of a black-bird; we were vifited also by large horned owls, and brown hawks, as well as fome of the fize of our sparrow-hawks. They did not, however, come in fuch numbers as when we were off the Tres Marias and the Coast of California. From the above circumstances we were disposed to believe, we were in the vicinity of land: But I was more particularly encouraged in my hopes of feeing land, when, in Latitude 20° 25', and Longitude 113° 27' West, having fallen in with five or six wild ducks, the whaling mafter purfued them for fome time in the boat; but, though they were not shy, he was not fo fortunate as to kill one of them. Having joined the track of my former voyage in the Argonaut from St. Blas, which stretched 4° 30' more to the Westward in the same Latitude, I gave up the idea of the island, which was the object of my immediate fearch, laying to the Westward of me; and not falling in with it on my return to Socoro, I cannot account for its fituation, unless, according to the opinion of some modern hydrographers, it should be the Island Socoro itself.

On the twenty-fourth day of November, at day-light, 1793, Nov. 24. we faw Rocka Partida, and passed to the Northward or it. At noon, on the fame day, Socoro bore East by South, distant, seven or eight leagues.

On the following day, at noon, we got within a few miles of the South West end of that island: Latitude, by observation, 189 49' North. The boats were now hoisted out to fearch for an anchoring birth; and a fmall bay foon after appeared, which was formed by the South West and South terminations of the ifle, wherein foundings were obtained, at twenty-five fathom, with a fandy bottom. We accordingly shortened fail, and came to anchor, at about the distance of two miles from the nearest part of the shore; the extremes of the island bearing from West North West to East South East; two small sandy beaches bearing from North by East, to North North East.

On the twenty-fixth, A. M., I permitted the greatest part of the crew to go on shore, at a small cove, which. was the only good landing place; and also put two menon shore abreast the ship, to look for water. In the evening they all returned, with a confiderable store of prickly pears, beans and fish; the latter were of the fnapper kind, and weighed

I793.

weighed from four to eight pounds. Those of the crew who had perceived any fymptoms of the fcurvy laid themfelves for some time, in the fresh earth, and derived confiderable benefit from it: those who advanced up the country. faw many trees laying in a decayed state on the ground, which appeared to be of a much larger fize than any that were ftanding; but they faw no fpring or pool of fresh water, and were not encouraged to continue their fearch for it, as the furface of the ground was covered with a fine loofe cinder, that rendered the walking over it laborious and difficult; and it was the lefs necessary to undergo further fatigue, as we had plenty of water on board; and I was, at this time, in such a state of health, as rendered me incapable of attending upon any inland expedition. In the North East part of the island, where the ground was more firm, we afterwards found small quantities of water, lodged in the cavities of rocks; but, as that must have been supplied by showers, fuch resources must not only be insufficient, but uncertain. I have, however, no doubt, but that on the North East bay, wells might be made, that would produce plenty of good water; at least, the soil is such, as to encourage such an expectation: but a very heavy gale drove us to fea, before I was fufficiently recovered to make the experiment. leeds which had been fown here, on our former visit,

were

were not come up, and the cocoa nats, though they were in a growing state when we planted them, had decayed in the earth.

When we first came too, off this bay, the wind was light to the Eastward; but, at day-light, it blew strong from the NorthWest, and West North West, and continued so till eight in the evening of the twenty-seventh, when it Nov. 27. became calm. During the whole of this day, the crew were suffered to go on shore; and, on its proving calm, we shortened in the cable: but at midnight, by some unaccountable accident, the anchor tripped; however, the ship most fortunately did not drive on shore, if she had, would inevitably have been lost, as rocks extend for some distance off both points of the bay, and the light airs, which at intervals had blown, were mostly along the land. Not a person on board had the least sufpicion of what had happened till two o'clock in the morning.

It was a fingular circumstance, that having been restless during the whole of the night, I quitted my bed at this hour, and went upon deck, when I mentioned to the officer of the watch, my suspicion of the ship's driving, from

from the found of the furf changing alternately on the points of the bay. I therefore ordered the deep sea-lead to be thrown overboard, and getting no bottom at forty fathom, my conjectures were instantly confirmed. We now wore away fifty fathom of cable, but not bringing up, and a light breeze blowing, at the same time, off the land, we backed off shore, with the yards and mizentop-sail. I can account for this accident in no other way, then from the too great length of the buoy rope, which, by the blowing of the variable light winds and the ship's swinging, had catched in her heel and weighed the anchor, which, with our crippled windlass, employed us five hours to heave up.

Nov. 28. I now determined to have a tent pitched on shore and land the sickly part of my crew, together with the second mate, who still continued to be in an infirm state, and beat off with the ship, till they should be recovered. At noon, they were all got on shore, and I left them the jolly-boat, to enable them to eath sish; a diet at once both falutary and refreshing to persons in their situation. In the afternoon, we stood in with the North East point, and kept the lead going, when we found regular soundings at five or six miles, and from thirty-eight to ten sathon, at one mile and an half from shore; at the same same were sheltered from the North East,

East, to West by South. I now made a stretch off, bent my best bower, unstowed the other anchors, tacked and stood in, and came to in ten fathom water. The North East point bearing North, 45° East; the highest mount North, 33° 45' West; the bottom of the bay North, 56° 15' West; the Eastern point forming the entrance to the Cove, West; and the South point, West by South In this fituation we lay two days and a night, all hands on shore during the day, except one boat's crew: on the the third day, the current began to run to the North East, at the rate of two and an half, or three miles an hour, from which cause, we lay uneasy at single anchor. I was unwilling to moor with my bowers, as our windlass was in such a state as to render the heaving up an anchor a matter of great toil and delay; nor had we any boat to carry out a kedge fufficiently heavy to steady the ship.

Although the weather did not present the most promising appearance, and the winds Easterly, yet, as the current run to the windward, I entertained hopes of a long continuance of fine weather, which I always found at the Sandwich Isles, when the Northerly current run there. I was, however, mistaken; for in the night of the first

1793

1793. Dec. 1. of December, the barometer fell fuddenly from 30-1 to 29-5-5, the winds hourly varied from East to South, with fqualls, heavy showers of rain, continual lightning, and distant thunder; which being on the approach of the new moon, fuch an alteration in the weather might be an expected event: but as the barometer had never deceived me, I was not fatisfied with its fudden change, and at the fame time entertaining doubts of the cable being injured, as the ship had broke her shear frequently during the night, I became very anxious for the dawn of day, to purchase the anchor. At day-light, all round the horizon, and particularly from the South, threatened an instant hurricane, which left me not a moment to hefitate for the fafety of the ship, and with only eight hands on board, including myfelf, we rove a purchase, weighed the anchor, and went to sea. conjectured, we found the cable fo rubbed and worn as obliged us to cut off twenty fathoms from it.

As foon as the fun had croffed the meridian, the heavy fqualls, and frequent showers of rain commenced, which continued to increase till the change of the moon, at two o'clock in the morning, when it blew so strong as to reduce us to close-reesed top-sails; and as the gale freshened so quick on us, we had not strength enough on board to shorten any more sail, we were therefore obliged to carry it. We

had

had now an heavy fea, torrents of rain, accompanied with thunder and lightning, and winds from every point of the compass, though principally from East to South East, which blew right into the roads we had left; and it is more than probable, from the state of our cable, and not laying more than a mile and an half from the shore, that, if we had attempted to ride out the gale, the ship would have been loft. It was, indeed, one of the worst nights I had experienced fince I left Cape Horn.

On the third day of December, we got in with the Dec. 3. shore again, and observing the jolly-boat alone, I felt the severest anxiety respecting the other boat and crew. We hove too, with the head off shore, and the whaling master was dispatched with every one on board, except myself, to afcertain what had become of them. Fortunately no accident had happened, except the wetting they had undergone from the violence of the rain, and the whale boat which I had miffed, with fome folicitude, had been taken by them on a fishing party, in order to bring a supply of fish on board the ship. I allowed the sick crew one day more to be on shore, and changed the party which was on board during the gale, to accompany them. During the whole P 2 night

night the weather was showery, with occasional lightning. The winds were well to the Eastward, and next day so much so, that I was obliged to carry a press of sail, to weather the North East points of the island, and could not therefore take the people from off the shore-

Northward, we run down off the cove, and got our tent and all hands on board by noon, anchors ftowed, cables unbent, and made fail to the North East, for the Coast of Mexico, with the crew in perfect health, except the second mate; who, though he was much recovered, was still in a weakly and sickly condition. It may not be unnecessary for me to remark, that those of the crew who had any eruption on them of a scorbutic kind, I recommended them to bruise the prickly pear, and to apply the same in manner of a poultice, from which they not only sound great relies, but it speedily recovered them, and much sooner then would have generally been credited.

Socoro, in the Spanish language, means supply; but during our stay at that island, we were not so fortunate as to discover any great affinity between the name, and character of the place. To this and the adjacent isles, I have given the name of Rivella Gigeda, after the viceroy of Mexico, as

the only return of gratitude as yet in my power, for the many acts of kindness and civility I received from him.

1798.

From a variety of observations of Sun, Moon, and . Stars, I determine the Isle of Socoro to be in Latitude. 189 48' North, Longitude 1109 10' West, and bearing from Cape Corientes West, 229 South, distant ninesy leagues. It lays in a West North West, and East South East direction; its greatest extent is eight leagues, and it is about three leagues in breadth. It may be faid to confift of one mountain, which may be scen at the diftance of twenty leagues, and falls in gradual defcent at all points on the South fide. It is in a great measure covered with brush-wood, intermixed with the low prickly pear-trees, and occasionally shaded with other trees of a larger growth. Some few fpots of the foil are black and barren, as if fire had lately iffued near it; and the top of the high land at a distance, has the appearance of there having been formerly a volcano: the furface is of a whitish colour, like that of the pumice stone, which was found on the shore. But though this may denote the existence of former eruption, I did not perceive either fire or fmoke to iffue from any. part of the island. It must, however, be acknowledged, that Socoro is an excellent place of refort for a veffel with a scorbutic crew, or to refit if engaged in a cruize against the Spaniards off the Coast of Mexico, or employed in the whaling fervice.

The

The vegetables we found and confidered as wholefome esculents, were beans and the molie tree, from whose leaves was made a very wholesome tea, of an aromatic fmell and pleasant taste: but it is much smalder than that described by Mr. Falkner, though it was from his description of its leaf and fruit that I discovered it. The prickly pear, which is a very fovereign antifcorbutic, grows here also in great exuberance: it is 'of two kinds, white and red; but the former is confidered as the most efficacious, and furnished us with the means of producing many wholesome, as well as palatable, pies and puddings. The animal food which we procured here, confifted of crows, owls, doves, black-birds, thrushes, sparrows, finches, and humming birds; besides water fowl - fuch as teal, fand larks, and various other fca birds, in great numbers. The fifth we took were land-crabs, fea-crabs, craw-fish, colche with semicircular mouths, limpits, oysters, and other shell-fish \*. To thefe may be added cod, rays, eels, and all those that are ufually taken in tropical latitudes. The only novelty I found among the deep water fish, was one which bore fome refemblance to the parrot fish, with a large hump · of

<sup>\*</sup> Of the species unknown before were the Large Toothed Nevite, the Ribbed Green Turbo, and the Buccinum Dentex.

of fat on the back part of its head. Of turtle, we faw only two, and caught neither of them. But with all this abundance of fish, it is a matter of some difficulty to obtain them, from the number and fize of the sharks, who very frequently feized the whole of our prey, before we could draw them out of the water. Of quadrupeds, there were none visible to us: but of infects and reptiles, there were great numbers-fuch as spiders, slies, musquitos, grass-hoppers, crickets, and butterflies; with scorpions, lizards, and fnakes. But the dearth of fresh water is the most uncomfortable and discouraging circumstance belonging to this island, though I am very much disposed to believe that an isle of this extent, and whose summit is continually covered with clouds, must have running streams on it: at the same time, the large flights of teal which are frequently scen coming from the interior parts of the island, strengthened my conjecture that it contains lakes pools, or fprings, though it was not our good fortune to discover them.

The seasons of the year being considered, I think the safest anchorage from June to December is, between the South and South West points, opposite to two white coral beeches, which are the first two in succession from the South point of the island towards the West. It is

793.

the

the place where we first anchored, and remarkable from the pinnacle rocks which lay close off the West point of the bay. I prefer this place in the bad season, as the wind seldom blows more than two points to the Southward of the East. In the good season, however, that is, from the latter end of December till the beginning of June, I prefer the South East bay, being better anchorage and nearer to the cove, which was the only good landing place we discovered, and is easily known, being a stony beech at the first inlet in the shore to the Eastward of the South point: all other part of the coast on the South side of the island is iron bound, which makes it extremely difficult, if not impossible to land, except in very fine weather.

According to the accounts given of the winds in this Latitude by former navigators, the South East bay would at all times afford a secure anchorage; but I sound it otherwise: though such a change might be owing to the seasons falling later now than formerly, or in one year later than another. The Buccaneers affert, and Lord Anson confirms their affertion, that at the time he was cruizing for the Galeon, there was no reason to apprehend danger on the Coast of Mexico, from the middle of October till May. But my journal will shew, from what

what we experienced, the beginning or middle of January is full early to expect good weather, for cruifing, or fishing. To the Southward of Cape Corientes, and to the Northward of it Cape St. Lucas, the lightning, thunder and heavy rains had not subsided the beginning of November; and had not my crew been rather in a state of convalescence, I would have returned to the Northward for better weather. The Spaniards themselves never leave the Port of Saint Blas for Acapulco, till the latter end of November, when the North winds set in and blow steadily.

179

CHAP.

Q

## CHAPTER IX.

THE RATTLER QUITS THE ISLE OF SOCORO FOR THE COAST OF MEXICO: SOME ACCOUNT OF OUR TRANSACTIONS THERE, AND WHILE WE LAY AT ANCHOR BEFORE THE ISLAND OF QUIBO, IN THE GULF OF PANAMA, TO OUR ARRIVAL AT THE ISLES OF THE GALIPAGOES, ON AND NEAR THE EQUATOR.

December 6. IT was the fixth day of December, when we lost fight

8. of Socoro; and on the eighth in the afternoon, we made
Moro Corona on the Coast of Mexico; we had pleasant
weather and the winds were between the North West and
the North East. I entertained a strong desire to see Passion
Isle before I made the coast, as it might have been of
surure advantage to sishers and cruizers; but my bread
was become so bad as to be no longer in a state to be
eaten, which made every person on board anxious to get

to the Southward and reach the Galipagoe Isles where we might refit for England; unless we should fall in with some European Vessel that would supply us with the necessaries which we so much wanted; or from being made acquainted with the state of Europe, might venture into some Spanish port.

In our passage to the Coast, which we made in Latitude 19° 28', we passed great quantities of herring, turtle, porpoifes, black-fish, devil-fish, and fin-back whale, but the number of birds appeared to be greatly diminished since we left the coast: for at that time there were innumerable flocks of boobies, which were fo tame, as not only to perch on the different parts of the ship, but even on our boats. and the oars while they were actually employed in rowing. When the appearance of the weather foretold a fquall, or on the approach of night, the turtle generally afforded a place of rest for one of these birds on his back; and though this curious perch was usually an object of contest, the turtle appears to be perfectly at case and unmoved on the occasion. The victorious bird generally eased the turtle of the sucking fish and maggots that adhere to and troubled him. We now faw dolphins and porpoifes in abundance, and took many of the latter, which we mixed with falt pork, and made excellent faufages,

...

faufages, indeed they became our ordinary food. Sea fnakes were also in great plenty, and many of the crew made a pleasant and nutritious meal of them.

We kept along the shore, under an easy fail, during the day and at night lay to. The winds were generally light and very variable, and we did not get off Acapulco till the Dec. 19. nineteenth of December, the moon having then passed its full near three days, and the fun approaching to its greatest Southern declination. As we had not lately experienced any changeable or bad weather, we entertained the pleafing hopes that the unfavourable feafon was nearly paffed, but at fun-fet the blackeft clouds I ever faw, gathered around us, and the fucceeding night produced rain, with thunder, lightning, and heavy squalls of wind from all points of the compass, but chiefly from South to East. The rain continued to pour, in never-ceafing torrents, throughout the following day; but on the winds inclining to the North of East the rain 20. began to abate, and towards the evening it fell only in heavy flowers, and faint lightning continued to gleam through the night; but it was not till ten o'clock A. M. on the twenty-21. first, that the showers became moderate and we got fight of land: as we were within nine or ten leagues of it, with dark and unpromising weather, we made fail off shore with

with an Eafterly wina; when, from the general bad state of my sails, I ordered the top-sails to be furled, and lay to under stay-sails. On the twenty-second of December the weather became moderate, with settled North Easterly winds and frequent showers, which continued without any variation to the end of this year. I shall not, however, omit to mencion that, after the example of my first commander and patron Captain Cooke, I did not suffer our Christmas, the grand session of the christian world, to pass by without a sincere, though imperfect celebration of it.

1793.

Dec. 21

25

We had now an alternate fuccession of calms and light winds, which blew from the North West quarter, and at times thunder and lightening. We proceeded down the coast under top-fails during the day, and lay to at night. When we saw any spouting sish, we stood off and on to ascertain their class, but of these there were very sew, which proved to be hump-back and sin-back whale, black-fish and porposites, but there were great numbers of albicores, bonnettas, dolphins and turtle, and of the two latter we caught as many as were necessary for our consumption.

28

On the thirty-first of December our ratitude was 14° 53' and we had passed over the ground where we had reason to expect the greatest success in fishing, but had been driven off by

31.

1794. bad weather, without killing more than two or three whales; and as we did not now perceive the smallest trace of there being any fish of the spermaceti kind, and having every reason to believe, from the observations I had made, that their return like many other fea animals are periodical, under these doubtful circumstances it would have manifested an unpardonable degree of imprudence to have remained longer on this station with no more than fix months provision, such as it was at two thirds allowance, and at fuch an immense distance from any of our own settlements. We continued for these reasons to pass under an easy fail along shore, flattering ourselves, at the same time, that we should either fall in with spermaceti whale, or meet with some vessel, who could afford us the affiftance which we wanted. We now put the Rattler in the best posture of desence our situation would admit, as we were determined to speak to the first ship we met, and if she should prove an enemy, to trust either to our strength or superiority of failing, the latter we had great faith in.

gale of wind from the North East quarter, which occasioned a prodigious sca, and the ship to labour more than when she was off Cape Horn, so much so, that I was under some apprehension that we should lose our main mast. On the second

fecond the weather moderated, but became very changeable Tanuary 2 and foggy, with alternate calms and light winds. night was moist with heavy dews, the colour of the sea frequently changed and there was much broken and white water. I kept the deep fea-lead constantly employed, but found no bottom at one hundred and fifty fathom, in Latitude 13° 33' North. The winds westered on us and were succeeded by light and changeable breezes till we got into the Latitude 12° 48', when we fell in with innumerable flights of those birds which are known to follow whale, and of which we had not feen fuch numbers fince we were fearching for the Isle Grande in the Atlantic Ocean.

On the fixteenth we faw a fail to the Southward between us and the shore, and standing to the Northward and Westward. At noon, being in Latitude 12° 14' 15" North, we hove too to speak to her, our foundings were fixty fathoms, the volcano of Guatamala bearing North East by North, distant ten or eleven leagues. The vessel neared us considerably by one o'clock, and displayed Spanish colours: when it proved calm I fent the boat with the whaling mafter to board her, which he accordingly did, and returned with two sheep, fix fowls, twelve tongues, several pumpkins and two bags of bread. The fupercargo, who accompanied this present, brought an excuse from the master of the vessel,

variable winds and his great anxiety to get to Acapulco, to which place he was bound from Lima. From this person I learned that Louis the Sixteenth King of France, had been beheaded by his own subjects, that the two Nations of Great Britain and France were engaged in war, and that there were on the Coast of Peru, a French privateer, two snows and a schooner, which had already captured several vessels. I sent the Spanish supercargo back to his ship, with a quantity of wine, rum, porter and cheese, which, far exceeded in value the present I had received, but it was impossible by any argument I could employ to procure any addition to it. The whaling master who was twice on board the Spanish vessel, might, on the first visit have had his boat filled with whatever he had demanded; but on his second

We foon parted company with the Spanish trader, and flood to the South, distancing the land, at the same time, from

as well as France.

appearance, the Spanish Commander had recovered his spirits but lost his liberality, for he would not part with any thing more. From his general conversation, and the manner in which he stated the probability of our being taken by the French cruizers as we went down the coast, we had some reason to believe that Great Britain was at war with Spain

from twelve to fifteen leagues. The fea was continually varying in its colour, but we could not obtain any foundings.

On the twenty-third of January at noon, our Latitude January 23-was 8? 49′ 51″ North, Cape Blanco bearing North 3? East. Our stock of water was now very much reduced, and the greater part of that which remained, was, from its having been kept in oily casks, become so nauseous as to produce sickness instead of allaying thirst: I therefore made sail for the Island of Quibo, in order to obtain a fresh supply of such a material article, on which our suture health depended. Our winds since we lost sight of Guatimala, were between the South East, and North East; and would at times vary for a few hours to the Western Quarter.

On the twenty-fixth we had moderate breezes from 26.

North West to South West, our Latitude was 7° 54' North.

On the twenty-feventh, being in the vicinity of the Isle 27.

Mentuosa, between Cape Dulce and Quibo, we fell in with several spermaceti whales, of which we killed four, and afterwards were so unfortunate as to lose one along-side. The sight of these whales prolonged our cruize until the eighth February 8. of February, in the hope of getting more of them, but we only added sour to those we had already taken. The winds

R

on this cruize were very variable, but rather more in the western than the eastern quarter.

Between Cape Dulce and the South end of Quibo, are the Isles Zedzones, Mentuofa and Quicaras. The Zedzones confift of small barren rocks. Mentuosa rises to a considerable height, and is five or fix miles in circumference, its fummit is covered with trees, the greater part are those which bear the cocoa nut, which gives it a very pleafant appearance, but iflets and breakers extend off its East and West ends to the distance of three or four miles. The bottom is rocky on the South fide, as is the shore near the There is a beach of fand behind fome little creeks that runs in between the rocks, which makes a fafe landing for boats. Here we went on shore, and got a quantity of cocoa nuts with a few birds. The Spaniards or Indians had been lately here, to fish on the reef for pearls, and had left great heaps of oyster shells. It may not, therefore, be improper to fuggest to those who may hereafter find it convenient to land in this island, to be prepared to defend themselves, in case they should be attacked by any of its occasional vifitors. There were a great plenty of parrots, doves and guanos, and it is probable that other refreshments might be obtained of which we are ignorant. At all events, it

may

may be useful to whalers or cruizers, by offering a place where there sick may be landed, and cocoa nuts procured, whose milk will supply the want of water. This island, according to my observations, lies in Latitude 7° 15' North, and Longitude 82° 40' West. The quicaras consist of two isles: the larger one is about six or seven miles, and the lesser about two or three miles, in length; they lay North and South of each other, with but a small space between them; and distant from the South end of Quibo, about twelve miles. The least of these isles is entirely covered with cocoa trees; and the larger one bears an equal appearance of leasy verdure, but very sew of the trees which produce it are of the cocoa kind.

The whole of my ship's company longed so much to get fome good water to their bad bread, and our success in sisting had fallen so short of our expectations, that I was induced to quit the whaling sooner, than I should otherwise have done: therefore on the eighth day of February at Noon, February 8. we rounded the South end of Quibo, the Latitude by observation being 7° 19′ 25″ North, soundings thirty-eight fathom. The South point of Quibo bearing South 42° West, the North East point bearing North 45° West, and Cape Mariato bearing East 4° 30′ South. We had light airs and pleasant R 2

weather, during the greater part of the afternoon, the winds were at South East by East, and we steered North, North West with all sail set to get to an anchor before night, keeping the lead constantly going, and during a run of eleven miles, our soundings were from thirty to thirty-six sathoms, and on drawing near to the North East point of Quibo, shoaled quick to ten sathom and an half, in which bottom we came to anchor; the North end of Quibo bearing North West by North; and the South end, South East by South. The boats were immediately sent to discover the watering place.

It was calm through the night and the carly part of the morning, when we weighed anchor on the flood tide, to tow to a more convenient fituation, but finding the water shoal to four fathom, and the bottom very visible, it was discovered that we were nearly furrounded by a reef which extended four or five miles from the shore. By the active cenduct of the boats crew an anchor was carried out, and we warped off into ten fathom; a breeze then fpringing up from the East, we made fail, and ran along the edge of the reef, founding feven, eight, nine and ten fathoms, at the diftance of a mile and half from the shore. We soon after came to anchor and moored in the bay of Port de Dames in nineteen fathoms: the North point of the bay in a line with the North point of Isle Schacco, bore North North East, the watering place North 44° West; and South point Isle Quibo South 32° East. Latitude by observation 7° 27', and Longitude 82° 10'.

We

We lay here till the feventeenth of February, and got on board forty-three tons of water, with fome fire wood. But of other refreshments we obtained little, though we had parties constantly employed in trying both the water and the land for fresh provisions. After all, two or three monkies, and a few doves, were all we got from the island; and its furrounding water afforded us only alligators, crabs, cockles, clams, periwinkles, oyfters and a few other shell fish unknown to us\*. Several deer were feen among the thickets on the fhore, as well as wolves, and the feet of fome animals, which were supposed to be tygers, had left their impression on the fands. But the animals, were all of them fo shy, that they kept beyond the reach of our fire-arms, and it was equally difficult to take the turtle which were feen in great abundance. That the birds and monkies were quickly alarmed, may be readily accounted for, from the numbers of hawks and large vultures who feed upon them; as in the maws of fome of the latter which we killed, young monkies were found. The wolves and tygers may be supposed to keep the less offensive quadrupeds in a fimilar state of agitation; and the fish, as well as the turtle, may be harraffed into an equal alarm by the alligators, fharks, fea-fnakes, &c. all of which, particularly the first of them, feem to swarm on and about the furrounding shores. From

<sup>\*</sup> Viz. The green Trochus, the black Buccinum, accinum Morus Patula, and Subula, together with the Strombo, Tuberen, Latus and Patalla, not before well known to collectors in conchology.

From one of them I had a very fortunate escape. As I was walking along the fea coast, with a gun, and very attentive to the woods, in expectation of feeing fome kind of fowl or game proceed from the thickets, fuddenly my danger was discovered, of having passed over a large alligator, laying afleep under a ledge of the rock, and appeared to be a part of it; and being in a deep hollow I could not have escaped, if a little boy, the nephew of Captain Marshall, who accompanied me, had not alarmed me with his out-cry. I had just time enough to put a ball in my gun, the noise having roused the hideous animal, and he was in the act of springing at me when I discharged my peice at him, its contents entering befide his eye, and lodging in his brain, inftantly killed him; it was then taken on board, where part of him was eaten. In the stomachs of several of the fnakes which we took, there were fish in an undigested state, and of a fize that credulity itself would almost resuse to believe. These voracious animals, appear to have greatly lessened the quantity of fish on the shores of this island, which afforded fuch an abundant fupply of delicious and falutary food to former navigators. The woods also abound with makes of different kinds, the largest we saw were the hooded fnakes. As I was fetting on a bank at the fide of a rivulet, one of the smaller bit me by the left knee, which caused

caused it to swell to that degree, that I had a doubt for some time whether it would not cost me my life.

1794.

The vegetables and fruits we obtained on this island were but few. There were some cocoa trees in the bottom of the bay; and we found beans growing near the spot, where the Spanish pearl sishers or Indians had resided; and from whence, as we conjectured from the state of their sire-places, they were but lately removed. The mistol and the chanmer tree, mentioned by Mr. Falkner, were seen in great plenty, but the fruit produced a nausea and siekness soon after it was swallowed. The officer, whom I sent to the Northward, informed me, that the huts remained which are mentioned in the voyage of Lord Anson, and considered that bay as the most convenient for any ship that might be obliged to remain at this island to resit.

Quibo is the most commodious place for cruizers, of any I had seen in these seas; as all parts of it furnish plenty of wood and water. The rivulet from whence we collected our stock, was about twelve seet in breadth, and we might have got timber for any purpose for which it could have been wanted. There are trees of the cedar kind a sufficient size to form masts for a ship of the first rate, and of the quality which the Spaniards

1794

Spaniards in their dock yards use for every purpose of ship building, making masts, &c. A vessel may lay so near the shore as to haul off its water; but the time of anchoring must be considered, as the slats run off a long way, and it is possible to be deceived in the distance. The high water, by my calculation is at half past three o'clock; at sull and change the slood comes from the North and returns the same way, slowing seven hours and ebbing sive, and the perpendicular rise of the tide two sathoms. I sound several betel nuts which appeared to have been washed on the shore by the tide, but I did not see any of the plants that bear them, growing on the shore, though several of my people, after we had left the place, mentioned their having seen many of them.

It would not be adviseable for men of war and armed vessels, acting upon the desensive or offensive, to anchor far in, as the wind throughout the day, blows fresh from the Eastward, and right on shore, so that an enemy would have a very great advantage over ships in such a situation. There is good anchorage throughout the bay; at sive or six miles distance, thirty-three and thirty-five sathom, with a mud bottom, and sirm holding ground.

The most commanding look out is the top of Quicara, we saw it over Quibo (which is low and flat) while we lay

ıs.

28.

lay at anchor; and is, I prefume, the remarkable mountain which Lord Anson mittook for part of Quibo as mentioned in his voyage. Indeed, a good look out on the top of this island may be necessary for many obvious reasons, as it commands the whole coast and bay. We intended going to sea the seventeenth at day-light, but the difficulty we had February 17. in purchasing the anchor from the good quality of the bottom, delayed us until the fea breeze fet in, so that we could not fail till the eighteenth. We faw while here one fail, and she was steering to the South, between Quibo and On leaving Quibo, we cruized between the the main. Isle Quicara, and Cape Mariatto, till the last day of February; during which time, we killed feven whales; fix of which we got along fide, and loft one by breaking a drift in the night. We afterwards faw another, but it was so blasted as to be of no use. As the Sun now drew near the equator, and long calms were to be expected, it became necessary for us to reach the Galipagoe Isles before they commenced; where we proposed, (as the whaling business had failed,) to procure falt, for the purpose of falting feal-skins at the Islands of Saint Felix, and Saint Ambrose, in Latitude 26° 15' South.

The

S

The different navigators of these seas have given such various accounts of the passage from hence to the Galipagoes, that it became a matter of some perplexity, to determine which route to be preserved. While we were cruising between the South end of Quibo and Cape Mariatto, the winds were light and mostly Southerly. They sometimes blew a strong gale through the night, but generally a stiff breeze from North by East, to North by West: but in the day we had pleasant weather. As I could depend on the sailing of the Rattler, I determined March 1: on my route the first of March, and steered away to the Southward in a direct line for the isses.

4. On the fourth day of the same month, being in Latitude

4º North, the winds varied between the South East and
South West points, and at intervals blew from the Westward;
but when they returned to the Northward, they were very
light and of short duration. At this period an innumerable
slight of birds accompanied us, and we had turtles in great
plenty, but they soon grew scarce; though we continued to
take bonnettas, dolphins, porpoises and black-fish in great
abundance. The weather then changed to rain with
thunder and lightning; and we every day remarked our
passing

passing through strong ripplings and veins of currents, all of which run to the West till we made the isles.

On the twelfth, at break of day, we faw Chatham Isle, March 122 and, by fun-set came to an anchor in Stephen's bay, near the South West point of the isle in twenty-eight fathom water; the two points of the bay bearing North East and South West, and the Kicker rock, bearing West, North West, at the distance of two miles. We attempted to get into this bay to the Westward of the rock, but as there was little wind, with a current running right out, and no soundings to be got, with sifty fathom of line, till within three quarters of a mile of the shore, and then a rocky bottom, we hauled out to the North, and went in to the Eastward of the Kicker rock, there being regular soundings between it and the bluff, which formed the Eastern point of the bay: the greatest depth between them thirty sathoms, but the deepest water is near the rock.

We lay in this bay till the feventeenth of March, employed in fearching for falt, procuring a stock of turtles, and recovering several of the crew, who were afflicted with boils, they were soon restored by the fruit

\$2

of

of the molie tree, wild mint tea, and a diet of turtle and teal 10up, &c. Our boats traversed all the lee-side of the isle for falt, but without any fuccess; though they discovered feveral rills of fresh water. One of them proceeded from a bluff which forms the East point of the bay, and others were feen at the bluff at the Eastern part of the isle. The latter were not examined, as the party did not land there; and the former was no more than fufficient to fill a ten gallon cag in a quarter of an lear. As these high bluffs are at the extremity of the low land the rills must proceed from some bason or lake on the interior high grounds. One of these I afterwards found on a hill which I afcended, from whence the water was entirely drained. On the coast of America, in the dry feafon, I have feen a long fuccession of lagoons of this kind, without the smallest drain on the beach below. The head of Stephen's bay possesses the convenience of a small interior cove, with three fathom water, that will hold four or five fail, and where they would be sheltered from all winds. Also a fine fandy beach beneath the rocks, on which a veffel may be hauled on shore, or heave down if occasion should require it; and great abundance of turtles, mullet, and other fish might be caught in a feine. The turtles pass over the rocks, at high water, into salt lagoons to feed. The land is so low in this part of the island, as,

at a small distance, to give it the appearance of being divided by a channel of the sea. Near the West part of the isle in a small bay was a part of the wreck of a ship, that appeared to have been but lately cast away, as a whole walc plank was found undecayed. On fome of the small isles in this bay, were the largest prickly pear-trees I had ever seen.

After weighing from Stephen's bay, it was with great difficulty we cleared it by night, from the light, variable winds and torrents of rain. When we had got well out, we hove to for day-light, and then made fail for an and which bore from our anchoring birth, West by South, to West by North. By noon of the next day, we faw many more ifles and iflets to the North and Westward of us: and at sun-set, we saw breakers a long way to the Northward and Westward of Lord Hood's isle. Our Latitude at Noon was oo 31' 51" South. We now shortened fail and stood on and off for the night. The next day we found ourselves set considerably to the Southward and Westward; and in fight of Charles Isle, so named by the Buccaneers. At noon our Latitude March 20. was 1° 28' 13" South; the extremes of Charles Isle bearing from West 6° North, to West 29° North. In the early part of the evening we got close in with the South end of the island: we then shortened sail, and stood off and on during

during the night, with the defign of going on shore in the morning. This isle is of a moderate height, presents a pleasant aspect, and is surrounded with small islets, the two largest of which I named after the admirals Sir Alan Gardner and Caldwell. There are several sandy beaches on it, and a great number of seals were seen off it. At day-light the current had set us so considerably to the Southward and Westward, as to have lost sight of the island, though we plyed to Windward all the forenoon we gained but little. We got sight, however, of Albemarle Isle, and two smaller ones which lie between it and Charles Isle. I take them to be the Crossman and Brattles Isles of the Buccancers.

March 20. At noon on the twentieth, our Latitude was 1° 23' South: the extremes of Charles Isle bearing from East 14° North, to East 24° North; and Albemarle isle from North 45° West, to North 10° West; with a small flat isle between them. We saw several spermaceti whales, and gave chase with boats and ship but could not come up with them. We beat off here for forty hours, and lost ground considerably from the current running so strong to the Westward.

At noon on the twenty-first, our Latitude was 1° 19' South, Albemarle Isle bearing from North 20° East, to North 31° West; and Perry Isthmus, North 5° West. By sour o'cleck in the asternoon, we got within two miles of the South

and East end of Albemarle Isle, when we tried for sounding with one hundred fathom of line but sound no bottom. The following day, as soon as it was light, we bore up to round the South and West end of Albemarle Isle, called, by the Buccaneers, Christopher's Point. Within a sew miles of it, the Latitude was, by observation, 0° 55′ 14″ South. The extremities of Albemarle Isle, bearing from East 22° South, to North 10° East; and of Narborough Isle from North, to North 20° West.

A large bay opened to our view, which was formed by March 23. the South and West points of Albemarle Isle, and the East part of Narborough Isle, having received originally from the Buccaneers the name of Elizabeth Bay. As it is very capacious, we conjectured that we should find good anchorage; I therefore accompanied the chief mate to examine it, but we could find no bottom for two leagues at the distance of a mile or a mile and an half from the shore, with one hundred and sifty sathom of line. The inhospitable appearance of this place was such as I had never before seen, nor had I ever beheld such wild clusters of hillocks, in such strange irregular shapes and forms, as the shore presented, except on the fields of ice near the South Pole. The base appeared to be one entire clinker to a considerable distance

from the water-fide, and the little verdure that was visible was on the tops of the hills, which were crowned with low, shaggy bushes, that gradually diminished in quantity as they hung down the declivities; and were fometimes divided by veins of an hard, black, shining earth, which, at a small distance, had the appearance of streamlets of water. The ftorm peterels accompanied us in great numbers: but the wind coming right out with a current or tide, that was fo rapid, as to be attended with fome degree of danger, we gave up our defign of reaching the head of the bay, particularly as night was approaching, and darkness would have overtaken us. When I returned on board, I found the ship laying between two winds, and becalmed within half a mile of the shore, where no bottom could be obtained with one hundred and fifty fathom of line. In this fituation we were near an hour, with flaws of wind all round the compass, and heavy showers. At last, we caught a Southerly wind and made fail to the Westward, and when clear of the shore, hove to for the night. The weather was dark and gloomy, with heavy dews and a strong foutherly current; fo that at day-light we were fet nearly as far to the South as we were on the preceding noon. noon our Latitude was oo 35' 6" South: the extremities of land bearing from North 12? East, to East 37? South.

In the evening we got well up with the South end of Narborough life, and stood along to the North Westward, by the West shore. The current or tide had now changed its course, and set, from the West and South, to the Northward, directly on that ifle, and the night proving calm, with fome difficulty we cleared it; for we could not find any bottom at the distance of half a mile from the shore, with one hundred and fifty fathom of line. At the return of day the weather was dark and cloudy, with lightning in the South East. At noon I observed on the Equator, the extreme points of Narborough Isle, bearing from South 21° East, to South 52° East. The North West Cape of Albemarle Isle, (which I have named Cape Berkeley, from the honourable Captain Berkeley), bearing East 4? North, North end East 27? North. The North point of land in fight, bearing East 36? North, and the Rodondo Rock North 5? East, at the distance of five or fix leagues.

I fent away a boat in the forenoon to found a large bay, formed by the North end of Narborough Isle and Berkeley point, (which I have named Banks's Bay in honour of Sir Joseph Banks), or under Berkeley point, in order to discover a place of anchorage: the boat, however, did not

T

gct

get into the bay; but rowed under the North point of Albemarle Isle, where the party landed, and returned in the evening. They found this part of the Isle equally inhospitable as the Southern part of it: but had procured a few rock-cod, with some hump-back turtles, and saw a considerable number of seals.

Narborough Isle is the highest land among the Galipagoe Islands, lying near the center of Albemarle Isle, which almost furrounds it, in the form of two crefcents, and making two bays. The apparent point of division of these islands, is so low on both, that I am in doubt whether they are feperated. On the next morning we faw spermaceti whales, we killed feven and got them along fide; Rock Rodondo bearing East 229 South, the Northernmost land bearing East 189 South, and the South West land bearing South 28° East. The weather was hazy, and the Latitude by observation April 8. 00° 27' 13" North. Here we cruifed till the eighth of April, and faw spermaceti whales in great numbers, but only killed five, of which we fecured four. The current ran fo strong to the Westward, and the winds were so light, that after laying to, to secure the whales and cut them up, we were feven days in returning to the ground from whence

W

we drifted. In the winter feafon, when the winds are more fresh, these difficulties might not occur, otherwise, it would be impossible for any vessel, which was not a very prime failer, to whale here with fuccess; though at a certain season any quantity of fperm oil might be procured. oldest whale-fishers, with whom I have conversed, as well as those on board my ship, uniformly declared that they had never feen spermaceti whales in a state of copulation, or fquid their principal food in shoals before; but both these objects were very common off these isles, and we frequently killed the latter, of four or five feet in length, with the granes. Young spermaceti whales were also seen in great numbers, which were not larger than a fmall porpoife. I am disposed to believe that we were now at the general rendezvous of the spermaceti whales from the coasts of Mexico, Peru, and the Gulf of Panama, who come here to calve: as among those we killed, there was The fituation I recommend to all but one bull-whale. cruizers, is between the South end of Narborough Isle and the Rock Rodondo: though great care must be taken, not to go to the North of the latter; for there the current fets at the rate of four and five miles an hour due North. Narborough Isle falls gradually down to a point at the North, South, and East ends, and may be equal in produce to any of the neighbouring isles; but of this I can only

1794.

T 2

con-

2794. conjecture, as I did not myfelf examine it; nor does it appear that the Buccaneers ever landed upon it.

The Rodondo is an high barren rock, about a quarter of a mile in circumference, and is vifible as far as eight or nine leagues, has foundings round it at the distance of a quarter of a mile thirty fathom. Here our boats caught rock-cod in great abundance. I frequently observed the whales leave these isless and go to the Westward, and in a few days, return with augmented numbers. I have also seen the whales coming, as it were, from the main, and passing along from the dawn of day to night, in one extended line, as if they were in haste to reach the Galipagoes. It is very much to be regretted that these isless have to this period been so little known but only to the Spaniards.

Though we met with so strong a current, it did not dishearten us, as we sound, by keeping between the North point of Narborough Isle, and North point of Albemarle Isle, and not going to the Northward of the latter, that we were able to maintain our ground; and the hope which now possessed us of making a very successful voyage, dispersed every complaint of bad bread and short allowance, which were no longer considered either with regret or impatience.

We

We recovered the fishing ground after having been driven off during four days, and found as great plenty of whales as when we left it. We now faw a ship in shore, who failed well, and was heavy mettled as we conjectured from the report of a gun. I discovered with the telescope that she was French built, and from the intelligence communicated by the Spaniard we fell in with off the Gulf of Guatamala, on the Coast of Mexico, we had every reason to believe that she was one of the French ships which he mentioned as being in these feas. We kept standing in with the shore to reconnoitre her, having great confidence in the failing of our own veffel. During the evening, night and morning, we had alternately heavy fogs, light winds and calms. At nine A. M. the weather became clear. I now food towards the fail, but the nearer I approached the more I suspected her to be an enemy. I then ftretched away to the Southward, when the carried every thing after us, and getting a strong Northerly breeze, which she brought up with her, over-reached us very fast. 'Ve made all the fail we could from her. (our Latitude at noon of 19' 52" North.) but I entertained little or no hope of escaping: we therefore cut down the stern, in order to get out two threepounders, which were all the great guns we had, and put ourfelves

1794. April 8.

ourselves in the best posture of defence in our power. Finding at four o'clock in the afternoon that the ftill gained ground upon us, but would not be able to get up with us till it was dark, we all agreed to a man, to heave to, and if she proved an enemy, to board her; as fuch a desperate proceeding would be altogether unexpected, we thought it would afford fome of us a better chance of escaping, than by a more regular engagement. As to myfelf, death, in almost any shape would have been far preferable than falling again into the hands of the Spaniards. By fun-fet, however the hip joined us, and proved, after all our alarm and preparations, to be the Butterworth of London, Mr. Sharp, from a trading voyage on the North West Coast of America, and lately from California. We were right in our conjectures concerning her appearance, as she was taken from the French in the last war. She had been fearthing for water in these isles but had found none; and was bound to the Marquifes for it, with only feven butts on board; a route of near eight hundred leagues, when there were fo many places within two days fail, where she might have found it. Mr. Sharp had fixty tons of falt in bulk, for the purpose of falting skins; and on the coast of California, he had procured an hundred tons of oil from the fea lion and fea elephant; and he added, that he also might have procured ten thousand tons of oil from the same animals, if he had possessed a sufficient number of casks to have contained it.

1794.

I recommended him to proceed to James's Isle, and offered him a copy of a chart, which I had received from Mr. Stephens, which would direct him to the watering place, described by the Buccaneers, whose information I had no reason to doubt: but if he had no faith in it, he might go to Isle Cocas or Quibo, where I had procured plenty; but no persuasion of mine, however, had any weight, as his principal object appeared to be that I should accompany him. In addition to my other inclinations to render him every service in my power, the several acts of civility I had received from Mr. Perry of Blackwall, one of his owners, had the greatest weight with me; and understanding his intention was also to continue in company to our arrival in England, I undertook to shew him the way into port.

In confequence of light winds, thick weather and strong Northerly currents, we were driven as far North as 1° 5', and faw Culpepper's Isle, which ries to a considerable height, though it is of small extent; but the weather was

fo hazy, and we were at fuch a diffance, that I am not qualified to give a further account of it.

Though our thips were excellent failers, we were fifteen days in getting into James's Bay; they alternately had the advantage of each other; but the Rattler was entirely out of trim, the fore-hold being filled with oil. The Butterworth had fo far got the advantage to windward, as, at one time, to be within a few miles of the anchoring ground; and we could only fee her top-gallant fails; she bore up to join us again, with only three butts of water on board. At this time we were close under Abington Isle, which is very fmall, and was well known to the Buccaneers; and, according to my observation, is in Latitude of 33' North, and Longitude 90° 45'. It is high towards the South end, which has a very pleafant appearance, and where is the only bay or anchoring place in the ifland. The North end is low, barren, and one entire clinker, with breakers stretching out to a confiderable distance. I fent a party in the boat to round it, where they caught plenty of small fish with their hook and line. They also landed on the island and found both tortoifes and turtles. This day we also faw Bindloes Isle, which is a fmall, rugged spot, laying to the Southward and Eastward of Abington life, about the mid-way between it and James's Isle.

On

On the twenty-fourth, in the very early part of the afternoon, we came to an anchor at the North end of James's Isle, a little to the South of Fresh-water bay, where the Butterworth followed us; Albany Isle bearing North 34° West; bottom of the bay East 17° South; South point of James's Isle, on with Cowley's enchanted Isle, and South part of Albemarle Isle South 24° West: North point of Albemarle Isle West 25° North.

As foon as the ship was secured, I set out with Mr. Sharp to fearch for water in Fresh-water bay, where the Buccancers had formerly fupplied themselves, but the surf prevented us from landing. We rowed close to the beach, but faw not the least figns of any spring or rivulet. Boats were dispatched from both the veffeis to different parts of the shore; and my chief mate was fent away to the South for a night and a day. On the following morning at dawn of day, the whaling-mafter was ordered to land if the furf was fallen, and fearch Fresh-water bay. He accomplished getting on shore, but found no water; and in the evening, the chief mate returned with the fame account of his unfuccefsful errand. For my own part, I never gave up my opinion that there was plenty of water in the ifle; but as neither of my boats were in a condition to encounter the leaft U bad

bad weather, I deferred taking a furvey of the ifle tili they were repaired.

Though we fent the Butterworth daily supplies of water, I did not foresee the consequence of our generosity; for from that moment, the commander never gave himself the least concern to look for any; but employed his crew in cutting a very large quantity of wood, and stocking himself with land tortoise privately, from a spot which we agreed should remain sacred, till we were ready for sailing, and then share our stock together. Indeed I not only supplied Mr. Sharp with water, but may be said also to have added to his food; for he did not know that the tortoise was an wholesome eatable till I informed him of it.

As I had at this time many reasons to doubt his continuing long in company with me, and in case of separation the Rattler had no boat belonging to her calculated to bring water any distance, it awakened my precaution to provide for any unforeseen accident should it befall us respecting that necessary article. I determined therefore, to supply him monthly throughout our voyage, and the information of this arrangement produced a better effect than I expected, as it stimulated him to search for water, which he found within two miles of his ship.

After

After anchoring and his prefent wants being accommodated, he varied so in his future plans, to his former ones proposed, that I could not comprehend he had any fixed one at all; and his conduct in general not corresponding to my ideas or expectations, I had only to lament, that after putting myself to so great an inconvenience, there was so little probability that it would be attended with any advantage to his employers. Finding my advice of no farther use I failed without him.

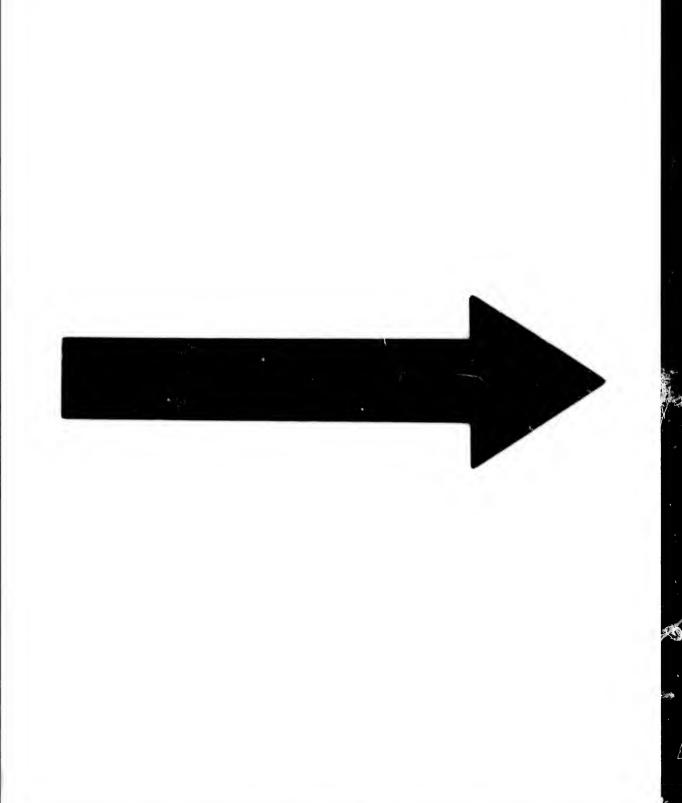
As foon as a hoat was repaired, I fet out to furvey the South East part of this and Albemarle Isle. On reaching the South point of James's Isle, I got fight of three other ifles which I had not feen before, nor can I trace them in the Buccaneers accounts, no more than the isle which we faw to Westward, when at anchor in Stephens's bay, Chatham Isle. These three isles now seen, I named after the admirals Barrington, Duncan, and Jarvis. The two Northernmost, which are nearest to James's Isle, are the highest, and presented the most agreeable appearance, being covered with trees. The Southernmost, which I named Barrington Isle, is the largest and was the greatest distance from me, it is of a moderate height, and rises in hummocks; the South end is low, running on U 2 a parallel

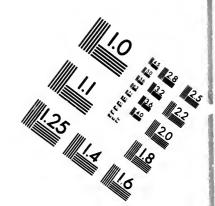
1794.

a parallel with the water's edge. We did not land on either of them. In this expedition we faw great numbers of penguins, and three or four hundred feals. There were alfo finall birds, with a red breaft, fuch as I have feen at the New Hebrides; and others refembling the Java sparrow, in shape and fize, but of a black plumage; the male was the darkeft, and had a very delightful note. At every place where we landed on the Western fide, we might have walked for miles, through long grafs and beneath groves of trees. It only wanted a ftream to compose a very charming landscape. This ifle appears to have been a favourite refort of the Buccaneers, as we not only found feats, which had been made by them of earth and ftone, but a confiderable number of broken jars feattered about, and fome entirely whole, in which the Peruvian wine and liquors of that country are preferved. We also found some old daggers, nails and other implements. This place is, in every respect, calculated for refreshment or relief for crews after a long and tedious voyage, as it abounds with wood, and good anchorage, for any number of ships, and sheltered from all winds by Albemarle Isle. The wateringplace of the Buccaneers was entirely dried up, and there was only found a fmall rivulet between two hills running into the fea; the Northernmost of the hill forms the South point of Fresh-

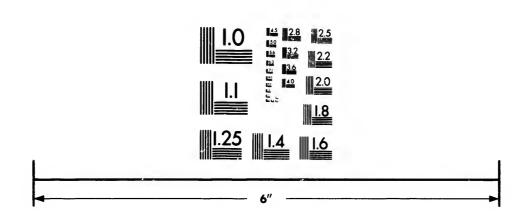
water

water bay. Though there is a great plenty of wood, that which is near the shore, is not large enough for any purpose, but to use as fire-wood. In the mountains the trees may be of a larger fize, as they grow to the fummit of them. I do not think that the watering-place which we faw, is the only one on the island; and I have no doubt, if wells were dug any where beneath the hills, that it would be found in great plenty: they must be made, however, at some distance from the fandy beach, as within a few yards behind them, is a large lagoon of falt water, from three to eight feet in depth, which rifes and falls with the tide; and in a few hours a channel might be cut into it. The woods abound with tortoifes, doves, and guanas, and the lagoons with teal. The earth produces wild mint, forrel, and a plant refembling the cloth-tree of Otaheite and the Sandwich Isles, whose leaves are an excellent fubftitute for the China tea, and was indeed preferred to it by my people as well as myfelf. There are many other kinds of trees, particularly the moli-tree, mentioned by Mr. Falkner, and the algarrooa, but that which abounds, in a fuperior degree, is the cotton tree. There is great plenty of every kind of fish that inhabit the tropical Latitudes; mullet, devil-fish, and green turtle were in great abundance. But all the luxuries of the fea, yielded to that which the island afforded us in the land tortoife, which 1794-





# IMAGE EVALUATION TEST TARGET (MT-3)



Photographic Sciences Corporation

23 WEST MAIN STREET WEBSTER, N.Y. 14580 (716) 872-4503

which in whatever way it was dreffed, was confidered by all of us as the most delicious food we had ever tasted. The fat of these animals when melted down, was equal to fresh butter; those which weighed from thirty to forty pounds, were the best, and yielded two quarts of fat: some of the largest, when standing on their feet, measured near a yard from the lower part of the neck. As they advance in age their shell becomes proportionably thin, and I have feen them in fuch a state, that a pebble would shatter them. I falted feveral of the middle fize, with fome of the eggs, which are quite round, and as big as those of a goose, and brought them to England. The most extraordinary animal in this island is the sea guana, which, indeed abounds in all these isles. We did not see the land guana in any of the isles but James's, and it differs from that which I have feen on the coast of Guinea, in having a kind of comb on the back of its neck.

These isses deserve the attention of the British navigators beyond any unsettled situation: but the presence must be given to James's Isle, as it is the only one we found sufficient fresh water at to supply a small ship. But Chatham Isle being one of the Southernmost, I recommend to be the first made, in order to ascertain the ships true situation

¥794.

fituation, in which you may be otherwise mistaken, from the uncertain and strong currents, as well as the thick weather which is so prevalent there. As it stands by itself there is no danger, and in Stephens's bay, thirty or forty fail may ride in safety, besides those which might go into the cove. Vessels bound round Cape Horn to any part North of the Equator, or whalers on their voyage to the North or South Pacific Ocean, or the Gulf of Panama, will find these islands very convenient places for resisting and refreshment. They would also in future serve as a place of rendezvous for British sishing ships, as they are contiguous to the best sishing grounds.

CHAP.

## CHAPTER X.

THE RATTLER LEAVES THE GALIPAGOE ISLES AND COAST OF PERU, FOR THE ISLES SAINT FELIX AND SAINT AMBROSE, ON THE COAST OF CHILL: FROM THENCE SHE ROUNDS CAPE HORN, ON HER PASSAGE TO ISLE SAINT HELENA, IN THE ATLANTIC OCEAN.

May 13. ON the thirteenth of May, having over-hauled the rigging, caulked, wooded, &c. we fet fail with the intention to cruize for feven days off Rock Rodondo, and then to proceed to the Isles Saint Felix and Saint Ambrose, on the coast of Chili. We accordingly hove to for the night, off the North end of Albemarle Isle, and as break of day, saw several spermaceti whales, of which we killed two. The winds had set in from the Southward and Eastward, with a strong Northerly current; so that all our endeavours were in vain to get to the Westward and round to the South,

South, without wasting as much time as we had before done, to get to the Eastward, when we wanted to reach James's Isle. From the South the current set from three to four miles an hour, due North, and we had in general, thick, foggy weather. We frequently faw whales; and on the 16th of May, got fight of Wenam's Isle, bearing West North West, seven or eight Leagues. It is small, but of confiderable height, like Culpepper's Isle, and I make it in Latitue 19 21' North, and Longitude 919 45' West. The time of our proposed cruize off these isles was expired, and the winds obliged me to fland away to the Eastward and Northward, with the strong current setting against me, to the Westward and Northward; so that I was sifteen days making Cape Blanco, the South Cape of the Gulf of Guiaquil, a distance we had run before in four days. Half way over we fell in with a body of spermaceti whales, we got up with them, though not without some difficulty, and killed three, but were fo unfortunate as to have two boats stove in the struggle

Within Cape Blanco, we saw a fail crouding every thing from us, which induced us to conjecture that it was no longer peace between Great Britain and Spain. But this veffel was too far up the Gulf, as well as in

X

1794.

May 15

too

too shallow water for us to follow her. On the following June 5. morning, being the fifth of June, we got a steady wind from the South West, but as we distanced the shore and Southerd our Latitude, it hauled to the South East, encreasing daily in strength, with an heavy sea. The weather was sometimes squally, with srequent showers of rain; and when we got into Latitude 17° South, and Longitude 90° West, the wind hauled well to the East.

On the 19th of June, when we were in Latitude 24°, and Longitude 90° 30′, an heavy gale of wind blew from the Northward. From the time of our leaving Cape Blanco the ship had made water, which now began to gain on us: and in the afternoon of the twenty-first, in a violent squall of wind and rain, our fair weather top-fails and courses were blown to pieces, and having neither canvas or twine to repair them, we were under the necessity of bending our best and only suit.

At night, being in the supposed situation of Saint Felix and Saint Ambrose Isles by different navigators, we have to till day-light, and then seudded till night and again have to, as we did, on the succeeding night, at which time the weather moderated. Having now run down both to the

East and West in the supposed Latitude of these isses. I am convinced that there are no other near this situation than those I visited in my outward-bound passage; and where I was at this time determined to land a party for the purpose of salting and drying seal-skins; intending then to proceed to the Eastward as far as Easter Isle, to search for isses mentioned in the following extract of a letter in the possession of Philip Stephens, Esq., and of whose existence I entertain not the least doubt, as in their description they differ much from Easter Isle, which I visited with Captain Cook, there not being a tree on it.

#### EXTRACT.

16th September, 1773.

The Achilles left Calloa the feventh of April, and arrived at Cadiz the tenth, by which we learn that the frigate Le Lievre (the Hare) had discovered five islands in the South sea, in about  $27^{\circ}$  of South Latitude; that one of them was considerably large, and inhabited by Indians somewhat tractable, and governed by a chief. They have hatchets and other utensils, which they say the English left there three months before the Lievre arrived there."

### EXTRACT.

27th September, 177 ..

"The tenth inftant came into Cadiz, the merchant thip Achilles, which left Calloa off Lima, the feventh of X 2 April

194

April last, This vessel brought news to the court of the discovery, and the taking possession, in the name of the King, of several small islands in the South seas, to 27° of Latitude South of Lima. There is one island rather large, and has an excellent harbour. This island they have called Saint Charles; and the discovery was made by the King's frigate the Eagle, which the Viceroy of Peru sent upon that expedition. They say that these islands are inhabited by savage Indians, but that they were very well disposed; and that the country abounded with wood, sowls, hogs, and certain roots of which they made bread, perhaps cassada."

"It would appear that the court means to make use of this discovery; and that they mean to build forts thereon, and to establish a communication between these islands, and the continent of South America. It is probable that the samous Mr. Hudson had discovered these isless in his voyage round the world, and that the largest of them are called Davis's land. What renders this conjecture more probable is, that they sound the interior inhabitants possessed of hatchets, spades and loos."

Roggewein's

Roggewein's account of an isle in this Latitude, differs fo much from Easter Isle, that I cannot suppose it to be the same. Mr. Waser, who was surgeon with Captain Davis, in 1685, and after whom land in this Latitude is named, differs very widely from Roggewein's account, and also Captain Cook.

If I had not found these isles, the potatoes which I entertained the hopes of procuring at Easter Isle, would have enabled me to lengthen my voyage, and to double Cape Horn in the summer scason.

On the twenty-fecond at noon, we made the Isles Saint Ambrose and Saint Felix, and prepared every thing for landing. During the last twenty-four hours, the wind had hauled to the Southward, and we had to beat up against it. Throughout the night it blew very strong in squalls, while the ship laboured very much, and the leak encreased so as to keep both pumps employed. By the quantity of water perceived in the hold, we suspected that it rushed in forward, and that part of the wooding ends were started.

June 22.

On the North fide of the Westernmost isle, at half a mile diftance from the shore, there was fafe anchorage, with a foutherly wind, which now blew: but as we had fo lately experienced an heavy Northerly gale, which is the prevailing wind in winter, and blows directly into the anchoring birth, the general opinion was to make full back to the Northward, to get into better weather or in with the main land, and endeavour to ftop the leak.—In fliort, any fituation however inconvenient, or even dangerous, was preferred by the whole crew, to the putting into a Spanish port, and trusting to the tender mercies we might find there. It becomes an act of justice in me to declare that, in every awkward and unpleafant circumstance, in which we sometimes found ourselves, every person on board, from the whaling-mafter to the lowest seamean, manifested a perfect confidence in me, and paid an implicit obedience to my opinion.—But the superstition of a scaman's mind is not eafily fubdued, and it was with fome difficulty that I could preferve an hen who had been hatched and bred on board, and who at this time was accompanied by a finall broad of chickens, from being destroyed, in order to quit the ill omen that had been occasioned by the unexpected crowing of the animal during the preceeding night.

On the twenty-third, Latitude 26° o', the weather moderated fo much as to afford an opportunity of examining the leak, when we found the lower check of the head loofened, and the wash-boards of the starboard check, entirely washed away; the oakum worked out of the wooden ends, so as to admit an arm-full to be stuffed in by hand, and no one was yet convinced but that the plank had started from the stem. We made our utmost exertions to get every thing aft, in order to raise the leak above water: and here, to add to our disappointment, it became necessary, for want of food to sustain them, to kill our small stock of pigs which had been reserved to regale us on our homeward passage round Cape Horn.

By the twenty-seventh we had returned again to the Northward as far as 18° South, when we finished caulking and leading over the leak, the only method we had of securing it, having neither pitch, tar, or rosin in board, our marine stores being all expended. Our bread was not set to eat, and our other provisions so short, that owing to its bad qualities we could scarce exist on it: thus situated, we proposed as our last trial in these seas, to continue on to the Northward till we made the land, in hopes to fall in with

1794. June 23

27.

with some European vessel to obtain supplies to enable us to wait for a more savourable period to round Cape Horn.

How far I may be right in my conjecture must be decided by future trials, but I am very much disposed to believe, that the tar we had on board was of a bad quality, and destroyed not only the copper but iron, and was, in some degree, the cause of our leak: for the copper, wherever it was paid with it, was become as thin as paper, and the copper-headed nails, as well as those of iron, had received considerable injury.

Jane 29. G., the twenty-ninth we reached as far Northward as 16° 50' South, and made the coast of Peru; on the thirtieth at noon we were within a few miles of the shore, and not seeing any ships, we conceived our opinion of a war with Spain was confirmed, and the only rational alternative left us, was to brave all the difficulties that we experienced and was surther threatened with; and force ourselves as soon as possible out of them, by losing no time in getting round the Cape into the Atlantic; this being determined we took our departure for England. As we stretched to the Southward, the wind hung more to the Eastward of South, than on the former part of our voyage.

When

When we were in Latitude 24°, a very fingular circumstance happened, which as it spread some alarm among my people, and awakened their fuperstitious apprehensions, I shall beg leave to mention. About eight o'clock in the evening an animal rofe along-fide the ship, and uttered such fhricks and tones of lamentation fo like those produced by the female human voice, when expressing the deepest distress, as to occasion no small degree of alarm among those who first heard it. These cries continued for upwards of three hours, and feemed to encrease as the ship sailed from it: I conjectured it to be a female feal that had lost its cub, or a cub that had lost its dam; but I never heard any noise whatever that approached so near those sounds which proceed from the organs of utterance in the human species. The crew confidered this as another evil omen, and the difficulties of our fituation were fufficient, without the additional inconvenience of these accidental events, to cause any temporary depression of those spirits which were so necessary to meet the distresses we might be obliged to encounter.

As we failed up the coast of Chili and Peru, from the Latitude 38: South, we never had occasion to reef from the strength of the wind; while the barometer, from that Y Latitude,

Latitude, flood mostly at 29-9, and the thermometer at 60, rifing gradually till in the Latitude of 1? 30' South, till it reached 72; but in the evening, it was generally below fummer heat in England. Along the whole of this coast, the dews were very heavy during the night: and in proportion as they were heavier, the fucceeding day was more or less clear. At the full and change of the moon we perceived no dew, which appeared to be supplied by an heavy drizzling rain and mifty weather. The morning, evening, and night, were always cloudy, but the middle of the day was generally clear, fo that I feldom enjoyed a diffinet view of the Cordileras des Andes. The miftiness of the early part of the day, proceeded from the fun rifing behind the Andes. and the clearness of the noon was occasioned by the fun, which had then over-topped the mountains; but I am yet to learn the cause of the haziness of the evening.

The currents on this coast are very irregular. I tried them several times, and sound that they set as often one way as the other, and generally from half a mile to two miles an hour. The set, may at all times be discovered by observing the direction of large beds of small blubber, with which this coast abounds, and from whence the water derives

derives a colour like that of blood; I have fometimes been engaged for an whole day in paffing through the various fets of them.

The fish, common to this coast, are dolphins, and all those which inhabit tropical Latitudes; and in calm nights, there are seen large shoals of small fish which have the appearance of breakers. Of turtle, we saw none till we were North of Lima, they were of that kind called the loggerhead, and North of the Equator we sound the hump-backed species on the surface of the water in great numbers. We frequently took out of the scale and porpoises large quantities of squid, which is the food of the spermaceti whales, and at times we saw many devil-sish and sun-sish, the latter of which proved an agreeable and wholesome addition to our daily sare.

All the birds which are usually seen at sea in similar Latitudes are to be found on this coast. There are also the Port Egmont hen and albatross, which are generally supposed to be the constant inhabitants of colder climates.

We

We fometimes passed great numbers of finall birds, lying dead on the water; a circumstance for which I am not able to affign a probable conjecture. The greatest number of pelicans appeared off Lobas le Mar, and if that place should be their constant resort, they will, in thick weather, deter-

mine the vicinity of the island.

I tried for foundings, in many parts of the coast, at the distance of five and six leagues from the shore, but could not obtain any bottom with one hundred and sifty fathoms of line. In thick weather, however, when you draw near land, large quantities of sea-weed will appear, and birds, in great numbers, sitting on the water. Seals are no certain criterion for being near the shore; as I have often seen them, at the distance of an hundred and sifty leagues from land, sleeping in great numbers on the surface of the water, with the tail and one sin out of it, so as to offer the appearance of a crooked billet. On any part of the coast of Chili, or Peru, a sealing voyage might be made with great prospect of success, as well as at the Isles of Saint Felix and Saint Ambrose.

In our passage down the coast of Chili, we had South East and Easterly winds, with variable, but in general pleasant pleafant weather, accompanied with occasional showers. In Latitude 33° South, the wind Southerd on us and the next day veered to the West, and continued mostly between the West and North till we got into 47. South. It would fometimes blow, for a few hours, between the West and South West, but never continued. In the Latitudes of 48° and 49°, the winds were light for forty-eight hours in the South East quarter, with a strong Southerly current.

On the twenty-fixth of July, in Latitude 48? South, the July 26 coast of Chili presented to us a range of high mountains covered with fnow. We had now frequent showers of rain, hail and fnow, and, on the first of August, doubled Cape August 1. Horn at the distance of fifteen Leagues. During the whole of the paffage, the weather was not, by many degrees, fo bad as we had apprehended, and was much better than that we had experienced when we came from Europe.

When we had rounded the Cape, and had advanced to the North, the weather improved every hour. In the Latitude 492, the wind blew for twenty-four hours in the South East quarter, with delightful weather. Our spirits as may be supposed, were greatly cheared by such a favourable

favourable passage, and were in a state to be enlivened by the fea-birds who slew twittering around us.

During the fucceeding twenty-four hours, the winds varied from North West to North East, and became at last very changeable. The past hour we were hurried along by a strong gale, and the next at rest in a dead calm. At noon our Latitude was 47° 30′, Longitude 48° 40′, with a very heavy irregular sea, in which the ship greatly laboured: This lasted, however, but for a sew moments, when an heavy gale from the South West sprang up, which was accompanied with rain, hail and snow.

Under receied fore-fail, and close-receied main-top-fail, all the fail we could carry, we shaped our course, on the nearest angle, to Saint Helena, but before midnight, the sea rose to a prodigious height, broke on board of us, and stove in the dead lights, filled the after part of the ship with water, rendered useless a chronometer, a sextant, and destroyed charts and drawings that I had been seven months employed in completing: also damaged every thing in the cabin. We soon, however, sixed and secured temporary dead lights, and pumped out the water, but some of the mischief done was irreparable.

When

When we were at our greatest Southern Latitude, the thermometer stood at 42-5, and the barometer was never lower than 28-8-0. In the last gale, the thermometer stood at 38-5, and barometer 28-7-6, which was the lowest point to which it sunk during the voyage.

Between the Latitude 53? and 40? South, and Longitude 59? and 38? West, we saw large bodies of seaweed, and great numbers of birds: and on the eleventh of August, we crossed near the supposed August 11. Situation of the Isle Grande. At this time my vessel was almost a wreck, very short of provisions, and what remained in a very bad state, to which may be added an hurricane of wind and the winter season: circumstances that, I trust, will be a sufficient excuse for my not renewing my search of it as I had intended.

The wind remained in the South West quarter, during five days, at which period our Latitude was 35° 45', and Longitude 31° 22' West, when we had light and variable winds. On the eighteenth of August, at noon, the Latitude being 33° 41', the wind settled in the North East quarter, and blew a fresh breeze so sour days, but on the succeeding sour, it varied round the compass, with frequent rain. By the

18.

the last day of August, in Latitude 19°, the wind inclined to, and continued in, the East and South East quarter.

On the first of September, at Noon, we made the Island Sept. 1. of Saint Helena, after a passage of one month from Cape Horn. At this time I had no more than two of my crew, who were afflicted by the Scurvy, and the same number beginning to complain, which was not fo much owing to the length of the Voyage as to their own want of care and cleanliness after getting out of the South Seas and never shifting their wet clothes. The disease seized them in a manner very different from any appearance of this diforder which I had yet feen: they were principally affected in their hips first, and then down their legs. We had one man indeed, who was literally panie-struck by the appearance and cries of the feal in the Pacific Ocean; if we had remained twenty-four hours at fea, he would not have recovered.

## CHAPTER XI.

FROM ISLE SAINT HELENA TO ENGLAND.

AT ten in the morning of the second of September, Sept. 2. we anchored in James's Bay, Saint Helena, and found riding there, an outward-bound East-Indiaman, and an American brig, from the Cape of Good Hope to Boston. I waited on the Governor who received me with great politeness, and gave me a general invitation to his house. The fame civility I also received from the Licutenant Governor, and was offered a supply of every thing I wanted from the Company's Stores. I now became acquainted with the war between Great Britain and France; but it was very uncertain when a convoy would arrive, I determined therefore, as my veffel was a very fine failer, to make my ftay here as fhort as poffible; and accordingly,

Sept. 13. by the thirteenth, the Governor having made up his packet, we failed for England in perfect health.


On the twenty-third of September, being in Latitude 2.3 4º 38' 9" North, and Longitude 23º 22' West, the wind varied to the Westward; and on the twenty-eighth, in Latitude 24° 22' North, and Longitude 24° 3' West, it got to the Northward of West, and continued to be variable between the North East and North, North West to South West. From this time we had very changeable, squally October 11. and thick weather till we made land. On the eleventh of October, the head of our mizen-mast was gone; and on the fiftcenth, in a fquall, the head of the main-mast sprung. 15. On approaching the Western isles we housed the boats, knocked down the try works, and fresh painted the ship in order to assume as much as possible the appearance of a man of war. We faw several fail, between this arrangement and our making land, but did our utmost to avoid them.


Nov. 1. On the first of November, we made the Eddystone Light-house, and after reaching as high as we could, we hove to Dartmouth and sent the letters on shore. In the course of the night we reached Portland; and stood off and

on for day-light, when we ran up and anchored in Cowes 1794. road, Isle of Wight.

This voyage occupied twenty-two months, and after doubling Cape Horn we met only with one English and two Spanish ships in the Pacific Ocean; nor did we touch at any known port but the Rio Janeiro in going out, and Saint Helena on our return home. It is not the least of my satisfactions to mention, that except the loss of one man by an unforeseen accident, the whole of the crew consisting only of twenty-five men and boys, were preserved during this long, satiguing and perilous voyage.

FINIS.







CHATHAM BAY in the 1ste of COCAS, dis '3 or 4 miles

A The Bay we left our Hyse K-coats in and Sewest every kind or darren weeks

B. Rather Bay, not execute.



S B Part of the 18th of SOVORA Anton at 3 distributes their 12 miles

A The C Poeter in Size in this was dark.
B. The C Pentral the bote.



DIEGO RAMEREZ. Sore Legines

N.34.W.

Pars.

VIEW or the N.B. and of JAMES'S ISLAND, one of the timbings which

- chared away either as a Plantorm for Gaus or to land Stores w. but the water since then has taken a different course withths were many of their Daws such as old-lars so, also around down between the hills at C seruns over a little did of Rods. for the one the Burraneers calld riveh water Boy in which A. Albanic Isle.

  B. The X.R.point round which is a small Bay which Unlex tuto the Sea.

- D. Warr no merched a landed the soon remained of their cotteel.
- general landing There where mist benefics to set in from E A smill beach which the Bearmary has Draine made the have comme walk for miles in a Peladetial orce-
  - F Coulors instituted Isle.
    - G. Par or Menurch Iste.

one of the Galapages taken at I in Stephenss Bay CHATHAN ISLAND

K.3.4.N.

CHATHAM ISLE, one of the indepenses tolan at & to miles dis!

0/11

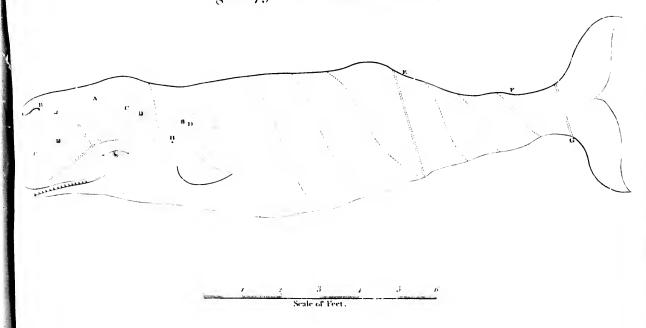
C S

A Part of the Laid side, and able thickness with A.B. Par wont part cut of and hoisted up wave, being the south of the Fish and it any shan the Fish hollow or conduct by inclination the lower abone that nave bone that nave


other Whales of frequently, the odf. Their For This species, of dud is done by the Ambergree

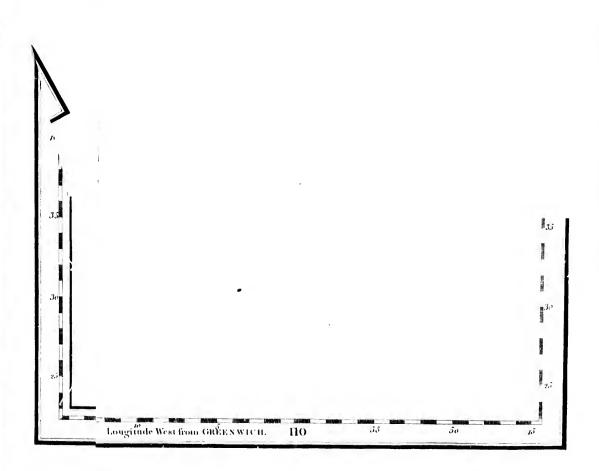
## PHYSETER, OR SPERMACETI WHALE.

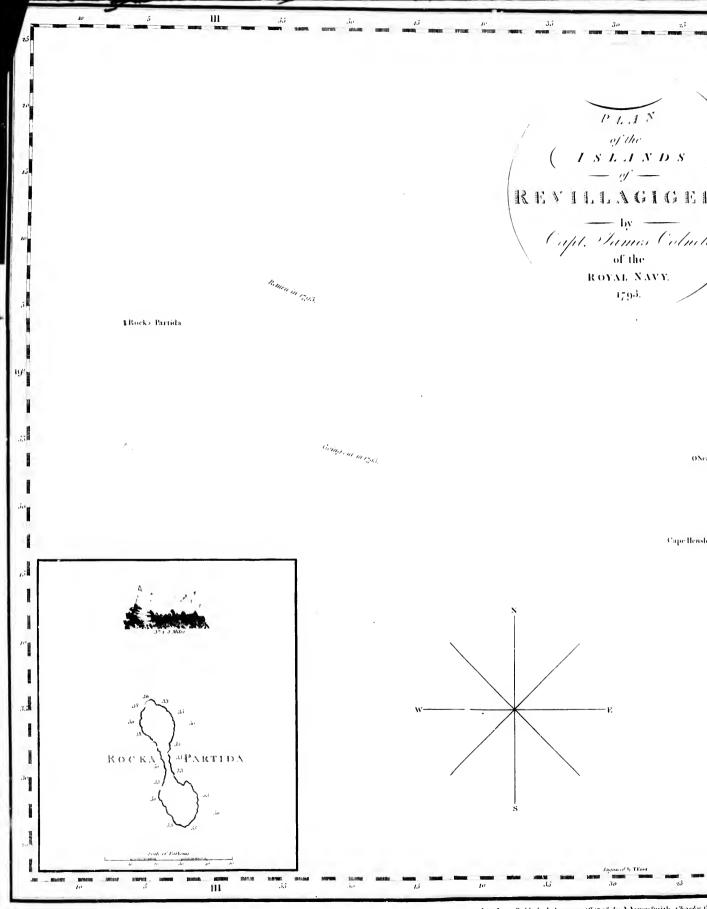
Trawn by Sinde, from one killed on the Coast of Mission, August 1793, and hoisted in on Deck.

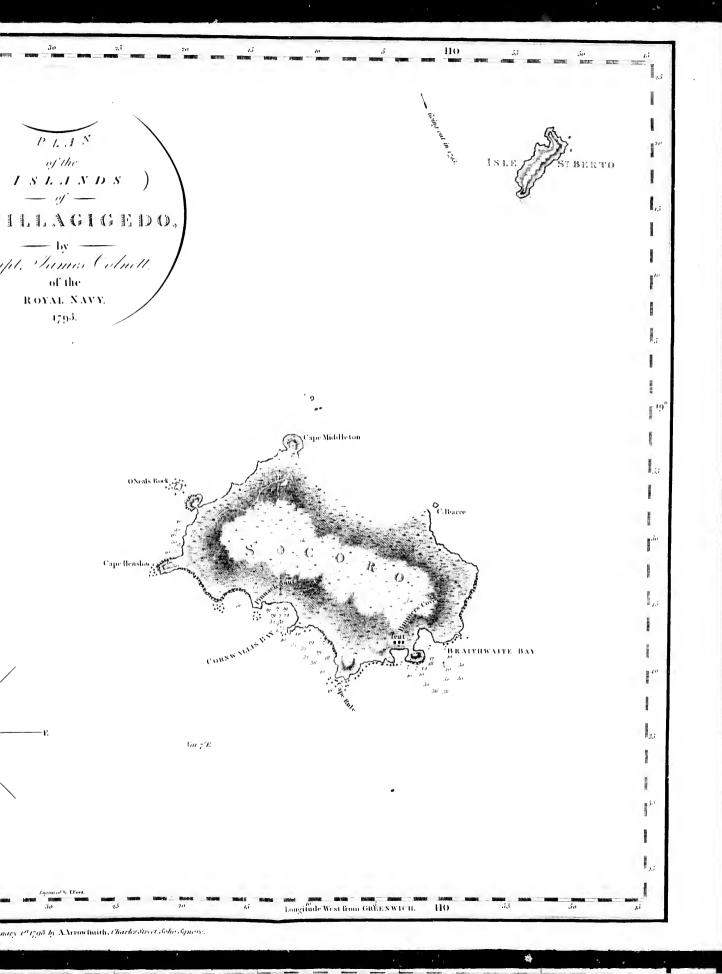


A Port of the Head-containing liquid Oil, which is covered with a black membrane. B. The Spout hole which runs horizomally along the M side, and is also seperated by the same kind of membrane. The part between the two double lines, is covered with Fat of consider ule thicknels, like that of a hog, these parts make one third of the quantity of Cil the Fish produces, of which the liquid is about one hard .  $\Delta B$  Part of the Head which of large Whales being too bulky and ponderous to be hoisted on board, is suspended in tactles and the but part out off as described thus, and the Pil bailed out with backets; but in small Wholes, the head is divided at the double line below CC. ml hoisted upon deck . 🖫 🗈 Where the tackles are toggled or hookid . DWhere the tackles are first hooked, which is called raising a 🗕 pace, being thus steadied in the tackles the head is divided at the lowest double line and were a stern till the fish is flinched,which is hue by seperating the Fat from the Body with long handled Iron Spades, as the Whale is heve round by the tackles the Fat peels If and it any Sea is on the vising of the Ship considerably expedites the business  $oldsymbol{\perp}$  E.A large lump of Fat.  $oldsymbol{\mathrm{F}}$  A smaller  $oldsymbol{\perp}$ for the Fish is flinched, or pected to E. it will no longer cant in the tackles, is therefore cut through at the first double lises and also # 6, the Tail being of no value. 🗕 ILThe Ear, which is remarkably small in proportion to the body, as is also the Eye from which a follow or concave line runs to the fore part of the head, the Eyes being proudirent enables them to pursue their Prey in a direct line, and by inclining the head a little either to the right or left to see their enemy a stern, they have only one row of Teeth, which are withe lower Jaw, with sockets in the upper one to receive them, the number depends on the age of the Fish, the lower Jaw is a solid how that narrows nearly to a point and closes under the upper, when they spout, they throw the water forwards and not upwatels like other Whales except when they are enrayed, they also spout more regular and stay longer under water the larger the Fish the more requently they spout and continue longer under water. The Tail is horizontal with which he does much mischief in defending him-All. Their Food, from all the observations I have had an opportunity of making, has been the Sepia or middle tittle Fish. 🔔 This species of the Whale, is remarkable for "its" attachment and for abiisting each other when struck with a harpoon; and more unis but is done by theloofe Fich, than those the boats are fast to, and they frequently bite the lines in two which the struck Fish is last with... The Ambergrease is generally discovered by probing the intestines with a long Pole, when the Fish is cut in two at E.



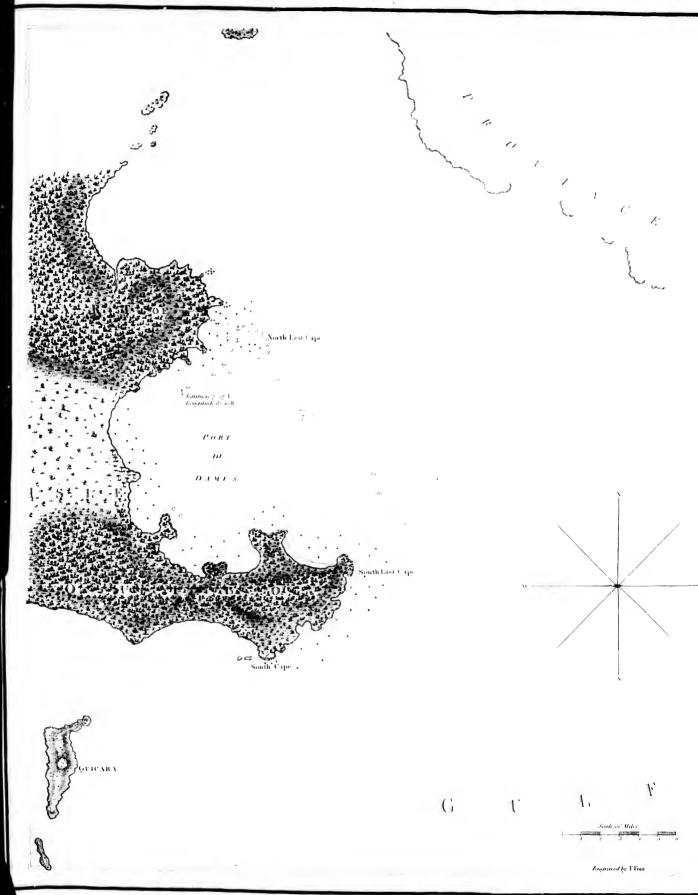








of the Anchoring Place




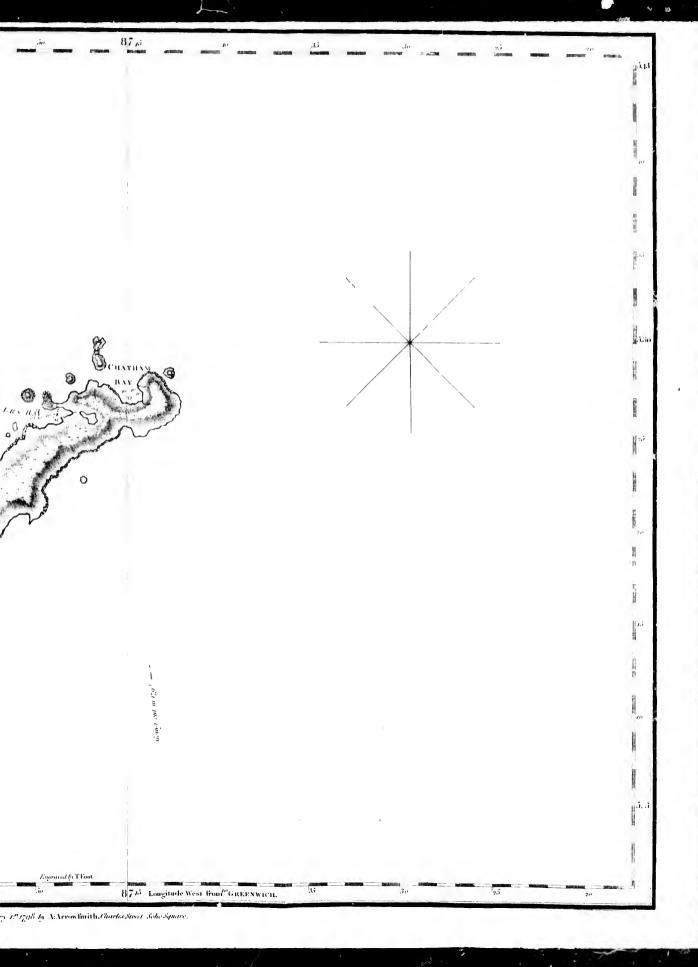
( Ph.18) of the Anchoring Place at the ISLAND CAPTE JAMES COLVETT - of the ROYAL NAVY. 1791 . Cape Maria to 0 1. 1.


Amount of the T Foot


1 The second second of the second secon The state of the same of the s State Statement State of Print Statement State


Court of the Control of the Control

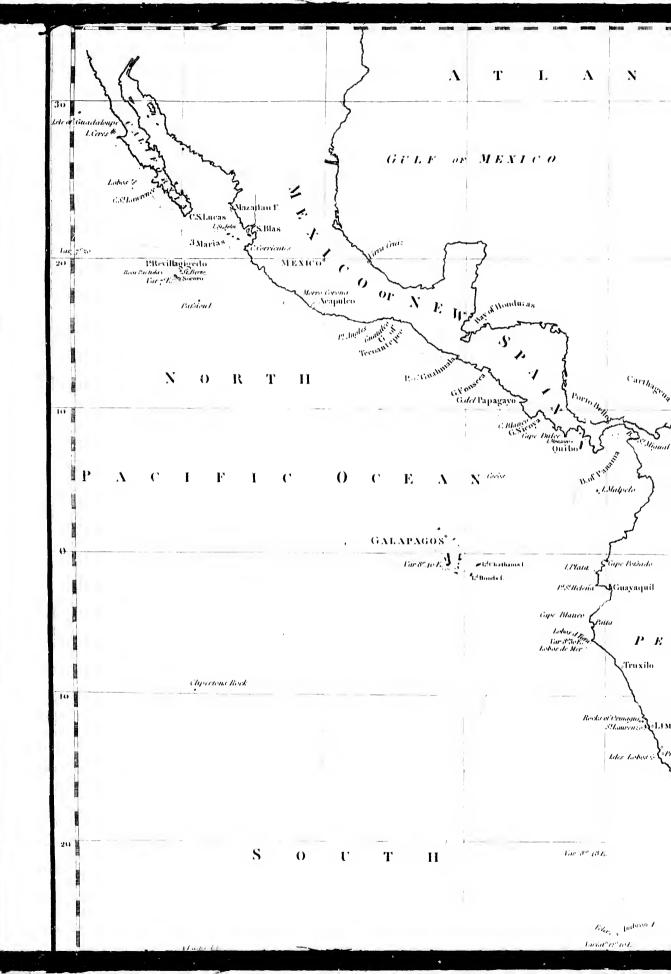


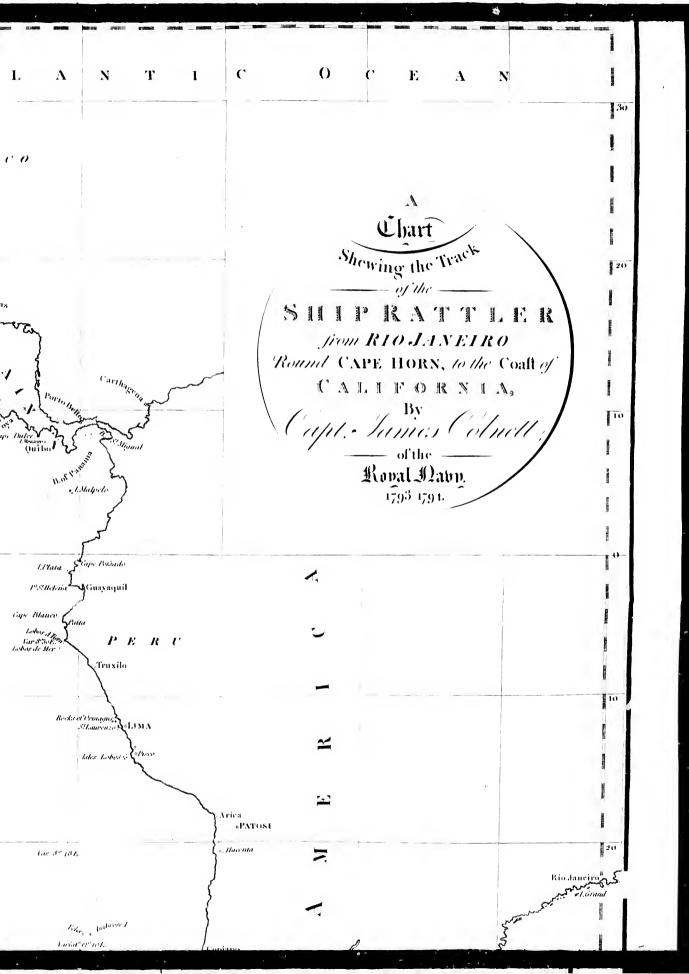


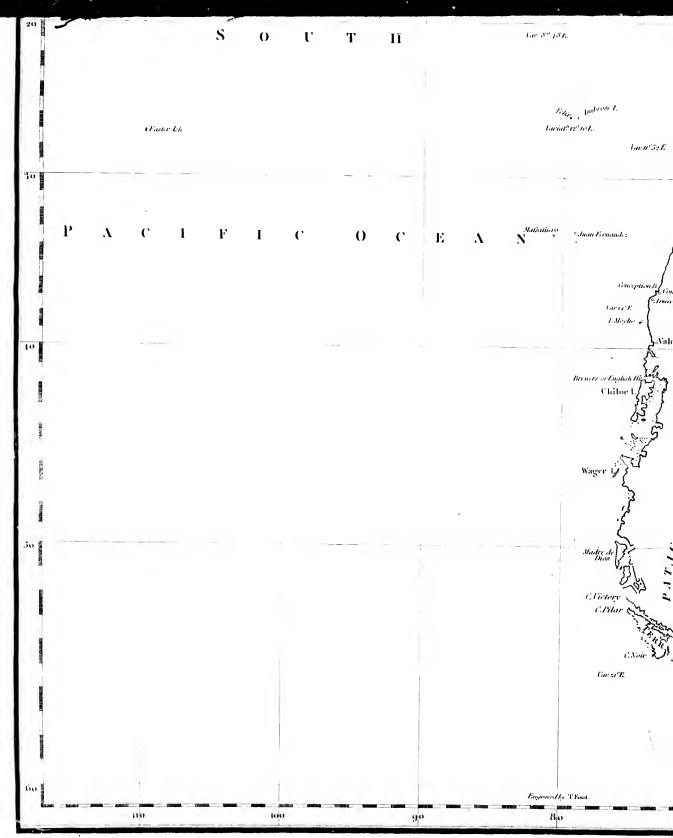


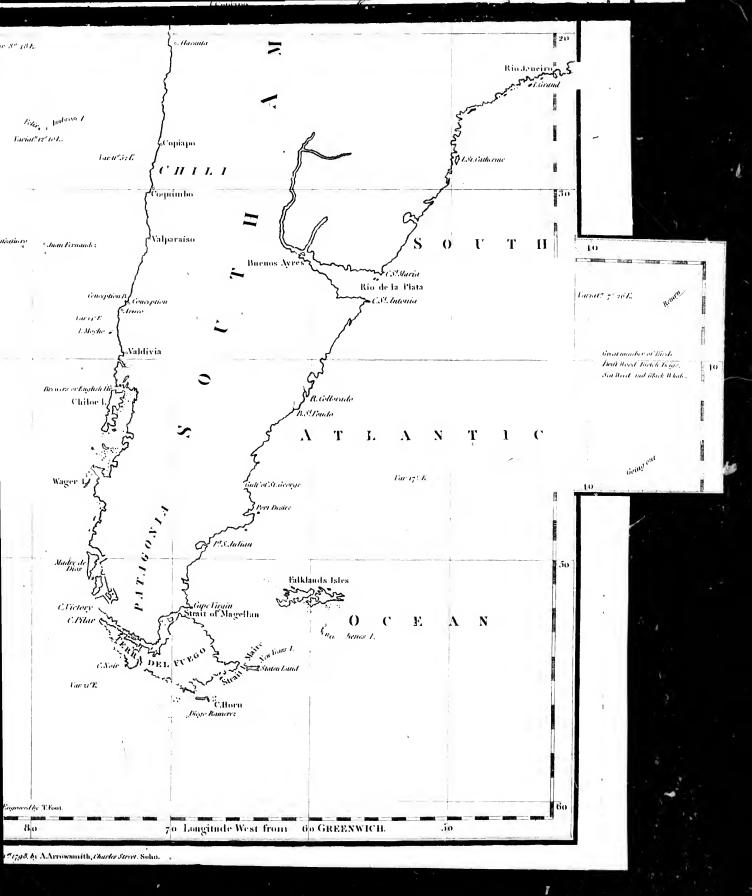


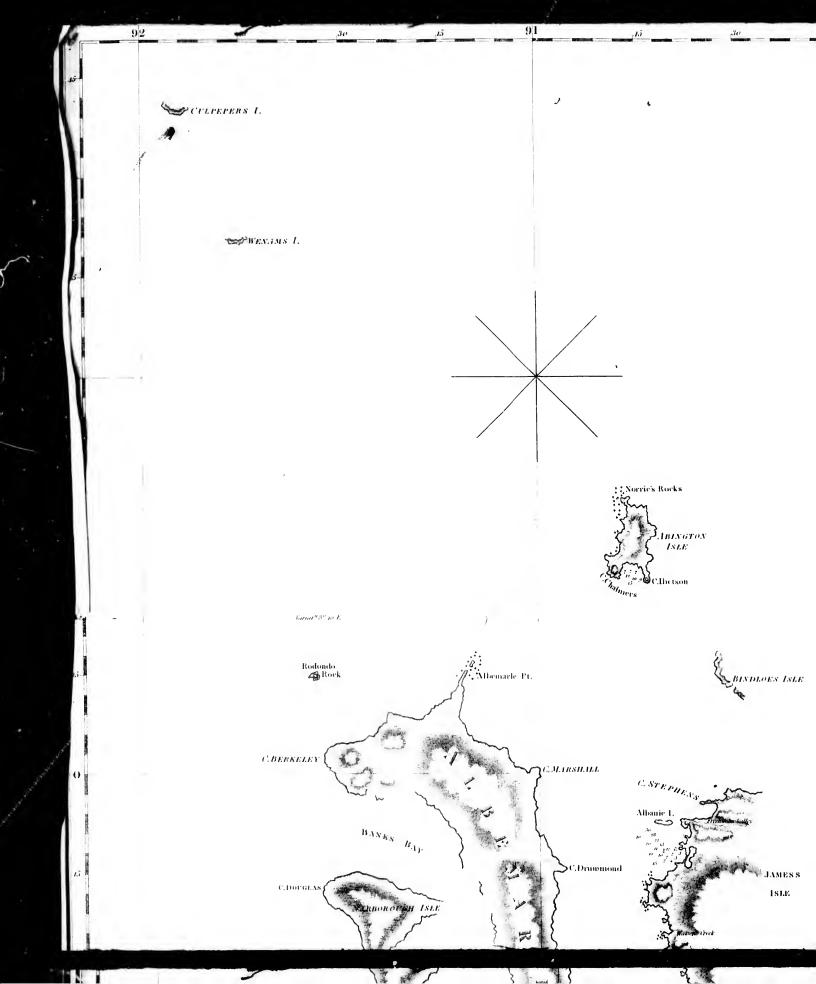


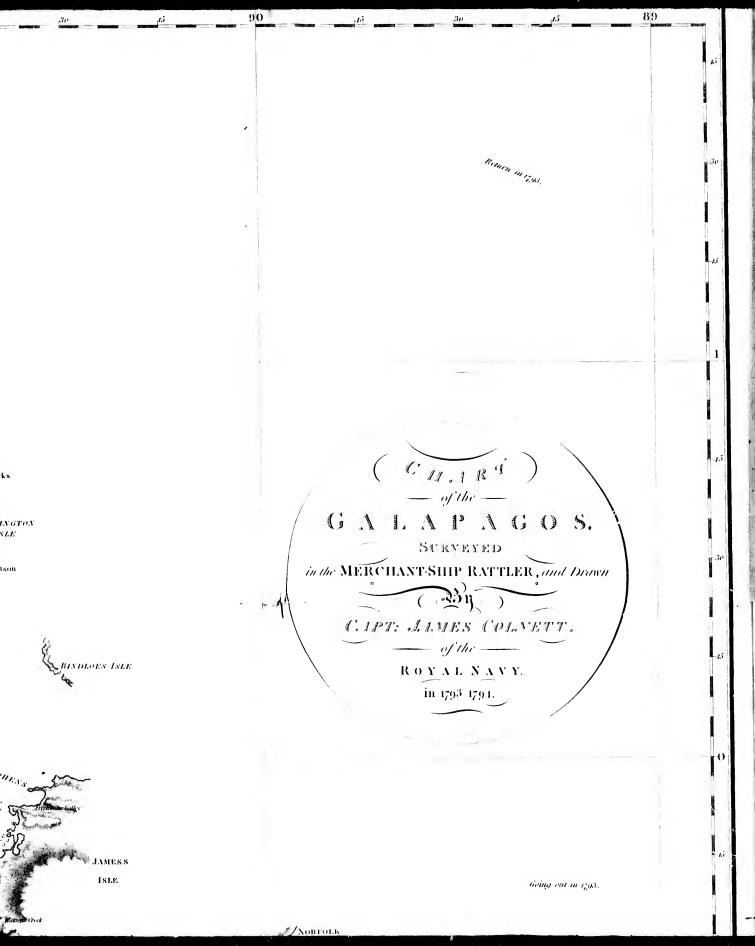





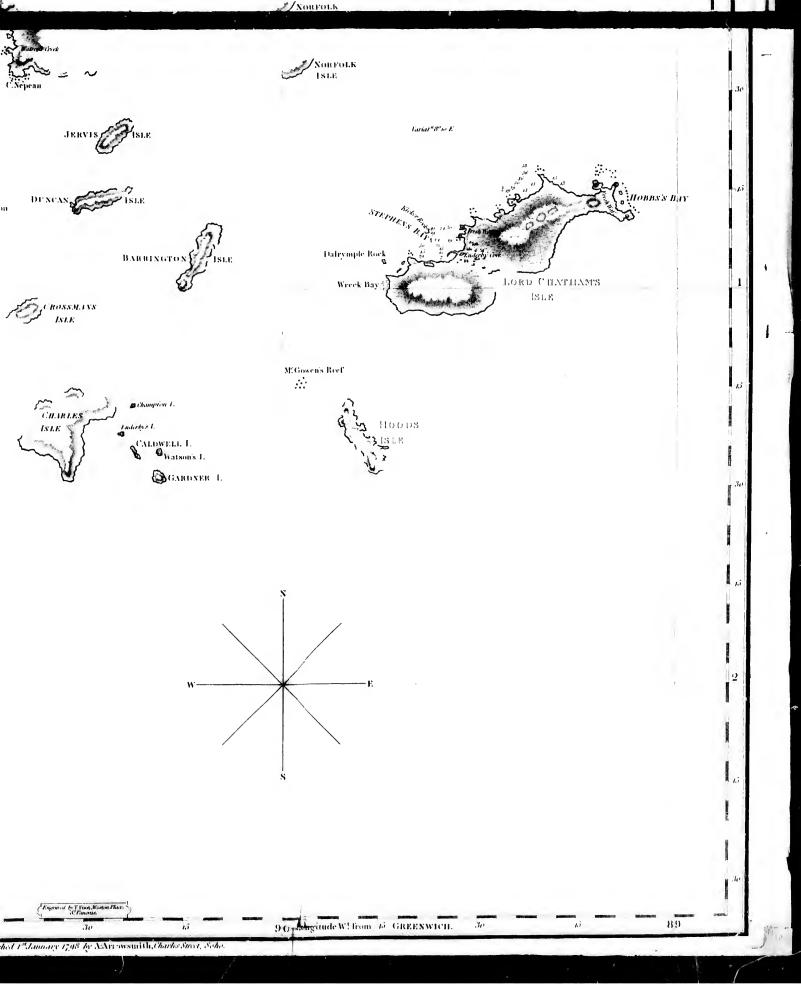






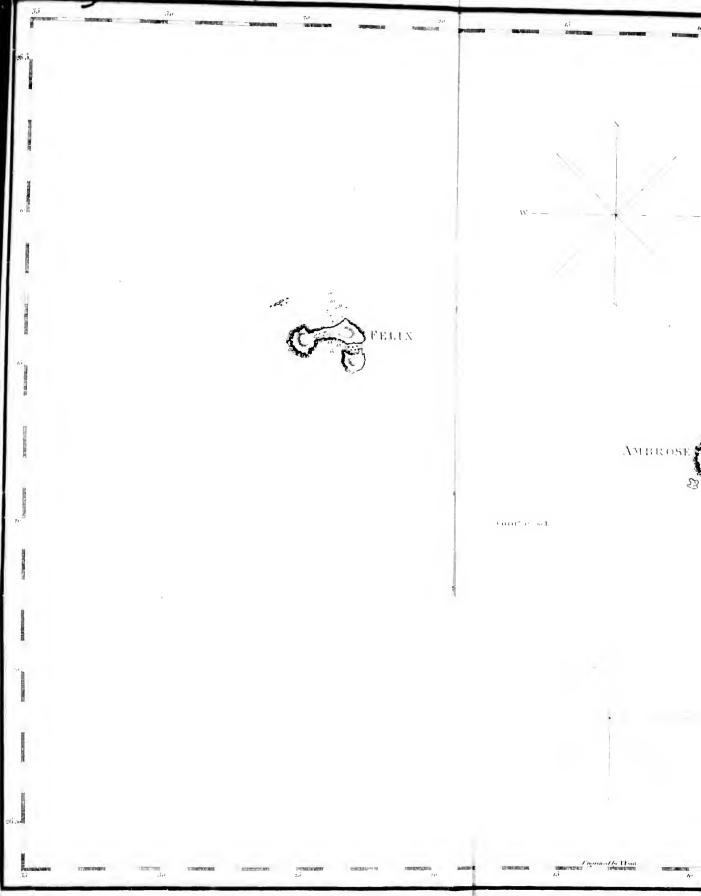







3.5 26 á THE STREET Township and No. N





aton. Published January 1et 1798 by A Arrow Fmith Charles Sired .



Grand Cut in This

26.5

79



Longitude West from GREENWICH.

70

