



1.8

CIHM/ICMH Collection de microfiches.



Canadian Institute for Historical Microreproductions / Institut canadian de microreproductions historiques

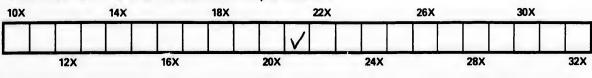


#### Technical and Bibliographic Notes/Notes techniques et bibliographiques

The Institute has attempted to obtain the best original copy available for filming. Features of this copy which may be bibliographically unique, which may alter any of the images in the reproduction, or which may significantly change the usual method of filming, are checked below.

L'Institut a microfilmé le meilleur exemplaire qu'il lui a été possible de se procurer. Les détails de cet exemplaire qui sont peut-être uniques du point de vue bibliographique, qui peuvent modifier une image reproduite, ou qui peuvent exiger une modification dans la méthode normale de filmage sont indiqués ci-dessous.

	Coloured covers/ Couverture de couleur		Coloured pages/ Pages de couleur	Orig
				beg
	Covers damaged/		Pages damaged/	the
	Couverture endommagée		Pages endommagées	sior
				othe
	Covers restored and/or laminated/		Pages restored and/or laminated/	first
	Couvers restored and/or farmated/		Pages restaurées et/ou pelliculées	sion
	Couverture restauree et/ou peniculee		rages restaurees et ou peniculees	or i
			Dense discolorized estimation found/	
	Cover title missing/		Pages discoloured, stained or foxed/	
	Le titre de couverture manque		Pages décolorées, tachetées ou piquées	
	Coloured maps/		Pages detached/	The
	Cartes géographiques en couleur		Pages détachées	sha
				TIN
	Coloured ink (i.e. other than blue or black)/		Showthrough/	whi
	Encre de couleur (i.e. autre que bleue ou noire)	M	Transparence	
	Encle de couleur (n.c. dutre que biede ou none)			Ma
				diff
	Coloured plates and/or illustrations/		Quality of print varies/	enti
	Planches et/ou illustrations en couleur		Qualité inégale de l'impression	beg
				righ
	Bound with other material/		Includes supplementary material/	1
	Relié avec d'autres documents		Comprend du matériel supplémentaire	req
				met
	Tight binding may cause shadows or distortion		Only edition available/	
1M	along interior margin/		Seule édition disponible	
	La reliure serrée peut causer de l'ombre ou de la		Seule edition disponible	
	distortion le long de la marge intérieure			All and a second se
	distortion le long de la marge interieure		Pages wholly or partially obscured by errata	No. of Concession, No. of Conces
			slips, tissues, etc., have been refilmed to	8
	Blank leaves added during restoration may		ensure the best possible image/	
	appear within the text. Whenever possible, these		Les pages totalement ou partiellement	
	have been omitted from filming/		obscurcies par un feuillet d'errata, une pelure,	
	Il se peut que certaines pages blanches ajoutées		etc., ont été filmées à nouveau de façon à	
	lors d'une restauration apparaissent dans le texte,		obtenir la meilleure image possible.	
	mais, lorsque cela était possible, ces pages n'ont		obtenn iz meneare mizge president	in.
	pas été filmées.			
	Additional comments:/			1
	Commentaires supplémentaires:			1
	Commentanes subhementanes;			
				-
				All Plane
				1
-				
	item is filmed at the reduction ratio checked below/			
Ce d	ocument est filmé au taux de réduction indiqué ci-des	ssous.		1



The c to the

The i possi of the filmir

> giı in la ٦, er . n, Hu

ł IL U icl

ps er ire in It ui th re Iétails es du modifier er une filmage

es

e

v errata d to it e pelure, con à The copy filmed here has been reproduced thanks to the generosity of:

Thomas Fisher Rare Book Library, University of Toronto Library

The images appearing here are the best quality possible considering the condition and legibility of the original copy and in keeping with the filming contract specifications.

Original copies in printed paper covers are filmed beginning with the front cover and ending on the last page with a printed or illustrated impression, or the back cover when appropriate. All other original copies are filmed beginning on the first page with a printed or illustrated impression, and ending on the last page with a printed or illustrated impression.

The last recorded frame on each microfiche shall contain the symbol  $\rightarrow$  (meaning "CON-TINUED"), or the symbol  $\nabla$  (meaning "END"), whichever applies.

Maps, plates, charts, etc., may be filmed at different reduction ratios. Those too large to be entirely included in one exposure are filmed beginning in the upper left hand corner, left to right and top to bottom, as many frames as required. The following diagrams illustrate the method:

1

2

L'exemplaire filmé fut reproduit grâce à la générosité de:

Thomas Fisher Rare Book Library, University of Toronto Library

Les images suivantes ont été reproduites avec le plus grand soin, compte tenu de la condition et de la netteté de l'exemplaire filmé, et en conformité avec les conditions du contrat de filmage.


Les exemplaires originaux dont la couverture en papier est imprimée sont filmés en commençant par le premier plat et en terminant soit par la dernière page qui comporte une empreinte d'impression ou d'illustration, soit par le second plat, selon le cas. Tous les autres exemplaires originaux sont filmés en commençant par la première page qui comporte une empreinte d'impression ou d'illustration et en terminant par la dernière page qui comporte une telle empreinte.

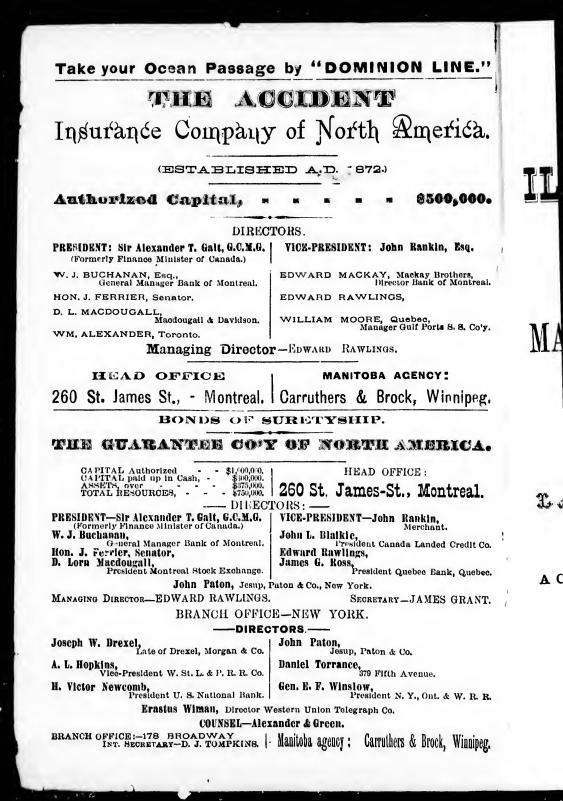
Un des symboles suivants apparaîtra sur la dernière image de chaque microfiche, selon le cas: le symbole → signifie "A SUIVRE", le symbole ▼ signifie "FIN".

Les cartes, planches, tableaux, etc., peuvent être filmés à des taux de réduction différents. Lorsque le document est trop grand pour être reproduit en un seul cliché, il est filmé à partir de l'angle supérieur gauche, de gauche à droite, et de haut en bas, en prenant le nombre d'images nécessaire. Les diagrammes suivants illustrent la méthode.



1	2	3
4	5	6





N LINE."

merića.

\$500,000.

ankin, Esq.

ay Brothers, ank of Montreal.

ec, Ports S. S. Co'y.

NCY:

Winnipeg.

## BRICA.

Montreal.

kin, chant.

anded Credit Co.

Bank, Quebec.

MES GRANT.

ıe.

nt. & W. R. R.

rock, Winnipeg.

(EIGHTH EDITION.)

# MACDOUGALL'S ILLUSTRATED GUIDE GAZETTEER

PRACTICAL HAND-BOOK

-AND-

MANITOBA AND THE NORTH-WEST

-FOR-



WITH THE

LATEST OFFICIAL MAPS

LAND REGULATIONS, Etc.

A Concise Compendium of the Latest Facts and Figures of Importance to the Emigrant, Capitalist, Prospector and Traveller.

> EDITED AND PUBLISHED BY W. B. MACDOUGALL.

ş

## THE SCOTTISH, ONTARIO AND MANITOBA LAND CO.,

(LIMITED.)

**GLASGOW, SCOTLAND.** Office of the Commissioners in Canada: 32 TORONTO ST.

This Company owns large Tracts of FARM-ING LAND in Manitoba and the North-West Territories, and is prepared to Sell at Moderate prices and on easy terms of payment.

Detailed information will be given to enquirers at the Toronto, Winnipeg and Brandon Offices.

The Company also holds for Sale BUILDING LOTS in Winnipeg, Portage La Prairie and Brandon

The Company is prepared to Buy LANDS and BUILDING LOTS in Ontario, Manitoba and the North-West Territories.

JAS. MUIRHEAD, Secretary, 54 West Nile Street, Glasgow, SOUTLAND. W. B. SCARTH, Commissioner, Toronto. Hon. G. McMICKEN, Agent, Winnipeg, Man. E. HUGHES, Agent, Brandon, Man.

SCARTH, COCHRAN & CO,

## Share Brokers & Financial Agents, 32 TORONTO STREET, TORONTO.

W. B. SCARTH, Member of Toronto Stock Exchange. ROBERT COCHRAN, Member of Toronto Stock Exchange.

# ND CO.,

s in Canada : ST.

FARMh-West oderate

## to en-Irandon

LDING rie a**n**d

\_ANDS anitoba

#### I, issioner, Toronto. KEN, Agent, nnipeg, Man.

, andon, Man.



tran, ock Exchange.

### WHAT IS SAID OF THE NORTH-WEST.

LORD LORNE: "A country whose value it would be insanity to question."

HORACE GREELY said: "Go West, young man, and grow up with the country."

BLODGETT said: "The basin of the Winnipeg is the seat of the greatest average of wheat product of the American Continent and probably of the world."

LORD DUFFERIN said: "This undreampt of Dominion, whose illimitable dimensions alike confound the arithmetic of the surveyor and verification of the explorer.

United States Consul TAYLOR said : "Three fourths of the wheat producing belt of North America are north of the National (United States) Boundary.

CAPTAIN PALLISER said : "It is a physical reality of the highest importance to the interest of British North America that this continuous belt can be settled and cultivated from a few miles west of the Lake of the Woods to the passes of the Rocky Mountains."

ARCHBISHOP TACHE said: "The Great Author of the Universe has been pleased to spread out by the side of the Grand and Wild beauties of the Rocky Mountains, the captivating pleasure grounds of the Saskatchewan."

LORD MILTON said: "As an agricultural country its advantages can hardly be surpassed. The climate is milder than that of the same portion of Canada, which lies within the same latitude. Cereals of almost every description flourish even under the rude cultivation of the half-breeds."

LORD LORNE: "The Province is a green sea over which the summer winds pass, laden with the scent of rich grasses and flowers, and over this vast extent it is only as yet here and there that a yellow patch shows some gigantic wheat field."



# In pi AND PR the atte

In few wee peoples populati it is no bave at have el and illu Sin to Man footing spicuou

In concise commo resourc

A rapid g trade c advant

I the Gr presur Howey to ena mensi

W dian I and t there and in of thi Bonau riches ful we of ma

## INTRODUCTION.

-: 0:---

In presenting the Eighth Edition of my "ILLUSTRATED GUIDE, GAZETTEER AND PRACTICAL HANDBOOK" for Manitoba and the North-West, I beg to call the attention of the public to the many and important additions it contains.

In a country where progress is making such rapid strides, where in a few weeks enterprise rises a community from obscurity to importance, or peoples a wild tract as large as some European kingdom with a prosperous population; where such great changes and improvements are taking place it is no easy task to keep pace with the requirements of the newcomer. I have aimed to make the present volume as comprehensive as possible, and have elaborated the matter heretofore presented, introducing new features and illustrating subjects of special interest.

Since the last Edition was published, Dominion legislation has given to Manitoba an increased area, which at once places her politically on a footing with the older Provinces of the Confederation, and gives her a conspicuous place on the map of Canada and of the Continent of America.

In the following pages I have on leavoured to lay before the reader a concise sketch of the present state of the Province, her public institutions, commercial and manufacturing interests and her wonderful agricultural resources.

A special chapter is devoted to Winnipeg—the phenomenal city—the rapid growth of which is unparalleled in the history of civilization. Other trade centres which are attracting the attention of capitalists by their natural advantages and healthy development are also briefly described.

I have lifed the veil for a moment to give my readers a mere glance at the Great Norta-West, the illimitable area and resources of which it would be presumptuous to attempt to describe in the limited space at my disposal. However, I have collected sufficient information regarding that vast territory to enable the intending immigrant or newcomer to form an idea of its immensity and bundless resources.

With the construction of the great trans-continental railway—the Canadian Pacific—under the control of a responsible corporation, with large capital and the best available engineering and administrative talent at command, there can be ne fears for the future of the great North-West, the greatness and importance of which is inconceivable in its possibilities. The building of this read may be likened to the sinking of a shaft in one of the great Bonanzas of the Sierra Nevada, where every foot of progress develops new riches. Every mile constructed will demonstrate to the world the wonderful wealth of our New Dominion and the necessity of utilizing it to the good of mankind. I have been at pains to present to my readers a history of the Canadian Paeific Railway Syndicate from its inception. England, France and America are represented in its directorate and executive. The work undertaken—to re-claim half a continent—the most important of the age, presents great difficulties, but none that the genius of the 19th century cannot surmount.

The progress in construction made by this Company during the summer of 1882 is something unparalleled in the history of railways. The road has been pushed forward at an average of about two miles a day, and in some instances as much as four and a half miles of track have been laid in twentyfour hours. At the time of writing the road extends nearly 600 miles west of Winnipeg, will be completed to the foot of the Rocky Mountains next summer, and to the Pacific Ocean by the close of 1886.

What with the efforts put forth by the Canadian Government to induce immigration, the active co-operation of the Hudson's Bay Company, who own 7,000,000 acres of land, and the liberal terms offered by the Canadian Pacific Railway, it is expected an immense influx of settlers will reach the great wheat fields of the Canadian North-West during the coming season.

Another important factor in the settlement of the North-West, which has come into existence since the issue of my last edition, is the formation of numerous Colonization Companies, under the latest Dominion Land regulations. These Companies are allowed to acquire large tracts of land on condition of their placing on them a certain number of immigrants each year; and as many of the Companies are powerful and influential, they will doubtless be enabled to attract a large number of settlers.

The progress of Manitoba and the North-West during the year 1882 has been something extraordinary, and wholly unequalled in the history of the settlement of the West. Over 65,000 settlers entered the Province of Manitoba during 1882, of whom upwards of 15,000 were from the United Kingdom, the remainder being from the older Provinces of Canada, and the United States; and the indications are that these figures will be largely exceeded in 1883.

One word in conclusion. If I have succeeded in making my work a veritable guide to the immigrant and a reliable book of reference to the newcomer, whatever be his wants in his new home, I have conquered a necessity, and accomplished what I have undertaken.

#### W. B. MACDOUGALL.

We labour a doubt h Here, as we empl In fact, older pr he clear had to 1 ground, and the this onl the Nor All he l more su na i wa every d or famil have th before 1 not to may wi strange kind of astonis a recip weeks native

> Out fro Compo availad Provin 52 deg actual and th

old hot

V extrem No do mome these dryne unkno enjoy sunny

bring clima grain sets i the Canadian and America lertaken—to resents groat surmount.

the summer The read has and in some id in twenty-0 miles west 7 Mountains

ent to induce my, who own adian Pacific ch tho great ison.

West, which he formation ninion Land acts of land ligrants each ial, they will

o year 1882 to history of Province of the United ada, and the bo largely

my work a to the newa necessity,

DUGALL.

#### FOR MANITOBA AND THE NORTH-WEST.

## MANITOBA AND THE NORTH WEST

#### GENERAL FEATURES OF THE COUNTRY.

We are strongly of opinion that altogether too much is spoken and written about the fabour and hardships of the emigrant or settler when he comes first to this country. No doubt he must work. He need not expect to find a Garden of Eden ready made to his hands. Here, as in every other part of the world, labour is the condition of life and of success. But we cuphatically deny that the labour is arduous, or the privations to be endured excessive. In fact, compared to what hundreds of thousands of our countrymen have undergone in the older provinces of the Dominion, they are mere child's play. In those days the forest had to be cleared away. Trees three or four feet in diameter and from one to two hundred feet high tred to be cut down and hurned. Beades, it too's jears before the stumps rotteed out of the ground, and then the labour recommenced, for great deposits of stones had to be removed. and the soil diched and drained. But with the exceptions of the last point mentioned, and the North-West. Here is a vast prairie country ready cleared for the settler's occupation. All he has to do is to pitch his tent, or build a shanty until he has time and means to erect a more substantial building—to plough the sod over, then replough it, sow his seed, harrow it, and wait for the ercop. If he is a poor man he of course must not expect to fine samptuously every day. But the necessaries of life are cheap enough and easily procurable, and any man or family that has to live for a year or so on pork, bread, heaus, potnoes and ten, when they have the land beneath them, a rain-proof root over their heads and the assured prospect before them, and that an odistant date, of comfortable independence, perhaps affluence, are may with little effort be made even luminons. One of the greatest trials that the conformations.

One of the greatest trials that the emigrant associates with removing to a new and strange country is the breaking up of home and social ties. He is too apt to regard it as a kind of evil. But this trial, in the great generality of cases is merely imaginary. It is astonishing how quickly new and friendly associations are formed in this country. There is a reciprocity of kindness and assistance which almost universally prevails. And in a few weeks the settler may make as friendly and valuable relations as any he possessed in his antive land. So much is this the case that in a few years he has no desire to return to his old home, except for a temporary visit.

#### LOCATION AND AREA OF MANITOBA.

Our approximate estimate of the area of the present Province of Manitoba is not official, but from our calculations it contains about 37,000,000 acres; of this the Hudson's Bay Company's one twentieth ownership and school reserves amount to 2,830,000 acres, leaving available 34, .70,000 acres (including half-breed reserves) within the present boundary of the Province, being about 210 miles square. The Province, lying between the parallels of 49 and 52 deg. 20 min. of north latitude, and 96 and 101 deg. of west longitude, occupies nearly the actual centre of the North American continent, is nearly equally distant between the polo and the equator, and the Atlantic and Pacific Uceans.

#### CLIMATE AND LENGTHS OF SEASONS.

Very mistaken ideas prevail in the Old Country as to the climate of Canada. Every extreme of hardship is associated with it by many people. Nothing is further from the fact. No doubt there are conditions of decided heat in Summer and cold in Winter. The thermometer will sometimes range 90 in the shade in Summer and 30 below zero in Winter. But these extremes will continue for only a few days at a time  $o^+ + i$  the 365. But the thorough dryness and braciness of the atmosphere moderate all extremes. Damp and fog are almost unknown. Such a thing as a Scotch mist is a phenomenon. The Winter is considered a, but enjoyable season, though each has its pleasures, and it is this variety, combined with sources Spring—April is sowing time, and May ushers in the Summer. An almost tropical climate then succeeds during which vegetation is most rapid. July is the hay and August the grain harvest. Then follow two menths of delightful Autumn weather and Winter generally sets in about the middle of November.

The average depth of snow is about eighteen inclus, and from the general absence of high winds it seldom accumulates in drifts, so that capital roads are the common condition of winter travelling. The farmer then drives his grain or hay to market, lays in his stock of winter travelling. The farmer then drives his grain or hay to market, lays in his stock of fuel, and does all the heavy drawing for the year. The cattle graze on the prairie all winter, and except during the "cold s, ells" require

no shelter.

There is one characteristic of the climate which is phenomenal to the country; we have said that the dryness of the atmosphere mitigates, in fact almost neutralizes the severity of the extreme cold, so that in Summer the high temperature is rendered quite bearable by frequent and heavy showers. These also keep the soil always moist and fertile, in fact throughout the whole extent of the North-West we meet with none of those arid, desert wastes which lie in immense blocks in the same meridiary South of the parallel of  $49^\circ$ . In consequence of these conditions the climate of Manitoba is one of the healthiest in the world. Fevers, consumption and epidemics generally are abnormal to the country, and prevail only in consequence of accident, carelessness and reckless exposure in the subjects themselves.

#### SOIL AND PRODUCTIONS.

The soil of Manitoba, as far as is known is the richest in the world. It is a rich, black loam, varying in depth from one to three feet. The sub-soil is in some places clay, and in loam, varying in depth from one to three teet. The successor is in some places only, and in others sand, and in general is largely impregnated with the warm line element. So rich and enduring is its nature that manuring is altogether unnecessary. Heavy crops of wheat have been taken for fifty years in succession off the virgin soil. The productions of such a soil will at once be recognized by any practical agriculturist. Wheat, the great staff of the world's food, is essentially its prime and most prolific product. The average yield of wheat to the acre is unknown and unprecedented in any other part of the cultivated world. *Thirty bushels* is the acre is one price of the average but it wust be kerne in mind that as you pericely to the acre is computed to be the average, but it must be borne in mind, that as yet, agriculture is only in its infantry in this country, so that even this enormously large yield, may reasonably be expected to be increased by the advance of scientific culture. And the quality of the grain is unsurpassed by any that has ever been raised; owing to the nature of the soil it is of a firm, nutritious, gritty nature; it rubs clear, hard and plump in the hand. Butevery kind of cereal can be grown to great advantage. Oats, barley, rye, give large returns. And barley is said to be an excellent alternative with wheat, and yields a weight per bushel of 50 to 55 pounds. The average yield and prices of grain are as follows:---

Wheat	about	36	bushels	per	acre,	price \$1.00.	
Oats,	6.6	40	**	•	" '	30c. to 40c.	
Barley,	"	45	"		"	60e. to 70c.	
Peas,	"	50	" "		"	60c. to 70c.	

Vegetables, potatoes, roots of all kinds grow in great abundance, of the largest size, and most excellent quality. The exhibit of these at the Don inion and Provincial Exhibitions, in Toronto. Montreal and St. Johns, elicited general and ut bounded admiration.

Berices also of all kinds grow wild in great abundances and no doubt if cultivated, would rival in flavour those of the far-funed Ningara district. t has not yet been demonstrated how fruit will succeed—no loubt the long winter and severe frost may operate against it, but it is unquestionable that the hardier kind of apples will thrive and yield largely. The culti-vation of bees will in time become a large factor of income. The rich flora of the prairie, with its bundless will in time become a large factor of income. The rich flora of the prairie, with its boundless variety of petalline food, yields the strongest and most d'licious honey, and the bees stand the dry bracing winter very well, and require less honey for their sustenance than in more humid and warmer climates. The beet-root, flax and hemp grow luxuriantly, but as yet there has been no market to encourage their cultivation.

Owing to the extent and richness of the native grasses, and the dryness and healthiness of the winter climate, cattle of every stock can be largely and profitably raised. Those epidemic diseases common in the older Provinces and the United States are unknown among them. Ewes produce fleeces from 2 to 31 pounds, and wethers from 6 to 3 pounds, the wool though of a coarse texture, is of most excellent quality.

#### POPULATION AND RAILWAY CONNECTION.

The population has enormously increased in the last year or two. And yet we don't think that it is of the mushroom kind, so commonly quoted of American advancement in the Western direction. Eleven years ago the population numbered only a few hundred, to-day, according to the best information we can obtain, it must be in the neighbourhood of 300,000, of which the city of Winnipeg counts about 25,000. Of course in the present transition state of things it is impossible, even with the most accurate official enquiry, to obtain exact

statistics up by im and the viz., men opinions are enth

The North-W now rem it, and it the close

is pract heredita governm and eve Provine in an in

Let homeste any ind the usua himself paymen per acr occupat have 25 an acre The homeste " exem also on and the neres, i stables, virtue o the val

> La Ou to the l TI immen

188

Th excelle averag from 60 al absence of high non condition of s in his stock of

d spells " require

buntry; we have he severity of the rable by frequent fact throughout ert wastes which In consequence world. Fevers, prevail only in hemselves.

is a rich, black ces clay, and in int. So vich and s of wheat have of such a soil will fl of the world's of wheat to the *Thirty bushels* as yet, agricullarge yield, may And the quality ature of the soil band. Butevery go returns. And per bushel of 50

largest size, and cial Exhibitions, ion.

ltivated, would en demonstrated to against it, but gely. The cultia of the prairie, cious honey, and their sustenanco 'ow luxuriantly,

and healthiness 7 raised. Those inknown among bunds, the wool

#### N.

t we don't think uncement in the undred, to-day, wood of 300,000, transition state to obtain exact

#### FOR MANITOBA AND THE NORTH-WEST.

statistics on this point. One thing, however, is certain, that the Province is rapidly filling up by immigration from Europe; the immigration of farmers' sons from the older Provinces and the United States. And this peopling is, we believe, of the very best class of settlers, viz., men who are in earnest as to making the country their home, and living in, and working for its advancement. In fact it is astonishing to hear the self-satisfied and patriotic opinions of those who have lived in the country's prospects.

are enthusiastic about their own, and the country's prospects. The great drawback which has hitherto existed to the settlement of Manitoba and the North-West, viz., travelling connections with the sister Provinces and the world generally is now removed. We refer at some length to the Canada Pacific Railway further on. Through it, and its connections, easy access is now made to every part of the Province, and before the close of 1883 it will reach the Rocky Moantains.

#### FORM OF GOVERNMENT

is practically the freest in the world. The people are the source of power. There is nohereditary aristocracy to bind society in class traditionalism. We have constitutional government—the most ensy and rational arrangement between Republicanism and Monarchy and every household has the franchise. The taxes are much lighter than in the other Provinces, in fact are such a mere nominal thing that they are not worth taking into account in an intending souther's calculations.

#### **HOMESTEAD AND PRE-EMPTION.**

Let us explain these words so that even the most ignorant can understand them. By homestead is meant a let of 160 acres which becomes the personal inalienable property of any individual, of the age of majority, who chooses to settle permanently on it, and perform the usual clearing, breaking up, and agricultural duties, in one word, make a home of it for himself and family. To every such actual, *bond file* settler this lot is given free of all payment. By pre-emption is meant securing a lot of 160 acress under promise of paying \$2.50 per acre, but only four-tenths of this requires to be paid at the end of the third year of occupation and the balance in easy instalments thereafter. The Canadian Pacific Railway have 25,000,000 acress of land which they offer for sale at \$2.50 per acre, with a rebate of \$1.25 an acre on all hand cultivated within five years.

There are several conditions of the most liberal and beneficient nature attached to the homestead law, which are intended specially to benefit the *poor* settler; for instance, "exemption from scitzure for debt of ordinary furniture, tools and farm implements in use, also one cow, two oxen, one horse, four sheep, two pigs, and food for the same for thirty days," and the *last* cultivated by the debtor provided the extent of the same be not more than 160 acres, in which case the surplus may be sold with privileges to first mortgages. The house, stables, harms, fences on the debtor's farm, are, by this Act, declared free from seizure, by virtue of all writs of execution issued by any Cent of this Province. No limit is placed on the value of the farm or home, no matter how great it may become.

#### A FEW SHORT PARAGRAPHS GIVING SOLID FACTS GLEANED FROM OFFICIAL REPORTS.

1882 is the 12th year of Manitoba's existence.

Large numbers of superior breeding stock are being imported into the country.

Out of three hundred statements received from farmers throughout the Province in regard to the healthfulness of the climate, not one is adverse.

The home demand created by the prosecution of public works and railways, and the immense influx of newcomers will afford for years a ready market for cereals, roots, cattle, etc.

The barvests of 1880 and 1881 were bountiful. That of 1882 was unprecedented and excelled in quantity pro rata that of any other part of the continent. The following is the average crop : wheat, about 334 bushels per acre, ranging from 18 to 47, and weighing from 60 to 70 pounds per bushel. Oats averaged 60 to 80 bushels per acre.

The barley of Manitoba is pronounced by brewers as of superior quality and color. The average yield for the year is given at 41 bushels per acre, in some instances going as high as 60 to 70 bushels.

Grain should be carefully gathered and garnered; it should be thoroughly cleaned; seed should not be of a mixed character.

The potato average yield for the past two years is about 320 bushels per acre, varying from 200 to 500.

Nearly every farmer can obtain a wood lot in close proximity to his farm.

The abundance and superior quality of the hay in Manitoba and the North-West is beyond doubt unequalled.

From reports from different sections of the Province it has been proved that there is an ample supply of good water for agricultural and domestic purposes.

Experience is rapidly attesting the truth of the statement that the Canadian North-West affords the best wheat producing land in the world—due not only to the wonderful fertility of the soil, but also to the climatic conditions on which the satisfactory harvesting of the crop depends.

Seeding time is dry and pleasant. No rain of consequence falls until June, when sowing has been fully completed. August and September are invariably beautifully clear and bright. It rarely happens that rain interferes with harvesting.

The Saskatchewan coal fields underlie an immense district of country, extending from the Rocky Mountains eastward 25) miles, and from the boundary line far northward beyond the Peace River. These coal fields lie on the head waters of the rivers which flow from west to east across the Territory, thereby putting the settlers in the central prairies, almost on the same footing as regards fuel, as those who lie right over them. While their immense extent and the fact that they underlie the tinest agricultural country on the continent makes their value incalculable.

To enter on unimproved land and hegin work immediately for the purpose of cropping the following year, spring is certainly the best time. The roads become good in June, and remain so if the senson is dry; during the winter they are of course excellent. Any season would be suitable for the arrival of young men who are in no hurry to begin farming for themselves, and wish to gain information from those who have been some time in the country. Those with families and who possess capital should allow the summer to be pretty well advanced before going to Manitoba. Passengers by rail in Canada are allowed a certain amount of baggage, about 300 lbs.

Passengers by rail in Canada are allowed a certain amount of baggage, about 300 lbs. weight.

A farmer who arrives in Manitoba with \$400 to \$500 can easily succeed in establishing a comfortable home in a couple of years. Laborers with less capital will find no difficulty in procuring profitable employment until they can save sufficient money to take up and settle a homestead.

The area of land under cultivation is increasing with marvellous rapidity and thousands of dollars are being invested in fine stock, which are being placed by different companies on the vast grazing lands of the North-West.

Lund is better and cheaper in the great fertile wheat belt of the Canadian North-West than any other part of the Continent.

There is no land in America so easil worked or which will produce as sure a crop. The crop has nover failed here from climatic causes.

But little capital is required, and no investment coupled with industry pays as large a percentage of profit.

We have good schools and churches in nearly every settlement, and they will increase in proportion to the incoming population.

The strong flour made of Manitoba wheat has been quoted at a price two dollars per barrel over other kinds.

#### NORTH-WEST TERRITORIES.

#### OBSERVATIONS IN THE NORTH-WEST, LITTLE SASKATCHEWAN, AND PEACE RIVER DISTRICTS.

"A continuous farming country extends from Point du Chene to the Assiniboine, at Fort Ellice, a distance of 230 miles, without a break. Beyond this there are 25 miles of dry, gravelly ground, of little account for anything except pasture. Then follows a very extensive tract of c north an spersed w brackish land. O can be ob

" Th depth of sand or sections. situated " Th

House to Slave La upper pa River. " Al

two-thire the clime "Al

successfu wood; t frosts—s " A

be said o

" T

are certa weight. the thicl No othe, this cau Manitob to Manitob to Manito as long almost a cast. I the you fed, and "F

Balsam a dianu to a ver islands A thaba

in none the obs rapid, v overcon

basca a after th to the

found i head i

Peace and es region FOR MANITOBA AND THE NORTH-WEST.

and color. The going as high as

ily cleaned; seed

per acre, varying

he North-West is

that there is an

dian North-West aderful fertility of sting of the crup

ine, when sowing clear and bright.

, extending from orthward beyond h flow from west es, almost on the r immense extent nent makes their

pose of cropping od in June, and ent. Any season egin farming for ne in the country. to be pretty well

e, about 300 lbs.

in establishing a d no difficulty in ke up and settle

y and thousands ent companies on

dian North-West

ure a crop. The

pays as large a

ey will increase

two dollars per

AND PEACE

iniboine, at Fort 5 miles of dry, a very extensive

tract of country extending westward to the South Saskatchewan, and ert nd.ng indefinitely north and south. This wide region contains many fuo sections of rich fertile country, inter-spersed with poplar groves, rolling, treeless prairies, salt lakes, salten, and other marshes, and brackish or fresh water ponds. What is not suited for raising cercals is excellent pasture land. Only a few of the salt lakes would be injurious to cattle or horses; and fresh water can be obtained without doubt a little below the surface.

"The soil of this whole region is a warm, gravelly or sandy loam. The surface soil, to a depth of from one to three feet, is a brown or black loam, the subsoil being generally either sand or gravel, consisting principally of limestone pebbles; many boulders are found in some sections. The land between the two Saskatchewans is all good. Prince Albert Mission is situated in this section.

"The Peace River section extends along the Rocky Mountains from a little north of Jasper House to Fort Laird, lat. 61 deg. north; and from the former point to the west end of Little Slave Lake; thence to the Forks of the Athabasca Lake, and from thence to Fort Laird. The upper part of this immense area is principally prairie, extending on both sides of the Pence

River. "All the Pence River section is well suited for raising cereals of all kinds, and at least two-thirds of it it for wheat. The soil of this section is as good as any part of Manitoba, and the climate, if anything, is mildr.

"All observations tend to show that the whole Peace River country is just as capable of successful settlement as Manitoba. The soil seems to be richer—the country contains more wood; there are no saline marshes or lakes; the water is all good-there are no summer frosts-spring is just as early, and the winter sets in no sooner. "About the 20th of April ploughing can commence on Peace River, and the same may

be said of the Little Saskatchewan regions generally."

#### STOCK RAISING

"The country is well suited for stock raising throughout its whole extent. The winters are certainly cold, but the climate is dry, and the winter snows are light, both as to depth and weight. All kinds of animals have thicker coats in cold climates than in warm ones, so that the thicker coat counterbalances the greater cold. Dry snow never injures cattle in Ontario. No other kind ever falls in Manitoba or the North-West, so that there can be no trouble from No other winter that is in an analysis of the view set, so that every the bar bar bar bar bar and a set of the enst. In the spring the snow leaves it almost as good as ever, so that cattle can eat it until the young grass appears. From five to dimonths is about the time cattle will require to be fed, and shelter will altogether depend on the tarmer.

"Five-sixths of all the timber is poplar, and is invariably a sign of dry soil and good land. Balsam poplar is very abundant on the islands in all the north-western rivers, often attaining a diameter of from six to ten feet, even as far north as Fort Simpson. White spruce grows to a very large size on all the watersheds and slopes of the south bank of the Peace River, on islands in all the rivers, and very abundantly on the low lands at the west end of Lake Athaba•ca.

"The Peace River is navigable from the Rocky Mountaius for at least 500 miles by river,---in none of this distance is it less than six feet deep. A canal of two miles would overcome the obstructions at this point. For 250 miles below this there is no obstruction except a rapid, which, I think, is caused by boulders in the channel. Their removal would probably overcome the difficulty.

" The Atbabasca is navigable for 180 miles above Lake Athabasca. Between Lake Athabasca and the Arctic Ocean only one break exists, but this is fourteen miles across by land; after that is overcome, 1,300 miles of first-class river navigation is met with, which takes us to the Arctic Oceau."

#### GAME.

" The moose is still abundant on both sides of Peace River, and the wood buffalo is still found between the Athabasea and the Pence River, about latitude 57 deg. Prom 500 to 1,000 head is the estimate of the hunter. Black bears are very numerous on the upper part of Pence River, and furnish the chief food of the people in July and Augu-t. Cariboo are north and e-st of Lake Athabasea, and are the chief food of the indians and halt-breeds of that region. Baybits are in immense numbers wherever there is timber, and .re easily taken.

Waterfowl are beyond computation, during September, in the neighborhood of Lake Athabasca, and large flocks of Canada geese are found on Peace River all summer. Lynx, beaver, marten and fox, make up the chief fur-bearing animals."

#### MISCELLANEOUS.

Large deposits of coal have been observed on the Saskatchewan between the Rocky Mountain House and Victoria, a distance of 211 miles.

Coal and ironstone may be said to extend almost all the way from the boundary to the Arctic Ocean. Gypsam of the very best quality, and as white as snow, was seen at Peace Point on Peace River, and for a distance of over twenty miles it extended on both sides of the river, averaging twelve feet in thickness. "The absence of autumn rains in the west is a priceless boon, as it enables the farmer to

"The absence of autumn rains in the west is a priceless boon, as it enables the farmer to thresh and harvest his grain without injury, and besides gives him excellent roads when he needs them most.

"After the middle of August the rains almost cease, and for ten weeks scarcely a shower of rain falls, giving the farmer ample time to do all necessary work before the winter sets in. These general characteristics apply to the climate of the whole North-West, and the sume results are everywhere observed over tracts embracing **300,000 square miles of territory.** One important result of this peculiar climate is the hardness and increased weight of the grain caused by it. Another equally important fact is the curing of the natural hay, and horses and cattle do better to collect their own food on the prairie than to be fed with hay. All stock-raisers know that it is not cold that injures cattle or horses, but those storms of sleet or soft snow. Such storms as those are never seen in the North-West, and the cattle are never wet from November to April.

" Many intelligent persons are aftaid of the winters of the North-West, as they measure the cold by the thermometer rather than by their own sensibilities. It is not by the thermometer that the cold should be measured, but by the humidity of the atmosphere, as according to its humidity so is the cold measured by individuals. All through the fall mennever noticed a few degrees of frost, and it is no uncommon thing to see a man riding in a cart without his coat when the thermometer is below freezing point.

art without his cost when the thermoneter is below freezing point. "An atmosphere like this, with a soil of abounding fertility, extending over a region of almost boundless extent, causes one to feel that the words of Lord Beaconstield were those of a far-seeing statesman, and that our great North-West is truly a land of "illimitable possibilities."

#### IN A FEW YEARS.

#### WHAT CAN BE DONE WITH A LITTLE CAPITAL, ENTERPRISE, AND INDUSTRY.

It will appear, from a comparison of the conditions of sale of lands by the Dominion Government and of the Canadian Pacific Railway Company, that if a family of four adults desire to solide together, they may obtain a really large estate on very moderate terms. For instance, each of the four members of the tamily may settle on the four *free homestends*, of 160 acres at 82.30 (103, stg.) per nere from the Pacific Railway Co., in the adjoining odd-numbered sections. This is the same price as that offered by the Government pre-emption in the Railway Belt with the exception that the Pacific Railway Company offer a relate of \$1,25 (53, stg.) per acre within three or live years following the date of parchase, on condition of cultivation. The settlers, while building on the homestends and making cultivation thereon, would be able, within the time mentioned, also to cultivate the whole, or the greater part of the Pacific Railway lands. A family of four could in this way, in three years obtain a large estate of 1,280 acres of probably the richest wheat growing land in the world, at a merely nominal price, and thus secure a position, not only of comparative, but of substantial wealth-Farmers with sons can with great advantage avail themselves of these conditions.

Another instance is where two brothers might take up free homesteads and two quartersections of any Government lands, and pre-empt the remaining two quarter-sections, thus obtaining a whole section, or 640 acres, for their homesteads and pre-emptions. They could then purchase the whole of each of the four adjoining odd-numbered sections of Pacihe Railway lands, and thus obtain between them a large estate of 3,200 acres.

The land policy of the Government of Canada, combined with the advantages offered by the Canadian Pacific Railway Company, is the most liberal of any on the Continent of North America. l of Lake Atha-Lynx, beaver,

ween the Rocky

boundary to the s scen at Peace both sides of the

les the farmer to roads when he

carcely a shower fore the winter h-West, and the **uare miles of** s and increased ag of the natural than to be fed horses, but those h-West, and the

as they measure not by the theratmosphere, as igh the fall men man riding in a


over a region of ld were those of of "illimitable

#### ND INDUSTRY.

by the Dominion y of four adults rate terms. For *omesteads*, of 160 hase another 160 ug odd-numbered -emption in the relate of \$1.25 on condition of tivation thereon, z greater part of 's obtain a large rid, at a merely stantial wealth.

nd two quarterer-sections, thus ns. They could of Pacific Rail-

ifages offered by he Continent of



AFTER THREE YEARS PRAIRIE FARMING.

#### MACDOUGALL'S ILLUSTRATED GUIDE,

#### THE FOLLOWING ARE THE OFFICES OF THE DOMINION GOVERNMENT IN GREAT

#### DRITAIN.

LONDON.	Sir Alexander T. Galt, G.C.M.G. High Commissioner for
LIVERPOOL	the Dominion. 10 Victorin Chambers, London, S. W. Mr. John Dyke, 15 Water Street.
GLASGOW	Mr. Thomas Grahame, 40 Enoch Square.
BELFAST	Mr. Charles Foy, 29 Victoria Place.
DUBLIN	Mr. Thomas Connolly, Northumberland llouse.

#### MAIN OFFICES IN CANADA.

HALIFAX	Mr. E. Clay, Halifax, Nova Scotia.
QUEBEC	Mr. D. Stafford, Point Levis.
DULUTH	Mr. W. C. B. Grahame.
	Mr. W. Hespeler, Winnipeg, Man.

#### COST FOR TRANSPORT FOR CROP

Early this year, as soon as the other Canadian railways are completed, grain will be 

From Montreal to Liverpool the average freight may be taken at 5s. sterling a

quarter, which is equal to per bushel..... 15

Total..... 45 cents.

Farmers in Manitoba now state that the cost of raising wheat does not exceed, if it reaches, 40 cents a bushel. So that wheat will therefore be grown in Manitoba and delivered in Liv-rpool at a cost to the producer, including all charges for transport, of 85 cents a bushel, or 283. 4d. a quarter.

With wheat selling in England at 40s. a quarter, there is thus an enormous profit to be made by the wheat grower in Manitoba and the North-West.

The average price of wheat in England for the 30 years from 1849 to 1878 was 53s. a quarter-the highest price being 72%. 11d. in 1855, and the lowest 39s. 7d. in 1851.

#### HUDSON'S BAY COMPANY.

#### LAND DEPARTMENT.

The Hudson's Bay Company are the owners of two sections of land in every township, Nos. 8 and 26, and have a large amount of city, town and viliage property throughout the country. Each section contains 640 acres and over 500 townships have been surveyed, containing 1,000,000 acres of which the Company owned 500,000 nores. The Land Department was organized under a special Commission in 1869. Hon. D. A. Smith accepting the important post, Mr. C. J. Brydges succeeding him in June, 1870. Since that time, under his judicious management, the Company have inaugurated a liberal policy in the sale of their lands and have largely nided the settlement and development of the country. The offices are located in a new and bandsome building erected for the purpose two years ago on South Main Street, in a new and bandsome building erected for the purpose two years ago on South Main Street, where contreous officers are always in attendance to give the enquirer such information as he may desire respecting the country generally and the lands of the Company in particular. The Company Head Offices are, however, located in Montreal. The plans of town sites surveyed for the Company, may be seen and will be contrously explained, and there is no doubt these properties are among the best opportunities for speculation in the country. The title to the Hudson's Bay Company is direct from the crown, and the terms of sale are both liberal and impartial. Respecting the lands of the Company, the general average of which is of a superior quality and of the best agricultural fitness, it is not the policy of the Company to settle any upon rec sections, the year sales wer iargely d increased disposed occuring acres of month to

> Estir llow

We lishing th up by th province Sea

Lan while on Boat Emerson Railway

Tot

Yok Wa Plo Cha Sto Bui llo Pro Ext

Tot lt v

pool, or a crop : lle prospec W1 Mr

North . acre of

> Ple Se So Re Bi St Ce Tl

#### FOR MANITOBA AND THE NORTH-WEST.

MENT IN GREAT

Commissioner for London, S. W.

House.

ted, grain will be Superior, and put exceed .... 20 cente akes and ..... 10 44 terling a ..... 15 44

..... 45 cents. s not exceed, if it

toba and delivered f 85 cents a bushel,

mous profit to be

0 1878 was 53s. n n 1851.

every township, y throughout the e been surveyed, Land Department ing the important wler his judicious f their lands and offices are located h information as iny in particular. ins of town sites d there is no doubt ountry. The title e are both liberal e of which is of a the Company to

settle any portion of the country at the expense of another, therefore purchasers may depend upon receiving from the Land Department thoroughly unbiassed reports of the different sections, and can rely upon any information obtained from the officers of the Company. During the year 1881, the Company have sold an average of 20,000 acres of land per month. The sales were mainly to settlers in the earlier part of the season, but speculators have purchased largely during the autumn. The sales up to November last average \$5.50 per acre, but have increased to \$6.50. In the past two and a half years the Hudson's Bay Company has disposed of property in the North-West to the amount of \$2,500,000, the bulk of the sales occuring within the year closed. As near as can be estimated the Company own 7,000,000 acres of land in the Canadian North-West, the demand for which increases steadily from month to month. Sales during 1883 were much larger, but returns not received.

#### FROM HOME TO HOME

Estimate of immigrant farmers outlay and requisite capital. How much it will cost a family of five to make a home for themselves in the great West

#### FROM GREAT BRITAIN TO THE BRITISH NORTH-WEST.

We compile from the best nuthorities the following figures as to the smallest cost of establishing the British Emigrant on a homestead in the great "fertile belt," now being opened up by the Canadian Pacific Railway and being rapidly settled by Immigrants from the older provinces of Canada, Great Britai 1, the United States and other foreign countries:

Sen voyage, 3 adults at \$25, 2 under age at \$12.50 (assisted passages)	\$100
Land transport from Quebec to Winnipeg, Manitoba, including cost of food	
while on the way	160
Board and expenses while making preliminary arrangements in Winnipeg,	
Emerson, Portage la Prairie, Brandon, or points on the line of the Canadian Pacific	
Railway west.	10-
	-

Total outlay to time of leaving for homestead, not including outfit ...... \$270

#### OUTFIT.

Yoke of oxen	\$125
Wagon	80
Plows and Harrows	60
Chains, Axes, Shovels, etc	
Stoves, beds, bedding, and other essential furniture	
Building small house, etc	
llomestead fee	10
Provisions for one year, say seed for first crop (wheat, oats and potatoes)	
Extras	100
	100

Total outlay for first season ...... \$968

It will thus be seen that the farmer immigrant by careful management may leave Liverpool, or other British ports, arrive on a homestead with a family of five, build a house, raise a crop sufficient for another season's requirements for less than a thousand dollars (£200.)

He has a home for his family in the glorious west, the certainty of prosperity, and the prospect of every comfort. Why should the industrious farmer hesitate?

Mr. James Riddell, of Miama. Province of Manitoba, recently contributed an article to the North British Agriculturist, in which he gave the following figures as the average cost per acre of wheat produced on his farm in 1879 and 1880 :---

Ploughing	\$2	00
Seed.	Ťõ	90
Sowing and harrowing.		
Reaping		
Binding	0	85
Stocking		
Carrying and stacking	1	10
Threshing	1	80
0		

B

\$8 05

## TO MANITOBA!

When and how to go to the Prairie Province—From British Ports to Canadian Ports—Steamship Lines and Railway Connections—Quebec, Halifax and Portland—Advice about Sailing—A chapter of general information for the Immigrant.

The time has long since gone by when it was a question whether the man of limited means, with a family and but poor prospects in the Old World, could better his condition by going to the New World and striving to build up a home and a competence for hinselt and his family. There is no longer a question about his being able to do so; it is certain that any man who is able and willing to work, and who has any experience or adaptability for agricultural pursuits, can, in the course of a few years, build up a better and more prosperons future for himself and family in the thinly-settled Province of Canada than he can in the over ropulated districts of England, Scotland or Wules. Thousands have tried the experiment during the last quarter of a century and practically proved its success by following in their footsteps encouraged by their success, and frequently helped by remittances from those who have done so well as to be able not only to support themselves comfortably, but to assist others who were left behind. The question now-a-days, therefore, is not whether to come to Canada or not; but when to come and how best to get there, and this charter is intended as a guide to those who have determined to try their fortunes in the largest, most important and most flourishing colony of the British Empire. First, let us say a word as to

#### Who should come to Canada.

It must always be borne in minit that Canada is essentially an agricultural country; although we have immense forests, prolific fisheries and almost inexhaustible mineral wealth, still our rich soil, splendid pasture-lands and magnificent wheat-producing prairies are the very backbone of the country; and agriculture is yearly and yearly becoming more and more the staple industry of the country; therefore, the "tillers of the soil" are the class who are most needed here, and who are most certain of achieving success by steady industry. The agricultural resources of Canada are practically limitless, for in the vast prairies of the North-West we have a country, capable of producing the finest wheat in the world, which far exceeds in extent all the wheat producing territory of Europe combined; and almost the whole of this bounteous heritage is as yet untouched by the plough or harrow, and awaits the hand of man to burst forth into smiling crops of plenty. To the farmer, then, Canada offers the greatest inducements; but there is also scope for the labourer, the mechanic and the artizan; and the demand for these latter will increase as the country grows in prosperity and our manufactures become more thoroughly developed. During the past year the manufact which the been suffe be perma the next f to fill up 1 domestic can be su sure of su are inclin grant of of needed t pounds o him to co

> In n or Glasg Manitob to New more ex destinat exposes from w1 agents a their wa Liverpo touching agents i nearest sailing, informa applicat ment B letters o all ques as a pl Liverpo the day that th Crossin

> > has los trip ha provisi either of large a familie good n a numi to atte has to wash-l

#### FOR MANITOBA AND THE NORTH-WEST.

manufacturing industries of the country have greatly recovered from the depression under which they—in common with the manufactures of Great Britain and the United States—had been suffering for the past four years; and the present indications are that the recovery will be permanent, and the field 'or mechanical labour in Canada very much enlarged during the next few years. Profess...all and literary men and clerks are not advised to come, unless to fill up previously secured positions; but there is always a considerable demand for female domestic servants at good wages, and farm labourers, provided they are strong and healthy, can be sure of obtaining employment. The class, however, which is most needed and most sure of success is the tenant farmer—with some capital, or those who have some means and are inclined to adopt farming pursuits. Although the Canadian Government makes a free grant of one hundred and sixty acres of land to every actual settler, still a little capital is needed to stock it, erect buildings, etc., and the immigrant who has a couple of hundred poinds or so to begin with, starts under favourable circumstances which cannot fail to lead him to competency in ten or fifteen years, if he is steady and industrious. Having decided to come, the next questions are

#### How and when to come.

In answer to the first we would say come by one of the steamship lines from Liverpool or Glasgow direct to Canada, landing at Quebec and thence pursuing the journey by rail to Manitoba or the North-West. In no case is it advisable to go by any of the American lines to New York or any other American port (except Portland in the winter) as they will prove more expensive in the end, and the inmigrant will consume more time in reaching his destination in the North-West than by adopting the Canadian route; beside which he exposes himself to the risk of being swindled by irresponsible land agents and speculators, from whom he is protected in Canada, by the Domnion Government having responsible agents at all important points, to farnish immigrants with information and to direct them on their way. The three lines of steamers running direct to Canada are the Allan from Liverpool and Glasgow, tenching at Londonderry; the Domnion Line, from Liverpool, touching at Quebec, and the Beaver Line from Liverpool. All these companies have local agents in all parts of England, Scotland and Ireland; and it is always best to apply to the nearest local agents who will turnish full information respecting rates of nassage, dates of sailing, &c.; and supply the applicant with a number of pamphlets on Canada, containing information respecting public lands. &c. If there does not happer to be a local agent, then application should be made to the Canadian Minister to England, at the Canadian Government Buildings, 31 Victoria Street, London, E.C., where prompt attention will be paid to letters or personal application, and the fullest information given to intending immigrants on all questions of interest to them. It is always best to purchase a ticket before leaving home, as a place in the ship is thereby secured and much delay and inconvenience avoided in Liverpool. In the way of general information it may, however, be stated that Thursday is the day for leaving Liverpool, and the day following from Londonderry or Queenstown, and that the

#### In the Steerage

has lost nearly all the horrors which it entailed twenty-five or thirty years ago, when the trip had to be made by sailing vessels; the passengers had to furnish and cook their own provisions, and were huddled together like sheep in a pen without the slightest attempt at either decency or comfort. Now the various steamships bringing passengers to Canada have large and convenient steerages divided into compartments, one for married couples and families, another for single men and a third for single women; the company furnishes three good meals a day consisting of meat, vegetables, bread and butter, coffee, &c., and there are a number of attendants to look after the conforts of the steerage passengers, besides a doctor to attend to their ailments. A separate sleeping berth is provided for each passenger, but he has to provide himself with a bed and bedclothes, besides a tin plate or two, knife and fork, wash-basin and drinking cup, all of which can be procured in Liverpool for a few shillings;

-From Briand Railway dvice about Immigrant.

the man of limited better his condition petence for himselt lo so; it is certain nee or adaptability a better and more a better and more of Canada than he ousands have tried oved its success by usands are yearly ped by remittances selves comfortably, therefore, is not yet there, and this eir fortunes in the b. First, let us say

cultural country; le mineral wealth, g prairies are the g more and more the class who are dy industry. The st prairies of the the world, which i; and almost the rrow, and awaits her, then, Canada the mechanic and rows in prosperity he pas' year the but it will be as well to apply to one of the officers of the Company, or to the Dominion Immigrant Agent for advice where to get them, and so avoid imposition. Of course, these articles are the immigrants' property and will be useful to him after his arrival, especially on his journey by rail to the North-West, which occupies some days. We wish to impress on immigrants to Manitoba and the North-West, the desirability of coming direct to Quebec in the summer time, and not to fall into the error of taking a ticket for Halifax or any American port, as that involves a long and tedious railway journey and considerable additional expense. If the immigrant desires to come out during the winter months, when the St. Lawrence is frozen and navigation to Quebec is closed, then he should take his ticket to either Halifax or Portland, and come up to Quebec by the Intercolonial or Grand Trunk Railways.

#### When to come to Canada

As a rule the immigrant should not come to Canada during the winter months, say, from December to April, as there is less chance of the mechanic or artizan obtaining employment then than at any other time; and, as de ground is covered with snow, there is, of course, no opening for the tenant-farmer or agricultural labourer until spring, which commences about the middle of April. Spring is earlier in Manitoba and the North-West than in the older provinces, and the immigrant leaving Liverpool about the middle of April, when the steamers begin running to Quebee, would arrive in Manitoba in plenty of time to get some of his land, and have a senson of seven months before him in which to build his house, get some of his land under cultivation and gather his crop before winter comes on. The spring, or early summer, is, therefore, the best time for the intending settler to come out, as it is also for farm and other labourers. Farm hands should recollect that although harvest time is the best for them, and they obtain higher wages then, it is better to come out before harvest, and endeavour to get an engagement by the year, thereby securing steady employment during the dull senson. It is a'se well for farm labourers to remember that there is some difference between farming in England and in Canada, and that they will be much more valuable after they have spent a year here and learned " the customs of the country," than on their first arrival; and that, therefore, it is very mwise to refuse an engagement for a year because the wages appear to be a little low, or less than hands who have been for some years in the country are getting. Having settled the time of departure, the next thing for the immigrant to consider is—

#### What to take with him.

And here we may say that he will find it most to his profit and convenience to travel in " light marching order" and not incommode himself with henry and cumbrous articles which can be easily obtained in Canada as cheap, and in some cases cheaper, than in Great Britain, and better adapted to the climate and the country. Bedsteads, bureaus, carpets, and furniture generally should be sold off, but it will pay to bring good bedding, blankets, house linen, &c., and a good supply of woollen and other warm clothing which can be purchased cheaper in the United Kingdom than in Canada. There are also many little nick-nacks and useful household articles which will bring little or nothing if so'd, but will come in very handy in the new house; but due care should always be taken as to size and weight. The steamship companies allow ten cubic feet of luggage free, and the railway companies 150 pounds of baggage free for each adult ticket; but all excess is charged for, and although the charge is moderate still it amounts to a considerable sum for a long journey like that from Liverpool to Manitoba. It is quite unnecessary for farmers, farm labourers, or mechanies to bring their implements or tools with them, as they can purchase them in the nearest town to their ultimate destination at moderate rates, and better suited to the country, in most cases, than what they would bring with them. There may be some exceptions with regard to mechanies having tools for special tracks, but even then it will, in most instances, be found more convenient to have the money than to be encumbered with a lot of heavy tools. Such articles as are neeled on the voyage should be packed in a values or carpet-bag and taken into the berth ; everything else should be packed in a values or carpet-bag and taken

with the pa the port of jacket, and point on will member of and none a

Once fi with the irrequired to be adhered comply with he have an Surgeon, iv on the Cau try to avo sen-sicknes en-sicknes the remuir themselves heavily on from ten t on bing

> to which r part of U. household careful to will find e It is well, parcels of Customs possible, t from the ( and best a time and To reach from ther Canada 1 makes no of which sheet of f Quebec to about £5 Montreal immigrat the cost chiefly f afford to Steamsh

with the passengee's name and destination, there will be placed in the hold and delivered at the port of debackation. For wear on board, dark, warm clothes are best, and an old peajacket, and a heavy clock or shawl will be found very convenient to have. There is one point on which introding immigrants should be very careful, and that is to see that every member of the family is in good health, for a strict examination is made before embarking, and none apparently affected by any contagious disease is allowed to sail.

#### On board

Once failly embarked the immigrant will do well to make him telf thoroughly acquainted with the rules of the ship, which he will find heng up in the steerage, and which he is required to obey while at set. The rules are not very numerons or exacting, but they must be adhered to, and the steerage passenger will find it to his confort and convenience to comply with them, thereby conducing to his own health as well as that of others. Should he have any real cause of complaint, he should make it known to the Captain, who, with the Surgeon, is required to visit the steerage every day; but tho steerage is so well conducted on the Canadian steamers that there is very little cause for complaint, and passengers should try to avoid giving unnecessary trouble by complaining without just cause. In case of sensickness there is scarcely anything to be done but to "grin and bear it," although, of course, if the sickness is very long or violent the doctor will attend the sufferer. It must be needed to either. Surviciness solution here is no extra charge to rither, such and where such as there is supply themselves with a few books and papers, or they may sometimes find the ture days, and the remainder of the trip will pass very pleasantly. Immigrants will do well to supply themselves with a few books and papers, or they may sometimes find the ture then ang a little heavily on their hands. During the spring and summer the passage seldom lasts more than from ten to twelve days; and in about that time after leaving Liverpool he can cours on being

#### Landed at Quebec,

to which port only it is best to take a ticket, and there procure another ticket to whatever part of Canada may be desired. Immigrants' baggage is admitted free and includes all household effects, clothing, &c., but not uncut cloth in pieces ; therefore, it is as well to be careful to have all clothes cut out at home and made up either there or on the voyage, which will find employment for the women and girls when they will be glad of something to do. It is well, also, to remember that the attempt to smuggle through the Custom House small parcels of dutiable goods might lead to very scrious consequences, for although the Canadian Customs officers are very considerate with immigrants and save them as much trouble us possible, they are very severe with would-be smugglers. At Quebec the immigrant can get from the Government Immigration Agent all the information he requires as to the cheapest and best why to get to any part of Charle he may desire, and it will be found to save much time and trouble to consult him, or some of his assistants, instead of frusting to oncself alone. To reach Manitoba the quickest way is to go all rail by way of the Grand Trunk to Detroit, from thence, by way of Chicago and St Paul, to Emerson, where the branch line of the Canada Pacific runs to Winnipeg, the capital of the Province; or, if a day or two longer makes no difference, it will be pleasanter to go by rail to Collingwood or Sarnia, from each of which places a line of steamers runs to Duluth, at the head of Lake Superior—the largest sheet of fresh water in the world—and from thence by rail to Winnipeg. The journey from Quebec to Winnipeg will take about six days, and the cost by immigrant train (3rd class) is about 25; it must be remembered, however, that this does not include meals; but at Quebee, Montreal, Toronto, and other points along the line the Government has erected depots for immigrants where an excellent meal can be had for twenty-live cents (one shilling) so that the cost of "living by the way" need not be very great. This chapter has been intended chiefly for immigrants coming out in the steerage; formers and others of means who can afford to come out as saloon passengers are referred to the advertisements of the different Steamship Companies.

or to the Dominion . Of course, these rival, especially on wish to impress on lirect to Quebec in ix or any American iderable additional nths, when the St. take his ticket to h or Grand Trunk

inter months, say, obtaining employsnow, there is, of til spring, which nd the North-West e middle of April, plenty of time to o build his house, er comes on. The r to come out, as although harvest come out before ig steady employ-uber that there is hey will be much of the country," n engagement for the have been for e, the next thing

ience to travel in cumbrous articles er, than in Great aus, carpets, and , blankets, house an be purchased little nick-nacks will come in very nd weight. The y companies 150 nd although the y like that from or mechanics to nearest town to , in most cases, s with regard to tances, be found vy tools. Such t-bag and taken plainly labelled

#### MACDOUGALL'S ILLUSTRATED GUIDE,

#### RAILWAY AND STEAMBOAT CONNECTIONS BETWEEN HALIFAN, QUEBEC, SARNIA, COLLINGWOOD AND THE GREAT NORTH-WEST.

We have condensed from official time-tables of different railway and steamboat lines, between Halifax and Winnipeg, such information as will serve to assist the intending settler in his calculations before starting on his journey. FROM HALIFAX TO QUEREC, IS A DISTANCE OF 686 miles via INTERCOLONIAL RAILWAY; co Montreal, it is 843 miles; to Toronto. 1,191 miles; to Detroit, 1,422 miles; to Chicago, 1,706 miles; to Emerson, Manitoba, (Inter-national boundary line), 2.506 miles; to Winnipeg, 2,569 miles. Leaving Halifax, Monday, at 2,45 P.M., you can arrive at Quelece. at 3,40 P.M., on Tuesday; at Montreal, Wednesday, 6,00 A.M.; at Toronto 11,15 P.M.; at Detroit, Thursday, 0.55 W.M. et Chicago, 2000 have a the Marson Supplement of SP.M. at Detroit, Thursday,

2.35 A.M.; at Chicago, same day, 7.40 P.M.; at Emerson, Sunday, 4.45 P.M.; and at Winnipeg, 8.05 P.M.

Some through trains are being run in faster time, but the above figures may be considered reliable.


The different routes by rail and boat, by which the traveller can reach the Canadian

North-West, are as follows:— *Via* INTERCOLONIAL RAHLROAD to Quebee, connecting with the GRAND TRUNK to Chicago, with the CHICAGO AND NORTH-WESTERN to St. Paul, or, by the CARCAGO, MILWAUKEE AND ST. PAUL to St. Paul, (choice of routes), St. Paul to Emerson via the ST. PAUL, MINKAPOLIS AND MANITOBA RAILWAY, and via CANADIAN PACIFIC RAILWAY to Winnipeg, and the west. At Toronto, the traveller may take the GREAT WESTERN RAILWAY to Detroit, connecting with the MICHIGAN (CHWRPAL, for Chicago, with some connections as holors estated between Chicago and Winnipeg, and a choice of going over the ALBERT LEA ROUTE, contenting with the MICHICAGO, Winnipeg, and a choice of going over the ALBERT LEA ROUTE, over the CHICAGO, ROCK ISLAND AND PACIFIC RAILWAY to St. Paul. There is also another route from Toronto, over the CREDIT VALLEY AND CANADA SOUTHERN RAILWAY, with through connections for Chicago, St. Paul, Emerson, Winnipeg, Brandon, and the west. All these competing roads with their connections, are running fast through trains, with

all modern conveniences, through tickets, etc. Prices of tickets, may be learned at any ticket office.

If the traveller prefers to go a portion of this long journey by water, he may vary his trip by taking a steamboat at Sarnia, (near Detroit) and travel the beautiful waters of Lake Superior to Duluth with the NORTH-WEST TRANSPORTATION COMPANY'S LINE, or being to be a set of the set of t

The reader will see that there is no difficulty in reaching this far-famed country, and it may be said that rival lines are putting forth every effort to attract patronage, leaving no stone unturned to increase their facilities and carry freight and passengers to their new home, cheaply, comfortably and satisfactorily. The CANADIAN PACIFIC RAILWAY has 200 miles of road in operation, west of Winnipeg, and are extending the line west rapidly. Steamboats navigate the Assimibolic River, west of Winnipeg, for 300 miles. They also ply between Emorson and Winnipeg, on the Red River, and also run to Selkirk, a distance of 20 mlles.



VULCAN IRON WORKS, F. H. BRYDGES, PROPRIETOR.

is Doue Trave and of

Chapter

#### While

miscellany tions, from important during pro A grea

an official settler from his own ex Havin

railroad, a expectatio knows that virgin pra of the won

The fi general in section of Pacific Ra he given t Brandon, marked of

The n in advanc general id from the o He may t clearly th field note prairie, it is fresh w

#### LIFAX, QUEBEC, I-WEST.

and steamboat lines, the intending settler UENEC, IS A DISTANCE IS miles; to Toronto, on, Manitoba, (Inter-

ec. at 3.40 P.M., on at Detroit, Thursday, 4.45 P.M.; and at

figures may be con-

reach the Canadian

he GRAND TRUNK t. Paul, or, by the rontes), St. Paul to RALLWAY, and vid Oronto, the traveller with the MICHIGAN tween Chicago and wer the CHICAGO, s also another ronte 'HERN RAILWAY, andon, and the west. through trains, with y be learned at any

he may vary his trip tiful waters of Lake MPANY'S LINE, or Y, and there connect At Duluth, conneconnects at Glyndon

med country, and it tronage, leaving no s to their new home, RAILWAY has 200 hne west rapidly. les. They also ply rk, a distance of 20



TOR.

## ARRIVED IN THE WEST.

A Chapter of Actual Experience in Prospecting for, and Locating Land.—What is Done and How it is Done.—Things that must be Learned by Every Traveller Crossing the Prairies.—Extracts from Official Publications and the Recapitulation of Practical Points not to be Lost Sight of.—Rauges, Townships, Sections, Quarter Sections, Homestends.—Pre-emptions, Railway Lands, Hudson's Bay Company Lands, Reserves, etc.—How Survey Lines are Marked on the Ground.—Where and How to Find the Houndaries of Sections, Quarter Sections, Section Posts, Monuments, Mounds, etc.—In Camp.— On the Trail.— Prospecting for Locations.—At the Land Office.—The First Break.—The New Home.

RULES AND REGULATIONS TO BE CAREFULLY OBSERVED.

While the reader has had placed before him in the previous pages of this work, a largemiscellany of practical information, together with railway and Government land regulations, from which he has formed a clear idea of what is demanded of the settler, it is important to describe to new-comers what must be done after arrival in the country and during progress to a proposed location.

during progress to a proposed location. A great deal of the information in this chapter is taken from the "Surveyor's Manual," an official pub ication, but it is the purpose of the writer to advise and instruct the new settler from actual experience, and the truth of the different statements will be verified by his own experiences should be journey to the interior of the great West.

having been carried rapidly, confortably and safely over two or three thousand miles of railroad, at every stage of which long journey the traveller's enthusiasm is increased, and his expectations are brightened by the evidences on all sides of wealth and prosperity, when he knows that further on in the great undeveloped West, there is still a grander country, where virgin prairies are open to his choice, he is safely landed then at one of the crowded hotels of the wonderful city of Winnipeg.

The first thing to do of course is to visit the Government Land Office, where maps and general information may be obtained. After having formed an idea as to the particular section of country he intends to locate his new home, it will be well to visit the Canadian Pacific Railway and Hudson's Bay Company land offices, where valuable information will be given the settler. Those who stop of at Emerson, or go through to Portage la Prairie, Brandon, and other points, will have to visit the nearest land office, which will be found marked on the general map.

marked on the general map. The next question is what kind of information is it necessary for the prospector to obtain in advance of a personal inspection of the land. Having studied the map, and obtained a general idea of how closely the section of country he intends visiting is settled, he can learn from the officers in charge, what homesteads and pre-emptions are still open for settlement. He may then purchase township maps, on a scale of two inches to the mile, which show clearly the character of the country, whether prairie, timber, hay land, swamp, etc. The field notes of the surveyor may also be examined. In case the location selected is open prairie, it will be necessary to learn how near wood lots can be obtained, also, whether there is fresh water streams or ponds throughout the township.

#### MACDOUGALL'S ILLUSTRATED GUIDE,

#### SYSTEM OF SURVEY.

" Tl

of survey

numbere

payment adjoinin (except free hon sections of the Co trom the

Railway Land Re odd-nun stated in small ca

a yoke o for one i he may

take wit in large probabl

himself try to er For ins method

with a r

availabl

deeper t

especial the first the influ and left importa

difficult first bre importa

kind of

grain tl rotten.

oats in 1

bushels \$75 Les farmers and do-

that is

another hoeing

heavy c sod is v subsequ easily l

instanc becomithey be

It is fo

better s

with vo they ar

ascerta

number

Depart

Th

The system of survey in force in the Dominion lands in the North-West is very simple and easily understood, even by one entirely inexperienced. The lands are laid off in townships, which are almost square in form, measuring on their east and west sides, from centre to centre of road allowances, which form their boundaries, exactly 433 clains, and on north and south sides, 486 chains, more or less according to slight convergence or divergence of meridinas. These townships are numbered in regular order northward, from the 40th parallel of north latitude, which forms the INTERNATIONAL BOUNDARY LINE, between the territories of Canada and those of the United States, and they lie in ranges which are numbered in regular succession westward of standard north and south lines called "principal meridians," to be found marked on official maps. Each township is sub-divided into thirtysix sections of 640 acres, or one square mile.

#### OUTFITTING FOR THE TRIP ACROSS THE PLAINS.

The reader, by referring to page 15 of this work, will find a list of articles with prices, which are actually necessary for the farmer who is taking a location; but of course those with means, will buy more plant for the purpose of breaking up a greater quantity of land. Those who intend going West, however, to prospect for land in advance of actual settlement, will need only a camping outfit. These preparations may be made as economically or extravagantly as taste and means suggest. A poor man, or a party of two or three, can get along very well with a native pony and cart, a small test, cooking utensils, a pail, axe and auger, but a pair of ponies and light buckboard (a four-wheel affair made very light and capable of carrying a considerable load) much used throughout the country and in general use among surveyors, engineers, prospectors and travellers generally, is the most comfortable mode of travel. Canvas beds and chairs, folding into a very small space, may be purclased, and small stores with complete " (ki' of cooking utensils, all fitting into each other in small space, are convenient, although the camp fire is still the popular way of cooking in the North-West. A prospector should, however, carry just as little bagrage as possible, and only such articles as are positively necessary and of every-day use. Besides blankets, two rubber sheets should be included for camping out. A small coal oil store is often found very convenient, especially where the traveller is cam bing on open prairie, some distance from vood. Horses should be hobbled at night, especially in fly time, but in case of losing horses, it should be very particular to extinguish camp fires, or a destructive partic fire may sweep over many miles of country. In ease, however, that a party is in danger of being overtaken by a fire, which frequently travels very rapidly, the danger may be avoided by setting fire to the prairie to leeward, the party following with their outtie not the ground so burnt. Besides maps, the prospector should be sup

#### IN THE FIELD.

The course of lines surved in the North-West is marked on the ground by the erection of Tosts or mounds, which guide the prospector and also serve as landmarks to establish boundaries of farms. These posts and mounds indicate corners of townships, sections and quarter sections, and will be always found on the northeast corner. Posts are three inches wide and show two feet above ground. On the prairie the posts stand in the centre of "counds. Iron posts are placed at township corners and the top figure inscribed upon them, indicates the number of the township which that side of the post faces, and the lower figures indicate the range. Quarter section posts are simply marked  $\frac{1}{2}$ . With these points tally understood, it is not difficult for the prospector, after selecting a location, to proceed to the nearest land office and give an intelligent statement of where he desires to settle. It must be remembered that sections No. 8 and 20, and 11 and 29, are reserved for Hudson's Bay Company and for School Lands.

#### FOR MANITOBA AND THE NORTH-WEST.

#### PRACTICAL POINTS.

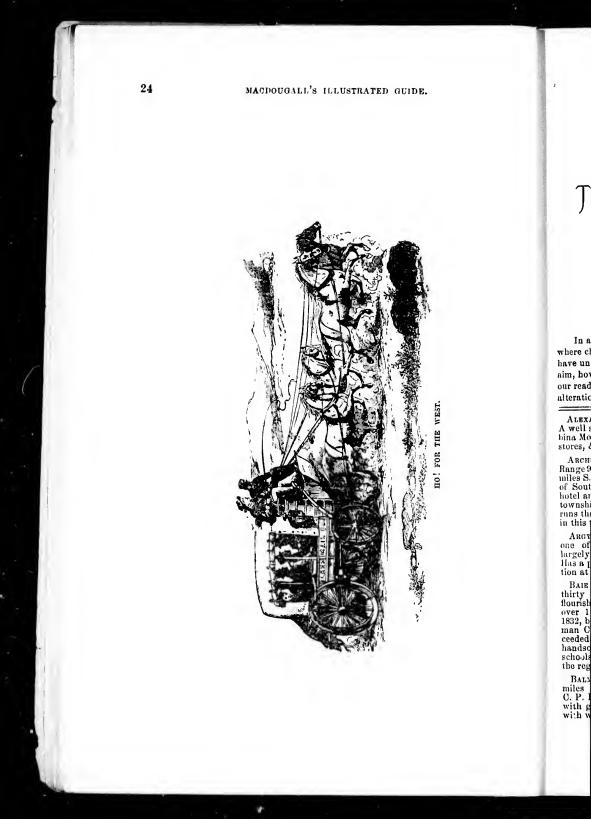
-West is very simple ands are laid off in and west sides, from y 483 chains, and on ergence or divergence ward, from the 49th ty Line, between the in ranges which are ness called "principal b-divided into thirty.

acticles with prices, but of course those ter quantity of land. of actual settlement, as economically or two or three, can get nsils, a pail, axe and made very light and intry and in general the most comfortable e, may be purchased. to each other in small ay of cooking in the age as possible, and esides blankets, two ve is often found very some distance from case of losing horses, dward. Prospectors airie fire may sweep r of being overtaken led by setting fire to e ground so burnt. field glass would be rk will be found a ugh sloughs and wet better bottom than information as to the e a good rest in the

ad by the erection of dmarks to establish nships, sections and usts are three inches and in the centro of uscribed upon them, und the lower figures these points tully the proceed to the to settle. It must d for Hudson's Bay

" The settler from the United Kingdom will, at first, find the nomenclature of the system of survey a little new and strange; but he will, on slight acquaintance with it, become of survey a little new and strange; but ho will, on single acquaintance with it, become charmed with its simplicity. A settler may obtain a grant of 160 acres of land free, on even-numbered sections, on condition of three years' continuous residence and cultivation, and payment of an office-fee amounting to ten dollars; and he may purchase on reasonable terms adjoining portions of sections by "pre-emption" or otherwise. All even-numbered sections (except 8 and three-quarters of 26, which are Hudson's Bay Co.'s Lands) are open for entry as free homesteads or as pre-emptions, unless already taken up by settlers. Odd-numbered sections (with the exception of 11 and 29, which are School Lands) for 24 miles on each side of the Granding Pacific Railway, may be generally stated to be Railway Lands, nurchasable sections (which the exception of it and 25, which are benot blands) for 2 hards on each trie of the Canadian Pacific Railway, may be generally started to be Railway Lands, purchasable from the Company, and not open for homestend and pre-emption. There are also other Railway Lands, which have been appropriated in aid of similar undertakings. (See Official Land Regulations, next chapter.) Beyond the limits of the land granted to such enterprises odd-numbered sections may, if surveyed, be purchased direct from the Government, on terms of the Pacific Railway of the limits of the land granted to such an terms stated in the Regulations referred to. A sottler in Manitoba may commence on comparatively small capital; that is, enough to build one of the inexpensive houses of the country, to buy a yoke of oxen and a plough his seed grain, and sufficient provisions to enable him to live for one year, or until his first crop comes in. With a little endurance at first, from this point he may attain to a position of plenty and independence. On the other hand, a settler may take with him to Manitoba or the North-West Territories considerable capital, and invest it in large farming operations, either in wheat growing or stock raising, both of which he will probably find very profitable. The settler from older countries should be careful to adapt himself to those methods which experience of the country has proved to be wise, rather than try to employ in a new country those practices to which he has been accustomed at home. For instance, with respect to ploughing, or, as it is called, "bneaking" the prairie, the method in Manitoba is quite different from that in the old country. The prairie is covered with a rank vegetable growth, and the question is how to subdue this, and so make the land available for farming purposes. Experince has proved that the best way is to plough not deeper than two inches, and turn over a furrow from twelve to sixteen inches wide. It is especially desirable for the farmer who enters early in the Spring to pat in a crop of oats on the first breaking. It is found by experience that the sod pulverizes and decomposes under the influence of a growing crop quite as effectually, if not more so, than when simply turned and left by itself for that purpose. There are also fewer weeds, which is of very great importance, as it frequently happens that the weeds which grow soon after breaking are as difficult to subdue as the sod itself. Large crops of oats are obtained from sowing on the irrst breaking, and thus not only is the cost defrayed, but there is a profit. It is also if great importance to a settler with limited means to get this crop the first year. One mode of this kind of planting is to scatter the oats on the grass, and then turn a thin sod over them. The Rind of planting is to scatter the onts on the grass, and then this a thin so over the set of grain thus buried quickly thinds its way through, and in a few weeks the soid is perfectly rotten. Mr. Daley, near Bigstone City, in the vicinity of Bigstone Lake, sowed ten acres of oats in this way. He put two bushels and a peck to en acres. In the fall he harvested 420 bushels of oats, which he found to be worth enough to pay for the breaking and give him \$75 besides. This is a practical reported experience. There is also testimony from other farmers to similar effect. The settler should plant potatoes the first year for his family use, and do other little things of that kind. Potatoes may he up thing a bure as Lung the 20th. and do other little things of that kind. Potatoes may be put in as late as June the 20th. All and to other infinite infinite or intervalue and the posterior share as since the ground, and then turn another furrow to cover them, the face of the grass being placed directly on the sed. No hoeing or further cultivation is required except to cut off any weeds that may grow. Very heavy crops of line polatoes have been grown in this way. Before the prairie is broken the sol is very tough, and requires great force to break it, but after it has once been turned the subsequent ploughings are very easy, from the friability of the soil, and gang plonghs may easily be used. On account of the great force required to break the prairie in the first incluses there are many when we are the press in a day a discussion of the soil. becoming sick in Manitoba when first taken there from the older parts of the continent, until they become accustomed to the new feed and the country, especially if they are worked hard. It is for this reason that oxen, which are not liable to the same casualties as horses, are better suited for breaking the prairie. A pair of oxen will break an acre and a half a day, with very little or no expense at all for feed. Mules have been found to do very well, and they are considered well adapted for prairie work. Distances on the Map, in miles, may be ascertained approximately by counting the Townships to be passed over and multiplying the number by six.

This chapter of "Practical Points," is taken from an official publication issued by the Department of Agriculture.



## GAZETTEER

# Jowns, Villages and Settlements

#### MANITOBA

#### ANL THE

## NORTH-WEST TERRITORIES.

In attempting to compile a correct and reliable GAZETTEER for the Canadian North-West, where changes are so rapid, and where new towns spring into existence every few weeks, we have undertaken a difficult task, and one not easily fulfilled satisfactorily. It has been our aim, however, to collect such information from *those on the spot* as will serve the interests of our readers, and we shall trust to future editions to make the necessary amendments and alterations.

ALEXANDRIA.—Township 2, Range 6, west. A well settled township, south west of Pembina Mountain, having a post office, general stores, &c.

ARCHIBALD, P. O. — Tupper Township, Range 9, west. Pembina Mountain district, 80 miles S. W. from Winnipeg, on projected line of South-Western Railway. A post office, hotel and store are already established. The township is well settled. Big Pembina River runs through, and Bethune's Lake is situated in this township.

ARGYLE.—Township 14, Range 2, west. In one of the half-breed reserves, but now largely occupied by a thrifty class of farmers. Has a post office 12 miles from Railroad Station at Stonewall.

BAIE ST. PAUL.—On the Assinibility, about thirty miles from Winnipeg, is a very flourishing settlement with a population of over 1,000. The parish was established in 1832, by Rev. George A. Belcomet, and a Roman Catholic church built, which was succeeded four years ago by a very large and handsome structure. The town has several schools, hotels, post office, stores, &c., and the registry office for Marquette East.

BALMORAL.—Township 15, Range 2, cast, 8 miles north from Stonewall on line of the C. P. R. West is a well settled township with good soil, and is abundantly supplied with wood, has several schools and churches,

and on Section 7 a store, blacksmith shop, and post office. A grist mill is soon to be erected.

BATTLEFORD, N.-W. T.—Is the Capital of the North-West Territory, and is well situated on the south bank of Battle River, about two hundred feet above the waters, almost at the confluence of that river with the Saskatchewan, which is navigable to this point, and on which the Hudson Bay Company has steamers running. Government House is a fine edifice, and with the offices of the Stipendiary Magistrate and Registrar forms an imposing range of buildings. Battleford is the headquarters of the Mounted Police, is connected with the outer world by telegraph, and boasts the first newspaper published in the North-West Territorics, the Saskatchewan *Herald*, a very spicy little sheet. There are three churches, Catholic, Protestant and Presbyterian, and a school; and a population of about tour hundred besides the Police. Battleford is already a place of some imporance, and may yet rank among the cities ot the North-West.

BEACONSFIELD, P.O.—Section 19. Township 6, Range 9, west, 20 miles S. E. from Hall's Landing on Assiniboine River, with weekly mail service by stage from Emerson, five miles from steam saw mill and grist mill, with 3 run of stones. In centre of a thick and wealthy English settlement. BELMONT.—Township 4, Range 6, west, a thriving settlement with about 100 population, situated south-west of Boyne, which is the nearest post-office.

BERGFIELD, a Mennonife village in section 7, Township 5, Range 5, cast.

BERGTUAL, a Mennonite village in section 24, Township 7, Range 5, east.

BERLIN-Township 14, Range 4, west, population about 100; nearest post-office Ossowo.

BLUMENGARDT, a Mennonite village in section 35, Township 7, Range 5, east.

BLUMENNOF, a Menaonite village in section 35, Township 7, Range 6, east.

BLUMENONT, A Mennonite village in section 35, Township 7, Range 6, east. Has a steam saw and grist mill. Customs House being bailt this fall.

BLUMERFELD, a Mennonite village in section 21, Township 6, Range 5, cast.

BLUMSTRIN, & Mennonite village in section 17, Township 6, Range 5, east.

BOYNE.—Township 6 Ranges 4 and 5, west, a very flourishing settlement first settled in 1872, has a post office, store, and is growing very rapidly.

BRANDON .- On the Assiniboine River; has since the crossing of the C. P. Railway been located there, and within a few months, sprung from an unnamed spot to a town of considerable importance, and is now attracting more speculative interest and invested capital than any other point west of Winnipeg. Over \$100,000 has already been realized from the sale of its lots, which have commanded as much as \$1,000 each in choice positions. And, with the magnificent country which will be tributary to it, it bids fair to fulfil the expectations of its energetic and sanguing residents. Indeed it is fair to pre-sume that within a few months it will be second only to Winnipeg in importance in the Province.

BRANT.—Township 14, Range 1, east. A very fine township almost tully settled, has a large average of crop this year. School and post office 5 miles north from Stonewall on C. P. Ry.

BURNSIDE.—'Township 12, Range 8, west, hetween Lake Manitoba and Assiniboine River. Post office and school on Section 16, 10 miles west from Portage la Prairie. Messrs. Kenneth McKenzie and H. Grant were the first settlers, and are the largest grain growers. Population about 350.

CALEDONIA.—Township 9, Range 7, east. A fine settlement, situated north-east of the parish of Ste. A nue des Chenes, which is the nearest post office.

CARMAN.-Section 39. Township 6, Range 4, west. On boyne River is a very fine, well cultivated district. Week'y mail communication with Emerson. There is one church. Two mills and two implement warehouses are to be erected shortly. CHANTITZ, a Mennonite village in section 10, Township 7, Range 5, east.

CLANDENOVE.—Townships 14 and 15, Range 4, cast, 7 miles west from Selkirk, hus a population of 150, school and post office. Jackfish Creek runs through the township, as also the tail to the Icelandic settlement, Gimli, on Lake Winnipeg.

CLEAR SPRING.—A settlement in Township 7, Range 7, enst, comprises about onefourth of the township, the remainder being part of the Mennonite Reserves.

CLEANWATER.—Section 16, Township 2, Range 12, west, 100 miles west from Emerson on Cypress Creek at the crossing of main hichway to Truth Mountain and the Souris. The river whose clear, beautiful water gives the village its name, has some good water power in the vicinity. Clearwater has a general store, hotel, agricultural warchouse, limestone quarry, water-power mill and post office, with every prospect of railway communication. Mail weekly.

Cook's CREEK.-Township 12, Range 6, east, has 1 school, 1 Episcopal church, is a Methodist mission station. Weekly mail. Population 220.

DEREY.-Township 13, Range 10, west. Population about 150, has a post office called Wellington.

COMINION CITY — A Station on the Pembina Branch, C. P. R., 54 miles south from Winnipeg on Rosseau River. Has 4 stores, saw mill, 2 churches and post office. Population 200.

DUCK LAKE, N.-W. T.—This settlement is about twelve miles south-east of Carlton House, 510 miles west of Winnipeg, and is fast becoming a considerable commercial centre. Stobart, Eden & Co. have a large store here, and there is a Catholic church and school, the latter in charge of the Grey Nuns.

DUFFERIX.—Township I, Range 2, east, comprising I. R. II east, and the settlements on the river, except West Lynne. Has a Presbyterian church, several stores, hotel, post office, &c, and is quite a flourishing settlement.

DUFROST.—A station on the Pembina Branch Railway, 42 miles south from Winnipeg.

DUNDAS.—Township 16, Range 2, east, 15 miles north from Stonewall. Population 100.

DYNEVOR.—Formerly St. Peter's, an old settlement on the Red River, 26 miles north from Winnipeg, has post office, Protestant church and two stores.

EDEN.—Township 16, Range 15, west. A new settlement at the base of Riding Monntains, containing some of the best land in the Province with good wood and water.

EDMONTON, N.-W. T.—A Hudson's Bay post, 880 miles west of Winnipeg, has a population of about 300; rapidly increasing. It is a post of the North-West Mounted Police, and has a hotel, t shingle several on the titics, n been ta The Hi the tow chewa feet, is North-Edmon

> Form Bay Co wan, 5 a post The po thousa

cities o

Form 637 mill of the is a g where

and wi For French of Win and fif lic chu and th even b

Fon: post o of Wi perfec the Fo taken excell beets, Many FRA

the ea tled t Fni sectio

GA the R n Fr villag

> of bu. post of GL at th

tion out, Prot

mills mise towr

Gr is a ' thriv with

village in section 10, st.

nips 14 and 15, Range rom Selkirk, has a ool and post office. ough the township, celandic settlement, g.

dement in Township oprises about onethe remainder heing serves.

16, Township 2, s west from Emerson e crossing of main ain and the Souris. cautiful water gives s some good water Clearwater has a cultural warchouse, ower mill and post ct of railway com-

iship 12, Range 6, iscopal church, is a on. Weekly mail.

Rango 10, west. s a post office called

ation on the Pem-4 miles south from 7er. 11as 4 stores, post office. Popula-

-This settlement is h-cast of Carlton linnipeg, and is fast commercial centre. a large store here, church and school, Grey Nuns.

, Range 2, east, and the settlements est Lynne. Has a eral stores, hotel, quite a flourishing

on the Pembina south from Win-

Range 2, east, 15 l. Population 100. . Peter's, an old er, 26 miles north office, Protestant

of Riding Monnbe best land in the and water.

Iudson's Bay post, has a population sing. It is a post Police, and has a hotel, two grist mills, two saw mills, one with shingle and lath attachment, three churches, several stores and a post office. Gold is found on the Søskatchewan River in paying quantities, and several hundred tons of coal have been taken out within two milles of the town. The Hudson's Bay Company are laying out the town site, which, overlooking the Saskatchewan at an elevation of several hundred feet, is one of the most picturesque in the North-West. With its many advantages Edmonton must become one of the leading cities of the North-West.

Font GARLTON, N.-W. T.-Is a Hudson's Bay Company post on the North Saskatchewan, 520 miles west of Winnipeg. There is a post office here, a good store and a church. The population of the district is over one thousand.

Font Pirr, N.-W.T. —A Hudson's Bay post, 637 miles W. of Winnipeg; is the hendquarters of the Catholic mission to the Crees; there is a good church, and an excellent school where the Indian children are taught to read and write their own hanguage.

Font SASRATCHEWAN, N.-W. T.-This is a French Canadian settlement 883 miles west of Winnipeg; it numbers about one hundred and fifty souls; and has two stores, a Catholic church, and a post office. Soil is fertile, and the coal found in the neighbourhood is even better than that found at Edmonton.

FORT VERMILION, N.-W.T.--A Hudson's Bay post on the Peace River, over 600 miles north of Winnipeg. Cereals grow here to great perfection. In the garden of the offices of the Fort last year, 18 bushels of wheat were taken from half an acre, and there were excellent erops of barley, potatoes, turnips, beets, onions, carrots, parsnips and cabbage. Many of the potatoes weighed over 2 lbs.

FRANKLIN. — Township 2, Range 3, east, on the east side of Red River, is a partially settled township, having about 100 population.

FRIEDRICHSTHAL.-- A Mennonite village in section 5, Township 6, Range 5, cast.

GAUTHER.—Township 2, Range 1, east, on the Red River, 50 miles south from Winnipeg, a French settlement of about 1,000. The village has a population of 200, with 6 places of business, 1 grist mill, church, school and post office.

GLADSTONE.—Township 14, Range 11, west, at the crossing of White Mud River. Population about 500. The township is well haid out, and the place growing rapidly; has a Protestant church and school; grist and saw mills, hotels, stores, post office, &c., and promises to become one of the most important towns in the Province.

GRASSMERE.—Township P, Range I, east, is a thickly settled township, containing the thriving town of Stonewall; is well supplied with schools, churches, stores, &c. This whole township is underlaid with limestone rock. GREEN RIDGE.—Township 2, Range 4, east, 55 miles from Winnipeg, 12 miles N. E. from Emerson. 8 miles east from Dominion City on Pembina Branch C. P. R., 2 miles south from Rosseau River. It has 2 general stores, I church, school and post office, with weekly mail. Coal has been discovered 8 miles east from here.

GREENWOOD.—Township 15, Range 2. east, is a flourishing settlement, 15 iniles north-east from Stonewall on the C. P. R., has a population of about 200. Mail weekly.

GEINFELD.—A Mennonite village in section 32, Township 6, Range 5, east.

GEINTHAL.—A Mennonite village in section 32, Township 5, Range 5, east.

GROSWEDE.- A Mennonite village in section 1, Township 7, Range 4, east.

GUADENFELD.—A Mennonite village in section 19, Township 5, Range 5, east.

HEADINGLY.—One of the most flourishing settlements on the Assiniboine, 13 miles from Winnipeg, with a population of over 1,000; has a Protestant and a Presbyterian Church, and several good schools, with a good hotel, several stores and a post office.

HIGH BLUFF.—Situated on the Assiniboine River, about 50 miles from Winnipeg; is an old settlement, with a population of about 500; there is a post office, several mills, stores, &c., a Protestant Church and a Presbyterian Church.

HOCHFIELD.—A Mennonite village in section 30, Township 7, Range 6, east.

llocustant.-- A Mennonite village in section 3, Township.6, Range 5, cast.

HOLLAND.—Township 7, Range 11, west; a well settled township 6 miles from Smarts<sup>1</sup> Landing on Assiniboine River, post office on section 28. Mail fortnightly.

HUDSON.—Township 1, Range 111, east, situated east of Emerson, is a small settlement on the boundary line.

HUMBOLDT, N.-W. T —A telegraph station at the junction of the telegraph line and the Battleford road, 453 miles from Winnipeg.

KILDONAN.—On the west bank of the Red River, five miles from Winnipeg, is the oldest English parish in the Province, having been first settled by the Earl of Selkirk's colonists, in 1814, and named after their old Parish in Scotland. Population about 500. The town is a flourishing one, has a post office, several churches, stores, literary and other societies, and an excellent school. The municipality of the parishes of Kildonan and St. John was organized in 1876.

Knoxstual.-- A Mennonite village in section 40, Township 7, Range 4, east.

LETULLER. — Township 2, Range 1, east, a wcll-settled township, situated west of Rivière aux Marais, near Red River; is chiefly occupied by French Canadians who have returned from the United States under the direction of the Manitoba Colonization Society. Ilas a Roman Catholic Church and a post office.

LIVINGSTON.-Township 14, Range 12, west, on the west of Gładstone, from which it receives its mail. Population about 100.

MEADOW LEA.—Section 30, Township (of Meadow Lea) 13, Range 3, west, a station on the Oan. Pacific Ry., 35 miles north-west from Winnipeg, with population of ten families in centre of fine stock-raising country, which ships large quantities of milk daily by train to Winnipeg. It has 4 stores and 3 school houses within the township.

MELBOURNE.-Township 14, Range 5, west; population about 200; nearest post office, Poplar Point.

MELWOOD.-Township 3, itange 111, east, a partially settled township north of Rivière au Rosseau.

MENNONITE SETTLEMENTS, Pembina Mountain.—The first settlement of Meunonites, in the Pembina Mountain Reserve, took place in July, 1870, when about 300 families arrived. At the present time there are thirty-four villages, with populations of from 70 to 200 cach, making a total of about seven hundred families, or over four thousand souls. The only church in the Reservo is in their land and there is no post office, the mail being taken from Emerson. There is a school in every village, and also a grocer, blacksmith, shoemaker, carpenter, and saudiler. There are several grist and saw mills; and the people, who are nearly all farmers, are well supplied with firm stock and impl\*ments. There are settlements also at that river and Scratching River.

MILLEROOKE.—Township 10, Range 6, east, 18 miles east from Winnipeg, is a fairly settled township. Has a school, church, and post office. Population 200.

MILLS.-Township 2, Range 8, west, a new township partly settled. Alexandra is nearest post office.

MINNEDOSA.—Is a thriving town on the little Saskatchewan River, 80 miles from Portage la Prairie. It possesses a grist and saw mill, several fine stores, a first-class hotel, a post office, etc., and is growing well. Its business men are energetic and will make the town a fitting centre for the fine country surrounding it.

MOURIS — A thriving town on the Rel River, at the mouth of Scratching River, 24 miles north of the boundary line and 36 from Winnipeg. The town plot was haid out in 1877, and there is now a population of over 600; there are four fine churches, Methodist, Episcopal-Vethodist, Presbyterian and Church of England. The latter building is lately completed at a cost of \$2,500. It has also a school, two hotels, a grist and saw mill, two brick yards, two large grain warehonses, several stores and a weekly newspaper. It is the centre of a fine agricultural country, and with the prospect of early railroad con-

nection promises at no distant date to become a large town.

NELSONVILLE .- Situated in Townships 3 and 4, Range 6, about 70 miles from Winnipeg, and 58 west from Emerson. Is the lead-ing town in Southern Manitoba and is surrounded by one of the richest and best settled districts in the whole North-West. It has 3 hotels, 3 implement warehouses, a grist mill with three run of stone, saw mill, shingle factory, two cabinet factories, 6 stores, a Dominion Lands office, a newspaper, the Munitoba Mountaineer, the registry office for Dufferin and Lorne, and post office with biweekly mail. One church is completed, two are under course of construction. The professions are represented by three doctors, one lawyer and four resident clergymen. Its growth has been rapid but steady, and as it will almost certainly be a point on the Western Railway it must soon develop into a considerable town.

NIVERVILLE.—On the Pembina Branch of C. P. Ry. 20 miles south of Winnipeg, is supported on the east by the Mennonite Settlement known as Rat Creek Reserve, adjoining which on the east are the thriving settlements of Clear Springs and Point du Chêne. It has two stores, a hotel, a grain elevator, with a capacity of 30,000 bushels; a daily mail and telegraph office.

NOTRE-DAME DE LORETTE.—This parish is situated on the Scine River hetween the parishes of St. Boniface and St. Anne de Chêne, and was settled in 1860. It has a Roman Catholic Church, two schools, and several stores. The post office is Lorette.

OAKLANDS — Township 13, Range 7, west; second township north of Portage la Prairie; population about 200; has a hotel, general store, and post office.

Ossowo.—Township 13. Range 4, west, north of Baie St. Paul and Poplar Point; was reserved for German settlers by the Germar Society, Montreal, but they failing to send in settlers, the township was reopened for settlement, and has filled up rapidly. There is a post office, stores, etc.

OSTERWICK, a Mennonite village in section 25. Township 7, Range 4, east.

PARK'S CREEK.—In the old settled parish of St. Andrews, South, on Red River, 11 miles north from Winnipeg; has a store, public scheol, church, and post office, mail triweekly.

PANRY.—Township 2, Range 1, east. A partially settled township which originally formed part of the Manitoha Colonization Society's Reserve, but was abandoned.

PEMBINA CROSSING.—A rising village 75 miles west from Emerson, beautifully situated on Pembina River at the crossing of the main trail to Turtle Mountain and the Souris where the Government have built a fine bridge. It has a saw mill with an abundant supply of logs on the many lakes in its vicinity, several b country b railroad o F. Rutta for this to PENGIN River, 8

church, s a week. Plocos the old s the large famous h

store and PiLoT

Range 1 on the p Railway division tled dist ness stat mill, ag also a s Trails b Mountai and Mil from E been pa owing to

> PLUM 50 inha Has a la and a p

PLVM Populat and nor nearest

Point of Ste. place, h commo grist m

Pome fine tow cultiva Creek with a

POPI

13, Ran peg on commusettler Lake M two b grist n

Pop at the roads, ness s popula

Pos 9, Tov Paa Range

unt date to become

in Townships 3 niles from Winnirson. Is the leadnitoba and is surest and best settled th-West. It has 3 ouses, a grist mill saw mill, shingle ories, 6 stores, a newspaper, the registry office for ost office with biis completed, two netion. The prothree doctors, one three doctors, one three doctors, and staty, and as it a point on the pon develop into a

mbina Branch of Winnipeg, is sup-Mennonite Settle-Reserve, adjoining e thriving settle-Point du Chêne. a grain elevator, bushels; a daily

8.—This parish is ver between the and St. Anne de n 1860. It has a two schools, and lice is Lorette.

l, Range 7, west; ortage la Prairie; a hotel, general

Range 4, west, Poplar Point; was by the German failing to send in reopened for setupidly. There is

rillage in section st.

settled parish of River, 11 miles a store, public office, mail tri-

nge 1, east. A vhich originally a Colonization bandoned.

sing village 75 utifully situated sing of the main the Souris where fine bridge. It idant supply of n its vicinity, several business stands, a splendid farming country about it, and every prospect of early railroad communication. Mail, weekly. Jas. F. Ruttan & Co, of Winnipeg, are the agents for this town site.

PENGINS, P.O.—An old settlement on Red River, 8 miles north from Selkirk; it has a shurch, school and store. Mail service twice a week.

PIGEON LAKE.—26 miles from Winnipeg on the old stage road to Portage la Prairie, has the large and commodious hotel kept by the famous host of the old time Charlie House, a store and post oflice.

PLOT MOUD.-Section 20, Township 3, Range 11, west, 100 miles west from Emerson on the proposed route of the South-Western Railway; is the county town of the electoral division of Mountain, in one of the best settled districts in the Province. It has 16 business stands, including the publishing office of the *Pilot News*, a saw, shingle and chopping mill, agricultural warehouses, grist mill, &c., also a school, council chamber and church. Trails branch off to Calf Mountain, Truth Mountain, Pembina Crossing, Pelican Lake and Millford. Mail semi-weekly by stage from Emerson. The town site hai lately been put on the market with great success owing to its prospects of early railroad connection.

PLUMB COULER.—A French settlement of 50 inhabitanis, 7 miles south from Morris. Has a large Roman Catholie church, school and a post office.

PLYMTON.—Township 10, Range 5, east. Population about 200. Is south of Sunnyside and north-east of Prairie Grove, which is the nearest post office.

POINT DE CHENE.—A village in the parish of Ste. Anne des Chenes, is quite a thriving place, having a Roman Catholic church, two common schools; a post office, hotel and two grist mills.

POMETON.—Township 5, Range 4, west. A fine township in which 6.000 acress are under cultivation. Pomeroy Village on Tobacco Creek in section 18 has a population of 39, with a stone church and post office.

POPLAR HEIGUTS.—Section 23, Township 13, Range 3, west, 40 miles west from Winnipeg on the line of C.P.R., with daily mail communication. 1s the distributing point for settlements on the south-western shore of Lake Manitoha. There are two general stores, two blacksmith shops and fair prospect of grist mill this fall. Population 230.

POPLAR POINT.—On the Assiniboine River at the junction of Portage and Lake Manitoba roads, 45 miles from Winnipeg; has 6 business stands, 2 schools, 3 churches and a population of about 400.

POSTWALL.—A Mennonite village in section 9, Township 7, Range 4, east.

PRAIRIE GROVE.-Townships 9 and 10, Range 4, east, 10 miles east of Winnipeg on the road to Lake of the Woods. There are but 10 families in the settlement, the balance of the township being in speculators' hands.

PRESTON.—Township 3, Range 12. In Rock Lake district, very well settled. A village springing upon section 13, on Troublesome Creek, has now 3 stores, a population of 25, with prospect of rapid increase; mail weekly.

PRINCE ALRERT.—A very large settlement near the junction of the north and south branches of the Saskatchewan River, Ins several flourishing stores, saw and grist mill, churches, schools and post office. Being in the centre of a magnificent tract of farming country, well wooded and watered, and an objective point on the Westbourne and Notth-Western Railway, it promises to be a leading point in the North-West.

RAPID CITY.—On the Little Saskatchewan River, is the centre of a large and thickly settled district. It has early prospect of railway communication, being the starting point of the proposed Souris River and Rocky Mountain Railway, for which a charter has been granted; has a population of about 400 which it would maintain, even independently of railway connection; has a grist and two saw mills, a newspaper, several large stores, hotels, &c. There are excellent water-powers on the river, and all lumber needed can be floated down from Riding Mountains.

RAT PORTAGE.—Is in Keewatin, and is the present terminus of the C. P. R. enst, and is situated on the Lake of the Woods, distance from Winnipeg 140 miles. There is a large business done here, being the headquarters of the contractors of section B of the C. P. R., and the distributing point for supplies to contractors, lumber merchants and others. It promises to be a considerable town, lawing already a number of stores, hotels, mills, etc. Gold has been discovered on several of the islands in the Lake of the Woods, and large mining operations will be carried on next year. Messrs. Macdonald, Manning, McLaren & Co., C. P. R. contractors, are paying liberal wages to their workmen, having over 1,500 on the works, and those coming into the country who seek employment will find good wages: comfortable camps, good fare, etc., and will obtain on application reduced railway fares from Winnipeg to Rat Portage.

REINFELT — A Mennonite village in section 13, Township 6, Range 5, west; has a large grist mill, a Lutheran church.

RIDGRWAY.—Township 15. Range 1, east. Population about 100; 15 miles from railway station at Stonewall.

RIVIÈRE SALLE.—Township 8, Ranges 1, east and west, is the third township south of Headingly, only partly settled; population about 100, mostly French; nearest post office Headingly.

RIVIÈRE AU GRATIAS.—A thriving settlement on Red River, above the parish of St. Agathe, of which Morris is the town -

RIVIÈNE AUX MAMAIS.—Township 2, Rango 11, cast, is a small township included in the Manitoba Colonization Society's Reserve, and is all taken up by returned French Canadians from the United States.

ROCKWOOD.—Township 13. Range 2, east; situated 12 miles north of Winnipeg, is one of the most flourishing townships in the Province, having a population of about 500, and being well supplied with churches, schools, hotels, stores, etc. Stony Mountain and the Provincial Penitentiary are in this Township.

ROSEXFELD.- A Mennonite village in section 20, Township 6, Range 5, east.

ROSENGALT.-- A Mennonite village in section 13, Township 6, Range 5, east.

ROSENHOF.--A Mennonite village in the Scratching River settlement, 4 miles from Morris.

ROSENORT.—A Mennonite village in the Scratching River settlement, 5 miles from Morris. Has a flour mill.

ROSENTHAL.—A Mennonite village in section 12, Township 7, Range, 5, east.

RUTTANVILLE.—Township 2, Range 9. A very well settled highly cultivated township in Louise Municipality, 95 miles west from Emerson. Has a store, stopping-place, and post office, on section 30, where also a church, school house and grist mill are to be erected this senson.

SALTERVILLE.—Township 6, Range 4, west; Pembina Mountain district. Very thickly settled there being no land not taken up. The village of Salterville is on section 22 on Boyne River and the old Mis-ouri trail, 58 miles from Winnipeg. Saw and grist mill about being erected. School and post office now established. Weekly mail from Emerson.

SCHONAN.—A Mennonite village in section 19, Township 6, Range 5, east.

SCHONBERG .- A Mennonite village in section 1, Township 6, Range 5, east.

SCHONFELD.-A Mennonite village in section 23, Township 6, Range 5, east.

SCHONSEE.—A Mennonite village in section 31, Township 5, Range 5, cast.

SCHONTUNL --- A Mennonite village in section 21, Township 7, Range 5, east.

SCHONWIESE. - A Mennonite village in section 9, Township 7, Range 5, cast.

SCHONWIESE.—A Mennonite village in section 27, Township 7, Range 5, east.

SELKIRK.—A flourishing town 24 miles from Winnipeg, and the terminus of what is known as the Penhina Branch of the Can. Pacific Railway. It has some fine buildings, is a handsome town site; and hoasts several good hotels, stores, churches, etc. Two lines of steamers run daily to Winnipeg during the season, and there is also stage communication with the same point. When the gap between the eastern and western division of

the C. P. R. is built, Selkirk, being on the main line, will be a very important point. The leading merchants are Robert Bullock, who has been a representative Selkirk business man for five years and does a large trade; F. W. Colcleugh is a large property owner and entries on an extensive general store; F. Gemmell has also a large general store, and is an active enterprising merchant. The hotels of Selkirk are always well spoken of, the leading houses being the Pacific hotel, of which J. A. Howell is the genial proprietor, and the Keewatin House over which Alex, Melbonald presides as "mine host." Both managers take excellent care of their guests, and have earned a good reputation for their respective houses.

SHELL RIVER.—Township 21, Range 28, west; near the confluence of the Shell and Assiniboine Rivers, 34 miles north from Fort Ellice, a fine settlement of say 250 people. It has 6 stores, and one church within a small radius. Some good land still vacant in its vicinity.

SHOAL LAKE, N.-W. T.-Is a new town just surveyed at the mouth of the lake of that name, fronting on Oak River, which runs between Shoal Lake and Pioneer Lake. The owners are wealthy men who will spare no efforts for its advancement. A store, a gristmill, a temperance hotel, and a church, will be built during next season. The surrounding district " has an excellent soil," well settled last summer by good settlers from Ontatio. Theretore Shoal Lake presents good openings for provision dealers, grocers, dry goods men boardinghouse keepers, it saw miller, blacksmiths, shoemakers.

SILVER SPRINGS.—Township 3, Range 10, west; very fine rolling country, thickly setted and well cultivated. Post office on section 22, where it is contemplated to build a church and school immediately. Mail weekly.

STEINBACH.—A Mennonite village in section 55, Township 6, Range 6, west.

STEINWICH.-- A Mennonite village in section 15, Township 6, Range 5, west.

STODDERVILLE.—Township 2, Range 5, west; a very fine well settled and cultivated township in Pembina Mountain district. Post office on section 10, with semi-weekly mail service.

SPENCERFELDT.—In Township 1, Range 2, west; 18 miles west from Emerson, is a Mennonite village of 50 inhabitants, with a saw mill, school, Lutheran church and Customs depot.

SPRINGFIELD.—Townsnip 11, Range 4, east, was first settled in 1872, and was erected a municipality, in 1873 in conjunction with Sunnyside, the adjoining township; population about 500. Has a post office, store, etc.

season, and there is also stage communication with the same point. When the gap between the eastern and western division of being the market town for the townships of

Grassmore gyle, Dund which abo It has seve mill, maso two church being erec many first highest po its good ( natural be for Winnig is underla of which i being poli. in their " uusurpasse is the best being quar and large their vario to which furnished.

Sr. AGA the same church an daily mail

ST. AGA river parison, villag and has a

> ST. Ann mission sty west of Ed from Winn 700, nearly land in th 25,000 bush year. The palace for a convent grist and s over the S one of the

ST, ANI Winnipeg early Seot tion of abc stores, sho sent of the of the Cou

offices in t ST. Ans River Sein Father Le tion of abo

ST. Box town at the niboine riv has a popu is rapidly parish was Provenche the reques a mission is built in 18

kirk, being on the important point, e Robert Enflock, ativo Selkirk busiand does a largo s a largo general so a largo general rprising merchant. lways well spoken g the Pacific hotel, he genind proprietonse over which as " mine host." lent care of their s good reputation

p 21, Range 28, s of the Shell and es north from Fort. say 250 people. It ch within a small still vacant in its

Is a new town just the lake of that liver, which runs ioneer Lake. The vho will spare no - A store, a gristund a church, will - The surrounding soil," well settied ers from Ontario. nts good openings ers, dry goods men aw miller, black-

bip 3, Range 10, miry, thickly set-Post office on secplated to build a tely. Mail weekly.

te village in sec-

te villago ia sec-5, west.

p 2, Rango 5, ed and cultivated ountain district. with semi-weekly

ship 1, Range 2, Emerson, is a habitants, with a church and Cus-

11, Range 4, east, ed was erected a conjunction with ownship; populaoffice, store, etc.

". P. R., 20 miles prosperous town, the townships of being quarried by Messrs. Bowles & Williams

and large quantities are being shipped to their various works, and the city of Winnipeg,

to which large quantities of lime are also

ST. AGATHE —A village in the parish of the same name; has a Roman Catholic church and school house, and post office with

ST. AGATHE .- The first and largest of the

river parishes, contains the town of Emer-

son, villages of St. Agathe, West Lynne, &c.,

ST. ALDERT, N.-W. T.-A Roman Catholic mission station on the high road, nine miles

west of Edmonton, N.-W. T., and 890 miles

from Winnipeg. It has a population of over 700, nearly all French and Half-breeds. The

land in the vicinity is excellent, and over 25,000 bushels of wheat were threshed out this year. There is a handsome church; a fine

palace for Bishop Grandin; a public school; a convent in charge of the Grey Nuns, and a

grist and saw mill. St. Albert boasts a bridge

over the Stargeon River, which is claimed as one of the best constructed in the North-West.

ST. ANDREW'S parish, 16 miles north of Winnipeg on the Red River, is one of the

tion of about 1,500. It is well supplied with stores, shops, mills, hotels, &c., and is the

seat of the Registry Office and County Court of the County of Lisgar. There are four post

ST. ANNE DES CUENES - A parish on the River Seine, was founded in 1862, by Rev.

Father Leffoch, O. M. I., and has a popula-

ST. BONIFACE.—A large and flourishing town at the confluence of the Red and Assi-

aiboine rivers, opposite the city of Winnipeg, has a population of about one thousand, and

is rapidly growing in importance. The parish was founded in 1818 by the Rev. J. N.

Provencher, who was sent from Quebec, at

the request of the Earl of Selkirk, to establish a mission at Red River. The first chapel was

built in 1819, and a large stone cathedral in

offices in the parish.

tion of about 500.

and has a population of over 2,030.

furnished.

daily mail.

1833. This was destroyed by fire in 1860, and the present edifice erected in 1862 by His Grace Archbishop Taché. St. Boniface is the Grassmore, Rockwood, Victoria, Brant, Ar- | gyle, Dundas, Greenwood and Ridgeway, in which about 30,000 acres are now under crop. Metropolitan See of the Roman Catholic Ecclesiastical Province of St. Boniface, and has a college, a ladies' boarding school, a It has several large stores, a town hall, grist mill, masonic hall, a large stone school house, two churches, and an Episcopal church is being erected of stone, a very fine terrace and many first class residences. Stonewall is the large hospital and an orphan asylum, the three last being under the Sisters of Charity. The town is well laid out with straight, wide highest point in Eastern Manitoba, and with its good drainage, its splendid water and streets, and contains some handsome buildfor Winnipeg tamilies. The entire township is underlaid with linestone rock the surface ings, several mills, good holels, stores, &c. St. Boniface boasts the first organ that was ever used in the North-West, a fine instru-ment, having been presented to the Cathedral of which is about 8 feet from the surface, and being polished by the movement of glaciers in their "period" makes a floor for cellars unsurpassed in the world. The rock, which is the best yet found in the Province, is now in 1875. Le Manitoba, the organ of the French population in Manitoba, is printed here.

ST. CHARLES.—A parish on the Assiniboine, nine miles from Winnipeg, was founded in 1854 by Rev. Futher Laflèche, now Bishop of Three Rivers; has a population of about 600; a Roman Catholic church, schools, stores and a post office.

ST. CLEMENTS.—A parish 22 miles from Winnipeg, is one of the early Scotch settlements, and has a population of about 1,000; it is well supplied with churches, school, stores, mills, post office.

Sr. FRANÇOIS-XAVIER.—A parish on the Assiniboine, about 25 miles from Winnipeg, containing a population of about 2,000. The parish was established in 1824 by Rev. Father boucher, and has a fine Catholic church, several good schools, and a convent of St. François-Navier. There are a number of hotels and stores, and two post offices, one in the western portion of the parish known as Pigeon Lake, the other in the east known as St. François-Xuvier. This place is commonly called "White Horse Plain," and is the seat of the county court for Marquette East.

Sr. GRORGE (Oak Point).—A parish in the township of Belcourt, Electoral Division No. I, about 00 miles from Winnipeg. Population about 100. Has a general store and post office, named Oak Point.

ST. JAMES' parish on the Assiniboine, 3 miles from Winnipeg, is one of the finest localities in the Province, and several Winnipeg merchants have fine residences here; population about 700. The parish was established in 1857 by the Rev. W. H. Taylor, and has a fine Protestant church, a school, post office, and several stores, a grist and saw mill and a brewery.

ST. JEAN-BAPTISTE.—An extensive settlement on Red River, has a Roman Catholic church and post office.

Sr. Joux's parish is situated on the north limits of the city of Winnipeg, and was established in 1820 by Rev. J. West, chaplain to the Hudson's Bay Company, who caused a school house to be erected there, and commenced educating a few children, the building being also used as a church. The school has gradually grown into St. John's college, with St. John's college school and St. John's college ladies' school in connection with it The college school has accommentation for sixty, the ladies' school for thirty pupils. The St. John's cathedral is fine stone building and is the See of the Bishop of Rupert's Land.

ST. LAURENT.—A small parish in Electoral Division No. 1, situate in Simonet Township on Lake Manitola, about 50 miles from Winnipeg, was established by Rev. Father Gascon, O. M. I., in 1853. Population about 400. It has a large Roman Catholic clurch, a good general pust office and a school.

ST. LÉON.—Township 4, Range 9, west, Pembina Meuntain district, about 13 miles west from Nelsonville. Post office, church and two seluois on section 35, also 16 business stands with prospect of grist mill with 3 run of stones and saw mill; mail weekly. Thickly settled district.

Sr. NORRERT.—Parish established in 1856 by Rev. Father Lestang, O. M. L.; has two Roman Catholic churches, a girls' school, under direction of the Sisters of Charity, and several common schools.

ST. NORMENT Village, at the month of River Salle, on the west side of Red River, is the seat of the County Court and Registry Office for the County of Provencher, and quite a thriving place, having a steam, gr.st and saw mill, shops, post office, &c.

ST. PAUL'S parish, on the Red River, north of Kildonan, was settled about the same timo as the latter by the Earl of Selkirk Colonists; it has now a population of about COO, several good stores, a post office at Middlechurch, and a Protestant church. Distance from Winnipeg, 8 miles,

ST. PIERRE.-Townships 5 and 6, Range 4, east, a large settlement on Rat River.

ST. VIDAL—Parish on the Red River, south of St. Boniface, was established in 1860. Has a Roman Catholic church and a school, under the direction of the Sisters of Charity. Has a post office and a population of about 200

SUNYSIDE. — Township 11, Range 5, east, a flourishing township, with about 500 population. Was erected, with Springfield, the municipality of the united township of Springfield and Sunnyside, in 1873, this being the first municipal organization in the Province. Springfield is the nearest post office.

TANNEAU.--- A Mennonite village in section 4, Township 7, Range 5, east.

TOTOGAN.—Township 14, Range 9, west. On White Mud River at month of Rat Creek, 2 miles from Lake Manitoba and 23 miles north-west from Portage la Prairie; has 1 grist and 1 saw mill, in connection with which a steamboat is running on the lake; 1 chunch, 1 store, 1 hotel and post office; population about 30.

Two LITTLE POINTS.---A settlement on Red River, north of St. Jean-Baptiste. VICTORIA.—Township 14, Range 2, east, is one of the oldest settlements, has now about 159 settlers, a church, school house and post office, 5 miles from Stonewall on the C.P.R., west.

VICTORIA, N.-W. T.-Is a Methodist mission on the Saskatchewan, about 860 miles west of Winnipeg. It has a population of about 100, and boasts a fine church and a good school. The land is very fertile, and there is plenty of good wood and water.

WARRINGTON.—Township 4, Range 4. west. A very well settled township on the Morris trail to Pembina Mountains, store and pest office on section 19.

WELLINGTON.—Township 13, Range 9, west. Post office on section 9, on the Squirrel Creek trail from Portage la Prairie to Gladstora, 22 miles from the Portage, a well settled township with good soil, wood and water, has a school and meeting heuse.

WESTBOURSE.—In Township 13, Range 9, west, is a thriving settlement on the White Mud River, with a population of about 2000; it has a post office, hotel, blacksmith shop and general stores, and is the station of the Dominion Land Agent for the Westbourne district; there is a Protestant church and a school.

WEST LYNNE.—On the west side of Red River opposito Emerson, with which it is connected by a line bridge, was formerly known as North Pembina, and till the completion of railway communication with the south was the outpost of Customs for the Province. Being the nearest shippint point to the Pembina Mountains district, it has ranked as the first grain market in Manitoba, and consequently has grown very much in the last two years. The Hudson's Bay Co., have a large post there, which with several large grain warchonses, two hotels and many stores constitutes a very fine town on this beautiful site.

WHITE HORSE PLAINS .- See St. François-Xavier.

WHITEMOUTH.—A station on the C. P. R., 64 miles cast from Winnipeg at the crossing of the Whitemouth River in a district well wooded with spruce and tamarac, it has 2 hotels, 2 stores, t.legragh and post office, a resident population of 20, and a large fluctuating population.

WHITEWOLD.—Township 17, Range 4, east, a new settlement being rapidly filled up.

WOODSIDE.—Township 14, Range 10, west, situated at the second crossing of the White Mud River; population about 100; post office, with semi-weekly mail.

WOODLANDS.—Township 14, Range 2, west, a fine township, well settled; population about 400; has a post office and general store. It is year, but givo add greatly e

The

• Buasi been physears old 3,500, po a brick houses, 4 The Mer here, au houses, of a mil have been has spet the road don wa session C

> BROAD 135 mile as a toy several centre of built, an

Слату populati

CARRE year, is half-a-do yards, a elevator come a

\*Ebmo during t rapidly. Comparhours 41 lowest average made it doing w

\*GLA the past the Ech

GLAS Tewn I geueral up.

Намі

14, Range 2, east, is nents, has now about chool house and post newall on the C.P.R.

-Is a Methodist misvan, about 800 miles has a population of a fine church and a d is very fertile, and wood and water.

ship 4, Range 4, west wuship on the Morris thins, store and post

ship 13, Range 9, west. on the Squirrel Creek Prairie to Gladstone, rtage, a well settled , wood and water, has cuse.

wnship 13, Range 9, lement on the White ulation of about 200; tel, blacksmith shop is the station of the t for the Westbourne testant church and a

he west side of Red on, with which it is bridge, was formerly na, and till the comununication with the t of Customs for the earest shippint point tains district, it has ain market in Manihas grown very much The Hudson's Bay Co., , which with several two hotels and many ry tine town on this

.-See St. François-

tion on the C. P. R., nipeg at the crossing er in a district well id tamarac, it has 2 gh and post office, a 20, and a large fluctu-

hip 17, Range 4, east, rapidly filled up.

p 14, Range 10, west, rossing of the White about 100; post office,

hip 14, Range 2, west, settled; population office and general

#### FOR MANITOBA AND THE NORTH-WEST.

#### SUPPLEMENT TO GAZETTEER.

#### CORRECTED TO 1882.

It is impossible to notice all the places which have spring into existence during the last year, but the following is a tolerably accurate list of some of the most important. We also give additional information with regard to some places previously mentioned but which have greatly enlarged during the past twelve months.

The places mentioned in the first part of the Gazetteer are marked ".

BRANDON.-The growth of this place has been phenomenal. Although not yet two years old it has a population of upwards of 3,500, possesses many good stores and hotels, a brick yard, grist mill, churches, school-houses, and a five weekly paper, the San. The Merchants' bank has opened a branch here, and there are two private banking houses. During the year more than a quarter of a million dollars worth of new buildings have been crected, and the Municipal Conneil has spent about \$15,000 on bridges, so that the roads may be passable at all times. Brandon was incorporated as a city at the last session of the Manitolya Legislature.

BROADVIEW, on the main line of the C.P.R., 135 miles west of Brandon, was only laid out as a town last summer, and already boasts several good stores, &c. It is a divisional centre of the C.P.R. A fine station has been built, and population is rapidly pouring in.

CARTWRIGHT .- In the County of Selkirk ; population about 500.

CARRERRY, although only located last year, is already a very flourishing place, with half-a-dozen stores, a church, three brick yards, a branch banking house and a grain elevator. Carberry appears destined to be-come a business centre.

\*Epmoxrox has experienced quite a "boom ' during the past year, and is increasing very rapidly. In April, 1882, the Iludson's Bay Company had a sale of town lots, and in two hours 416 lots were sold for \$(63,68). The lowest sale was \$215, highest \$570, and average \$405. The *Bulletin*, a weekly paper, made its appearance during the year and is doing well.

\*GLADSTONE has enlarged greatly during the past year, and now boasts a weekly paper, the Echo.

GLASGOW.-In Township 5, Range 13 W. Tewn plot was surveyed last summer. Has a general store, and a number of houses going up.

miles S.W. of Portage la Prairie, was laid out as a town on both sides of the river last fall, and is attracting a number of settlers.

\*MINNEDOSA.-The municipality has steadily improved during the year, and the assess-ment roll for 1882 shows the handsome sum of \$3,159,122, the town plot being assessed at \$107,794. The Star, a weekly paper, appeared during the year.

OAK CREEK, in Township 8, Ranges 23 and 24 W., was only located last summer, but has already a population of about 200, with several good stores.

•PHOT MOUND.-The opening of the South Western Colonization Bailway to this point has caused a "boom," and building operations have been very active during the summer.

•PRINCE ALBERT has continued to receive a steady flow of settlers during the year, and the population of the township has nearly doubled. The projection of two railways towards this point has caused an immense increase in the value of the town plot; and lots which a year ago sold for \$12 or \$15 are now worth from \$250 to \$300.

REGINA, N.-W.T.-This is undoubtedly desthe to be one of the great towns of the future. Selected by the Government as the new capital of the North-West, the seat or Government and headquarters of the North-West Memory is described as the seat of the North-West Mounted Police, its rapid settlement is assured. It is situated on the main line of the Canadian Pacific Railway, in Section 19, Township 17, Range 19 west of second principal meridian, which is the property of the Canadian Pacific Railway, and Section 24, Township 17, Range 20, which is the property of the Government. It is about a mile distant from Pile of Bones Creek, and in the centre of a splendid wheat growing country. Wood is scarce, and none of any size, or in any quantity, is nearer than 15 miles; but there are extensive deposits of clay suitable for making excellent bricks. The town plot is divided into about 10,000 lots, and although not formally placed on the market at the time HAMILTON, situate on the Assimiboine, 20 of writing (October, 1882). it is stated that

contracts have been entered into for the purclusse of about 3,600 lots at an upset price of \$250 per lot. Regina was only named by lis Excellency the Governor General as the capital of the North-West last Augast, but it has already a floating population of nearly 1,000, and promises to excell Brandon in the rapidity of its settlement. The Government buildings are in course of construction, and some forty or fifty ready-made houses have been built in Outario and forwarded for the use of the police, &e.


"RAPID CITY has made rapid strides in the hast year, and a number of new stores and dwellings, a brick yard and grist mill have been put up during the past summer. The assessment roll shows a valuation of \$370,523 for 1853, and the price of lots is increasing. A branch banking house has been started, and it is expected that both the Souris and Rocky Mountain and Westbourne and North-Western Railways will run through Rapid Citynext year—the Municipal Council having agreed to vote a bouns of \$100,000 to each or these lines. The town plot was incorporated as a town at the last session of the Local Legislature. A public school was erected during last year at a cost of \$2,000, rule Presbyterian church at a cost of \$2,000. The population is now about 1,00.0.

VIDLA VALE.—Situated on Oak River, in Section 76, Township 14, Range 28 west, about 20 miles N.W. of Rapid City has a post office, several stores, and a population of about 200.

#### FOR MANITOBA AND THE NORTH-WEST.

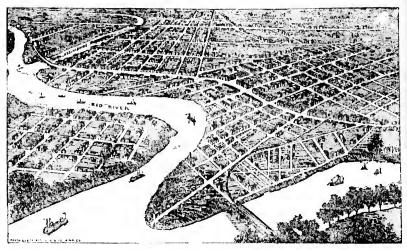
ise has been started, both the Souris and cethourne and Northtrun through Rapid icipal Council having of \$100,000 to each or plot was incorporated session of the Local session of the Local school was erected cost of \$4,000, and a at cost of \$2,000. The L1,0.0.

ed on Oak River, in Range 28 west, about pid City has a post and a population of



VIEW OF WINNIPEG, 1871.

#### MACDOUGALL'S ILLUSTRATED GUIDE.



BIRD S-EYE VIEW OF WINNIPEG.

# WINNIPEG: 1871 to 1882

## THE PHENOMENAL CITY—ITS WONDERFUL GROWTH AND PROSPERITY.

There is no city, in either Canada or the United States, that has perhaps attracted so much attention during the last few years as Winnipeg, and it owes this exceptional fact to its baying around and beyond it one of the largest and most fertile tracts of country on the habitable globe. It has, through this source, become the metropolis of what, in the not distant future, will doubtless prove one of the most wealthy and prosperous portions of this continent. It is only fitting, therefore, that a city regarding which there is so much inquiry should have its material prosperity and rapid growth made known, and such information allorded as will forever silence those who conjure up in their minds that too flattering a picture is drawn of what was once known as the Great Lone Land, or that the expectations of the citizens of its chief city will ever be realized. Facts are stubborn things, and these are the arguments we purpose adducing in support of our assertion that no city in America has equalled the unparalleled success attained by Winnipeg in less than a decade. It is frequently compared with Chicago in this particular, and very naturally so, as the circumstances surrounding the early growth of both cities are not dissimilar, with exceptional advantages in favor of Winnipeg. The site of the city is favorably chosen at the confluence of two great navigable streams-the Red and Assimboine Rivers-into which many smaller streams flow. Through the medium of the first river, connection is had with Lake Winnipeg and all rivers having an outlet into that large body of fresh water. These rivers and lakes give Winnipeg a system of inland navigation possessed by few other cities in either the Dominion or nerghboring Republic, and with slight improvements must ensure a large mercantile marine, and Prior to 1870 the town was nothing more than a chief trading post of the Hudson's Bay Prior to 1870 the town was nothing more than a chief trading post of the Hudson's Bay

Prior to 1870 the fown was nothing more than a chief trading post of the Hindson's Bay Company, whose hendquarters were for years at Fort Garry, whose embattlements, now en deshertille, are still the object of much enrivisity to tourists and others visiting the city. At that date the population was estimated at 300 souls, and of these the greater number were half-breeds and Indians who did service for the Hudson's Bay Company; besides these, however, is destine addition 1 others prothat will navigatio deposits Provinceentrepot more tha which ga The

as well a Confede gave the Province Canada. political where th are locat ment, to and the Dominic Post Off from the the popu asses in less that so mary Main st The and this

Parliam nor the the layi mileage \$350,00 ments i Assinib In

that the year, in estate a Bonifac they m

#### FOR MANITOBA AND THE NORTH-WEST,



#### OWTH AND

s attracted so much eptional fact to its of country on the t, in the not distant is of this continent. iquiry should have on allorded as will icture is drawn of t the citizens of its the arguments we , has equalled the equently compared es surrounding the ntages in favor of vo great navigable ms flow. Through ll rivers having an Winnipeg n system ion or neighboring ntile marine, and

the Hudson's Bay nbattlements, now s visiting the city. ceater number were ny; besides these,



MAIN STREET, 1882.

however, there was the nucleus of what has since proved to be a populous city, and one that is destined to occupy a far greater and more important position than it has yet attained. In addition to the facilities afforded for ialand navigation, railway enterprises in operation, and others projected, give every indication of Winnipeg very shortly becoming a railway centre that will rival Chicago itself. It is tair, then, to assume that a city, with facilities for navigation to the coal mines of the Souris and to the coal systems and richer auriferous deposits of the mighty Saskatchewan, together with railway facilities to the Eastern Provinces, to the United States, and to the interior of the great North-West, must become the entrepot of a great commercial community. After the Red River troubles had been suppressed, more than ordinary attention was directed to the North-West, and a tide of immigration set in which gave Winnipeg its first impetus as a rising city. The growth of the city since has been marvellous, and a source of astonishment to citizens

The growth of the city since has been marvellous, and a source of astonishment to citizens as well as strangers. In the interim, Manitoba was constituted a Province of the Dominion Confederation, with Winnipeg as the provincial capital, and, last year the Dominion Legislature gave the Province an increase of are placing it politically on a footing with the older Provinces and giving her a position of equal prominence on the map of the Dominion of Canada. This gives a metropolitan character to the place, and has brought the element of political autonomy in its train, making it the headquarters of the Provincial Governament, where the residence of the Lieutenant-Governor and all the public departments of the Province are located, as well as the Superior Courts and court house and gail. The Dominion Government, too, have made this city the headquarters for locally transacting business in Manitoba and the North-West. Notably amongst these are the Customs, Inland Revenue, Immigration. Dominion Lands Receiver General, Crown Timber, Canadian Pacific Railway, Indian and Post Office Departments. Shortly after—in November, 1873—the city was incorporated, and the population did not exceed 2,000, whereas now it numbers more than 15,000 souls The assestment of real estate, too, which at that time was but a little over  $\frac{1}{2},000,000$ , has, in 1881 best than six years—increased to nearly  $\frac{1}{9},0,000,000$ , but during 1882. property has increased so marvellously that the coming assessment will reach over  $\frac{1}{3},000,000$ , building sites on the Main street having sold at  $\frac{1}{9},000$  per foot front. The sum of  $\frac{1}{9},000,000$  was expended in the erection of buildings during the seavon of 1880,

The sum of \$1,000,000 was expended in the erection of buildings during the searon of 1880, and this did not include buildings under way, such as the Merchants Bank, Manitoba Club, l'arliament House, Lieutenant-Governor's residence, and other handsome private residences, nor the outlay by the city corporation in street improvements, drainage, sidewalks, etc., nor the laying down by the Canadian Pacific and Manitoba South-Westera Railways of a large mileage of Railways in and around the environs of the corporation, which is estimated at \$350,000. At the close of 1831 over \$1,500,000 had been invested in buildings and improvements in addition to the foregoing figures, besides the bridges built over the Red and Assiniboine Rivers.

In this connection it will be interesting to note, from a computation by the city registrar, that the sum of about \$2,30,000 was invested in real estate within the city limits during the year, involving transactions amounting to an average of about \$55,000 each week by real estate agents and private individuals. The rise and progress of the thriving suburbs of St. Boniface and St. John's hinge so much upon that of Winnipeg, that to all intents and purposes they might virtually be a sumed as legitimate portions of the city. During 1881, the sales of real estate within the city limits it may be safely assumed increased 80 per cent over the preceding year, and that an average of 50 per cent advance was obtained—at least an additional million dollars will have been spent in building operations by the close of the year, and it may be said that the structures are of a superior class and will compare favorably with business houses in other cities.

The mercantile and commercial interests of Winnipergare as yet but in their infancy, but giant strides have also been made in this direction. There are at present five banks in the city, all doing a large business—the Merchants', Bank of Montreal, Ontario Bank, Imperial, and Unnon, besides four private banks, and a prospect of two or three more opening agencies early next year. The wholesale mercantile trade is fast rising into importance, and an enormous business has recently been developed in the North-West. Goods are being daily carted to the Railway depots and steamboat wharves, while myriads of traders with the traditional Red River carts, carry an enormous tonnage over the plains as far west as the Rocky Mountains. There is also a number of as fine retail houses in the mercantile lines as can be found in either Montreal or Toronto, and all doing an immense amount of business.

In 1873, out of thirty-six Inland Revenue Divisions, Manitoba stood thirty-sixth on the In 1880, out of thirty six divisions, Manitoba stood in its collection and business, twelfth list. on the list. The facilities for commerce, although very great, are found to be unequal to the requirements of the city, and its rapid growth. The Red River is navigable for 400 miles from ismouth at Lake Winnipeg, and the Assiniboine 300 miles from its junction with the Red River. Lake Winnipeg is also navigeble, and with but one interruption at Grand Rapids, near its month, the Saskatchewan with its two branches is navigable for over 1,200 miles, making a promising highway for commerce. The industries of the city are as yet in their infancy, but when the drawback occusioned by the previous scarcity of fuel is taken into consideration, it will be admitted that the record in this direction is a creditable one for two or three years. Within the last year or two there has been mater al progress made in both the character and design of many of our public and private b ildings. A good class of artizans have arrived in the city, and in the general growth of Wiunipeg their bandiwork has been one of the principal elements in the success that has been attained. Several brick-yards have been established during the year, which, with those previously in operation, must have manufactured 20,000,000 thi, season. There are three grist mills, two foundries, machine shops, six steam saw-mills and lumber establishments, four breweries, two malt houses, one distillery, two cigar manufactories, four furniture warehouses and manufactories, soap factories, a biscuit factory, and also a number of carringe and blacksmithing establishments. In this connection it may be mentioned that five or six of the leading agricultural implement manufacturers of Canada and the United States have handsome warehouses, doing a rushing trade here; in fact, it may he stated, without fear of contradiction, that in no other place in the Dominion is there so hurge a trade done in farming implements as in Winnipeg. There are some fifty-five hotels in the city, some of which are very commodious houses, and a great improvement on what existed even three years ago. There are three daily newspapers, also job printing establishments and book binderies. There is a manufactory in which stone of a very good quality is made. There are, in addition to the above, a number of minor industries called into active operation by the requirements of this busy community.

WEST SIDE MAIN STREET, 1879

As will be seen by the illustrations of Winnipeg, in 1671. in 1879, and the bird's-eye view of the city in 1831, tog-ther with the view of Main Street, immense progress has been made in the commercial development of this "phenomenal city," and in its material growth—what was a hamlet ten years  $a_2o$  is now a thriving city of 15,000 people. From the latest information received while this work was in press, it is estimated that several millions of dollars have been peid through banks and loan associations for investment in Winnipeg and its suburbs each month during the past season. To older communities fabuloas sums seem to have been paid for properties within the city limits; but these transactions, surprising as they may be, are justified by the volume of business done and by the expectations formed of the inture of the metropolis based upon the experiences of the past. Surrounded as this great North-Western distributing centre is by an inexhanstably fertile conntry, with great railway and river communication and transportation facilities, no wonder there is anxiety on the part of "the men who have made it," and outside speculators to invest in its properties and profit by its wonderful growth and advancement. We do not believe we use the language of exaggeration when it is stated that no city on this Continent has male such rapid and substantial increase in commercial nower and general development during the time of its existence. The writer can point to fifty young men who arrived in Winnipeg without \$300 three years ago who are now worth \$25,000 each, and there are many prominent merchants in the city to-day who can bonst of r handsome fortune who had only a few hundred dollars to invest in busines; when they started operations in Manitoba a few years ago. Certainly there has been a great amount of speculation and consequent excitement, but those who have predicted failure or misfortune are still waiting for the fulfilment of their prophecies, and are likely to do so for many year;, for no city on the

38

5U


### FOR MANITOBA AND THE NORTH-WEST.

he safely assumed ) per cent advance in building operaof a superior class

it in their infancy, nt five banks in the io Bank, Imperial, e opening agencies mportance, and an ols are being daily of traders with the as far west as the mercantile lines as punt of business.

thirty-sixth on the nd business, twelfth o be unequal to the e for 400 miles from tion with the Red Grand Rapids, near ,200 miles, making t in their infancy, into consideration, two or three years. the character and ans have arrived in one of the principal ve been established ufactured 20,000,000 ix steam saw-mills r, two cigar manu-biscuit factory, and nuection it may be acturers of Canada wre; in fact, it may minion is there so the fifty-five hotels in ent on what existed ting establishments od quality is made. to active operation

the bird's-eve view ss has been made in erial growth-what the latest informmillions of dollars Winnipeg and its ilous sums seem to s, surprising as they tions formed of the inded as this great with great railway anxiety on the part roperties and profit se the language of le such rapid and ing the time of its nipeg without \$300 inent merchants in hundred dollars to o. Certainly there ut those who have prophecies, and are has more brilliant ting market of the



#### MACDOUGALL'S ILLUSTRATED GUIDE.

#### PROGRESS IN 1882.

Wonderful as had been the progress of Winnipeg during the eight years of its corporate existence up to the close of 1881, it has been totally eclipsed by the gigantic steps forward taken in the hast twelve months, and it salmost reads like a fury tale to state the number of new buildings which have been erected, or are in course of erection, and the increase in population and the value of real estate which has taken place in one brief twelve months. In that time, the population has more than doubled and the value of property nearly quadrupled, and the end is not yet. The immense "boom" in real estate which occurred last winter, and which more resembled stock gambling than healthy speculation, has ceased, and a steadier and more certain stream of prosperity has set in. The amount of capital seeking investment in Winnipeg is enormous, and it is safe to say that in no city of its size on this continent have such large building operations been carried on this summer as have been done in Winnipeg. The Sun published a list of buildings erected up to 30th September, or in course of erection, giving the street, name of owner, and value of building in each case, so that any over-estimation could be easily checked, and from this list we learn that 460 different buildings had either been finished or were being progressed with. The buildings were of all classes, from the humble sharty costing a few hundred dollars, to the palatial Canarla Pacific Hotel costing half a million. The improvement in the class of buildings is, however, one of the most noticeable features of this year's building operations, and dozens of merchants are investing from \$10,000 to \$100,000 in erecting magnificent brick or stone places of business, while handsome dwelling houses costing from \$5.000 to \$30,000 are rapidly springing up. Amongst some of the most noticeable building in progress this year were =-canada Pacific Hotel, \$500,000; McKenzie's Hotel on Portuge Avenue, \$140,000; Lient.-Gov. Canchon's business block on Main Stre

figures taken from the Assessment Roll for 1882 :--

WARD.	1881.	1882.	NCREASE.
South	\$3,374,88)	\$10,467.157	\$7.092,270
North	1.923 820	8,103,870	6,180,050
West	2.257,385	7,780,300	5.522,915
East	1,040,35)	4,080,950	2,440,600
	\$9,196,435	\$30,432,270	\$21,235,835

The Assessment is divided-Real estate, \$25,154,900; buildings, \$3,277,550; personal \$2,090 270.

The steady and rapid growth of the city is shown by the following statement of population and assessment :-

	Inhabitants.	Assessment.
1970	300	
1871		
1872	1.000	
1873		
1874	2.0 0	\$ 2,676,018
1875	3.000	2,635,805
1876	4.000	3,031,685
1877		3.097.824
1878	6.000	3.216.930
1879	7,000	3,415,039
1880		4.000,000
1881	9.500	9,196,430
1882		30, 432, 270

The Corporation has not been behind hand in improvements, and Winnipeg can boast of as good streets and sidewalks as can reasonably be expected of a city which but yesterday was part of an open prairie. The vote for improvements this year was \$1,000,000, and amongst the most important items were :=Bridges, \$150,000; City Hall, \$60,000; fire halls and improved fire apparatus, \$150,000; sewers, \$500,000; grading streets, &c., \$100,000. The eity has hitherto suffered somewhat for lack of drainage, but now a complete and comprehensive system is to be introduced which will remove this drawback. The water supply has also been greatly improved; the number of tanks has been increased from 13 to 25, each

40

with a ca Lighting Street by The maca has been than anot at par, c Although the imme number o of Ottaw without c there a si better wa being att matter of table wil

The opening The road modation bulk of in freight to West, an to be ony

.

#### FOR MANITOBA AND THE NORTH-WEST.

of its corporate c steps forward the number of the increase in ne brief twelve e value of pro-boom" in real gambling than tream of prosg is enormous, large building e Sun published ing the street, ation could be had either been rom the humble 1 costing half a most noticeable investing from s, white handup. Amongst Pacific Hotel, chon's business ing erected by Pacific Railway \$15,000, &c. the following

REASE.

092,270 180,050 522,915 440,600

235,835

,550; personal

nent of popula-

sessment.

576,018 535,805 531,685 97,824 16,930 15,030 10,000 90,430 32,270 g can boast of but yesterday 1,000,030, and


1,000,000, and 000; fire halls &c., \$100,000. dete and comwater supply 13 to 25, each with a capacity of 30,000 gallons, and the Waterworks Company is rapidly laying mains. Lighting has not been unattended to, and arrangemen's have been made for lighting Main Street by electricity, while the Gas Company will supply lamps for a number of other streets. The macadamizing of the streets has occupied the attention of the Council, and a gravel pit has been purchased at Bird's Hill for \$30,000. One point which exemplifies more strongly than another to solid prosperity of the city is that the boolds of the city are easily floatable at par, or better; \$200,000 worth having been placed this year at a slight premium. Although the city is now going through the order of vars, still its rate of taxation is exceptionally lor , being scarcely one-half that of Ottawa, Hamilton. Toronto, Montreal and other eastern cities. Winnipeg is to-day, without doubt, the busiest city in Canada, and, probably, on this continent; and nowhere is there a smaller idle population, for all who are willing to labor can get work to do, at much better wayes than can be obtained elsewhere. While the business wants of the city are being attended to, the spiritual needs of the people have not been neglected, and in the matter of churches the city will compare tayorably with most older places, as the following table will show :—


Denomination.	Number of Churches.	Seating Capacity.	
Roman Catholic	2	2,500	
Methodist	4	2,400	
Presbyterian	2	2,200	
Church of England	4	2,000	
Congregational	1	1,200	
taptist	1	1,200	
Total	14	11.500	

Total.....

The completion of the Thunder Bay Branch of the Canadian Pacific Railway and its opening for traffic in September last, must, undoubtedly, have a great effect on Winnipeg. The road is not yet in complete running order, and was able to give only partial accommodation; but by next spring it is expected to be in first-class running order, and the great bulk of immigration will, no doubt, go over this route, as well as the largest part of the freight traffic. As the centre of a net work of railways spreading out over the whole North-West, and situated at the confluence of two great rivers, the career of Winnipeg cannot fail to be onward until she becomes one of the largest and wealthiest cities on the continent. MACDOUGALL'S ILLUSTRATED GUIDE,

# **REPRESENTATIVE HOUSES OF WINNIPEG.**








DuffinBlock.W. Whitehead,Taylor & Co.Drugs.Stationers.

Erected 1882.

# FOR MANIT BA AND THE NORTH WEST.




82.



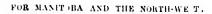



J. H. Ashdown, Wholesale Hardware.

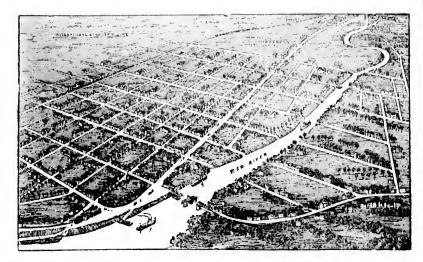
## MACDOUGALL'S ILLUSTRATED GUIDE,



Ogilvie Milling Company.







BIND'S-EYS VIEW.

### EMERSON.

The City of Emerson, the "Gateway City" of Manitoba, was incorporated as a city in 1880, having a population of over 2,000 inhabitants. The original town site was laid out by Capt. Thomas Carney, the present mayor of the city, and the representative in the Local Legislature of the County of Emerson, and by Mr. W.N. Fairbanks, both leading men in commercial circles. Emerson started into existence in June, 1874, and in six years has made giant strides commercially, ranking second in point of size and importance in the new Northwest, having displayed a spirit of enterpoise which, if cmulated by other rising towns in the new country, will accomptish in a few years, for the commerce and trade of the country generally, such marvelous growth and progress as will surprise the world. The city is stituated on the east bank of Red River, a short distance from the intermational boundary, and is the terminus of the Penbina Branch of the Canadian Pacific Railway where it connects with the St. Paul, Minneapolis and Manitoba Railway, which is the first link in the chain or the great American system of western railway communication which begins or ends here. It is a port of entry for Manitoba and contains, besides a Dominion custom house, hand office, etc., railway, sitenaboat, stage, express, telegraph offices, and many imposing mercantile and private buildings, including an opera house, city hall, etc., etc. The growth of the city in all departments has been remarkable, and is due largely to the liberality and enterprise of its founders and the business men generally. A handsome traffic prive communication which level no the down of the wheat fields of Southern Manitoba, and will draw the trade of this fertile connection with the wheat fields of southern Manitoba, and will draw the trade of this fertile connection with the first first bed fertile buildings.

The bridge itself may be described as follows: It consists of two spans. 85 feet each, and one swing bridge 145 feet in length, with two shore approaches on piles. The piers, which rest upon pile foundations, are five in number, and are built of oak crib work with stone fillings. The superstructure is built upon what is known as the "combination Howe-truss" principle, the lower chords and other tension members being of iron, and the compression members of wood. The roadway is 16 feet in clear width, leaving room for teams to pass. The swing bridge, when open, leaves two clear channels of 60 feet each.

"Two years ago Emerson was only a small hamlet, with streets and town site generally much as Nature made them, even Dominion Street, the business thoroughfare of the town, being overgrown with scrub, from the Martin House to the present raily ay station, while lots on said streets that are to-day worth \$5,000 could at that time be purchased for \$200. Three general stores, two hotels, one law office, a tailor shop, a livery stable, a blacksmith shop, an agricultura small chur husiness, e 1878, only vears has departmen machinery handsome church edi the place. numerous some of th sales amou houses, tw while the thousand Emers among wh having a Then ther shortly be RAILWAY country, s

One ( Emerson

Emer populatio acres, but lots 18, 29 3,000, au Emerson the Red 1 be comple Pacific R. line to co by railwa public an coutinues

A la somely 1 by W. N brick la The mer a greate Chalme harvest large br agricultural implement warehouse, and last, but not least, a school house 15 x 24, three small church edifices, one about 12 x 15, and a few dwcling houses, comprised the entire lusiness, educational, religions and social interests of the town of Emerson in November, 1878, only thirty-six months ago. To-lay the straggling hamlet in this brief space of three years has grown into a vigorons and thriving young city, with a mayor and Conneil ; a fire department, engine house and a \$5,000 sterm fire engine, a school board, and all the machinery of a prosperous corporation. This 15 x 24 schoolhouse has given place to a handsome and substantial briek editice erected at an expense of over \$5,000. Six substantial church edifices adorn the town, while six resident ministers look after the spiritual affairs of the place. The business interests of the town have developed proportionnicly, and now numerous general stores, hardware, dry goods, greeery, furniture and drug stores; six hotels, some of them unsurpassed by anything in the Province; three extensive humber yards, with wates amounting the year to ter millions of feet; six large agricultural imbered warehouses, two banks, and five or more representatives of every line of business, trade and profession, supply the wants of a rich, fertile and well settled section enst, north and west, while the assessed valuation of the town had reached the comfortable sum of seven hundred thousand dollars."

Emerson will become a railway centre. Numerous roa's pointing in this direction, among which might be mentioned the Duluth & Emerson Air Line, already chartered and having a valuable land grant, and intended to connect with the Canadian Pacific at this point. Then there is the Emerson & North-Western Railway, which has been surveyed and will shortly be built. The building of this road has been undertaken by the CANADIAN PACIFIC RAILWAY Co., the City of Emerson having with unusual enterprise, even in this enterprising country, subsidized them liberally to carry out the conditions of the clarter.

country, subsidized them liberally to carry out the conditions of the charter. One daily newspaper, the *International*, and a semi-weekly journal, are published in Emerson

#### PROGRESS IN 1882.

Emerson has shared in the general prosperity of 1882, and has greatly increased in size, population and wealth during the past year. The original survey of the town comprised 600 acres, but during the winter of 1881-82 the city limits were extended so as to include river lots 18, 20 and 22, giving the town an area of 1,500 acres. The population has risen to over 3,000, and the assessed value of real estate exceeds \$1,600,000. In the spring of 1882 Emerson suffered a severe drawback from the carrying away of the free traffic bridge over the Red River by the ice. With commendable enterprise the people determined on rebuilding it; and, assisted by a grant of \$30,600 from the Dominion Government, the work will soon be completed. During the year the Corporation voted a bonus of \$75,600 to the Canadian Pacific Railway to assist in huiding an iron railway bridge over the Red River, and a spur line to connect Emerson with the Pembina branch of the C. P. R., thus giving the city access by railway to the fertile fields of Southern Manitoba. A large number of bandsome private, public and business buildings have been erected during the year, and the wave of prosperity continues to increase.

A large and commodious hotel was built this season by Mayor Carney, which is handsomely furnished throughout, and a large business block costing over \$100,000 was erected by W. N. Fairbanks: also a fine block has been built by Mr. F. E. Burnham. Other extensive brick buildings have been constructed, which add greatly to the appearance of the city. The mercantile trade of Emerson has more than doubled during the past year, and promises a greater increase next season. A company has been organized by Capt. Carney, Mr. R. S. Chahners and Mr. Dewey (the inventor) to manufacture on a large scale a self-binding harvester specially adapted to prairie work, the subscribed capital being \$100,000, and a large business will be done throughout the North-West.



ted as a city in is laid out by e in the Local ig men in comcears has made the new Northg towns in the of the country d. The city is boundary, and ere it connects in the chain or s or ends here. se, land office, mercantile and f the city in all iterprise of its tly been built ation with the ry to the doors pleted the first

. 85 feet each, he piers, which ork with stone Howe-truss " le compression ceams to pass.

site generally of the town, on, while lots \$200. Three smith shop, an

# PORTAGE LA PRAIRIE.

The Town of Portage la Prairie was incorporated in 1881, and like other stirring business centres in the Canadian North-West, has, in a few years, sprung from a village of a few houses to a town of importance, with large commercial interests and brilliant prospects. In 1873 the population was probably two hundred souls, to-day there must be nearly three thousand people who live by the business carried on in this go-ahead "Prairie" town. Portage la Prairie is the contry town of Marquette West and Is the seart of the contry court and registry office. It is on the Assiniboine River, 65 miles from Winnipeg, and is on the line of the Canadian Pacific Itailway. Large and diorishing settlements surround it, and a good trade is being done with Western Manitoba and the North-West Territories. During the coming season there will be daily communication with Winnipeg, both by river and rail, and to and from the West, as far as Fort Ellice, steamboats will navigate the Assiniboine and bring trade to the town from the rapidly growing settlements of the North-West, while as the C. P. R. progresses rail facilities will be offered the merchants and Portage la Prairie will compete with Winnipeg for her share of the western trade. Besides several hotels, saw and grist mills, breweries, banks, mercantile houses, etc., this place is well supplied with charches, schools, etc., and has all the machinery of a prosperous and growing town, whose future prospects justify new enterprises, extensive building operations and the investment of large

A few years ago town lots could be purchased at from \$15 to \$50 and to day the same property is held at from \$500 to 5,000. Without using the language of exaggeration, it may be said that the future of Portage la Prairie will be a brilliant one. Besides an excellent location on a navigable river, it is situated in the midst of a wenderfully fertile country which is already closely settled and boasts some of the finest farms in the North-West. Large building operations are projected for next season, and a large amount of capital will find its way to the profitable investments offered in every department of trade and commerce. We predict considerable rivary in the embryo cities of the North-West, and while the competition thus excited is healthy and inspiriting the "Portage," composed of a community of active self-made and liberal business men, will be sure to hold her place in the froat rank as a distributing market and trade centre of Western Manitoba and the North-West.

A brunch of the Ontario Bank is doing a large and profitable basiness here, and branches of private Banking Houses are enjoying confortable positions for money making.

Fifty miles of the Portage la Prairie, Westbourne, and North Western Railway have been graded and the rails are being rapidly thrown down. The building of this road may be said to sattle any doubts as to the future of this place. Large mills and elevators are projected, and the coming year will chronicle a vast increase of the grain trade and giant strides will be made in general commercial progress and in the development of new manufacturing enterprises. Already these industries are of no mean order, as will be seen by the many smoke stacks and the looming up of large buildings. The demand for eligible property, especially business sites, is great, and values have increased in some cases a hundred-fold the past season. As with Winnipeg, Emerson and Brandon, many confortable fortunes have been made out of real estate transactions in Portage la Prairie. There are two newspapers published here which compare favorably with the best journals of the country and whose editorials all largely in developing enterprise and advertising the attractions of the town and surrounding country. The Ma q sette R crew was the first paper started and has now a largo and influential circulation. Recently a new journal has been established, the name of which

#### PROGRESS IN 1882.

The opening of the Portage, Westbourne and North-Western Railway through Gladstone, Odanah, Birtle, &c., has greatly increased the trade of Portage la Prairie during the past year, and the erection of an immense elevator has vastly improved the facilities for handling grain. The city has grown steadily in wealth and population; and an evidence of its commercial standing is found in the fact that \$50,000 worth of city debentures needed for improvement were placed at 100<sup>1</sup>, being an increase of *twenty per cent*, over the price paid for the last loan issued. This ; received it It will

only to the whole com The in the Domir milway sh

system of It is n this condition

It is a three Mini could be c subserve t pany nide been orga the existin passed in

In act H's Excel seal of Ca Montreal of Londor Richard I persons at a body co Act goes divided in manner n George S Stafford 3 and Baro to their n of the di place of l to time, 1 which th holders 1 appointn office of 1 The

tion, and characte commen and the building paying the be the pleted, cash an central the seco Superio total fo First 90 16,666 1 section or in al section and in admit s the con points. Selkirb

IE.

stirring business village of a few nt prospects. In the nearly three Prairie "town. the county court and is on the line wit, and a good ies. During the ver and rail, and Assiniboine and t-West, while as ge la Prairie will hotels, saw and d with churches, 'n, whose future estimate of large

to day the same peration, it may les an excellent fertile country the North-West. of capital will and commerce, while the compea community of e front rank as est.

e, and branches ing.

ilway have been and may be said strides will be facturing enterbe many smoke erty, especially d-fold the past mus have been wo bewspapers itry and whose of the town and as now a large name of which

gh Gladstone, uring the past s for handling nee of its comes needed for the price paid

#### FOR MANITORY AND THE NORTH-WEST.

## THE CANADIAN PACIFIC RAILWAY.

This gigantic enterprise-the most important undertaking of the nineteenth centuryreceived its ratification from the Dominion Parliament on the 15th of February, 1881.

It will no doubt interest our readers to briefly review a work of such vital interest not only to the North-West, but to all portions of the Dominion of Canada, and in fact to the whole commercial and civilized world.

The inception of the work dates with the admission of British Columbia Into union with the Dominion of Canada; one of the fundamental conditions of which union was, that a railway should be constructed, connecting the scaloard of British Columbia with the railway system of Canada.

It is unnecessary to relate the vicissitudes of the enterprise in attempting to carry out this condition.

It is sufficient to say that after several appeals to the country, and the " ins and outs " of three Ministries, it was finally demonstrated that the only practicable way by which the road could be constructed, so as to keep good faith with British Columbia and at the same time subserve the true interests of the Dominion at large, was by means of an incorporated company aided by Government grants of money and hand. Accordingly such a company having been organized, and the preliminary terms and conditions agreed upon, and approved of, by the existing Ministry, the following Act of incorporation was, after a discussion of many days, passed in the House on the 15th February, 1831, by a suffactory majority. In accordance with an Act of Parliament of Canada passed on the 15th of February, 1881.

In necordance with an Act of Parliament of Canada passed on the 15th of Fehrnary, 1881, If's Excellency the Governor-General in Council ordered that letters patent under the great seal of Canada he issued incorporating George Stephen, of Montreal, Dunean McIntyre, of Montreal Canada; John S. Kennedy, of New York, banker; the firm of Morton, Rose & Co., of London, England, butkers; the firm of Koon, Reinach & Co., of Parls, France, bankers; Richard B. Angus, and James J. Hill, of St. Paul. State of Minnesota; with all such other persons and corporations as shall here one shareholders in the Company herely incorporated, a body corporate and politic, by the name of the 'Canadian Pacific Railway Company.' The Act goes on to cay: The capital stock of the Company shall be twenty-five million dollars, divided into shares of one hundred dollars each, which shares shall be transferable in such manner and upon such conditions as shall be provided by the by-laws of the company, George Stephen, Duncan McIntyre, John S. Kennedy, Richard B. Angus, James J. Hill, Henry Stafford Northeote, of London, Pascoe du P. Grenfell, of London, Charles Day Rose, of London, and Baron J. de Reinach, of Paris, are the first directors of the company, with power to add to their number, but the directors shall not in all exceed fifteen in number; and the majority of the directors, of whom the president shall be one, shall be British subjects. The chief place of business of the company is at the city of Montreal, but the company may from time to time, by by-law, appoint and fix other places within or beyond the limits of Canada at which the business of the company use transacted, and at which the directors or sharebolders may meet. The first around meeting of the shareholders of the company for the appointment of directors was held on the second Wednesday in May, 1881, at the principal

The terms required were the deposit of a million dollars in cash as security for the construction, and the gauge to be low feet eight and a half inches. In respect to the quality and character of the work, the Union Pacific Railway was accepted as the standard. The work was commenced on the eastern section before the first of July, the central section by May, 1881, and the whole must be completed by May, 1891. The company can either pay the cost of building the portions under construction when completed, or assume the work at any time by paying the outlay. If they take up the portions under construction they must complete them before 1835. The British Columbia section must also be completed by 1891. The road will be the property of the company forever. When the portions under construction are completed, if not before, they will be handed over to the company. The subsidy is \$25,000,000 cash and 25,000,000 acres of land. The division of the subsidy is as follows: Money—for the central section, assumed at 1,550 miles, the first 900 miles at \$10,000 per mile, total, \$9,000,000; the second 450 miles at \$13,353 per mile, \$6,030 000—total, \$15,000,000; the eastern, or Lake Superior section, assumed at 0.50 miles subsidy cqual to \$15,334 per mile, or \$10,000,000; total for both divisions, \$25,000,000; the tal subsidy is thus divided: Central section— First 900 miles at 12,550 acres per mile—total 11,250,000 acres; second section, 450 miles, 16,636 acres per mile—total 7,5500,000; total tor the sections, 18,750,000 acres; the eastern or in all 6,250,000 acres; total for the whole line, 25,000,000. With regard to the respective sections the subsidy is to be paid and granted as each section or twenty miles are constructed and in running order. The Government grant water front facilities to the company and admit steel rails, fish-plates, etc., free of duty. The Government extinguish all Indian titles, the company to locate the line wherever they see lit, preserving the following terminal points, from Calendar station twenty years no line of railway is to be authorized by the Dominion Parliament to compete with the Pacific, except it be a line running west or sonth-west and then it must be fitteen miles away from the American Boundary. The property and capital stock of the Company to be free from taxation. The remaining provisions refer to the system of using the land grant bonds of the company.

#### THE ORGANIZATION.

Shortly after the ratification of the above contract by Parliament the directors of the Canadian Pacific Railway neet in Montreal, when the  $\$5\,000,000$  of stock required to be subscribed by the terms of the charter were immediately subscribed by the contractors and their friends in London and Paris, and thirty per cent thereof paid in, and \$1,000,000 required to be paid to the Government as scenity for the performance of the work was deposited in the Bank of Montreal to the credit of the Finance Minister at Ottawa. The company was then fully organized by the appointment of George Stephen, of Montreal, as president; Duncan McIntyre, of Montreal, vice-president; and J. J. C. Abbott, Q.C., solicitor, Messrs. Stephen, McIntyre, Angus and Hill were chosen as an executive committee, Mr. Charles Drinkwater was appointed secretary and treasurer, and A. B. Stickney, general superintendent of the Western  $\omega$ , ision. Arrange ments were made for the immediate and rapid prosecution of the work of construction. The principal headquarters of the company were fixed at Montreal, and the old Consolidated Bank building secured for offices, which are now one for transaction of business.

Bank building secured for offices, which are now open for transaction of business. The present eastern termini of the road are the City of Ottawa, the capital of the Dominion, and the town of Brockville, on the St. Lawrence. The line thence to Lake Nipissing, a total mileage of 290 miles, was acquired by purchase.

#### LAND POLICY.

The Company purposes to complete and have in operation 250 miles of the railway west or Winnipeg by the close of the present year, and to carry it to the foot of the Rocky Mountains, 659 miles further, by the end of 1884. The work of construction will, during the next ten years, afford employment to a large force of men and boys.

To encourage the rapid settlement of the country, the Canadian Pacific Railway Company will be prepared until further notice, to sell its lands at the low price of \$2.50, or ten shillings sterling an acre, payable in instalments, and further make an allowance by way of relate from this price, of \$1.25, or five shillings sterling for every acre of said lands brought under cultivation within three to five years following the date of purchase, according to the nature and extent of the other improvements made thereon.

Contracts at special rates will be made for lands required for cattle raising and other purposes not involving immediate cultivation.

Intending settlers and their effects, on reaching the Company's railway, will be forwarded thereon to their place of destination on very liberal terms.

The 800 miles of road west of the Red River, commencing at Winnipeg, Manitoba, runs through one of the finest agricultural countries in the world, the settlement of which has hitherto been impeded by the want of railway facilities, but is now making rapid progress. It is estimated 20,000 immigrants have arrived in the North-West during the past season. "The applications for land the last summer from private settlers amounted to about 360,000 acres, and negotiations are now progressing with several Land and Emigration Companies in Europe and Canada involving a total of nearly three million acres." [See Canadian Pacific Railway Company's Official Advertisement of Land Regulations elsewhere.]

#### PROGRESS DURING 1882,

The enterprise of the Company has been fully demonstrated this year by the energy with which they have pushed on construction both in the eastern and prairie sections, and at the time of writing fully one-half of the road between Ottawa and the foot of the Rocky Mountains is built and the greater portion of the completed part under operation, while the purchase of the western section of the Quebec, Montreal, Ottawa and the cidental Railway (117 miles between Ottawa and Montreal) from the Quebec Government for \$4,000,000 gives the Company access over its own lines to tide water at Montreal.

the Company access over its own lines to tide water at Montreal. The road is now completed and operated nearly 500 miles west of Winnipeg, and the prairie is being rapidly dotted with thriving villages; while at Brandon, Regina and other points, large and prosperous towns have sprung into existence almost as if by magic. The Company has also located and is constructing several branch lines and others are in contentplation, so that in the course of a year or two there will scarcely be an important point in the Province which will not be reached by rail. General Van llorne has been appointed General Manager of the Company, and, under his active and energetic management, the construction or the road is being pushed forward more rapidly than has ever before been accomplished on any railway in the world.

#### OTHER

#### CHARTER

Five ye but to-day, down in all the followit Those

South dian Pacifi parallel, to thence wes Capital \$5, Railway sh for commer Provisional Duncan Mu

NELSON Lake Winn a point at cown or cha in-Council Hamilton, Alexander

Sound to be fixed hounda.• : lines to be later than Council fo Kennedy, Smith, Joh

WINNO or near, to all rail or l on such y commence Bannerman Hugh Rya Edmund E

MANIT western M map )

WEST Point and tains, to n 2 years an flon. C. P M. Walke by the Lo FOR MANITUBA AND THE NORTH-WEST.

t to compete nst be fitteen Company to e land grant

ot the Canasubscribed by ir friends in be paid to the c of Montreal organized by of Montreal, Angus and ted secretary Arrange construction. Consolidated

f the Domi-Nipissing, a

lway west or ' Mountains, he next ten

y Company ten shillings y of rebate ought under the nature

g and other

e forwarded

nitoba, runs č which has id progress. oast season. out 360,000 ompanies in dian Pacific

nergy with and at the cky Moun-, while the d Railway ),000 gives

g, and the and other igic. The in contemit point in appointed ement, the efore been

### OTHER RAILWAYS UNDER CONSTRUCTION AND PROJECTED.

#### CHARTERS GRANTED BY THE DOMINION PARLIAMENT AND LOCAL LEGISLATURE.

Five years ago there was not a mile of railway in operation in the Province of Manitoba, but to-day, as will be seen by the map, a perfect net-work of steel rails are being thrown down in all directions. Besides the great national highway, the Canadian Pacific Railway, the following lines have been chartered and will shortly be in operation.

Those granted by Dominion Legislation are,

SOUTH SASKATCHEWAN VALLEY RAILWAY COMPANY.—From a point on the line of Canadian Pacific Railway, west of Province of Manitoba, between U. S. boundary and 51st parallel, to be fixed by Governor-in-Council, south-westerly in direction of the Souris, and thence westerly to Rocky Mountains on a line to be approved by the Governor-in-Council. Uapital \$5,000,000. To be commenced not later than the time when the Canadian Pacific italway shall be completed from Red River to the point approved by the Governor-in-Council for commencing the S. S. V. R. R., and not less than 20 miles a year to be built thereafter. Provisional Directors, Andrew Robertson, Donald Melanis, John Ross, M. H. Cochrane, Duncan McIntyre, J. R. Thibaudeau and James Turner.

NELSON VALLEY RAILWAY AND TRANSPORTATION COMPANY.—From the north shore of Lake Winnipeg, or on the navigable waters of any river flowing north-west from said lake, to a point at or near the Churchill River at or near the shore of Hudson's Bay, with power to own or charter vessels and build t-legraph lines. Route of road to be approved by Governorin-Conneil. Capital \$2,000,000. Provisional Directors, Hon. Thomas Ryan, Hon. John Hamilton, Peter Redpath, George A. Drummond, Alexander Murray, Duncan Macarthur and Alexander Smith. To be commenced within 2 years and completed in 6 years.

Sounds AND ROCKY MOUNTAIN RAILWAY.—From a point on the Canadian Pacific Railway to be fixed by the Governor-in-Council, westerly to the Rocky Mountains, between U. S. bounda.• and 51st parallel, with a branch line southerly to or near Souris coal fields. All lines to be approved by Governor-in-Council. Capital \$2,600,000. To be commenced not later than the time when Canadian Pacific Railway is built to the point fixed by Governor-in-Council for commencement of S. & R. M. R. Provisional Directors, John Fiskin, Warring Kennedy, Archiba'd Young, Hon. M. N. Kennedy, Wm. Bannerman, G. M. Butchart, John Smith, John J. Taylor and D. L. McLaren.

WINNTGEG AND HUDSON'S BAY RAILWAY AND STEAMSHIP CO.—From City of Winnipeg, or near, to Port Nelson, or some other point on Hudson's Bay near the Nelson River, either all rail or by utilizing water stretches; and to own or charter steam or sailing vessels for use on such waters or from terminus to Europe or elsewhere. Capital \$2,000,000. To be commenced in 2 years and finished in 6. Provisional Directors, Andrew Willson Pe'l, Wu. Bannerman, Charles Smith, William T. McLeod, Peter Jackson Brown, John C. Schultz, Hugh Ryan, John G. Haggert, Joseph Riopelle, Hugh Sutherland, Alexander Barnet and Edianud Elliott.

MANITOBA SOUTH-WESTERN COLONIZATION RAILWAY.-From Winnipeg through Southwestern Manitoba. Now under construction running through a magnificent country. (See map.)

WESTROURNE AND NORTH-WESTERN RALWAY.—From Canada Pacific, between Poplar Point and western boundary of Province in a north-westerly direction. east of Riding Mountains, to northern or western boundary of Province. Capital \$100,000. To be commenced in 2 years and finished in 5 years. Provisional Directors, George Brown, Hon. M. N. Kennedy, Hon. C. P. Brown, John Smith, J. A. K. Drummond, James Cowan, David Young, Hon. D. M. Walker, John A. Davidson, W. E. Sanford and George Winks. (This road is chartered by the Local Legislature and is being rapidly built.)

#### MACDOUGALL'S ILLUSTRATED GUIDE,

## DISTANCES FROM WINNIPEG.

#### Dawson Road.—Winnipez to North-West Augle.

Pointe-du-Chone or Lorette	30
Brokenhead River	
Whitemouth River	-64
Birch River.	
North-West Angle, Lake of the Woods	110

#### By Red River and Lake Winnipeg.

#### By Road down West Bank Red River.

Winnipeg to	9 St. John's	2
	Kildonan	5
**	St. Paul's	8
44	St. Andrew's	16
÷ 6	Lower Fort Garry	20
41	St. Clem ut's.	22
44	Selkirk	24

#### By Road North-West.

	Shoal Lake	
•	St. Laurent, Lake Manitoba	55
4	Oax Point, " " "	63

#### By Ro d up West Bank Red River.

Ait	inipeg-	to St. Norbert	- 10
		Morris	25
	86	Scratching River	42
	۴.	Pufferin	
	11	West Lynne (opposite Emerson)	69

#### **Emerson to Souris River**

(between these two points there are methodine viriages every six of eight intes.)
Mountain City to Calf Mountain
Calf Mountain to Little Pembina River 2
Little Pembina River to Stony Creek
Stony Creek to Pembina River Crossing
Pembina River Crossing to Crystal City
Pembina River Crossing to Crystal City
Ovpress River to Badger Creek
Oypress River to Badger Creek
Pancake Lake to Lallivière's 14
LaRivière's to inaction with trail from Assiniboine River
LaRivière's to the Government Land Office
Land Office due west to the Souris River
LaRivière's due north to Lang's Valley 45
Lang's Valley to Millford 20
Millford to Grand Vulley on Assiniboine River
Good feed and water all through this country; no stopping places, except LaRivière's

Good feed and water all through this country; no stopping places, except LaRivière's west of Crystal City, but good camping grounds.

#### \* Winnipeg to Portage la Pealrie.

#### (By North Trail)

Winnipeg to Ileadingly Ileadingly to White Horse Plains	12
Ileadingly to White Horse Plains,	3
Acress White Horse Plains to Grearson's.	20
Grearson's to Mission Trail	5

• Since the construction of the C. P. Railway all points West are reached more oasily by Rail.

2

Mission Tr Long Lake Poplar Pol High Bluff

MILES.

Winnipeg Headingly House's to Johnson's Poplar Po

The m wet weath Trail, a ha Store; " U with the c Grearson's Lake is gr considered both roads morning North Tra should be Grearson', crosses the Turtle Mo

#### The d

Portage h Rat Creek Cook's C Pangman McKinno Pine Cree

(Nea used.) Good wal sloughs t are fifty parties o After pa though a pleasure, to view,

Big Plai Boggy ( Finger 1

•Rapil Minnedo Hare's C Shoal L

> • Fi into the the Ass See N

#### FOR MANIFOBA AND THE NORTH-WEST.

Mission Trail to Long Lake	
Long Lake to the Portage Road or Poular Point	3
Poplar Point to High Bluff	10
Mission Trail to Long Lake Long Lake to the Portage Road or Poplar Point Poplar Point to High Bluff High Bluff to Portage la Prairie	8
	_
Total miles	65
(By Front Road or South Trail.)	
Winnipeg to Headingly	13
Headingly to House's	14
House's to Johnson's	1
Johnson's to Poplar Point	12
Winnipeg to Headingly Ifeadingly to House's House's to Johnson's Johnson's to Poplar Point Poplar Point to Portage la Prairie	20
Total miles	
	0.

The main road from Winnipeg to Headingly is generally in a bad condition. especially in wet weather, but a great many bad places can be avoided by taking what is called the North Trail, a half-mile above Sturgeon Creek, coming out in the White Horse Plains at the "Jew"s Store;" then turn north and west crossing two bridges—a good road can be got to Grearson's with the exception of one slough about sixteen miles from the main road. The road from Grearson's to the Mission Trail is good and dry, and the road from the Mission Trail to Long Lake is generally good-here the two trails intersect, north and south trails-the north is considered the best, especially in a wet season. Good feed for cattle can always be bought on both roads, and there are good stopping places with good stabling. Leaving Winnipeg in the morning and going by the main road House's place can be reached at night; but by the North Trail, if a full day's travel is done, one must camp on White Horse Plains, and wood should be carried, for none can be had on the Plains. The next day by the North Trail (Trearson's can be reached early. About four miles above the "Jew's Store" the ferry crosses the Assimboing River. The trail for the Boyne settlement starts here, also a trail to Turtle Mountain, which, however, is through low land and is a heavy road.

#### Portage la Prairie to Big Plaiu.

The distance from Big Plain to Portage la Prairie is fifty-six miles, as follows :---

Portage la Prairie to Rat Creek	9
Rat Creek to Cook's or Emmett Creek	14
Cook's Creek to Pangman's or Beaver Dam	6
Pangman's to McKinnon's (near Provincial boundary line)	6
McKinnon's to Pine Creek.	15
Pine Creek to Big Plain	e

#### Total miles..... - 50

(Near here, in the Sand Mills, a new trail branches off to the Souris River, but not much used.)

Good feed and good stopping places can always be reached by this road and plenty of good water can be obtained, but the road is in a very bad condition, being a continuation of sloughs through a low swampy country-in fact between the Portage and McKinnon's there are fifty miles of the worst travel in the country. Immigrants should, if possible, go in parties of eight or ten, so as to assist each other in bad places by doubling up their teams. After passing McKinnon's, however, a beautiful prairie country is reached, and for days, though an occasional wet place will be met with, the journey cannot fail to be one of real pleasure. Across the Big Plain the road is excellent and a fine rolling country is presented to view, which is closely settled.

#### Big Plain to Rapid City. Minuedosa and to Fort Ellice.

Big Plain to Boggy Creek	8
Boggy Creek to Finger Board	9
Finger Board to Rapid City	
Minnedosa,	
Hare's Crossing.	
nare s crossing.	40
*Rapil City to Shont Lake	
Minnedosa	
Hare's Crossing "	- 37
Shoal Lake to Birtle	25

• From Rapid City to Grand Valley and Brandon, where the Little Saskatchewan empties into the Assiniboine River, it is a distance of eighteen miles, where there is a ferry across the Assiniboine.

See Note at foot of previous page.

57

ы	ILES.
••••••	30
••••••	64 86 110
••••••	56
	2 5 8 16 20 22 24
• • • • • • • • • • • • • • • • • • • •	40 55 63
	10 25 42 67 69
iles.)	56
a Rivière	13 2 2 6 20 4 16 16 16 45 20 30 2'8

12 3 20

5

oaslly by

Miss Lon Pop Hig

#### MACDOUGALL S ILLUSTRATED GUIDE,

54

13 Birtle to Fort Ellice.....

Total distance about one hundred miles from Big Plain to Fort Ellice.

Total distance about one nundred miles from Eig Finit to Fort Effice. Rapid City, Minnedosa and Hare's Crossing are on the Little Saskatchewan River. From the Finger Board the trails branch off—one to Rapid City and the other to Minnedosa, and when about twelve miles from Minnedosa a trail branches off to Hare's Crossing. Leaving Rapid City for the West it is forty miles to Shoal Lake by the main trail, but a distance of twelve miles can be saved by taking the C. P. R. survey trail four miles from Rapid City and joining the main trail again about a mile from Shoal Lake. At the Finger Board, the trails from Minnedosa and Hare's Crossing join the main trail, miles from Shoal Lake. The dis-tances from the three points to Shoal Lake are about the same and are equally good. From Pine Creek those camping must carry wood until the Little Saskatchewan is reached, but there are good stopping places along the trail, ontably Dodd's place, about eighteen miles from Pine Creek, which is a short distance of the trail. At McKinnon's, near the boundary line Pine Creek, which is a short distance off the trail. At McKinnon's, near the boundary line betweet Manitoba and the North-West, you must have "average that the boundary line theres." After leaving Shal Lake at "Three-mile Creck," another "C.P. R. survey trail." can be taken which is nine miles shorter and is a good road to Birtle.

#### From Portage la Prairie to Minnedosa, N.-W. T.

#### (Via North Trail.)

Portage la Prairie to Westbourne...... 20 Beautiful Plain to Miller's..... 8 

#### 

#### Portage la Prairie to Millford.

Portage la Prairie, by Yellow Quill Trail, to Hamilton's Crossing on the Assiniboine River Hamilton's Crossing to Smart's	23
Smart's to McLeod's, beyond ercssing of the Cypress River McLeod's to Millford	-25
The trail is very indistinctly marked between latter points	2.0

#### Fort Ellice to Fort Carlton and Prince Albert.

#### (Saskatchewan Trail.)

Fort Ellice to South Bank of the Qu'Appelle River South Bank Qu'Appelle River to Qn'Appelle River Qu'Appelle River to Top of North Bank
South Bank Qu' Appelle River to Qu' Appelle River
Qu'Appelle River to Top of North Bank
Top of North Bank to Spring (good water)
Spring to Second Spring (good water)
Second Spring to beginning Sandy Hill
Sandy Hill to Wolverine Ureek
Wolverine Creek to Green Lake
Green Lake to Big Cut Arm Creek
Big Cut Arm Creek to 102nd Meridian
102nd Meridian to Branch Pheasant Creek 2:
Branch Pheasant Creek to Pheasant Creek
Pheasant Creek to Fort Pelly and Qu'Appelle Trail
Pheasant Creek to Fort Pelly and Qu'Appelle Trail
File IIil to Touchwood Hills Post
Touchwood Ilills Post to Summit of Big Touchwood 16
Summit of Big Touchwood to Police Camp 2
Police Camp to edge Big Salt Plain
Big Salt Plain to Alkaline Creek 11
(Water one mile from beginning Big Salt Plain, also at eight miles.)
Alkaline Creek to Two Hills Lake

wo hulls Lak (Water at five and eight miles from Forks of Trail; ne wood.)

Telegraph Line to Great Salt Lake ...... 16 (At three miles from Telegraph Line water but no wood, and at eight miles, water and wood.)

See Note at foot of previous page.

Great Sal Top of Sol (Th From Sou Fort Carl

Fort Carl Battleford

## MISCI

MILES.

Fort Ellie

(No

Cypress t

Qu'Appel Wood Mo (W

#### Touchwo " a " 44 11

Humbold " 11 " 11 flumbole " 11

> " a " "

Fort Ca

..

#### FOR MANITOBA AND THE NORTH-WEST

55

Great Salt Lake to Top of South Saskatchewan Valley Top of South Saskatchewan Valley to South Saskatchewan River (Three miles east of the River there is wood and water.) From South Saskatchewan River to Fort Carlton "" Prince Albert Settlement	20	
Total niles	383	•
Fort Carlton to Battleford		
Battleford to Edmonton	300	

River. From nuedosa, and

nucdosa, and ng. Leaving a distance of upid City and urd, the trails ke. The disgrod. From reached, but en miles from

oundary line

everage that survey trail?

····· 1 ····· 7 ···· 24

 $\begin{array}{c} & 4\frac{1}{9} \\ & 5\frac{1}{7} \\ & 7\frac{1}{2} \\ & 22 \\ & 4 \\ & 31 \\ & 29 \\ & 25 \\ & 25 \\ & 16 \\ & & 21 \\ & & 5\frac{1}{3} \\ & & & 11 \end{array}$ 

water 16

MILES.

# MISCELLANEOUS NOTES AND DISTANCES IN THE NORTH-WEST.

-----:0:------

From Fort Ellice West and South-West.

Fort Ellice to Cypress	MILES. 150
(By Old Wives' Lake, North Trail.)	
(Note Carry wood for three or four days from fourteen miles west of Qu'Ap- pelle; bad water.)	,
Cypress to Fort McLeod	200
(Three different trails; enquire at Cypress.)	
Qu'Appelle to Wood Monntain	180
(Wood Mountain to Cypress	180

#### Touchwood Hills to Humbohlt.

1	ouchwood	Hills Pos	st to edge of plain	23.9
	"	6	Lake on plain	27.0
	44	61	Lake between two hills	50.0
	**	"'	Western edge of Alkali Plain	55.4
	44	44	Pyramid Hill	
	6 <b>6</b>		Humboldt Telegraph Office	81.3

#### Humboldt to Carlton.

(Via Gabriel's Crossing.)

Humboldt to	crossing of Telegraph line	13.3
44	Lake in the Hills	20.8
"	Vermillion Lake (salt)	27.7
**	Gabriel's Crossing, south branch	
14	Stobart & Eden's Post, Duck Lake	68.9
64	Fort Carlton	82.6
	(Via Batoche's Crossing.)	
flumboldt to	Keespitanow Ilill	8.9
" "	Ravine and Lake	31.8
44	New trail to Prince Albert turns off and La Corne and Carlton trail	
	comes in	41.8
"	Trail to Gariepy's Crossing turns off	50.8
" (	Batoche's Ferry	63.6
"	Stobart & Eden's Post, Duck Lake	69.6
"	Fort Carlton	83.3

#### Fort Carlton to Buttleford.

Fort Carlton to	where the trail from Gabriel's Crossing to Battleford joins	19.2
"	camping ground at Elbow	42.2
" "	where trail to plains turns off	43.7
٤.	Sugar Bush Creek	49.8
"	Running Creek	54.6
"	Eagle Hill Creek	60.1
"	Small Creek-plain trail to Battleford turns off	60.3

MACDOUGALL'S ILLUSTRATED GUIDE,

Fort	Carlton	to	where middle trail to Battleford turns off	60.4
			Astronomical Station, Battleford	110 2
	66		Telegraph Office, Battleford	110.9
			(Via the "plain" or "outer" trail)	
Fort	Carlton	to	where trail leaves main Battleford trail	69.3
	44		where trail from the Elbow comes in	75.5
	"		summit of Eagle IIills	76.9
	44		Large Lake to the north of trail	86.3
	•4			124.8
	* *		Telegraph Office, Battleford	127.8
			Humboldt to Battleford.	

#### (Via Gabriel's Crossing and the River Trail.)

Humboldt to Gabriel's Ferry	56.6
it where Carlton and Battleford trail joins	
" where plain trail to Battleford turns off	
" Battleford	
nor Since above trails were measured another has been laid out from Gabriel's Cro	ssing
to a point about eight miles below the Elbow, which is at least two days' travel shorter	
the one given above to the Elbow. A branch runs into it from Duck Lake making it eq	ually
convenient to travellers crossing the South Saskatchewan at Batoche's.	

#### Battleford to Edmontan.

#### BATTLEFORD TO FOUT PITT.

	to narrows of the Battle and Saskatchewan Rivers	
44	where trail leaves Telegraph line	14
• 4	where trail to Edmouton goes off	- 36
44	Big Gully Creek	57
6 5	Quaking Bog	67
14	Small Urcek	78
6.6	South side Saskatchewan River	92
4.6	Fort Pitt	93
	FORT PITT TO VICTORIA.	
ort Pitt t	o Two Big Hills	17
	where Lac la Biche trail turns off	47
44	Dog Rump Creek	64
44	Saddle Lake Creek	- 94
44	Sandy Greek - Lee la Riche trail furns off	
**	Sandy Creek-Lac la Biche trail turns off Mill Creek or Smoking Lake Creek	190
	Victoria	120
	victoria	129
	VICTORIA TO EDMONTON.	
lictoria to	Stony Creek	16

JT18	to Stony Creek	16.8
+4	Sucker Creek	22.0
"	Vermillion Creek	36.8
	Sturgeon River	50.0
4.6	Fort Saskatchewan	57.0
	Fort Edmonton	74.3

#### Fort Pitt to Lac la Biche.

	o where Lac Ia Biche trail leaves Victoria trail
	The Two Muskegs
64	East Branch of Dog Rump Creck
"	Pheasant Creek
44	Beaver River
.4	Birch Lake
44	Trail from Victoria comes iu
"	Duck Lake Creek
44	Hay Ureek
"	Little Beaver River (trail branches   ere to left to R. C. Mission
4.4	Hudson's Bay Post, Lac la Biche

#### Victoria to Lae la Blehe.

Victoria to	Sandy Creek, where trail leaves Victoria and Pitt trail	15.4
"	Stony Creek	23.3
"	Come into Saddle Lake trail	30.8
"	Goodfish Lake Settlement	43.2

56

1

## Fort à la C 44

Fort Pitt to 64 44

4.4

64 44

Victoria to 16 44 .. ..

Moore's Mi

\*\* 1+ ..

Fort Ellie Fort Qu'A Swan Rive Touchwoo Humboldt Fort Carli Eattleford Fort Pitt,

Victoria, Edmonto Sounding Lac la Bi

Fo	rt	Mae
		44
		1.8
		4.6
		64

# FOR MANITOBA AND THE NORTH-WEST.

60.4	Victoria to Whitelish Lake Creek	47.5
110 2	" " Mission Beginning of thick bush	52.7
110.9-	"Beaver River, and end of bush	55.6 60.4
	" Little Beaver River	66.1
··· 60.3	"Come to Pitt and Lae la Bich + trail	67.6
	" II. B. Co.'s Post, Luc la l'ache	87.3
76 9 86.3	Fort Pitt to Sounding Lake.	
24.8		0.5
27.8	Fort Pitt to south side of river Old trail to Edmonton turns eff	$0.5 \\ 1.6$
	" Big Gully Creek	17.8
	" Cross Telegraph line	32.2
	" Top of Hill of Battle River Valley	55.6
	" Battle River	55.2
6	"West end of a large alkaline lako	69.4
	" Sounding Lake	130.0
*	Fort a la Corno to Prince Albert.	
35 55 1	Fort à la Corne to Paonan Creek	3.5
	" Forks of Saskatchewan River	19.9
	" Moore's Mill, Prince Albert	51.5
	Prince Albert to Carlton.	
		10.4
	Moore's Mill to north branch Beaver Creek "Trail torks to St. Laurent Settlement	$\frac{19.4}{21.8}$
2	" Ilalfway Rouse	22.3
	" Northern edge of Pines	29.3
	"Southern	32.2
	" Fort Carlton	49.0
	Winnipeg to Distant Points by Old Indian Trails,	
	RECAPITULATION.	
	Fort Ellice	220
	Fort Qu'Appelle	337
	Swan River Barracks, via Fort Ellice	338
1	Touchwood Ilills	372
1	Humboldt	452
	Fort Carlton	365
	l'attleford, via Gabriel's	628
	Fort Pitt, via Battleford	721 709
	Victoria, via Carlton and Pitt	839
	Edmonton, via Battleford and Fort Saskatchewan	888
	Sounding Lake, via Battleford	758
	Lac la Biche, via Fort Pitt	850
	Education to Fort Macleod.	
	FORT MACLEOD TO FORT CALGARY.	
	Fort Macleod to Willow Creek	2.5
	" The Leavings	28.5
	" Mosquito Creek	51
	" Higli River	66
	" Sheep Cree's	76
	" Pine Creek	94
(	"Fish Creek	94
1	General Fort Calgary	102
	FORT CALGARY TO EDMONTON.	
	Fort Calgary to The One Pine (edge of plain), (approximate)	63.0
	"Red Deer River	93.0
	" Blind Man River	100.5
	4 Forks Rocky Mountain House trail	115.5
	Wolf Creek	120.0
	"Battle River	125.0
	11 Big Stope ('reek (Indian Form)	155.0
1	Pipestone Creek. Whitemud River	158.0
	4 Whitemud River	187.5 194 0
	··· Fort Edmontou	104 0

57

07



# DOMINION LANDS REGULATIONS.

The following Regulations for the sale and settlement of Dominion Lauds in the Province of Manitoba and the North-West Territories shall, on and after the first day of January, 1882, be substituted for the Regulations now in force, bearing date the twenty-fifth day of May last :-

1. The surveyed lands in Manitoba and the North-West Territories shall, for the purposes of these Regulations, he classified as follows:

CLASS A.-Lands within twenty-four miles of the main line or any branch line of the

Canadian Pacific Railway, on either sid thereof. CLASS B.—Lands within twelve miles, on either side, of any projected line of railway (other than the Canadian Pacific Railway), approved by Order in Conneil published in the Canada Gazette.

CLASS C .-- Lands south of the main line of the Canadian Pacific Railway not included in Class A or B.

CLASS D.-Lands other than those in Classes A, B, and C.

2. The even-numbered sections in all the foregoing classes are to be held exclusively for nomesteads and pre-emptions:

a. Except in Class D, where they may be affected by colonization agreements as hereinafter provided.

b. Except where it may be necessary out of them to provide wood lots for settlers.

e. Except in cases where the Minister of the Interior, under provisions of the Dominion Lands Acts, may deem it expedient to withdraw certain lands, and sell them at public anction or otherwise deal with them as the Governor-in-Council may direct.

3. The odd-numbered sections in Class A are reserved for the Canadian Pacific Railway Company.

4. The odd-numbered sections in Classes B and C shall be for sale at \$2.50 per acre, payable at the time of sale:

a. Except where they have been or may be dealt with otherwise by the Governor-in-Council.

5. The odd-numbered sections in Class D shall be for sale at \$2 per acre, payable at time of sale:

a. Except where they have been or may be dealt with otherwise by the Governor-in-Council.

**b.** Except lands affected by colonization agreements, as hereinafter provided.

6. Persons who, subsequent to survey, but before the issue of the Order-in-Council of 9th October, 1879, excluding odd-numbered sections from homesteal entry, took possession of land in odd-numbered sections by residing on and cultivating the same, shall, if continuing so to occupy them, be permitted to obtain homestead and pre-emption entries as if they were on even-numbered sections.

7. The For lan For lan Paymen SILC obt

8. Agre party) to co a. The the b. The 9. The payable, on equal annua

ment five ce in four equa Interest at t

a. The b. Such nut The c.

the in d. The

the pay dat

> for e. Whe

he

ela 10. In sub-section

a. Du

of

cl

of

er

do

80

tŀ

រុ

w

m

a,

re

h

b

h

f

e. If

d. Te

ħ. 0n se

the origina

#### PRE-EMPTIONS.

7. The prices for pre-emption lots shall be as follows: For lands in Classes A, B, and C, \$2.50 per acre. For lands in Class D, \$2.00 per acre.

Payment shall be made in one sum at the end of three years from the date of entry, or at such earlier date as a settler may, under the provisions of the Dominion Lands Acts, obtain a patent for the homestead to which such pre-emption lot belongs.

#### COLONIZATION.

#### Plan Number Ons.

8. Agreements may be entered into with any company or person (hereinafter called the party) to colonize and settle tracts of land on the following conditions:

- a. The party applying must satisfy the Government of its good faith and ability to fulfil the stipulations contained in these regulations.
- b. The tract of land granted to any party shall be in Class D.

9. The odd-numbered sections within such tract may be sold to the party at \$2 per acreavaile, one fifth in cash at the time of entering into the contract, and the balance in four equal annual instalments from and after that time. The party shall also pay to the Govern-ment five cents per acre for the survey of the land purchased by it, the same to be payable in four equal annual instalments at the same time as the instalments of the purchase money. Interest at the rate of six per cent. per annum shall be charged on all past due instalments.

- a. The party shall, within five years from the date of the contract, colonize its tract. b. Such colonization shall consist in placing two settlers on homesteads on each evennumbered section, and also two settlers on each odd-numbered section.
- c. The party may be secured for advances made to settlers on homesteads according to the provisions of the 10th section of the Act 44 Victoria, Chap. 16. (The Act passed in 1881 to amend the Dominion Lands Acts.)
- 4. The homesteads of 160 acres shall be the property of the settler, and he shall have the right to purchase the pre-emption lot belonging to his homestead at \$2 per acre, payable in one sum at the end of three years from the date of entry, or at such earlier date as he may, under the provisions of the Dominion Lands Acts, obtain a patent for his homestead.
- e. When the settler on a homestead does not make entry for the pre-emption lot to which he has a right, the party may within three months after the settler's right has elapsed purchase the same at \$2 per acre, payable in cash at the time of purchase.

10. In consideration of having colonized its tract of land in the manner set forth in sub-section **b** of the last preceding clause, the party shall be allowed a rebate of onc-half of the original purchase money of the odd-numbered sections in its tract.

- a. During each of the five years covered by the contract an enumeration shall be made of the settlers placed by the party in its tract, in accordance with subsection **b** of clause 9 of these regulations, and for each *bona file* settler so found therein a rebate of one hundred and twenty dollars shall be credited to the party; but the sums so credited shall not, in the aggregate, at any time exceed one hundred and twenty dollars for each *bona file* settler found within the tract, in accordance with tho said sub-section, at the time of the latest enumeration.
- b. On the expiration of the five years an enumeration shall be made of the *long file* settlers on the tract, and if they are found to be as many in number and placed in the manner stipulated for in sub-section b of clause 9 of these regulations, a further and final rebate of forty dollars per settler shall be credited to the party, which sum, when added to those previously credited, will amount to one-half of the purchase money of the odd-numbered sections and reduce the price thereof to one dollar per acro. But if it should be found that the full number of settlers required by these regulations are not on the tract, or are not placed in conformity with sub-section b of clause 9 of these regulations, then, for each settler fewer than the required num-ber, or not placed in conformity with the said sub-section, the party shall forfeit one hundred and sixty dollars of rebate.
- e. If at any time during the existence of the contract the party shall have failed to per-form any of the conditions thereof, the Governor-in-Council may cancel the sale of the land purchased by it and deal with the party as may seem meet under the circumstances.
- d. To be entitled to rebate the party shall furnish to the Min'ster of the Interior evidence that will satisfy him that the tract has been colonized and settled in accordance with sub-section b of clause 9 of these regulations.

ands in the first day of twenty-fifth

NS

he purposes

line of the

of railway il published

included in

lusively for

s as herein-

lers. Dominion 1 them at ay direct. ic Railway

per acre,

vernor-in-

ayable at

vernor-in-

ouncil of ossession f continuas if they

#### DOMINION LANDS REGULATIONS.

#### Plan Number Two.

11. To encourage settlement by capitalists who may desire to cultivate larger farms than can be purchased where the regulations provide that two settlers shall be placed on each section, agreements may be entered into with any company or person (hereinatter called the party) to colonize and settle tracts of land on the following conditions:

- a. The party applying must satisfy the Government of its good faith and ability to fulfil the stipulations contained in these regulations.
- b. The tract of land granted to any party shall be in Class D.
- c. All the land within the tract may be sold to the party at two dollars per acre, payable in cash at the time of entering into the contract. The party shall, at the same time, pay to the Government live cents per acre for the survey of the land purchased by it.
  d. The party shall, within five years from the date of the contract, colonize the township
- or townships comprised within its tract. e. Such colonization shall consist in placing one hundred and twenty-eight bona fide
- e. Such colonization shall consist in placing one hundred and twenty-eight bona flat settlers within each township.

12. In consideration of having colonized its tract of land in the manuer set forth in subsection **e** of the last preceding clause, the party shall be allowed a rebate of one-half of the original purchase money of its tract.

- a. During each of the five years covered by the contract an enumeration shall be made of the settlers placed by the party in its tract, in accordance with sub-section e of clause 11 of these regulations, and for each *bona fide* settler so found therein a rebato of one hundred and twenty dollars shall be repaid to the party; but the sums so repaid shall not, in the aggregate, at any time exceed one hundred and twenty dollars for each *bona file* settler found within the tract, in accordance with the said sub-section, at the time of the latest enumeration.
- b On the expiration of the five years an enumeration shall be made of the bona fide settlers placed by the party in its tract, and if they are found to be as many in number and placed in the manner stipulated for in sub-section e of clause 11 of these regulations, a further and final rebate of forty dollars per settler shall be repaid, which sum, when added to those previously repaid to the party, will amount to one-half a of the purchase money of its tract and reduce the price thereof to one dollar per acre. But if it should be found that the full number of settlers regulations are not on the tract, or are not placed in conformity with the said sub-section, then, for each settler fewer than the required number or not settled in conformity with the said sub-section, the party shall forteit one hundred and sixty dollars of rebate.
- c. To be entitled to rebate, the party shall furnish to the Minister of the Interior evidence that will satisfy him that the tract has been colonized and settled in accordance with sub-section e of clause 11 of these regulations.

#### OFFICIAL NOTICE

13. The Government shall give notice in the *Canada Gazette* of all agreements entered into for the colonization and settlement of tracts of land under the foregoing plans in order that the public may respect the rights of the purchasers.

#### TIMBER FOR SETTLERS.

14. The Minister of the Interior may direct the reservation of any odd or even-numbered section having timber upon it, to provide wood for homestead settlers on sections without it; and each such settler may, where the opportunity for so doing exists, purchase a wood lot, not exceeding 20 acres, at the price of \$5 per acre in each.

15. The Minister of the Interior may grant, under the provisions of the Dominion Land Acts, licenses to cut timber on lands within surveyed townships. The lands covered b such licenses are thereby withdrawn from homestead and pre-emption entry and from sale.

#### PASTCRAGE LANDS.

16. Under the authority of the Act 44 Victoria, Chap. 16, leases of tracts for grazing purposes may be granted on the following conditions :

a. Such leases to be for a period of not exceeding twenty-one years, and no single lease shall cover a greater area than 100,000 acres.

60

by l the shal d. After pur per e. Failu

e. The l

ta, ln su and

shal expo Gen

the

ther 17. Whe

invited, and addition to t

> 18. Pay 19. The mineral land sections 11 belong to th

DEPARTMEN

DOMINION LANDS REUULATIONS.

- b. In surveyed territory, the land embraced by the lease shall be described in townships and sections. In unsurveyed territory, the party to whom a lease may be promised shall, before the issue of the lease, cause a survey of the tract to be made, at his own expense, by a Dominion Lands Surveyor, under instructions from the Surveyor-General; and the plan and field notes of such survey shall be deposited on record in the Department of the Interior.
- c. The lessee shall pay an annual rental at the rate of \$10 for every 1,000 acres embraced by his lease, and shall, within three years from the granting of the lease, place on the tract one head of cuttle for every ten acres of land embraced by the lease, and shall during its term maintain cattle thereon in at least that proportion.
- d. After placing the prescribed number of cattle upon the tract leased, the lessee may purchase Land within his leasehold for a home farm and corral, paying therefor \$2.00 per acro in cash.
- e. Failure to fulfil any of the conditions of his lease shall subject the lessee to forfeiture thereof.

17. When two or more parties apply for a grazing lease of the same land, tenders shall be invited, and the lease shall be granted to the party offering the highest premium therefor in addition to the routal. The said premium to be paid before the issue of the lease.

#### GENERAL PROVISIONS.

18. Payments for land may be in eash, scrip, or Police or Military Bounty Warrants.

19. These regulations shall not apply to lands valuable for town plots, or to coal or other mineral lands, or to stone or marble quarties, or to lands having water power thereon; or to sections 11 and 29 in each Township, which are School Lands, or Sections 8 and 27, which belong to the Hudson's Bay Company.

By order,

LINDSAY RUSSELL, Surveyor-General.

DEPARTMENT OF THE INTERIOR, OTTAWA, 23rd December, 1881.

er farms than aced on each inatter called

bility to fulfil

acre, payable le same time, whased by it. the township

tht bona fide

forth in sube-half of the

hall be made -section e of rein a rebate the sums so and twenty with the said

to bona fide as many in clause 11 of ler shall be will amount required by "ith the said t settled in t and sixty

or evidence accordance

nts entered as in order

-numbered as without as a wood

ion Land overed b om sale.

r grazing

igle lease

# CANADIAN GOVERNMENS;

With the view of affording CORRECT and RELIABLE

# INFORMATION TO INTENDING SETTLERS

And of giving them every facility in obtaining it,

# HAVE OPENED COMMODIOUS OFFICES

# 15, WATER STREET, LIVERPOOL,

### Where Statutes, Government Returns, Sessional Papers, Reports on Trade, Maps, Specimens of Grain and other Products, Samples of Soils,

And, in fact, all conceivable matters of interest to visitors to the Dominion, whether with a view to permanent settlement or not, may be consulted and inspected. The Government Agent of the Dominion will ... Iso be ready to give advice and assistance.

It is especially requested that it be borne in mind that the Dominion Officials have no interest in directing attention to any particular district; and the chief desire which will influence all the Agents of the Dominion Governmant, whether in this country or in Canada, is simply to direct intending Settlers to places where, according to their circumstances, they will have the best prospects of success.

As passengers to Canada or other parts of America have always a few hours to spare in Liverpeel, a visit to the Offices of the Dominion Government, as above, is respectfully suggested. A large and well-appointed Reading-room, with files of the leading Canadian Journals, is at their disposal. The Liverpeel Agent will also be happy, when desired, to give letters of introduction to his co-agents and others throughout Canada, which will be found of substantial service on arrival there.

N. B.—The REPORTS of the TENANT FARMERS who visited Canada in 1879, and other Pamphlets on the Dominion, SENT FREE upon application to J. DYKE, Canadian Government Agent, Liverpool.

[TURN OVER.]

## CANADA

United Kin Canada mak there. Th before he c elections, a seen by the to become a

I, JOHN S come a citiz and fidelity whatever, a *Britain and* 

Sworn in of

this\_.

I, JOHN S the United abjure all a Sovereignt Kingdom o

# NOTE.

# LERS

# S

OL,

# oors,

ninion, ed and eady to

miniou ticular of the aply to ances,

a few overnointed posal. ors of ill be

who omdian

VER.]

**CANADA**, being a part of the British Empire, the emigrant from the United Kingdom to any of the Provinces or Territories of the Dominion of Canada makes **NO CHANGE IN HIS NATIONALITY** or allegiance by settling there. The emigrant to the United States, *MUST*, on the other hand, before he can take up a free grant of land, or possess the right to vote at elections, abjure his own country absolutely and entirely, as will be seen by the following OATHS, which each emigrant *MUST* take in order to become a citizen of the United States :--

## Declaration of Intention.

I, JOHN SMITH, do declare on oath, that it is bona fide my intention to become a citizen of the United States, and to renounce for ever all allegiance and fidelity to all and every foreign Prince, Potentate, State, and Sovereignty whatever, and particularly to Victoria, Queen of the United Kingdom of Great Britain and Ireland.

JOHN SMITH.

Sworn in open Court,

this\_\_\_\_\_

SEPTIMUS JONES, Clerk.

### Oath at the Time of Addmission to Citizenship.

I, JOHN SMITH, do solemnly swear that I will support the Constitution of the **United States**, and that I do absolutely and entirely renounce and abjure all allegiance and fidility to every foreign Prince, Potentate, State, or Sovereignty whatever; and particularly to Victoria, Queen of the United Kingdom of Great Britain and Ireland, of whom I was formerly a subject.

JOHN SMITH.



G. BAKER & Co., detail pealers in general Merchand

Retail


Wholesale and

IS FITTED UP IN THE MOST MODERN STYLE.

THE RUSSELL contains accommodation for over FOUR HUNDRED GUESTS, is furnished with Decourses and Provide Control of the Statement of the State is furnished with Passenger and Baggage Elevators, and commands a splendid view of the CITY, PARLIAMENTARY GROUNDS, RIVER AND CANAL.

Visitors to the Capital having business with the Government find it most convenient to stop at the RUSSELL, where they can always meet leading public men. The entire Hotel is supplied with escapes, and in case of fire there would not be any confusion or danger. Every attention paid to gnests.

J. A. COUIN, **Proprietor.** 



For full information respecting the Cattle Ranches of the Canadian North-West, their progress, prosperity. Le., subscribe and send for "FORT MACLEOD GAZETTE."

# Canadian Pacific Railway Co.

THE CANDAIAN PACIFIC RAILWAY COMPANY offer Lands in the **FERTILE BELT** of Manitoba and the North-West Territory for sale on certain conditions as to cultivation, at

## **\$2.50** per Acre,

Payment to be made one-sixth at lime of purchase, and the balance in five annual instalments, with interest at six per cent.

# A Rebate of \$1.25 per Acre

Allowed for cultivation, as described in the Company's Land Regulations.

# THE LAND GRANT BONDS

of the Company, which can be procured at all the Agencies of the Bank of Monireal, and other banking institutions throughout the country, will be RECEIVED AT TEN PER CENT. **PREMIUM on their par value, with interest accrued, on account of and in payment of the \*purchase money**, thus further reducing the price of the land to the purchaser.

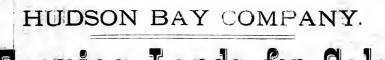
2 Special Arrangements made with Emigration and Land Companies.

For Copies of the Land Regulations and other particulars apply to the Company's Land Commissioner, JOHN MCTAVISH, WINNIPEG; or to the undersigned.

By order of the Board,

CHARLES DRINKWATER, Secretary.

MONTREAL.





# MANITOBA AND THE NORTH-WEST.

The Hudson's Bay Co. owns 7,000,000 acres in the Great Fertile Belt, and now offer for sale 500,000 acres already surveyed by the Government of Canada.

# TOWN LOTS ALSO FOR SALE

In Winnipeg, West Lynne, Rat Portage, Portage la Prairie, Colville, Elphinstone, Prince Albert and Edmonton.

The above will be disposed of at Reasonable Prices, and on Easy Terms of Payment.

Full information in regard to these Lands will be given at the Offices of the Company in Winnipeg and Montreal.

C. J. BRYDCES,

Land Commissioner.



This Co as well as b ships they h and can offe Sicam

Sir Hugh A Hugh McLe H. & A. Alla George A. Arthur W.

For fu

GEORGE B



Have I Paradise of No Set The a Canadian

For fu

# M

# Capit

Hon. C. P. Montre Esq.

> This security o Adve OF ROSS, KI

Co.

**LE BELT** tions as to

lve annual

ons.

ntreai, and ER CENT. cent of the

ny's Land

EAL.



iow offer 1.

instone,

7 Terms s of the

ssioner.

## QU'APPELLE.

Wontreal and Western Land Company, (Limited).

This Company, having secured a large tract of the best of land in the Qu'Appelle District as well as being appoint d agents of the Government for the free grant lands in the townships they have secured, they are in a position to deal most liberally with intending settlers, and can offer them inducements that cannot fail to be of great advantage to them.

Steamers run to within a few miles of part of the land.

Sir Hugh Allan, of Messrs. H. & A. Allan, Montreal, of Allan Steamship Line, President Hugh McLennan, President of Montreal Transportation Company. Andrew Allan, of Messrs H. & A. Allan, Montreal, of Alian Steamship Line Hon. Thomas Ryan, Senator, Montreal George A. Drummond, President of the Canada Sugar Refining Co. (Limited) Montreal Arthur W. Ross, M. P. P., Winnipeg, Vice-President. Andrew T. Drummond, Montreal

For further particulars apply to

DRUMMOND BROTHERS & CO., Main Street, Winnipeg.

GEORGE B. FISHER, Local Agent.

QU'APPELLE!

## HOMES FOR ALL IN QU'APPELLE.

THE ONTARIO AND QU'APPELLE LAND (O., (LIMITED).

Have for sale, and now offer to the public 275,000 AGRES of the Cholcest Lands in the Paradise of the West, and will sell on favorable terms and easy payments.

No Settlement Duties Required and no Restrictions.

The above lands are situated in the fertile district of the Qu'Appelle River. The Canadian Pacific Raliway is now built right through the centre, making every section EASY OF ACCESS TO THE SETTLER.

MOTE THE TERMS. -- One-fifth eash ; balance in five annual instalments. For further particulars apply to the Manager.

A. MYERS,

Fort Qu'Appelle.

\$2,500,000.

### Manitoba

MORTGAGE AND INVESTMENT CO.,

(LIMITED,)

CaPITAL,

#### LOCAL ADVISORY BOARD.

Hon, C. P. Brown, M. P. P., Minister of Public Works. C. Sweeney, Esq., Manager Bank of Montreal, Winnipeg. A. F. Eden, Esq., of Messrs. Stobart, Eden & Co. A. W. Ross, Esq., M. P. P. R. H. Hunter, Esq., Manager Imperial Bank of Canada, Winnipeg. W. Hespeler, Esq., German Consul, Winnipeg.

This Company has been formed expressly for the purpose of lending money on the security of REAL ESTATE in Manitoba.

Advances made on the security of farm and city propert ... the lowest current rates OFFICES-11 NOTRE DAME STREET EAST, UP-STAIRS.

ROSS, KILLAM & HAGGART, Solicitors. H. R. MORTON. Manager. WINNIPEG DIRECTORT.

REPRESENTATIVE REAL ESTATE MEN of winnipeg, manitoba.

JAMES F. RUTTAN & Co.,

MAIN STREET.

Farm Hands and Eity Properties Hought and Sold

ON COMMISSION.

MONEY INVESTED. CORRES.

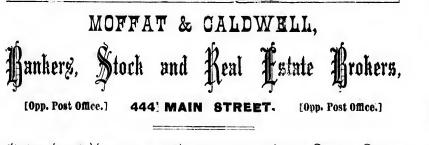
CORRESPONDENCE SOLICITED.

## J. S. COOLICAN,

"The Exchange," Corner Main Street and Fortage Avenue,

**Beal Estate and Auctioneer** 

Has conducted some of the Largest Sales of Farming Lands and City Properties made in the Canadian North-West.



Choice City & Town Lots & Farm Lands for Sale at Bargain Prices. MONEYLTO LOAN UPON FIRST-CLASS REAL ESTATE SECURIT.6.3. 514

Real

80,000

MAN

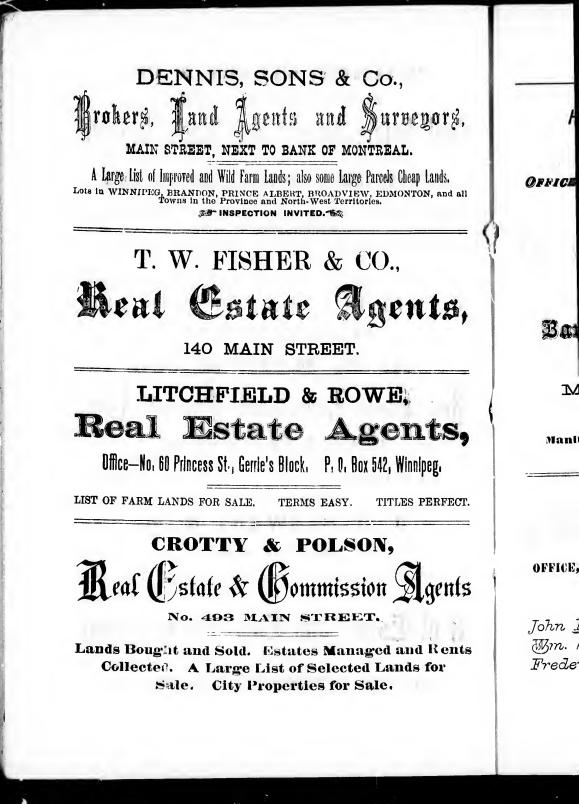
CITY

List

Real

Ň

11641	Estate Agents and Stock Brokers
CI	FY AND TOWN PROPERTIES BOUGHT AND SOLD.
80,000	D Acres of Farm Lands for Sale in Manitoba an the Qu'Appelle District.
L	ist of Properties, with Description, Prices and Terms, will be sent Free of Postage on Application.
MA	NITOBA LAND BUREAU
	A. R. MAIN & Co.,
Real	Estate Prokers and Financial Agents
-gr	SPENCER BLOCK, PORTAGE AVE.
51	4 St. Paul Street, MONTRSAL.
	J. H. STEWART & Co.,
	485 Main Street,
	(OPPOSITE THE CITY HALL.)
Bea	l Estate and Commission House



N

### PROFESSIONAL CARDS.

HON. WM. MACDOUGALL, C. B., Q. C.,

Barrister,

OFFICE-TELEGRAPH BUILDINGS. METCALFE STREET.

OTTAWA, ONT.

RANK M. MACDOUGALL, Barrister, Solicitor, &c., &c. TELEGRAPH BUILDINGS. Metcalfe Street, Ottawa, Ont.

Manitoba and North-West Land Patents Procured. Departmental claims attended to.

Rain, McHougall, Gordon & Shepley,

OFFICE, IMPERIAL BANK BUILDINGS, WELLINGTON STREET EAST, TORONTO, CANADA.

BARRISTERS & SOLICITORS.

John Bain. Mm. Seton Gordon. Geo. F. Shepley. Frederic Moffatt. David Henderson.

Joseph E. McDougall.

P. O BOX 175.

orz,

unds. and all

is,

RFECT.

ents

ents r

MONTREAL-THIBAUDEAU, BROS. & CO.

QUEBEC-THIBAUDEAU, FRERES & CIE.

TEIBAUDEAU, BROS. & CO., LONDON, ENG.

# THIBAUDEAU, BROS. & CO.

## IMPORTERS OF

ENGLISH, FRENCH AND

## AMERICAN

## Fancy and Staple



THISTLE STREET,

WINNIPEG.

At ST. IN BC ST At PIC Ste GE COD ISI At CH. MC те HALIF PO faci PASSENG poir Hur

Conn

Sum

will find time, an SPECL the INTE from all

THE G

LIV

The Best

BY INTE

BY CHIC CH ST. PAUI ST. PAUI

## INSERCORONIAR RAIBWAYS

Connecting at HALIFAX in Winter and RIMOUSKI in Summer with the powerful FIRST CLASS STEAMERS of the ALLAN ROYAL MAIL JUNE.

## TO AND FROM LIVERPOOL WEEKLY.

- At ST. JOHN, N. B., with the ST. JOHN & MAINE RAILWAY and INTERNATIONAL STEAMSHIP LINE to and from PORTLAND, BOSTON, NEW YORK and all points in the NEW ENGLAND STATES.
- At PICTOU and POINT DU CHÉNE with the Prince Edward Island Steam Navigation Company's Steamers, for CHARLOTTETOWN, GEORGETOWN and SUMMERSIDE, during the season of navigation connections being made at those points with the PRINCE EDWARD ISLAND RAILWAY SYSTEM.
- At CHAUDIERE JUNCTION with the GRAND TRUNK RAILWAY for MONTREAL, TORONTO, MANITOBA and the NORTH-WEST TERRITORIES and Western States.
- HALIFAX, NOVA SCOTIA, its OCEAN TERMINUS and the WINTER PORT of Canada, is the nearest North American Port (having Railway facilities) to Liverpool.
- PASSENGERS from and to Great Britain and the Continent, to and from all points in Canada and the Western States, should take this route as HUNDREDS OF MILES OF WINTER NAVIGATION are thereby avoided.

### IMPORTERS AND EXPORTERS

will find it advantageous to use this route as it is the quickest in point of time, and the rates are low. THROUGH FREIGHT is forwarded by **FAST** SPECIAL TRAINS, and the experience of the past two winters has proved the INTERCOLONIAL ROUTE to be the quickest for European Freight to and from all points in Canada and the Western States.

THE GREAT CANADIAN ROUTE TO AND FROM THE OCEAN FOR SPEED, COMFORT AND SAFETY IS UNSURPASSED.

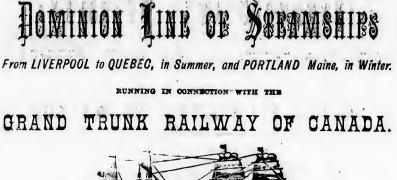
LIVERPOOL TO MANITOBA via HALIFAX by Ocean Steamer.

#### LIVERPOOL TO HALIFAX (in Winter.)

The Best and Geographically the Shortest Route across the Atlantic to the Continent of America by over 500 Miles.

BY INTERCOLONIAL RAILWAY FROM HALIFAX TO QUEBEC.

BY GRAND TRUNK RAILWAY FROM QUEBEC TO CHICAGO. BY CHICAGO & NORTH-WESTERN RY., CHICAGO, MIWAUKEE & ST. PAUL RY., CHICAGO, RUCK ISLAND & PACIFIC \* Y., FROM CHICAGO TO ST. PAUL ST. PAUL, MINE APOLIS & MANITOBA RY, AND UANADIAN PACIFIC RY., FROM ST. PAUL 10 WINNIPEG, MANITOBA, A).D THE NORTH-WEST TERRITORIES.





Composed of the following full-powered, double engined, Clyde Built Iron Steamships:

Vancouver, 5,700 Tons.	Toronto, - 3,300 Tons.	Texas, - 2,750 Tons.
Sarnia, - 3,750 "	Montreal, '3,300 "	Quebec, - 2.700 "
Oregon - 3,750 "	Ontario, - 3,200 "	Mississippi, 2,700 **
Brooklyn, 3,600 "	Dominion, 3,200 "	Teutonia, 2,700 "

calling at BELFAST the following day to receive passengers.

SALOON FARE £10 10s.; Children under 12 years (accompanied by their parents.) Hair Fure; Infants under 2 years, free.

20 cubic feet of luggage allowed each adult.

INTERMEDIATE, £8; STEERAGE. £6 6s.; Children under 12 years, Half Fare : Infants under 1 vear, 11s.

10 cubic feet of luggage allowed each adult.

GOVERNMENT ASSISTED PASSAGES are granted to Mechanics, Navvies, Agricultural and General Laborers and their families at £4; Children under 12 years, Half Fare: under 1 year, 10s. FEMALE DOMESTIC SERVANTS, £3. Applications for which are to be made upon the SPECIAL FORMS provided for the purpose.

Each steamer carries an experienced Surgeon, also Saloen, Intermediate and Steerage Stewardesses.

22 FOR PASSAGE: apply in LONDON to GRACIE & HUNTER, 96 Leadenhall Street; in GLASGOW, ROBERT DUNCAN & CO., 97 Union Street: in BELFAST, HENRY GOWAN, 29 Donegal Quay; in QUEENSTOWN, JOHN DAWSON & Co., and to the Agents in all the principal towns and cities of Great Britain and the Continent.

FLINN, MAIN & MONTGOMERY,

DAVID TORRANCE & Co., General Agents, CANADA. Managing Directors, W JAMES STREET, LIVERPOOD- Vinter.

98

DA.

ships: Tons. ...

AY, gers.

) Halr


nfants

year, upon

and

et; in N, 29 I the

18, P002-



It is an indisputable fact that this Route traverses the Finest Region of ILLINOIS, 10WA and MINNESOTA; that its track is smooth, its trains most comfortable, its connections sure and made in Union Depots, and that it carries all Passengers quickly, cheaply and safely.

All classes of Tickets for sale at Coupon Ticket Offices in Canada and United States.

\* The Great ROCK ISLAND ROUTE is the only one that carries passengers in Through Cars to MINNEAPOLIS, ST. PAUL, KANSAS CITY, LEAVENWORTH, ATCHISON and COUNCIL BLUFFS, affording Rapid Transit to all Western and North-Western States and Territories. \*\* Get our Maps, Folders and a Copy of the Western Trail.

R. R. CABLE, Vice-Prest. and Gen'l Manager, Chicago. Canadian Passenger Agent. Chicago. Chicago. Chicago. Chicago. Chicago. Canadian Passenger Agent. Chicago. Chicag

### DENNIS, SONS & COMPANY,

## Canadian Land Brokers, Commission Agents, Departmental Agents & Surveyors,

#### ISTABLISHED FOR THE

Purchase and Sale of Lands in the Bominion of Canada, especially in Manitoba and the North-West Territories, for a General Commission business with Canada, and also for the transaction of Departmental business at the seat of Government at Ottawa,

## OFFICES IN ENGLAND.

#### 2 Victoria, Mansions,

#### - - Westminster, London, S. W.

#### REFERENCES.

The Hon. Sir JOHN ROSE, Bart., G.C.M.G., &c., &c., 18 Queen's Gate, London, S. W. The Hon. Sir A. T. GALIT, G.C.M.G., High Commissioner for Canada, &c., &c., 9 Victoria Chambers, Westminster, London, S. W.

## OFFICES IN CANADA.

Main St., Winnipeg, Manitoba.

#### Union Chambers, Ottawa, Ontario.

The great attention which Canada is attracting at the present time as a field for emigration and investment, and the large sums of money that have been made through the purchase of land in that country, especially in Manitoba and the North-West Territories, has suggested to the undersigned the expediency of providing facilities in Great Britain for such transactions.

We have, therefore, opened an Office in London, for the issue of Letters of Oredit or Deposit Certificates to emigrants or others desiring to remit monies to Canada, also to act as agents for individuals and companies wishing to obtain tracts of land for colonization, or for grazing purposes, or for persons wishing to purchase, or to dispose of landstand improved farms in any of the Provinces or Territories of the Dominion; to undertake investments in loans on real estate, and to do a general commission business in connection with Canada.

W The Winnipeg Office is under the management of members of the firm who have resided in Manitoba for some years, and have an intimate personal knowledge of the lands in that Province and in the adjoining Territories. These circumstance-lead as to hope that our services will prove valuable to persona desirour. of obtaining lands and settling in the country, and to those desirons of making investments therein. The firm transact a general land general obaractor of any given portion of property; will lay out town plots, furnishing plans and maps of same, and manage the sale of any such estates which may be entrusted to their care.

The advisability of opening an office in the City of Ottawa has been 'suggested by the extensive and rapidly increasing business between individuals and Companies, and the Department of the Interior, in connection with the Public Domain, such as the purchase of Dominion Lands, acquiring Mining Rights, questions of Homestead and Pre-emption Rights, Claims to Scrip, special claims to land based on occupation previous to the transfer of the North-West Territories, applications for Patent, etc., etc., tas suggested the expediency of establishing special facilities for the transaction of all such matters, and the firm, has, with that view, opened an office at the seat of Government.

This Agency will be under the supervision of the senior member of the firm, whose knowledge of Manitoba and the North-West Territories, and of the routine working of the Department of the Interior, will prove of special advantage in the transaction of all business with which it may be entrusted.

The firm will act as agents in obtaining Letters of Incorporation under the Joint Stock Companies' Act, and will also undertake the charge of private bills in Parliament.

The firm will also gladly receive instructions and attend to business matters connected with any of the other Departments of the Government as well as the Interior.

Correspondence is solicited. Circulars explaining terms and conditions on which transactions can be effected will be forwarded on application, as well as any additional information that may be desired.

DENNIS, SONS & Co.

## tural

trip woo

## .

With line que par

> rou nes to

> > W

J.

## GRAND TRUNK RAILWAY OF CANADA.

Over 1300 Miles under one Management

# MANITOBA

- TO -

## North-West Territories.

Passengers to the rich wheat producing lands of Manitoba and the Agricultural and Mining Districts of British Columbia, will find the cheapest and best route via the Grand Trank Railway of Canada.

This is the LEGITIMATE ROUTE to the North-West, affording a continuous trip and making direct connections with the Steamer lines from Sarnia and Collingwood, and by rail through to Winnipeg, and all points in the North-West Territories.

## THE GRAND TRUNK RAILWAY

With its powerful and direct connections, and extensive and continuous through line, is the favorite route, and can be relied upon. The very best rates will be quoted for freight, passage, live stock, effects, and extra baggage, for emigrant parties; also for individual emigrants.

It has deservedly gained the reputation of being an exceptionally desirable route for bodies of emigrant settlers. Special attention has been paid to this business, both as regards cars, train service, accommodations en route, and instructions to employés to treat parties and holders of our tickets with courtesy and attention.

### TO SPORTSMEN AND EXCURSIONISTS.

Tickets will be issued by all rail, or by rail and the Lakes, to the various points in the North-West during the sporting season.

Apply for full information to agents at the Offices of the Grank Trunk Rallway.

JAS. STEPHENSON, General Passenger Agent. L. I. SEARJEANT, Traffic Manager. JOSEPH HICKSON, General Manager.

Surveyors

titoba and anada,

8. W.

ion, S. W. 9 Victoria

Ontario.

or emigrathe purtories, has ritain for

or Deposit as agents or grazing ms in any as on real

to resided s in that t our sercountry, arai land soil, and rnishing rusted to

d by the and the chase of Rights, or of the ediency 'm, has,

bepart-Departiss with

t Stock

nected

forma-

Co.

