CIHM Microfiche Series (Monographs)

ICMH Collection de microfiches (monographies)



Canadian Institute for Historical Microreproductions / Institut canadien de microreproductions historiques



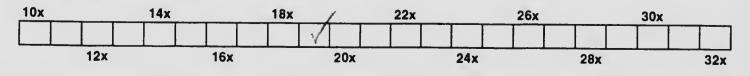
Technical and Bibliographic Notes / Notes techniques et bibliographiques

The Institute has attempted to obtain the best original copy available for filming. Features of this copy which may be bibliographically unique, which may alter any of the images in the reproduction, or which may significantly change the usual method of filming are checked below. L'Institut a microfilmé le meilleur exemplaire qu'il lui a été possible de se procurer. Les détails de cet exemplaire qui sont peut-être uniques du point de vue bibliographique, qui peuvent modifier une image reproduite, ou qui peuvent exiger une modification dans la méthode normale de filmage sont indiqués ci-dessous.

	Coloured covers /		Coloured pages / Pages de couleur
	Couverture de couleur		
			Pages damaged / Pages endommagées
	Covers damaged /	L	
	Couverture endommagée		Pages restored and/or laminated /
	·		Pages restaurées et/ou pelliculées
	Covers restored and/or laminated /		i ageo rectableco eroa penicoleco
]	Couverture restaurée et/ou pelliculée		Pages discoloured, stained or foxed /
			Pages décolorées, tachetées ou piquées
	Cover title missing / Le titre de couverture manque		r ageo accoloreco, lacinelees oa piquees
			Pages detached / Pages détachées
	Coloured maps / Cartes géographiques en couleur		rages delaches / rages delachees
			Showthrough / Transparence
_	Coloured ink (i.e. other than blue or black) /	$\mathbf{\nabla}$	chowinough? hansparence
	Encre de couleur (i.e. autre que bleue ou noire)	r	Quality of print varies /
			Qualité inégale de l'impression
	Coloured plates and/or illustrations /		adar e megale de minpression
	Planches et/ou illustrations en couleur		10
			Compression du matériel supplémentaire
	Bound with other material /		Sa issue de materier supplementaire
	Relié avec d'autres documents		Pages woolly or partially obscured by errata slips,
			tissues, etc., have been refilmed to ensure the best
	Only edition available /		possible image / Les pages totalement ou
	Seule édition disponible		partiellement obscurcies par un feuillet d'errata, une
			pelure, etc., ont été filmées à nouveau de façon à
	Tight binding may cause shadows or distortion along		obtenir la meilleure image possible.
	interior margin / La reliure serrée peut causer de		obterni la memeure image possible.
	l'ombre ou de la distorsion le long de la marge		Opposing pages with varying colouration or
	intérieure.		discolourations are filmed twice to ensure the best
			possible image / Les pages s'opposant ayant des
	Blank leaves added during restorations may appear		colorations variables ou des décolorations sont
	within the text. Whenever possible, these have been		filmées deux fois afin d'obtenir la meilleure image
	omitted from filming / II se peut que certaines pages		possible.
	blanches ajoutées lors d'une restauration		
	apparaissent dans le texte, mais, lorsque cela était		
	possible, ces pages n'ont pas été filmées.		
	Additional comments /		

This item is filmed at the reduction ratio checked below / Ce document est filmé au taux de réduction indiqué ci-dessous.

Commentaires supplémentaires:



The copy filmed here has been reproduced thenks to the generosity of:

British Columbia Archives and Records Service.

The images appearing here are the best quality possible considering the condition and legibility of the original copy and in keeping with the filming contract specifications.

Original copies in printed paper covers are filmed beginning with the front cover and ending on the last page with a printed or illustrated impression, or the back cover when appropriate. All other original copies are filmed beginning on the first page with a printed or illustrated impression, and ending on the last page with a printed or illustrated impression.

The last recorded frame on each microfiche shall contain the symbol \longrightarrow (meaning "CON-TINUED"), or the symbol ∇ (meaning "END"), whichever epplies.

Mapa, plates, charts, etc., may be filmed at different reduction ratios. Those too large to be entirely included in one exposure are filmed beginning in the upper left hand corner, left to right and top to bottom, es many framea as required. The following diagrams illustrate the method:

1	2	3

1	2
4	5

L'exemplaire filmé fut reproduit grâce à la générosité de:

British Columbia Archives and Records Service.


Les images suivantes ont été reproduites avec le plus grand soin, compte tenu de la condition et de la netteté de l'exemplaire filmé, at en conformité avec les conditions du contrat de filmaga.

Las axamplaires originaux dont la couverture en papier est imprimée sont filmés en commençant par le premier plat et an terminant soit par la darniére page qui comporte una empreinte d'imprassion ou d'illustration, soit par le second plat, salon le cas. Tous les autres exemplaires originaux sont filmés en commençant par la premiéra page qui comporte una empreinte d'impression ou d'illustration at en terminant par la derniére page qui comporte une telle ampreinta.

Un des symbolas suivants apparaîtra sur la dernière image de chaque microfiche, selon le cas: le symbole → signifie "A SUIVRE", le symbole ♥ signifie "FIN".

Las cartes, planches, tableaux, etc., peuvent être filmés à des taux de réduction différents. Lorsque la document est trop grand pour être reproduit an un seul cliché, il est filmé à partir da l'angle supérieur gauche, de gauche à droite. et de haut en bas, en prenant le nombre d'images nécessaire. Les diagrammes suivants illustrent la méthode.


	-	_
K.		

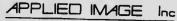


2	3
5	6

MICROCOPY RESOLUTION TEST CHART

(ANSI and ISO TEST CHART No. 2)

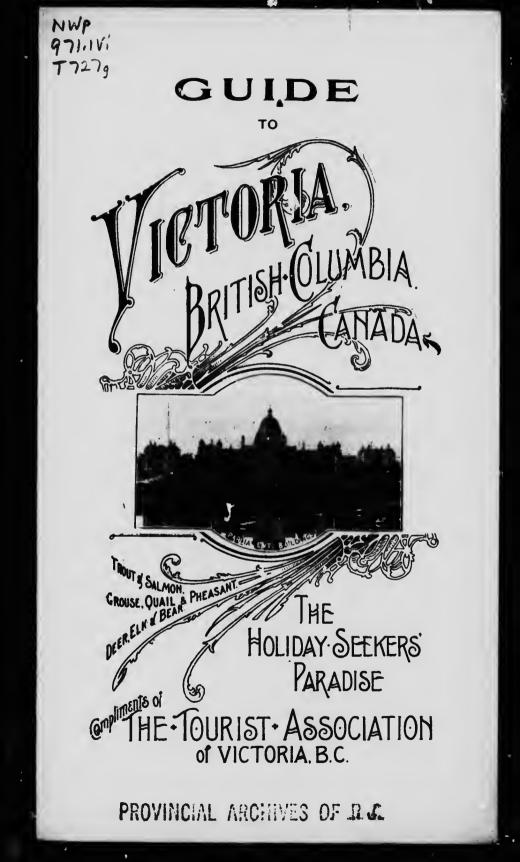




.



1653 East Main Street Rochester, New York 14609 USA (716) 482 - 0300 - Phane (716) 288 - 5339 - Fax



INFORMATION FOR STRANGERS

This guide to the city and its environs is presented by the Tourist Association of Victoria in the hope that it will aid the visitor in "making his way about," and seeing some of the many places and ongs that are worth seeing.

Any information not found in the guide will be cheerfully furnished on application at the Association's Rooms. No. 34 Fort Street, where a free Information Burnau is maintained.

You are cordially invited to call at the Association's Rooms. No. 34 Fort Street, where ladies and gentlemen will find many conveniences provided for their use.

Very often a person arriving in a sity is at a loss regarding the points of the so it may be explained that the general sit in the shore line of Victoria Harbor is north and south. Government and parallel streets run north and south; Yates, Fort. Johnson, etc., run east and west. The Parliament Bnildings stand at the south end of the harbor, facing north.

CAR SERVICE

The central point at which to take street cars is the junction of Government and Yates streets.

Cars for Victoria West and Esquimalt leave there every 15 minutes from 6 a.m. until 11:30 p.m. week days, and from 9 a.m. to 10:30 p.m. Sundays.

CAR SERVICE (Continued)

Fort Street cars, which run to the Royal Jubilee Hospital and Oak Bay, run every 15 minutes from 6 a.m. to 11:15 p.m. week days, and 9 a.m. to 10:30 p.m. Sundays. If going to Oak Bay, ask for transfer.

Beacon Hill and Spring Ridge cars (take southbound car for Beacon Hill Park) leave every 20 minutes from 6:15 a. m. until 11:35 p. m.; Sundays from 9:15 a. m. until 10:15 p. m. Beacon Hill (south-bound) cars pass Parliament Buildings; north-bound cars run to Gorge Road and Burnside Road.

Onter Wharf and Douglas Street cars run every 20 minutes from 6:05 a.m. until 11:25 p. m.; Sundays, 9:05 a.m. until 10:30 p. m. Outer Wharf (south-bound) cars pass Parliament Buildings. North-bound cars run to Spring Ridge. From the Outer Wharf one may walk along the sea-coast to Beacon Hill Park, a delightful promenade and admirably suited to bicycling.

WHAT TO SEE

THE PROVINICAL PARLIAMENT BUILDINGS

the finest in Canada. Contain four distinct museums, viz., Natural History, Mineralogical, Agricultural and Historical; a fine library and reading room and a historical picture gallery. The view from the dome is one to be remembered; do not fail to see it. On the lawn in front stands a monument to Sir James Douglas. first governor of British Columbia. An heroic figure of Vancouver surmounts the dome. Immediately west of the Parliament Buildings is the Drill Hall and armories of the Fifth Regiment. Royal Canadian Artillery.

Leaving the Parliament Buildings, five minutes' walk, via Birdcage Walk and Superior Street East brings one to

BEACON HILL PARK

acknowledged to be one of the fipest natural pleasure grounds in North America. It contains about 300 acres of woodland, uplands and meadow, diversified by shad, walks and drives, artificial lakes and parterres of flowers. There is an interesting collection of native birds and animals, a bear-pit and a deer park. Beacon Hill, where the tall flagstaff stands, commands a magnificent view of the Straits of San Juan de Fuca, the Olympian Mountains, Mount Baker, Race Rocks, Clover Point, where Vanconver first landed, and other striking objects of natural beauty.

VICTORIA ARM

Is an extension of Victoria Harbor, about four miles in length. To thoroughly enjoy its beauties one should take a rowboat, naphtha or steam lannch, and make a leisnrely trip to its extreme northern end, where the old buildings of the Hudson's Bay Company's trading post are still standing.

THE GORGE

About midway of its length Victoria Arm narrows to a gorge, through which the tide-waters rush at certain stages with torrent-like velocity, forming a reversible fall. Strangers are warned not to attempt the passage of the Gorge in small boats, when the water is at all rough. The safe way is to land and guide the boat up or down the rapid.

ESQUIMALT

Street cars run to Esquimalt, which is the station for the British North Pacific Squadron. One may also go by carriage, a pleasaut drive of four miles through Victoria West. The points of interest at Esquimalt are the British warships, the navy yard, Imperial dock yard, and the beautiful scenery of Esquimalt Harbor and the Royal Roads. On the road one passes the Work Point Barracks, where the Imperial troops are quartered. Rowboats and launches may be engaged at Esquimalt by which to visit the warships. There are extensive fortifications near Esquimalt, but these are not open to visitors.

PROVINCIAL ANGLINES OF B G.

1

OAK BAY

with its grand sweep of shore line, broken by rngged promontories, and a magnificent view seaward, is a delightful place at which to spend an afternoon. Rowboats may be hired at Oak Bay. The golf links are a few minutes' walk from the spect car terminns. Take Fort Street cars for Oak Bay.

ROYAL JUBILEE HOSPITAL

This fine institution, built by the people of Victoria to commemorate the sixticth jubilee of Her Majesty Qucen Victorin, is beautifully situated on Cadboro Bay Road, and may be reached by the Fort Street cars.

ST. JOSEPH'S HOSPITAL

is mother well-equipped establishment for the sick, conducted by the Sisters of St. Ann. It is situated on Humboldt Street, a few minutes' walk from Government Street via Belleville Street East.

OLD GOVERNMENT HOUSE

On Belleville Street, facing James Bay (which is now in course of reclamation) stands the residence of Sir James Douglas, the first governor of British Columbia, one of the few landmarks remaining of the old colonial days.

BEAUTY EVERYWHERE

One of the chief charms of Victoria is the fact that it possesses no "West End," in the common acceptation of the term. Stately mansions and beantiful houses are seen in the most unexpected places, so that one must travel the city from centre to circumference in every direction to appreciate its wealth of attractions.

CHINATOWN

The Chinese quarter of Victoria, east of Government Street, between Cormorant and Fisgnard Streets, with its joss-house, theatre and queer-looking stores filled with all kinds of Oriental goods, should be seen by every visitor.

DRIVING AND CYCLING

Dallas Road and its continuation, Ocean Avenue, skirting the sea-coast for sour miles, forms one of the most beautiful drives imaginable by carriage or wheel. The route would be Government Street south, Belleville Street, Dallas Road, Ocean Avenue to Oak Bay, thence by Oak Bay Avenue and Fort Street to Government Street. This drive takes one past Ross Bay Cemetery. Other drives are: Donglas Street, Gorge Road and Craigflower Road; Cedar Hill and Mount Tolmie; Victoria West and Esquimalt; Cadboro Bay; Cordova Bay; Hutley Park and William Head; Metchosin; Goldstream; Royal Oak, Saanich and Sidney.

BOATING

There are boat-houses along the water front and at Esquimalt and Oak Bay, where rowing, sailboats and launches may be hired by the day or hour at reasonable rates.

FISHING

Fly-fishing and trolling may be enjoyed in the upper harbor and in the Straits along the Dallas Road, and off Macaulay Point and Esquimalt. Full information regarding fishing will be furnished at the Tourist Association Bureau, 34 Fort Street.

EXCURSIONS

The Esquimalt & Nanaimo Railway runs regular and excursion trains to Goldstream, Shawnigan Lake, Duncans, Ladysmith, Nanaimo and intermediate points. The Company also runs steamers from Victoria to Nauaimo and Comox, touching at intermediate points.

The Victoria & Sidney Railway runs to Saanich and Sidney, connecting at the latter with steamer to Islands and Mainland points as far as Nanaimo.

Both these companies afford delightful trips through most picturesque and interesting scenes.

GENERAL INF

Banks — Canadian Bank ment Street; Bank of Montr Royal Bank of Canada, Go of British North America, Bank, Government Street.

Bureau of Information -

Board of Trade - Bastic

City Hall - Douglas Stre

Court House - Bastion S

Churches — Christ Churc of England); St. Andrew St. Andrew's Presbyterian Metropolitan Methodist; of England); St. Barnal land); Church of Our Lo pal); Congregational; Calv Baptlst.

Hospitals – Royal Jubilee Naval.

Post Office and Custon Street.

Express Offices – Domin Streets; Great Northern, Northern Pacific, 104½ Gov

Fraternal Societies — A. Street, near Blanchard; Odd Street; Knights of Pythia A. F. & A. M. Hall, Douglas Street; Trades and Labor H son Streets.

Social Clubs - Union, Ba

Athletic — James Bay At toria Athletic Association; ciatlon; Victoria West Athl

L INFORMATION

n Bank of Commerce, Governof Montreal, Government Street; Bada, Government Street; Bank Smerica, Yates Street; Molsons Street.

mation - 34 Fort Street.

- Bastion Street

gias Street.

Bastion Street.

at Church Cathedrai (Church Andrew's (Roman Catholic); sbyterian; First Presbyterian; nodist; St. James' (Church Barnabas (Church of Eng-Our Lord (Reformed Episcoal; Calvary Baptist; Emmanuel

i Jubiice, St. Joseph's, Marine,

Customs House, Government

- Dominion, Fort and Louid orthern, 75 Government Street; 041/2 Government Street.

ies — A. O. U. W. Hali, Yates
ird; Odd Feilows' Hall, Douglas
f Pythias Hali, Broad Street;
Douglas Street, corner Fisguard
Labor Hail, Douglas and John-

nion, Badminton, Pacific.

Bay Athletic Association; Viciation; Fernwood Athletic Assovest Athletic Association.

HISTORICAL

1592 — Juan de Fuca discovered the straits between Vancouver Island and the Mainland.

1774 — Juan Perez anchored in Nooika Sound, west coast of Vancouver Island.

1778 — Captain James Cook visited Nootka Sound.

1792 - Captain George Vancouver circumnavigated Vancouver Island.

1842 - Faile iosun established by the Hudson's Bay is ay. The name was changed to Fort Albert, we finally to Victoria.

1849 — Vancouver Island proclaimed a British colony, with Richard Blaushard as governor.

1856 — First Legislature of Vancouver Island met at Victoria, August 12.

1858 - Vancouver Island and British Columbia amalgamated as one colony.

1871 — British Columbia admitted as a province of the Dominion of Canada.

1887 — Canadian Pacific Raiiway completed from Montreal to Vancouver.

THE TOURIST ASSOCIATION

PRESIDENT

Charles Hayward, Mayor of the City of Victoria

VICE-PRESIDENTS

L. G. McQuade, President Victoria Board of Trade, D. R. Ker, President Brackman-Ker Milling Co.

A. B. Fraser, Sr., Hon. Treasurer

EXECUTIVE COMMITTEE

W. G. Cameron, Alderman E. E. Blackwood Anton Henderson James Forman Stephen Jones

Frank I. Clarke, Secretary

Herbert Cuthbert, Travelling Representative



