CIHM Microfiche Series (Monographs)

ICMH Collection de microfiches (monographies)



Canadian Institute for Historical Microreproductions / Institut canadian de microreproductions historiques



Technical and Bibliographic Notes / Notes techniques et bibliographiques

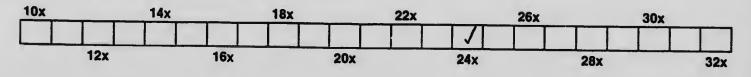
The Institute has attempted to obtain the best original copy available for fliming. Features of this copy which may be bibliographically unique, which may alter any of the images in the reproduction, or which may significantly change the usual method of filming are checked below.

L'Institut a microfilmé le meilieur exemplaire qu'ii lui a été possible de se procurer. Les détails de cet exempiaire qui sont peut-être uniques du point de vue bibiiographique, qui peuvent modifier une image reproduite, ou qui peuvent exiger une modification dans la méthode normaie de filmage sont indiqués cl-dessous.

\Box	Coloured covers /		Coioured pages / Pages de couleur
Ľ	Couverture de couleur		
	Covers damaged /		Pages damaged / Pages endommagées
	Couverture endommagée		Pages restored and/or laminated /
			Pages restaurées et/ou peiliculées
	Covers restored and/or laminated /		ages restaurces evou peniculaes
	Couverture restaurée et/ou pelliculée		Pages discoloured, stained or foxed /
			Pages décolorées, tachetées ou piquées
	Cover title missing / Le titre de couverture manque		ages decolorees, lachelees ou piquees
			Pages detached / Pages détachées
	Coloured maps / Cartes géographiques en couleur		rages verached / Pages verachees
			Showthrough / Transparence
	Coloured Ink (i.e. other than blue or black) /	Ľ	Showinough / Hanspatence
	Encre de couleur (i.e. autre que bleue ou noire)		Quality of print varies /
			Qualité Inégale de l'Impression
	Coloured plates and/or illustrations /		adame megale de l'impression
	Planches et/ou illustrations en couleur		Includes supplementary material /
			Comprend du matériel supplémentaire
	Bound with other material /		comprend du materier supplementaire
	Relié avec d'autres documents		Pages wholly or partially obscured by errata slips,
			tissues, etc., have been refilmed to ensure the best
	Oniy edition available /		possible image / Les pages totalement ou
	Seule édition disponible		partiellement obscurcles par un feuillet d'errata, une
			pelure, etc., ont été filmées à nouveau de façon a
.7	Tight binding may cause shadows or distortion along		obtenir la meilleure image possible.
<u> </u>	interior margin / La reliure serrée peut causer de		obtenin la memedre image possible.
	l'ombre ou de la distorsion le long de la marge		Opposing pages with varying colouration or
	intérieure.		discolourations are filmed twice to ensure the best
			possible image / Les pages s'opposant ayant des
	Blank leaves added during restorations may appear	•	colorations variables ou des décolorations sont
	within the text. Whenever possible, these have been		filmées deux fois afin d'obtenir la meilleure image
	omitted from filming / II se peut que certaines pages		possible.
	blanches ajoutées lors d'une restauration		
	apparaissent dans le texte, mais, lorsque cela était		
	possible, ces pages n'ont pas été filmées.		
	Additional comments /		
	Commentaires supplémentaires		

This item is filmed at the reduction ratio checked below / Ce document est filmé au taux de réduction indiqué ci-deasous.

495



The copy filmed here has been reproduced thanks to the generosity of:

University of Alberta Edmonton

The images sppearing here ere the best quality possible considering the condition and legibility of the or/ginal copy and in keeping with the filming contract specifications.

Original copies in printed peper covers are filmed beginning with the front cover and ending on the last page with a printed or Illustrated impression, or the back cover when eppropriate. All other original copies are filmed beginning on the first page with a printed or illustrated impression, and ending on the last page with a printed or Illustrated impression.

The last recorded frame on each microfiche shell contain the symbol → (meaning "CON-TINUED"), or the symbol ♥ (meaning "END"), whichever eppiles.

Maps, plates, charts, etc., may be filmed at different raduction retios. Those too ierga to be entirely included in one exposure are filmed beginning in the upper left hend corner, left to right and top to bottom, as many framas as required. Tha following diegrems illustrate the method: L'exemplaire flimé fut reproduit grâce à la généros!té de:


University of Alberta Edmonton

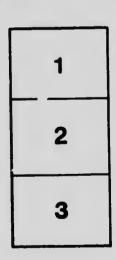
Las Images suivantes ont été reproduitas avac le plus grand soln, compte tanu de la condition et de la netteté de l'exemplaire filmé, et an conformité avec les conditions du contrat de filmage.

Les exempleires origineux dont la couverture en pepier est imprimée sont flimés en commençant par le premier plet et en terminent soit par le dernière page qui comporte une empreinte d'impression ou d'illustration, soit per le second piat, seion le ces. Tous les eutres exempleires origineux sont filmés en commençent per le premiàre page qui comporte une empreinte d'impression ou d'illustration et en terminant par la dernière page qui comporte une talle empreinte.

Un des symboles sulvants apparaître sur la dernière image de chaqua microficha, selon le cas: le symbole → signifia "A SUIVRE", ie symbole ♥ signifie "FIN".

Les cartes, pienches, tableeux, etc., peuvent être fiimés à des teux de réduction différents. Lorsque le document est trop grend pour être reproduit en un seul cilché, li est fiimé à partir da l'angla supériaur gaucha, de gau :he à droita, et de heut en bas, en prenant la nombre d'imeges nécessaire. Les diegrammes suivents illustrent la méthode.






1	2	3
4	5	6


MICROCOPY RESOLUTION TEST CHART

(ANSI and ISO TEST CHART No. 2)



APPLIED IMAGE Inc

1653 East Main Street Rochester, New York 14609 USA (716) 482 - 0300 - Phone (716) 288 - 5989 - Fax





77 85

- ECONOMIC NOTES ----

In November, 1918, the minoral industries in operation in the area covered by this map were the gold miss at Cardeva, the Belmast iron mine on an adjacent property, and the quarry of the Ontario Rock Company, on a spar of the Canadian Pacific Railway about three miles and of Hevelevic.

of the Canadian Pacific Railway about three miles and of Mavelash. It will be seen from the map that all the mining and quarrying operations are being carried on in connection with the intrusive recks, which have been elemeified providenally as of Kewsenswan age. The gold at Cordown occurs is quarts deposits in the gabbro-disbase, while the Bolmout ison deposit has been previdend by the intrusion of this reck into crystalline limentone and associated material. The Outario Rock Company is quarrying a baselite plane of the rech, commonly known as "trap." This rock is mearpe and as read material. It may be added that the quarry industry here has been developed directly as a result of the mapping of the area. The good-reads movement, especially in the visibile quarry sites. Several enquiries to be mode, at the Burean of Mone for mitable quarry sites. Several enquires were disouted to the Havelock locality, and work was family begun by the company mentifieed. Prove the map for will be ease that resk familier to that new being quarried outcrops over a large area. Inschamtible supplies of read materials are thus available. If the mapping of the area had not been undertakes, doubtees these rock outcrops would long have remained unknown and undeveloped.

It is to be hoped that the publication of the map will assist in the development of other industries in the area, and it is believed that it will be found of value to the residents, and associally to tourists who will come in increasing numbers to Belmont and Round lakes when their attractions are better known. The area is so accessible to the centres of populations of the Province, that it is likely to attract many visitors in the future

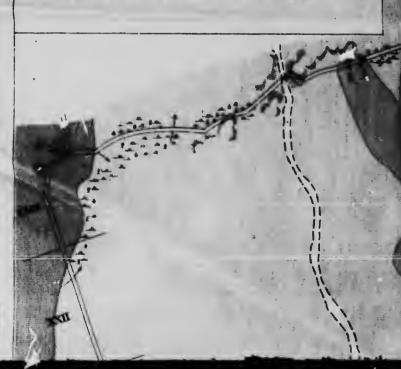
F	Rud
	Hill
P.O.	Post Office
609 '	Elevation above sea level in feet
100	Strike and Dip
-	Railway
	Swamp
	House

---- SOURCES OF INFORMATION -----

Geologically surveyed by Willet G. Miller and Cyril W. Knight in 1907-of

Topography by W. R. Rogers

Soundings in feet in north part of Belmont lake are from survey by Engineering Field Class of the School of Mining, Kingston, Ont., May, 1413



rowns

.t.

PETERBOROL

To acc

Hon W.H. Hearst, Minister

111 - St. Acg

X X

Revatio



1) IRida

OF ONTARIO

77 6-3'

LU CON. 2

Miner 1913 Provin al Geologist

jKilon, co

CON.

ne lovel.

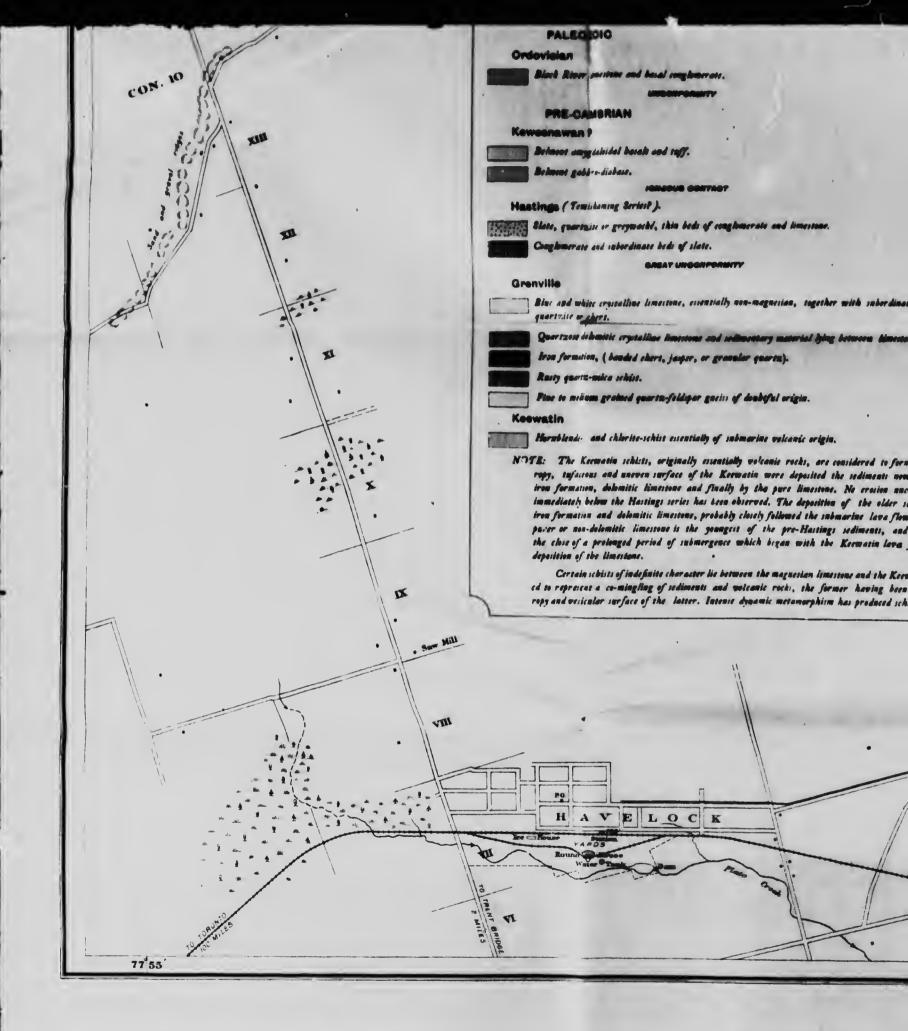












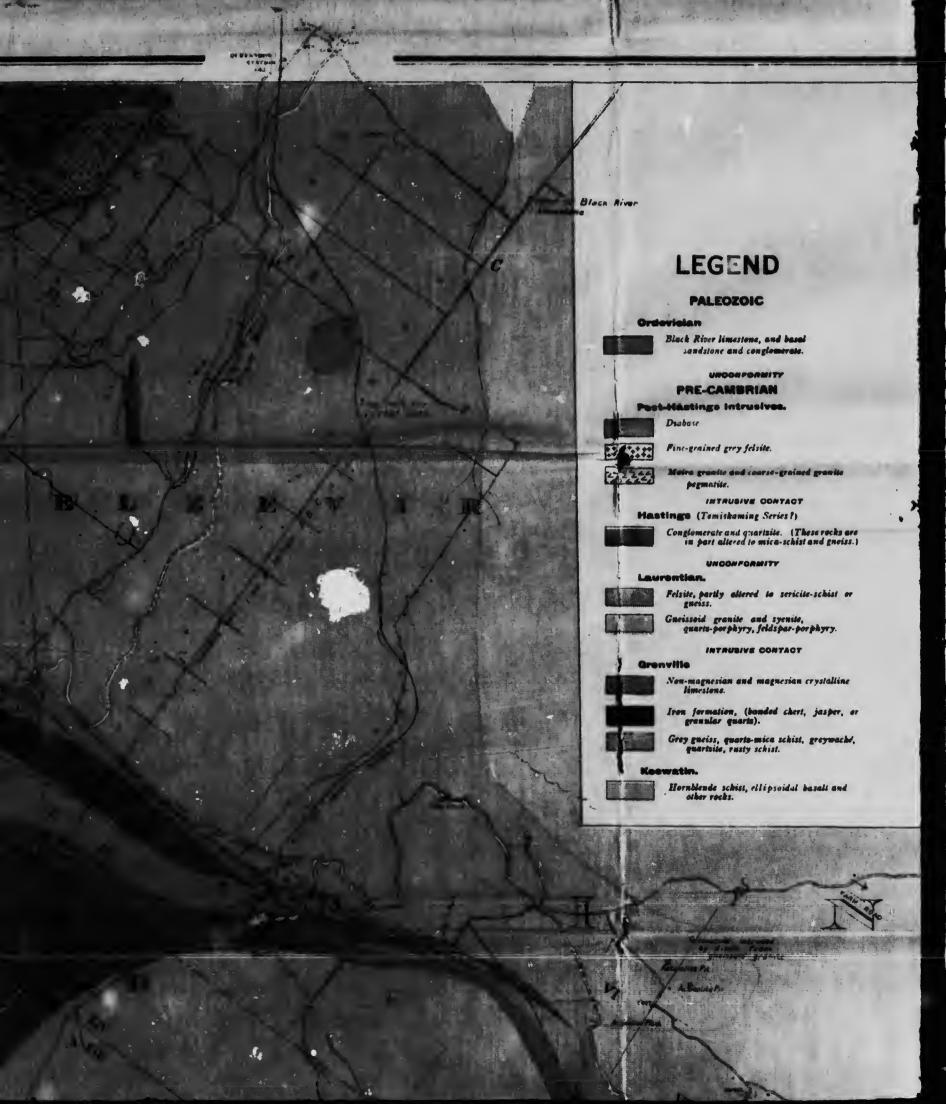














HASTINGS, ADDINGTON A BELT OF COUNTRY THIRTY MILES LO

SOURCES OF INFORMATION Goology by Willet G. Miller and Cyril W. Knight. Toparraphy by W. R. Rogers.

Christ

PROVINCE OF ONTAPIO

To arrangency Part II, Volume 22, Report of Bureau of Mines, 19 Hon. W. H. Heurst, Minister. Willet 's. Miller. Pro-

Scale: Mile = 1 Inch

ND

ne, and basal conglomerate.

onur y RIAN

lisite.

serve-grained grantes

CONTACT E Series ?)

artsile. (These rocks are mica-schist and gneiss.)

BHITY

ed to sericile-schust or

and syenite, , feldspær-porphyry.

CONTACT

magnesian crystalline

nded chert, jasper, or

mica schiil, greywachd, schiil.

lipsoidal basals and

法规制基督

anite

SIGNS

•	Eleum
-	Fidi.
e	Swamp.
51'	Elevation above son lovel.
-	Road.
-	Reilwey.
-	County boundaries.
	Township boundaries.
	Prospect pit.
•	Acrinalite puts (actinolite and ser pentinous or talcose minerals.
	Actsnotite hunds.

NOTE

The Kerwatin schists, originally essentially poleanic rocks, are considered to form the basement. On the ropy, tufaceous and uneven surface of the Kerwatin were deposited the sediments new represented by quartzite, greywacke, schist, iron formation and crystalline limestone. No crosion unconformity preceding that immediately below the Hastings series has been observed. The deposition of the older sediments, including the quartzite, greywacké and limestone, probably closely followed the submarine lava flows of the Kerwatin. AND FRONTENAC

Herts Art

Bedl: S.W. (sealor)

Minro, 1943. **Siller,** Provincial Geologiet.

h

3 Kilometres





ECONOMIC NOTES

3.74

The area contains a variety of minoral deposits and rocks of someonic importance, viz.:-iron pyrites, gold, mispickel, tale, crystalline limestone, actinuits and trap.

IDON PYRITES

South west of Quasanshare, in Mador to waship, the Canadian Suipher Ore Company are mining a body of iron pyrious which accurs may the contact of a band of runty schist and an intrusion of grey faints. The Company has recently built a oper line from the Bay of Quinte relivery to the property. Two other deposits of iron pyrises the Blaikley and the Palmer, occur short distances from here: they have been worked from time to time.

A property, commonly known as the Golden Flaces, which is isometed about a mile and a half merthant of Flinton in Raindar township, has been operated in the part for gold. The decome acture at the postact of complements and greateness schiet. The Ore Chimmy, which lies an under methant of the Golden Flaces, near the conthewast corner of Barris township, also accurs at the contact of theme two reches.

MISPICKEL

This mineral is found on the property of Mr. Joseph James, at the village of Actine-lite (formerly known as Bridgewater).

TALC A large body of talc is being worked on the outskirts of the village of Madac. It ecture is a dolomitic, crystalline limitatone. The greater part of the product gues to the talc mill at Madac where it is ground and shipped. Development work has also been done by another company on an adjoining property where a body of talc has recently been discovered.

ORYSTALAINE LINESTONE

Immease bodies of crystalline limestone are found in the area. A querry is be worked about a mile south of Actinolitie on the Bay of Quinte relivay. crushed rock is used for making artificial stone.

ACTINOLITE

There are extensive deposits of actisolite is the townships of Einsvir and Kaladar, which are at present lying idle. In past years this minoral has been ground and used for roofing purposes. Certain varieties appare to be suitable for decurative pur-poses. The minoral is often associated with calcite, tale and serpentine. The focations of these conventions are unover an elements.

TRAP

The grounstane methwase of Astinetter has in a few instances compad aretam-orphism. Thus there are certain restricted areas which appear to castain rack sain able for road material. Schistene varieties of this rock are not desirable for readmaking purposes

Toronto, 132 mis.

Koowatin.

-

west from

Camero and Ca

D

ALT THE T

anget 2

.

m

45 x

-

44*33

star. F

Bornhiends schist, ellipseidal basalt and other rocks.

6

cywachd, the Hasi


Mi and


the Hastings series has been absorved. The depasition of the older sediments, including the quartaite, greywache and limestone, probably closely followed the submarine law flows of the Koswatia.


> SECTION A.B.F. MONIZONTAL SCALE : ONE HALF MILE - I VERTIGAL SCALE : FIVE TIMES THE HOM

A SALAN











REPORT OF THE BUREAU OF MINES

191 M65

VOL. XXII., PART II.

The Pre-Cambrian Geology of Southeastern Ontario

BY

WILLET G. MILLER and CYRIL W. KNIGHT

With an Appendix on The Correlation of the Pre-Cambrian Rocks of University, Western Quebec and Southeastern Manitoba

PRINTED BY ORDER OF THE LEGISLATIVE ASSEMBLY OF ONTARIO



TORONTO: Printed and Published by L. K. CAMERON, Printer to the King's Most Excellent Majesty 1914 Printed by WILLIAM BRIGGS, 29-37 Richmond Street West, TORONTO.



CONTENTS

	PAUL	
INTRODUCTION	1	
SUMMARY OF CONCLEMENTS	1	
Age Classification of the Rocks of		
the Region	4	
Comparison with Northern and		
Northwestern Ontario	4	
Geological Literature on the Dis-		
	5	
trict	-	
Views lield in 1907 and Mariler	õ	
Conclusions of Adams in 1901	7	
international Committee's Conciu-		
sions, 1906	8	
Conclusions of Miller and Knight,		
1907	9	
More Recent Publications	9	
The Rocks of the District	11	
	14	
Topography	-	
Descriptions of the Areas	17	
The Belmont Lake Area	18	
Introduction	18	
Rocks of the Area	19	
The Keewatin complex	19	
The Grenville Series	20	
The Hastings (Temiskaming?)		
Series	26	
Conglomerate	28	
Quartzite, Greywacké and	28	1
Slate		
Limestone	31	
Post-Hastings intrusives	31	
Paleozoic System	33	1
Analysis of Paleozoic Lime-		
Ftone	34	
Relationships	4-37	
The Actinolite Cloyne Area	39	
Introduction	39	
Rocks of the Area	40	
The Keewatin Complex	40	
The Grenville Series	41	
The Laurentlan	45	
The Hastings Series	48	
The Hastings Series	48	
Post-Hastings Intrusives		
Relationships	60	
Conglomerate S. E. of Actino-		
llte-Cloyne Area	66	
Other conglomerate areas	57	
The Madoc Area	59	
Introduction	59	
The Pre-Cambrian Geology	69	
Unconformable Groups	61	
Autoclastic Origin of "Conglo-		
	61	
merate"		
Relation of Andenite to Limestone	61	
" Conglomerate "	61	
Comparison with Other Areas	62	
Rocks of the Area	62	
Thickness and Structure of Sedi-		
ments	71	
The Hazzard's Corners Area	3-76	
The Palmerston or Ompah Area	77	
The Grenville Series	77	
The Hastings Series	78	
The Laurentian and Grenville		
Serles.	80	
Granite and Pegmatite Intru-		
Granite and Pegmatite Intru- sives		
	. 83	
The Gilmour Area	83	
Introduction	-	
Rocks of the Area	83	
The Keewatin Series	84	
3-4		III

The Grenville Series	68
The Hastings Series	87
Post-Hastings Intrusives	87
Relationships	88
The Queensbory iron Pyrites De- posits and Economic Minerals	
posits and Economic Minerals	
and Rocks of other Areas	121
Introduction	89
fron Pyrites of the Queensboro	
Агеа	89
Rocks of the Area	90
The Keewatin Series	90
The Grenville Series	90
Post-II. stings Intrusives	93
Black River Limestone	94
Glacial and Recent	94
Goesan .	95
Iron Pyrites Deposits	95
Descriptions of Pyrites Properties.	
Canadian Sulphur Ore Company's	
Iron Pyrites Property	97
Diskely on Outopaboro Dyrites	~.
Biakely or Queensboro Pyrites Mine	100
Miller, Tree Destars Deposit	101
a ric I manife a sour a bereou a should be	Int
Genesis of the Iron Pyrites De-	
posits	102
Conclusion	103
Mispickel	105
Fluorite	105
Iron Ores.	106
The Belmont and Blairton Iron	
Mines	106
The Mines in the Vicinity of	
Madoc.	107
Gold Mines and Prospects	110
The Cordova Gold Mine	110
	110
The Deloro Mine	110
The Sophia (Diamond) Gold	
Mine	111
Golden Fleece	112
Other Gold Deposits	112
Taic	113
Actinolite	117
Road Material and Building Ste	117
	119
Lithographic Ston-	
Marble	120
APPENDIX-	
Correlation of the pre-Cambrian	
rocks of Ontagio western Quebec	

	stion of the pre-combination
rock	s of Ontario, western Quebec
and	southeast in Manitoba123-138
	lities
1.	North St re of Lake Huron;
	2. tobal, 3, Temagami; 4,
	Gow sanda: 5. Kirkland and
	Larc-r Lakes and Swastika;
	6, Porcupine; 7, Abitibi
	Lake; 8, Western Quebec; 9,
	Sudbury; 10, Michipicoten;
	1. Fnunder Bay; 12. Lake
	Niplgon; 13, Lakes Savant
	and Abram; 14, Steep Rock
	Lake 15. Ralny Lake; 16,
	South as Manitoba; 17,
	ant amin Lake; 18, Sutton
	H ikes; 19, Southeastern
	53
Index .	

166500

Illustrations

ILLUSTRATIONS

_

_

	PAGE
Sir William Edmond Logan, F.R.S	5
Alexander Murray, C.M.G.	5
Henry G. Vennor, F.G.S.	6
E. J. Chapman, Pb. D., LL.D	6
Fig. 1. Index map of part of southeastern Ontario	vl
Fig. 2. Econom Canadense Fig. 2c. Fragment of econon-like material from Big island, Belmont lake	2 13
Fig. 3. Contorted crystalline Mmestone of the Grenville series, Belmont lake	20
Fig. 4. Eosoon-like forms contained in crystailine limestone of Belmont lake	22
Fig. 5. Congiomerate of Hastings series, Belmont lake	23
Fig. 6. Quartzose, magneslan crystalline llmestone of the Grenville seriez. Big	
island, Belmont lake	28
Fig. 7. Iron formation (jaspilyte), Grenvlie series, Deer bay, Belmont iake	25
Fig. 8. Island 27, Beimont lake	27
Fig. 9. Part of Beimont iake, looking north towards Sidonia Island	27
Fig. 10. Hastings congiomerate, showing pebbies elongated by pressure, Sidonla	
island, Belmont lake Fig. 11. Pebbles of Grenville crystalline limestone in Hastings conglomerate,	29
Sidonia island, Belmont lake	29
Fig. 12. Greywacké, Hastings series, showing bedding, Beimont lake	30
Fig. 13. Amygdaloidal basalt, post-Hastings age, Belmont lake	31
Fig. 14. Bombs in ash beds, Belmont lake	32
Fig. 15. Greenstone of Keewatin series in which amygdules are still preserved,	
Beimont township	34
Fig. 16. Pebble of crystalline ilmestone, of Grenville series, in Hastings congiom-	
erate, Beimont iake	85
Fig. 17. Schriedous or ropy facies of post-Hastings basait, Beimont lake	36
Fig. 18. Keewatin greenstone hills with Laurentian in the distance, Actinolite Fig. 19. Channel of Skootamatta river, through crystalline dimestone at Actinolite	38 39
Fig. 20. Plilow iava of Keewatin age, township of Barrie	42
Fig. 21. Cross-section in Eizevir townsbip, Hastings county, showing relation	14
between the Keewatin and Grenville serles	45
Fig. 22. Syenite intruded by granite dikes from Laurentain granite-gneiss.	
Kaladar township	47
Fig. 23. Hastings conglomerate, Golden Fleece mine, Kaladar township	49
Fig. 24. Hastings conglomerate holding pebbles of crystalline limestone, Madoc	
township	53
Fig. 25. Part of Mazinaw lake, township of Barrie Fig. 26. International Geological Congress party at contact of ilmestone "con-	58
giomerate " and Madoc andesite, August, 1913	59
Fig. 27. Contact between Madoc andesite and limestone "conglomerate," Madoc	00
township	60
Fig. 28. Limestone "conglomerate," Madoc township	61
Fig. 29. Amygdaloldal facies of Madoc andesite, Madoc township	64
Fig. 30. Aggiomerate, Madoc village	66
Fig. 31. Bedding in pre-Cambrian sediments, Madoc village	68
Fig. 32. Contact between Madoc andesite and limestone "conglomerate," Madoc	
tcwnship	68 69
Fig. 34. International Geological Congress party near Bishop Corners, August, 1913	72
Fig. 35. Crystalilne imestone of Grenville series in foreground, Hastings con-	14
giomerate and quartzite in background, Hazzard's Corners, Madoc	
township	74
Fig. 36. Hastings congiomerate, holding bouider of crystalline limestone of Gren-	
ville series, Hazzard's Corners	75
Fig. 37. Hastings congiomerate, showing bedding planes, Hazzard's Corners	76
Fig. 38. Pebble elongated by pressure, Hastings conglomerate, Palmerston town-	-
ship, Frontenac county Fig. 39. Hastings conglomerate, Paimerston township, near the village of Ompah.	78
Fig. 35. Hastings congrometate, Faimerston township, hear the vinage of Ompan, Frontenac county	79
Fig. 40. Hastings congiomerate, showing squeezed pebbies, Palmerston township,	10
Frontenac county	81

-

*

No. 4

1913

Flg.	41. Crystaliine limestone, containing beds of quartzite or chert, Palmerston	PAGE
	township, Frontenac county	82
Fig.	42. Specimens of staurolite from Ciarendon township, Frontenac county	82
Fig	43. Brecciated "biue" limestone, township of Tudor, near Gilmour	86
Fig.	44. Pyrite schist, iron pyrites mine, Queensboro	92
Fig	45. Photomicrograph of feisite, Queensboro	93
Fig.	46. Gossan at pit No. 4, Canadian Sulphur Ore Co.	94
Fig.	47. General view of Canadlan Suphur Ore Company's property, Queensboro.	95
Fig	48. Part of underground workings, Canadian Sulphur Ore Company, Queenstord.	20
0.	boro	96
Fig.	49. Canadian Suiphur Or: Company's property, Queensboro	
Flg.	50. Pian of Canadian Suphur Ore Company's property, Queensboro	98
Flg.	51. Shaft No. 3, Canadian Sulphur Ore Company, Queensboro	99
Flg.	52. Queensboro (Blakely), iron pyrites mine	100
Fig.	53. Section through west end of pit No. 3, Canadlan Suiphur Ore Company's	100
B-	property, Queensboro	102
Fig.	54. Photomicrograph of quartzite of Grenville series, Canadian Sulphur	104
0 •	Ore Company's property	103
Fig.	54a. Cordova gold mine, Beimont township	104
Fig.	55. Sophla (Diamond) goid mine	111
Fig.	56. Henderson talc mine, Madoc	114
Fig.	57. Open plt, Henderson taic mine	116
Fig.	58. Plant and quarry of Ontario Rock Company	118
Flg.	59. Distribution of pre-Cambrian and Paleozoic rocks of Ontario	122
Fig.	60. Animikean, Temiskamian and Grenville sediments.	124
Fig.	61. Pre-Cambrian localities	126
Fig.	62. Sketch map, North Shore of Lake Huron.	128
Fig.	62a. Interbedded quartzite and slate of the Temiskaming series, North Dome	140
0.	mine, Porcupine	128
Fig.	63. Boulder of conglomerate of Temiskaming series in conglomerate of Cobalt	140
0.	series	129
Fig.	64. Geology of area north of Cobalt	130
Fig.	65. Sudbury-Cobalt-Porcupine region .	138
Fig.	66. Schlstose congiomerate of Temiskaming series, Lake Savant	136
Flg.	67. Trap of Keweenawan age, Sutton Mill lakes	
	the second and age, Sucton Mail Idaes	137

MAPS

Index map of part of southcastern Ontarlo. (Page vl.)

Map of part of the township of Belmont, Peterborough county; scale 1/4 mile to 1 inch. Belmont lake sheet, No. 22a.

Map showing geology on a belt of country, thirty miles long, in the counties of Hastings, Addington and Frontenac; scale ½ mile to 1 inch. Actinolite-Cloyne sheet. Map of the Madoc area, townships of Madoc and Huntingdon, Hastings county;

scale, 1,000 feet to 1 lnch, N. 22d. (To face page 59.)

Map of Hazzard's Corners area, township of Madoc, Hastings county; scale 1/4 mlie to 1 inch, No. 22c. (To face page 73.) Map of part of Palmerston township, Frontenac county; scale, ¼ mlie to 1 inch.

Ompah sheet, No. 220. (To face page 77.)

Map of the Gilmour area, townships of Limerick and Tudor, Hastings county; scale, 1/4 mlie to 1 lnch, No. 227. (To face page 83.)

Map of the Queensboro pyrite area, townships of Madoc and Elsevir, Hastings county; scale 800 feet to 1 inch, No. 22e. (To face page 89.) Map showing distribution of pre-Cambrian and Paleosoic rocks in the Province of

Ontario. (Page 122.)

Index map showing localities named in table of the pre-Cambrian rocks of Ontario, western Quebec and southeastern Manltoba. (Page 126.)

Sketch map, North Shore of Lake Huron. (Page 128.)

Geological map of area a few miles north of Cobalt, showing distribution of the Temiskaming, Cobalt and other series. (Page 130.)

Map of the Sudbury-Cobalt-Porcupine region. (Page 133.)

TABLE

Correlation of the pre-Cambrian rocks of Ontario, western Quebec and southeastern Manitoba. (To face page 126.)

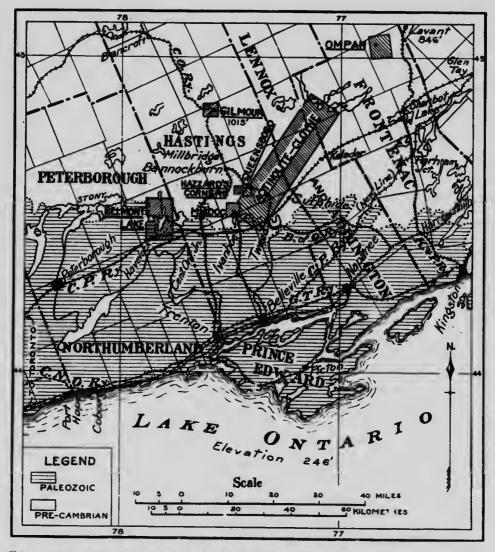


Fig. 1. Index map of part of southeastern Ontario, showing the Belmont Lake, Actinolite-Cloyne, Madoc, Hazzard's Corners, Palmerston or Ompah, Gilmour, and Queensboro areas.

x 1

THE PRE-CAMBRIAN GEOLOGY OF SOUTHEASTERN ONTARIO

By WILLET G. MILLER and CYRIL W. KNIGHT

INTRODUCTION

From time to time during the iast six or seven years, when opportunity offered, the authors have made a study of the pre-Cambrian rocks of part of southeastern Ontario. Owing to the necessity for field work in other sections of the Province, time has not permitted of the mapping and detailed examination of all of the district described in the following pages. Seven distinct areas were selected, along a strip of country sixty-five miles in length, which were considered to present the best conditions for the study of the characters and relations of the rocks. In other words, these may be called key areas for the district.

The areas iie in the counties of Peterborough, Hastings, Addington and Frontenac, within thirty or forty miles of the north shore of the east half of Lake Ontario. Their relative positions and their location are shown on the index map, Fig. 1. They have been mapped on scales varying from 800 feet to one-half mile to the inch. A geological map of each of the seven areas accompanies this report.*

The region, embracing the district under review with its continuation into the adjoining Province of Quebec, is classic ground to the student of pre-Cambrian geology. To its rocks was first applied the name Laurentian, which received world-wide recognition. The descriptions of the characters and relations of these rocks and of the Huronian, found farmer to the northwest beyond the region, made the work of the early Canadian geologists famous.

While the Laurentlan, as first defined, has been shorn of most of its members, not now including crystalline limestones and certain other rocks, and while there are some geologists who would even discard the term, it still has great significance in Canada. The name is retained for the oldest granites and granite gneisses which occupy vast areas in this country.

Within this region was also found, at several somewhat widely separated localities, the Eozoon Canadense, Fig. 2, which appealed strongly to the imaginations of geologists and blologists of a past age and led to many animated discussions and a few acrimonious controversies.

In addition to being of such interest from the standpoint of pure science, the rocks of the district are of economic importance. Many mineral deposits, and structural and decorati... materials, are found in association with them. Ores, or metallic minerals, that have been or are being mined, include those of gold, lead, zinc, iron, copper, arsenic and sulphur. Within the areas mapped, or at no great distance from them, have also been produced taic, mica, feldspar, corundum, sodalite, graphite and actinolite. Beautiful marble is quarried, and trap, the best of road materials, is being shipped from the dis-

• Maps Nos. 22a, b, c, d, e, f, o. Most of the maps contain notes giving summaries of the geology of the areas. They were distributed during the meeting of the Int. Geological Congress in Toronto, in August, 1913. 2

trict. Lying so near the more populous parts of the Province, and containing such mineral resources, in addition to prosperous farms in certain iocalities, and possessing attractions for the fisherman, the hunter and the summer tourist, the district will receive more attention in the future than it has in the past. It is, therefore, believed that the maps and the report will be of service and will tend to make the resources and the attractions of the district better known.

While we believe that the descriptions, on following pages, of the relations of the rocks give a fairly complete geological history of the region, in so far as it can be determined from the exposures, we have not been able to decide on the age of rocks in certain outcrops. Difficulties are due chiefly to the severe dynamic metamorphism to which the region has been subjected and to the fact that much of the surface is covered with giacial and recent deposits. Further reference will be made in the descriptions of the various areas to the doubtful interpretation of certain evidence.

Of the maps published with this report, we may be permitted to say, in the words of Van Hise and Leith "... A geologic map represents an approximation to the



Fig. 2-Eozoon Canadense.

Weathered surface of specimen, natural size, (Geology of Canada, 1868, page 49). The layers are composed of pyroxene, while the interstices are filled with calcite. The material is not now considered to be of organic origin. The eozoon-like structures found in some of the areas described on following pages consist of quartz, in place of pyroxene, and calcite or dolomite

truth, iimlted in its accuracy and adequacy by the general stage of advancement of the science, and perhaps failing short of this iimit if the map maker does not fairly represent that advance. The maps published with this monograph are closer approximations to the truth than the maps previously published. These maps in turn will be superseded by better approximations as facts accumulate and geologic knowledge advances. It is hoped that the user of these maps will measure them by their advance over pre-existing maps rather than by the distance they fall short of the ideally perfect map."^(*)

We desire to express thanks and high appreciation to Mr. W. R. Rogers, topographer of the Bureau of Mines, for the kindly interest he has taken and the valuable work he has done in connection with the preparation of the maps. He has also written a general description of the topography of the region.

To Messrs. A. G. Burrows, N. L. Turner and W. K. McNeill, we are under obligation for most of the analyses of rocks that are to be found in the report.

We are also indebted to Mr. P. E. Hopkins who spent a few weeks in the area during the autumns of 1911 and 1912. His paper on the pyrite mines near Queensboro accompanies this report.

• U. S. Geol. Surv. Monograph LII, The Geology of the Lake Superior Region.

SUMMARY OF CONCLUSIONS

The chief results of our work are the following:

(1) It has been proved that rocks of Keewatin age, similar in character to those of northern Ontario and the Lake Superior region, occur in iarge volume in southeastern Ontario. Heretofore it has been heid by certain writers that Keewatin rocks do not occur here and that no basement for the Grenville sediments was to be found in this part of the Province. In some areas, rocks that in the past were called amphibolites, and were considered to be in whole or in part of sedimentary origin, are found to be more or less highly metamorphosed Keewatin iavas.

(2) The Grenviiie sediments have been classified and their relations determined. These sediments were deposited on the surf \exists of the Keewatin iavas, and consist, normaily, at the base of greywacké or quartzite, fine in grain, rusty schist (clay rock), and iron formation (banded chert or jaspilyte); the last-named rock had not previously been recognized in southeastern Ontario, Fig. 7. Although at times the sediments may be more or less mixed or interbedded, above those mentioned come crystalline limestone that is essentially magnesian, and finally crystalline limestone that is essentially nonmagnesian. No unconformity has been observed within the Grenville.

While it seems likely that erosion of part of the surface of the Keewatin preceded or accompanied the deposition of the Grenville sediments, an unconformity has not been proved to exist between the latter and the Keewatin lavas.

It is also not unitkely that sedimentation and the outpouring of iava took place partly contemporaneously. Sediment, especially the finer fragmental material, from submarine lavas is difficult to distinguish, under conditions in which the Grenville rocks are now found, from iand-derived sediment. It is believed by most authorities that clays and certain other materials in the deeper parts of the ocean are formed, by decomposition in sea water, from fragments of submarine lavas and from other inorganic material transported from a distance. If such sediments were submitted to the extreme metamorphism that the Grenville rocks have undergone, they would, in all probability, be indistinguishable from ordinary land-derived material.

(3) Granites of two ages have been recognized. The older of the two (Laurentian) which is gneissoid in character, intrudes both the Keewatin and the Grenville, but is older than certain pre-Cambrian conglomerates and other sediments of the region. The younger granite intrudes all the sediments. Granites of both ages are extensively developed, and, heretofore, they have not been differentiated as regards their age.

(4) Congiomerates and other pre-Cambrian fragmental sediments of the region were at one time grouped with the less highly metamorphosed, or blue, crystalline limestones, and the name Hastings was applied to them. We place most of the blue limestones in the Grenville and restrict the name Hastings to the conglomerates, with some limestones, and other sediments that we have proved to be post-Laurentian in age. The Hastings rocks, as here defined, have been found at various places across a strip of country sixtyfive miles in length, from the township of Beimont in Peterborough county on the southwest to the township of Paimerston in Frontenac county on the northeast. On following pages reference is made to the views that have been heid concerning the Hastings and Grenville series.

(5) Intrusives, later in age than the Hastings sediments, are represented by gabbro with extrusive facies (basait and tuff), and granite.

(6) The crystalline imestones and other Grenville sediments in southeastern Ontario constitute a series of great thickness, and are found to be of pre-Laurentian age. The great volume of the sediments older than the Laurentian appears not to justify the separation of the Laurentian and earlier rocks from those of later pre-Cambrian age. In other words, a dual subdivision of the pre-Cambrian into an upper characteristically sedimentary group above the Laurentian and a lower igneous complex, including the Grenville, is not logical. Hence the writers do not make use of the terms Algonkian and Archean, or Proterozoic and Archeozoic, employed by many authors.

1913

AGE CLASSIFICATION OF THE ROCKS OF THE REGION

The following table gives the classification of the rocks, according to their age relations, employed in this report and on the accompanying maps:---

Pielstocene

GLACIAL AND RECENT

Bouider ciay, sand and gravei.

Granite, gabbro, diabase, basait.

Paleozoic **ORDOVICIAN**

Biac' River limestone and basai sandstone.

(Great unconformity)

Pre-Cambrian

POST-HASTINGS INTRUSIVES

(Intrusive contact)

HASTINGS (TEMISKAMING?) SERIES Congiomerate, greywacké, quartzite, siate, thin

beds of crystalline limestone, and the metamorphosed equivalents of these rocks.

(Unconformity)

LAURENTIAN

Gneissold granite and syenite.

(Intrusive contact)

ORENVILLE SERIES

Crystalline limestone, iron formation, slate, quartzite, greywacké, iargely altered to various schists and gneisses.

KEEWATIN COMPLEX

Green schists, pillow iavas, basic gneiss and other rocks.


COMPARISON WITH NORTHERN AND NORTHEASTERN ONTARIO

From the preceding table it will be seen that the geology of southeastern Ontario is much like that of the northeastern part of the Province, e.g., Cobait and surrounding region, distant two hundred miles or more. The Keewatin is present in large volume in both regions, but the Grenville sediments have a much greater thickness in the southeastern than in the northeastern region, owing to greater erosion in the latter. The Laurentian in one region possesses similar features to those of the other. The Hastings series in character and relations appears to be comparable to the Temiskaming series of the region surrounding Cobalt. The later granite, Moira, resembles in character and relations the Lorrain granite of Cobalt. The post-Hastings basic intrusives, marked on the maps as being doubtfully of Keweenawan age, are more altered or decomposed than the Nipissing diabase of Cobait, and may be of about the same age as the iamprophyre dikes of Cobalt and the pillow lavas, post-Sudbury series, of Sudbury. Fragmental rocks, comparable in age with the rocks to which the name Cobalt is applied, have not been recognized in the southeastern region.

The two regions are separated by a territory which is underlain chiefly by granite and granite gneiss, and in which pre-Cambrian sediments later in age than the Grenville series are not known to occur.

Following the nomenciature usually employed in the description of fragmental rocks next younger than the Laurentian, both the Hastings and Temiskaming series might be called, provisionally, Lower Huronian.

In the appendix to this report is given a comparative table of the age relations of the pre-Cambrian rocks of all the areas in Ontario that have been mapped systematically.






E. Logan

(1798-1875).

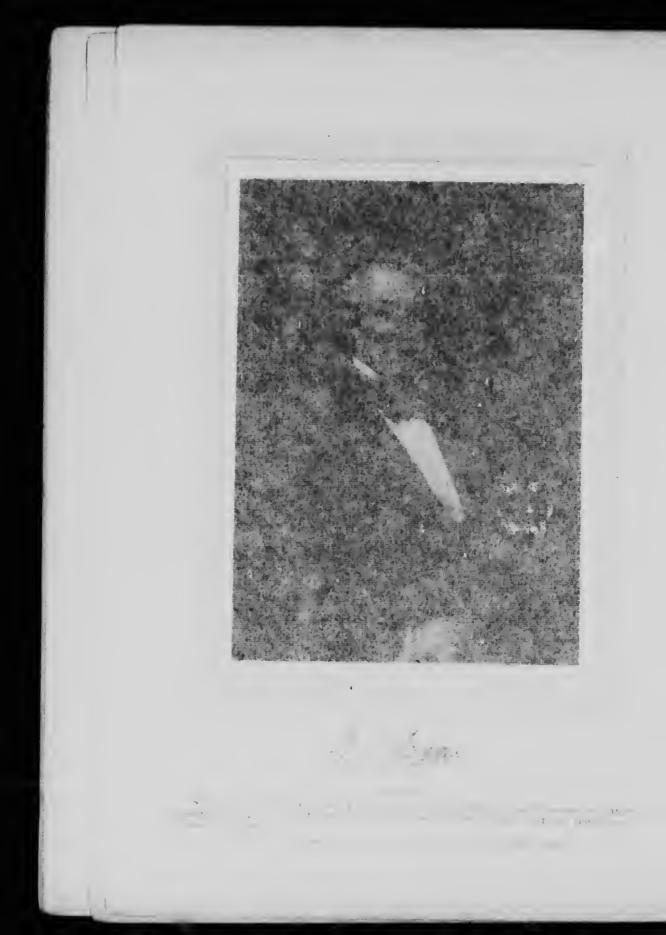
Sir William Edmond Logan, F.R.S., Provincial Geologist of the Province of Canada (Ontarlo and Quebec), 1843-1867, Director of the Geological Survey of the Dominion of Canada, 1867-1869.

(From the painting in the Canadian Institute, Toronto, by Berthou, 1856.)

entrate and taken an entrate a



nada on of



GEOLOGICAL LITERATURE ON TH. UNSTRICT

As the table on a preceding page shows, the rocks of the district, exclusive of the Pleistocene, fail naturally into two groups: the Paleosoic and pre-Cambrian. While notes on the former group are given in the description of the various areas, no detailed study has been made of it by the authors. This report, therefore, deals essentially with the pre-Cambrian rocks. From the time the rocks were first studied in southeastern Ontario and adjacent areas, in the fifth decade of the last century, until its last decade, the name Laurentian was applied to all of them. They included granites and granite gnelsees, crystalline limestones and other rocks, together with what was called the Upper Laurentian or Norian. Papers by Logan, Murray and other authors of the earlier period, and those by Vennor, Selwyn, Adams, Barlow, and Ells during the last quarter of the century, and more recently, show the views that have been held, and the discussions that have taken place concerning the so-called Laurentian of this region.



Alexander Murray, C.M.G. (1810-1884).

Mr. Murray was Assistant Provincial Geologist of Canada (Ontario and Quebec) from 1843 to 1864, and Director of the Geologicai Survey of Newfoundland from 1864 to 1883. He was Sir William Logan's co-worker in the Canadian pre-Cambrian. The picture is from a photograph taken in 1865.

On following pages, extracts from papers and reports give the opinions of various authors in the past concerning the character and relations of the rocks of the district.

All the literature on the district up to 1908 has been summarized by Van Hise and Leith.•

Views Held in 1897 and Earlier

In 1897, the late Dr. Geo. M. Dawson, then Director of the Geological Survey of Canada, gave an excellent summary of the literature, and of the opinions then held, of the nature and relations of the more ancient rocks of North America.[†]. The following quotations are taken from Dr. Dawson's address:—

"It was along the Ottawa valley, in 1845, that the rocks subsequently classed under

• Pre-Cambrian Geology of North America, U. S. G. S. Bulletin, No. 360, pp. 448-483. † Presidential Address, Section C, Brit. Ass. Ad. Science, 1897. the Laurentian and Huronian systems were first examined in some detail.⁶ In that year Logan met with and accurately described, severally, rocks which we now refer to (1) The Fundamental Gneiss; (2) The Grenville Series; and (3) The Huronian. He speaks of the rocks of the first class as being in the main syenitic gneisses 'of a highly crystalline quality, belonging to the order which, in the nomenciature of Lyell, is called metamorphic instead of primary, as possessing an aspect inducing a theoretic belief that they may be accent sedimentary formations in an altered condition.' In what we now call the Grenville Series, he describes the association of crystalline limestones and interbedded gneisses, adding that it appeared to be expedient to consider this mass as a relatione were at that time left undetermined, although it is observed that its beds hold pebbles of the underlying rocks, here the Fundamental Gneiss.



Henry G. Vennor, F.G.S. (1840-1884).

Mr. Vennor was a member of the staff of the Geological Survey of the Province of Canada (Ontario and Quebec) from 1860 to 1867, and of that of the Dominion of Canada from 1867 to 1881. Thy most of his work was in connection with the pre-Cambrian rocks of southeastern Ontarle and the adjacent part of Quebec. The picture is from a photograph taken about 1876.

"In the Report for 1852-53 (published 1854), the name Laurentian was adopted for what had been previously designated merely as the 'metamorphic series.' and in the geological sketch printed in Paris in connection with the Exhibition of 1855 (which follows next in order of publication), this system is stated to consist almost exclusively of much altered and disturbed sedimentary beds. It is also, however, made to include some recognized intrusives, such as granite and sysnites, forming parts of the mass, as well as the Labradorite rocks, which were afterwards for a time named Upper Laurentian. and to which further allusion will be made in the sequel.

* The Hurontan rocks were found on Lake Temiskaming, an expansion of the upper part of the Ottawa river, in northeastern Ontario. This lake is beyond the region under review in the present report. M. & K.


No. 4



N. 1

. t.





(From a photograph taken about 1891.)



The Pre-Cambrian Geology of Southeastern Ontario

7

"In the summary volume of 1863 the existence of an Upper Laurentian, Lahradorian or Norian Series was first tentatively indicated in a supplementary chapter. It is unnecessary to follow here the history of the rocks so classed, for the supposed series has not stood the test of later discussion and research, due chiefly to Selwyn and Adams. The apparently stratified rocks often included in it are now understood to be foliated eruptives. The recognition achieved by this and by other more or less hypothetical series about this time may be traced to the brilliant chemico-geological theories advanced by Hunt, previous to the general acceptance of modern petrographical methods.

"In a similar manner, and very justly so, Logan, as a field geologist, was infinenced hy the views held by Lyeii in the early editions of his 'Principles' to accept without reservation the foliation of crystalline rocks as indicative of original bedding.

"No reference has so far been made to the development of Archman [pre-Cambrian] rocks, known as the 'Hastings Series.' The rocks thus named occupy considerable tracks to the south of the Ottawa River, west of the City of Ottawa. They were originally classed by Logan and Murray with the Grenville Series of the Laurentian, although Murray soon after insisted on their peculiar features, and they came to be recognised by the above geographical name during subsequent discussions as to their systematic position, by the authors above referred to, and hy Hunt, Vennor, and Macfarlane. These rocks are particularly alluded to now, because later work seems to show that both the Grenville Series and the Huronian are represented in the district—in so far, at least, as ithological characters may be depended on. They include a preponderance of thinly bedded limestones and doionites, finer in grain and usually less altered than those of the typical Grenville Series, associated with conglomerates, breccias and slates still retaining complete evidence of their clastic origin.

"Reverting to the original classification of the Archman [pre-Cambrian] of the Canadian Snrvey, as developed in the field by Logan and his assistants, we may now enquire—In how far does this agree with the results of inter work above outlined? In the main, this classification still stands substantially unaltered, as the result of all honest work carefully and skillfully executed must. The nomenclature adopted is still applicable, although some of our conceptions in regard to the rocks included under it have necessarily undergone more or iess change.

"The Laurentian is still appropriately made to include both the Fundamental Gnetas and the Grenville Series; although at first both were supposed to represent 'metamorphic' rocks, it was even then admitted (1855) that these embraced some plutonic masses practically inseparable from them. Later investigations have increased the importance of such plutonic constituents, while at the same time demonstrating the originally supposed sedimentary origin of the characteristic elements of the Grenville Series; but the admission of so large a pintonic factor necessarily invalidates in great measure the estimates of thickness based upon the older reasoning, under which any parallelism of structure was accepted as evidence of original bedding.

"The subsequently ontlined Lahradorian [Norian or Upper Laurentian] has been eliminated as a member of the time-series, and the rocks of the so-called 'Hastings Group' remain yet in a doubtful position, but with the promise that they may afford a clue to the true relations of the Grenville Series of the eastern and the Huronian of the western province of the Protaxis."

Conclusions of Adams in 1901

For several years Measures. F. D. Adams and A. E. Bariow were engaged in mapping and working out the geological structures of the Halihurton and Bancroft areas, which include about 4,200 square miles. The work having been completed in 1901, the results were summarized by Dr. Adams in the following words:— \uparrow

"With the completion of this work it may be appropriate to state very hriefly what has been accomplished.

"The survey has shown that the northern half of the area mapped consists almost exclusively of granite-gneisses of igneous origin which would in all probability have been classed by Logan as Fundamental gneiss. The southern half of the area, on the other hand, consists chiefly of a series of very ancient sedimentary rocks, iargely iimestones, which rests upon the gneissic series, but which has been invaded and altered by it. Large areas of the sedimentary series have been so shattered and penetrated by the granitegneiss that a sort of breecia on an enormous scale has resulted. Great bathylites of the granitic rock arch up and hreak through the sedimentary series eisewhere, the latter being wrapped around the bathylites in great sweeping curves.

• In the Geol. Sur. Report for 1877-78, p. 10A, the conclusions concerning the relations of the Hastings and Grenville series are summarised by Dr. A. R. C. Selwyn. † Geol. Sur., Canada, Vol. XIV, 1901, pp. 148-149A.

1913

"The same bathylite structure is observable in the northern gneisses also, and can be traced by the curving strikes of the foliation of the gneiss, but here the limestones hav been swept away by erosion.

"In the south-eastern portion of the area the limestones are found in a comparativel unaitered condition and are associated with great volumes of amphibolite and other foliated rocks, as well as with occasional bands of conglomerates—some of which, a ieast, have been shown hy Dr. Barlow to be of autociastic origin. The amphibolites ar in part altered volcanic tufas."

International Committee's Conclusions, 1906

In 1906 an international committee, consisting of Canadian and United States geolog ists, representing the federal surveys of the two countries, was appointed to consider the "Correlation of the pre-Cambrian Rocks of the Adirondack Mountains, the 'Origina Laurentian Area' of Canada, and Eastern Ontario." The following extracts, from the report made by the committee, show the conclusions to which it came.*

"The committee considers that over the whole area covered by their investigationsnamely, the Adirondack Mountains, that portion of Eastern Ontario which they examined the 'original Laurentian area 'In the province of Ouebec and the which they examined

the 'original Laurentian area' in the province of Quebec and its continuation to the easi as far as the river St. Maurice—the pre-Cambrian sedimentary development is repreacter throughout the whole region. "The only locality interview."

"The only locality where the possible (Coleman would say probable) existence of s second unconformable sedimentary series was suggested by the facts observed, was that on the Queenshoro road, east of Madoc, Ontario. It is, however, still a matter of uncertainty as to whether the congiomerate here developed marks the base of an overlying. "Infolded, unconformable series or not."

"In Logan's original classification of the Laurentian this term—spart from the Upper Laurentian which was proved to be composed essentially of anorthosite intrusions —included two series differing in character, namely, the Lower Orthociase (Fundamental) Gnelss and the Grenville series. Now that investigations have shown that these two series differ in origin, one being essentially a great development of very ancient sediments, comes necessary to separate these two developments in drawing up a scheme of classification.

"As the great intrusions of gneissic granite, forming what has been termed the 'fundamental gneiss' have an enormously greater areal development than the overlying sedimentary series, constituting, as they do, a very large part of the whole northern protaxls, the committee recommend that the term 'Laurentian' be restricted to this great development of igneous gnelsses. The nomenclature suggested for the pre-Camhrian rocks of this eastern region will thus conform, so far as the use of this term is involved, with that suggested by the Special Committee for the Lake Superior region.

"For the overlying sedimentary series the committee recommend the adoption of the name 'Grenville series,' as it is the name originally given by Logan to the series as typically developed about the township of Grenville in the 'original Laurentian area' on the north shore of the Ottawa river, in the province of Quebec, between the cities of Montreal and Ottawa. The term 'Hastings series' in the opinion of the committee should be abandoned as a serial name, seeing that the development to which this name was applied by Logan is merely the Grenville series in a less altered form, as Logan in giving the name had conjectured was probably the case. The committee, however, think that less highly altered phase of the Grenville series, which may thus be referred to as the 'Hastings phase' of the Grenville series.

"In Canada this Grenville series everywhere on going north is invaded by and frays away into the great Laurentian hathyliths, while in the Adirondacks it is cut to pieces by the great intrusions of that area which, when worked out in detail, may prove also to have a more or less similar bathylithic form.

"The following succession in this region is therefore recognized and adopted by the committee:

"CAMBRIAN— Potsdam sandstones, ctc. (Unconformity) "PRE-CAMBRIAN— Grenville series (Intrusive contact) Laurentian.

"The committee consider that it is inadvisable in the present state of our knowledge to attempt any correlation of the Grenville series with the Huronian or Keewatin, so

• Journal of Geology, April-May, 1907, pp. 191-217.

1913

stones have

and other which, at ibolites are

ates geologto consider e 'Original b, from the

examined, to the east t is reprehical char-

stence of a , was that tter of unoverlying,

from the intrusions damental) these two sediments, tem, it beof classi-

ermed the overiging northern ed to this pre-Camis term is region. loption of series as area' on cities of tee should name was in giving hink that gnate the to as the

and frays to pieces prove aiso

ed by the

nowiedge watin, so extensively developed in the region of the great lakes. The Grenville series has not as yet been found in contact with either of these, and until this has been done and the relation of the several series have been carefully studied, their relative stratigraphical position must remain a mere matter of conjecture."*

Conclusions of Miller and Knight, 1907

In 1907, the authors prepared a brief paper on the district under review.[†] In that paper, conclusions given as to the age relations of the rocks were practically the same as those in the present report. It was shown that the Grenville series had a basement, Keewatin rocks having been found to occur in the district. The iron formation, which was discovered in that year, was placed with the Grenville sediments. Conglomerate and other rocks were definitely separated from those sediments, the name Hastings being retained for them.

Since the paper was written, a larger territory has been examined and a more complete knowledge of the character of the Grenville sediments, and their relations one to another, has been obtained. The age relations of the various intrusives have been determined, and the discovery of numerous erosive contacts between Hastings conglomerate on the one hand, and granite-gneiss, Keewatin rocks and various members of the Grenville series on the other, has enabled a more complete geological history to be written.

More Recent Publications

While the papers and reports issued within the last six years add nothing to our knowledge of the age relations of the rocks, during this period, one of the most important and detailed reports has been published that has yet been written on the pre-Cambrian of any Canadian area.[‡] The authors are F. D. Adams and A. E. Barlow, and the

* Notes by M. & K.—The following notes and extracts show that the conglomerates and their limestone pebbles were known to early workers in the field. The stratigraphical relations of the conglomerates were, however, left in doubt, as they were by the International Committee report, quoted above.

In the Report of the Geological Survey of Canada for 1852-53, Murray described the conglomerate on the Queensboro road and the limestone pebbles that are to be found in it. He also mentions the occurrence of conglomerate near the village of Madoc and at Belmont lake.

lake. Macfarlane, in the Report for 1863-66, page 93, said: "Conglomerates, consisting of pebbles, generally of quartisite, in a schistose matrix, and lithologically not unlike some of the Huronian rocks, are frequently met with in Madoc." In a footnote to this statement, Logan does not agree with Macfarlane's suggestion that the rocks are Huronian. He says "The rocks of Marmora, Madoc, and other townships in Hastings, have provisionally been classed with the Laurentian series, with which they appear: to be conformable, and in common with which they hold *Eozoon Canadcase*, in which, however, the canals and interspaces of the fossil are filled with carbonate of time instead of any of the silicates filling them in other parts. These Hastings rocks may be a higher portion of the Lower Laurentian series than we have met with elsewhere. It is not to be inferred from the presence in them of a schistose conglomerate that therefore they are Huronian. As shown in the Geology of Canada, p. 31, conglomerates occur in the Laurentian, as well as in the Huronian series." The conglomerates and their timestone pebbles are also described by Wr. H. G. Vennor

The conglomerates and their limestone pebbles are also described by Mr. H. G. Vennor in the Report for 1866-69, pp. 143-171. In the Report for 1869-70, the same author regards the conglomerates as probably of Huronian age.

the conglomerates as probably of Huronian age. From 1866, for about twelve years, Mr. H. G. Vennor was engaged in studying the Laurentian system, which then included the Grenville and Hastings series, in southeastern Ontario and the adjacent part of Quebec. His conclusions, after these years of study, are given by Dr. A. R. C. Selwyn, at that time Director of the Geological Survey. In the Report for 1877-78, p. 10A, Dr. Selwyn said: "Since 1866, Mr. H. G. Vennor, of the Geological Corps, has been occupied in a careful examination of the stratigraphical relations of the Laurentian rocks. . . . Thus, at the commencement of Mr. Vennor's investigation in 1866, it was supposed that the limestones and calcareous schists of Tudor and Hastings holding cosoos togetier with certain associated dioritic, felsitic, micaceous, slaty and conglomerate rocks, and they were accordingly designated in the report published in 1870, the Hastings arties, and it was further supposed, from its apparent stratigraphical position and from certain lithological resemblances, that it might be of Huronian age. The gradual progress of the work, however, from west to east, has now. I think, conclusively demonstrated that the Hastings group, together with the somewhat more crystalline limestone and gneiss groups above referred to. [i.e., Grenville serles], form one great conformalle series."

From this quotation it will be seen that the conclusions arrived at by Selwyn and Vennor on the work between 1866 and 1878, and the conclusions of the International Committee in 1906, on the work done after 1892, are the same, vis.: that the Hastings and Grenville form one conformable series.

† Ontario Bureau of Mines, Vol. XVI., Part I, pp. 221-223.

t Geological Survey of Canada, Memoir No. 6, 1910. Geology of the Hailburton and Bancroft areas, by Frank D. Adams and Alfred E. Barlow. report describes the geology of the Haliburton and Bancroft areas, which lie to the nor and northwest, almost beyond the limits of the district we have examined. The field work on which the report is based was done chiefly between the years 1892 and 1902.

The authors say, pp. 49-51:

"The geological history of the area may be briefly summed up as follows:-

"The district was, in pre-Cambrian times, covered hy a sea, in which there w deposited an immense series of sediments aggregating many thousand feet in thickness The thickness of the series shows that the period of deposition was a long of and the prevailing calcareous character of the sediments shows that it was probably marine origin. That there was iand, however, in the vicinity, is shown by the fact th It was deposited at a time of violent voicanic activity, for there is reason to belie that a large part of the great volume of amphibolite interstratified with the norm sedimentary material represents voicanic ashes and other clastic material of voican origin, which was, from time to time, thrown out into the sea in which normal sec mentation was going forward. There are also flows of porphyritic lava, and bosses plutonic rocks, probably representing the deeper parts of volcanic centres.

"Concerning the nature of the basement upon which this immense accumulation of sedimentary material was laid down we have no certain knowledge, for no part of can be recognized at the present time as the original floor.

"This great series was then folded in a general direction, N. 30° E., and probabi contemporaneously with the folding, was invaded by an enormous body of granite This granite slowiy rose in the form of great batholiths, into the overlying series, di integrating it and becoming filled with countless fragments of the invaded rock. the case of the limestones this granite not only disrupted them, hut changed them int amphibolite. The amphibolite produced in this way, as well as that referred to above as occurring interstratified with the limestones, and of different origin, was, in man places, dissolved hy, or incorporated into, the substance of the granite, taking the form of basic streaks or schileren.

"While in the southeast corner of the area the sedimentary cover is thick, an almost continuous, on going toward the northwest it becomes, as the result of mor intense erosion, progressively thinner, while the volume of granite breaking up throug it gradually becomes greater until the northern limit of the Bancroft sheet is reached where the sedimentary series is fretted away, and is represented only hy occasions shreds and patches of amphibolite scattered through the batholiths of gnelss, an arranged in lines conforming to the strike of the foliation of the latter. The erosion to the north has thus cut down into and laid bare a deeper part of the section, wher all the rocks, both invaded and invading, everywhere show indisputable evidence of great movement while in a soft or plastic condition.

"Here are displayed the roots of the mountains. From what has been said it will be seen that there are presented in this great area precisely the same phenomena a those seen elsewhere in North America, and the evidence available seems to indicate that this statement may be extended to all parts of the world. Where the oldest strati fied, or stratiform formations are exposed, these rest upon great bodies of granite usually gneissic in structure, which penetrate them in great batholithic masses the contact being an intrusive one. Thus the Keewatin, which in the region o the Great Lakes, on the border of the Canadian shield, is the oldest series, and which, although containing a large amount of volcanic material, abounds also in ordinary sedimentary deposits in many districts, rests upon granite which is intruded through it. Farther to the east, all along the border of the same shield or protaxis in Ontario and Quebec, as well as in the Adirondack mountains, the Grenville, which forms the base of the sedimentary series, shows precisely the same relations."

*Note by M. & K.—The intrusive character of granite in other parts of southeastern Ontario, has been referred to by various writers. For instance, in speaking of part of the Madoc-Marmora area, Coste says: "Fiftee large igneous masses and numerous smaller ones Madoc-Marmora area, Coste says: "Fiftee large igneous masses and numerous smaller ones are to be found there in an area of 500 square miles. They have cut the Archiean or primitive rocks to pleces and have completely metamorphosed large areas of the rocks of that system, so much so, that I estimate these metamorphosed rocks (principally metamorphosed by injection) and the igneous masses to occupy about half the area of the Archiean of that part of the Country." Report Geol. Surv., Can., 1886, p. 20A.

No.

1913

to the north d. The fleld nd 1902.

Ws:-

h there was in thickness. a long one. probably of the fact that nto this sea. n to believe the normal of voicanic normal sedind bosses of

coumplation o part of it

nd probably of granite." series, disd rock. In d them into ed to above s, in many ig the form

thick, and it of more np through is reached. occasional gneiss, and The erosion tion, where evidence of

said it will nomena as to indicate dest stratiof granite, ic masses, region of serles, and is also in s intruded protaxis in hich forms

outheastern part of the maller ones r primitive nat system. phosed by an of that

THE ROCKS OF THE DISTRICT

The following notes on the rocks supplement those in the summary on a preceding page:-

The Keewatin .- The most ancient rocks which have been recognized consist essentially of green schists. It can be shown that they are of igneous origin, because they sometimes pass gradually into altered basalts which still retain ellipsoidal structures, Fig. 20, and because chemic analyses prove that their composition is similar to basic lavas. The rocks have been correlated or classed with the Keewstin, mainly for two reasons: (a) They have the same mineral composition and appearance as many of the Keewatin schists in Northern and Northwestern Ontario, and are, in part, aitered pillow lavas. (b) They occur in the same stratigraphic position as these rocks, namely, at the base of the geological column.

In other parts of Ontario the Keewatin period is considered to have been one of great volcanic activity, during which enormous quantities of iavas were erupted, probably largely under the surface of the ocean. It is not known npon what kind of rocks these lavas originally rested.

Owing to rock decay, and especially to migrating solutions from the limestones, the Keewatin and other members of the pre-Cambrian are often highly impregnated with calcite and dolomite.

The Grenville Series .- The volcanic activity of the Keewatin was succeeded by a period during which hediments, known as the Grenville series, and now represented by crystalline limestone, greywacké, quartzite, slate and iron formation, were deposited. It has not been proved that contemporaneous lava-flows occurred during the deposition of the Grenville sediments. Such, however, may have been the case, as the intense voicanic activity of the Keewatin would not probably abruptly change to a long-continned era of sedimentation. If interbedded flows of iava do occur it may be difficult to distinguish them from the basement flows, Keewatin, on which the Grenville sediments rest.

These rocks are of great thickness, and are considered by some authors to be the thickest pile of sediments known on the earth's crust, having been estimated by Vennor* at 50,000 to 60,000 feet, and later by Adams at 94,406 feet.† The present writers, however, believe that certain Keewatin lavas have been included in these measurements, thus giving to the Grenville series too great a thickness. At Madoc the thickness appears to be at least half a mile.

Generally speaking, the base of the Grenville series, where seen in contact with the Keewatin, consists of greywacké, Fig. 21, and quartzite, which pass upwards into limestone. We have not been able to prove that the surface of the Keewatin was eroded before the deposition of the Grenville, but the presence of quartizte and greywacké beds would seem to indicate that there was a land surface. A striking characteristic of the Grenville sediments is the absence of coarse material.

The iron formation, which is very subordinate, consists of pyritiferous schist, and of granular or cherty quartz, jaspilyte, grey to red in color, and containing sometimes considerable iron oxides. The jaspilyte is regarded as a chemical precipitate.

It is believed that the Grenville sediments were deposited in part on the ropy surface of sub-marine lavas belonging to the Keewatin.

The Laurentian .- After the deposition of the limestones and other sediments of the Grenville series, both the Keewatin and Grenville rocks were invaded by vast masses of granite and syenite. The intrusion caused the older rocks to become folded, crumpled and altered to schists and gneisses. Thus their bedding or schistose planes now rest in vertical or highly inclined positions. The invasion of the granites also appears to have destroyed, in many areas, the Keewatin lavas, so that the basement on which the Grenville sediments originally rested is frequently not seen, cr. at least, not recog-

 Geological Survey of Canada, 1876-77, pp. 299-300.
 † Geology of the Haliburton and Bancroft areas, Province of Ontario, Memoir No. 6,
 p. 36, Geological Survey of Canada. Journal of Geology, Vol. XVI, 1908, p. 630. 2 B.M.

No

nized. Further, it is conceived that masses of the granite magma forced their way three great cracks or channels of the Keewatin rocks reaching up into the Grenville ments; hence the latter now rest directly on the granite with irruptive contact, other cases where the sediments rest on the granite with irruptive contact it may that the Keewatin basement was absorbed by the granite magma.

A characteristic feature of the Laurentian gnelsses is that they are often more less strikingly banded, due to alternate layers of dark or light-colored material. It frequently be shown that the dark bands were originally fragments of the Keew, or Grenville series which were crught up by the molten granite magma and flatte out into long lenses by pressure. The banded structure has also been caused by intrusion of narrow parallel tongues or dikes of the granite between the schistose bedding planes of the older rocks.*

The granites composing the Laurentian complex were probably intruded at vari times during the Laurentian period. For instance, west of the village of Filmton, Addington county, the granite-gnelss invades a mass of syenite. This occurrence described in following pages.

The Hastings Series .--- Movements connected with the invasion of the Laurent granites into the Keewatin and Grenville are thought to have raised these rocks ab sea level and formed mountain ranges. Erosion of the mountains took place. weathering and denudation thus begun must have been deep and long continued, over vast areas were removed the overlying Keewatin and Grenville rocks, exposing view the deep-seated granites and gnelsses. This period of erosion was followed by to or partial submergence of the land surface below the ocean, and beds of conglomera Fig. 10, and quartzite-holding pebbles of Keewatin, Grenville, Fig. 11, and Laurent rocks-were deposited. Remnants of these Hastings sediments occur here and the throughout a stretch of country 65 miles long, in the form of narrow lenses or ban closely infolded with the older rocks. The conglomerates and quartzites are schistose; fact, in many places they are altered to schists which are indistinguishable from schists of the older Grenville series. It is obvious that the forces which acted on t conglomerates and quartzites of the Hastings series, causing them to become schisto must also have acted on the older granites and syenites of the Laurentian, causing t latter to assume gnelssold structures. It is believed also that the gnelssold structures the granites and syenites were formed in part when the granite was still in a plas state.

Conglomerates and other fragmental rocks of the Hastings series occur in part of the district, outside of the area mapped, viz., near Sulphide, a station on the Canadia Pacific Railway east of Tweed, and near the crossing of the Madoc-Marmora wagon row over the Moira river, east of Deloro. The conglomerate, southeast of the Actinoliti Cloyne area, in the Bald mountains, near the Addington road, is described on a folio ing page. Its relations to the granite-gnelss are instructive.

From what has been said in preceding paragraphs, it will be seen that the term "Hastings series" is used in a more definite and a more restricted sense in this report than it has been by other writers. In earlier reports the term covered the blue crystalline limestones, most of which we place with the Grenville, together with conglomerates and other sediments. We thus employ the term to cover part of the rock to which it was formerly applied, but not all of them. In the same way the nam Laurentian, for example, now stands for only a part of the rocks to which it was applied by Logan and the earlier field men, the Grenville and Norlan now not bein included in the group.

[•] It has already been stated that Sir William Logan, in the early days of the Canadia Geological Survey, mistook this banded structure for bedding planes. British geologist at the time held the same opinion concerning the banded and foliated rocks in the Highland of Scotland. (See Memoirs of the Geological Survey of Great Britain.—The Geological Structure of the North-West Highlands of Scotland, page 13.).

1913

The Pre-Cambrian Geology of Southeastern Ontario

Grenville sedice contact. In fact it may be

often more or sterial. It can the Keewatin and flattened caused by the e schistose or

led at various of Flinton, in occurrence is

e Laurentian e rocks above place. The ontinued, for , exposing to owed by total congiomerate, d Laurentian re and there ses or bands, schistose; in ble from the acted on the me schistose, , causing the structures of in a plastic

cur in parts the Canadian wagon road e Actinoliteon a follow-

at the term i this report ed the blue r with conof the rocks y the name hich it was y pot being

he Canadian h geologists e Highlands e Geological Post-Hastings Intrusives.—The youngest pre-Cambrian rocks include granite, diabase and basalt. The Moira granite at Moira iake, Hastings county, and the diabase-basalt at Beimont iake, Peterborough county, are examples of these later intrusives. The massive structure of the granite helps to distinguish it from the older Laurentian granites, which are generally gnelssoid; but where the Hastings conglomerate is absent it may be difficult or impossible to separate the older from newer granites.

The intrusion of these younger rocks probably rendered the Hastings sediments schistose and tilted them into vertical position.

Paleosoic System.—After the invasion of the post-Hastings granites and more basic rocks, the surface of the earth again fell below sea-level, and limestone, sandstone and shale of the Paleosoic system were deposited. These rocks, since their elevation to land surface, have remained in a practically undisturbed state to the present day. Faults with small throw are, however, occasionally found.



Fig. 2a. Frag nent of eozoon-like material from Big is'and, Belmont lake. Natural size

N

Mr. W. R. Rogers, topographer of the Bureau of Mines, has written the folio description of the topography of southeastern Ontarlo;

Introduction.—Southeastern Ontario presents a great variety of topographic fea which are to a certain extent expressions of the intricate geological structure of region. What is true of the particular localities embraced by the isolated map sh the positions of which are indicated on the accompanying key plan, Fig. 1, is applied in a general way to adjacent areas.

Pre-Cambrian rocks occur to the north of a line joining the south end of Geor Bay and the east end of Lake Ontario. That part of the Province of Ontario iyin the south of this line is underlaid by undisturbed Paleosolc formations, dipping at angles away from the old land to the north. Granitoid gneiss is the predominant to the north, limestone to the south. It is on the border line of these two main divis that the larger mapped areas lie, and, in consequence, areas embraced by the geolog sheets accompanying this report possess physiographic features common to both the Cambrian and the Paleosolc.

The main line of the Canadian Pacific Railway. Toronto to Montreal via Pe borough, traverses the southern part of the areas embraced by the Beimont and Act lite-Cioyne sheets.

Near the southwest end of the latter are situated three small areas, namely, Ma Hazzard's Corners and Queensboro. The Gilmour and Ompah areas are respective 26 and 18 miles north of the above-mentioned railway line. Gilmour station, on the of the Central Ontario Railway, has a high elevation, 1,018 feet above the sea, or feet above Lake Ontario. Immediately to the east of the Ompah area, and one and haif miles south of Lavant station on the Kingston and Pembroke Railway is the s mit, elevation 905 feet. These two areas are situated in the Ontario Highlands on height of land between Lake Ontario to the south and the Ottawa River to the north.

It is to the five southern sheets that this topographic description applies more p ticularly, as the writer did not visit either the Gilmour or Ompah areas.

A few high hills of rock, that have resisted glacial action to a greater ext than the surrounding country, stand out in bold relief, and have been utilized by Dominion Geodetic Survey for the location of primary triangulation stations. One these observation towers is situated on the Bald mountains, about three miles west Kaladar station on the Canadian Pacific railway. Another, about ten miles northe of Queensboro, is located on the highest point of Mount Maria, lot 23, concession township of Grimsthorpe. There is also a tower situated near the Ompah ar about two miles east of Lavant station on the Kingston and Pembroke railway. The triangulation towers are prominent landscape features, visible for many miles fre elevated points where a clear view is obtainable.

The region has been the scene of lumbering operations for a number of decade until practically all the valuable timber has been removed, including both coniferent and hardwood varieties. Fires also have destroyed much valuable forest from the to time. Many of the rough, broken, or sandy areas, where settlers now barely e out a livelihood from agricultural pursuits, if placed under government control coube reforested. A national asset would be created in this way, and, in addition, generclimatic advantages would ensue.

Survey lines, marking township, concession and iot boundaries have become obliterated that it is a difficult matter to retrace the original surveys, many of which were made about 100 years ago. in consequence it was found necessary to traver practically all the roads and tie in the old surveyed lines wherever yousible in ord to secure a topographic base for the accompanying geological maps, more particularly the Actinolite-Cloyne, Belmont and Queensboro sheets.

1013

The Pre-Cambrian Geology of Southeastern Ontario

n the following

raphic features tructure of the ed map sheets, 1, is applicable

nd of Georgian ntario iying to dipping at iow dominant rock main divisions the geologicai o both the pre-

eal via Peternt and Actino-

amely, Madoc, e respectively on. on the line he sea, or 762 d one and a by is the sumhiands on the the north.

ies more par-

reater extent tilized by the ions. One of miles west of lies northeast concession II, Ompah area, liway. These miles from

r of decades th coniferous it from time v barely eke control could tion, general

e become so ny of which to traverse ble in order ticularly the Pre-Cambrian.—Pre-Cambrian topography is remarkably uniform throughout Ontario, and has been described by many writers. Various terms—Canadian shield, Laurentian peneplain, and Archean protaxis—have been applied to designate this outstanding physiographic province, the backbone of central Canada.

÷

The singularly even sky-line, perhaps the most characteristic topographic feature, may be noted from almost any prominent hill where a clear view can be obtained. Only in this way will the casual observer note the plain-like character of the upland surface, interrupted occasionally hy greater elevations standing out in relief. Very rarely does an elevation exceed the height of the adjacent depression by more than 200 feet.

In detail the pre-Cambrian penepiain is rough, and towards the margins is more rugged. Rolling areas are the rule, hummocky ones the exception. Monadnocks are infrequent. In most cases the surface elevations present a roundeu appearance, devoid of overburden, and plainly show the results of glacial sculpturing.

The region presents a perfect network of lakes connected by st. eams that are noted for rapids and waterfalls. In parts the water area approaches 25 per cent.^o of the whole. In fact all the characteristics, including imperfectly developed drainage, are indicative of a youthful stage in the present cycle of erosion.

Throughout Canada the average elevation of the pre-Cambrian is approximately 1,000 feet, and, so far as is known, the maximum elevation in Ontario is in the neighborhood of 2,100 feet above sea ievel.


Poleosoic.—Paleosoic topography, in contrast with pre-Cambrian, presents an entirely different aspect The general character of the country is rolling and driftcovered for the most part. Drainage is better developed, and agriculture is the chief industry.

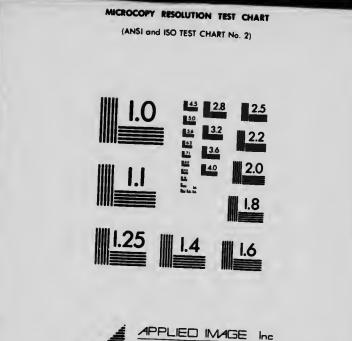
The present line of contact hetween pre-Cambrian and Paleozoic is intricate. Flatiying sedimentary outliers are numerous. Sometimes these are separated hy many miles from the main Paleozoic mass to the south. Consequently the topography of the areas embraced by the accompanying map sheets is varied, partaking partly of pre-Cambrian and partly of Paleozoic characteristics.

Through the counties of Northumberiand and Hastings the main lines of the Grand Trunk and Canadian Pacific raliways paraitel one another and both traverse the Paleozoic areas. The former follows the shore of Lake Ontario, while the latter is inland a distance varying from twenty to twenty-five miles. The average elevation of the lakeshore raliway is 50 feet above Lake Ontario while that of the inland line is 450 feet above the lake. Thus we have a gradient of 15 feet to the mile towards the south. Raliways usually follow lines of depression, yet, in the absence of contoured topographic maps of this area, the above data are the best available to represent the surface gradient. It is also worthy of note that the entire southern watershed from Gilmour to Lake Ontario, embracing both the pre-Cambrian and Paleozoic formations, has a uniform surface gradient.

Topographically, the most important feature in connection with the Black River ilmostones is the cuesta whose escarpment front extends along the entire northern boundary of the Paleozoic. Through the counties of Hastings and Addington the cuesta is only partly visible owing to drift deposits. One prominent outcrop marks the southern shore of Moira lake where the plateau rises to an elevation of 150 feet above the wide valley to the north. This ilmestone escarpment has a talus slope reaching well up towards the crest. Another exposure of the cuesta occurs two and one-half miles north of Tweed, lots 8 and 9, concession XIL, Hungerford township. On the Belmont sheet there is a precipitous cliff, 70 feet high, with talus slope abutting the southern shore of Round lake.

*Physiography of the Archean areas of Canada, by A. W. G. Wilson. Eighth International Geographic Congress.





4

1653 East Main Street Rochester, New York 14609 USA (716) 482 - 0300 - Phane (716) 288 - 5989 - Fax Paleozoic Outliers.—Outliers of flat-lying sediments are numerous and vary great in size. The large ones are marked usually by an escarpment front with taslope facing the direction from which the thrust of the glacier came. In most cathe lateral faces have had the talus débris worn away, while the lea side is usual marked by the presence of more or less rectangular blocks trailing away in southwesterly direction.

From an agricultural standpoint these Paleozoic outliers mark cases in the rug and unproductive pre-Cambrian, supporting farming communities where dairying the specialty.

On the Queensboro sheet there is only one small erosion remnant. On a Actinolite-Cloyne sheet there are four very small Paieozoic outliers to the norther of Moira Lake; another, somewhat larger, is situated on iots 10 and 11, concession is Eizevir township. On the Hazzard's Corners sheet a larger area, showing a promine escarpment, occurs on iot 14, concession VII., Madoc township. Another outlier, thr quarters of a square mile in area, shown on the Belmont sheet, is known locally as t Round Lake settlement.

Pleistocene.—About two miles northwest of Havelock, concession X., Belmont, the is an occurrence of narrow sand and gravel ridges, evidentiy of glacio-fluvial origin, he ing a general northeast and southwest axial direction. These narrow hog's-backs, proably eskers, rise quite steeply to 20 or 30 feet above the surrounding plain, the altitu of which is approximately 725 feet above sea level. The same broken ridges are sa to extend southwesterly to Peterborough.

The most striking feature in proximity to these ridges is the prevalence of sma rounded kame-like domes, in some cases rising as high as the ridges above the lev plain.

Another prominent morainic ridge occurs near the southeast corner of the Belmon sheet, three-quarters of a mile north of the Canadian Pacific Railway. The main traveiled road from Havelock to Marmora follows its summit for a distance of one-has mile.

Near the boundary of Belmont and Seymour townships, a couple of miles south of the Belmont sheet, W. A. Johnston describes a drift-covered area which is a remarkabl jumble of limestone bouiders and houlder ciay ridges, prohably morainic in characte A short distance farther south, near Heaiy Fails on the Trent river, is the farthest point to the northeast that a weil-developed beach of glacial lake Iroquois has been definited recognised.

Physiographic history.—The pre-Cambrian series of crystalline rocks occupies a larg part of the district embraced by the may sheets. These formations, comprising rock in greatest variety, have experienced intense metamorphism and a complicated folding chie...y in a northeast and southwest direction. As a result of this folding mino valleys and ridges trending in the above direction are the dominant features of the upland topography. The Actinolite-Cloyne sheet demonstrates this point in an occular manner. Frequently swarm areas of considerable extent are found between the rocky ridges, e.g., the Boundary swamp hetween the townships of Kaladar and Barrie.

Pre-Cambrian areas which have heen uncovered most recently near the Paleozoic escarpment represent very nearly the oid pre-Paleozoic floor. Erosion probably took place continuously for a relatively long period during which the Paleozoic sediments were worn down and the pre-Cambrian boundary shifted southerly, leaving behind numerous limes' one outliers. Recent dissection, including the forces of normal erosion and giacial sc aring, has accentuated the roughness by further incising the old valleys. Beimont iake probably owes its existence to the erosion of softer sediments by giacial action.

However, the present iand surface is essentially pre-glacial in origin. All the evidence points to the minor part played by the ice invasion in shaping and modifying the topography. The escarpment which fronts the old pre-Cambrian land is largely the

No.

1913

l vary greatly it with talus in most cases de is usually away in a

in the rugged dairying is

int. On the the northeast oncession II., a prominent outlier, threelocally as the

elmont, there l origin, havs-backs, probthe altitude ges are said

nce of small ve the level

the Belmont The main e of one-half

les south of remarkable n character. rthest point en definitely

pies a large lsing rocks ted folding ding minor ures of the an ocular the rocky rrie.

e Paleozoic bably took sediments ng behind nal erosion old valleys. by glacial

Il the eviilfying the argely the

result of normal drainage development along the northerly edge of alternately hard and

soft strata dipping away from the old land to the north. The general gradient of the pre-Cambrian interior rarely exceeds 4 feet per mile.* Near the margin the dip increases to as much as 20 feet per mile toward the Paleozoic sediments. North of Lake Ontario the pre-Cambrian floor on which the Paleozoic rocks rest, has an average southeasterly gradient of 23.7 feet per mile. From data which Mr. Wilson furnishes, this Paleozoic basement gradient in Hastings bounty amounts to 25 feet per mile dipping from north to south. More recent work in the Peterborough and Simcoe regions has verified the dip of the limestones.** This dip is S.S.W. on the average, amounting to about 25 feet per mile, but varled somewhat by slight undulations, folds, and occasionally steep dips near the pre-Cambrian boundary where the thickness of the limestones is slight. The limestones, however, are rarely faulted.

A study of the beaches of glacial lakes †Algonquin and ‡Iroquois shows that the region along the pre-Cambrian southern boundary has experienced differential uplift during and subsequent to the existence of theep ancient lakes. The warped beaches exhibit a decided increase in uplift towards the N.N.E. The Algonquin beach uplift amounts to 6 feet per mile in the vicinity of Orillia, and the Iroquois beach differential elevation is as much as 5 feet per mile in Huntingdon township about 10 miles south of the Madoc sheet.

It is still believed by many that the uplift since glacial times was an isostatic movement due to relief from the burden of the ice sheet. In this connection§ F. B. Taylor, who has studied the Pleistocene of southern Ontario for several years, sounds a note of caution. He states that the relations between the boundaries of the ice and the uplifted lands are somewhat discordant and that the preponderance of evidence only slightly favors the idea of resilience following depression hy the ice weight. The other hypothesis of such deformation and uplift incident to creeping movements is regarded as more tenable.

Many interesting problems await solution which cannot be intelligently studied until contoured topographic maps are available. At present topographic mapping is being carried on in Eastern Ontarlo by the Department of Militia and Defence, Ottawa. The sheets already published are on a scale of one and two miles to the lnch, and show all the topographic features, viz .: hydrography, hypsography and cuiture.

DESCRIPTIONS OF THE AREAS

On following pages are given descriptions of each of the seven areas that have been mapped by the authors. The most western area, that of Belmont lake, is first described. This is followed hy the descriptions of the Actinolite-Cloyne and the other areas that are shown on the index map, Flg. 1.

*W. A. Johnston, Summary Reports, Geol. Survey, 1906-11.

t J. W. Goldthwait, Memoir No. 10, Geol. Survey, 1906-11.
t A. P. Coleman, Bureau of Mines' Report. Vol. XIII, 1904.
j F. B. Taylor, Glacial and post-glacial lakes of the great lakes region, Smithsonian Report, pp. 291-327, 1912.

^{*}Physical Geology of Central Ontario, by A. W. G. Wilson, Transactions Can. Inst., Vol. VII, Part I

No

THE BELMONT LAKE AREA

INTRODUCTION

This area, in Beimont township, Peterborough county, contains within its bor both Beimont and Round iakes. Haveiock station, a divisional point on the Cana-Pacific Raiiway, one hundred miles east of Toronto, iles in the southwest corner the map sheet which covers approximately 50 square miles.* Beimont lake occupi depression in the pre-Cambrian rocks near the northern edge of the Paleozoic is which stretches southward to Lake Ontario, distant 35 miles.

In addition to its interest from the geological point of view, the area posse other characteristics that make it worthy of being mapped in more detail that had been up to the time that our work began. The two lakes possess attract for summer visitors and campers. On the shores of both, a number of cott have been built. Bass and "lunge," or maskino .ge, fishing is good. During of of three years small-mouthed black bass, caught in Beimont lake, have taken first prize, offered by certain sporting journals and newspapers for the fish of class of the greatest size. Fish have been sent in competition with those from lake not only from many parts of Ontario, but from the northern United States well. A few of the smaller streams have been stocked with speckled trout. Be so conveniently situated for visitors from Toronto and other centres of population, area cannot fail to grow in popularity as a tourist resort.

Moreover, the area rossesses attractions for the student of forestry and arb cuiture. The writers have seen no better examples of the conditions requisite the seeding and growth of pines than are shown on the point of Belmont iake the north end of Wilson bay. Years ago the area was visited by heavy fires wi destroyed all but a few of the pine trees that were numerous and made the a important for its timber. On the part of the iake referred to, a few red pines one or two white ones escaped the fire and were left as seed trees. Popiars b since grown up and now have a height of fifty or sixty feet or more. Back from shore where the seed has been blown, in the shade of the popiars, there is not pretty growth of young pine trees four or five feet in height.

The area is deserving of more attention than it has received as a site for ag orchards. Much of the iand is rough, and, not being well adapted to the growth ordinary crops, it can be bought at a low price. Apple trees, in spite of the is that they do not receive the attention given to orchards in established fruit distri do well. In 1912, the trees were loaded with fruit, without the aid of fertiliz or spraying solutions.

Within the area, at the present time, there are being worked the gold m at Cordova, the iron mine on the property adjacent to the south, and the t quarry of the Ontario Rock Company, whose plant, with a nominal capacity of tons a day, is on a spur of the railway, about three miles east of Havelock. Additio notes will be given on these industries on later pages.

• Map No. 22a. A careful topographic survey of the lake and islands was made by W. R. Rogers; the islands, which are numerous, have been numbered from south to north

1913

19

and

ROCKS	OF THE	AREA
-------	---------------	------

The rocks of the Belmont Lake area are classified, by the authors, as follows:-

Pleistocene

GLACIA Paleozoic

ORDO'

the Canadian vest corner of ake occupies a

Paleozoic area

in its borders

area possesses detail than it ess attractions er of cottages During each we taken the e fish of this ose from this ited States as trout. Being opulation, the

y and arborirequisite for mont lake at vy fires which ade the area red pines and Poplars have Back from the ere is now a

site for apple he growth of e of the fact ruit districts, of fertilizers

e gold mine and the trap pacity of 500 r. Additional

s made by Mr. th to north.

IAL AND RECENT	Boulder clay, sand and gravel.	
VICIAN	Black River limestone with basal sands conglomerate.	one
(Great	unconformity.)	

Pre-Cambrian **POST-HASTINGS INTRUSIVES**

Belmont amygdaloidal basalt and tuff. Belmont gabbro-diabase.

(Igneous contact.)

HASTINGS (TEMISKAMING?) SERIES 1. Slate, quartzite and greywacké, thin beds of conglomerate and limestone.

2. Conglomerate and subordinate beds of slate.

(Unconformity.)

GRENVILLE SERIES

1. Blue and white crystalline limestone, essentially non-magnesian, together with subordinate beds of fine-grained quartzite or chert.

2. Quartzose, dolomitic, crystalline limestone and sedimentary material lying between limestone and Keewatin.

3. Iron formation (banded chert, jasper, or granular quartz.)

4. Rusty quartz-mica schist.

5. Fine to medium-grained, quartz-feldspar gneiss of doubtful origin.

KEEWATIN COMPLEX

Hornblende and chlorite schists essentially of submarine volcanic origin.

The rocks, beginning with the oldest series, will be described in the following paragraphs:-

THE KEEWATIN COMPLEX

A belt of green schist, striking N. 15°E. and dipping steeply to the east, occurs along the west side of Belmont lake. The schist, which is fine to medium in grain, consists of green hornblende, chlorite, epidote, zoisite, biotite, feldspar, calcite, quartz and magnetite. Here and there in the rock occur round or oval masses, made up largely of epidote and over a foot in diameter. These masses are probably bombs. The following analysis shows the schist to have the composition of a basalt, and to be, therefore, of igneous origin. The sample analyzed was a composite one taken at various points along the west short of Belmont lake.

SiO ₂ .		•		• •	•	 •	•		• •	 •	•	•	 	•	•	•	 			44.88
A1,0.	• •					 		•				•	 		•					20.53
Fe ₂ O ₃					•	 						•	 			•				5.4
FeO .	 		• •		• •	 			• •			•	 			•	 •			12.90
MgO	 							•												2.4
CaO												•	 							9.8
Na_2O .					• •								 			•				2.1
K₂O .						 							 							.3
H ₂ O.							 			 										1.3

99.98

A second beit of greenstone schist extends northeriy from the northeast Round iake. In places the rock is a coarse hornblende-schist. On iot 25, sixth concession of the township of Belmont, beyond the northern boundary of th it is a fine-grained hornblende-schist consisting for the most part of green horn blades, together with lesser amounts of clear grains of quartz or feldspar, epido ealcite. At the northwest corner of this lot, 100 feet from the corner post, the still retains numerous amygdules, about one-eighth of an inch in diameter, filled epidote and calcite, Fig. 15.

Like the Keewatin of northern Ontario, this schist is associated with iron form or jaspilyte, described on following pages.

THE GRENVILLE SERIES

(1) Blue and white crystalline limestones, essentially non-magnesian, together subordinate beds of fine-grained quartite or chert. Those crystalline limestones,

Fig. 3.-Contorted crystalline limestone of the Grenville series, Belmont lake. The dark beds consisting quartitic or cherty material; the light colored beds are limestone.

eontain iow amounts of magnesia, occur for the most part on the east side of lake and on some of the islands, and also in minor beds on the west side. The have a light, bluish grey, drab, or white color, and have been called "blue" limest by other writers. Banding, or bedding, due to the alternation of bands of slig different color, is commonly found, but the banded structure is also due to the sence of beds of slaty quartite or chert which vary from a fraction of an to several feet in thickness, Fig. 3. It is difficult, at times, to distinguish these from the quartite and slate of the Hastings series.

The ilmestones, as will be seen from the following table, are characterized by i lime and low magnesia content. Good examples occur to the east of the north en-Beimont lake, especially along the road to the Cordova gold mir

1913

northeast part of a lot 25, in the dary of the map, green hornblende spar, epidote and post, the schist peter, filled with

h lron formation

n. together with mestones, which



23456789

 $\begin{array}{c}
 0 \\
 1 \\
 12 \\
 \end{array}$

The dark stone.

st side of the st side. They ue" limestones uds of slightly ue to the pren of an inch ish these beds

erized by high e north end of The Pre-Ca-brian Geology of Southeastern Ontario

Table Showing Composition of Blue and White Crystalline Limestones on East Side of Belmont Lake and on Islands in Lake

No.	CaO.	MgO.	$\begin{array}{c} Al_2 \ O_3 \\ Fe_2 \ O_3 \end{array}$	Insolubie.	Loss on Ignition.	Graphite.	Total.
1 2 3	$51.21 \\ 50.27 \\ 43.84$	$1.02 \\ 2.90 \\ 1.81$	$3.04 \\ 0.44 \\ 1.38$	$4.83 \\ 4.84 \\ 16.38$	40.08 41.77 35.94	·····	100.18 100.22 99.35
4 · 5 6	$7.60 \\ 21.30 \\ 34.30 \\ $	$1.08 \\ 2.25 \\ 1.16$	$2.98 \\ 2.04 \\ 2.40$	$76.90 \\ 54.66 \\ 83.54$	$7.08 \\ 19.45 \\ 28.42$	4.12	99,76 99,70 99,82

1. Deer bay, northeast corner of Belmont lake.

2. Green Island, Belmont lake.

3. East shore Belmont lake, opposite north part of Green island at boat house.

4. Graphitic limestone, 50 feet south of No. 3.

5. Saw-mill bay, southeast end of Belmont lake, small patch of micaceous, crysalline limestone at water's edge.

6. Ten chains east of Saw-mill bay, southeast end of Belmont lake: patch of grey Imestone, 25 feet long, resting in porphyritic phase of basalt. Not shown on map.

Subordinate beds of blue limestone also occur on the west slde of Belmont lake, at times interbedded with magnesian limestones. The following table shows their composition.

Table Showing Composition of Blue and White Crystalline Limestones on West Side of Belmont Lake

No.	CaO	MgO.	$\begin{array}{c} Al_2 0_3 \\ Fe_2 0_3 \end{array}$	Insoluble.	Loss on Ignition.	Total.
	37.88	2.25	3.70	27.80	28.00	99.63
	$\begin{array}{c} 51.62 \\ 52.32 \end{array}$	1.23 1.32	$\begin{array}{c} 0.20 \\ 0.92 \end{array}$	4.40 3.42	$42.25 \\ 42.20$	$\frac{99.70}{100.18}$
	$\begin{array}{r} 46.40 \\ 48.66 \end{array}$	$\begin{array}{c} 5.58 \\ 4.78 \end{array}$	$1.10 \\ 0.70$	4.48	42.16 44.15	99.72 99.69
••••	$51.31 \\ 35.29$	0.72	0.41	7.30	40.10	5 84
• • • • • • • • • • • • • • •	52.10	$1.35 \\ 1.41$	0.63 0.30	$\begin{array}{c} 33.14\\ 2.36\end{array}$	29.26	99.67
••••	$50.06 \\ 45.22$	$1.27 \\ 1.56$	0.80 0.64	7.10	40.39	99.62 100.14
••••	41.13 49.09	$1.56 \\ 1.34$	$1.66 \\ 1.22$	21.88	33,46 40,07	99.69 99.47

1. Northwest corner of Belmont lake at shore; contains slow .e laminæ.

2. Same part of lake as No. 1, about 150 feet west of sho ...

3. First point north of Deer river, northwest part Belmont lake.

4. First point west of Squaw point, at mouth of North river.

5. Same place as No. 4.

6. Roddy bay, south of the mouth of North river, Belmont lake; blulsh white, medlum-grained limestone, one foot from contact of schist.

7. Same place as No. 6.

8. Taylor island at mouth of North river, Belmont lake.

9. Schooner island, west side or Belmont lake; greylsh white, medlum-grained lime-

10. Same place as No. 9.

11. North end of Breckenridge bay, Belmont lake; blue limestone.

12. Limestone on east side of small band of iron formation about 150 feet east of bridge over Deer river, north of Belmont lake: pale, flesh-colored limestone.

21

(2) Quartzose, dolomitic, crystalline limestone, and sedimentary material lying tween limestone and Keewatin.—The limestone included in this group is a fin medium-grained, greyish brown "ock containing more msgnesia than the "biue" to It is often lacking in banded " bedded structures, and in places contains m granular quartz, Figs. 4 and 6.

The quartz in the limestone sometimes occurs in banded or iaminated structu shown in Fig. 4, which are suggestive of "eozoon" forms, Fig. 2. The banding is du aiternate, parallel layers of quartz and calcite or dolomite. These forms, which



Fig. 4.-Enzoon-like forms contained in crystalline limestone of Grenville series, Belmont lake.

found on the west part of Big island and at the northeast part of the lake, are of impoance in a stratigraphic way because pebbies and boulders of them have been found the overlying Hastings conglomerate, Fig. 5, proving the unconformity between the cr, tailine limestone and the conglomerate.

The doiomitic ilmestone, which occurs iargely on the west side of Beimont iake, also found on some of the islands, including Big island, and at the northeast part of t iake. The following table shows the composition of specimens; it will be noted the many of them have almost the theoretical composition of doiomite.

1013

erial lying bep is a fine-toe "blue" type. ontains much

ed structures, ding is due to ns, which are



The Pre-Cambrian Geology of Southeastern Ontario

Table Showing Composition of Dolomitic Crystalline 1 imestones at Belmont Lake

Al.O. Loss on Total Insoluble No. CaO MgO Fe.O. Ignition **30.42 30.12** 21.64 1.10 0.48 46.76 100.40 1.00 8.60 41.48 99.35 18.15 2 30.62 17.78 4.90 8.50 43.03 99.83 3 1.82 99.76 100.36 0.98 45.89 30.22 $20.85 \\ 21.54$ 46.46 5 29.78 0.84 29.82 19.57 0.80 6.70 43.88 100.27 6 43.46 45.96 46.30 99.81 99.63 100.54 30.70 0.66 7 17.89 7.10 81.78 30.14 89 19.81 1.20 0.88 1.76 21.06 1.28 40.12 100.07 $2.80 \\ 1.58$ 10 27.65 17,90 11.60 46.06 9.58 99.87 99.60 30.19 20.80 4.84 1.24 11 7.20 0.60 77.88 12 13 25.84 16.50 0.50 20.08 37.96 100.38 100.14 14 23.02 17.05 86.11 0.50 23.46 29.56 15 19.66 13.75 0.84 36.46 16 17 81.50 20.87 0.74 0.28 46.90 100.29 43.22 44.48 28.70 19.13 6.28 18 29.74 20.67 2.73 1.14 19 30.60 1.20 46.56 99.88 20.38 99.95 20 21 30.50 21.35 47.10 0.70 0.30 99.83 28.40 18.12 1.70 8.76 42.85 22 18.10 12.42 99.79 59.70 8.77 0.80

1. Northwest corner of Belmont lake, about 75 feet west of shore; fine-grained, yellowish brown limestone.

2. Same locality as No. 1, but sample was taken about 200 feet from shore; finegrained, yellowish brown.

3. West shore Belmont lake, south of Deer river; fine-grained, light brown limestone. 4. West shore Belmont lake, northwest of Twin Islands; fine-grained, greyish yellow llmestone.

5. West shore Belmont lake, southwest of Twin islands; fine-grained, pink or fleshcolored limestone.

6. North end of Breckenridge bay, Beh. ont lake; fine-grained, greyish brown limestopn.

7. First point north of King bay, southwest end of Belmont lake; pale, flesn-c ored llmestone.

* F at side of Belmont lake, opposite Sammy island; long, narrow belt of limestone to a brown or yellow color, but having a bluish grey appearance on fresh

mont lake.

re of importeen found in een the crys-

mont lake, is t part of the e noted that me belt as No. 8.

8. 2 .

ne belt as No. 8.

ast shore Belmont lake, second outcrop of limestone north of Crow river; grey Las wear Is

12. Same place as No. 11.

13. Big island, Belmont lake, west side of Island, 200 feet from shore on knoll; grey llmestone.

- 14. West side of Big Island, Belmont lake, on shore; grey limestone. 15. Centre of east shore of Big Island, Belmont lake; yellowish brown limestone.
- 16. First point west of Squaw point at mouth of North river, Belmont lake.

17. Same place as No. 13.

Same place as No. 13.
 West Twin island, Belmont lake, fine-grained, grey limestone.

20. East side of Birch island, Belmont lake.

21. East side Birch island, Belmont lake; fine-grained, yellowish brown limestone. 22. East side Birch island, Belmont lake; fine-grained, yellowish brown limestone.

On the west side of Belmont lake calcareous, quartz-mica schlst intervenes between the Keewatin greenstone schist and the Grenville dolomitic limestone. This quartz-mica schist is probably an altered quartzite or greywacké, corresponding in stratigraphic position to similar rocks in the Actinolite-Cloyne area, which resemble the Couchiching of northwestern Ontarlo. At the southwest part of Belmont lake, in Contact bay, this

2

21



Fig. 5.-Conglomerate of Hastings series, holding a boulder, below the pick, of so-called "eozoon", near Crow River point, Belmont lake.



Fig. 6. -Quartznse, magnesian, crystalline limestone of the Grenville series. The white parts and veinlets are quartz. Big Island, Belmont iske.

chist is about two hundred feet wide, measured across the schistosity, while in Roddy bay, near the mouth of the North river, the schist is very much thinner. There appears o be a grsquai transition. In ascending order, between the greenstone schist, quartznlea schist and ilmestone.

(3) Iron formation (banded chert or granular quartz).—The iron formation has been oralieu on account of its resemblance to certain cherty rocks of the iron ranges in the fermilion district of the Lake Superior region and elsewhere. In the Belmont lake rea three belts have been found, viz.: (a) One hundred feet east of the bridge over beer river at the north end of Belmont lake, a belt about twenty feet wide and two undred feet long is exposed. It is made up of dark red, coarse chert, or granular quartz, nterbanded with calcite. The cherty bands are from an inch to two feet thick, so the and sometimes showing alternate lines of darker and lighter chert. Thin sections show



Fig. 7.—Iron formation (jaspilyte), Grenville series. About one-half mile west of Deer bay, Beimont lake.

he material to be made up of interlocking grains of quartz which form the base. Magetite and hematite grains occur disseminated among the quartz grains, without showing by tendency to surround individual grains. The octahedra of magnetite can occasionly be detected with the naked eye, but they are for the most part in minute grains, he hematite can be recognized with high powers of the microscope in blood-red grains, ut it occurs also in thin _.yers which lie roughly parallel to the strike and dip of the ocks in general in this area. It is the hematite in dust-like condition that gives the sert its reddish, jasper-like color while nematite and magnetite together produce a ork purple effect. Two analyses for metailic iron gave 11.8 and 15 per cent, respectively, e former probably being nearer an average. (b) About half a mile southwest of the there occurs a larger exposure of iron formation, Fig. 7. It rests on the Keewatin schist with snarp contact and is about a quarter of a mile long by fifty or

white parts

so-called

sixty feet wide. It has the same microscopic character as that just described but carries little or ne carbonate, and at the north end of the exposure more of the iron oxides is present. In some cases the bands of iron oxides are a quarter of an inch wide. An analysis of this part of the iron formation gave the following percentages: metailic iron, 24.06; suiphur, .024; phosphorus, .126. There is, however, very little of this richer some exposed, since this end of the formation disappears under the swamp to the north. (c) On lot 25 in the sixth concession of Belmont, north of Round lake, a third patch or remnant of iron formation was discove -1. It lies just to the north of the sciored part of the map, and has a width of 250 feet, but can be traced a distance along its strike of only 150 feet. It rests in the green schist.

It may be added that a little of the iron formation is to be seen in the Keewatin at other places, c.g., near the boat landing on King bay.

(4) Rusty quartz-mica schist.—A band of rusty quartz-mica schlat runs northerly from the northeast corner of Round lake. It rests in Keewatin green schist into which it gradually passes. Exposures of the rock occur at the power house on the North river. A thin section of the rock from this place shows it to be composed largely of grains of quarts, in the interstices of which lie minute plates of biotite; calcite is present in small quantities. The rusty color is due to iron oxides resulting from the decomposition of iron pyrites or other sulphides.

(5) Fine-to-medium-grained quartz-feldspar gneiss of doubtful origin.—To the north and northwest of Round lake the map shows a considerable area of rocks grouped with the Grenville series. They are quartz-feldspar gneisses, generally fine-grained and with a grey to pinkish-grey color. They often contain calcite, while in places calcareous bar is two or three feet wide occur, as may be seen at the first fails one mile north of the 1 on bridge on the North river, in the eighth concession of Belmont township. In places, too, the gneisses are quartzose and garnetiferous. The following results of a chemical analysis of the gneiss point to a sedimentary origin.

IO ₂	
1,0,	
e ₂ O ₃	.83
eO	4.07
gO	
aO	1.63
a ₂ O	1.67
,0	1.10
0	
O ₃	.57

THE HASTINGS (TEMISKAMING ?) SERIES

26

but carries a oxides is wide. An tallic iron. richer sone north. (c) d patch or clored part s strike of

eewatin at

northerly to which it h river. A grains of at in small position of

the north buped with and with calcareous e north of 'nahip. In sults of a

and limenglomerate a conform-Big island, learly prezed by the ght angles number 29, d, Fig. 12; ings series e, and (b) or laminæ, ings series stretch of thickness.

3 B.M.

1913 The Pre-Cambrian Geology of Southeastern Ontario

27



Fig. A.-Island 27, Beimont lake, Peterborough county. Crystalline limestone of the Grenville series on right, Hastings slate on left. A few pebbles occur near the contact.



Fig. 9 .- Part of Belmont lake, looking north towards Sidonia Island.

Conglomerate

The pebbles of the conglomerate are water-worn, and consist of quartz-porphyry, feldspar-porpbyry, granite-porphyry, felsite, fine-grained greenstone, fine-grained grey, or greenisb grey schist, crystaillne limestone, Fig. 11, chert varying from fine to coars in grain and from greyish white to red in color (jaspilyte), white quartz and "eozoon" fragments.

The porphyry pebbles are grey to pink in color, and consist of a fine-grained matrix of quartz, feldspar and biotite in which are set phenocrysts of the first two mineral which are often remarkably well preserved. Sometimes these phenocrysts of feldspar show albite twinning lamelize. The porphyry pebbles are of common occurrence and may be observed in the conglomerate on several of the islands of Belmont lake, including Sidonia and Big islands.

The finc-grained greenstone pebbles are seen under the microscope to consist of a network of plagioclase rods, green mica and magnetite, in which matrix are set pheno crysts of feldspar and subordinate blades of hornblende.

Pebbles of crystalline limestone that have been found in the conglomerate on the east and west side of Big island, have the same composition as the magnesian crystalline limestone which is exposed in several places on the island. Limestone pebbles also occur in the conglomerate on Sidonia Island, Fig. 11, and elsewhere around the lake. The following table shows the composition of three of these limestone pebbles from Big island:

CaO	MgO	Fe ₂ O ₂ Al ₂ O ₃	Loss on Ignition.	Insoluble.	Total.
29.13	18.22	2.92	44.30	5.68	100.25
29.19	19.98	2.76	44.21	4.24	100.38
29.04	15.08	18.54	36.26	0.72	99.64

Pebbles of cbert or granular quartz are commonly found in the conglomerate, and those having a red color (jasper) at once attract attention. A thin section of one of the jasper pebbles consists of interlocking grains of quartz scattered through which are magnetite or be natite specks. Several pebbles of what, for convenience of description have been called "eozoon" were observed in the conglomerate. One of these, which is shown in Fig. 5, occurs about one bundred yards south of Crow River point, on the east side of Belmont lake.

On the northeast side of Deer bay, at the boat landing, the rock at the water's edge is crystalline llmestone. Overlying it is conglomerate which contains well rounded pebbles an inch or two in diameter set in a llmestone matrix. The pebbles are rather uniform in size and consist essentially of cherty material.

It may be of interest to note that the conglomerate at Belmont lake was described by Mr. Alexander Murray in the middle of the last century. Mr. Murray said:

"On the east side of the largest of the Islands and on a small one to the N.N.E. there occur beds of conglomerate, which according to the dip, would overlie the previous rocks; they are interstratified with talcose slate, and the matrix of the conglomerate exhibits a slaty structure and talcose character, at the same time that it is calcareous or dolomitic . . . The general color in fresh fractures is greenish or reddisb white, but the external surface weathers a dark brown. The pebbles are distinctly rounded or flattened, the flat sides usually but not always lying parallel with the bedding. They are of various sizes, the largest being about five or six inches in diameter; while the smallest do not exceed the size of a snipe shot. The prevailing color of the pebbles is a very dark grey; they have a flat conchoidal fracture, with a very close impalpable grain; they are harder than steel and appear to be a quartz rock."*

Quartzite, Greywacké and Slate

Quartzite and greywacké are associated with the conglomerate on Big Island and at other points. At the northeast corner of Belmont lake, impure quartzite, or greywacké, having a peculiar greyish green co'or, is well exposed and often shows distinct bedding planes, Fig. 12. A thin section shows the rock to be made up of angular fragments of quartz and feldspar together with many scales of brown mica; the feldspar sometimes

· Report Geol. Sur., Can., 1852-3, pp. 104-107.

No. 4

porphyry, Ined grey to coarse "eozoon"

ed matrix minerals f feldspar e and may including

nsist of a set pheno-

te on the crystalline bbles also the lake from Big

erate, and one of the which are escription. which is at, on the

ter's edge rounded tre rather

described

he N.N.E. e previous glomerate calcareous ish white, ounded or ng. They while the pebbles is mpalpable

sland and reywacké, t bedding gments of sometimes 1913 The Pre-Cambrian Geology of Southeastern Ontario

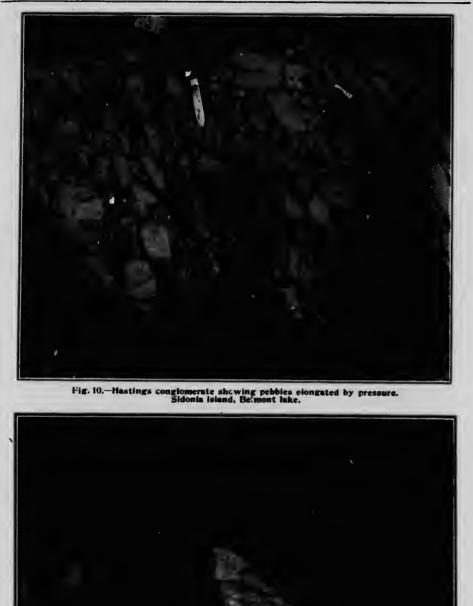


Fig. 11.-Pebbles of Grenville crystalline limestone in Hastings conglomerate. Sidonia island, Belmont lake. 29

Nc. 4

shows twinning lamellæ. On the east shore of the lake, north of Wilson bay, there is a bed of quartzite or greywacké about 100 feet wide. It has a pinkish brown color, and consists of angular fragments, one-eighth of an inch in diameter, of blue quartz, orthoclase and plagioclase set in a fine-grained matrix of the same minerais together with a ilttle calcite, sericite and iron oxides. The rock passes to the east into a dark grey, finely banded slate, consisting largely of greenish brown mica and subordinate quartz, epidote, calcite, zoisite and iron oxides. This rock then passes into a congiomerate, the position of which is shown on the map.

Siate-like rocks occur on the east shore of Belmont lake between Green island and Crow river. They appear to be a fine-grained facles of the greywacké and are often very finely banded or bedded, the bedding being due to Interbanding of coarse and fine material. Thin sections show the slate to be made up of a fine-grained matrix of dark-colored mica, quartz, feidspar, calcite, and iron oxides. In this matrix angular fragments of quartz and feldspar occur. The conglomerate on Big island is sometimes interbedded with slate, but it has not been found practicable to show it with a separate color on the map. Along the northwest shore of this island the siate is well exposed, and consists



Fig. 12.-Greywacké, Hastings series, showing bedding. Beimont lake.

of brown mica, muscovite, quartz, chiorite and iron oxides. On the east shore of Belmont lake, one hundred yards south of Crow River point, a narrow band of blackish brown state is interbedded with coarse conglomerate, the latter containing a light-colored bouider of "eozoon," Fig. 5; the conglomerate here was referred to in a preceding paragraph. This interbedding of coarse boulder conglomerate and slate shows that conditions of deposition must have rapidly changed during Hastings time. The state on the west part of island No. 27, one of the Twin Islands, is very fine-grained and compact, and consists of grains of quartz and feldspar together with considerable brown mica scales, iron oxides and a tittle calcite. The map does not show this bed on account of the small size of the island, but Fig. 8 is a photograph of the slate, showing its contact with magnesian, crystailine ilmestone of the Grenville series. On the west part of Birch island there occur calcareous slates which have been provisionally classed with the Hastings series; it is possible, however, that they should be grouped with the Grenville sediments.

The state on the east side of the lake, north of Crow river is often impregnated with rhombohedra of ferruginous carbonate.

Nc. 4

1913

ere is a lor, and c, orthowith a k grey, quartz, rate, the

and and en very nateriai. -colored nents of rbedded c on the consists



Belmont h brown t-coiored receding that consiate on compact, wn mica count of s contact of Birch the Hast-Grenville

ted with

The Pre-Cambrian Geology of Southeastern Ontario

Limestone

Limestone does not appear to have formed an important part of the Hastings sediments at Beimont iake but three places where it occurs may be mentioned; (1) At several points on the east shore of the lake, north of Crow river, the slates are interbedded with limestone bands about an inch in thickness; (2) The map shows, at the northeast corner of the lake, near Deer bay, a bed of blue limestone iying in the Hastings greywacké. The relation of this limestone bed to adjacent rocks is not clear. It may be interbedded with the greywacké, which seems the most obvious explanation; or, it may be a long ridge of the Grenville basement on which the Hastings greywacké was deposisted; or, it may be a silce of the Grenville limestone faulted against the greywacké; (3) A band of yellowish brown limestone 15 inches wide appears to be interstratified with the congiomerate and calcareous schist at the north end of Big island, though this may not be the true relationship. An analysis showed this band to have the following percentage composition: insoluble, 9.54; Al₂O₃ and Fe₃O₃, 2.78; CaO, 27.75; MgO, 18.63; ioss on ignition, 41.48.

Certain narrow bands of limestone in the Hastings fragmentai sediments, lying parallel with the strike or schistosity, are clearly of secondary origin.



Fig. 13 .- Amygdaloidal basait, post-Hastings age. Belmont lake.

POST-HASTINGS INTRUSIVES

The series consists of gabbro-diabase, basalt with assoclated ash beds, and basic and acldic dikes.

On the map the rock that is more of the piutonic type is shown in a deeper color than that which possesses voicanic characteristics.

The coarse-grained rock at the Cordova gold mine, at the northeast corner of the map, has sometimes the texture of a diabase and sometimes that of a gabbro, one facies passing gradualiy into the other. It has been, therefore, called the Belmont gabbrodiabase, the word "Beimont" referring to the iake or township of the same name. The feldspar, which is labradorite, is partly decomposed to saussurite and other secondary materials. The other chief constituent is pyroxene, and it is frequently aitered to chlorite and green hornbiende. Pyrite, apatite and titaniferous magnetite or ilmenite are present in the usuai subordinate quantities.

The Beimont basait is a dense green rock, frequently amygdaioidai, Fig. 13, and more rarely scoriaceous or ropy, Fig. 17, showing its voicanic or surface origin. It is almost always fine-grained, but, at times, as for example, in the hills east of Wilson bay and Sawmill bay, on the east side of Belmont lake, it becomes coarsely porphyritic, containing phenocrysts of feidspar an inch or more in length, having both tabular and lath-like outlines. Generally it is too fine-grained to distinguish any of the minerals with the naked eye. Under the microscope specimens seem to consist essentially of plagioclase feidspar, hornblende and magnetite. A mineral with a green color appears to be mica, and is subordinate in quantity. The feldspar is more or less decomposed, but some of it is comparatively fresh. The amygdules average perhaps less than a quarter of an inch,



Fig. 14.-Bombs in ash beds. Belmont lake.

but some are microscopic while others are an inch in diameter. The minerais filling the amygdules are quartz, epidote, chlorite, calcite, magnetite and rarely biotite. Quartz and epidote are most common.

Associated with the basait there are restricted areas of volcanic tuff or breccia, the fragments of which are angular or sub-angular and are made up of fine-grained basic lavas or more acid fine-grained rocks. Some of these fragments, a foot or more in diameter, shown in Fig. 14, are bombs; they are round or oval in outline, possessing a pistachio-green color, and are made up largely of epidote, together with small quantities of biotite, calcite and magnetite.

Along the east shore of Belmont lake, a short distance north of Sawmill bay, the best exposure of the fragmental facies of the lava, observed in the area, is to be seen. It consists of consolidated ash beds or tuff, containing bombs a foot or more in diameter, Fig. 14. Large boulders of the tuff lie near the shore and similar material in place is to be seen in a wooded hill near at hand.

1913

and more is aimost and Sawcontaining h-like outthe naked e feidspar, ca, and is e of it is an inch,

·

fiiing the Quartz and

reccia, the ined basic r more in ssessing a quantities

i bay, the o be seen. diameter, piace is to

The Pre-Cambrian Geology of Southeastern Ontario

Generally speaking the basait and gabbro are distinctly massive, but attention may be called to the fact that they have been rendered schistose in places. The gabbro-diabase at the Cordova mine has in a few cases a gneissoid structure.

The contact between the gabbro-diabase and the basait is of interest. One rock passes gradually into the other in a distance of two or three hundred feet, but the transitional facies and also the normal gabbro-diabase and basait have been much brecciated, and the cracks have been filled with apilte and micropegmatite. It would seem that this acidic material represents the last phase of the cooling gabbro-disbasebasait mass. The apilte, which is really at times a medium-grained granite, is ofter dark in color, due to the presence of hornblende. Several of these acid dikes are shown on the map. A well exposed contact showing the relation between the gabbro-diabase and the basait occurs on iot 17 in the second and third concessions of Beimont township.

The gabbro-diabase solidified at some distance below the surface of the earth and is merely a deep-seated part of the basait.

The following table shows the composition of a sample of the basait, or "trap" rock as it is commercially known.

910	 47.14
A1 O	 14.00
Fe O	 10.84
FeO	 12.03
MgO	 2.6
CaO	 9.6
Na.O	 1.6
K.O	 1.0
H.O	 1.5

Three silica determinations were also made of other parts of the basait, giving 42.00, 43.76 and 46.54 per cent., thus showing the basic nature of the rock.

The map shows several diabase or other basic dikes, which cut the congionerate, crystalline limestone and Keewatin green-schist. One of these on the west side of Big island is dark green, medium in groot, and contains glistening flakes of mica. Under the microscope it is seen to be many up essentially of biotite, and calcite, together with muscovite, quartz and some feidspar; many of the minerals appear to be secondary. Other dikes are fresher than this. One on the west shore of Belmont lake is fine-grained and dark green in color and shows a diabasic texture. Under the microscope it is seen to consist largely of green pleochroic hornblende. Flagicclase occurs in rods and stout prisms and has crystallized out before the ferro-magnesian mineral. There is also present epidote, brown mica, serpentine, and limenite partly altered to leucoxene. Another specimen has about the same composition but does not show the ophitic texture.

The gabbro-diabase series is important from the economic point of view, as in it at Cordova are the auriferous veins of the Cordova mine. Moreover, at two or three piaces, where the gabbro-diabase has intruded the crystalline limestones and associated rocks, there occur bodies of magnetite, such as those at the Biairton mine on the shore of Crow lake, to the east of the borders of the map of the Beimont iake area, and at the Beimont iron mine, immediately south of Cordova. The *t* ner-grained variety of the rock makes good road material

PALEOZOIC SYSTEM

The Paieozoic system is represented by horizontal beds of Ordovician, Black River, limestone, with usually, at the base, calcareous sandstone often of a red color due to the presence of iron oxides. At other times the pure limestone rests directly on the pre-Cambrian rocks and holds a few angular fragments of them.

Analysis of Paleozoic Limestone

A sample of limestone from a small qual vy just east of Havelock was found to have the following chemical composition, showing it to be, like most Black River .!!nestones, low in magnesia:*

Lime		
Magnesia		0.7
Ferric oxide		
Suiphur trioxide	* * * * * * * * * * * * * * * * * * * *	0.24
Carton dioxide		40.71
.088		
Silica		1.90
Tetal		



Fig. 15.—Greenstone of Keevetin series in which the amygdules are still preserved. Lot 25, concession 6. Belmont township.

Relationships

Relation of Grenville series in the Keewatin.—The Keewatin green schists, originally essentially volcanic rocks, are considered to form the basement. On the ropy, tufaceous and uneven surface of the Keewatin were deposited sediments now represented by calcareous quartz-mica schist, iron formation, dolomitic limestone, and finally by pure limestone. No erosion unconformity preceding that immediately below the Hastings series has been observed. The deposition of the older sediments, including the iron formation and dolomitic limestone, probably closely followed the submarine iava flows of the Keewatin. The purer or non-dolomitic limestone is the youngest of the pre-Hastings

• Ont. Bur. Mines, Vol. XIII, Part 2, p. 98.

t

1913 The Pre-Cambrian Geology of Southeastern Ontario

sediments, and was deposited towards the close of a prolonged period of submergence which began with the Keewatin lava flows and ended with the deposition of the lin.estone.

Certain schists of indefinite character lie between the magnesian limestone and the Keewatin. They are considered to represent a co-mingling of sediments and voicanic rocks, the former having been deposited on the uneven, ropy and vesicular surface of the latter. Intense dynamic metamorphism has produced schists difficult to describe but which are now represented by calcareous quartz-mica schists or slates, and probably were originally, in part, quartzites or greywackés. These schists may be seen in Contact bay at the southwest end of Beimont lake, and at Roddy bay, near the mouth of the North river. We have not been able to find any evidence which would tend to show that the Keewatin groenstones are in intrusive ontact with the Grenville sediments; hence, it is inferred that the greenstones formed the basement on whic', were deposited the Grenville sediments.

Kelation of Hastings series to Keewatin and Grenville.—The Hastings congiomerate, quartzite and siste were deposited unconformably upon the surface of the Keewatin and Grenville series. The evidence for this statement is twofoid: (1) The Hastings series is less altered or metamorphosed than the Keewatin and Grenville, (2) The conglomerate holds pehbles of some, but not all, of the older roc! is exposed in this area. The



Fig. 16 - Pebble of crystalline limestone of Grenville series in Hastings conglomerate. Belmont lake.

water-worn pebbles of crystalline limestone, Figs. 11 and 16, which occur in the conglomerate, are similar to the underlying limestone, proving the unconformity between the two series. But perhaps the most convincing evidence consists in the occurrence of pebbles and boulders of what we have called "eozoon." Figs 4 and 5, which cannot be mistaken for anything else. These "eozoon" forms, which have been described in this report, occur in the Grenville limestone, and their presence as pebbles and boulders in the conglomerate is proof of the erosion interval between the conglomerate and crystalline limestone. The pebbles of red chert and jasper are similar to the iron formation which occurs at the northwest corner of Beimont iake, and it is probable that they have been derived by erosion from that formation.

The conglomerates at Belmont lake now rest, in so far as can be seen, wholly on crystalline limestone, but in the Actinolite-Cloyne area, described in later parts of this report, they have been found in tual contact with most of the pre-Hastings rocks. At Belmont iake the basal member of the Hastings is sometimes congiomerate and at other times slate. Thus on the west part of Big island, at the most western point near the shore, the conglomerate may be seen resting directly on the Grenville crystalline limestone. The two series pass into each other in a few feet, the congiomerate holding occasional limestone pebbles derived from the underlying limestone. 'bout 300 yards

No. 4

d to have mestones,

riginaily

ufaceous

d by cal-

ure lime-

gs series

ormation

s of the

Hastings

35

Nc. 4

southeast of here, and to the south of a knoll of crystalline linestone, since source! feet thick is succeeded by conglomerate, but it is not known whether or not this state rests directly on the limestone without basal conglomerate, since the contact is not exposed. It is probable, however, that on this island conglomerate was first deposited and was followed by slate and then by a second bed of conglomerate.

The east side of Birch island is composed of quartzose, crystalline limestone, on the western flank of which rests Hastings congiomerate, the contact between the two being drift-covered.

Slate of the Hastings series may be seen resting directly on the Grenville limestone at several points, including the following, (1) West Twin island, No. 27, is made up largely of crystalline limestone, with the exception of a narrow strip of slate on the west side, Fig. 8. The latter is in vertical position and rests against the limestone, holding a few pebbles of this rock. (2) On the cast shore of Belmont lake, opposite the south



Fig. 17 -Scoriaceous or ropy facies of post Hastings Easalt, Belmont lake.

end of Green island, the limestone and slate may be seen in sharp contact at the water's ϵ dge, there being no congiomerate present. (3) South of this place a few hundred yards ine-grained, bedded greywacké and slate rest on each flank of a long rib of magnesian limestone. At one point there is present a doubtful conglomerate, holding fragments of limestone. (4) The second patch of limestone on the shore, north of Conglomerate point, is shown on the map. Against this limestone rests fine-grained slate or schist of the Hastings series.

In the Belmont iake area the presence of water-worn fragments of igneous rocks, iike quartz-porphyry, shows that somewhere part of the basement on which the Hastings rests must have been composed of these types, but if such basement does exist it is covered by later formations, or completely eroded.* This facles of the basement has, however, been found farther to the northeast in the Actinoite-Cioyne are².

* A similar phenomenon has been observed in connection with the pre-Cambrian rocks of Scotiand, certain pebbies in the Torridonian sandstone having been derived from rocks not now known to occur in the region. See "The Geological Structure of the North-West Highiands of Scotiand," p. 5, Memoir of the Geological Survey of Great Britain.

Ne. 4

1913

and was

e, on the wo being

imestone made up the west , hoiding he south

e water's red yards agnesian ments of ate point, st of the

us rocks, Hastings tist it is tent has,

ian rocks om rocks orth-West

The Pre-Cambrian Geology of Southeastern Ontario

It may be added that it is necessary to exercise care in distinguishing squeezed or drawn-out pebbles of crystalline limestone in the conglomerate from secondary calcite or dolomite.

Relation of post-Hastings intrusives to Keewatin, Grenville and Hastings ser.es.— These intrusives, which are composed of gabbro-diabase, basait, and basic and acid dikes, are younger than the Keewatin, Grenville and Hastings series. Intrusive contacts of the gabbro-diabase with the crystalline limestone may be seen north of the school house of Cordova village, at the northeast corner of the map and elsewhere. North of Round lake several oval or round masses of gabbro intrude the quartz-feldspar gnelss.

Dikes of altered diabase intersect the Hastings series. Three of these dikes, cutting the congiomerate, have been mapped on Big island. Similar dikes intrude the crystalline imestones; (1) on the west side of Belmont iake, north of the North river; (2) on Sammy and Silver islands; (3) on lot 19, in the second concession of Belmont township, and at other places. These dikes also cut the Keewatin green schlsts. One of them is shown on the map in Clark bay at the southwest part of Belmont iake.

The basalt has been found in intrusive contact with the older rocks at the following places among others: (1) On the east part of lot 17 in the second concession of Belmont township; here the basalt has altered the crystalline ilmestone to a rock which is composed largely of garnet, and subordinate amounts of epidote. (2) North of Wilson bay on the east side of Belmont lake; the basalt, which is here sometimes scorlaceous and ropy, is in littrusive contact with steepiy dipping beds of the Hastings congiomerate.

The acld dikes, which as already explained, are the end phase of the cooling gabbrodiabase-basait mass, intersect the crystalline ilmestone and the Hastings conglomerate. They may be seen to cut the latter rock about 300 yards northwest of the Belmont iron mine. On the north part of lot 20 in the first concession of Belmont township the dikes are coarse granite-pegmatite in places.

Relation of Paleozoic to Pre-Cambrian.—The Paleozoic rocks, represented by horizontal beds of Ordovician, Black River, limestone, rest with great unconformity on the pre-Cambrian.



THE ACTINOLITE-CLOYNE AREA*

INTRODUCTION

The Actinolite-Cloyne area occupies a beit of coun' y thirty miles long and about eight miles wide, the map being the largest of the seven that accompany the report. It stretches in a northeasterly direction across three counties, namely, Hastings, Addington and Frontenac, and lies immediately to the east of the Madoc area. The outline of the map was determined solely by the remarkable form of the beits of Hastinga congiomerate which occupy the central parts of the area. One of these belts is about twenty-two miles iong and a mile wide at the widest part. The congiomerate has been referred to by the early workers, including Logan. Murrsy and Vennor, but no attempt has hitherto been made to connect up the isolated outcrops, a few of which were briefly alluded to by these writers. The stratigraphic significance of the congiomerate "as not appreciated. References to the literature are given on preceding pages.

The Keewatin series consists of green schists which, at the northeast part of the map, pass into typical pillow lavas, Fig. 20, thus proving the igneous origin of these schists. The order of deposition of the Grenville sediments, which rest on and are younger than the Keewatin lavas, has been determined in this area as well as at Belmont



Fig. 19.-Channel of Skootamatta river through crystalline limestone at Actinolite.

lake. The basai members of these sediments consist of quartzite and greywacké, together with at times rusty schists and jaspilyte; these rocks are succeeded by iimestones. The Keewatin and Grenville series were intruded by Laurentian granite and syenite, and, after a prolonged period of erosion, the Hastings conglomerate was laid down on the three older seri. of rocks, namely, Keewatin, Grenville and Laurentian.

It will be noted that our map shows that much of the area consists of Laurentian granites and gneisses, but it is possible that some of the rocks mapped as Laurentian may be intrusive into the Hastings conglomerate. When a granite has not been found In contact with the Hastings conglomerate it is difficult to determine its stratigraphic position.

Intruding the Keewatin, Grenville, Laurentian and Hastings are granite, pegmatite, basalt, diabase, and other rocks.

The description of the area brings out several facts that, heretofore, have not been recognized, viz .: the presence of Keewatin rocks, the order of deposition of the Grenville sediments and their relation to the Keewatin, the presence of an older granitegnelss (Laurentian) and a younger acidic group (Moira granite), and finally the age relations of the conglomerates and other sedimentary rocks of the Hastings series.

The Paleozoic is represented in the area by Biack River li." 1 .th basai sandstone.

No. 4

1913

8

the

2

1

3

* The village of Actinolite was formerly known as Bridgewater.

ROCKS OF THE AREA

The rocks of the Aclinoitte-Cloyne area are classified by the authors as follows:

Pleistocene

GLACIAL AND RECENT

Bouider clay, sand and gravel.

Paleozoic

ORDOVICIAN

illack River llmestone, with basai sandstone and eonglomerate.

(Great unconformity.)

Pre-Cambrian

POST-HASTING : INTRUSIVES

Diabase, grey feisite, . pira granite, coarse granitepegmatite.

(Intrusive contact.)

HASTINGS (TEMISKAMING ?) SERIES Congiomerale and quartzite, in part altered to mice-schist and gneiss.

(Unconformity.)

LAURFINTIAN

Feisite, partly altered to sericite-schist or gneiss, gncissoid granite and s/enite, quartz-porphyry, feldspar-porphyry.

(Intrusive contact.)

ORENVILLE SERIES

Non-magnesian and magnesian crystailine limestones. iron formation (handed ehert, jasper, or granuiar quartz). Rusty schist. Grey gneiss, quartz-miea schist, greywacké, quartzite.

KEEWATIN COMPLEX

.EX ifornblende-schist, ellipsoidal hasalt, and other rocks.

The rocks will be described, beginning with the oldest series.

THE KEEWATIN COMPLEX

The Keewatin series in the Actinolite-Cloyne area, like that at Belmont lake, consists of hornblende and chlorite schlsts having a green color; hut other rocks occur, including ellipsoidal and amygdaloidal basalt, greyish-green, hornblende gnelss of intermediate composition, and serpentine rock. The greenstones have for the most part recrystallized, although to the northwest of Actinolite they are occasionally massive and retain what appear to be original feldspar crystals. The hornblende and chlorite schlsts pass by insensible gradation into pillow lavas, thus proving their igneous origin; while these lavas still retain their pillow structure, they, on the other hand, appear to have entirely recrystallized. The rocks are generally impregnated with calcite or dolomite, and along certain zones are garnetiferous.

North of the village of Cloyne, along the Addington road, and on the shores of Loon iake, which is about three miles northwest of the village and heyond the confines of the map, fine and coarse-grained hornblende schist and gneiss are exposed. On the northeast shore of Loon lake these rocks are intersected by numerous narrow dikes of feisite. Between Cloyne and the south end of Mazinaw lake, which lies two and onehalf miles north of Cloyne, the greenstones gradually become grey in color and pass

liows:

istone and

se granite

altered to

or gneiss, s-porphyry,

'ine iimegranular

cké, quart-

and other

iake, conbeks occur, as of intermost part ly massive ad chiorite ir igneous ther hand, mated with

es. of Loon ines of the the northdikes of o and oneand pass 1913 The Pre-Cambrian Geology of Southeastern Ontario

into grey meases, having a well-banded structure in places. The banding seems to be due to original bedding; thus these rocks are more properly classed with the Grenville series, and probably represent sediments which were deposited on the surfaces of the pillow lavas.

At Harlowe, which lies southeast of Cloyne six miles, the greenstone series is represented by a diorite-like gneiss, or iornblende gneiss, in which are sometimes developed sones of garnets. Northwest, nor'h and northeast of Harlowe, the rocks vary from basic to intermediate in composition, and from grey to green in color. There is also a subordinate amount of intrusive, medium-grained granite or felsite. It may be that some of these grey gneisses are altered Grenville sediments; or, on the other hand, very highly metamorphosed greenstones or ac'd iavas. The metamorphism could be due to the great intrusion of granite gneiss at Guil lake.

About a mile and a half south of Cioyne, near what is locally known as Bishop Corners, there is a small schoolhouse, immediately southeast and north of which are jow hills, well exposed, of ellipsoidal basalt, or pillow lava, often containing considerable quantities of calcium or magnesium carbonates. Amygdules occur around the border of the ellipsoids, as is commonly the case in similar rocks elsewhere. The pillow structure, Fig. 20, is similar to that in the Keewatin basalts at Coabit or Porcupine, and may be seen, with more or less distinctness, over an area of some two square miles; but, as the more metamorphosed parts are approached, the structure gradually dissprears. Some three hundred yards south of Bisher Corners the basalts are amygdaloidal, though the ellipsoidal structure is not seen. The amygdules are filled with quarts, calcite and chlorite.

At Filinton areas of green schists occur, resting in and invaded by Laurentian granite and syenite. Twelve miles southwest of Flinton, in the vicinity of Actinolite (Bridgewater), the greenstone is a calcureous, fine-to-coarse-grained hornblende schist, rarely showing ellipsoidal structure. Traces of the ellipsoids were, however, observed about two and a haif miles west of the village, at a point seventy-five yards northwest of the bridge crossing Black creek. Thin sections of the hornblende schist, that occurs one mile northeast of Actinolite, show the rock to consist dominantly of green hornblende, together with clear grains of quartz and feidspar. A little magnetite and calcite occur. The hornblende sometimes has a polkliitic texture due to the presence of quartz or feidspar inclusions.

Northeast of Actinoiito two or three miles, the greenstones are sometimes altered to actinoiite and serpentine, which have in past years beer ground and used for roofing material.


It may be that parts of the areas mapped as Keewatin include intrusions of basic igneous rocks which are later in age than the Grenville acries pext to be described.

THE GRENVILLE SERIES

The Grenville series in this area is divided into four groups, which are presumably of sedimentary origin, viz.: (1) Magnesian and non-magnesian crystalline limestones, (2) "Iron formation" (banded chert, jasper or granular quartz), (3) Rusty schist, (4) Grey gneiss, quartz-mica schist, greywacké, and quartzite. On the Actinolite-Cloyne map, groups (1), (2) and (4) are shown by distinctive colors, while on the large scale map showing the iron pyrites deposits near Queensboro, the rusty schist, Eroup (3), is also separated from the other rocks by a color.⁶ These rocks, which sometimes retain bedding planes, constitute a thick sedimentary series which rests on the Keewatin green schists.

(1) Crustalline limestones.--Five important areas or beits of ilmestone are shown on the map. The first iles in the southwestern corner of the sheet; in it are found the Henderson and Connoliy taic mines. The second beit iles in the vicinity of Actinolite and has a width at its widest part, measured across the strike, of a mile and a

*Map No. 22e.



The Pre-Cambrian Geology of Southeastern Ontario 1913

quarter. The third is shown near the northeast part of the map, to the south of the vijiage of Cioyne. The fourth occurs south of Hariowe post office, and the fifth southwest of Queensboro. The ilmestones, many of which are magnesian, vary from coarse to fine in grain and weather to various tints of brown, grey and blue. Those having brown colors are highly magnesian, and those having blue or grcy colors are generally low in magnesia. At times as much as 50 per cent. of silica is present, occurring in bands and irregular vein-like areas, sometimes showing "eozoon" structure similar to that already described at Belmont lake, Fig. 4, and Madoc. The rocks on und south part of lot 1, in the third concession of Elzevir, resemble the magnesian limestone at Belmont lake. On the east part of the same iot there are present bands of actinolite or tremoiite in the limestone. Sometimes the limestones have a banded structure, as may be seen immediately behind the hotel at the viilage of Actinoiite. For the most part the banding is not marked, though it may be present in vague outiines. It is difficult to determine whether the banding is due to original bedding or to pressure.

The following results of analyses, made from different portions of the limestones, show that many of the samples are dolomitic:-

1	CaO	MgO	Loss on Ignition	Insoluble	Fe ₂ 0,	80 ₉
1	51.96	0.64	41.48	4.49		
2	47.49	6.82	43.91	1.14	.56	.18
3	27.90	17.25	41.96	9.16		
	45.53	1.08	37.94	12.50		
45	40.44	1.99	34.59	21.10		
6	51.96	2.79	43.06	1.75		
6	51.96	2.90	42.78	1.79		
8	53.64	.99	42.92	2.54	.34	.34
9	29.90	19.13	45.50	3.20		
	30.15	17.72	45.16	2.70		
10 11	29.84	19.64	44.10	3.17		
	30.95	18.28	43.12	4.04		
12	50.35	2.01	42.28	4.90		
13 14	30.47	20.53	43.48	1.18		

1. Fairly coarse-grained limestone, weathering grey, but having on fresh fractured surfaces a greyish white color with a faint suggestion of very paie blue. Immediately behind the hotei at Actinolite.

2. Harrison's quarry, Actinoiite.

3. Grey to brown-weathering limestone, south part of lot 1 in the third concession of Elzevir.

4. Medium-grained, grey to slate-colored limestone, onc mile northeast of Actinolite. 5. Medium-grained, brown-weathering limestone, east side iot 1, in the second concession of Elzevir, beside Queensboro road.

6. Medium-grained, white ilmestone, Hastings quarry (formerly Ellis quarry), beside railway track one and a quarter miles south of Actinolite.

7. Same iocality as number 6.

8. Same locality as number 6.

9. Brown-weathering limestone 100 yards east of Hawkins bay on the Moira river, from a prospect pit.

10. Brown-weathering limestone one-quarter mile east of Bishop Corners.

11. Grey to brown-weathering limestone, 650 yards south of Bishop Corners, on Addington road.

12. Grey limestone, one and a haif miles east of Bishop Corners.

13. Bluish band of iimestone, twenty feet wide, in doiomite; same iocaiity as number 12.

14. Grey ilmestone, same locality as number 12.

(2) Iron Formation .- Between Harlowe and Bishop Corners the map shows six bands of so-called "iron formation," colored carmine; the largest has a length of a

4 B.M.

Two miles south of the village of Cloyne, and 200 yards east of the ad. township of Barrie, Frontenac county.

road. 1

Keewatin age. Addington ro

jo AVA

Pillow

20.

Fig.

mile and a half and a maximum width of 250 feet. It is difficult to give this rock a specific name. Thus, it might be described by different writers as coarse chert, granular quartz, or quartzite. Although much of it is too coarse in grain to be called a chert, nevcrtheless that term will be found convenient in describing the rock. It is usually grey in color, though sometimes having a light pink or reddish-brown tint, due to the presence of iron oxides. The rock generally has a banded or bedded structure, similar to the Keewatin iron formation, and is of the same nature as the iron formation at Belmont lake, but is lighter in color, coarser in grain, and contains only small amounts of iron oxide. Thin sections show the rock to be made up of interlocking grains of quartz, together with subordinate sericite, iron oxides and a little iron pyrites. Its appearance under the microscope resembles somewhat the quartz-mica schists or quartzite schists described under group (4) below. A chemical analysis of the rock from the larger band west of Harlowe gave the following result:—

SiO2																																											•			8	7.	05	5
Fe ₂ C	. '		•	•	•	•	•	•	•	•	•	•	•	•	•••	•	•	•			Ī	·	Ī	Ĩ															• •								2.	05	5
FeQ	3		•	•	•	•	•	•	• •	•				•	•	•	•	•	•	•••	•	•	•	•			•	·	•	·																	1.	23	3
FeO		•	• •		•	•	•	•	•	•	•	•	•	•	•	•	•		1	•	•	•	•	•	•	• •		•	•	•	•	•	•				Ī	Ĭ				ľ					5	52	,
A1,0	3				•	•	•	•	•	•	•	•	•	•	•	•	• •	• •	•	•	•	٠	•	•	• •	• •	•	•	•	•	•	•	•		•••	•	•	•	•	• •	•••	•	•	•				1(
CaO		•	•						•		•	•	•	•	•	•	•	• •		•	•	•	•	•	•	• •		•	•	•	•	•	•	•	• •	•	•	•	٠	• •	• •	•	•	٠					
MgC)																					•	•			•		•	•		•	•	•	•		•	•	•	•	•		•	•	•				34	-
Na ₂ (.	Ī			-	-																																									0.	8	3
K20	,		•			•		•	•	•	•	•	•	·	•	•																															1.	5(D
K ₂ O		•	•		•	•		1	•	•	•	•	•	•	•	•	•	•				•	•	•	•	•	• •			•	•	•	•	•													ni	11.	
CO_2		•	•			•	•	•	•	•	•	•	•	•	•	•	•	•	•	•	•	•	•	•	•	• •	•••	•	•	•	•	•	•	•	• •	•	•	•	•	•	• •	•	•	•				1	
s.	• •		•	•	•	•	•	•	•	•	•	•	•	•	• •			•		•	•	•	•	•	• •	• •	•	•	•	• •	•••	•	•	•	• •	• •	•	•	•	•	• •	• •	•	•					
H ₂ O																			•	•				•	•	•	•			•	•	•	•	•	•	• •		•	•	•	•	• •		•			1	. 5	ð
																																													-				-
	m		.+	_	1																																					• •				10)0	. 2	7
	1	U	1L	a			•	•	• •	• •	•	• •		• •	•	٠	•	•	•	•	•			•	•			1																					

(3) Rusty Schists.—South of the village of Harlowe a few hundred feet, and east of Bishop Corners the same distance and also southwest of Queensboro, are bands of fine-grained, rusty schists a hundred yards, more or less, in width. They are similar to the rusty schists at Gilmour, chemical analyses of which show them to be of sedimentary origin, page 85. The rusty color is due to the decomposition of iron pyrites or pyrrhotite. At Harlowe these schists lie in the greenstone, the strike of the rocks coinciding. At Bishop Corners they are associated not only with the greenstones, but with the crystalline limestones, and there is evidence here to show that the rusty schists are a facies of the iron formation (banded chert), since the one passes into the other.

These rocks are of economic importance at the pyrite deposits southwest of Queensboro, where a narrow band has been mapped in detail by P. E. Hopkins. The map accompanies this report. A deposit of pyrite on the Canadian Sulphur Ore Company's property occurs near the contact of this rusty schist and an intrusive body of feisite. The rusty schist here is interbedded with quartizte and greywacké.

(4) Greywackć, Quartzite. Grey Gneiss, Quartz-Mica Schist.—Under this heading have been grouped, for convenience of description, several varieties of schistose and gnelssold rocks of sedimentary origin which include grey to brownish or greenish colored gneiss, quartz-mica schist, garnet schists, quartzite, schists. quartzite, greywacké, and more rarely, dark green amphibolite. The gneiss and schist are believed to have been derived by metamorphism from greywacké, quartzite and other sedimentary rocks. These rocks are all more or less calcareous or dolomitic, and they pass into each other generally by easy gradations. It is possible that parts of the lighter colored coarser-grained, grey gnelsses may be a facies of the Laurentian granite gnelsses, as, for example, on lots 2 and 3 in the sixth and seventh concessions of the township of Elzevir, and again on lots 7, 8 and 9 in the twelfth and thirteenth concessions of the township of Hungerford. It is likewise possible that parts of the calcareous amphibulite are more closely related to the Keewatin greenstones than to the Grenville series

44

No. 4

The Pre-Cambrian Geology of Southeastern Ontario 1913

Some of the quartzites and quartz-mica schists may be metamorphosed Hastings sediments. But, on the whole, this group has a distinctive enough appearance in the field to permit of its separation on the geological map. Moreover, pebbies of quartzite, quariz-mica schist, and grey gneiss occur in the Hastings congiomerate.

The quartzite and greywacké at the Canadian Suiphur Ore Company's property, southwest of Queensboro are well bedded, and are interbanded with the crystalline ilmestone. A thin section of a greywacké near this mine shows the rock to have a fragmental texture, and to consist of angular grains of quartz and feidspar set in a matrix of the same minerais. This fragmentai texture is not, however, often observed under the microscope. Parts of the quartzite resemble the so-called "iron formation," described under group No. 2 above.

Thin sections, Nos. 356, 357, 358, of the quartz-mica schist, about a mile northeast of Actinoiite and immediately southeast of the road, show the rock to consist largely of interiocking grains of clear quartz, often showing little or no wavy extinction.

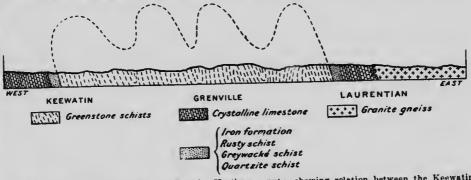


Fig. 21.—Cross-section in Elzevir township, Hastings county, showing relation between the Keewatin and Grenville series. Beginning on the west, the section passes through the property of the Canadian Sulphur Ore Company near Queen-boro, and thence continues essterly to a point one mlle northeast of the village of Actinolite. The Keewatin pillow lavas, now largely altered to green schists, form the formation, and, finally, at the top of the series, crystalline limestone. The Grenville sediments are closely and intriately infolded in the Keewatin lavas; erosion has left only the lower parts of one of the major folds of sediments resting on each side of the greenstone. The felsite, intrusive into the sediments on the western part of the section, is not shown. As in the Belimont Lake area, the lower part of the crystalline limestone is high in magnesia, while the higher part is low in this constituent. The section, which is not drawn to scale, should be compared with Section A B F on the Actinolite-Cloyne map.

Brown biotite or sericite, or both of these micas, are present in varying amounts, and give the schistose texture to the rock. Magnetite and calcite also occur. A thin section, No. 355, of a quartzite schist, occurring about two hundred yards east of the abandoned raiiway bridge over the Skootamatta river at Actinoiite, shows the rock to consist of interiocking grains of clear quartz, with subordingic pericite.

Mica schist occurs at the south edge of the Hastings congiomerate in Kaiadar township. on lots 13, 14 and 15 in the second and third concessions. This schist may be a Grenville sediment, because the granite appears to be intrusive into it on iot 13 in the second concession, on the east side of Stony creek.

THE LAURENTIAN

Gneissic Granite.-The Laurentian of southeastern Ontario has been defined by the International Committee as the great masses of gneissic granite, also known as the Fundamentai gneiss, which invade the Grenv!'le series.* However, the age relations of these granite masses were not definitely determined by the Committee, and the authors believe that certain of them are younger than the Laurentian and are of Moira or post-Hastings age. The petrographic characters of the granites, which occur in the form of bathoiiths in Haiiburton, Peterborough and Hastings counties, have been fuily described by Adams and Bariow.† In mapping the Actinoiite-Cioyne area a grey granite gneiss of uniform character was found in the southeast part of the area. It is classed as

Journal of Geology, Vol. 15, 1907, pp. 191-217.
 † Memoir No. 6, Geol. Survey of Canada.

No. 4

s rock a granular a chert. s usually ue to the e, similar nation at amounts grains of ites. Its or quartock from

, and east bands of re similar be of sedion pyrites the rocks stones, but the rusty es into the

of Queens-The ins. Ore Comve body of is heading istose and r greenish tzite, greyre beiieved edimentary s into each er colored, sses, as, for ownship of ions of the

is amphibo-

ville series.

Laurentian, because pebbies similar to it have been found in the overlying Hastings conglomerate and because it does not invade the latter sediment. The gneiss is exposed for many miles, commencing at the northeast end of the map and continuing southwesterly, just to the south of the village of Actinoiite, thence southerly towards the town of Tweed, where it is covered hy horizontally lying linestones of Paleozoic, Ordovician, age. In the area southeast of Actinolite the gneiss has a pink or pinkish-grey color, becoming dark and basic in certain areas, especially near its contact with the Grenville series.

The northwest part of the map is also extensively occupied by the gneissoid granite.

Gneissic Symite.—Ahout a mile and a half southwest and south of the village of Fiinton there occurs an area of gneissoid symite occupying several square miles. The symite is clearly penetrated by dikes from the Fundamental gneissic granite on lot 20, concession 1, Kaiadar township, immediately east of the cheese factory, Fig. 22. It is thus evident that the Laurentian series consists of rocks of at least two ages: (1) a yonnger gneissic granite, and (2) an older gneissic symite. A similar symite outcrops about three miles west of Bishop Corners on the prominent hill westerly from the bridge (locally known as O'Dornell's hridge) over the Skootamatta river. The ~elationship of this symite to the granite is not so clear as that at Flinton, five miles to the southwest.

The gneissie granite south of Hariowe sends dikes of felsite and fine- or mediumgrained granite and quartz-porphyry into the Keewatin green schists. It is therefore certain that these feisite dikes are of the same age as the gneiss, because they may be directly traced into it. In other parts of the Keewatin, however, there occur felsite and quartz-porphyry dikes, which, although they eannot he directly connected with the Laurentian gneiss, may be of the same age, since they are more or less schistose. Examples of these dikes are found, (1) about a mile northeast of Actinolite, (2) on the Addington road near the northeast corner of Kaladar township, and at other places

Pink Felsite and Sericite Schist or Gness.—A fine to medium-grained, pink felsite schist, or felsite, is found southwest of Actinolite. It is evident that this rock is Laurentian in age, because pebbles of it occur in the ilastings conglomerate. West of Hawkins bay it is about one and a quarter miles in width, measured across the strike. As the rock is traced to the northeast towards Actinolite the hand hecomes gradually narrower, until at the Queensboro road it is about 250 feet wide; it rapidly pinches out seven undred yards farther east. At times the rock is more or less massive, but often it is altered to a sericite schist, showing glistening flakes of sericite. Under the microscope several thin sections, Nos. 371 to 375 inclusive, show the rock to consist of quartz, feldspar, sericite and small amounts of ealeite.

An old stone mill, originally a grist-mill, stands near the bridge crossing the Moira river at the point where it leaves Moira lake. Several hundred yards northeast of the mill the felsite schist has been crushed, forming an autoclastic conglomerate.

A composite sample of the felsite schist, consisting of thirteen chips taken at various points for two miles along the strike, gave the following results on analysis:—

Per cent

	A CI CCIIG
SiO ₂	
FeO	4.80
Fe ₂ O ₃ V	
Al ₂ O ₃	. 15.38
CaO:	. 0.49
MgO	. 0.44
Na ₂ O	. 2.68
K ₂ O	. 4.10
H ₂ O	. 1.06

Total		100.19
Total	•••••••••••••••••••••••••••••••••••••••	100.12

The silica content of three other samples of the schist was found to be 72.4, 68.34 and 72.37 per cent., respectively.

「「「「「「」」」」

19911111

No. 4



d granite. village of ies. The on lot 20, 22. it is es: (1) a outcrops from the ~elationles to the

mediumtherefore y may be eisite and with the schistose. e, (2) on er places. nk feisire is Lauren-Hawkins e. As the narrower, out seven t often it the microof quartz.

the Moira ast of the

taken at alysis:-

72.4, 68.34

Granite.—West of O'Donnell's bridge, reforred to above, is exposed for three-quarters of a mile a medium-grained, pink granite. The rock holds large masses many feet in diameter of the syenite, and these inclusions are intersected in an intricate manner by dikes from the granite. This medium-grained granite has not been found in contact with the Hastings congiomerate, hence its relative age, whether i Hastings or post-Hastings, is not known. A few hundred yards west of the village of Fiinton medium-grained granite dikes invade the Laurentian gnoiss, and they also penetrate the syenite to the southwest of Fiinton. Similar dikes are also seen at the schoolhouse at Actinolite invading the Fundamental gneiss. The age of these dike rocks is not definitely known.

It is probable that the areas mapped as Laurentian may contain masses of granite, or granite gneiss, which are younger than the Hastings congiomcrate.

THE HASTINGS SERIES

The map of the Actinolite-Cloyne area shows the distribution of the Hastings sediments, which consist of conglomerate, Fig. 23, quartzitc, mica-schist, slate and gneiss, but in which limestones are not known to occur. About a dozen belts or exposures, extending in a northeasterly and southwesterly direction, have been mapped. The largest of these is about twenty-two miles long, with a maximum width, measured across the strike, of about a mile; other lenses are smaller, being patches a few hundred feet in length. It is probable that all of these outcrops, since they are alike in lithological character and in the extent of their metamorphism, form part of what was once a continuous series, the thickness of which there is no means of approximating. The sediments, like almost all the pre-Cambrian rocks in southeastern Ontario, have been subjected to pressure exerted in a northwesterly-southeasterly direction, causing the matrix to become schistose, and the pebbles to be drawn out so that at times the longer diameters are several times the shorter. The contact of the conglomerates and other Hastings sediments with adjacent rocks is more or less vertical, coinciding with the dip of the schists.

The conglomerate has a grey or pink color, due to the fact that the major part of the rock is made up of pebbles of coarse chert and quartzite, derived from the "iron formation" and quartzite of the Grenville series. While these constitute the main mass of the rock, the following pebbles also occur: granite, granite gneiss, quartz and feldsparporphyry, green schist, felsite, white quartz, black chert (jeweller's touchstone), red jasper and crystalline limestone. Although the number of pebbles of granite and other igneous rocks is subordinate compared with the quartzite and chert, they are, nevertheless, of profound significance, denoting, as they do, the existence of a great unconformity between the granites, greenstones, and other rocks, and the conglomerates. The character of this unconformity is dealt with on following pages, under the heading "Relationships."

Much of the conglomerate and other sediments are now represented by sericite or biotite schist, and gneiss, in which few pebbles can be detected. Quartzite is a common rock in the Hastings series. The members of the series pass gradually one into another. Original bedding in the sediments is seldom seen. Thus, it is not possible to estimate the thickness of this fragmental series. Many exposures occur at various places which will be mentioned in the discussion of the relationships of the series to other rocks.

POST-HASTINGS INTRUSIVES

These intrusives consist of diabase, grey felsite, Moira granite and coarse granitepegmatite.

A diabase dike is shown on the map two and a quarter miles west of Actinolite, and about 300 yards south of the main road. It is from 50 to 200 feet wide, of medium grain, dark in color, and sometimes weathers rusty. Under the microscope it is seen to consist of hornblende, plagioclase and iron oxides. The feldspar, which is fresh, occurs in irregular rods set in the hornblende, producing the ophitic texture.

IBBARN --



se granite-

Actinoiite, of medium is seen to esh, occurs

-quarters y feet in manner i in constings or Flinton penetrate nolhouse

ings sedid gneiss,

or part of the "iron nain mass

sericite or a common o another. o estimate aces which r rocks.

Dikes of altered diabase also occur at the pyrite mines southwest of the village of Queensboro, on the property of the Canadian Sulphur Ore Company.

No. 4

An intrusion of a massive, fine-grained, grey feisite occurs at the property mentioned in the preceding paragraph. This sections examined under the microscope show the rock to consist of the phenocrysts of feidspar set in a fine-grained matrix of quartz or feldspar. In places the rock is brecciated, and in others schistose.

The Moira granite, named after Moira lake, is well exposed on the south and east end of the lake. The rock also occurs in the Madoc area. It is a massive, pink rock, and where it has been subjected to pressure shows slickensides. It is sometimes schistose or gneissold, and contains in places iron oxides. Under the microscope it is seen to consist of quartz and feldspar, much of the latter showing albite twinning lamellæ. Some scattered grains of calcite or dolomite are present.

Dikes, or other intrusions, of coarse granite-pegmatite are of common occurrence.

Relationships

Relation of Keewatin to Grenville.—The Grenville series of this area has aiready been shown to consist of four members: (1) Crystalline limestone; (2) "iron forma tlon"; (3) rusty schist; (4) grey gnelss, schist, quartzite and greywacké. This very ancient series of sediments is so disturbed and metamorphosed that original sedimentary textures have been largely obliterated. The grey gnelsses or schists, as mapped, may include igneous rocks in the form of dikes, silis, or interbedded lava flows, but owing to the general metamorphism none have been recognized; nor has the presence of tuffibeen proved.

The question regarding the basement upon which the Grenville sediments were lak down may now be dealt with.

The structural relationship between the Grenville and Keewatin is shown by cross section A B F, iying about a mile and a quarter west of Actinolite. The greenston schists form a nucleus, or core, on each flank of which occur quartzite, greywack gnelss, schlsts and crystalline limestone of the Grenville series. At the northwest en of the section, near Queensboro, the succession in descending order is as follows: (1 crystailine limestone with minor beds of greywacké; (2) greywacké, rusty schist an quartile; (3) Keewatin greenstone schist. At the southeast end of the section the suc cession is about the same, but the quartzite and greywacké are aitered to schist an gnelss, and in addition there are present lenses of younger, infolded, Hastings con giomerate. Thus it is seen that there rest directly on the greenstone nucleus quartzlt and greywacké, and that this type of sediment is followed by crystalline lime stone. Contacts of the greenstone schlsts and sediments may be seen at both ends o the cross-section, and east and west of the vlilage of Actinolite for two or three miles About a mile northeast of the village, at the side of the Flinton road, the Keewatin gree schist passes into a quartz-mica schist of the Grenvilie series in a few feet. In fact i may be said that this transitional type of contact is characteristic of all the known es posures between the two series, Fig. 21, page 45.

Let us now consider the age relationship between the greenstone nucleus and th sediments on each side of it. In the first place it is clear that the greenstone is not a deep-seated intrusive, or batholith, invading the Grenville sediments. It is volcanic or surface rock, retaining in places an eilipsoidal or pillow structure, and a fine or medium-grained texture. The eliipsoidal structure shows that the green schists probably, were originally submarine lava flows. In the second place, the greenston does not send dikes into the sediments, nor give other evidence of being intrusive int these rocks. It is thus inferred that the quartite, greywacké, and limestone ar younger than the pillow lavas.

There is no evidence, such, for example, as the presence of greenstone fragments is the quartizte, to show that the greenstones in this particular area were eroded befor

I NOVE

viilage of

cope show t of quartz

h and east pink rock, es schistose is seen to g lamellæ.

currence.

nas already ron forma-This very edimentary apped, may but owing nce of tuffs

s were laid

n by crossgreenstone greywacké, thwest end bilows: (1) schist and ion the sucschist and stings conis quartzite liine iimeoth ends of three miles. watin green In fact it known ex-

us and the ne is not a It is a ture, and a ceen schists, greenstone trusive into nestone are

ragments in oded before

1913 The Pre-Cambrian Geology of Southeastern Ontario

the deposition of the quartzite and other Grenville sediments. It is probable that the sediments were deposited directly on the surface of the submarine, Keewatin lava flows.

At Bishop Corners, 21 miles northeast of Actinolite, basic lavas of the Keewatin series, showing ellipsoidal structure and amygdaloidal texture, have already been described. The ellipsoids are remarkably well preserved, Fig. 20, although the rock seems to be altered to secondary minerals, including hornblende and other varieties. Magnesian limestone, rusty schist, iron formation and greywacké or its schistose representative are all exposed between Bishop Corners and Cloyne, two and a half miles to the north. These sediments lie east of the Addington road and rest on the ellipsoidal lava. The greywacké, rusty schist and "iron formation," which are, however, not shown by a separate color on this part of the map, occur between the lava and the limestone, suggesting that "hey were first deposited and were followed by the limestone. This succession is similar to that on section line A B F described above.

Relation of Lawrentian series to Keewatin and Grenville.—The Laurentian granite and syenite are intrusive into the Keewatin and Grenville series. The intrusive character of the Laurentian may be seen at various localities in the Actinolite-Cloyne area. South of Harlowe post office, for instance, on lot 30 in the second concession of Kennebec township, the contact of the gneissoid granite and Keewatin greenstone is exposed a few hundred yards south of the road. Here the granite sends long tongues or dikes into the greenstone, parallel to the schistosity of the latter, producing a banded structure in the rocks not unlike that commonly found in the Laurentian gneiss in various other parts of Ontario. A few of these parallel tongues, or dikes, of granite are first met with in the greenstone; as the granite mass is approached the dikes become more numerous, and, when finally the granite is entered, iong ienses or bands of the greenstone are found enclosed in the granite.

A little west of here, at the northeast corner of Kaiadar township and at the roadside, the granite magma, in place of sending parallel dikes into the green schist, has, on the other hand, partly dissolved the iatter; half digested fragments still remain in the granite. The banded structure has not been produced.

One of the best localities in which to observe the banding caused by the intrusion of granite into the Keewatin-Grenville complex is at Mazinaw lake, which lies two and a haif miles north of Cloyne and beyond the confines of the map. The lake, which is narrow and about nine miles long, is one of the most beautiful in southeastern Ontario. Near the middle of the lake, on the east shore, there is a perpendicular cliff rising some 200 feet or more above the water. On the face of the cliff the Laurentian gnelssoidgranite holds many long lenses of dark-colored gnelss which vary from a foot to 100 feet in width. The latter may be either metamorphosed Grenville sediments or Keewatin greenstones. The rocks dip steeply to the southeast, but, as the north end of the lake i approached, the dip becomes more gentie. It would appear that the granite was forced, in the form of sills or dikes, between the schistose layers of the dark-colored gnelss.

Contacts of the gneissoid granite and greenstone may also be seen two or three miles west of Cloyne, along the east side of the Skootamatta river, where the granite penetrates the greenstone and holds fragments of it.

The intrusive contact is particularly well exposed about three miles northeast of Actinoiite. Here the gneiss contains immense blocks of the Keewatin greenstone.

At the marbie schoolhouse of Actinolite, the granite sends dark-colored dikes into the crystalline illustone of the Grenville series. It may also be observed here that the Fundamental gneiss is cut by medium-grained granite dikes, and that these are intersected again by coarse granite-pegmatite dikes. Thus, at Actinolite four distinct groups of igneous rocks, differing in age, are recognized. These are in descending order: (1) coarse granite-pegmatite dikes; (2) medium-grained granite dikes; (3) gneissoid granite or Fundamental gneiss of the Laurentian series; (4) Keewatin greenstone.

LIBRARY OF THE UNIVERSITY

Ne. 4

West of Actinolite, about a mlie and a quarter, and immediately east of the Queens boro road, on lot 1 in the third concession of Elzevir, a dike from the pink feisite schist, described under the Laurentian series, penetrates the grey gneiss of the Grenville serles.

The syenite of Flinton invades the greenstones. This may be seen about one and s half miles south of the village, near the Skootamatta river.

Relation of Hastings conglomerate to Keewatin, Grenville and Lawrentian serves.-In the Actinolite-Cloyne area, the Hastings fragmental series, consisting of conglomerate quartzite and other rocks, has been found to rest unconformably on each of the following viz.: (1) greenstones and green schlats of the Keewatin series; (2) crystalline lime stone, grey gnelss and iron formation of the Grenville series; (3) gnelssold granite o the Laurentian series. The conglomerate, which holds pebbies of all of these rocks rests on the older series in the form of long, closely infolded belts or lenses, the contact being about vertical. It will be convenient to describe these congiomerate lenses and their contacts with adjacent rocks by beginning first at the southwest corner of the maj and then following the rocks for 30 miles to the northeast.

The first beit is met with on lots 2 and 3 in the eighth, ninth, tenth and elevent concessions of Madoe township, through which the main road between Madoe and Actine lite runs.* The beit is two and a quarter miles long and about one-quarter of a mli wide at its widest point. At the west end it disappears under a covering of heavy drift while at the east end it thins out to a point. On the south part of lot 3 in the nint concession, along the banks of a creek which has exposed the rocks to view, the schistos conglomerate may be seen in contact with a small area of doiomitic limestone of th Grenville series. The conglomerate holds, besides other fragments, elongated pebble of the limestone, proving the unconformity between the two rocks. One of the limeston pebbics has two veinlets of quartz cutting it, but the quartz does not cut the congion erate; the velnlets were, therefore, probably formed in the limestone before the latte was eroded. There may be a fault at the contact of the two rocks. About haif a mil east of here, at the cross-road between the ninth and tenth concessions, lots 2 and 3, good exposure of the conglomerate is to be seen, Fig. 24. Besider, pebbles of limeston several other varieties may be recognized, including quartz-porphyry, fine-grained pln felsite, granitc, red chert or jasper, coarse granular quartz, and mica schist or gneis A few hundred yards to the northeast of this cross-road, near the southwest corner lot 3 in the tenth concession, the schistose greenstone and conglomerate may be seen contect for a few feet, but the metamorphosed character of the junction does not thro light on the relationships.

Southeast of the cross-road about three-quarters of a nile, on the road to the vilia of Tweed, two lenses of conglomerate occur, one on each side of the road. That on the east side is made up largely of chert fragments, some of them jasper-like in appearance About one mile farther south the road crosses the Moira river, parallel to which at at a distance of 100 yards, there is a narrow lens of much disturbed congiomerate abo one mile long. The pebbies are mainly a pink or grey quartzite and chert and the le rests in a schist or gneiss of the Grenville series. Much of this conglomerate, however has altered to a mica-schist in which the occurrence of pebbies is rare, making the li of contact between the two rocks, i.e., Grenville schist and Hastings conglomerate, me or less indistinct. The map shows two small congiomerate lenses, about two hundr

LIBARY AF

^{*} Many years ago ii. G. Vennor described this conglomerate and pointed out the press of imestone pebbles. (Geological Survey of Canada, Report of Progress, 1866-69, page 15 Vennor says: "At the village of Bridgewater [now 'Actinolite] conglomerate layers about in a band of microschist 120 feet thick, having a streaked surface from the alternation grayish and reddish layers. The enclosed perbles afe of red and white quartz, occurring parallel beds, from two inches to five feet in thickness, which are separated by mica-sch layers bolding only a few scattered pebbles. Westward from this a similar band of c glomerate is seen on the north side of the road leading from Bridgewater to Madoc, which appears to me to be a continuation of that of Bridgewater. Here, howev it is a sociated with one of the coarser conglomerate bands rising in large rounded rid: from the field. The matrix appears to be chieffy a black silicions slate, and it is more it, there occurs a conglomerate with a schistose dolonitic matrix, the pebbles themsel sometimes being of dolomite, interstratified with similar black silicions slates."

Ne. 4

he Queenssite schist, Grenville

one and a

n scritts. nglomerate, e following, alline timegranite of hese rocks, he contacts lenses and of the map

nd eleventh and Aetinor of a mile heavy drift, n the ninth he schlstose tone of the ted pebbles e limestone he conglome the latter half a mile 2 and 3, a f llmestone, rained pink t or gnelss. st corner of y be seen in s not throw

b the village That on the appearance, b which and merate about and the lens ate, however, king the line merate, more two hundred

the presence 69, page 157). ayers abound diternation of , occurring in , mica-schist band of con-

band of conladoe, lere, however, ounded ridge it is more or his, but below es themselves 1913 The Pre-Cambrian Geology of Southeastern Ontario



ł Canada ø 2. concession Survey of Car Northeast corner of lot Report of the Geological Fig 24. Mastings conglomerate holding pebbles of crystalline limestone. Mastings county. This conglomerate was described by Vennor in the

53

yards long, lying adjacent to the last mentioned lens; the one which is farthest from

No. 4

the road contains a few grey, granite-gneiss pebbles, one of them about a foot iong. A thin section, No. 369, of the latter shows the pebble to be a blotite granite consisting of quarts, feldspar, some of which shows aibite twinning iamelise, and biotite; it has been crushed, resulting in rims of crushed feidspar surrounding parent grains. This iens of congiomerate is easily reached by an oid road which runs along the northwest bank of the Moira river.

A few hundred yards west of the village of Actinoiite, the second iens of congiomerate and quartitie is exposed. It has a maximum width of a quarter of a mile and may be followe for two and a quarter miles to the west. At the southern edge, about 200 Biack creek, the congiomerate holds several pebbles of granite. A thin yards out. section of o.) of these showed the pebble to be made up of quartz, feidspar and brown mica. The congiomerate is enclosed in a schist or gneiss of the Grenville series. The contact of the two rocks may be seen on the north and south sides of the beit at several points. There is a gradual transition between the two rocks, the transitional part being several feet or more wide; because of this transition the unconformity between the two series cannot be directly proved, and the line of contact shown on the map is arbitrary. There is indirect evidence, however, that an unconformity exists. This consists in the fact that the pink feisite, shown on the map to occur in the form of a long tongue lying south of the congiomerate a few hundred feet, sends a dike into the Grenville schist, proving that the schist is older than the feisite. A few pebbies of the feisite occur in the congiomerate, showing further that both the feisite and the schist are older than the Hastings congiomerate. The feisite dlke referred to occurs on iot 1 in the third concession of Eizevir, about 100 feet east of the Queensboro road; this dike has aiready been mentioned on page 52. The majority of the pebbies in the congiomerate, near this road, consist of pink and grey colored chert or quartzite, often showing fine banding similar to that in the Grenville iron formation. The percentage of silica, determined in fourteen samples of these pink and grey cherts, is as follows:

No.	Per cent.
1	
2	
3	90.06
4	95.22
δ	
6	
7	
8	
9	
10	
11	
12	
13	
14	
19	00.00

The miles eas. West of the 4 most important beit of congiumerate is first exposed about three o. It is about 22 miles iong and a mile wide at its wide. ' point Northbrook, in the north part of Kaiadar township, Addington

o arms which continue northeasteriy until they finally pinch county, it divia out south of Gull lake in the extreme northeast, beyond the confines of the map. The conglomerate rests successively upon rocks of Keewatin, Grenville and Laurentian age and may be seen in actual contact with them at several places. Contacts of Keewatin green schists and Hastings congiomerate occur at the following points: (1) South of Harlowe postoffice, on lot 31 in the second concession of Kennebec, the conglomerate iles sharply against calcareous greenstone schist. Pebbies of the green schist were no observed in the conglomerate. (2) About a mile and a haif north of the postoffice of Northbrook, the Addington road takes a sharp bend to the northeast. Here, on the west side of the road, the conglomerate passes gradually into the greenstone in a few yards

54

thest from t long. A nsisting of t has been his lens of st bank of

f congiom. e and may about 200 e. A thin and brown ries. The at several part being en the two arbitrary. ists in the ngue lying ille schist, e occur in older thau the third as aiready , near this e banding ermined in

bout three ide. ' point. Addington naily pinch map. The entian age, t Keewatin) South of merate lies were not ostoffice of on the west few yards.

1913 The Pre-Cambrian Geology of Southeastern Ontario

(3) At the Golden Fleece mine, about a mile and a half northeast of Flinton the Hastings sediments are in contact with the green schists.⁴ The contact zone has, however, been disturbed and impregnated with quarts and other minerais. Hence not much light is here thrown on the relative ages of the two series. Fine examples of conglomerate occur on the property, Fig. 23,

The iong conglomerate lens or belt, referred to in the preceding paragraph, iles almost whoily in Laurentian gneissold granite and syenite between the village of Actinolite and Flinton. Contacts between the conglomerate and other rocks occupy, for the most part, drift-covered valleys or other depressions, and are therefore difficult to find, but on lot 9 in the first concession of Kaladar township, near Stony creek, the two series are exposed in such a manner that their relations seem clear. The gnessold granite at the contact becomes more distinctly gneissold or schistose, and gradually, in a distaice of a few yards, pebbles of coarse grey quartile or chert appear. There appears to be no evidence that the granite gneiss is in igneous contact with the conglomerate.

Pebbies of gneissoid granite, similar to the Laurentian gneiss, are not of common occurrence in the Hastings congiomerate, but many of them may be seen about four miles easterly from Actinoitie on iots 2 and 3 in the ninth concession of Eisevir township. These pebbies have been drawn out by pressure.

The granite gnelss is also in contact with the congiomerate northeast of Northbrook postoffice, on iot 31 in the ninth concession of Kaiadar township. The nature of the contact is similar to that near Stony creek, just scribed, i.e., there is a gradual transition between the conglomerate and gnelss. The utter graduality gives place to a rock containing pebbles of coarse quartizite or chert. The prominent hill of conglomerate on this lot contains a few pebbles of quartz-porphyry and granite, but it may be noted, that, as usual, chert and quartizite pebbles constitute the dominant part of the sediment. There is no evidence that the granite is intrusive into the conglomerate, but, on the other hand, this same granite invades the Keewatin greenstone about a mile to the east of the iot iast mentioned. The intrusive contact has been described on page 51.

The characteristics of the banded, grey chert of the "iron formation" have been discussed on page 44. Contacts of this formation and the iong iens of Hastings congiomerate, described in preceding paragraphs, occur at the following points: (1) At the Ore Chimney mine, three miles southeast of Cloyne, good exposures of both rocks are found. The conglomerate is made up almost wholly of pebbles which are exactly similar to the chert. The actual contact may be seen at the mine, where the conglomerate lies against the bevelled and eroded edges of the banded chert. This is probably one of the clearest cases of an unconformity in the pre-Cambrian yet discovered in southeastern Ontario. (2) Easterly from here, and about a mile west of Harlowe postoffice, the banded chert is also well exposed. The conglomerate iens, which is 600 yards wide,

^{*} Mr. 14. G. Vennor examined the conglomerates in the vicinity of Flinton in the year ^{*} Mr. 14. G. Vennor examined the conglomerates in the vicinity of Flinton in the year ¹⁸⁷² (Report Ge. Survey of Canada, 15⁷²⁻⁷³, pp. 150-1). Vennor says: "The diorites, green slates, schists ind conglomerates are oarticularly well developed around the village of Flinton, situated on the twenty-first and twenty-second lots of the third and fourth concesslons of Kaladar. Here, much of the rock is a light green slate, graduating into a finely speckled hornblendic schist impresnated with reddish brow garnets. A short distance heyond this village, on the road lending to the Addington rond, the first conglomerate is met with 11 it the pebbles, which are of quartzite, are enclosed in a mntrix of snnd and mica, or micaceous quartzite, and are clearly seen to be flattened out, and elongated along the plane of bedding. They are mostly small, or would appear to be so from an inspection of the mere worn surface of the rock; but, on fracture, the pebbles, which on the surface shew only perhaps a cross measurement of say from a-half to one inch, are found to have a length of from five to ten inches, the length being generally proportional to the thickness. They are easily removed from the matrix, and a number were found lying locse in the soil, near the outcrop of the band. In some localities the character of this conglomer, it changes in a most marked manner. Instead of interstratified layers of pebbles, we raw, iternate layers of quartz or quartzite and glistening mice schist, with be s at there something like an enclosed pebble: and again—on the course of the same outcrop—we find these layers of quartz or quartzite pinched out into lenticular or eye-shaped forms, and entirely surrounded by mica schist. Still higher in the series, and about 60 ch. farther along the Flinton road, a second conglomerate is met with of a coarse description. In it, the pebbles, which are much larger, and of different shades of color, are enclosed rests upon and against the chert. Pebbles of the latter form the dominant part of the conglomerate. The contact of the chert and conglomerate may be followed for several bundred yards. The evidence here appears to the writers to be sufficient to warrant the statement that an unconformity exists between the banded quartzite or chert and the Hastings conglomerate. Interbedded with the conglomerate is quartzite similar in character to that from which the pebbles in the conglomerate were derived, thus producing ln certain outcrops a somewhat puzzing structure.

Another iens of congiomerate, resting in Keewatin greenstone, is exposed at Bishop Corners. A good contact with the greenstone schist occurs haif a mile southwest of the corners immediately to the north of what is locally known as the "river road," which crosses the Addington road at right angles. The base of the congiomerate is exposed for several feet, and holds pebbles of greenstone schist which are similar to the adjacent Keewatin schist, proving the unconformity between the two series. Three-quarters of a mile north of here, along the same contact, the congiomerate is again exposed where it crosses the Addington road. The base for several feet consists of a congiomerate schist containing pebbles of white quartz about an inch in diameter; this passes into a very fine-grained, grey schist or siate. About 300 yards farther north, on the east side of Addington road, the congiomerate iies against a fine exposure of eilipsoidai basalt; the contact between the two is vertical and sharp.*

Conglomerate Southeast of the Actinolite-Cloyne Area

During the course of our work many areas, beyond the boundaries of the maps accompanying the report, have been examined. One of these areas consists of prominent ridges locally known as the "Baid Mountains," because of the scant vegetation which they support. Tⁱ "lis stretch in a northeast-southwest direction for some fifteen or twenty miles r etween the southeast boundary of the Actinoitie-Cioyne area and the Canadia. c raiiway, partiy in the southern portion of Kaladar township, Addington county. Addington road, which crosses the raiiway at Kaiadar station, 148 miles east of Toronto, runs in a northeriy direction over the ridges and thence north to the village of Cloyne and many miles beyond. The distance from Kaiadar station to Cloyne by the sinuous road is about eighteen miles.

Our reconnaissance work on the Baid mountains resulted in the discovery of an important lens of Hastings congiomerate which crosses the Addington road about two and a half miles north of Kaiadar station just to the north of a great beaver meadow.

The congiomerate is similar to other ienses aiready described in the Actinoiite-Cioyne area, but is probably more metamorphosed. Owing to its being in contact with granite-gneiss it is worthy of description. It strikes in a northeast direction and dips steepiy to the southeast. The rock, which is schistose and has its pebbles generally drawn out into long ienses, may best be examined about a mile to the northeast of the road. The base of the series is well exposed here, and is seen to consist aimost whoily of granite-gneiss boulders and pebbles similar to the granite-gneiss mass with which it is in contact on its northwest edge. Some of the boulders are four feet iong. The contact between the granite and congiomerate, which shows unconformable relations between the two rocks, is not indicated by a weil-defined ine, one rock passing gradually into the other within a distance of a few feet. The materials comprising the basal member of the congiomerate have been derived directly from the underiying granite basement.

In the Baid mountains the congiomerate, containing numerous fragments, passes upward into a conglomerate which contains few granite pebbies, and slowly acquires fragments of amphibolite and chert or quartzite, finally passing into a variety in which chert or quartzite $p \in bbi \in s$ compose almost the whole rock. The latter is sometimes

No. 4

^{*} R. W. Ells, about 18 years ago, made brief mention of the conglomerates to the south of Mazinaw lake and Cioyne. He says: "To the south of Mazinaw lake, the rocks are mostly hornblendic, often with a well-marked green shade, passing in places into well-defined chloritic schists. These often become micaceous, and are associated with slaty bands which sometimes contain an abundance of quartz pebbles, thus constituting true conglomerates, in which t'e pebbles are usually elongated along the lines of schistosity. They are well seen in the township of Kaladar, near the gold mine, not far from Fiinton." Report Geol, Survey of Canada, Vol. IX, p. 58 A.

art of the or several o warrant chert and te similar lved, thus

at Bishop rest of the d," which s exposed e adjacent rters of a l where it ate schist to a very st side of asalt; tbe

ups accoment ridges they supor twenty and the Addington 148 miles "tb to the to Cloyne

ery of an about two neadow.

Actinoiitentact with and dips generally ast of the st whoily which it ong. The relations passing omprising the under-

ts, passes acquires in which cometimes

the south ire mostly ell-defined aty bands true conity. They " Report

1913 The Pre-Cambrian Geology of Southeastern Ontario

interbedded with schistose quartzite. The fragmentai series along this cross-section is 1,500 feet or more in thickness. Beyond this, to the southeast, the sediments are followed by plnk gneisses, various schistose rocks and crystalline imestone.

Ail of these rocks, namely: granite gneiss, conglomerate, pink gneiss, schists and crystalline ilmestone, are intruded by dikes and bosses of massive granite sometimes several hundred feet in diameter.

Other Conglomerate Areas

A small patch of conglomerate, less than 400 feet iong, occurs about one and a balf miles south of Bishop Corners, at the extreme southeast corner of the township of Anglesea. This small patch is shown on the map. Dikes of quartz-porphyry cut across the strike of the Keewatin schists. The dikes are sheared and altered to sericite schist which, nevertheless, still retains "eyes of quartz representing original phenocrysts. A lens of grey chert of the Grenville scries rests in Use schist. The congiomerate is in contact with and holds pebbles of the chert. The cong omerate also contains several long flat pebbles of soft sericite schist which probably represent altered pebbles of the quartzporphyry.

Three-quarters of a mile east or since. the contact of another iens of congiomerate and green schist is exposed immediately north of the main road. The junction between the two rocks is abrupt. This lens, which continues six miles to the northcast, is parallel to the main congiomerate belt already described. At a point about a mile and a haif west of Northbrook postoffice it contains, at its western edge, several pebbles of massive granite three or four inches in diameter. The lens continues as far as the Addington road at the southeast corner of the township of Anglesea, where, at an abrupt turn in this road, the base of the congiomerate is exposed for several feet resting on the green schists. This is seen immediately west of the road on a low knoil. The basal member of the conglomerate is composed largely of fragments of the underlying green schists. On the east side of the road, at a distance of about 300 yards, in the field, a fine outcrop of conglomerate occurs, containing, besides other fragments, numerous pebbles of quartzporphyry.

Immediately south of Harlowe postoffice, the rusty schists and coarse-grained greenstone schists are intruded by quartz-porphyry dikes. Numerous pebbles of quartzporphyry occur in the conglomerate southeast of this postoffice, on iots 19 and 20 in the first concession of Barrie, which is evidence to show that not only the porphyry but also the rusty schist and greenstone schist are older than the conglomerate.

Relation of post-Hastings intrusives to Keewatin, Grenville, Laurentian and Hastings series.—The intrusives have aiready been shown to consist of (1) diabase, (2) grey felsite, (3) Moira granite, (4) coarse granite-pegmatite. These rocks have not often been found in contact with the Hastings congiomerate, but, judging solely from their massive and fresh characters as compared with the schistose congiomerate, it is certain that they are younger than the Hastings sediments.

At the property of the Canadian Suiphur Ore Company, southwest of Queensboro, aitercd dlabase dikes Intersect not only the Keewatin greenstone and Grenville limestone, but also the grey felsite. A dlabase dike intrudes the Grenville limestone and schist about two miles east of Madoc.


A body of grey feisite, at the property mentioned in the preceding paragraph, invades the Keewatin greenstone and the Grenville sediments.

Dikes of Moira granite intrude the Grenville schist or gneiss at the east end of Moira lake, about 75 yards west of the point where the Madoc-Tweed road crosses the Moira river. Near the northwest corner of Hungerford township, at the contact of the granite and Grenville schist, the rocks have been crushed to an autoclastic conglomerate.


Coarse-grained pegmatites occur between Actinoiite and Flinton. They intersect in every direction, not only the Laurentian gneissoid granite, but also the Hastings conglomerate.

Generally speaking, it may be stated that the basic post-Hastings intrusives are younger than the acid post-Hastings intrusives.

Relation of Paleozoie to the pre-Cambrian.—Horizontai beds of Biack River limestone with basal sandstone and conglomerate rest with strong unconformity upon the pre-Cambrian rocks. Areas of these Paleozoic rocks are shown on the map.





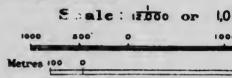



TOWNSHIPS of MADOC and HUNT

PROVINCE o

To use mpany Part II. Volume 22.

Hon. W. H. Hearst, Minister.







MAP of the

DC AREA

HUNTINGDON, HASTINGS JOUNTY

NCE OF ONTARIO

hume 22, Report of Bureau of Mines. 1913.

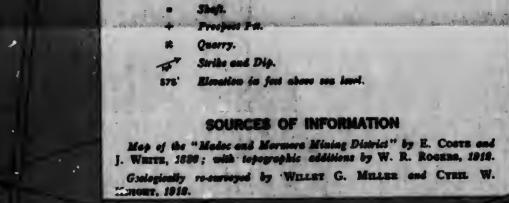
Willet G. Miller, Provincial Geologist.

or 1,000 Feet = 1 Inch.

1000' 2000' 2000 Feet

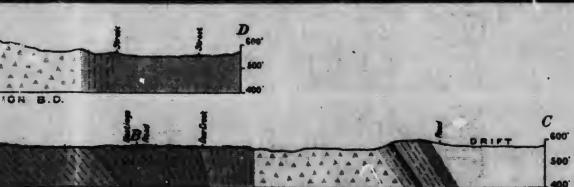
	77 28
	LEGEND
	PALEOZOK
	Black River limestone (Ordevician), including also drift-covered
	GREAT UNDONFORMITY
	TRE-CAMBRIAN trent Basic dikes.
	Moire granite and felsite.
Alegran - The - The -	5117773 State.
	Greywecht and quartaits.
1 Antonio 1	Conglomeratotand limestone.
	Agglomerale and inf; crush-broccia; felsite intrusions containing inclusions of schist, crystalline limestones and other rocks.
	Madoc and stile and rhyslite with some agglemerate and tuff.
A	Blue and white crystalline limestone, essentially non-magnesian.
	Brown and grey magnesian crystalline limestone.
	NOTE:—The relative ages of certain groups of rocks in this area have not been definitely determined. Hence in this legend the age relations of the pre-Cambrian rocks, one to another, are not indicated.
	SIGNS
	• House.
	Road or Street. 4
	3 - Swamp.
	- Shaft. + Prospect Pit.
	* Querry.
	Strike and Dip.
	575' Elemation én fest above son level.
- 78 /11 to 2	and the second sec





Swamp.






\$ 8° m

Map Nº 22 d

ION A.B.C.

LEVILLE







THE MADOC AREA

INTRODUCTION

The Madoc area shown o' the accompanying map, No. 22d, contains about seven square miles, occupying parts of the townships of Madoc and Huntingdon, Hastings county.

The town of Madoc, in the township of the same name, the centre of a prosperous farming community, was the site of a pioneer iron industry, a small furnace, built in 1837, being operated for eight or nine years, using wood and charcoal as fuel. The iron ore was obtained from the Seymour mine, distant about three miles north of the town. In the year 1866 the town witnessed great mining excitement, caused by the discovery of a pocket of rich gold ore at a point, afterwards known as Eldorado, about eight miles distant. There was scarcely a lot or homestead in the immediately surrounding country on which pits or shafts were not sunk. Since then iron ore, copper pyrites, gold and other minerals have been spasmodically mined in the vicinity. At the present time,



Fig. 26. International Geological Congress party at contact of limestone "conglomerate" and Madoc andesite, August, 1913.

however, the Henderson taic mine, on the outskirts of the town, and the Canadian Suphur Ore Company's pyrite mine, which lies several miles to the northeast of Madoc, are being successfully operated.

In the reports of the Geological Survey of Canada are to be found notes and papers the area, by Logan, Murray, Macfarlane, Coste and other writers.

THE PRE-CAMBRIAN DEOLOGY

The age relations of certain groups of pre-Cambrian rocks in the Madoc area, as splained in the legend of the geological map, have not been satisfactorily determined. From their own examination of the field, the writers could not come to a decision as to be relations. During the meeting of the Geological Congress, and at other times, while a visits to the area, they had the advantage of conferences with workers familiar with be oldest groups of rocks in various parts of the world. But certain problems still main unsolved. Good outcrops present features that lead to different interpretations, and the difficuities are increased by the fact that fully one-half of the area is overlain by Paleozoic and later deposits which hide important contacts.

Certain groups of rocks in the area are different from those found in any of the ther six areas described in this report. This statement applies to the interbedded lime-5 B.M.

stone "conglomerate" and slate, and to the eonglomerate or agglomerate on the north edge of the town, to the north of the Catholic church, Fig. 30. Section A B C on the map, passes over, near both its eastern and western ends, exposures of interbedded "conglomerate" and slate. Near the middle of section B P is the outerop, with rounded outline, of the agglomerate and other rocks.

By most observers who have visited the area the iimestone "congiomerate" in considered to be a true conglomerate. it consists almost entirely of rounded fragments of ilmestone, some of which are a foot or more in diameter, Figs. 27, 28, 31, 32. A small percentage of dark slaty substance is present as cement material. Interbedded with the "conglomerate" are beds of a dark rock which on analysis proves to be slate, the beds of which are little fractured. if the rock containing limestone fragments is a true congiomerate, it is one of the most remarkable rocks of the class ever observed. On the other hand, if it is a pseudo-congiomerate, or autoclastic rock, the question arises as a



Fig. 27. Contact between Madoc andesite and limestone " conglomerate." Lot 4, concession 5, Madoc township, Hastings county. Contact is at hammer.

why, when the beds of limestone were fractured and the fragments rounded by pressure the Interbedded slate practically escaped fracturing. At one point, near section im-A B, lot 4, in the fifth concession of Madoe township, a bed of sandstone or quartzite about two feet tblck, is Interbedded with the Ilmestone "conglomerate." By those which consider the Ilmestone rock to be a true conglomerate, this bed of sandstone is believed to lend support to the opinion held by them.

If we consider the rock containing the limestone fragments to be a true conglomerate and to be succeeded in conformable sequence upward by the thin bed of sandstone, inter bedded slate and conglomerate, together with the great thickness of limestone described on page 67 we have a section different from any found in other parts of southeaster. Ontario. Elsewhere no such succession of strata is known as is indicated by the limstone "conglomerate" and slate with the overlying great thickness of limestones. It the rock is a true conglomerate it represents the erosion product of crystalline limstone older than the great thickness of these rocks now exposed in the Madoc area.

MAY OF THE HUNLEN

No. 4 10

the

iep ind

na

ld

Gre

tin nd z: nes

lie

N

the

at ·

No. 4 1913

The Pre-Cambrian Goology of Southeastern Ontario

north on the bedded ounded

te" h ments A small 1th the the beds he con-On the s as to

5.

essure n lia-

rtzite

e wh dievec

ne<mark>ra</mark>te inter

e**rib**ei asteri

lime

s. l

lime

.8.

Unconformable Groups

On the other hand, in spite of the fact that the dip and strike of all the rocks are the same, as shown in the section at the bottom of the map, it may be that what apppears to be a conformable succession of sediments, from the linestone "congiomerate" at the mase upward through the two feet of sandstone to state and crystalline limestone, is eparable into two unconformable groups. The limestone "congiomerate," sandstone ad state may be a younger unconformable series resting on the magnesian and nonmagnesian limestones. Here the younger group would thus bear a relationship to the ider rocks similar to that which the Hastings series of fragmental rocks bears to the Grenville crystalline limestones e' where in the district.



Fig. 28. Limestone "conglomerate." Lot 4, Concession 5, Madoc township, Hastings county.

Autoclastic Origin of "Conglomerate"

As already suggested the other hypothesis as to the origin of the "conglomerate" that it is a pseudo-conglomerate, having been formed by the fracturing of limestone nds, the interbanded slate having escaped fracturing. The whole series of sediments, z: limestone "conglomerate," narrow bed of sandstone, slate and great thickness of mestone would thus be classed as Grenville, the "conglomerate," sandstone and slate presenting the base of the series. But it may be repeated that elsewhere in the Gren-lie no such interbanding of crystalline ilmestone and slate is known.

Relation of Andesite to Limestone "Conglomerate"

Not only is the origin of the limestone "conglomerate" in dispute, but the relation the Madoc andesite to this rock is not understood. To certain observers it has appeared it the "conglomerate" rests on the eroded surface of the andesite and contains fragments of it. Other observers are of the opinion that the andesite is intrusive into the "conglomerate" and that the fragments of andesite are due to the breaking up of smail dikes which penetrated the "conglomerate." Two or three competent observers, who visited the area, would not express an opinion as to whether the and site is intrusive or not.

Comparison with Other Areas

Considering what is known of the relations of similar rocks in other areas described in this report, the andesite should be intrusive into the "congiomerate," whether the latter is a true or a pseudo-congiomerate. In other areas, the series of rocks that physically resembles most closely the Madoc andesite and felsite is the Beimont basal. Both series of volcanic rocks occupy considerable of the surface of their respective areas and show various phases—amygdaloidal, porphyritic and tufaceous. They also show approximately the same degree of metamorphism or alteration. The Beimont pock is younger than both the Grenville limestones and the Hastings conglomerate. On this basis, the Madoc andesite should be considered to be younger than the "congiomerate" with which it is in contact, whether the latter is a true conglomerate or an autoclastic limestone—unless, however, it is a conglomerate younger than the Hastings conglomerate.

Having stated some of the difficulties in determining the relationships of the rocks in the Madoe area, it may be added that the failure to make a satisfactory determination does not affect the solution of the larger problems considered in this report. Doubtful evidence in the Madoe area may be discarded, there being sufficient data in the other areas described to show the age relationships of the Keewatin, Grenville, Hastings and other groups of rocks in the district.

ROCKS OF THE AREA

Without reference to the age relations of the members of the pre-Cambrian, one to another, the rocks of the area may be grouped as follows:

Paleozoic

ORDOVICIAN.

Black River limestone and basal sanustone.

(Great unconformity)

Pre-Cambrian

(1) Basic dlkes.

(2) Molra granite and feisite.

(3) Greywacké and quartzlte.

(4) Slate.

(5) "Conglomerate" and llmestone.

(6) Agglomerate and tuff; erush-breeeia; felsite intrusions containing inclusions of schists, crystalline limestones and other rocks.

(7) Madoe andesite and rhyolite with some agglomerate and tun.

(8) Blue and white erystalilne limestones, essentially non-magnesian.

(9) Brown and grey magnesian limestones.

In follo...ng paragraphs are given descriptions of the various groups.

(9) Brown and grey magnesian limestones.—Rocks of this class are shown on the map at the Henderson tale mine, about a mile southeast of the town, and on lots 2, 3, 4 and 5 in the fifth, and lot 5 in the sixth concession of Madoe township, about a mile northwest of the town. Other small areas are also indicated. These crystalline immestones, which are fine to medium in grain, weather to a brown or grey color, and, at times, contain bands of granular quartz, resembling what has been called "eozoon" at Belmont Lake, Fig. 4. The limestone immediately to the north and south of the Hen-

THE IMPA

No. 4

det

160

wl

ato

ha

the

DO

80

an

fro

801

Th

19

dii on

sei

no

rh; sic

tra

an

an

bro

Th

qu

pa

shi

co

col

The Pre-Cambrian Geology of Southeastern Ontario

derson tale mine contains many of these peculiar bands. The chemical composition of the rocks is shown in the following table:

63

No.	CaO.	MgO.	CO,	Fe ₃ O ₃ +Al ₂ O ₂	insoluble.
1.	28.15	19.00	42.54	1.66	8.36
2.	29.29	15.53	43.67		4.62

1. Centre of lot 4, in the fifth concession, Madoc township, Hastings county.

2. Henderson tale mine, lot 14, in the fourteenth concession, Huntingdon township, itastings county.

Notes on both the pre-Cambrian and Paleozoic ilmestones of Madoc and vicinity will be found in earlier Reports of the Bureau of Mines.*

(8) Blue and white crystalline limestones, essentially non-magnesian. These limestokes are the most common sedimentary rocks of the pre-Cambrian at Madoc. They have, generally, a peculiar bluish or drab color which is suggestive of certain beda in the Ordovician; indeed, it has been thought by some investigators, that there is a possibility of finding fossil remains in them. They are, however, highly crystalline, and sometimes white in color, and are often interbedded with schistose greywacké and quartite. It will be seen from the table, given below, that they differ chemically from the brown and grey limestones in containing little magnesia. There is probably some of the magnesian limestone included in the areas mapped as the blue variety. The wonderful purity of certain of these ancient limestones is noteworthy.

No.	CaO.	MgO.	Fe ₂ O ₃ +A1 ₂ O ₃	Insolubie,	Loss on ignition.
1.	37.38	1.50	2.94	26.74	31.60
2.	50.28	1.63	1.00	5.64	40,95
3.	54.00	.50	.54	1.10	43.75
4.	45.12	67	.36	16.76	36.62
5.	53.45	. :	1.32	1.08	43.40
6.	50.10	3.88	.82	1.37	43.32

1. Along the raliway track, south part lot 4, in the fifth concession of Madoc township, Hastings county.

2. About 100 yards northwest of oid black marble quarry, iot 1, in the sixth concession of Madoc township.

3. Three feet west of felsite intrusion on north part of lot 13, in the fourteenth concession of Huntingdon township, Hastings county.

4. Same locality as No. 3, but on east side of feisite.

5. Same locality as No. 2; both Nos. 2 and 5 were collected a few feet from a basic dike several feet wide. The intrusion of this dike evidently has not had much effect on the magnesia content of the blue ilmestone.

6. Old marble quarry, Madoc.

(7) Madoe andesite and rhyolite, with some aggiomerate and tuff. This volcanic series is shown on the northwest part of the map, but it extends for a few miles to the north of here. Chemical analyses show that the rocks vary in composition from a rhyolite to an andesite, the former occurring, for example, on iot 6, in the sixth concession of Madoe, the latter on iots 4, 5 and 6, in the fifth concession. There is a gradual transition between the two types, and both facles are in places amygdaloidai, Fig. 29, and contain aggiomerate and tuff, showing the volcanic character of the rocks. The andesite variety, which, at times, contains much hornblende, is a massive, greenish, brown to grey colored rock, fine or medium in grain, and at times strikingly porphyritic. Thin sections show it to be made up of plagioclase, microcline, hornblende, biotite, and quartz. The amygdules, which are filled with calcite or quartz, are not seen in all parts of the mass, but good examples may be observed on the north part of lot 5 in the

* Vol. 13, part 2, pp. 59 et seq.

1913

the

b of

vers, stru-

de

ther

that

sait

reas

rock

Ou

mer

Buto

tings

ocki

nina

port.

ta in viile,

ne to

ne.

sions

n the

2, 3, 4

mile

lime

nd, at

n " at

Hen-

64	Bureau	of	Mines		No. 4
fith concession of M of analyses will sho					The following result
				(1)	(2)
810.				60.34	54.44
				15.01	17.63
				3.71	7.18
				10.57	6.12
				1.05	2.83
				.05	3.19
				2.72	4.03
				3.23	1.49
				1.22	2.04
				2.57	1.64
				100.47	100.59

MARY OF THE NUM



Fig. 20. Amygdaloidal facies of Madoc andesite. Lot 4. concession 5, Modoc Township, Hastings County.

The rhyolitic variety, which is fine in grain, has a peculiar light grey or pinkish oolor, and consists essentially of quartz, feidspar and sericite. Its composition is as "Nows:

SiO,							• •																													 			7	2	2	0
Ai,O,			• •				• •										,			• •												•		•		 			1	3	.6	2
Fe.O.																																			• •					13	.6	1
FeO		• •	• •				• •						•	•	•					• •					• •								•							*)		9
CaO		• •										•	•		• •			•	•	• •				•				•				•	•			 				~	.6	~
MgO																																								-	.2	-
Na,O																																										
K20																																										
Loss	on	1	gn	it	ic) []		•	• •	•	•	• •	• •		•	•	• •	•		• -		•	*	•		•	•	•	•	•	•	•	•	• •			•			0	8	2
																																						-	-			-

16 25

1

tic sci

be the ob Ti 27 al fr

fe fo ar

ii

at w ti es w ra it fi n a o n e

C

The Pre-Cambrian Geology of Southeastern Ontario

1913

at Late

Inklah

15 85

it may be noted here that the andesite and rivolite both show evidence of alteration and metamorphism in various parts of their masses. The rhyolite is alightly schistose at times, and the andesite appears to have in part recrystallized.

A good contact of the andenite with the peculiar limestone "conglomerate" is to be seen on the northwest part of lot 4 in the fifth concession of Madoc township, near the western end of section A B. At the contact the andesite rises with steep face against the "conglomerate." The intrusive relation of the andesite is disputed, certain observers claiming that the "conglomerate" rests on the eroded surface of the andesite. The contact of the two rocks is exceptionally well exposed for fifty yards or more, Figs. 27 and 32. At the contact the andesite does not pos has its typical character, considerable blottle in coarse flakes occurring in it, at times. This sections, taken a few inches from the contact, show the rock to consist of blottle, hornblende, sericite, quarts or feldspar grains, and magnetite. The blottle and hornblende occur in phenocryst-like forms set in the other minerais. Several feet from the contact the andesite is distinctly amygdaloidal, and is impregnated with calcite or dolomite.

At the Sexamith mine and elsewhere the rhyolite clearly intrudes the crystalline limestone.

(6) Applomerate and luff; crush breecia; felsite intrusions containing inclusions of schist, crystalline limesione and other rocks. This group of fragmental rocks, together with felsite, is shown on the map immediately north of the town, and on lots 4 and 5 in the sixth concession of Madoc. The hill north of the town exposes these pocks in an excellent manner, Fig. 30. Such a prominent outcrop naturally attracted the early workers, and it was described by Sir Wm. Logan in 1863, as a conglomerate. Logan remarks that: "In a field a little way north from the village of Madoc, still in ascending continuation of the section, a ridge of a somewhat micaceous schist occurs; It is slightly calcareous, of a bluish color, weathering greenish, and holds numerous fragments of rock different in character from the matrix, all being without calcareous matter, and some of them resembling syenite or greenstone. North from this ridgeanother succeeds, consisting of micaceous schists, beyond which, for 300 yards, ridgeof a decided conglomerate, with distinctly rounded pebbles enveloped in a matrix of mleaceous schist, alternate with ridges of schist containing few or no pebbles. The exact dip of the strata has not been satisfactorily ascertained.".

A more detailed examination of these rocks has shown that they are not all water worn conglomerates, but are complex in origin, part being an agglometate or tuff, part autoclastic, and part consisting of felsite dikes containing inclusions of the adjacent rocks. They have obviously been considerably disturbed, for, in several aces sones of red garnets have been developed. The fragments vary from microscop in size to those which are eighteen inches or more in diameter. The outlines are agular, subangular or round, Fig. 30. They consist of felsite or rhyofite, devictified glass showing flow textures, amygdaloid, fine-grained acid porphyries, quartz, feldspar, crystalline limestone, slate, fine-grained greywacké or quartzite, and chert; sericite, calcite, garnet and blotite have been developed as secondary minerais.

While some of the fragmental material is agglomerate in character, other parts are more like normal congiomerate or agglomerate that has been worked over by water. The chemical composition of some of the crystailine is use one fragments, obtained from the hill north of the village of Madoc, is shown in the following table:

No.	CaO.	MgO.	I as a ignition.	Insoluble.
1.	49.37	1.41	40.30	3.44
2.	48.86	2.08	10.93	3.44
nu tê	46.06	.76		6.50
4.	45.19	.95	fj z	11.64

* Geology of Canada, 1863, pp. 32-3a.



The Pre-Cambrian Geology of Southeastern Ontario

1913

The varieties of these rocks, here grouped together, although differing widely in origin, have not been separated on the geological map. Examples of the agglomerate and tuff are exposed two or three hundred yards northeast of the Catholic church. The autociastic rock, or crush-breccia, may be seen at the edge of the creek southwest of the Catholic cemetery, while felsite intrusions, holding fragments of the country rock, occur a few hundred yards east of the Grand Trunk railway station, and just to the south of the hematite pit on lot 5, in the sixth concession of Madoc. The felsite dikes near the Grand Trunk tation contain fragments of crystalline limestone. The fragmental rocks exposed on the hill north of the town also contain many limestone fragments.

Outside of the places mentioned in the preceding paragraph, felsite occurs, as will be seen from the map, on lots 1, 4 and 5 in the sixth concession of Madoc, and on the north half of iot 13, concession fourteen, of Huntingdon.

(5) "Conglomerate" and limestone. The largest, and almost continuous, exposures of the rocks, included under this heading on the map, form a beit which extends, in a northeast direction, from iots 3 and 4 in the fourth concession of Mailoe township through iots 4, 5 and 6 in the fifth into lot 6 in the sixth. The "conglomerate," as explained on a preceding page, is composed essentially of more or less rounded fragments of crystalline limestone, Fig. 28. Fragments of quartz, resembling that which is frequently found in veinlets or in irregular forms in Grenville limestone, are common. There are also fragments of a greenish material which may represent fractured dikes of the andesite, with which the "conglomerate" is in contact, or erosion products from this rock. As previously said, different opinions are heid as to the relations of the andesite to the 'conglomerate," Figs. 27, 32.

The chemical composition of two of the ilmestone fragments, or pebbles, in the "congiomerate" is giv n in the following table:--

CaO.	MgO.	Loss on ignition.	Insoluble.	
22.18	15.22	35.24	23.10	
29.76	20.27	45.02	2.80	

The massive crystaliine limestone in the vicinity of the "conglomerate" has the following composition, showing that the limestone, like the "conglomerate" fragments, contains considerable magnesia.

CaO.	MgO.	Loss on ignition.	Insolubie.
29.84	21.07	46.02	1.28
29.39	20.06	44.80	3.18


On the jots referred to, as shown by the map, and section A B, two beds of "conglomerate" are separated by a bed of siate, which has a thickness of about 65 feet. One of the beds of the "conglomerate" is in contact with andesite and the other is succeeded to the eastward by siate and the latter by magnesian limestone.

Near the northeastern corner of the town of Madoc, viz., on the north edge of lot 2 in the sixth concession of Madoc township and on the south part of lot 3 in the same concession, an interbanding of limestone "congiomerate" and siate, similar to that described in preceding paragraphs, is to be seen, Fig. 31.*

In a general way the longer belt of interbanded "conglomerate" and slate, extendlng from lot 3 in the fourth concession to lot 6 ln the sixth, might appear to be the base of a sedimentary series forming one side of a syncline and the beds of similar rocks on lots 2 and 3 in the sixth concession part of the other side.

(4) State. Shown on the map are four main bands of slate interbedded with limestone "conglomerate." The largest occurs to the northwest of the town and runs through lots 3 and 4 in the fourth concession of Madoc township to lot 6 in the sixth

* The color on the map for the limestone "conglomerate" here is not correctly shown. It should have horizontal white lines through the blue, as on lots 4 and 5 in the fifth concession and adjacent lets.



THE IN

Fig. 31. Bedding in pre-Cambrian sediments. 1 and 3 are slate, 2 and 4 limestone "conglomerate." Madoc, Hastings county.



Fig. 32. Contact between Madoc andesite and limestone "conglomerate." Lot 4, concession 5. Madoc township, Hastings county.

ma

slat bow valu biot

19

cone tabl

(comm which be pr locate naked ments 1913

The Pre-Cambrian Geology of Southeastern Ontario

concession. The rock is a very fine-grained, drab-colored type that breaks with a marked siaty cleavage, so marked, indeed, that an outcrop was at one time worked as a slate quarry at the northwest corner of lot 5 in the sixth concession. It was found, however, that the cleavage was too coarse and irregular to render the slate of economic value. Under the microscope the fine-grained facies is seen to consist of sericite, biotite, quarts, calcite and iron oxides.

The slate on the north edge of iot 2 and on the south part of iot 3 in the sixth concession, interbedded with limestone "conglomerate," is shown in Fig. 31.

Three analyses were made of the slate, and the results are given in the following table:

and a second sec	1	2	3
S10 ₂	56.40	52.92	53.90
Al ₂ O ₂	17.80	16.69	20.71
Fe ₂ O ₂	7.52	9.75	8.81
FeO	1.53 5		0.01
CaO	3.67	4.36	3.15
MgO	3.45	2.38	0.34
Na ₂ O	.75	0.80	0.76
K ₂ O	4.38	5.36	5.83
H ₂ O	4.42	7.32	6.88
CO ₂	Trace		
			<u> </u>
Total	99.92	99.58	99.88

1. Old slate quarry, northwest corner, lot 5, in the sixth concession of Madoc.

2. North part of lot 2 in the sixth concession of Madoc, near boundary of lot.

3. North part of iot 2 in the sixth concession of Madoc, near boundary of lot.



Fig. 33. Photomicrograph of greywacké of Grenville series, crossed nicois, Madoc.

(3) Greywacké as a quartzite. These rocks, as will be seen from the map, are of common occurrence in this area. They are dark colored, generally fine-grained types which are for the most part schistose. The original sedimentary texture was found to be present at one point, namely, about 400 feet northwest of the talc mill, which is located opposite the Grand Trunk Railway station. The rock here is a medium-grained **nywacké**, Fig. 33, in which small fragments of quartz may be distinguished with the naked eye. Under the microscope the rock is seen to consist of quartz and feldspar fragments, set in a matrix, which consists of biotite, sericite, quartz, feldspar and calcite.

Bureau of Mines

The quartities are hard, dark, fine-grained rocks, in which the original sedimentary textures have been destroyed, and the dark color of which is due to the presence of secondary ferro-magnesian minerals. Quartite, apparently conformable with blue, crystalline limestone, is exposed along the Hastings road, on the east part of lot 3 in the fifth concession of Madoc.

About the middle of lot 13 in the fourteenth concession of Huntingdon, the rocks of this group are impregnated with iron sulphides and resemble the "rusty schists" of the Grenville iron formation.

While the quartzite and greywacké outcrops have all been given one color on the map, it has not been definitely proved that all of these rocks in the area occupy the same stratigraphical position.

The following table gives the results of an analysis of the altered greywacké which occurs two or three hundred yards to the southwest of the Presbyterian church:

SiO,																	• •																		70.52
Al ₂ O ₃																							 	 											16.73
Fe ₂ O ₁							•			•		•						•			, ,							•	•	•	•				.74
FeO							•	•				•	•										 	 					•	•	•	•			1.47
CaO																	•						 	 		 						•		•	1.47
MgO					•		•				•			•				•					 					•						•	.05
Na ₂ O				•								•	•	•				•						•	•	 	 	 ,						•	.93
K ₂ 0					•		•							•	•	•		•	• •			• •	 	 								•		•	4.27
H ₂ O	•				•	•	•				•	•							•				 	 					•	•		•		•	1.62
CO, .			•	,	•		•				•							•	•	•	• •	•	• •	 		 •				•	•	•			1.90
																																			99.70

(2) Moira Granite and Felsite. A few small areas of the Moira granite and felsite are shown on the Madoc sheet. The rock, which is massive and usually free of gneissoid facies, has a pink color and varies from coarse to fine in grain; the finer-grained variety is commonly k. own as felsite. The rock is developed on the south and northeast parts of Moira lake, but occurs in greatest volume to the northwest of Madoc, where it is represented by a batholith, exposed in the Huckleberry hills beyond the confines of our map.⁴

On lots 12 and 13 in the fourth concession of Madoc township, the coarse grained, fresh Moira granite appears to pass gradually into a fine-grained, volcanic facies of the Madoc andesite and rhyolite. Erosion has removed the fine-grained. surface-formed phase of the intrusive, exposing the deeper-seated, coarse-grained core.

The dikes of felsite, at times, contain numerous fragments of limestone, producing a rock of a striking and puzzling character, especially when the dikes are fractured and take on the appearance of a true sedimentary rock. Dikes with such inclusions occur a few hundred yards east of the Grand Trunk Railway station, and immediately south of the hematite pit on lot 5 in the sixth concession of Madoc township.

The relation of these intrusives to the mineral deposits of the area is referred to on a following page.

(1) Basic Dikes. These dikes occur at several places, including three points in the rock cuts of the abandoned Grand Trunk Railway, on lot 1 in the fifth and sixth concessions of Madoc. They are dark, generally fine-grained rocks often referred to 3s "trap." One of these basic dikes appears to intersect a felsite dike, indicating that the latter is older than the former. This occurrence is to be seen in the village of Madoc. on the north side of Livingstone avenue, on the west bank of Deer creek.

• See "Geological and Topographical Map of the Madoc and Marmora Mining District." by Eugene Coste and James White, Geol. Sur., Can., 1886.

.

1

zi

th

ab

er

th

dig

au

of

1.

3. 4 5. 6.

7.

to

sho

bed

88

4 18

No. 4

71

4

агу

10

lue.

the

cks

' of

the

ame

lch

site

sold

iety

s of

epreap.* anic anic ned. e. cing and ur a h of

00 C

the cono as the idoc.

ict."

3.

4.

42.18

52.58

1.38

1.00

1013

Thickness and Structure of Sediments

The thickness and general structure of the "conglomerate," state, limestone, quartsite and greywarké, that have been described in preceding paragraphs, will be seen from the cross-sections on the map. Along cross-section A B the sediments dip at an angle of about 37 degrees to the southeast. Beginning with the most western sediments on the cross-section, on iot 4 in the fifth concession, the thickness of the different rocks, to the point B on the Hastings road, is as shown in the following table. Judging from the dip, the group of sediments might form a conformable series, with the greywacké and quartite as the uppermost member, but, as stated on preceding pages, the relationship of the sediments, one to another, has not been Initely determined.

	Thic	kness in feet	2
1.	i.lmestone "conglomerate," including a two-foot bed of brown impure quartzite a thin section of which consists dominantly of quartz grains and subordinately of calcite or dolomite. An analysis of a fresh sample of the quartzite showed it to contain 79.44 per cent. of sillea, while an analysis of a sample, in which the carbonate seemed to be Westberged but other in the set of the set		
	to be weathered out, showed 89.82 per cent. of slilca	42	
Ζ.	Fine-grained, grey slate	65	
3.	Limestone "conglomerate," similar to No. 1	80	
£	Fine-grained, grey slate, similar to No. 2	435	
s.	Grey magnesian limestone Blue limestone, low in magnesia, and containing many small beds, an		
_	inch or so in thickness, of hard cherty material	1.305	
7.	Dark, impure, fine-grained quartzite	300	
	Total thickness	2,557 feet	

Another, but much smaller, section of the sediments is exposed a few hundred yards to the northeast of Madoc, on the north part of lot 2, in the sixth concession. Fig. 31 shows the appearance of four of the beds. The east part of section BC includes these beds, but does not show all of the details. From west to east the beds may be described as follows:

	1 Fino.ma	ined mean	-			Thickne	ss in feet.
					••••••••••••••		4+
	glom " con	erate " is giomerate	tz. The con not sharp, " in an irre	ntact of the part of t egular bran	' The rock also on the slate and iim the slate encroace ching manner. "congiomerate".	estone "con- hing on the A little slaty	6
	No. 2	stone abou 2 thins ou	t two inch t in a dista	es thick. ance of 35	No. 1. It include The "conglomer feet to the nort which then join	ate" of bed h. and gives	3
					d No. 2. The las		
	bed i	s succeede	d to the es	atward hy	slate	st mentioned	
							22
	The chemic	cal compos	tion of lim	estone frag	ments from bed	Nos. 2 and	
4 ls	shown in	the follow	ng table:				
				Fe ₂ O ₂ +			
	No.	CaO	MgO		Loss on ignition.	Insoluble	
	1.	30.03	19.57	1.28	44.32	4.32	
	2.	30.25	20.18	1.16	45.36	2.58	

1.39

1.24

34.89

41.96

19.84

2.92


72	Bureau of Mines	No. 4
5.	5. Soft, calcareous, grey slate, including a thin bed of crystall stone	
6.	3. Grey quartzite, becoming conglomeratic, owing to the presen pebbles of granular quartz	
7.	7. Grey slate, similar to beds 1 and 3. It includes several calculated one inch thick	
8.		
		3661/2+

OF THE TRAINE

Ne 1



Fig. 34. International Geological Congress party near Bishop Corners, Anglesca township, Addington county August, 1913.



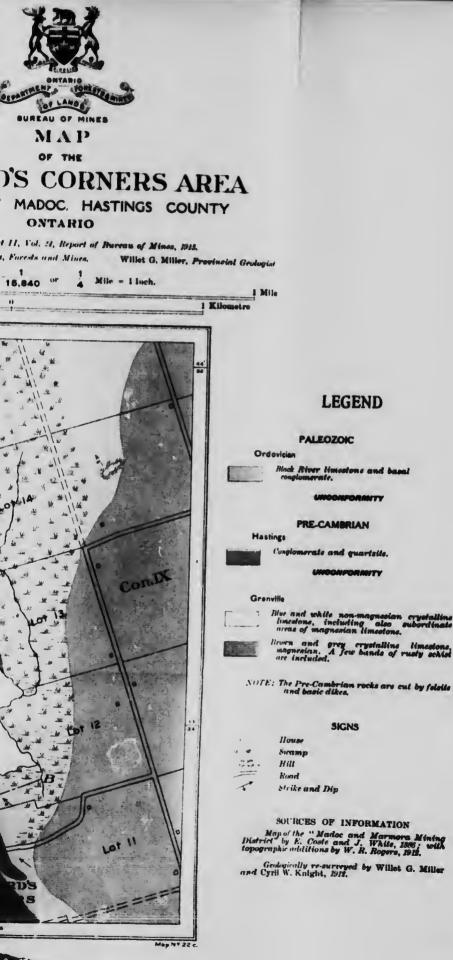


HAZZARD'S C TOWNSHIP OF MADO


ONT

To accompany Part 11, Vol. 22, Hon. W. H. Henrst, Minister of Lands, Forests and





B



The Pre-Cambrian Geology of Southcastern Charlo

THE HAZZARD'S CORNERS AREA

The Hassard's Corners area lies four miles northeast of Madoc village, in the township of Madoc, Hastings County. The area mapped is small, comprising less than four square miles.⁶ But it includes important beds of conglomerate and other rocks of the Hastings series, which are, perhaps, as little disturbed as are any of the rocks of this series described in this report. They rest with striking unconformity on crystalline limestone of the Grenville series, Figs. 35, 36.

The rocks of the area have been classified as follows:

Pleistocene

1913

GLACIAL AND RECENT

Bouider ciay, sand and gravei.

Paleozoic

ORDOVICIAN

Biack River limestone and basal congiomerate.

(Great unconformity)

Pre-Cambrian

HASTINGS SERIES

Congiomerate, greywacké and quartzite.

(Unconformity)

ORENVILLE SERIES

(1) Blue and white non-magnesian, crystailine ilmestone.

(2) Brown and grey magnesian, crystalline limestone. A few beds of rusty schist are interbedded with this limestone.

Grenville series.—Crystaline limestones, magnesian and essentially non-magnesian, argely compose the Grenville series at Hazzard's Corners. The magnesian variety is ne-to-medium in grain and weathers to a light grey or brown color; at times the rock as a bluish color on fresh fractures. It contains, as usual, varying amounts of quarts ad other impurities. The chemical composition is shown in the following table:

				Fe ₂ O ₃		
	CaO	MgO	C O 2	Ai ₂ O ₁	Insolubie.	Totai.
1.	30.36	20.20	44.34	3.70	1.00	99.60
2.	31.12	20.11	45.79	1.60	1.13	99.75
3.	30.42	20.25	44.62	1.70	2.60	99.59
4.	26.30	18.40		1.28	13.30	

1. Frish fractures have blue color; rock weathers to grey color. Northwest corner, t 11. concession VIII. Madoc township.

2. Fresh fractures have blue color; rock weathers greyish brown. Northwest corner, 11. concession VIII, Madoc township.

3. Northwest corner, iot 11, concession VIII, Madoc township.

4. Southwest corner, iot 12, concession VIII, Madoc township.

'ap No. 22c.

74	Bureau of Mines	No. 4
Space additional provide the		nesla weathers to a

The crystalline linestone which contains low amounts of magnesis weakars to w blue or drab color. The following table shows the chemical composition of the rock.

to

gi wi

10

bo an ch

				Fe ₃ O ₃		
1. 2.	CaO 45.61 50.40	MgO 3.40 .01	CO3 39.36 42.20	A1 ₇ O ₂ 1.44	Insolubic. 9.70 3.20	Total. 99.52

1. Blue limestone, south part lot 12, concession VIII, Madoc township,

2. Blue limestone, south part lot 12, concession VIII, Madoc township.



Fig. 35. Crystalline limestone of Grenville series in foreground. Mastings conglomerate and quartzite in background. Hazzard's Corners, Madoc township, Hastings county.

Hastings series.—The rocks comprising the Hastings zeries consist of conglomerate, greywacké and quartzite. They may be best seen on the south face of the prominent hill on lot 12, concession VIII, in Madde township, where the beds, resting in highly inclined position, are well exposed. The pebbles have not been elongated by pressure, and the rocks are thus less metamorphosed than similar rocks in most parts of southeastern Ontarlo. The conglomerate contains pebbles of feisite, medium-grained granite (rare), quartz, dark ferruginous chert, and crystalline limestone. The quartzite has a peculiar brownish-grey color; under the microscope it is seen to be made up of grains of quartz and feldspar irregular in outline, together with some calcite or dolomite. The composition of one sample was found to be: CaO, 3.56; MgO, 1.91; CO, 3.93; insoluble. 84.61. Part of the dense, fine-grained brown rock, mapped as quartzite, may be silicified crystalline limestone.

The Pre-Cambrian Geology of Southeastern Ontario

The conglomerate of the area has a somewhat peculian appearance, due apparently to incomplete sorting.

Ordovician.---Horizontal beds of Black Riv r limestone occupy the eastern and western portions of the area.

Unconformity between Hastings conglomerate and crystalline 'limestone.—The congiomerate, as shown in the cross-section at the bottom of the map, is closely infolded with the crystalline limestone, so that a discordance in dip between the two series is not noticeable. But the unconformity is clearly shown by the presence of pebbles and boulders of limestone in the conglomerate, Fig. 36. These may be seen on lots 14 and 15 in the seventh concession of Madoc, along the west side of the road south of the cheese factory.

Dikes .- Both the Grenville and Hastings are intruded by felsite and basic dikes.




Fig. 36. Hastings complumerate, holding boulder of crystalline limestone of Grenville series. Hazzard's Corners.

zite

19/3

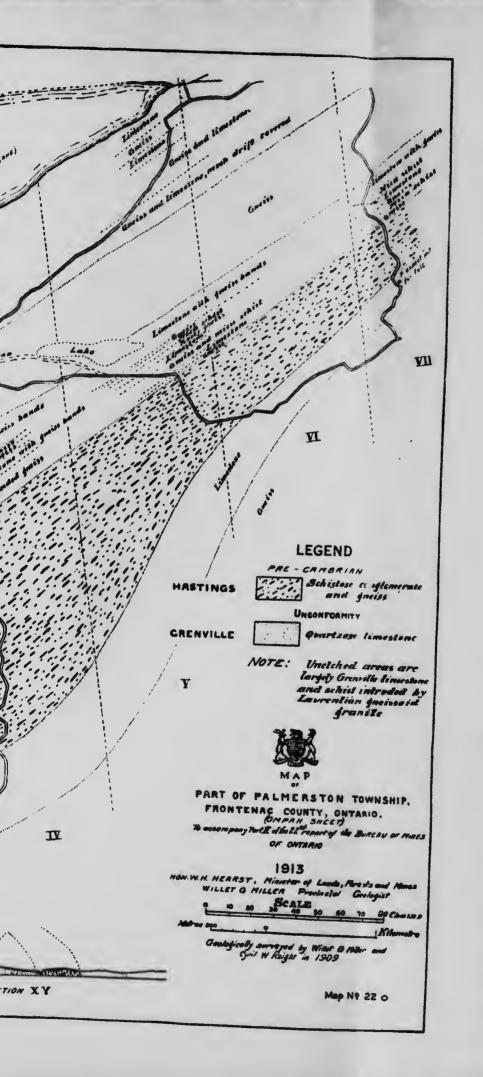
....


nerate, minent hlghiy essure, rts of grained artzite up of lomite, soluble, ilicified











THE PALMERSTON OR OMPAH AREA

The Palmerston area, in the township of the same name, Frontenac county, lies about nine miles west of Lavant station on the Kingston and Pembroke branch of the Canadian Pacific railway. The area is sixty-five miles northeast of Belmont lake. Its relation to the other areas, described in this report, will be seen from the index map, Fig. 1. The accompanying sketch map, No. 220, covers about twenty square miles and is traversed by four wagon roads, which cut more or less diagonally across the strike of the rocks, affording sections for study.

The rocks are probably more metamorphosed than are those of the other areas described in this report, and are now gneissoid or schistose in texture; the limestones are whiter in color and coarser in grain. The gneisses, schists and limestones occur interbanded with one another in long, narrow lenses. The general strike of the lenses, which may be from a few inches to a mile in width, is N. 50° E. The limestone iens immediately south of Ompah post office is about eight hundred feet wide, and contains some fifteen bands of gneiss, while in other cases the gneissic belts may contain several limestone lenses. Because of this complexity it was found possible to differentiate only two groups: (1) a schistose conglomerate, and (2) a quartzose, magnesian limestone. The latter is placed in the Grenville series, the former in the Hastings.

It is probable that the remaining rocks, not included in the above two subdivisions, are largely Grenville and Laurentian in age.

THE GRENVILLE SERIES

The limestone classed with the Grenville series is shown at the southwest corner of the map. It is a medium-to-coarse-grained, brownish-weathering marble, which in parts is very impure and carries about fifty per cent. of granular quartz or quartzite with smaller quantities of light-colored amphibole. The quartz occurs in irregular bands and has a white to light pinkish-grey color. If few grey to dark-colored bands of gneiss are found running parallel with the general strike of the limestone. They vary in width from a few inches to about a dozen feet. For the most part the limestone is massive, but parts of it have a banded structure due to the segregation of silicates in lines, or to alternate bands of limestone having a slightly different color.

The table given below shows the average composition of this limestone lens. The specimens were taken from various points.

No. ¹	CaO	MgO	$\begin{array}{c} \mathrm{Al}_2\mathrm{O}_3 + \\ \mathrm{Fe}_2\mathrm{O}_5 \end{array}$	Insoluble	Loss on Ignition	Totai
1 2 3 4 5 6 7 8 9 10 11	$\begin{array}{c} 30.45\\ 28.24\\ 45.65\\ 31.43\\ 46.00\\ 31.44\\ 29.89\\ 31.43\\ 49.48\\ 30.42\\ 44.10\\ \end{array}$	$\begin{array}{c} 16.27\\ 14.74\\ 1.13\\ 18.85\\ 1.83\\ 16.20\\ 16.60\\ 2.05\\ 1.30\\ 2.08\\ 4.00\\ \end{array}$	$\begin{array}{c} & & & \\ & & & 2.42 \\ 1.70 \\ & & 3.18 \\ & & 3.50 \\ 1.60 \\ & 4.60 \\ 1.40 \\ 2.80 \\ 1.66 \end{array}$	$\begin{array}{r} 3.06\\ 6.70\\ 13.44\\ 2.60\\ 10.08\\ 4.70\\ 10.30\\ 35.00\\ 6.70\\ 39.90\\ 12.10\end{array}$	$\begin{array}{c} 44.54\\ 42.92\\ 37.48\\ 45.33\\ 38.84\\ 44.32\\ 41.50\\ 27.21\\ 40.83\\ 24.98\\ 38.40\end{array}$	94.32 92.60 100.12 99.91 99.93 100.16 99.89 100.29 99.71 100.18 100.26

77

THE HASTING SERIES

The rocks classed with the Hastings series are shown on the map to occur in a lenticular beit running northeasterly across it. They consist of schistose or gneissic congiomerate which passes into gneiss and schist.* The pebbles are made up dominantly of medium-grained, granular quartz, or quartzite, of a pinklsh-grey color; others are pure white, coarser in grain, and resemble vein quartz. In parts of the beit these quartzite pebbles make up almost the whole conglomerate, the matrix being sandy, micaceous or calcareous; but most of the belt consists essentially of a grey to darkcolored gneiss with mica and hornblende and at times garnet. In this gneiss it is difficult to recognize with certainty any pebbles except quartz. Aithough the quartzite and granular quartz pebbles make up most of the conglomerate, a few granite, timestone, and dark-colored gneiss pebbles have been found.

In all cases the pebbles have been flattened so that their ionger diameters are generally several times their shorter ones, Fig. 38.

Regarding the thickness of the conglomerate it can merely be said that the hills composing this rock rise to a height of about one hundred feet. This has not much significance because ilttle evidence of original bedding remains.



Fig. 38. Pebble clongated by pressure, Hastings conglomerate. Palmerston township, Frontenac county.

A thin section of the gneissic or schlstose matrix of the conglomerate shows it to be made up of green hornbiende, quartz, biotite and a little plaglociase feidspar, all of the constituents being fresh. Much of what has been classed with the conglomerate consists of similar gneissic material containing few recognizable pebbles.

Under the microscope, a pebble of granular quarks, or quartzite, similar material to that which makes up most of the conglomerate, is seen to consist of interlocking grains of quartz together with a little sericite and iron ores.

A thin section of a mcdlum-grained, pink granite pebble shows it to be made up of twinned and untwinned feldspar, and quartz. The feldspar is partly altered to sericite and calcite. The occurrence of granite pebbles in the conglomerate is rare.

Relation of Hastings conglomerate to Grenville limestone and Laurentian.—The evidence for belleving that an unconformity occurs between the conglomerate and limestone is found on the southwest part of the area near the Mississippi river, at the point marked "R" on the map. ifere a cliff about 35 feet high cuts across the strike of the rocks so that the contact of the conglomerate and the Grenville limestone is well exposed. The latter contains at this point about fifty per cent. of a medium-grained, granular quartz or quartzite. The pebbies in the conglomerate are similar to this quartzose facles, and it is, therefore, believed that they have resulted from its disintegration. The

 This conglomerate was briefly described by Dr. R. W. Ells, Report Geol. Sur., Canada, Vol. XIV, 1901, p. 47 J.

The Pre-Cambrian Geology of Southeastern Ontario

presence of a few ilmestone pebbies in the conglomerate is additional evidence of an uncouformity between the two series.

If the conglomerate be followed from this point to the southwest for about half a mile, the pebbles will be found to gradually decrease in number until the rock becomes a mica-schist. Similarly, at the northeast end of the belt, the conglomerate facies passes into various schistose and gnelssold rocks.



Fig. 39. Hastings conglomerate, Palmerston township, near the village of Ompah, Frontenac county. The part of the cliff shown in the photograph is about 15 feet high.

In some places a mica-schist or gnelss occurs at the contact of the Grenville limestone and the conglomerate. Here the structure has the appearance of a conformable relationship, if the unconformity above described were not taken into consideration.

The conglomerate contains pebbles of dark-colored gnelss, and, more rarely, of granite. The presence of these pebbles is evidence of an unconformity between the conglomerate, on the one hand, and granite and dark-colored gnelss on the other.

. 4

1913

in a eissic antly s are these andy, darkdiffie and stone,

s are

hills mveh

s it to ali of merate

ateriai oeking

ade up serieite

he evinestone narked roeks xposed. ranuiar artzose n. The

Canada.

THE LAURENTIAN AND GRENVILLE SERIES

Much of the area shown on the accompanying sketch map is unetched, indicating that the rocks have not been subdivided, but, as already pointed out, it is believed that they are largely of Laurentian and Grenville age, since pebblas of granite, limestone and dark-colored gneiss occur in the Hastings conglomerate. This part of the map is somewhat complex, consisting, as it does, of hundreds of limestone and gneiss lenses, resting in more or less vertical attitude, and interbanded with one another.

The problem of the quarts-feldspar gneisses associated with the limestones is not a simple one. For example, the road for about a quarter of a mile north and south of the village of Ompah passes over some twenty parallel bands of gneiss, which vary from a few feet to 800 feet in width, and average about 30 feet. The gneisses are interbanded with crystalline limestone, and the question arises: Does this alternation of gneiss and limestone represent a sedimentary succession?

In order to determine its origin, whether igneous or sedimentary, one of the typical gneissoid lenses, several feet wide, north of the hotel was sampled. The rock has a grey color, is of medium grain, and is made up of an acid plagioclase, microcline and quarts, together with biotite, muscovite and a few grains of calcite. An analysis gave the following results:

Typical grey gneiss, northeast of hotel at Ompah. Palmerston township, Frontenac county.

910																																													Per cent	
5102 .	•	•	٠	•	• •	• •	•	•	•	•	• •	• •	•	•	•	• •	• •	•	•	•	•	• •	• •	•	•	•	•	•	• •		•	•	•	•		•	•								67.42	
AI ₂ O ₃	•	٠	•	•	• •	• •	•	•	•	• •		•	•	•	• •						• •																								15.74	
re ₂ O ₂	•	•	•	• •	• •		•	•	• •												• •																								.35	
FeO .									• •																							ľ		•	•		•••	•	•	•	•	•	•	••		
MgO .																Ĩ	·	Ī	ľ		•••		•	•	•	•	•	• •		•	•	•	•	•	•	•	• •	•	•	•	•	• •	• •	•	3.46	
CaO	Ċ	Ĩ	·			Ī	•	•			•	•	•	•	•••	•	•	•	•	• •	•••	•	•	•	•	• •	• •		•	•	•	•	•	•	•	•	• •	•	٠	•	•	• •	• •	•	1.86	
CaO.	•	•	•	•	•••	•	•	•	• •	•	•	•	•	•	• •	•	•	•	•	•	•••	•	•	•	•	• •	• •	•	•	•	•	•	•	•	• •		•	•	•	•	•	• •		•	3.36	
Na ₁ O	•	•	•	• •	•	•	•	•	• •	•	•	•	•	• •	• •	•	•	•	•	•	• •	•	•	•	•	• •			•	•	•	•	•	•	• •		•		•	•	• •				2.94	
K ₂ O .	•	•	•	• •	• •	•	•	• •	• •	•	•	•	•	• •	•	•	•	•	•	• •	• •	•	•	• •	• •		•	•	•	•	•	•	•	• •				•		•					1.73	
H <u>1</u> 0	•	•	•	•••	•	•	•	•	• •	•	•	•	•	• •	•	•	•	•	• •	• •	•	•	•	•	• •	• •	• •	•	•	•	•	•	•	•			•			•					8.55	
CO2 .	•	•	•	• •	•	•	•	•	•••	•	•	•	•	• •	•	•	•	•	• •	• •	•	•	•	• •	•••	•	•	•	•	•	•	•	• •	• •	•	•	•	•	•	•	• •	•	•	•	.31	
				т	0		1																																						100.72	
				1			•	•		•	•	•	1	•	•	•	•		•••	•	•	•	•		•••	•	•	•	•	•	•	• •	•	•	•	•	•	•	•	• •	• •	•	•	•	100.72	

The analysis shows that the gneiss is of igneous origin. It would seem probable, therefore, that many of these gneissoid bands are parallel dikes or sheets which have been intruded between the schistose or bedding planes of the Grenville linestone in much the same manner that the Laurentian has invaded the Grenville sediments at Mazinaw lake or at Harlowe. The two latter places are described in connection with the Actinolite-Cloyne area.

Another analysis was made of a band of gneiss, 6 inches wide, which occurs in the limestone near the north end of the bridge over the Mississippi river. The gneiss has a pinkish grey color, and consists essentially of twinned and untwinned feldspar, together with subordinate amounts of biotite. The analysis of the rock gave the following results:

SiO2 47.56 A1:03 47.56 Fe204 24.65 Fe0 .36 Fe0 454 MgO 5.15 CaO 6.58	t.
FeO	
MgO	
MgO	
MgO	
CaO	
6.58	
Na ₂ O	
K ₂ O	
H ₂ O	
CO ₂	

No. 4

No. 4

1913

licating ed that one and someresting

is not outh of y from banded as and

typical a grey quarts. he fol-

ntenac

bable, have ne in ats at h the

n the s has ether owing

The Pre-Cambrian Geology of Southeastern Ontario

The analysis shows that this six-inch band of gneiss has the composition of an igneous rock, and was probably a dike which intruded the crystalline ilmestone.

The composition of many of the crystalline ilmestone bands, associated with the gneisses, is shown in the following table :---

No.	CaO	1	MgO	Al _y O _s + Fe _s O _n	Insoluble	Loss on Ignition	Total
1 2 3 4 5 6	43.30 32.43 49.80 52.52 40.79 27.20		6.94 18.86 1.36 0.58 3.92 15.72	3.34 1.34 0.90 0.60	13.30 2.70 6.48 4.44 4.55 3.78	32.61 44.40 41.12 41.60 42.60 44.05	99.59 99.73 99.66 99.74

1. Thirty chains southeast of bridge over Mississippi river at edge of small pond.

2. Lot 24, concession II, Palmerston township, on old road.

3. East part lot 25, concession II, Palmerston township, at road side.

4. Lot 23, concession II, Palmerston township, north part of lot on old road.

5. Twenty chains east of Ompah post office at road side.

6. Two and a half miles east of Ompah, near talc prospect.

GRANITE AND PEGMATITE INTRUSIVES

These acid intrusives are the youngest rocks in the area, and have been found at several places, including the following: (1) At the northeast end of Madawaska (Upper Trout) lake a coarse-grained, massive granite, showing at times a well-developed graphic texture, cuts the crystalline limestone, (2) A few hundred yards northeast of Ompah post office a coarse-grained, granite-pegmatite cuts diagonally across the strike of the gneiss and limestone. These granites and pegmatites may be of the same age as the Moira granite at Madoc.



Fig. 40. Ifsstings conglomerate, showing squeezed pebbles Palmerston township. Frontenac county.






Fig. 42. Specimena of ataurolite from jot 26, concession 10, Ciarendon township, Frontenac county.


Limestone occurs to the south of the staurolite schist, quartz-feldspar gneiss to the north. The series of altered, pre-Cambrian sediments strikes E. 10° N. and dips about 60 degrees to the north. The staurolites, which are sometimes as long as three inches, are embedded in a groundmass of white sad greeu mica. Garnets are commonly found in the schitt, and also a light grey mineral with good prismste cleavage which is probably cyanite, but is not definitely determined.

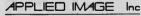




MICROCOPY RESOLUTION TEST CHART

(ANSI and ISO TEST CHART No 2)





1653 East Main Street Rochester, New York 14609 USA (716) 482 - 0300 - Phone (716) 288 - 5989 - Fax




MAP of the

GILMOUR

TOWNSHIPS of LIMERICK and TU

PROVINCE OF OI

company Part II. Volume 22, Report To a Hon. W. H. Hearst Minister





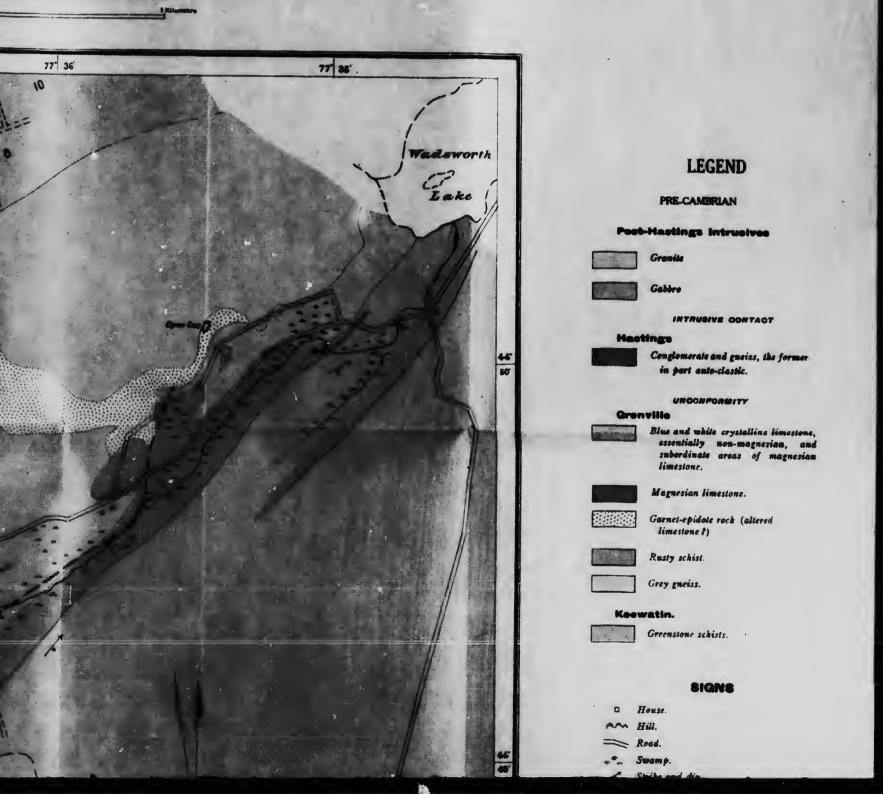


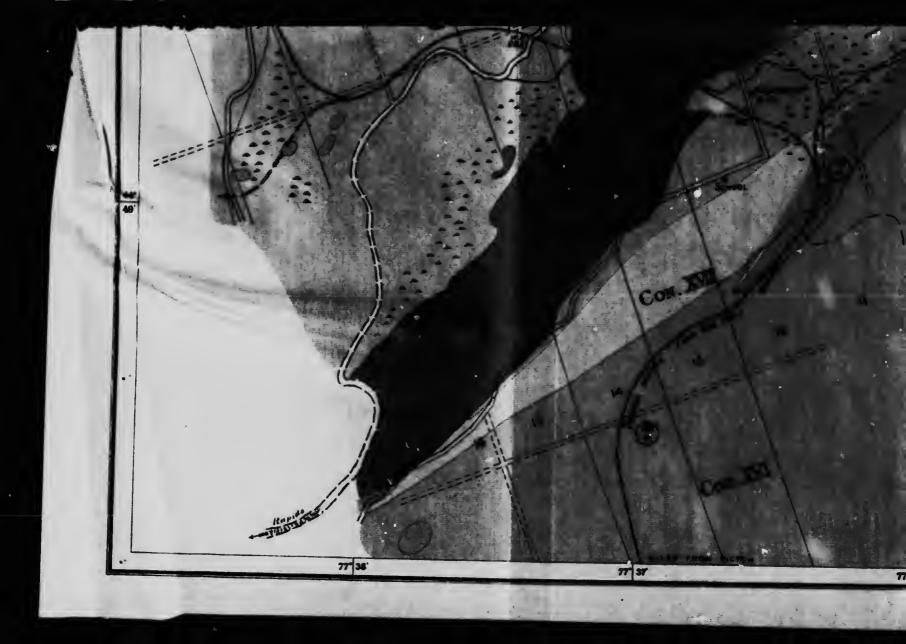
MAP OF THE


UR AREA

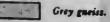
and TUDOR, HASTINGS COUNTY OF ONTARIO 22, Report of Bureau of Mines, 1913.

Willet G. Miller. Provincial Geologist. or ¹/₄ Mile = 1 Inch









Keewatin.



Greenstone schists.

SIGNE

0	House.
AM	Hill.
1	Road.
***	Swemp.
5	Strike and dip.
-	Elevation in fast abo

SOURCES OF INFORMATION

ve sea level.

TOPOGRAPHY

Central Ontario Railway plan. Townihip plans; Department of Lands, Forests and Mines.

Pacing and compass survey by C. W. KNIGHT. Bancroft map by DRS. ADAMS and BARLOW. Compilation by W. R. ROGERS.

Geologically surveyed by WILLET G. MILLER and CYRIL W. KNIGHT.



THE GILMOUR AREA

INTRODUCTION

The Gilmour area, which covers about ten square miles. is included in the Bancroft map* of Adams and Barlow, and occupies a small portior of the township of Tudor, Hastings county. We have mapped the rocks in somewhat greater detail than that shown on the Bancroft sheet, in an endeavor to throw further light on a peculiar conglomerate which was discovered by Dr. Barlow several years ago.t The nature of some of this conglomerate is still uncertain. The members of the International Committee, who examined the occurrence in 1906, were not agreed as to its origin. Barlow condered it to be autoclastic in origin, and believed that the rock has been produced by crushing and brecciation. Other members of the committee regarded the conglomerate to be in part of autoclastic origin, and, in all probability, in part of volcanic origin, representing tufaceous material derived from volcanic centres now represented by the masses of graulte associated with it." Messrs. Cushing and Adams, members of the ommittee, found that the conglomerate was interstratified with limestone, and conequently of the same age as these rocks. The committee concluded that the conglomerate s of interformational origin, and has no special structural significance.

In this report we 'ave classified certain rocks as of Keewatin age, believing them o have been originally basic lavas, and have separated them from the Grenville sedients. The supposed thickness of these s iments is thus reduced.

The area is not an ideal one in which to work out the age relations of the sediments, because the latter have been intruded by masses of gabbro and granite which ave helped to metamorphose them and render their relationships obscure. It is conidered, however, reasonably certain by the senior author of this report that the onglomerate is largely a true water-worn scdiment, and that it rests unconformably n the Keewatin greenstones and the Grenville sediments.

ROCKS OF THE AREA &

We classify the pre-Cambrian rocks of the Gilmour area as follows:---

e-Cambrian

POST-HASTINGS INTRUSIVES

Granite, acld dikes, gabbro.

(Intrusive contact)

HASTINGS SERIES

Conglomerate and gnelss, the former in part autoclastlc.

(Unconformity)

CRENVILLE SERIES

(1) Blue and white crystalline limestone, essentially non-magnesian, and subordinate areas of magnesian limestone.

- (2) Magneslan llmestone.
- (3) Garnet-epido'e rock (altered lin'stone).
- (4) Rusty schist.
- (5) Grey gnelss.

KEEWATIN

Greenstone schlst.

The rocks, beginning with the oldert series, are described in following paragraphs.

*Geological map of portions of Hastings, Hailburton, and Peterborough counties, wince of Ontarlo, by Frank D. Adams and Alfred E. Barlow. The map, No. 770, ac-panies Memoir No 6 of the reports of the Canadian Geological Survey. While the map wis in detail lithological distinctions, age relations of the rocks are not indicated. †On the Origin of some Archean Conglomerates.—The Ottawa Naturalist. Feb., 1899, \$\$ Special Committee on the Correlation of the pre-Cambrian Rocks of the Adirondack untains, the "original Laurentian area" of Canada, and Eastern Ontario.—Journal of \$ See map No. 22 f.

THE KEEWATIN

The Keewatin series consists of fine or medium grained green schists, resting in almost vertical position, and composed iargely of horn dende and chlorite, together with occasional remnants of plagicciase phenocrysts. The general name amphibolite has been applied to these green schists and many other dark-colored rocks, and they have been considered by Adams and Barlow to be mostly altered sediments.^{*} In the Gilmour area, however, the chemical composition of the green schists, and the presence of amygdules and volcanic fragmental material, show that the rocks were originally basaita, and therefore of igneous origin. The fragmental factes may be seen about half a mile south of the railway station at Gilmour, on the west side of the track, and also on the east side of what is locally known as the "Snow" road, one mile south of Macdonald's siding. The two analyses given below show that these green schists have the composition of basaits, and should not be grouped with the Grenville schiments.

	1.	2.
S10 ₂	48.10	46.34
Al ₂ O ₃	17.14	19.31
Fe ₂ O ₃	6.69	5.80
FeO	11.83	10.14
MgO	4.33	1.13
CaO	7.09	10.22
Na ₂ O	2.68	2.07
K ₂ O	6.48	1.00
H ₁ O	2.00	2.08

Nos. 1 and 2, green schists south of Gilmour station, Tudor township, Hastings county.

An analysis was also made of some of the volcanic material associated with the schists. The fragments which are basic and schistose are not more than a few inches in diameter and have been flattened out parallel to the prevailing schistosity of the rocks. The outcrop is several feet in diameter and cannot be separated from the green schists with which it is in contact.

Volcanic fragmental material, associated with the greenstone schists, one mile south of Gilmour, on the west side of the railway track.

	Per cent.
BIO ₂	
M ₂ O ₃	. 20.47
⁷ e ₂ O ₁	. 2.09
ТеО	. 9.56
MgO	
CaO	
Na ₂ O	
ζ ₂ Ο	
H ₂ O	. 5.80
Co ₂	

100.42

t

0

86

8

0

e

It may be noted that the greenstone schists which are here classed as Keewath have a strong resemblance to rocks of similar age in other parts of Ontario. Moreover, we have found a few narrow bands, several inches wide, of jaspylite, resting in these schists, and it is considered that the presence of this characteristic iron-formation further strengthens the reason for classing the rocks with the Keewatin.

[•] Geology of the Haliburton and Bancroft areas, by F. D. Adams and A. E. Barlow. Memoir No. 6. Department of Mines, Geol. Survey Branch.

No. 4

1913

astings ith the inches of the

outh of

ewatia

reover.

ing in

mation

Barlow.

green

The Pre-Cambrian Geology of Southeastern Ontario

THE GRENVILLE SERIES

The Grenville series consists of sediments which include limestone, rusty schists and grey gneiss, the latter probably being an altered greywacké or closely allied rock. These sediments, which are all schistose, lie in more or less vertical position closely infolded not only with the Keewatin greenstone schist, but also with the younger Hastings conglomerate, later to be described. They are considered to constitute a conformable series which was deposited on the surface of the submarine Keewatin lavas.

Grey gneiss.—The grey gneiss was probably originally greywacké or other sedimentary material, but it is now altered to a gneissic or schistose tock consisting of quartz, feldspar, 1 ica and other minerals which do not show the original fragmentary texture.

Rusty schirt.—Rusty schists are weil exposed south of Gilntour station and elsewhere in the area. They are fine-grained rocks, the rusty color of which is due to the decomposition of pyrite or pyrhotite. Similar rocks have been described by Adams and Barlow, and are believed by them to be of sedimentary origin; one of these areas occurs about six or seven miles north of Gilmour, between Ormsby Junction and Ormsby, which is said by the last-mentioned writers to be the thickest body of typical rusty weathering schist in the Bancroft area, it having a thickness of a mile. Thin sections of the rusty schist at Gilmour examined under the microscope show the rock to consist essentially of blotite, quarts, feldspar, calcite, pyrite and ilmonite. In certain other parts of southeastern Ontario these schists contain graphite, as at the Canadian Suiphur Ore Company's mine, southwest of Queensboro. Two analyses of samples from the rusty schist at Gilmour were made. They indicate a sedimentary origin.

810.	1.	2.
SiO,	63.12	73.78
Al ₂ O ₃	3.94	9.44
FeO	4.04	4.93
Fe ₂ O ₂		1.03
MgO	2.65	2.37
CaO	4.99	1.09
Na,O	.73	2.72
K ₂ O	1.30	1.51
H ₂ O	1.33	2.57
CO ₂	4.67	.63
FeS ₂	13.32	
	100.09	100.07

No. 1. Rusty schist, one mile east of Gilmour, Tudor township, Hastings county. No. 2. Rusty schist, secon? railway cut, south of Gilmour station, Hastings county.

Garnet-epidote rock (altered limestonet).—The map shows on the southern edge of the granite. to the east of Gimour, a rock which is made up iargely of the minerals garnet, epidote and bornbiende. This garnet-epidote rock appears to have been originally a limestone which has been altered by the intrusion of granite. There is generally a contact zone of only a few inches between the unaltered limestone and the garnetepidote rock. It may also be noted that the granite sometimes comes in contact with the blue limestone, producing little or no alteration. The contact action of the granite on the limestone is described by Messrs. Cushing and Adams in the following words: ".... at the granite mass immediately about its contact with these rocks, exerted a very pronounced exomorphic contact action, changing the limestones for a distance of at least 100 yards into a mass of reddish-green rock, consisting of an admixture of epidote, garnet, pyroxene and other minerals."*

* Journal of Geology, Vol. 15, pp. 202-203.

Magnesian crystelline limestone.—The crystalline limestone at Gilmour is largely the blue, essentially non-magnesian variety, but our map of the Gilmour area shows a very small exposure of magnesian limestone about a quarter of a mile southwest of the railway station. It is less than 100 feet long and occurs at the edge of a swamp in contact with the Hastings congiomerate. This dolomitic limestone weathers to a yellowish-brown color, is fine-grained and resembles he magnesian limestones already described in other parts of this report, especially at Belmont lake. An analysis of the rock showed it to have the following percentage composition:

Ca0	29.13
	18 70
CO	43.90

Blue and white crystalline limestones, essentially non-magnesian.—These ilmestones, which are fine-to-medium in grain, predominate in Gilmour. Their composition is shown in the following table:

	1.	2.	3.	4.	Б.	6.
CaO		40.00	48.26	51.42	52.71	52.08
MgO	1.07	.03	.74	.89	.01	.03
(°O ₂	42.76	31.56	39.86	40.65	42.30	40.46
Insoluble	2.91	26.06	8.84	5.02	1.34	2.25

Speciniens Nos. 1, 2 and 3 were taken a few hundred feet north of Giimour post office, at distances of 10, 15 and 100 fret respectively, south of the contact of the innestone and conglomerate. No 4 is from the first railway cut south of the station. No. 5 is a hlue ilmestone about one and a half miles northwest of Giimour; it has been partiy brecclated into fragments, Fig. 43, from a few inches to four feet long, and these have been cemented together hy a hrown calcite, the analysis of which is given under No. 6. Analyses Nos. 5 and 6 tend to show that the chemical composition of the crystalline ilmestones of the region, viz., whether they contain high or low percentages of magnesia, does not depend on the degree of dynamic metamorphism to which they have heen subjected.




Fig. 43. Brecciated "blue" limestone. The fragments ar, set in a matrix of brown limestone which has a similar chemical composition to the fragments. Township of Tudor, near Gilmour.

No. 4

1913

iargely a shows west of swamp ers to a aiready s of the

estones. s shown

ur post ie inme-No. 5 partly se have No. 6. staiiine gnesia, e been

The Pre-Cambrian Geology of Southeastern Ontario

THE HASTINGS SERIES

The Hastings series at Glimour consists of conglomerate, much of which is, however, a fine-to-medium-grained, grey, calcareous and micaceous gneiss, in which it is difficult to distinguish the fragments from the matrix. This is especially true on freshfractured surfaces. The best places to observe the fragments of the congiomerate are on weathered joint planes which lie at right angles to the strike of the rocks. The fragments, which are in form anguiar or round, consist of feidspar-porphyry, quartsporphyry, feisite, grey schist, and crystailine limestone. Thin sections of the finegrained matrix of the congiomerate show it to consist of quarts, feidspar, biotite, caicite and other minerais, this facies having the appearance of a greywacké. Bedding planes have not been recognized.

It is certain that some of the " congiomerate " is not a true water-worn sediment. For example, immediately west of the railway track, at mile post 92, there are granite dikes in the crystailine ilmestone; both rocks have become crushed and brecciated, the harder granite being squeezed into, and thus intermixed with, the softer limestone. This process has produced a rock which resembles a conglomerate, and which has had various names applied to it, e.g., autociastic congiomerate, pseudo-congiomerate, and

The analysis given below shows the composition of the schistose matrix of the congiomerate, the sample being composed of fifteen chips from various parts of the rock in order to obtain an average example :---

810,	
810 ₂	61.59
Ai ₁ O ₂	19.47
FeO	1.96
FeO	3.07
MgO	1.09
Na ₂ O	2.60
K ₁ O	3.32
H _i O	2.58
CO ₂	1.48
	.06

POST-HASTINGS INTRUSIVES

The igneous rocks included under this head are gabbro, granite and acid dikes. The gabbro occurs in dikes and in irreguiar masses, some of which are shown on the map.

Medium-grained granite occurs in several places, and it is probably the youngest rock in the area.

A few hundrel yards northeest of the railway station there are present peculiar acid dikes, having a light grey or cream-like color. They are fine in grain, and under the microscope consist largely of muscovite, together with feidspar and quartz. The quartz, which has a clear, purple color, is not common, and occurs in the form of round phenocrysts. The following is an analysis of one of these peculiar-looking dikes:----

S10,		peculiar-looking dik
SiO,	• • • • • •	60.18
Ai ₁ O ₃	• • • • • •	
Fe ₂ O ₃	• • • • • •	1.31
FeO	• • • • • •	0.66
MgO	• • • • • •	
CaO	••••	
Na ₂ O	•••••	4.82
K ₁ O	••••	1.37
H ₂ O	•••••	1.12
CO ₂	••••	
MnO	•••••	····· Trace

87

hich

98.31

Relationships

Relation of Grenville sediments to Keewatin .- in the Actinolite-Cloyne area the normal succession of the Grenville sediments is : (1) Quartsite, greywacké, rusty schist, and iron formation; followed by (2) magnesian and non-magnesian limestones. At Glimour this succession does not appear to hold, and it is found that grey gneins (altered greywacké), rusty schist and crystalilne limestone rest successively on the Keewatin schists. Southwest of the post office, for instance, the grey gnelss rests upon the greenstone schist, there being a gradual transition between the two rocks. Southeast of Glimour the rusty schist lies directly on the greenstone schist, but, where the contact between the two rocks could be observed, it was found that the juncture between them was sharp and well defined. Again, immediately south of Wadsworth lake, the crystalline limestone seems to lie directly on the greenstone schists, although in places there may be a small thickness of greywacké or quartaite, now altered to schistose material, lying between the two rocks. Along these contacts we have not found any evidence that the Keewatin greenstones are intrusive into these sediments, and it is, therefore, believed that the greenstones originally formed a basement on which the sediments were deposited, in the same manner as has already been described at Beimont lake and in the Actinoilte-Cioyne area.

It is probable that among the greenstone schlats, which have been correlated with the Keewatin series, there are later intrusions of basic rock which are younger than the Grenville sediments. Thus, a few miles south of Gilmour station at mile-post \$7 there occurs on the east side of the track a small area of crystalline limestone having the following percentage composition: CaO 52.67, MgO 1.24, CO, 43.38. The greenstone near at hand appears to be intrusive into this patch of limestone, and is probably of the same age as the gabbro to the southwest, which is a post-Hastings intrusive.

Relation of Hastings to Keewatin and Grenville.—Although bedding planes have not been recognized in the conglomerate, this rock is considered to be a true conglomerate on account of the presence of round pebbles, which look like water-worn fragments. A contact of the conglomerate and crystalline limestone occurs about a quarter of a mile southwest of Gilmour railway station where a small patch of brown crystalline lime atone occurs. The conglomerate here holds pebbles of the limestone, and these pebbles may also be seen at several points to the northwest. Their presence in the conglomerate shows that an unconformity occurs between the crystalline limestone and the conglomerate. An analysis of one of these limestone pebbles gave the following results: CaO 22.71%, MgO 14.46%, CO, 33.75%.

This is the only place in the Gilmour area where there is direct evidence of an unconformity between the Hastings conglomerate and the limestone member of the Grenville series. An unconformity is, howeve, Inferred to exist between the rusty schist and grey gneiss of the Grenville and the greenstone schist of the Keewatin, on the one hand, and the Hastings conglomerate on the other, because this unconfor lity is known to occur between similar rocks in other parts of southeastern Ontario already described.

The rocks which yielded pebbles of quartz-porphyry and feldspar-porphyry have not been observed in the Gilmour area, but they are present in the Actinolite-Cloyne area.

Relation of post-Hastings Intrusives to Keewatin, Grenville and Hastings.—The granite and gabbro intrude the Hastings, Grenville and Keewatin rocks, and are therefore younger than these three series. The granite may be observed to intrude the conglomerate, the crystalline limestone, the garnet-epidote rock and the rusty schist. The gabbro intrudes the conglomerate, the crystalline limestone and the rusty schist. It also invades the greenstone schist; this intrusion may be seen at the southwest corner of the map, on the south side of the road.

The relation of the gabbro to the granite is not always clear. About a quarter of a mile east of mile-post 92, however, a few granite dikes intrude the gabbro, showing that the latter rock is older than the granite.

1

R. To

7.8.4.7.0.1.1.7.2.1.

開北に通信

山子町

ul.

wa the schist, s. At gneiss on the s upon Southbre the etween ke, the pinces histose ad any it is, ch the elmont

i with r than ost 87 having hatone bly of

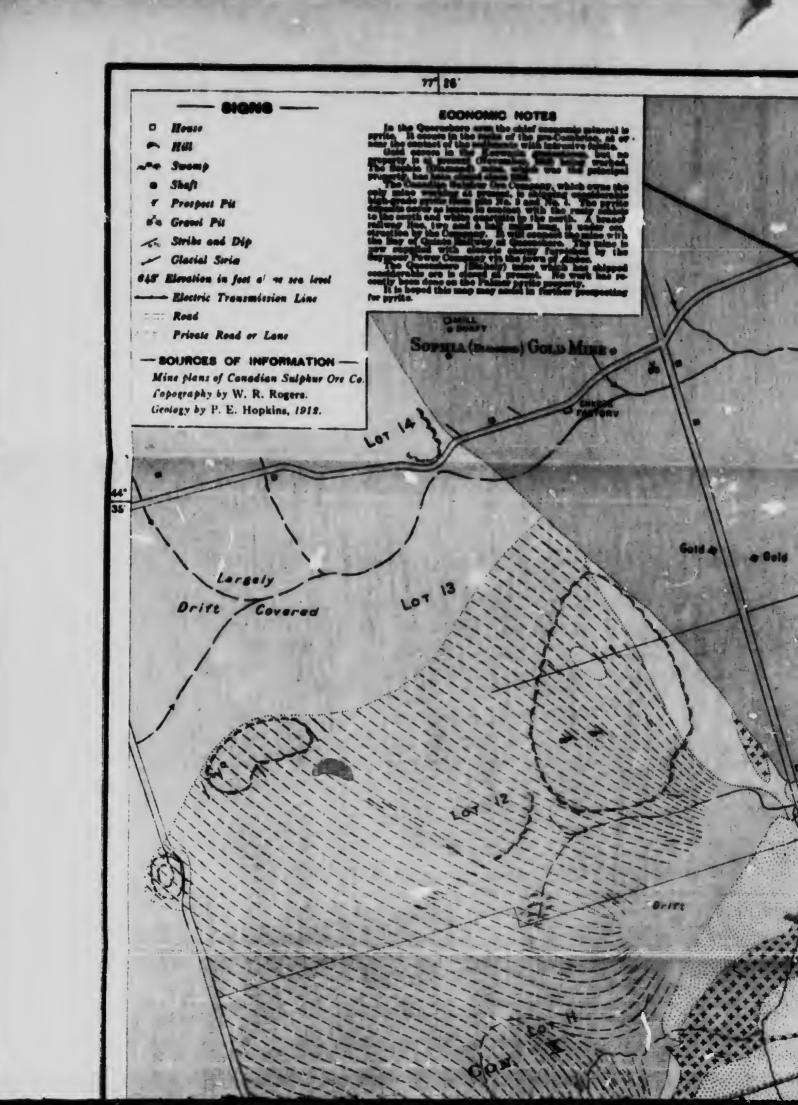
ve not nerate ts. A i mile iimeebbles nerate consuits:

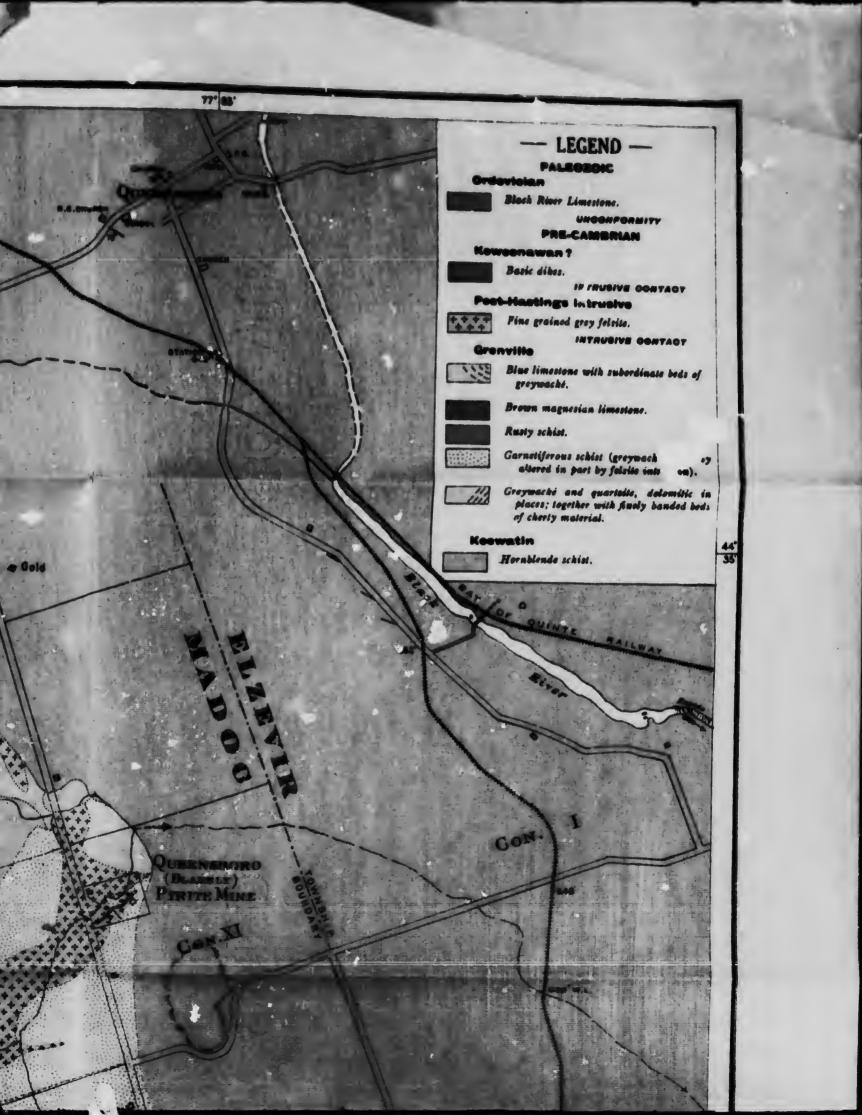
of an ember n the vatin, ruity ready

have loyne

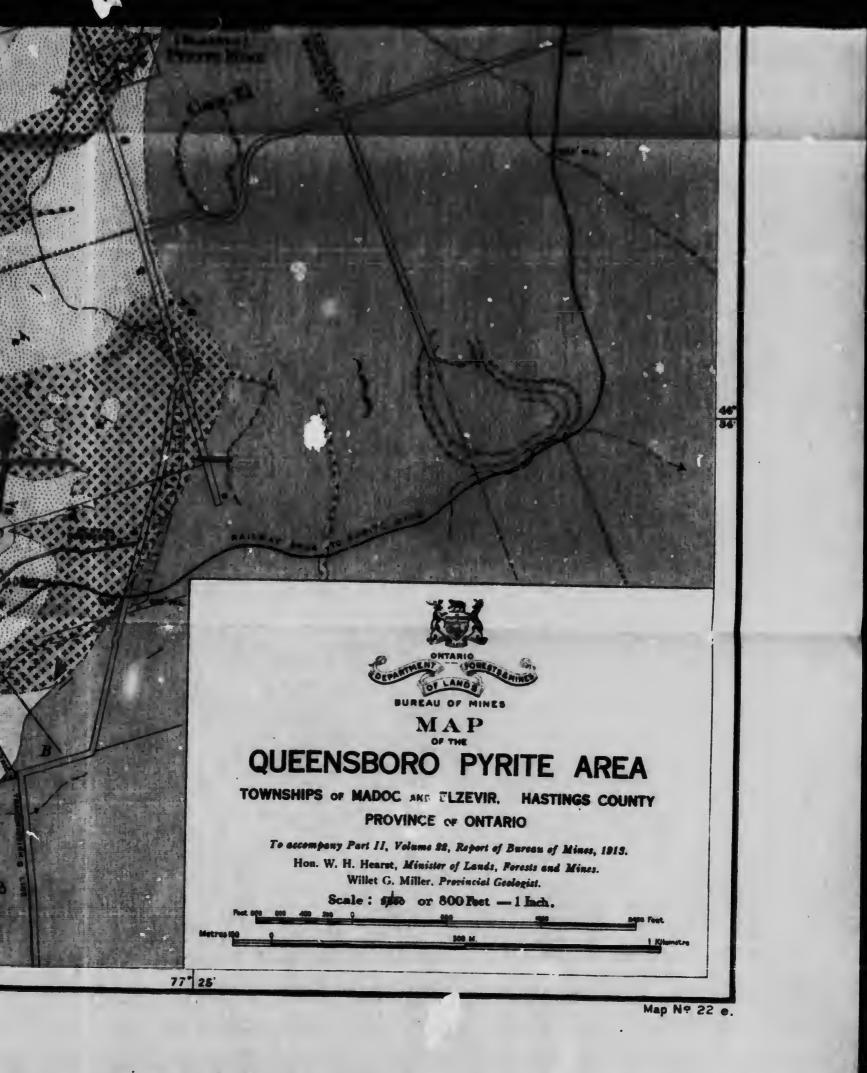
-The frorecon-The It orner


er of wing











1913

THE QUEENSBORO IRON PYRITES DEPOSITS

and

ECONOMIC MINERALS AND ROCKS OF OTHER AREAS

INTRODUCTION

It has frequently been pointed out that there occurs in southeastern Ontario a variety of minerals and rocks of economic value, probably as great as in any district of like size on the North American continent. Some of these deposits, including Tarble and trap, are inexhaustible. Others, including talc, Fig. 57, and iron pyrites, have proved to be of considerable economic importance. From time to time, during the last fifty years, the following minerals and rocks have been mined or quarried with varying success: gold, iron pyrites, zinc blende, copper pyrites, galena, mispickel, magnetite, hematite, talc, actinolite, mica, marble, ophicalcite, feldspar, fluorite, apatite, corundum, graphite and sodalite. Not all of these minerals occur in the comparatively small areas included in the map sheets accompanying this report and it will be necessary to confine the descriptions to those deposits which are found within the boundaries, or closely adjacent to, these mapped areas. All of the economic materials, with the exception of fluorite, appear to be of pre-Cambrian age. The fluorite veins penetrate the Ordovician, Black River, limestone.

The primary object of the work in the field being the determination of the age relations of the rocks, as a basis for future economic investigations, an attempt has not been made in this report to give a detailed description of the mineral resources. The iron pyrites occurrences near Queensboro have been investigated in some detail; the descriptions of these are by Mr. P. E. Hopkins. The notes on the Sophia gold mine near Queensboro are also from the pen of the same writer.

IRON PYRITES OF THE QUEENSBORO AREA

The iron pyrites deposits, described in following pages, lie close to the boundary of Madoc and Elzevir townships, Hastings county, near the village of Queensboro, on the Bay of Quinte Railway.

The chief economic mineral in the area is iron pyrites, which is used in the manufacture of sulphuric acid. The pyrites occurs in the Grenville sediments in close association with a felsite intrusion. The Canadian Sulphur Ore Company owns the principal property. Gold is also known to occur in the Keewatin greenstones, but no property is at present working. Gravel pits are numerous and afford material for road making.

The area was mapped in November, 1912, and accompanying this report is a colored geological map on a scale of 800 feet to the inch,* embracing about four square miles.

*Map No. 22 e.

The rocks of the area may be subdivided as follows:-

Pieistocene

GLACIAL AND RECENT

Paleozoic

ORDOVICIAN

Black River limestone.

Boulder clay, gravel and sand.

(Great unconformity)

Pre-Cambrian

POST-HASTINGS INTRUSIVES Basic dikes.

(Intrusive contact)

Fine-grained, grey felsite.

(Intrusive contact)

GRENVILLE SERIES

Blue llmcstone, with subordinate beds of greywacké; brown, magnesian limestone; rusty schist; garnetiferous schist (probabiy greywacké in part altered by felsite intrusion); greywacké and quartzite, dolomitic in places, together with finely banded beds of cherty material.

KEEWATIN

Hornbiende-schlst and plliow lavas.

The geological history of the area is similar to that for the district in general, given in the introductory pages of this report.

THE KEEWATIN

The Keewatin rocks are the oldest and among the most abundant rocks of the area. They consist dominantly of medium-grained, dark-green hornblende-schist with some chlorite-schist. At some points a less metamorphosed phase of the schist shows the ellipsoidal structure, as on lot 11, in the eleventh concession of Madoc township, which suggests that the original rock may have been a submarine basalt flow. At a rock-cut on the spur raliway, about 2,400 feet from the main line, the rock is gneissold. Dark layers of hornblende and chlorite are interbanded with light layers of secondary calcite, quartz and feldspar. The strike of the schist, which is shown in several places on the map, is usually parallel to the contact with the younger rocks.

The Keewatln greenstones were the basement upon which the rocks of the Grenville series were iald down.

THE GRENVILLE SERIES

Lying on the Keewatin greenstones are greywackés and gneisses, with occasional quartzite beds and thin bands of cherty material, garnetiferous schist, thin bands of rusty schist, and magnesian and non-magnesian crystalline limestones, classed as Grenville. On the map the quartzite and cherty bands are included with the greywacké, while the other formations are differentiated. These rocks are almost completely re-crystallized and dlp nearly vertically.

Greywackés.—The greywackés, which are extensive, occupy a relatively high hill. Included with them are occasional white quartitie beds together with finely banded heds of cherty material which in places is dolomitic. The greywackés are almost entirely re-crystallized, and the original sedimentary texture destroyed by the later intrusions and by the folding of the rocks. However, the microscope occasionally shows original angular fragments of quartz and feldspar set in a fine-grained matrix of quartz, feldspar, sericite and chiorite. Iron pyrites is abundant in places. Coarse and fine bedding is also of frequent occurrence.

13

The Pre-Cambrian Geology of Southeastern Ontario

The field observations clearly show the greywackés to be sedimentary, for the coarse and fine bedding is prominent in places. Moreover, light bands of massive quartzite beds alternate with the more argillaceous and darker layers. Some of the grey gneiss may originally have been a greywacké.

Several fresh samples of the greywacké were collected, and an analysis of a composite sample, by Mr. W. K. McNeill, gave the following results:---

Silica	Per	cent.
		61.02
Alumina		21.40
Ferric oxide		0.37
Ferrous oxide	••••	
Lime	• • • •	3.43
Magnesia	• • • •	4.40
Magnesia	• • • •	0.41
Potash		2.52
Soda		1.82
Sulphur		0.35
Carbon dioxide	•••	
Water	•••	1.74
	•••	2.2 3
		99.69

Fine-grained, white quartzite occurs in short bands, frequently up to 100 feet wide, ith the greywacké and limestone. In places it has been rendered so vitreous by thntense metamorphism a; to be scarcely distinguishable from the white felsite or quartz curring in veins. Are ind the workings on the Canadian Sulphur Ore Company's proerty the quartzite is very pure. Certain bands contain 80 or 90 per cent. sillca, the ccessory minerals being calcite and iron pyrites.

Garnetiferous Schist.—The garnetiferous schist is a dark, medlum-grained rock conlining garnets sufficiently abundant to characterize the rock as such. It occurs at and ear the margin of the felsite intrusion. The garnets have the usual red color, and inge in size from "ity small grains to crystals half an inch across. They often show rystal faces, bu "ntly occur massive in thin continuous bands. The weathered urface is characterize the garnets have resisted the forces of weathering more than the standard presents a very rough appearance.

Under the microscope the rock is seen to consist of garnet, often showing crystal utilnes, and an occasional feldspar crystal, both minerals being set in a fine-grained roundmass of quartz, feldspar and blotite. Iron pyrites, magnetite, chlorite and sericite re abundant.

A chemical analysis of the garnet shows it to be almandlte.

A 111	No. 1.	No. 2.
Sillca	46.06	39.12
Ferric oxide	8.18 1	
Ferrous oxide	17.75	33.28
Manganous oxide	0.24	0.80
Llme	3.84	5.76
Magnesia	1.05	0.70
Alumina	1.00	••••
	22.62	21.08
	99.74	100.04

No. 1 is a garnet near Queensboro. No. 2 is an analysis of a garnet from Dana's System of Mineralogy," 6th Edition, p. 441.

of greyy schist; in part cké and ith finely

al, given

s of the ist with st shows ownship, v. At a neissold. econdary al places

renviile

casional of rusty renville, hile the stallized

gh hlll. ed beds entirely rusions original eldspar, ding is

From the greywacké analysis in a preceding paragraph, it will be seen that the sill and alumina are abundant while the iron is low to yield much garnet directly from to greywacké. It is possible that the iron necessary to form such extensive garnet zon may have come from the feisite magma, for in places the garnetiferous schist pass gradually into greywacké. Some of the garnetiferous schist may be altered hornblen achist.

Rusty Schist.—The rusty schists, Fig. 44, or pyritous siates, are perhaps the leavest extensive of any of the sediment, but they are important economically on account the pyrite deposits being in close association with them. They occur in disconnected belt rarely exceeding 100 feet in width, and disappear beneath the drift to the southwest They are fine-grained, grey to black. All color, and possess a slaty cleavage in place Their composition is variable, and they include quartzose and feidspathic facies will iron pyrites, and in places pyrrhotite disseminated through them. In addition to iron pyrites, graphite occurs in fine flakes, and sometimes predominates over any other mineral, giving the rock its dark color.



Fig 44—Pyrite schist, or rusty schist, from iron pyrites mine of Canadian Sulphur Ore Company, Queensboro. Black spots are iron pyrites. One nicol in place.

The microscope shows over half the rock to be scricite with impregnations of quart and veinlets of calcite. The presence of so much iron pyrites and calcite favors rapid weathering, which explains the brown, burnt-like capping the schist takes on, hence the name, rusty schist. The schists originally were probably shales and sandstones. They can be seen to grade into quartite in a distance of six feet in pit No. 3 on the Canadian Sulphur Ore Company's property.

In other parts of this report rusty schists are described (1) near the village of Hariowe, (2) east of Bishop Corners, (3) near Giimour and elsewhere. 'The chemical composition of the rusty schists points to a sedimentary origin.

Magnesian Limestone.—The magnesian limestone is light brown in color and granular. It occurs almost continuously along the base of the blue limestone and s remnants in the greywacké.

1913

hat the silica ctly from the garnet zones schist passes d hornblende

aps the least n account of nected belts, se southwest ge in places : facies with ition to Iron r any other

The Pre-Cambrian Geology of Southeastern Ontario

An a 's by Mr. W. K. McNeiil shows it to be an impure dolomite.

4 11-	Per	cent.
i., ble	• •	15.20
Ferric oxide and aiumina		1.54
Lime		26.50
Magnesia		17.61
Loss on ignition	••	39.51
	-	
	1	.00.36

This sample was taken from a point 200 feet northwest of No. 2 shaft on the Canadian Sulphur Ore Company's property. The insoluble material is chiefly silica.

Blue Limestone.—In this area the blue ilmestone has nearly as great a volume as the Keewatin. The rock is fine-grained and of a blue or drab color. Analyses show that the percentage of magnesia is very low. Interstratified with the limestone are thin layers of greywacké and fine-grained quartzite which give the appearance of original bedding.



Fig. 45.—Photomicrograph of felsite at Iron pyrites mine of Canadian Sulphur Ore Company, Queensboro, Crossed nicols.

The rock is greatly foided and contorted. The strikes and dips are recorded on the map. Around the workings on the Palmer, and in a few other places, the blue immestone is altered to white marble. Some of the iron pyrites on the Paimer property occurs in the immestone near the greywacké.

Ali of the Keewatin and Grenville rocks described are cut by acid and basic Intrusives.

POST-HASTINGS INTRUSIVES

Felsite.—A very irregular, lens-shaped body of felsite occupies the central part of this area. It is very fine-grained, pink to grey in color, and resembles chert. Under the microscope, however, it has an igneous texture. An occasional small plagiociase phenocryst Fig. 45, occurs in a very fine-grained groundmass of quartz and feldspar. Secondary grains of magnetite are scattered through the rock.

On the whole the felsite is very fresh-looking and unaitered; but felsite-schist and felsite-breccias occur immediately to the west of the Blakely workings and to the southwest of the Canadian Sulphur Ore Company's workings. The brecciation, which was

s of quart avors rapid , hence the nes. They e Canadlan

village of e chemical

color and ne and as

probably caused by the intrusion of the trap dikes, may have assisted in the circulation of the iron and sulphur solutions.

On lot 10, in the tenth concession of Madoc township, are five small garnetiferor schist areas surrounded by felsite, which suggest that the felsite may be a sill of whi the present surface represents the top or bottom of the sill. The true structure may determined by further development work.

Basic Dikes.—Narrow dikes of altered diabase, up to 40 feet in wiith, are the younge pre-Cambrian rocks in the Queensboro area. They consist essentially of hornblende wi smail amounts of plagiociase and biotite. The secondary minerals are sericite an chlorite. Much magnetite is present. The diabasic texture can frequently be seen bot megascopically and microscopically. The dikes have been semewhat fractured, the sma fissures being filied with chalcopyrite, quartz and calcite.



Fig. 46.-- Gossan at pit No. 4, Canadian Sulphur Ore Company, Queensboro.

BLACK RIVER LIMESTONE

One small remnant of Black River limestone and sandstone, a few feet in thickness lies unconformably on the crystaillne limestone of Grenville age. The Black River limestone resembles the lithographic type, but is impure, due to numerous quart grains being scattered through it.

GLACIAL AND RECENT

The direction from which the ice movement took place, as shown by the striæ which are well preserved on the hard felsite, is about 30 degrees east of north.

Deposits of gravel, sand, clay and some marl cover a large area, containing fine farming and grazing iand.

The Pre-Cambrian Geology of Southcastern Ontario

Gossan

garnetiferou sili of which cture may be


1913

the youngest nbiende with sericite and be scen both d, the small

he circulation

The gossan, Fig. 46, forms the upper part of the pyrites-bearing deposit, due to the pyrites readily oxidizing. It is dark brown in color, somewhat porous in texture, and comparatively light in weight. One sample on analysis gave 19.5 per cent. iron and 5.4 per cent. suiphur. The weathered material is conglomeratic in places with limonite as the cementing substance. Some of the rusty capping may be leached rusty schist. its depth varies from two to thirty feet, the average on the Deiyea farm being about

There is often a slight depression in the surface immediately above the iron pyrites deposits, due to the pyrites veathering more rapidly than the surrounding rocks. Such a depression is often a good indicator for the prospector, aithough at times the heavy gossan may represent the oxidized root of a lode with no ore beneath. At the bottom of the gossan there is often a water channel.



Iron Pyrites Deposits

The iron pyrites deposits occur in the sedimentary rocks of the Grenville series and a close association with the post-Hastings feisite intrusion. The deposits are copperree, for the most part, ienticular in outline and conform in a general way with the trike and dip of the surrounding rocks. Much of the pyrites is rich enough to ship directly without concentrating. It is also largely free from impurities which are objecionable in the manufacture of suppuric acid. The mineral ranges from heavy dense material, containing about 50 per cent. of sulphur, to silicious pyrites containing about

After describing the deposits in more detail, the genesis of the pyrites will be con idered.

95

thickness. iack River ous quartz

triæ which

ining fine

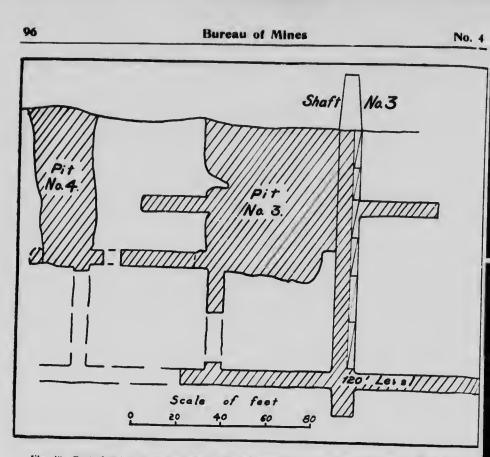


Fig. 48.-Part of underground workings, Canadian Sulphur Ore Company, April, 1913. Queensboro.



Fig. 49.-Canadian Sulphur Ore Company's property, looking east Queensboro.

nsboro.

1913

DESCRIPTIONS OF PYRITES PROPERTIES

Canadian Sulphur Ore Company's Iron Pyrites Property

This is the only property in the area which was being worked in April, 1913. It includes the north half of iot 9 in the tenth concession of Madoc township, the east half being known as the Delyea farm, Figs. 47 and 50.

Mr. Stephen Weilington, noticing the very red soil on the freshly ploughed Deiyea farm, decided to prospect for iron ore. On further examination, gossan was found on the hillside, and later merchantable iron pyrites was discovered.

In 1906, Mr. E. L. Fraieck described this property, then known as the Weilington prospect, as follows: "A series of pits and trenches have disclosed a belt of gossan over five hundred feet iong, two hundred feet wide, and about tweive feet in depth. The gossan is mainly conglomerate with iron oxide as a cementing material. Certain portions, however, are a fairly fine ilmonite. Here and there throughout this material are found boulders of high-grade pyrite up to tweive inches in diameter. Although the outside of these is oxidized, the angular outline is still discernible. Prospecting has as yet failed to reveal the parent iedge."*

By sinking shafts Nos. 1 and 2, Mr. Weilington encountered a pyrites iens, from which a carload was shipped in 1908.

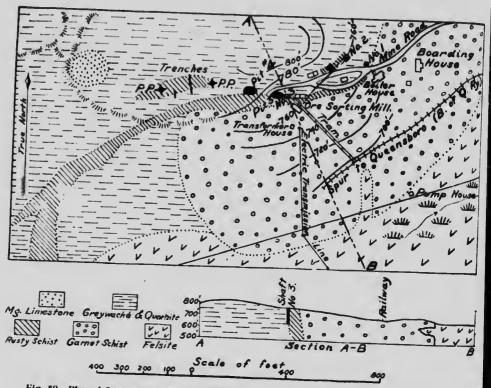
Later, the Canadian Pyrite Syndicate, under the management of Mr. G. H. Giliespie, bought the property, instailed a smail plant and shipped a few hundred tons of pyrite. in 1909, Mr. E. T. Corkili, Inspector of Mines, said:† "A shaft has been sunk 50 feet deep on the ore, and drifts started. Another shaft, 75 feet southeast, is 20 feet deep. About 500 tons of ore have already been shipped. Two small boliers are used to furnish steam for drills and holst."

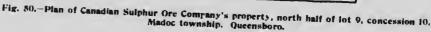
In the spring of 1910 the property was handed over to the present Company, which began shipments three months later and has continued shipping to the present. The workings have been described each year by Mr. Corkiii.‡

Mine Workings.--The pyrites is mined by underground and open-cut methods. The development work consists of three shafts and two open cuts, with some diamond-driil borings. Nos. 1 and 2 shafts, which are 75 and 100 feet deep respectively, are both filled with water at present. All the work is now confined to shaft No. 3 and the two open pits which are shown in the accompanying section, Fig. 48. No. 3 is a vertical shaft, with a cage and iadder compartment. It is 120 feet deep, with levels at 50 and 120 feet. At the second level there are drifts 75 feet east and 75 feet west in pyrites which runs 46 to 49 per cent. sulphur. The largest quantity of the pyrites has come from the open cuts, which are sunk largely in pyrites, although pieces of slate, quartzite and calcite are pertially or entirely enclosed in it. The surface of No. 8 pit is oval-shaped, 60 feet from east to west, 25 feet wide and 60 feet deep. Pit No. 4 is cylindrical in shape, having a diameter of 25 feet and a depth of 75 feet. Many trenches have been dug, but the overburden and gossan are so thick that the unaitered pyrites was seidom reached. A number of diamond drill holes have been put down to a depth of about a hundred feet.

Ont. Bureau of Mines Report, Vol. XVI, 1907, p. 161. Vol. XVIII, 1909, p. 136. Uol. XX, 1911, p. 109, Vol. XXI, 1912, p. 160.

The pyrites deposits.—The accompant; ag plan, Fig. 50, shows the geology and the workings on the south slope of perhaps the largest hill in the area. As already stated, the pyrites deposits are marked by gossan outcrops which extend from two to thirty feet in depth, and the bottom of the gossan is generally well defined and forms a water channel. The mineral beneath consists of pyrites in ienticular masses at the contact of the rusty schist and white quartrite. Occasionally horses of country rock are enclosed in the pyrites. The strike of the deposits is slightly north of east, while the dip is almost vertical, inclining a little to the south. Insufficient development work has been done to lefinitely outline the deposits, but lenses are known to occur from one to 25 feet in width, while the length is undetermined. In shaft No. 2 the pyrites is said to range from one inch to 15 feet in thickness. There are 18 inches of solid pyrites in pit No. 5. The great bulk of the mineral, however, has come from the open pits, Nos. 3 and 4, where the lenge is are as wide as 25 feet. Fig. 48.





The pyrites is of two grades. The low-grade is a slitcious, distinctly banded pyrites which contains about 35 per cent. of suiphur. At times it passes into pure quartzite in a short distance. The better quality of mineral, which is hard and dense, is fainting banded in places and contains from 46 to 49 per cent. of suiphur. The richness of the mineral may depend to some extent on the nature of the country rock. The pyrites, as well as the adjacent rock, is fractured in all directions, the cracks being filled with small veinlets of quartz, calcite, and more coarsely crystallized pyrites. Very small, angular, black particles of the rusty schist are also disseminated through the high-grade pyrites lenses. Under the microscope these particles are seen to consist largely of sericite, with some chlorite and quartz. They may be portions of unreplaced rock.

1913 The Pre-Cambrian Geology of Southeastern Ontario

It is evident that metamorphic agencies have greatly altered the pyrites deposits, the pyrites having been brecclated. The deposits consist of large angular pieces of pyrites, slate and quartiste cemented by quarts, calcite and secondary pyrites. The brecclated mineral occurs to a depth of 30 feet in pit No. 4, and diamond drilling has also revealed it at greater depths. In pit No. 4, a very little pyrhotite and chalcopyrite were deposited at the same time as the later generation of pyrites. The pyrrhotite from this pit gave a trace of nickel. There is also much pyrhotite disseminated through the rusty schist at the bottom of No. 3 shaft on the south side. This rusty schist on analysis gave a trace of gold and 17.23 per cent. sulphur.

99

The deposit for the most part is copper-free and non-nickellferous. Gold is also sbsent. The mineral ecutains no impurities, such as arsenic, zinc and lead, which are objectionable in the manufacture of sulphuric acid. The pyrites is rich enough to ship directly without concentration.

The contact of the pyrites and the rusty sehist is sometimes well marked, a selvage of a clayey material lying between the two. This more or less impervious selvago may have played an important part in guiding or deflecting the mineral solutions and thus



Fig. 51.-Shaft No. 3 as seen from top of shaft No. 2. Canadian Sutphur Ore Company, Queensboro.

promoted a better concentration of the suiphide. On the other hand, on the quartzite side the pyrites is frozen to the wail, and some country rock has to be blasted to get out all of the mineral.

It is important to know the depth to which the black rusty schlsts extend. It is probable that in the widest parts they go down to a considerable depth, as the dlp is about vertical.

In the old workings, on the 50-foot level, the wails are covered ln places with minute flakes of epsomite, $MgSO_4+7H_2O_2$.

Equipment.—The mine is equipped to produce from 50 to 100 tons of iron pyrites per day, yielding 40 per cent. of suiphur. Since December 11th, 1912, it has been run by electricity supplied by the Seymour Power Company, via Madoc. The three-phase, 130-horsepower motor runs a compressor which supplies air for two holsts, two pumps and five drillis. The surface and underground workings are lighted by electricity. About 50 men are employed.

No. 4

eology and As aiready rom two to nd forms a at the cony rock are hile the dip ik has been one to 25 is said to rites in pit its, Nos. 3

n 10,

Nou

V

MIA

pyrites tzlte in faintly s of the ltes, as ed with smail, h-grade geiy of ck.

As the pyrites comes from the mine it is dumped on a table, where it is raked over and the barren rock eliminated. The work of the pickers is facilitated by washing the dirt and dust from the pyrites by water from the mine pump. Plans are Leing made to transfer the pyrites a distance of about 300 feet from the bins to the railway cars by a gravity tram.

The pyrites, at present, is being shipped by contract to The Grasselli Chemical Company, Hamilton, and to The Nichols Chemical Company, Sulphide. The buyers purchase the pyrites as "run of mine," and do their own sising.

The Operating Company is the Canadian Suiphur Ore Company, Limited, of which Mr. A. Longweil is president and Mr. A. B. Willmott secretary and treasurer. The head office is 404 Lumsden Building, Toronto, and the mine address is Queensboro. Thanks are due to Mr. Willmott for permission to make use of the mine plans.



Fig. 52-Queensboro (Binkely) Iron Pyrites Mine, near Queensboro.

Blakely or Queensboro Pyrites Mine

The Blakely or Queensboro iron-pyrites mine, which was the first mine of the kind to be opened in this area, is situated in iot 11 of the eleventh concession of Madoc township, Fig. 52. The mine lies about a mile west of the village of Queensboro, and about a mile north of the Canadian Sulphur Ore Company's property. The mine, up to the autumn of 1906, shipped 65 carloads of pyrit⁵s running about 45 per cent. sulphur.

Mr. E. L. Fraleck described the property in 1907 as follows:*

"The deposit lies in a depression at the contact of a garnetiferous crystalline schist to the south, resembling that at Hungerford, and an intrusion of light grey granite [felsite] to the north.

"A small spring creek ran through the depression over a part of the deposit. This it was necessary to divert, and a shaft has been sunk, at the edge of the old creek bed, to a depth of eighty-five feet. At fifty feet in depth, water came in to such an extent that a drift was driven to the east for thirty feet and a cistern constructed into which,

*Ont. Bureau of Mines Report, 1907, Vol. XVI, pp. 160-161.

1913

ked over hing the ag made cars by

ourchase

f which he head Thanks

e kind Madoc o, and up to hur.

schist ranite

This k bed, extent which,

The Pre-Cambrian Geology of Southeastern Ontario

by means of wall plates and troughs, the water was trapped. At the bottom of the shaft a drift has been run to the west for twenty-five feet, and a cross-cut made twenty feet to the north. At the present time work in this shaft consists of drifting to the west from the fifty-foot level.

"One hundred and fifty feet to the west another shaft has been sunk to a depth of thirty feet.

"About one hundred feet southwest of the main shaft a zone of highly pyritous rock is being worked. Through this run several ienses up to four or five feet thick of medium-grade pyrite shading off into leaner ore. One iens contains disseminated copper pyrites. This is being worked by an open pit.

"The pyrite is hauled is teams to Queensboro atation and there shipped to the Contact Process Company is. Buffalo. The first twenty-one cars shipped averaged forty-seven per cent. of suiphus, and shipments up to the fail of 1906 amounted to sixty-five carloads.

"The highest-grade ore comes from a series of ienses close to the granite contact. That on which the main shaft is sunk has at the shaft a width of fifteen feet and a length of about fifty feet, thianing out towards the ends. To the west is a similar lens, as yet undeveloped, which shows a width, in a surface trench, of twenty feet of very high grade pyrite. The iron pyrites in these ienses is a hard, heavy, dense ore resembling a massive magnetite, the only impurity being thin velnlets of quarts. To the south is an extensive area of more or iess imperfect impregnation, yielding places from which a thirty-five per cent, suphur ore can be quarted.

"A noteworthy fature at this deposit is a smail vein to the west of the workings which has a north-wist strike and is about two feet wide. It has been opened hy a trench sixteen ong and four feet deep. It cuts the formation at an angle of 46 degrees an rs to possess well defined walls. The vein is composed of quarts, pyrite, copper a and argentiferous jamesonite. This vein is of later age than the pyrite. This vein possesses an interest on account of the rare occurrence of jamesonite in this country, and the present high price of antimony."

The above description still applies, except that the granite referred to in Mr. Fraleck's description is a fine-grained felsite which has been described in a preceding paragraph. The main shaft is now said to be 135 feet deep in practically solid pyrites, with a 100-foot drift to the west at the 50-foot ievel. The mine workings are at present full of water, the operations having ceased in 1908. Some rich mineral, coated with melanterite, still lies on the dumps.

The felsite, near the contact with the garnetiferous schist, is schistose and contains numerous brown crystals which appear to be vesuvianite. Along this contact, in the southwest pit on the property, is a pyrites deposit with a few interbedded layers of zine blende, a fraction of an inch in width. The deposit passes gradually into the garnetiferous schist, which is impregnated with pyrites some distance from the deposit.

The Palmer iron Pyrites Deposit

The Palmer property is the west Luif of lot 10 in the tenth concession of Madoc township. Blue crystalline limestone, interbedded with occasional thin beds of greywacké and quartzite, occurs over the greater part of the property. The limestone is cut by narrow trap dikes. In the limestone, in certain places near the deposit, are small pieces of marble and crushed greywacké presenting the aspect of a conglomerate.

The small open plt was filled with water and débris at the time of my visit. On the surface one or two feet of pyrites occur in the crystalline limestone and greywacké.

The pyrites is cut by quartz veinlets, some of which are two inches in width. Mr. H. Palmer, of Madoc, the owner of the property, discovered the gossan in 1907. After sinking five feet through it he reached pyrites upon which are the source of the source

After sinking five feet through it he reached pyrites, upon which he sank a plt nine feet deep, which is said to expose a deposit 15 feet wide. Mr. M. J. O'Brien took an option on the

Mr. M. J. O'Brien took an option on the property, and installed a small plant consisting of steam boiler, one drill and a pump. An open pit was sunk, from which a few carloads of pyrites were shipped.

Operations have been suspended and the plant has since heen removed: however, some pyrites still lies on the dump. A great part of it is granular and friable, the

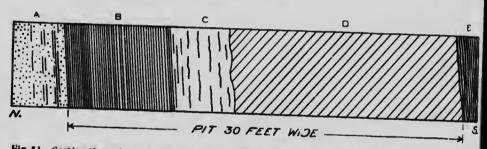
grains and crystals being ightly cemented by films of calcium carbonate. Much of the pyrites is crystallized in the form of pyritohedrons and cubes. This crystalline character shows that the pyrites is of secondary origin. No graphite was noticed in the pyrites. Mr. Paimer has since uncovered pyrites in a few other places on the property.

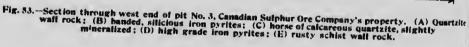
Genesis of the Iron Pyrites Deposits

Certain iron pyrites deposits of Ontario are closely associated with the iron ranges, while others are to be found along contacts of igneous rocks with schists or limestones. In this area the pyrites bodies occur along contacts, which are zones of weakness, in the rocks of the Grenville series near a felsite intrusion.

Of the three groups of suiphide deposits in the Queensboro area, those on the Canadian Suiphur Ore Company's property are at the contact of the rusty schist and quartzite, Fig. 53; those on the Blakely at or near the junction of the intrusive felsite and garnetlferous schist, while those on the Palmer are at the contact of the greywack and limestone. The larger pyrites deposits ile in or near the rusty schist beds, which leads one to associate these rocks with the origin of the pyrite.

No tourmaline was noticed, which would suggest igneous origin; but stringers of quartz, calcite, and highly crystallized pyrites cut the deposits. A 'ew sharp contacts on the edge of the deposits may represent fault planes.





The sulphide was probably originally precipitated in considerable quantity with clays, now rusty schist, in sea water. If the sulphide was deposited after the beds were folded, it would be difficult to account for the sulphide on the whole being somewhat evenly distributed in layers parallel to the handing of the rocks which are not equally porous. On the other hand, if the sulphide in the rusty schist is secondary, pyrites should be found ahundantly filling the cracks and surrounding the fragments in the brecciated beds; this condition, however, does not always exist. Nevertheless pyrites, at times, forms the ground mass in this hrecciated material and often cuts across the bedding at all angles, showing that part of it was deposited after the rock was formed.

The unleached schist is high in suiphur. One sample, across six feet of rusty schist at the bottom of No. 3 shaft on the Canadian Suiphur Ore Company's property, gave 17.23 per cent. of suiphur. A sample across six feet, near the surface of pit No. 3 on the same property and perhaps on the same rusty schist band, gave 3.73 per cent. of suiphur. A third sample, taken across 20 feet on the surface at pit No 0.73 per cent. of suiphur. The low suiphur content near the surface is due to the pyrites having heen leached out hy surface waters.

It is apparent that the pyrites occurs sufficiently abundantly in the rusty schist bands, or faihbands, to form large pyrite deposits if suitable conditions for concentration were present. The rusty schist and handed cherty material may be the equivalents of the pre-Cambrian iron formation, jaspliyte, in other areas.

1913

Much of the line characthe pyrites. y.

ron ranges, llmestones. ness, ln the

schist and schist and slve felsite greywacké eds, which

p contacts



) Quartzite iy

tlty with beds were comewhat t equally , pyrites s in the pyrites. cross the ormed. of rusty

y's proce of pit 3.73 per gave to the

y schist ntration lents of

The Pre-Cambrian Geology of Southeastern Ontario

The pyrites has been concentrated along fracture zones, produced by the folding of the schist and by igneous intrusions, which form favorable channels for the percolation of the iron and sulphur-bearing solutions.

That the felsite and lodes are intimately related is indicated by the fact that the iron pyrites deposits are always not far distant from the felsite. After the pyrites was deposited further shearing took place along these lines of weakness which brecciated part of the pyrites together with some of the wall rock. This fracturing probably took place during the intrusion of the various trap dikes in the vicinity. Numerous highly crystallized veinlets of pyrites, together with quartz, calcite, some chalcopyrite and a little pyrrhotite traverse the fractured pyrites and at times penetrate the wall rock. The pyrites appears to occur in at least three generations.



Fig. 54.--Photomicrograph of quartzite, of Grenville series, impregnated with iron pyrites. One nicol in place. Canadian Sulphur Ore Company's property.

The deposits have been greatly enlarged by replacement of the walls with pyrites. The mineral can be clearly seen replacing the quartz grains of the quartzite, Fig. 54, and the microscope shows much of the pyrites to have formed later than the other minerals. The wall rocks generally have pyrites in increasing quantities near the deposits.

Conclusion

In conclusion it may be said that one would expect to find iron pyrites deposits or urring in other areas along these rusty schist beds, where the conditions are similar to those which prevail at the Canadian Sulphur Ore Company's deposits. Pyritous schist areas, in which intrusives are present, are worthy of careful examination. However, the heavy drift over much of the country makes prospecting difficult.

The iron pyrites industry in Ontario, while small compared with the nickel, silver and gold industries, is nevertheless of importance, as the following table of statistics, compiled from Reports of the Bureau of Mines, will show.

Table showing the Production and Value of Iron Pyrites in Ontario for the Thirteen Years 1901-1913.

Year		Tons.	Value.
1901	••••••	7,000	\$17,500
1902 1903	•••••••	4,371	14,993
1904	••••••••••	7,469	21,693
1905	••••••••••••••••••••••••	13,451	43,716
1906	••••••	7,325	21,885
1907	••••••	11,090 15.755	40,583
1908	••••••••••••••••••••••	20.970	51,842 69,980
1909		28.946	78,170
1910 1911	••••••••••	33,812	98,353
1912	•••••••••••	43,629	118,457
1913	•••••••	20,744	71,043
		71,620	171,687
	Total	286,182	\$819,902

Fig. 54a. Cordova gold mine, mill and shaft-houses, Belmont township, Peterborough county.

No. 4

tel, silver statistics

en Years

1913

MISPICKEL

About a decade ago the production of white arsenic from the mispickei and quarts deposits at Deioro, in Hastings county, formed an important part of the white arsenic consumed on the North American continent.⁶ In 1902 the output of this material, which was manufactured wholiy by the Canadian Goldfields, Limited, was valued at \$48,000.00. The following year, however, it fell to \$15,420.00, and by 1904 the Company had ceased operations. But during the last mentioned year 72 tons of arsenic contained in ore from Cobalt, marked a new era in the production of arsenic in Ontario, which, in the year 1912, was valued at about \$79,000.00.

In southeastern Ontario there are no deposits of mispickei which are being worked at the present time. During the period when the Canadian Goidfields, Limited, at Deiora, was producing goid and white arsenic, several other properties in the immediate area were being operated. These ore bodies, including those of the Canadian Goidfields, which consist of irregular quartz veins containing goid and mispickei, all occur near the contact of the western edge cf a bathylith of granite known as the Moira granite, which covers an area of about 18 square miles, and occupies parts of the townships of Marmora and Madoc in Hastings county. The quartz veins and their associated minerais are probably connected genetically with the granite intrusion.

Other deposits of mispickei occur at the following places: (1) The Jeffry prospect, in the ninth concession of Faraday township, seven miles west of L'Amable station, Central Ontario Raiiway, Hastings county; (2) James property, at the viliage of Actinoiite, Hastings county; (3) Kennefic property, iot 7, in the fifth concession of Anglesea township, Addington county; (4) Rebstc . property, iots 2 and 3, in the fifth concession of Kaiadar township, Addington county; (5) Cook property, iocated five miles southeast of Pievna viliage, Clarendon township, Frontenac county. Details concerning these properties are given in an article by J. Walter Weils, in the Eleventh Re, ort of the Bureau of Mines, pp. 101-105.

FLUORITE

Several veins of fluorite, or fluorspar, varying in width from a few inches to six or seven feet, occur within a radius of two or three miles of the village of Madoc, on iot 11, concession XIII, and iot 10, concession XIV, Huntingdon township, lot 1, concession IV, and iot 2, concession III, Madoc township. They are all probably post-Ordovician in age, since one of them intersects limestone beds of the Black River formation. The others occur in various rocks of pre-Cambrian age, including felsite and crystalline limestone. Associated with the fluorite is barite in subordinate quantity.

The uses; of fluorspar depend primarily on its chemical composition and its neutral fluxing power. In the first instance it serves for the production of hydrofluoric acid and hydrofluosilicic acid—the latter serving as the electrolytic solution used in the production of electrolytic lead and antimony. As a flux it is used to reduce the melting heat and assist in elimination of impurities in the manufacture of enamels, glass and metals, especially in the manufacture of iron and steel. The open-hearth steel process consumes 75 per cent. of the production of fluorspar, while the remaining iron and steel processes consume 5 per cent. The mineral is used in increasing quantity in foundry practice, for which purpose it effects a smelt in about half the time were no fluorspar used. It is also used in the manufacture of sanitary ware and for other purposes.

The effect of fluorspar is, in addition to reducing heat and time of smelt in ironsteel manufacture, to assist elimination of sulphur and phosphorus.

*Bourtsenth Report Bursan of Mines, Ont., Part I, p. 25. The Mineral Industry, 1912, p. 313.

IRON ORES

The Belmont and Blairton Iron Mines

The Belmont iron mine is in Belmont township, Peterborough county, and lies about three-quarters of a mile south of the Cordova gold mine. Like the ore bodies of the latter, it is associated with the intrusive mass of gabbro-diabase. The ore, which is magnetite, occurs at the contact of this rock with crystalline limestone. The iron deposit has been worked in the past from time to time in a small way, mostly as an open cut, but recently a shaft has been sunk and a shaft-house erected. A branch of the Central Ontario Railway runs from the property to Marmora station.

Several miles to the southeast of the Belmont iron mine, beyond the confines of our map, is located the Blairton iron mine, at the west end of Crow lake, from which has been shipped considerable magnetite from large open pits. The property has t we idle for many years. The ore body also occurs at the contact of crystalline limestone, and the mass of gabbro-diabase, referred to in the preceding paragraph. The deposit lies at the northern edge of beds of Ordovician limestone, which iie uncomformably on the ore body and its associated pre-Cambrian rocks.

The Biairton iron mine, formerly known as the Big Ore bed, is one of the oldest mines in the Province of Ontarlo. In the year 1820 a biast furnace was erected o" the Crow river, at Marmora, several miles to the east, to treat the magnetite from this property, and between that year and 1875 various attempts were made to smelt the ore, causing total losses to those engaged in the business of at least \$500,000.*

At the present time it is difficult to obtain much knowledge regarding the extent of the deposit or the amount of ore shipped since the mine was first worked. A large, open plt, 250 feet wide by 120 feet long, may be seen, but it is now filled with water, and we did not ascertain its depth. One of the oid reports of the Canadian Geologicai Survey, however, states that in 1873 ore was being hoisted from a depth of 120 feet,† A second opening, also full of water, lies to the south of the first, but is much smaller in size. Like most of the magnetite of southeastern Ontario the Biairton ore contains objectionable amounts of iron pyrites, which, during early attempts to smelt the ore at Maxmora, gave rise to difficulties.

Statistics regarding production from the property in past years are very meagre, but the following information, which is derived from Reports of the Canadian Geological Survey, will give some idea of the amount of ore shipped. In 1867, for instance, a section of railway eight miles long, was built from Blairton to Healy's Falis, on the Trent river; the ore was transported from this point on the river by steamers to Rice lake, and from the latter place to Cobourg by road, a distance of twelve miles. During that year 300 men were employed in mining and sorting the ore, and towards the end of the season 150 tons per day were carried to Cobourg, and there shipped to the American side, where the cargo was forwarded to Pittsburg. In 1870 there were employed 135 men who produced 17.120 tons of ore valued at \$44,300 at the mine.

A few years later, in 1873, the output of the Blairton was greater than that of any other iron mine in the country, and is said to have amounted to nearly 30,000 tons. In July of that year the ore was being shipped to Pittsburg at the rate of 300 to 400 tons a day. Incomplete as these statistics are, it is evident that the mine probably produced 100,000 tons of ore; how much more it is difficult to estimate.

The cost of labor in those days makes an interesting contrast with present day wages. During the year 1873, for instance, 150 men were employed at the Blairton, receiving \$1.20 to 1.30 per day, according to the special kind of work in which they were engaged. They were furnished with cottages at the rate of \$1.50 per month. And about that time referred to the high cost of labor as one of the burden's which militated against the successful mining and smelting of iron ores in Consda.

*Report of the Royal Commission on The Mineral Resources of Ontario; 1890, pp. 321-322. †Geol. Sur. Can., 1873-4, p. 244.

No. 4

No. 4

about of the nich is leposit en cut. entral

of our h has n idle e, and it lies n the

oidest ". the this t the

xtent arge, vater. gical leet.† aller tains ore

agre, gical secthe Rice ring end the vere

In ons ced lay 01, hey nd at

any

22.

ted

1913 The Pre-Cambrian Geology of Southeastern Ontario

The difficulties under which these pioneers in the smeiting of iron ore labored may be realized if we consider the case of one of them, Mr. Van Norman.* "In the fall of 1847 he moved to Marmora, and after expending a large sum in fitting up the furnaces, putting in machinery, ovens and biowing apparatus, erecting and repairing buildings, cutting cordwood and making charcoal for fuel, he got the furnace started in the summer of 1848. But the amount of iron produced from a given quantity of fuel was a sad disappointment, and nothing but disappointment and loss attended every effort. After the iron was made it had to be carted a distance of 32 miles to Beileville, over rocks and log-crossings and roads so rugged that waggons were constantly breaking, and the shoes of the horses were pulled off between the logs and stones. The obstacles were such that it was found impossible to bear up under them, and a new route was tried. A road nine miles long was built from the ore bed on Crow lake to Healy's Falls, on the Trent river; a steamer on the river carried the pig iron to Rice iake, and thence it was carted tweive miles to the dock at Cobourg. The cost of carriage by this route was cheaper than the other, and the pig iron sold readily at \$30 to \$35 per ton. But about this time the St. Lawrence canais were completed and foreign pig iron began to be brought up and sold at Bellevilie and Cobourg at \$16 per ton. This circumstance alone settled the question of producing charcoal iron in the province except at a ruinous loss to those engaged in the business, and Mr. Van Norman was compelled to close his works with the loss of everything."

Some general notes by Mr. B. J. Harrington on the iron industry in Canada during the early seventies are of interest.† He remarks--" From what has been said it is evident that exceedingly little has been, or is being, done in the way of iron smelting in Canada; nor is there any prospect of an immediate increase in this important industry, except in the Province of Nova Scotia. This is due to a variety of causes, and among them, in some instances, to scarcity of fuel, in others to difficulty and cost of transportation, or to cost of labour. Notwithstanding such drawbacks, however, there seems little doubt that, with proper management, iron might be profitably made in many localities.

"The owners of iron mines, instead of smeiting their ores on the spot, are more and more turning their attention to shipping them to the United States, as this has been found, in most instances, to yield a fair profit. During the past year [1873] they were worth from \$6.00 to \$9.00 a ton in Cieveland. The total production of iron ore in the year ending June 30, 1873, was, therefore, in round numbers, about 60,000 tons,-a quantity exceedingly small, though far ahead of previous years. Nearly the whole of the ore shipped has been from four or five mines."

It may be added that in the last few years the Biairton mine has been explored by diamond drilling with a view to ascertaining the extent of the ore body. These operations have not as yet resulted in the active working of the property. The Mines Branch of the Department of Mines, Ottawa, has also recently made magnetic surveys of the Blairton and Belmont iron mines. Other magnetite deposits of Ontario have been mapped by the Mines Branch, from which department copies of the maps may be

A few years ago Mr. G. C. Mackenzie undertook experiments on the magnetic concentration of iron ore from various deposits in Ontario, including the Blairton and

The Mines in the Vicinity of Madoc

Within a few miles of the village of Madoc, in Hastings county, there are several deposits of both magnetite and hematite, none of which are being worked at the present time. Among these may be mentioned the Dominion, the Seymour, the St. Charles, and the Sexsmith, all of which produced magnetite, and the Wallbridge, and what is now known as the Eldorado copper mine, the two latter having produced hematite. . These

8 B.M.

Royal Commission on the Mineral Resources of Ontarlo, 1890, p. 321.
 †Geol. Sur. Can., 1873-74, p. 257.
 tThe Iron and Steel Industry of Ontario, 17th Report, Bureau of Mines of Ontarlo, D. 272

Bureau of Mines

108

ł.

deposits occur in crystalline limestone and other rocks near the contact of the Moira granite. They were comparatively small producers, and it is doubtful if their combined output amounted to 100,000 tons. Some attention was attracted to the Dominion mine, on lot 2, concession II, Madoc township, in 1892, by the discovery of small quantities of smaltite and cobalt bloom,* which minerals at that time were of rare occurrence in Ontario. The magnetite is associated with volcanic fragmental rocks classed with the Madoc andesite and rhyolite. The Seymour mine, on lot 11, concession V, Madoc township, was one of the earliest producers of iron ore in Ontarlo. Ore from this property was smelted at Madoc viilage in 1837. In that year a blast furnace was erected by Mr. Seymour, and according to government reports an excellent grade of iron was produced, although the venture, which was operated for about eight years, was not a financial success.? The St. Charles mine, which is situate on lot 4, con. VI, of Madoc township, occurs in a complex of rocks, which to the north a few hundred yards are seen to consist of volcanic fragmental material. To the east of the ore body less than 100 yards, an outcrop of the massive Moira granite occurs. At the Sexsmith mine, on lot 8, concession VII, of Madoc township, the magnetite occurs at the contact of a fine-grained, pink, acidic phase of the Madoc rhyolite, and crystalline limestone. Just to the northeast of the ore body a finegrained feisite dike intersects the crystalline limestone.

The Eldorado copper mine, near Eidorado village, township of Madoc, was originally worked for hematite, but the ore gradually passed with depth into iron and copper sulphides, proving that the hematite was an alteration product due to the surface weathering of the sulphides. The oxidized zone varied between 60 and 80 feet in depth. Mr. E. L. Fraieck has some intcresting remarks on this subject: # Several hematite localities in Eastern Ontario are known to be underlain with pyrites deposits. These have as yet been unexplored, but in years gone by various hematite properties were worked for iron ore, until contamination from pyrite became so great as to prevent further shipments, when in every instance the property was abandoned. The workable depth for iron ore varied between 50 and 70 feet. From the bottom of the largest hematite deposit in Eastern Ontario, the writer has seen pieces of ore with an inner core of high grade pyrite upwards of a foot in diameter. In some instances the ore consists of the soft red hematite, and in others the hard d nse pyrite. There seems to be no doubt that these hematite deposits were at one time the gossan capping of the suiphide ore bodies. . . In only one case of this kind has development taken place, namely, at the Eldorado copper mine, where it has been shown that a hard dense hematite has resuited from the alteration of a copper and iron suiphide underneath. The depth of alteration there varied between 60 and 80 feet."

The deposit occurs in crystalline limestone at the contact of an intrusive mass of Moira granite, oval in surface outline, and about half a mile in length by 500 or 600 feet in width. In other parts along this same contact occur small deposits of magnetite, and it may also be added that the Richardson gold mine, which was worked in the sixties, occurs in crystalline limestone near the contact with the granite.

Mr. Ferrier also detected erythrite from the Cross mine, Madoc village, Hestings county. (Report Canadian Geol, Sur., Vol. X. p. 117A.) More recently the mineral has been found elsewhere in the vicinity of the village.

†Geology of Canada, 1363, p. 675.

\$Ont. Bureau of Mines, Vol. XVI, p. 182.

No. 4

[•]Mr. W. F. Ferrier, in 1892, detected cobalt bloom, or erythrite the hydrous arsenate of cobalt, and smaltite at the old Dominion iron mine, lot 2, concession II. Madoc town-ship, Hastings county. Regarding the occurrence Mr. Ferrier says:—"Blocks of the iron-ore sometimes show surfaces of over nine inches square, coated almost completely with thin-bladed crystals and earthy coatings of the erythrite, which still retains its beautiful peach-bladed crystals and earthy coatings of the erythrite, which still retains its beautiful peach-red and pink tints of color, although exposed so many years to the action of weather. Little masses of earthy erythrite also occur, filling cavities, and this mineral appears to have been iargely derived from the alteration of smallite, etc. The smallite, of a tin white color on a freshly fractured surface, is distributed through the iron ore, usually in small, but very perfect, crystals, mainly cubes and octahedrons, which, when weathered, tarnish, and greatly are often thickly aggregated together so as to form small patches in the iron ors." Report Canadian Geol. Bur., Vol. VIII, p. 138A. Mr. Ferrier also detected erythrite from the Cross mine, Madoc village, Heatings county.

The Pre-Cambrian Geology of Southeastern Ontario

4

ira

led

on of

rio,

de-

one

at

nd

igh

The

....

nic

the

doc

the

ne-

ally

sui-

. L.

s in

yet

TOD

nts,

ore in

red

les.

the

lted

tion

s of

600 tlte.

ties,

nate own-

n-ore thinachittle

been on a very stals stals port 1913

Mr. E. T. Corkill * makes the following notes on the Eldorado copper property: "This mine, which was originally opened for iron, but which has for the last couple of years been worked for copper, is owned by the Medina Gold Mining Company. . . .

The ore is chalcopyrite, and was found at a depth of 75 feet, displacing the hematite, which constituted the ore body to this depth. Some very fine samples of chalcocite are also found in the ore. The north or hanging wall of the ore body is granite, and the south or foot wall crystalline limestone. The ore body runs east and west in a wide, open fissure, in the contact between the granite and limestone. The open cut worked for iron is 75 feet in depth. From this level a shaft has been sunk 75 feet, with drifts and cross-cuts at different levels. At a depth of 35 feet in the shaft a level has been driven, and 105 feet of drifting done. Twenty feet deeper in the shaft another level has been run and 170 feet of drifting done. At the 75-foot level there are 175 feet of drifting. The ore body, which occurs as a shoot, dips to the northeast. At the lower level drifts have been run into it and sinking on it has begun. . . . The first copper smelter in eastern Ontario was blown in at this property on June 25th, 1906. The furnace is south of the mine, on the side of the hill, which furnishes ample ground for slag dump, and is so situated that the swinging arm derrick used for hoisting ore from the mine dumps the ore at the door leading to the charging floor. The furnace is four feet in diameter, round, water-jacketed, manufactured by the Allis-Chalmers Company, of Chicago, is equipped with the regular style of settler, and has a capacity of about 50 tons per day. The height from base of furnace to charging floor is 12 feet."

To the south of the Eldorado copper mine two miles, occurs the Wallbridge hematite deposit beside the Hastings road. The large open pit is partly filled with water at the present time, and there is scant reference in the literature to the mine. The ore body has been described; as "a large mass of ore in dolomite with no defined walls." Mr. Courtenay De Kalb; inspected the property in the year 1900, and said: "This mine, on the east half of lot 12, concession V, Madoc, is still in operation, with some promise of continuing to br 3 steady producer. The ore is a soft red hematite. Operations have been carried on for four months, yielding from 15 to 20 tons of ore per diem. The old shaft, extending 35 feet below the present working, is now filled with debris, but will be cleaned out as miring proceeds. The depth from the edge of the pit to the working place is 60 feet."

If it be assumed that the hematite at this property is the gossan capping of a sulphide deposit, then it may be noted that the oxidized zone in sulphide ore bodies in southeastern Ontarlo is generally not so deep as that at the Wallbridge and Eldorado mines. This may be due to the fact that at these two properties the oxidized zone was partly protected from glacial scouring by the covering of Paleozoic sediments. The latter completely surround the ore body at the Wallbridge mine, leaving an opening about the size of the pit. The Paleozoic sediments also surround the Eldorado copper mine, but are distant from half a mile to a mile from it.

*Ont. Bureau of Mines, 1906, Vol. XV, Part I, p. 90. †Report of the Royal Commission on the Mineral Resources of Ontario, 1890, p. 132. ‡Bureau of Mines, 1901 Vol. X, p. 129.

GOLD MINES AND PROSPECTS

The Cordova Gold Mine

The Cordova goid mine is in the township of Belmont, at the eastern border of Peterborough county. The property was worked for several years hy an English company, hut operations ceased in the fail of 1963. It then iay idie until about three years ago, when the mine was unwatered and worked hy Mr. Peter Kirkegaard, of Toronto. The property is equipped with a mill having 30 stamps of 850 pounds each, 6 Wilfly tahies, and a cyaniding plant for treating the concentrates. A compressor, capable of generating 800 horse power, is located at the foot of Deer lake about two and a half miles north of the property, where a waterfail is utilized.

The ore-bodies occur in a coarse-grained gahhro-diabase which invades the Grenville and Hastings series. The veins are of quartz, with which are associated iron pyrites, feldspar and calcite. The wall rock has been altered to a chlorite-schist, or chloritemica schist, sometimes 50 feet wide, there being a gradual transition between the fresh gabhro-diabase and the schist. The latter is impregnated with quartz veiniets, parallel to the schistosity. Consequently there is not a definite boundary line between the ore and the shistose wall rock. The ore body is low-grade, the hand-culled material which is treated in the mill averaging between \$5.00 and \$6.00 per ton.

The deposits may have been formed by hot solutions which followed the intrusion of the gabbro-dlabase.

There are several shafts on the property, two of which have reached depths of four or five hundred feet, while some of the stopes connected with shaft No. 1 are twenty feet or more in width. Details of the underground workings will be found in the reports of the Burcau of Mines.

The Deloro Mine

Reference to the Deloro goid and mispickei mine, in Marmora township, has been made on a preceding page. This mine, prohabily the hest known goid property in southeastern Ontario, is outside the beundari and on the eighth concession and on adjoining iots. Numerous notes descriptive of this mine and adjacent properties are to be found in the reports of the Geological Survey of Canada, in those of the Ontarlo Bureau of Mines and elsewhere.*

The ore bodies at the Deioro mine and adjacent properties lie near the contact of the intrusive granite, of the western edge of the Huckleherry hills, with dark Keewatin schists and associated crystalline limestone of Grenville age. Overlying these rocks unconformably is Black River limestone.

The ore hodles consist essentially of quartz lenses in the schist which contain visible gold and mispickel. The lenses conform to the strike of the schist and cut across dikes of granite which intrude the latter. Near the surface the cre was comparatively rich, but the value gradually decreased in depth. At a depth of 500 feet in the inclined shaft the gold represented only two or three dollars a ton, hut massive mispickel was present. Two factors contributed to the closing of the mine, viz.: the encountering of a heavy flow of water in the lower levels, and the discovery of rich arsenical ores at Cobalt. Deloro was the pioneer white arsenic producer in North America, but the ores now treated there all come from Cohalt.

The ore of the Deloro mine and of adjacent properties appears to be genetically connected with the Moira granite intrusion. The openings occupied by the ore bodies were prohahiy formed by the contraction of the granite mass on cooling, and the ores came from the waters that followed the intrusion.

Other mispickel and gold deposits in Marmora and adjacent townships are described in the report to which reference has been made in a preceding paragraph, page 105.

"See Report of Ontario Bureau of Mines, Vol. XI, pp. 195, 196.

The Sophia (Diamond) Gold Mine

This mine, Fig. 55, is on lots 14 and 15 in the tenth concession of Madoc, about one mile west of the village of Queensboro. Gold was discovered here about 1896, and two veins were uncovered in the hornblende and chlorite schist. One was a long vein of rather massive quartz, five feet wide in places, while the other was a narrow mispickel vein containing rich showings of gold.

In a report written a dozen years ago, Mr. Courtenay De Kaib, then Inspector of Mines, said: " "There are two veins on the property, viz., the 'mispickei vein,' with a course due north and south, ad the 'free milling vein,' running north-west and south-east. The workings consist of the following: On the mispickei vein, No. 1 shaft, with a crosssection of 9 by 18 feet, and a depth of 60 fect. Drifting has just commenced at that depth. Hoisting is still done by hand windlass operating a bucket on a skidway. On the free milling vein is the principal working shaft known as No. 2. This has



Fig. 55 .- Sophia (Diamond) gold mine. Lots 14 and 15, concession 10, Madoc township, Hastings county.

a cross-section of 9 by 18 feet and a depth of 105 feet. There are two levels, the 60-foot and the 100-foot. On the 60-foot level there is a north-west drift 20 feet long and a south-east drift 10 feet long. . . . A skipway was being installed, and an inclined trestle carried the track to the upper part of the mill, where was located the holsting engine. The skip will thus be drawn directly from the mine into the mill and then dumped. No. 3 shaft is also on the free milling vein. This is 60 feet deep with the same cross-section as the other shafts. . . . The equipment comprises a 7 x 10-inch Blake crusher, 10 stamps of 900 ibs. each, a Wilfly concentrator, a 70-h.p. return flue boller, and a 50-h.p. Corliss engine. There is also a blacksmith shop 100 feet south of ahaft No. 2, and an assay office 150 feet south of this shaft."

Operations were suspended from the spring of 1901 until 1908, when Mr. E. T. Corkill states that, at the time of his inspection, July 27th, 1908, the No. 3 shaft was being unwatered and the mill overhauled.

*Tenth Report Bur. of Mines, 1901, p. 117.

No further work has been dons. References to this property may be found in the following Bureau of Mines Reports: Vol. 7, pp. 92-93; Vol. 8, pp. 41, 258; Vol. 10, p. 117; Vol. 11, pp. 102, 200, 236; Vol 17, p. 83.

Prospect pits are shown on the map about three-quarters of a mile to the southeast of the Diamond property. Some rich gold samples came out of the pit on the east side of the road, lot 13, concession 11, Mador township.

Golden Fleece

The Golden Fleece mine, on lot 25 in the sixth concession of the township of Kaladar, was worked in a small way several years ago, but the low-grade nature of the ore body has not encouraged extensive exploration. In 1901 the senior author of this report spent r few weeks in southeastern Ontario examining the gold deposits, and his report was published in the Eleventh Report of the Bureau of Mines, pages 186-207. The foilowing is an extract from this article: "The deposit lies near the contact of the diorite schist and a conglomerate. The ore is found in association with the schist where it occurs in quarts in the form of a vein, and in quartz more or less mixed with the schist. A shaft about 25 feet deep has been put down on the vein, and there is a pit of considerable size in the schist. Material taken from these openings was milled, with what is claimed were satisfactory results. The sulphide in the ore is pyrite. The schist which strikes southwestward contains quarts stringers through it for a considerable distance along the strike. Exposures of quarts also occur on the more northern part of the property. Very rich specimens of gold-bearing quartz were obtained at the top of the shaft when the property was discovered. At the present time there is no difficulty in obtaining 'shows' of gold by panning the quartz and impregnated schist. The deposit cannot be considered a high-grade one. Any attempt to work it should be made on the assumption that it is a large low-grade ore body." Later work has shown that the diorite schist referred to belongs to the Keewatin greenstone series and the congiomerate to the Hastings series.

The plant consists of a 3-drlii compressor, a holst, a 50-h.p. boiler, and a 10-stamp mill. In 1907 the shaft was sunk to a depth of 85 feet vertically, and about 50 feet of cross-cut driven. No development was done in drifting on the veln on the 85-foot level. The ore milled in that year was taken from surface workings.⁹

Other Gold Deposits

Descriptions of other gold deposits of the district, $n \circ t$ of which do not lie in the areas we have mapped, will be found in the reports of the Ontario Bureau of Mines and in those of the Geological Survey of Canada.

*Report, Bureau of Mines, Vol. XVII, p. 83.

TALC

A large body of talc, known as the Henderson taic mine, Fig. 57, is located on the southern outskirts of the town of Madoc, its position being shown on the map of the area. Until about two years ago this mine was the only important producer of talo in Canada, and it has therefore attracted considerable attention. The existence of the deposit has been known for fifteen years or more, but it is only within the last five years that it has developed into a large producer. The success of the talc industry at Madoc is due to the untiring efforts of Mr. George H. Gillespie.

The material, of which there is little or no waste, is drawn in wagons to the tale mill at the railway station in the village of Madoc, where it is ground and separated into various grades. The tale is the massive variety, with a prevailing white color.

The deposit occurs in a brown, quartsose, crystalline limestone of the Grenville series, an analysis of which shows it to have the following composition: CaO 29.29 per cent., MgO 15.52 per cent., CO, 43.67 per cent., insoluble 4.62 per cent. The tale has a width which varies from 25 feet or less to 40 feet, and it has been mined a distance of about 500 feet horizontally, but the extent of the body has not yet been determined in the underground workings. The surface on every side of the hill on which the property is located is covered with drift. The crystalline limestone on both sides of the deposit contains bands of white quarts several feet or more wide, often having the eosoon structure shown in Fig. 4. A horizontal pian shows the tale to occur in the form of a horseshoe, or the letter "V," due to the strate having been sharply foided.

It is certain that the taic has resulted from the alteration of the magnesian limestone, since many parts of the occurrence still show distinct traces of the original bedding. But the various changes which took place, before the deposit reached its present condition, are not altogether clear. It is probable that the limestone was first altered to tremolite, which later $b_{n,n}$ is changed to taic. At any rate the process can be seen to have played at least some part in the formation of the material, as may be observed in the crystalline limestone fifty or a hundred feet from the deposit. Here hand specimens may be obtained which show tremolite in the limestone, and it may be seen that the tremolite is altering to taic.

The ultimate production of taic from magnesian limestone requires the introduction of silica and water and the removal of lime. The silica and water may have been suppiled through the intrusion of the Moira granite, which no doubt gave off silica-holding waters. The granite occurs several hundred yards to the east and west of the deposit. If, however, the original magnesian limestone contained sufficient quartz, the talc might have been formed through the agencies of regional metamorphism, i.e., heat, pressure, and circulating water, in which case it would not be necessary to suppose that the granite intrusion had any genetic connection with the deposit.

The Connoity taic property, owned by the Canadian Talc and Silica Company. occurs a few hundred feet to the northeast of the Henderson talc mine, on an adjacent lot. Very iitle work has been done on this deposit, but, aithough the intervening area is drift-covered, it would appear that the two deposits may be continuous.

Powdered taic^{*} is used in the manufacture of toilet powders, of soap and of various kinds of paper. It is readily incorporated, and its fibrous structure makes it superior to clay on account of its strength. Powdered talc is also coming into use for admixture in wall plasters, in waterproof paints, and in steam-pipe coverings. It is also used for foundry facings and facings of rubber mouids, and for the dressing of skins and leathers. For the sizing of cotton cloth, freedom of grit is more essential than any particular color, so as not to dull the cutting knives.

In the form of soapstone, it is used for griddle., hearth stones, gas tips, marking pencils, switchboard panels and other electrical uses.

"The Mineral Industry, 1912, p. 819.



The Pre-Cambrian Geology of Southeastern Ontario

1913

The statistics regarding tale, prepared by the Bureau of Mines, show that some 40,000 tons of the material have been mined during the years 1899-1913, inclusive, almost all of which came from the Henderson tale mine. The balance was obtained from deposits at Eldorado and Gananoque. It was not until September, 1908, that the material was ground in Ontario. In that year the tale mill began operations at Madoc under the management of Geo. H. Gillesple, and the following table shows the rapid increase in the production of the material after this date. It may be added that in 1911 a plant for grinding tale was erected at Eldorado by the Canadian Tale and Silica Company, Limited, which is now producing, the crute tale being obtained near the village.

Table Showing Production of Tale in Southeastern Ontaris, 1899-1918.

Year.	Tons.	Value.
1899	100	\$ 500
1900	1,000	5,000
1901	400	1,400
1902	697	930
1903	920	2,625
1904	1,313	2,919
1906	1,120	2,240
1906	1,235	3,030
1907	1,870	5,010
1908	1,016	3.048
1909	4,350	8,700
1910	5,824	46,592
1911	6,404	47,725
1912	6,726	61,358
1913	8,238	74,500
Total	40,213	\$265.577



1913

ACTINOLITE

Large bodies of actinolite occur in the townships of Eizevir and Kaladar in Hastings and Addington counties. Hundreds of tons of the material, with which is often associated serpentine or talc, have in past years been ground, and used for roofing purposes. Buildings in several cities of the United States are roofed with this material. None of the occurrences are at present being worked.

Seven of the hore important open cuts, from which the actinolite has been shipped, are shown on the map.^{*} Some of these occur on lots 4 and 5 in the seventh concession of Elzevir township, about three miles east of the village of Actinolite. The material here is clearly a metamorphosed basalt, or other greenstone, of the Keewatin series, which has been altered by the great intrusian of Laurentian granite-gneiss. The latter sends immense dikes into the greenstone and holds great blocks of it. In places the greenstone has been entirely altered to serpentine, which contains stringers of asbestos a fraction of an inch in width. This may be seen on lot 4 in the seventh concession of Elzevir.

The largest belt of actinolite occurs on lots 7 and 8 in the eleventh concession of Elzevir, crossing into lots 8 and 9 in the first concession of Kaladar. The actinolite here has associated with it little or no serpentine. The origin of this belt is not as clear as that described in the preceding paragraph. As will be seen from the map, it occurs in the form of a lens a mile and a half iong and six or seven hundred feet wide, closely infolded in the Hastings conglomerate. Here and there parts of the belt show small patches which in their textnre suggest that the lens was originally an altered gabbro or other basic rock. There is, however, considerable ferruginous carbonate or dolomite intimately associated with the actinolite of this lens, and the authors have kept in mind the possibility that the lens is an altered crystalline limestone.

Some of the actinolite appears to be suitable for decorative purposes, as, for example, the lens which occurs on lot 12 in the second concession of Kaiadar, four miles southwest of the village of Flinton. This occurrence is found at the contact of a mica and chlorite schist and granite. The actinolite here has a beautiful radiated texture and some large blocks have been quarried and shipped from Kaladar station.

Actinolite was first ground in Ontario for roofing in 1883 at the village of Actinolite, which, at that time, was called Bridgewater. The process consisted of crushing in a Biake crusher and grinding in attrition mills to 60 mesh without destroying the fibre, water power being obtained from the Skootamatta river. A proportion of mica was added to increase the bond. When applied to a roof, eieven galions of coai tar, or its equivalent, were mixed with 100 pounds of the ground material and the mixture was spread on the roof while hot, the total thickness, including the feit on which it was spread, being half an inch. For six or seven years after operations began in 1883 the value of the output was \$6,000 per annum. Following this the mill was operated at intervals, but statistics regarding production are not available until the years 1901, 1902 and 1903, when the output was valued at \$3,126, \$6,150, and \$1,650, respectively. The industry was brought to a standstill in June, 1904, by the destruction of the mill dam.

It may be added that a new mill, at Actinoiite raiiway station, has recently been constructed, but the output to date has been very small, some 32 tons being produced in 1910.


Mr. Joseph James has been closely associated with the actinolite industry since its inception.

ROAD MATERIAL AND BUILDING STONES

Of the various materials which are used for road "metal" trap rock is unsurpassed. The trade name "trap" is given to various fine-grained, dark-coiored igneous rocks which are generally basalt or diabase. In southeastern Ontario there is an unlimited supply of this material.

In the Belmont Lake area, in Peterborough county, there occur several square miles of a dark, fine-grained basalt, detailed descriptions of which have already been given in

*Actinolite-Cloyne sheet.



another part of this report. The rock is being quarried and crushed by the Ontario Rock Company, Fig. 58, et a point three miles east of Havelock, a divisional station on the Canadian Pacific railway. The company built a spur line, three-quarters of a mile long, from the railway, which gives direct connection with the large centres of population. The company has also installed a crusher having a capacity of four or five hundred tors per day. While at present the demand for this high-grade road metal is limited, there is little doubt that in a few years a much larger market will develop, on account of the good roads movement recently inaugurated.

Other areas of good road metal occur north of Crow lake, which lies a few miles to the east of Belmont lake, and also in the vicinity of Cordova gold mine, at both of which places there are outcrops of gabbro-diabase. Suitable material may also be obtained about two miles northwest of the village of Madoc, on lot 6 in the fifth concession of the township of Madoc, and, still farther east, on lot 6 in the tenth concession of the lastmentioned township, and in the vicinity of lot 10 in the second concession of the township of Elzevir. All of these areas lie either immediately adjacent to a railway, or within a few miles of one.

Large supplies of Paleozolc limestone for use in concrete and for other purposes are available, at points convenient for shipping. In various parts of the district near Belleville, on Lake Ontario, this limestone is extensively employed in the manufacture of Portland cement.

Granite, as will be seen from the maps, occurs in various parts of the district. A pink, medium-grained variety of this rock is exposed on the south shore of Molra lake, Madoc township. Prominent hills in the vicinity consisting of the rock, near the line of the Grand Trunk railway, offer sites for quarries. Other outcrops of granite that are fairly accessible for shipping purposes are to be found in vicinity of the village of Actinolite and of the Deloro mine.

LITHOGRAPHIC STONE

The occurrence of limestone of lithographic character in Ontario has been known for many years. Several quarries have been opened with a view to establishing an industry, and those near Marmora, Hastings county, may be particularly mentioned. The senior author of this report `as dealt with this subject in another publication.*

The following c: tract, giving the general characteristics of the Black River limestone, as well as its lithographic qualities, is taken from this report:

"The only limestone which has been found to be perfectly suited for use in the lithographic art, is, peculiarly enough, that first employed for the purpose, which is obtained from the Upper Jurassic strata at Solenhofen, in Bavaria. The stone is not only rare, but valuable. It has been sought for in many parts of America, but with little success. Stone from various States has been used to a limited extent. Ontario has probably produced as much as any other part of America. Although, however, attempts have been made to establish an industry here during the last fifty years, little progress has been made, and no lithographic stone has been quarried for some years.

"The requirements for a good stone are that it shall be fine in grain, of a homogeneous texture. not too dark in color, and free from quartz, pyrite and other minerals which are commonly found in limestone. It should, moreover, possess sufficient porosity to absorb ink and be soft enough to be worked readily with an engraver's tool. Varieties which possess most of the other requisites are often brittle and cannot be gotten out in pleces with large surfaces.

"In Ontarlo lithographic stone has been quarried chiefly in the Black River formation . ear the village of Marmora, in Hastings county. This formation, which bounds, on the Jouth, the Laurentian area, runs in a band from Kingston city to the Georgian bay. Certain strata in the formation through the whole distance possess lithographic properties, but usually are defective owing to the development of small crystals of calcite. In the township of Rama, on Lake St. John and Lake Couchiching, similar strata to those of Marmora have been tested. Thin sections taken respectively from the Marmora and Lavarian stone showed considerable difference when examined microscopically by the writer. The Marmora stone exhibited a more uneven texture owing to the presence of secondary crystals of calcite, while the Bavarian was uniform in character."

"Ont. Bureau of Mines, Vol. XIII, Part II, p. 6,

Bureau of Mines

The lithographic stone near Marmora, on lot 9, concession III, of Marmora township, was studied by C. W. Volney,^{*} who made two analyses of the material, which are given in the following table. A third is added, for comparative purposes, from Solenhofen.

	1.	2.	3.
Insoluble silicate	3.71	3.60	2.00
Organic matter	.40	1.29	.72
CaCO,	89.98	88.03	90.93
MgCO ₃	2.78	2.50	3.57
Soluble silica	.78	.49	.52
Al ₂ O ₈		.57	.58
Fe ₂ O ₃	.15	.35	.23
FeO	.10	.04	.13
Н,О	1.25	1.36	.40
Total	99.10	98.23	99.08

1. Light blue-grey stone from Crow lake, near Marmora, Hastings county.

2. Dark blue stone from Crow lake, near Marmora, Hastings county.

3. Dark blue stone from Solenhofen.

Mr. Volney says: "The dark blue variety of Canadian stone is from a layer about 70 feet below the general surface of the country near Marmora, showing at the borders of Crow lake. Here some fifty feet of the overiging strata have been broken and washed away, not only exposing on the faces the different layers, but also enabling me to reach those underneath to the level of the lake. Of some twenty-seven layers examined by me only one gave encouraging results, and this is the dark blue variety [No. 2], analyzed by me as above."

Half a mile west of the quarry examined by Mr. Volney, on lot 7, concession III, of Marmora township, there is another quarry.[†] "The ground where the quarry was opened is ter feet above the level of the lake, and the rock is covered with only a few inches of drift . . . The quarry is 100 feet long by 50 wide, and has been opened to a depth of 25 feet. The jointings are in straight lines, and far enough apart for blocks to be taken out of any size that is likely to be required. The first layer of lithograph stone is seven feet from the surface, and has a thickness of ten inches. It is marked with a white cloud, and is not of uniform texture. Three inches below it is the second layer 7 inches in thickness. The third layer has a thickness of 16 inches, the fourth 12 inches, the fifth 15 inches, and the sixth, seventh, eighth and ninth, from 6 to 8 inches. All these layers are separated from each other by beds of limestone ranging from 3 to 14 inches in thickness, and suitable for building stone. The several layers below the first differ from each other more or less in color and texture, one being of a dark cream color, and the others of varying darker shades from grey to blue. The fifth is a dark blue stone, but very fine in texture."

MARBLE

Varieties of crystalline limestone suitable for decorative material, known as marble, are found in various parts of the district. The quarries at Bancroft have demonstrated that there occur in southeastern Ortario marbles of striking beauty, having great variety of color and texture. These marbles are now being used with success for interior decorative purposes, and a fine example of the effects obtained may be seen in the main

*Report of the Bureau of Mines. Vol. II. pp. 182-183. Vol. III. p. 137.

120

No. 4

1913 The Pre-Cambrian Geology of Southeastern Ontario

office building of the Standard Bank, Toronto. There is, undoubtedly, in this part of the province an inexhaustible supply of marble both for ornamental and building purposes. Government reports describing these marbles have been published.*

Crystalline limestone is also being employed for the production of a material known as Roman stone, which is used for building purposes. Limestone for this purposeis quarried at the Hastings quarry on the Bay of Quinte railway one mile south of the village of Actinolite.

The chemical composition of the crystalline limestones has been given in other parts of this report.

[•]Report of Ontario Bureau of Alines, Vol. XIII, Part II, by W. G. Miller. Memoir No. 6, by F. D. Adams and A. E. Barlow, Geological Survey of Canada. Building and Ornamental Stones of Canada, by W. A. Parks, Mines Branch, Ottawa.



vicin regio como the turb be c have the i they

APPENDIX

LORRELATION OF THE PRE-CAMBRIAN ROCKS OF ONTARIO. WESTERN QUEBEC AND SOUTHEASTERN MANITOBA

During their study of the pre-Cambrian geology of southeastern Ontario, the authors have attempted to correlate the rocks of this district with those of other areas which they have examined in considerable detail within recent years. On page four a general account of the conclusions arrived at is given. In comparing the descriptions by other authors of various areas in Ontario, western Quebec and southeastern Manitoba, some of which the present authors have not had the opportunity of examining, a striking similarity in the character and age relations of the groups is found. it was, therefore, thought that it would serve a useful purpose if the pre-Cambrian rocks of all the areas that have been described in some detail, especially those that contain congiomerates as well as the older igneous and sedimentary rocks, were shown on one table. The accompanying table has accordingly been prepared. In making use of this table the reader should, however, remember that the classification of the rocks of certain areas is based on descriptions in reports which the present authors may not have correctly interpreted, and which they have not had an opportunity to verify.

The following notes, in reference to the table, give the reasons which have induced the authors to adopt the classification made use of and the names employed for the various groups of rocks.

The Huronian.—In the table the authors have not employed the classic name Huronian. There are several reasons for this, among which may be mentioned:—

The rocks to which this name has been applied include representatives some of which occur above and others below a profound unconformity. In addition to their being separated by the unconformity, which represents a great time interval or period of erosion, the so-called Huronian rocks, as will be seen from the first two vertical columns on the left hand side of the table, bear different relations to an intrusion of granite and gneiss, here called Algoman, which occupies large areas and is regional in its distribution. Certain so-called Huronian rocks are intruded by the Algoman, while others ile on its eroded surface.

During recent years the Huronian rocks have been sub-divided into (a) Lower, (b) Middie, (c) Upper or Animikie. It has generally been held that the Middle Huronian is of minor significance, the unconformity between it and the Lower having been considered by many authors to be local. Hence, only the Lower and Upper will here be considered.

The Upper or Animikie rocks occur characteristically around Thunder Bay on the north shore of Lake Superior. With them should be grouped, in the opinion of competent observers, the sediments, Whitewater series, of the Sudbury basin (See A. P. Coleman, Ontario Bureau Mines, Voi. XIV, part 2, pp. 10 and 14, and The Nickei Industry, Mines Branch, Ottawa, 1913, p. 9; Van Hise and Leith, U.S.G.S. Bulletin 360, pp. 424 and 439).

On the other hand the fragmental rocks on the north shore of Lake Huron, in the vicinity of Thessalon and elsewhere, and the Cobalt series of Cobait and surrounding region have been classed as Lower Huronian. The present authors, however, have come to the conclusion that the Whitewater series, or Animikie, of the Sudbury basin, the Ramsay Lake conglomerate of the same area, the Cobalt series, and the less disturbed pre-Cambrian sedimentary rocks on the north shore of Lake Huron should all be classed as Animikean. Thus rocks are grouped together some of which, heretofore, have been called Lower Huronian and some Upper Huronian or Animikie. While all the rocks to which we apply the name Animikean may not be of exactly the same age, they are all of post-Algoman age.

9 B.M.



6

1

C

I t S

r E

i e r y n Û

e p

H 8 h 0 0 r tl ŧ

C ea a 8į a 0 Λ

la

eı de

124

A. Animikean sediments in horizontal beds.



B. Temiskam'an sediments with vertical dip.



C. Contorted Grenville' scdiments.

Fig 60.

A shows Animikean sediments in characteristic horizontal beds; B, more or less schistose Temis-kamian sediments with vertical dip; C, contorted, schistose Grenville sediments. There is a normal progression in metamorphism from the Animikean through the Temiskamian to the Grenville.

Moreover, the authors group together, under the name Temiskamian, the Temiskaming series of Cohalt, the Sudhury series, the so-called Huronian rocks of the Lacloche mountains and claswhere of Lake Huron, and the Hastings series of southesstern Ontario. These rocks are of pre-Algoman and post-Laurentian age.

It is seen, therefore, that according to the view of the authors, there has been considerable confusion in the use of the names Upper and Lower Huronian, and that the Huronian has been made to include rocks that are separated by a profound unconformity. It has accordingly been considered solvisable not to employ the name Huronian in the table.

It may be added that Animikean is more closely related, as regards age, to the Keweenawan than to the group to which we have applied the name Temiskamian in the tahle. If the name Huronian is to be retained, the question arises as to whether it should be applied to the Animikean or to the Temiskamian or to both. If it is applied to both, then it should include the Keweenawan as well, since the latter is more closely connected with the Animikean as regards age relations than is the Animikean with the Temiskamian. But it does not appear advisable to group together rocks that are separated by such a profound unconformity as are the Animikean and Temiskamian.

Moreover, the older writers applied the name Huronian indiscriminately to the Animikean rocks of Lake Huron and of Lake Temiskaming (the Cohait series) as well as to the Temiskamian rocks of Lake Huron (Lacioche mountains and elsewhere), of Lake Superior (the Doré series) and of Lake Temiskaming (the Temiskaming series). It would therefore appear that, if the name Huronian is to be retained, the Temiskamian rocks are as much entitied to the appeliation as are the Animikean, and vice versa. But the authors prefer, for the present at least, not to make use of the term Huronian.

In the authors' opinion there appears to be no logical reason for a dual sub-division of the pre-Cambrian into Archean and Aigonklan, or Archeozoic and Proterozoic, either on the basis of proportion of sediments or on that of ilfe development. As regards metamorphism, there is a normal progression downward from that of the younger to the older groups, Fig. 60. The Temiskamian rocks are more highly metamorphosed than are the Animikean, and icss metamorphosed than the Grenville. Moreover, the thickness of the pre-Laurentian sediments is great.

The Keweenawan.—No comment, in addition to the notes in the table, is required concerning the definition of the name Keweenawan (Kē-wēen-ä'-wan). It is here employed in the sense made use of hy practically all authors in recent years.

The Animikean.—The name Animikean (An-im-l-kë'-án) is employed by Chamberiin and Salishury (Geology, Vol. 11, pages 60 and 183), and by other authors, for the series of rocks to which the name Animikie is commonly applied. In our table, as has been said in a preceding paragraph, the name is applied not only to the Animikie of the north shore of Lake Superior and of the Sudhury basin, hut also to certain rocks of the north shore of Lake Huron and to the Cohait series of Cohait and surrounding region. Thus in the Animikean, or so-called Upper Huronlan, are placed certain rocks that have heretofore heen classed as Lower Huronian. Further reference is made to the Animikean in the notes on localities.

The Algoman.—(Al-gö'-mán). This name, introduced by A. C. Lawson (Int. Geol. (ongress, 1913), appears to the authors to he a good one. Their investigations in southeastern Ontario, as well as at Cobait and surrounding region, have proved that granite and gneiss of post-Temiskaming and pre-Animikle age are of wide extent. Ten years ago the authors gave to granite of this age in the Cobait srea the name Lorrain gravite, and later they gave to a granite of similar age in southeastern Ontario the name Moira. On the north shore of Lake Huron granite of similar age has been called Killiarney. Algoman now being preferred, although not having priority, Lorrain, Moira and Killarney may be discarded or used locally. In the descriptions of many areas Algoman granite and gneiss have in the past heen classed as Laurentian, age relations not heing definitely known.

mis

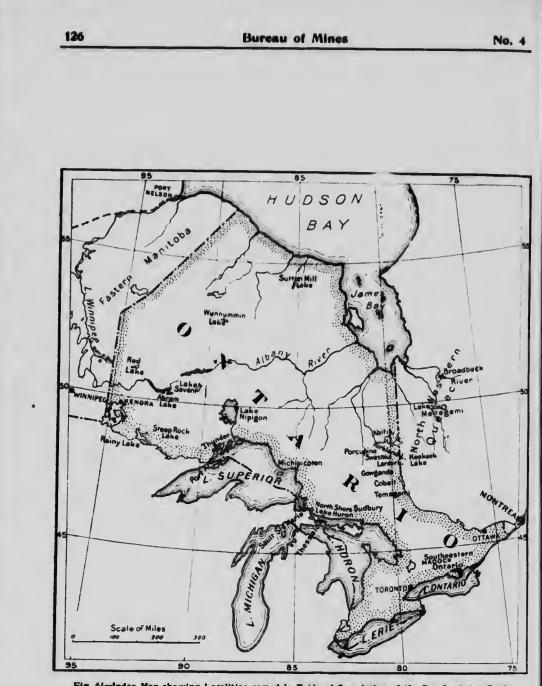



Fig. 61-Index Map showing Localities named in Table of Correlation of the Pre-Cambrian Rocks of Ontario, Western Quebec and Southeastern Manitoba.



					_
	Names that has a been employed for Rocks of various Localities.	Degree of Metamorphism, &c.	NORTH SHORE OF	COBALT	-
KEWEENAWAN	Upper Copper-bearing Rocks of Lake Superior, Upper Group (Geol. Con., 1862). Nipigon, Kaministiqua (obsolete names). Kewcenawan (name at present in use in Canada and United States).	The Keweenawau igneous rocks are massive. The sediments are little altered and rest in almost horizon- tal positions.	Niplaning diakase	Nipleting diabase	Nit
ANIMIKEAN	Upper Copper-bearing Rocks of Lake Superior, Lower Group (Geol. Can., 1865). Includes Middle and part of Lower Huronian of Lake Huron of various authors (U.S.G.S. Bull. 360). Animible or Upper Huronian of Lake Superior, and of the Sudbury basin, Whitewater and Ramsay Lake series. Cobalt series of Cobalt and surrounding region.	The Animikean rocks are urually only gently fol.soc. Locally, at times, they are much disturbed.	(Unconformity.)	Cabalt Series. Quartuito Arisem Complemento Quartuito Gray maché Complemento (Ipeul maconform lice.)	0400000
			ì		
Intrustures (ALGOMAN)	Algoman of Lawson (Int. 3col. Con., 1913). Lasrentian, in part, of scare authors and Huronian granite of others. Lorrain granite of Cobalt. Moira granite of Hastings county. Killarney granite of north shore of Lake Huron.	Generally massive, sometimes gnessoid; color sypically pink,		Lorrain granite	La
······		*******	•	Lamprophyre dikes	Be
TEMISKANIAN	Includes part of the Huronian of Logan and Kurray and of many other authors. Part of the Lower Huronian of Van Hise and Leith (U.R.G.S. Bull. 360). Temiskaming series of Miller (Eng. and Min. Jour., Sept. 30, 1911, and Ont. Bur. of Mines, Vol. XIX. part 2). Suddury series of Coleman (The Nickel Industry, Mines Branch, Ottawa, 1913).	Dip at contingles; schistore	Quartaite Oreywachd Arkee Congloscerate	Temiskaming Series. Sinte Greywackó Quartsite Cangiomerato	To On Con
	- /s	an an an a' an		ander de Managemente - 1 a rechter an angewennen geweinen geweinen der Antonio an der Antonio an der Antonio a	
Intrusivec (LAURENTIAN)	Laurentian (granite and gueiss).	Gener gueinsoid; color. typice genu.	Granite and gueins		G
LOGANIAN	(Sedimentary) Includes most of the Hastings and Gren- Used by the state of the Couchi- ching of Lawson.	The Granulla rediments and Research igneous rocks are highly metamorphosed.	fron formation	Iron formation	ire Gre
	Keewatin complex.		Keewatin complex	Korwatia complex	Ken

rrelation	100.1	ProCam	a ", Complied	by WILLET G. 1	ILLER and OYRI	L W. KNIGH?.	n r t	a Hitt	utheas
21 1 1 1 1 1 1 1 1 1 1 1 1 1 1 1 1 1 1				and the state of t	aracters of Rock	and the second			
TEMAGAMI	4 GOWGANDA	KIRKLAND AND LARU PLAKES AND SWASTIKA	PORCUPINE	ABITIBI LAKE	WESTERN QUEBE	G SUDBURY	10 MICIMPICOTUR	11 THUNDER BAY	12 LAKE N
Niphning disbase	Nipiming diabane	Nipiosing diaham	Diabare	Nipissing diabase	Nighting diabase	Nickel eraptive (Norite, &c.)	Disbase Tuff.	Reference an. Distant Mati Sandetraie Completierate	Koween Dia hase Dari Sandstone Cong louwrat
1	1	A Carlo Ita	Unconformation	by	a de la composition de la comp	1 			
Cobait Sories. Quartitie Arkore Conglemente Quartisie Grey much Conglemente (Local unconformi Mar.)	Cobat Series, Quartaite Arkoue Conglemerate Quartaite Greynacké Conglemerate (Local unconform tioc.)	Ochait Series. Arizos Conglements Graywackd Conglements	Oubad Series, Canglesserate		Cobalt Series. Ometalie Artices Conglomerate Ounstilie Graywookd Conglomeratie	Whitewater & Renu Lake Eerics. Sandstone Slatz TuE Comgiomerate	199	Astroikie Sertee Sinte Frem formation Complemente	-
		G	reat Unconformit	ty		1	1 *	3 3 4	x
Lormin granite	Lorrain granite	Larrain granite and symplify, Perphyrias	Lonnin gmnite	Lormin granite	Lorrain granite and gnoise	Gainite	Granite	C A F	Omnite
Basic diluss		Lamprophyre dikes	 			Pillow lavas	Lamprophyre dikes	Greenstone	
Temisbanias Fories. Greywachó Grantilo Cunglomento	Temiskoming Series, Gregwacké Gaarteite Conglomerate	Tomishaning Sories. Slate Quartific Conglemerate	Pemiekaming Series Bato Graywackó Graywackó Graytarite Conglomenty	, Tomiokonning Series. Conglometate	Tomishaming, Mata- gend and Broad- back Serier. Greywackd Gaartuite Complementato	Sudbury Series. Greywacké Slate Quartistic Conglomerate	Dord Series. Siate Greywacké Quartaite Conglomerate	Gregwaiké Quartsire Congtonierate	Siate Greywacké Quartzite Conglomerate
	1 	Gre	nt Unconformity	<u>}</u>	•	(1		
Omnits and gnoise				1	Constitut and gaules		Gratite and guoise	Genale and gnerse	Granite and gn
tros formation Greywach	Iron formation	I'm formation	free formation	fron formation	Dystalline instatune Interfermation	Prystalline limestone ron formation	Iron formation	tren for.na ton	fron formation
Keewatin camples	Kenwat a maples	Koowatia soughts	Kormatie complex	Korwatiu complex		Scowstin complex	Keowatin complex	Kanville on box	Keewatin comp
	Eas.		<u></u>			te stat			

-Cambrian Rocks of Ontario, Western Quebec and Southeastern Max

Complies by WILLET G. MILLER and OTRIL W. ENTOHT.

any Part II of the 22nd Report of the Ontario Bureau of Mines, 1913

Localities, Names and Characters of Rocks

6

P2 N

2

ate

gu

1101

mp

125			1	a pri co ma	¢	+ +	9 24 · 1 · 1	and the second sec
LAND AND DER LAKES SWASTIKA	PORCUPINE	ABITHE LAKE	8 WESTERN QUEBE	le suequar		THUNDER BAY	LAKE HIPHDIN	LAKES
ng diahado	Distant q.	Niplosing distant	Niplosing diabase	Nichel eraptive (Norita, &c.)	Distance of the second se	Kerrenneinen, Disbae Mari Sandstere Conglomente	Reversionen. Jahan Randsfran Ornglemmente	Philipine -
		1 • • • • •	-			\$ *	1	-
1	Unconformity			1. 1. 1. 1. 1. 1. 1. 1. 1. 1. 1. 1. 1. 1	7 2		9 j.	
obalt <i>dicrice.</i> lite merate lite sock merate	Orbalt Borier. Conglemmente		Cobalt Series. Quartaite Arissee Conglomenento Quartaite Oregwacké Conglomerate	White-suiter & Roman Lake Series. Sandstane Shite Tuff Congluments		Animilité Gordin. Bate Tron formalien Conglomerate		Ann Ann Ann
Gr	ent Unconformit;	,	<u>1</u>	t the second		3		-
			3					[
perauite and la. rise	Lorrain gmnite	Lormin graulte	Lorrain granite and gneiss	Gadaite	Ganaite	Granite	Ganite	Granite
ophyre dikes		1 		Pille Seven	Lamprophyre dikes	Greenstens		
le merate	Temiekoming Series Slate Greywacké Quartzite Conglomerate	. Zessiebaning Boris Congioments	Temiskaming, Mai pami and Broo hark Series. Greywacké Quartsite Conglomerate	Budburg Series. Greywachd Sluto Quertaite Conglessorate	Dard Series. Mate Graywachd Graywachd Graywachd Conglianaea te	Breywachtó Quartate Conglorantite	Sinte Greywacké Quartaite Cunglomerate	Slate Greywacké Quottite Conglement
Gre	at Unconformity							-
			Granite and gnoice		Granito and granis	Granite and gaters	Gmanite and gmeise	Gmnite and
mation	Iron formation	Iron formation	Cristalfine limetone from formation	Crystalline limestone Iron formation	Rron formation	Tron formation	ires formation	format
r complex	Ecewatin complex	Keewatin complex	kowatin complex	Kowstin complex	Reownářa complex	Keewatia complex	Keewatin complex	Keewatin co

		1.1
Man	1 2 2 2 2 2 2 2	1.1
		- May 2

Ĵ,	and a factor of the second		n na sana ana ana ana ana ana ana ana an			
13 LAKES SAVANT AND ADRAM	STEEP ROCK LARS	28 RAINY LAKE	16 EASTERN MANITORA (Wanipiguw River)	17 WUNNUMMUN LAKE	18 Sutton Mill Lakes	19 SOUTHEASTERN INTARIO, MASTINGS COUNTY, &c
Pialan			and the second	References References References References	Dialano	Ando diker
	Unconformity				Sinte Tron formation Sandstope	
	though a				15	
· · · · · ·	reat Unconformit	7			· · · · · · · · · · · · · · · · · · ·	4
Crasite	Graafte	Granite *	Granite and gaseins			Moirs granite

Blate Greywacké Quartoite Conglomorate	Sicop Rock and Scine Sories. Limvolate Slate Greywachd Garywachd Garywachd Canglomeaste Canglomeaste (Edsticas of two dar for ast defailed defermined.)		Wenipigors Sories. Artese Greywacké Congtomerate	Conglomenate	Gabbro-diabano and hasic havas Hastingo Series. Li mestone Blate Greywacké Guartain Congiomerate
	Great Unconformity				
granito and guoisi	Granito and gracion	Granite and gueim	Granite and ghoise		Laurentian genalte and genies
Iron formation	Iron formation	irne formation Quarts schiefe	-		Groundle Series.

Parphyries Green schists

Keewatin complex


Keewatin complex

Koewatin complex

W 22 A

Chlorite schista Sorphiendo uthis

Koowatin complex



The Temiskamian .- The name Temiskamian, (Tem-is-kā'-ml-ān), as used by the authors, covers the pre-Algoman and post-Laurentian sedimentary rocks including the Temiskaming, Sudbury and Hastings series, together with part of the so-cailed Huronian of the north shore of Lake Huron. From the table it will be seen that the Temiskamian rocks are even more widespread than the Animikean.

The Laurentian .--- The name Laurentian, as used in the table, has the meaning given to it by the International Committee of 1904 (Journal of Geology, 1905, pp. 89-104). It is applied to granite and gneiss of pre-Temiskamian and post-Loganian age.

The Loganian.'-Since the relation between the Grenville and Keewatin is such that, for the most part, they are not separated by an unconformity or an eruptive contact, it seems best to group them under one general heading, Loganian, giving to the sediments the oid name Grenviile and to the igneous material the name Keewatin." Moreover, since similar sediments to those to which Lawson gave the name Couchiching are found as one of the members of the Grenville, it does not seem to be necessary to retain the name Couchiching, except for use iocaily in northwestern Ontario. It is heid by Lawson that the Couchiching in certain northwestern Ontario iocalities is older than the Keewatin represented there, hut the authors are of the opinion that on the whole the pre-Laurentian sediments, Grenville and Couchiching, are younger than the Keewatin, although a minor part of the Keewatin may be intrusive into the sediments. In this connection it should be noted that, especially in iocalities where Temiskamian sediments are absent, certain post-Temiskamian igneous rocks may readily be mistaken for Keewatin rocks.

Localities

The index map, Fig. 61, shows the iocalities that are numbered from 1 to 19 in the table. In the following notes are given references to literature on the various iocalities, together with comments.

1. NORTH SHORE OF LAKE HURON

The pre-Cambrian rocks of the north shore of Lake Huron were divided by Logan and Murray into two major groups: (1) The Laurentian, consisting of granite and gneiss, and (2) the Huronian, consisting of congiomerate and other sediments, with which were grouped certain greenstones.

The name Laurentian was here rin it to granite and gneiss, similar in appearance to the rocks farther to the east, in the Ottawa valley and elsewhere, to which it had been applied. From statements such as the following, however, it is seen that Logan and Murray did not claim to have definitely determined the relations between the Laurentian and Huronian on the North Shore of Lake Huron, hut that they knew that certain parts of the areas there mapped as Laurentisn contain granite that is intrusive into the gneiss and into certain of the so-called Huronian sediments:

"In that part of the country on the north shore of Lake Huron which lies between the Mississagui and St. Mary's Rivers, where the Huronian series has been more compietely examined, the immediate contact of the gneiss with the overiying rocks has not been observed. The gneiss extends to the vicinity of a small stream about a mile and a haif above Les Grandes Sables, and what is supposed to be the lowest Huronian mass of that part occurs about half a mile above the stream. It consists of a grey quartzite which abuts against one mass of gneiss and runs under another and appears to be much broken by and entangied among the intrustive rock."

"The intrusive granite occupies a considerable area on the coast of Lake Huron, south of Lake Pakowagaming [Pakowkami]. It there breaks through and disturbs the gneiss of the Laurentian series, and forms a nucleus from which emanates a complexity of dikes, proceeding to considerable distances. As dikes of a similar character are met with intersecting the rocks of the Huronian series, the nucleus in question is supposed to be of Huronian age, as well as the greenstone dikes which intersect it."

⁴The name Ontarian was proposed by A. C. Lawson (Bull. G.S.A., Vol. I, pp. 176-177) for the pre-Laurentian rocks of northwestern Ontario. But the name Ontaric, introduced in 1843, is employed by the geological survey of an adjoining state, New York, as synonymous with Siluric. In order to avoid confusion, it does not seem advisable to retain Lawson's

Since the Grenville, especially, is oharacteristic of the district in southeastern Ontario and the adjoining part of Quebec first described by Logan, we propose the name Loganian for the pre-Laurentian rocks. ² The relation of the Grenville to the Keewatin is described in preceding pages. See

⁹Geology of Canada, 1863, p. 55. ⁴Ibid., p. 58.

1913

10 -12

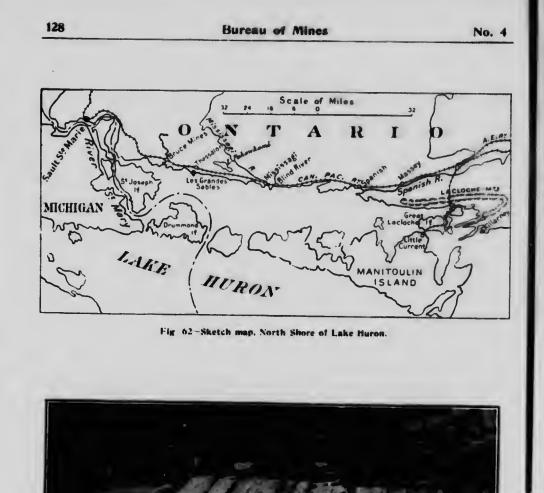




Fig. 62a-Interbedded quartzite and sinte of the Temiskaming series. North Dome mine, Porcupine.

four a s the the

S vi oi oi in

of th no no th

kan as i thei Hur nen led "On Lake Huron the rocks of this [Huronian] series occupy the coast from Shebahahahaing [Kiiiarney] to the mouth of the Mississagui River; and in the valley of the Spanish River they appear to have a breadth northward from Lacloche of about ten miles. The rock which there iimits them on the north is probably a part of the Laurentian gneiss, though it has been found difficult to distinguish the gneiss in that part from an intrusive granite."¹

While these extracts show that Logan and Murray recognized granite and gneiss of at least two ages, they also bring out the fact that these investigators intended that the name Laurentian should here he applied to only the older granite and gneiss and not to that which is intrusive into the sediments. But they, like later workers, did not recognize that the pre-Cambrian sedimentary rocks in the region, to all of which they gave the name Huronian, are divisible into two great groups, separated by a pro-



Fig. 6.1—Boulder o' conglomerate of Temiskaming series enclosed in conglomerate of Cobalt series (Animikean), lot 7, con. 4, township of Bucke, near Cobalt. During the period of erosion that produced the sediments of the Cobalt series, the Temiskaming rocks in certain localities were completely removed.

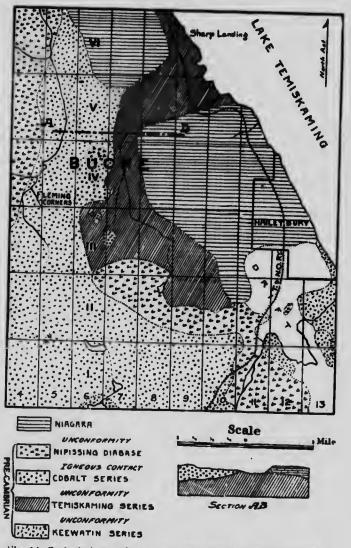
found unconformity. Had this unconformity been recognized, it is scarcely likely that a stratigrapher of Logan's ability would have applied the name Huronian to all of the sediments. Distinct names would doubtless have been given to both the older and the younger groups.

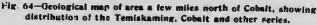
There is an older group of sediments, called hy the present authors the Temiskamian, which, as shown by the preceding quotations, Logan and Murray recognized as being younger than the Laurentian gnelss and older than the later (Algoman), or as they called it, the Huronian granite. But these workers did not recognize, nor did their successors, that part of the pre-Cambrian sediments along the north shore of Lake Huron are younger than the later granite (Algoman) which intrudes the earlier sediments. This failure to recognize the stratigraphic position of the later sediments has led to great confusion, not to say amusing controversies. It so happens that the con-

⁴ Geology of Canada, 1863, p. 61.

Bureau of Mines

giomerate and other rocks of the later group of sediments (Animikean) are in the more conspicuous outcrops, or in localities that have been examined by most investigators, and these rocks have, in almost all cases, been classed as Lower Huronian, indicating that they are at the base of the pre-Cambrian sedimentary series of the region. The younger granite or gneiss (Algoman), on the eroded surface of which this later conglomerate has been found to rest, has been mistaken for the Laurentian (See Van Hise and Leith, Bull. 360, U.S.G.S., pp. 414-415, 425-426, 435 et seq., and A. C. Lawson, "A Standard Scale for the pre-Cambrian Rocks of North America," Int. Geol. Congress, 1913, pp. 12 and 21).





The Thessalon greenstones, a volcanic series, grouped with the Huronian by Logan and Murray, have in recent years been classed as Keewatin, but it seems to the present authors that these rocks may be post-Temiskamian, and that they may occupy a place

No. 4

t

PWIDEFA

8

W

M

8

th

ro

gı

th

in the geological column similar to the pillow lavas, "older norite," of Sudbury and the lamprophyre dikes of Cobalt.

Unconformities between the sediments in certain localities along the north shors of Lake Huron have been described. These unconformities are of two kinds. In one case they separate Temiskamian rocks from Animikean; in the other they are what have been called interformational or local unconformities, similar to those found within the Cobait series in the region to the northeast.

Much arduous and detailed work remains to be done on the north shore of Lake Huron.

The first of Animikean rocks placed in the vertical column in the table under the heading. North Shore of Lake Huron, is provisional. The relations to the Laurentian and Aigoman of those that lie beneath the unconformity have not been definitely determined.

2. COBALT

The base of the geological column at Cobalt consists of pillow lavas and of other rocks of Keewatin age. Associated with these are remnants of iron formation.

Unconformably on the lavas and iron formation rests a thick series of siates, quartrites, greywackés, and conglomerates, which now ites in highly inclined attitudes and holds, in addition to fragments of Keewatin lavas and iron formation, pebbles and bouiders of Laurentian granite and gneiss. The Laurentian, however, is not exposed in the Cobait area proper but occurs in the surrounding region. These sediments are known as the Temiskaming series. They are well exposed along the west shore of Lake Temiskaming between Halieybury and New Liskeard.

The Temiskaming series and all of the older rocks were fissured and intruded by iamprophyre dikes and masses of diabase. Following this igneous activity an enormous batholith of granite, called the Lorrain granite, invaded all of the rocks mentioned.

The Temlskaming sediments, the stratigraphic position of which was first worked out in the Cobalt area, have been found to be widespread throughout Ontario, western Quebec and southeastern Manitoba, and are correlated with the Sudbury series of Sudbury, the Doré series of Michipicoten, and with rocks in other areas, as shown in the table.

After the intrusion of the Lorrain (Aigoman) granite there followed a prolonged period of erosion and there was laid down on the older rocks a series of slates, greywackés, quartzites and conglomerates which was nanied, ten years ago, the Cobalt series. It resembles in lithology and in degree of metamorphism the younger pre-Cambrian sediments in the area surrounding Thessalon and Bruce Mines on the north shore of Lake Huron; limestone, however, does not occur at Cobalt. Logan showed in 1847 that the rocks which we now call the Cobalt series rest unconformably on the adjacent granite and gnelss along the shores of Lake Temlskaming.

All of the previously mentioned rocks were intruded by the Niplssing diabase, and later by dikes of oilvine diabase. The Niplssing diabase is regarded by most writers as Keweenawan in age.

Literature

The Cobalt-Nickel Arsenides, and Silver Deposits of Tenniskaming, fourth edition, by Willet G. Miller, 19th Report, Bureau of Mines, Ontario, Part 2. Notes on the Cobalt Area, by Willet G. Miller, "Engineering and Mining Journal," Vol. 92. Sept., 1911, pp. 645-649.

3. TEMAGAMI

The pre-Cambrian succession in the area surrounding Lake Temagami is one of the most complete of the mineteen areas mentioned in the table. In addition to the rocks occurring at Cobait, which have been briefly described above, the Laurentian granite and gneiss are present.

There are local unconformitles in the Cobait series, one of which may be seen at the boat landing on the northeast arm of Lake Temagami, near the railway station.

i sterature

Summary Report, (icol. Survey of Canada, 1903, pp. 127-128 A. Map No. 944, published by the Geol. Survey of Canada. The Laurentian Hystem, by Willet G. Miller and Cyril W. Knight, 20th Report, Bureau of Mines, Ontario, Fart I, pp. 280-284. The Cobait-Nickel Arsenides and Sliver Deposits of Temiskaming, fourth edition, by Willet G. Miller, 19th Report, Bureau of Mines, Ontario, Part 3, p. 66.

4. GOWGANDA

The succession of rocks in the Gowganda area is the same as that at Cobalt if two exceptions be made: (1) The iamprophyre dikes have not been found at Gowganda; (2) Crystalline limestone, according to W. H. Coilins, occurs in the Cobait series at Gowganda, while it is absent at Cobait.

There are local unconformities in the Cobalt series at Gowganda which have been described by A. G. Burrows.

Literature

Report on the Geology of the Area along the T. & N. O. Raliway Trial Line between Gowganda and Forcupine, by J. G. McMillan, Toronto, 1912. The Geology of the Gowganda Mining Division, by W. H. Collins, Memoir No. 33, Geol. Survey of Canada. The Gowganda Bliver Area, by A. 13. llurrows, 19th Report. Bureau of Mines, Ontario, Part 2, pp. 165-186. See also 18th Report, Part 2, pp. 1-20. The Shining Tree Silver Area, by R. D. Stewart, 19th Report, Bureau of Mines, Ontario, Part 2, pp. 187-183. Part 2, pp. 187-193.

8. KIRKLAND AND LARDER LAKES AND SWASTIKA

The geology of this area is similar to that of Cobalt and requires little comment. The rocks have been mapped in detail by A. G. Burrows and P. E. Hopkins who found that lamprophyre dikes are of very common occurrence and occupy the same stratlgraphic position as do similar rocks in the Cobalt area.

Literature

The Larder Lake District, by R. W. Brock, 16th Report, Bureau of Mines, Ontario, Part The Swaatika Gold Area, by E. L. Bruce, 21st Report Bureau of Mines, Ontario, Part I., pp. 256-265.

pp. 200-200. Geology and Economic Resources of the Larder Lake District, Onl., and adjoining Por-tions of Pontiac County, Que., by M. E. Wilson, Memoir 17-E., Geol. Survey of Canada. Map No. 23a., Kirkland Lake and Swastika Gold Areas, by A. G. Burrows and P. E. Hopkins. Published by the Ontario Bureau of Mines, Nov., 1913.

6. PORCUPINE

The rocks of this area are also similar to those at Cobait. The greenstones of the Keewatin occur in large volume, but the Cobalt series is sparsely represented.

Literature

The Porcupine Gold Area, by A. G. Burrows. 20th Report, Bureau of Mines, Ontario, Part 2, pp. 3-33.
 The Forcupine Gold Area, by A. G. Burrows, 21st Report, Bureau of Mines, Ontarlo, Part I, pp. 205-249.
 Notes on the Cohalt Area, by Willet G. Miller, "Engineering and Mining Journal," Vol. 92, Sept., 1911, pp. 645-649.

7. ABITIBI LAKE

The rocks surrounding Abitibi lake are almost wholiy of igneous origin, and consist of Keewatin greenstones, Lorrain granite and Nipissing diabase. But the area is ot interest owing to the presence of schistose conglomerate of the Temiskaming series which is intruded by the Lorrain granite. M. B. Baker, who mapped the area, was one of the first to recognize the stratigraphic relations of this conglomerate.

Literature

Lake Abitibi Area, by M. B. Baker, 18th Report, Bureau of Mines, Ontario, Part I, pp. 268-283

Appendix

R. WESTERN QUEBEC

Several distinct areas, somewhat widely distributed, are included under the heading "Western Quebec." These areas lie in: (1) the Keekeek and Kewagama Lakes region; (2) the basins of the Harricanaw and Nottaway rivers; (3) the Chibougamau region; (4) Broadback river area; (5) Fabre township; and (6) other parts of Pontiae

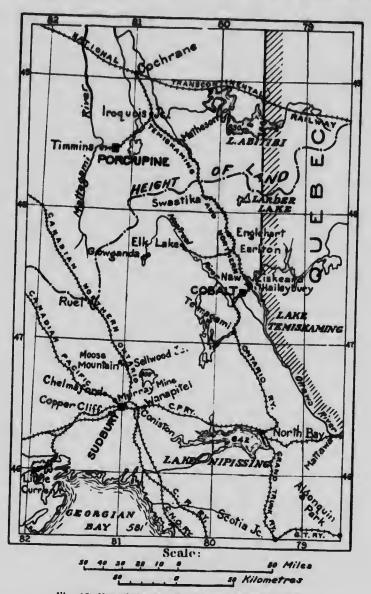

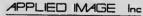


Fig. 65-Map of the Sudbury-Cotait-Forcupine region.

county. The Temiskaming series appears to occur in large volume in some of these areas. The Matagami series resting unconformably on granite gneiss, the relationships of which have been so well described by J. A. Bancroft, and the Breadback series of H. C. Cooke should apparently be correlated with the Temiskaming. Both series are invaded by Ø



MICROCOPY RESOLUTION TEST CHART (ANSI and ISO TEST CHART No. 2) 2.5 2.2 2.0 1.8 1.25 1.6





1653 East Main Street Rochester, New York 14609 USA (716) 482 – 0300 – Phone (716) 288 – 5989 – Fax granite which appears to be of Algoman age. Thus it is seen that there are also pre-Cambrian granites or granite-gneisses of two ages in this part of the province of Quebec.

The Animikean rocks are of common occurrence in parts of western Quebec. In their lithological character and in their degree of metamorphism they are similar to the Cobalt series at Cobalt and surrounding region. The unconformity between these rocks and the older Temiskamian is profound.

The crystalline limestone' of the Grenville series, referred to in the table, was discovered some years ago by the senior author on Kipawa river, which lies to the east of Lake Temiskaming in the province of Quebec.

Literature

Report on the Geology and Mineral Resources of the Chibougamau Region, Quebec, by E. R. Faribault, J. C. Gwillim, and A. E. Barlow, Mines Branch, Quebec, 1911. Geology of a Portion of Fabre Township, Quebec, by R. Harvie, Mines Branch, Quebec,

1911. Report on the Geology and Mineral Resources of Keekeek and Kewagama Lakes Region, by J. A. Bancroft, Report on Mining Operations in the Province of Quebec during the year 1911, pp. 160-207, Mines Branch, Quebec. A Report on the Geology and Natural Resources of Certain Portions of the Drainage Basins of the Harricanaw and Nottaway Rivers, to the North of the National Transcontinental Railway in Northwestern Quebec, by J. A. Bancroft, Report on Mining Operations in the Province of Quebec during the year 1912, Mines Branch, Quebec. Geology and Economic Resources of the Larder Lake District, Ont, and adjoining portions of Pontiac County, Que, by M. E. Wilson. Memoir 17-E., Geol. Survey of Canada. Map. No. 95a (Issued 1913), Broadback River, Mistassini Territory, Quebec; by H. C. Cooke, Geol. Survey of Canada.

9. SUDBURY

The pre-Cambrian groups in the Sudbury area are almost complete, but the Laurentian granites and gneisses, i.e., those granites and gneisses which are older than the Sudbury series, have not been identified.

The Keewatin greenstones and iron formation occur at Moose mountain, to the north of the Sudbury area proper, and near the north shore of Lake Wanapitei. Several miles to the south of the Sudbury area, in the township of Dili, A. P. Coleman has described crystalline limestone, coarse white quartzite and fine-grained grey gneiss and schist which he has classed with the Grenville series. He remarks that the grey gneiss is not unlike the Couchiching of western Ontario.

Succeeding these rocks there is a series of scdiments, 30,000 feet in thickness,² consisting chiefly of quartzite but including arkose, greywacké, slate, and conglomerate. This series has been named by Coleman the Sudbury series, and has been correlated by the present authors with the Temiskaming series. The basement on which this Sudbury series rests has not been discovered, but, judging from the composition of the scdiments, it is aimost certain that the series was deposited in part on, and iargely derived from, Laurentian granites and gneisses.

After the deposition of the Sudbury series there were erupted various greenstones, including "older norite" and piliow lavas, which appear to be approximately of the same age as the iamprophyre dikes of Cobait and other areas. The recognition of these pillow lavas as post-Sudbury in age is important, and gives rise to surmises that some of the piliow lavas classed as Keewatin in other areas may really be much younger in age than the Keewatin. The voicanic rocks at Thessalon should be considered in this connection.

Later than the "oider norite" and pillow iavas there occurred great intrusions of granite and gneiss, which are probably of Algoman age.

All of the rocks mentioned were subjected to a proionged period of erosion and the Whitewater series and the Ramsay Lake congiomerate were iaid down. The Whitewater series is classed as Animikic by Coleman and other writers. In the accompanying table it is correlated with the younger sediments along the north shore of Lake Huron, as is also the Ramsay Lake series.

The deposition of the Whitewater series was followed by the intrusion of the nickel cruptive (norite and micropegmatite), which occurs, according to Coleman, in the form of a boat-shaped sili about a mile and a quarter in thickness.

Dikes of oilvine diabase and a few dikes of granite penetrate all of the older rocks in the area.

¹ American Geologist, January, 1901. ² The Nickel Industry, by A. P. Coleman, Mines Branch, Ottawa, 1913.

Literature

The Sudbury Nickei Field, by A. P. Coleman, 14th Report, Bureau of Mines, Ontario.

Part 3. The Nickei and Copper Deposits of Sudbury, Ontr.'o, by A. I Bariow, Geoi. Survey of Canada, Voi. 14, Part H. The Nickei Industry with Special Reference to the Sudbury Region, Ontario, by A. P. Coleman, Mines Branch, Ottawa, 1913. Sudbury, Cobait and Porcupine Geology, by Willet G. Miller and Cyrli W. Knight, The Engineering and Mining Journal, June 7, 1913. Map of the Sudbury-Cobalt-Porcupine Region, Province of Ontario, published by the Ontario Bureau of Mines, July, 1913. Guide Book No. 7, 12th Int. Geoi. Congress, 1913, Excursions to Sudbury, Cobalt and Porcupine.

10. MICHIPICOTEN

The Keewatin series and iron formation are well developed in this area. In addition, there is an important belt of schistose congiomerate, the pebbies of which are clearly derived from Keewatin greenstones and Laurentian granite and gneiss. An actual contact between the conglomerate and the greenstone-granite complex has not been found. This conglomerate, which is locally called the Doré conglomerate, is correiated with the Temiskaming series. The conglomerate is penetrated by dikes of quartsporphyry, which Coleman considers to be off-shoots of granitoid gneiss.

Literature

The Michipicoten Iron Region, by A. P. Coleman and A. B. Willimott, 11th Report, Bureau

The Michipicoten Iron Region, by A. P. Coleman and A. B. Willmott, 11th Report, Bureau of Mines, Ontario, pp. 152-185. The Iron Ranges of Michipicoten West, by J. M. Bell, 14th Report, Bureau of Mines, Ontario, Part I, pp. 278-355. Iron Ranges of Eastern Michipicoten, by A. P. Coleman, 15th Report, Bureau of Mines, Ontario, Part I, pp. 173-206. The Geology of the Lake Superior Region, by Van Hise and Leith, Monograph LII, U. S. Geol. Survey, pp. 150-155.

11. THUNDER BAY

The succession of rocks in the Thunder Bay area is aimost complete, though the Laurentian is not present. It is thought, however, to occur in the granitic hills to the north.

The Temiskaming series is present, and it has been intruded by greenstone, which may be of about the same age as the iamprophyre dikes of Cobait and Kirkland Lake and the post-Sudhury pillow lavas of Sudbury. It will be seen from the notes on various areas and from the table that these iamprophyre dikes, altered greenstones and pillow iavas are widespread in the pre-Cambrian of Ontario and occupy a weil-defined position in the geological column. At Thunder Bay, as in the other areas, these igneous rocks are older than the Algoman granite.

Unconformably on these rocks rests the Animikie series. The name Animikie was first applied by T. S. Hunt to these rocks in 1873. The authors correlate with the Animikie series, the Cobalt series, the Whitewater series, the Ramsay Lake series, and the younger sediments on the north shore of Lake Huron at Bruce Mines, Thessaion and other areas. They are all of post-Algoman age.

Above the Animikie sediments rests the Keweenawan series. Unconformities between the two occur at Loon Lake, 25 miles east of Port Arthur.

Sills of diabase, known as the Logan silis, intrude all of the rocks in the area. These sills, which are of Keweenawan age, are correlated with the Nipissing diabase of Cohalt and surrounding region, the nickel eruptive at Sudbury, and with the diabase siils on the north shore of Lake Huron.

Literature

Report of the Special Committee on the Lake Superior Region, with Introductory Note, Journal of Geology, Feb.-Mar., 1905, pp. 97-98. The Animikie Iron Range, by L. P. Silver, 15th Report Bureau of Mines, Ontario, pp.

The Geology of the Lake Superlor Region, by Van Hise and Leith, Monograph LII, U. S. Geol. Survey.

12. LAKE NIPIGON

The geology of the Nipigon basin is given in a monograph by A. W. G. Wilson. series, called Lower Huronian by Wilson, occurs in important volume, and consists principally of schistose conglomerate. The authors have not had an opportunity of examining this congiomerate, but, judging from Wilson's descriptions, it appears to be similar to the Temiskaming series.

Literature

Iron Ranges East of Lake Nipigon, by E. S. Moore, 16th Report, Bureau of Mines, Ontario, pp. 105-135. Iron Ranges East of Lake Nipigon, by A. P. Coleman and E. S. Moore, 17th Report, Bureau of Mines, Ontario, pp. 136-189.

of Mines, Ontario, pp. 136-189. Geology of the Nipigon Basin, by A. W. G. Wilson, Memoir No. I, Geol. Sur. of Canada.

13. LAKES SAVANT AND ABRAM

In the vicinity of these two iakes there occur prominent areas of a schistose congiomerate called hy E. S. Moore Lower Huronian. It contains numerous boulders of Leurentian granite and gnelss, and apparently should he correlated with the Temiskaming series. In the Lake Savant area the congiomerate was discovered by Moore to rest unconformably on the Laurentian granite, the granite showing a weathered surface. This contact was considered by Collins' to he an igneous one. Moore also suggests that there may he granites of two periods of eruption in this area, since part of the granite looks much fresher and less metamorphosed than does the greater portion. The younger granite, if present, is probably of Aigoman age.



Fig. 66-Schistose conglomerate of Temiskaming series, Lake Savant area.

Literature

Lake Savant Iron Range Area, by E. S. Moore, 19th Report, Bureau of Mines, Ontario, 99, 173-193. Vermilion Lake Pyrite Deposits, by E. S. Moore, 20th Report. Bureau of Mines, Ontario, Part I, pp. 199-213.

14. STEEP ROCK LAKE

om the descriptions of this area the writers consider that the Temiskaming ser is present. One series, consisting of conglomerate and fossiliferous limestone which rest unconformably on the Keewatin and Laurentian, is known as the Steep Rock. In addition to the Steep Rock series there is a series of conglomerates and other

rocks which Lawson has named the Seine series and of which the Shoai Lake congiomer-¹A Geological Reconnaissance of the Region Traversed by the Nat. Trans. Ry. between Lake Nipigon and Clay Lake, Ont., Rep. Geol. Sur. Canada, 1909, p. 34. C

htistnvt

J. 11

Appendix

ate forms a part. Lawson believes that the Seine series lies unconformahly on the Steep Rock series, hut this is not as yet proved. Therefore, both the Seine series and the Steep Rock series are correlated, provisionally, in the accompanying table with the Temiskaming. The Seine series is penetrated by granite gneiss, to which Lawson has applied the name Algoman.

Literature

Structural Geology of Steep Rock Lake, Ontario, by H. L. Smyth, Am. Jour. Science, Third Series, Vol. 42, 1891, pp. 317-331. The Geology of the Lake Superior Region, by Van Hise and Leith, Monograph L11, U. S. Geol. Sur., pp. 147-149. The Geology of Steep Rock Lake, Ontario, by A. C. Lawson, Memoir No. 28, Geol. Sur.

A Standard Scale for the Pre-Cambrian Rocks of North America, by A. C. Lawson, Published by the 12th int. Geol. Congress, Toronto, 1913.



Fig. 67-Trap of Kewsenawan age, Sutton Mill Lakes, District of Patricia

15 RAINY LAKE

In the Rainy Lake area a series of conglomerates and other rocks, named by A. C. Lawson the Seine series, occurs at Shoal lake and Rat Root bay. These sediments rest unconformably on the Keewatin and Laurentian series, and apparently should be correlated with the Temiskaming.

In 1887 Lawson described a series of rocks, consisting mainly of mica-schists, which he named the Couchiching series. He considered that this series occurs structurally below the Keewatin. Later, in 1904, the International Committee found that part of Lawson's Couchiching, namely, the Shoal Lake conglomerate, is post-Laurentian in age. Since the committee's report was published, Lawson has recognized the correctness of their conclusions regarding the Shoal Lake conglomerate, but after spending the summer of 1911 in re-examining the area, he concluded that the Couchiching rocks in the vicinity of Bear's Passage and Rice Bay "underlie the Keewatin and that this relation is due to sequence of deposition."

Literature

Report on the Geology of the Rainy Lake Region, by A. C. Lawson, Geol. Sur. of Canada, Annuai Report, 1887, Part F. Report of the Speciai Committee on the Lake Superior Region, with introductory Nate, Journai of Geology. Feb-Mar. 1905. A Standard Scale for the pre-Cambrian Rocks of North America, by A. C. Lawson. Pub-lished by the Int. Geol. Congress, 12th Session, Toronto, 1913.

16. SOUTHEASTERN MANITOBA

In that part of the Province of Manitoha situated between the southern portion of Lake Winnipeg and the western boundary of Ontarlo there occurs, along the Wanipigow river, a schistose conglomerate which appears to belong to the Temiskamian group. Locally the series has been named by E. S. Moore the Wanipigow series. It contains granite pebhles, but is intruded by granite and gneiss which .s prohabiy of Algoman

The presence of granite fragments shows that the Laurentian is present in the area, hut R. C. Wallace remarks in this connection that "when more detailed work is done on the mapping of the acld intrusives of this and other districts it may he found that the Laurentian in the sense of pre-Huronian [Temiskamian] plutonics occupiesin some areas, at any rate-a very unimportant place."

Wallace describes an iron formation which belongs structurally with the conglomerate series and probably should an correlated with the Temiskamian iron formation mentioned by the senior author at Cobal.

Literature

The Rice Lake Gold District of Manitoba, by R. C. Waliace. Transactions Canadian Mining Institute, Vol. XVI, 1913, pp. 538-544. Map No. 94 A, Wanipigow, Manigotagan and Oiseau Rivers, Manitoba, by E. S. Moore, Geoi, Survey of Canada, issued 1913.

17. WUNNUMMIN LAKE

Wunnummin lake is situated about the centre of the district of Patricia, its position being shown on the map, Fig. 61. Regarding the rocks on this lake, William Mc-Innes says: "The most conspicuous rocks occurring in the belt are heavy heds of coarse conglomerate, very similar to that of Abram Lake on the English River below Minnitakle Lake." Judging from this description it would appear that the conglomerate should be correlated with the Temiskaming series.

Literature

Report on a Part of the North-West Territories of Canada drained by the Winisk and Attawapiskat Rivers, by William McInnes, Geol. Survey of Canada, Vol. XV, Fart AA, pp. 100-108; and Vol. XVI, Part A, pp. 153-160, The District of Patricia, 21st Report, Bureau of Mines, Ontario, pp. 119, 131.

18. SUTTON S.ILL LAKES

Rocks comparable to the Animikie, at Thunder Bay, Lake Superior, or to the Nastapoka series of the east coast of Hudson Bay, are found at Sutton Mill lakes, and outcropping through the Paleozoic on the Winisk river, 26 miles from its mouth. At the former locality they are intruded and overlain by diabase, thus giving rise to con-ditions similar to those which exist in the silver area at Thunder Bay and a^{\dagger} . Cohait. These sediments at Sutton Mill lakes may be correlated with the Animikean, and the dlabase with the Niplssing diabase and Logan sills.

Literature

Report on a Survey of the Ekwan River and of the Route through Sutton Mili Lakes thward, by D. B. Dowling, Geol. Survey of Canada, Vol. XIV, Part F. The District of Patricia, 21st Report, Bureau of Mines, Ontario, pp. 149-153. Northward.

10. SOUTHEASTERN ONTARIO (HASTINGS COUNTY. ETC.)

A description of the pre-Cambrian geology of southeastern Ontarlo is given in the accompanying report.

GENERAL REPORTS ON PRE-CAMBRIAN GEOLOGY

Geology of Canada, 1863. Report of the Special Committee on the Lake Superior Region, with Introductory Note. Jour. Geol. Feb.-Mar., 1905. A Summary of Lake Superior Geology with Special Reference to Recet.t Studies of the Iron-bearing Series, by C. K. Leith, Trans. Am. Inst. Min. Eng., Vol. 36. 1906, pp. 101-153. Report of a Special Committee on the Correlation of the pre-Cambrian Rocks of the Adirondack Mountains, the 'Original Laurentian Area' of Canada, and Eastern Ontario, Jour. The Problem of the pre-Cambrian, by Chas. R. Van Hise, Builetin of the Geological Society of America, Vol. 19, pp. 1-28. The basis of pre-Cambrian Correlation, by Frank D. Adams, Journal of Geolog', Vol. XVII., Feb.-Mar., 1909. Svill., Feb.-Mar., 1909.

Pre-Cambrian Geology of North America, by Van Hise and Leith, Builetin 36J, U.S. Geol. Survey. The Geology of the Lake Superior Pagion, by Van Hise and Leith, Monograph LII, U.S. A Standard Scale for the pre-Cambrian Rocks of North America, by A. C. Lawson. Published by the 12th Int. Geological Congress, Toronto, 1918. The Cobalt-Nickel Arsenides and Silver Deposits of Temiskaming, fourth edition, by Willet G. Milier, 19th Report, Bureau of Mines, Ontario, Part 2.

0

-

INDEX

A	PAGE
Abitibi Lake area.	
Geology of	190
Мар	104
Geology of	120
Geology of	136
	104
Actinolite-Cloyne area	20 50
Grenville series	44
Chemothe series	20 41
UTEY WHICKA	
Hastings series	
Hastings series	10
Laurontion	-39, 40
Laurentian	45
May	20 48
wut to mich schist	4.11
Quartz-porphyry .	10
Rock classification	46
Topography	40
Actinolite industry Actinolite village.	117
Actinoiite viilage.	
Granite	
Granita diba-	119
Granite dikes	51
Greenstone	90
Keewatin	40
Laurentian	10
Limestone enginet	38
Limestone analysis	43
Mispickel	105
Quartz-mica schist	45
Adams, Frank D. 5 7 9	0 10
00 04 0	3, 10
Addinaton 83, 84, 8	5, 138
Adams, Frank D.,5, 7, 8, 83, 84, 8	
County	30
County	30
County	30
County granite-gneiss syenite	30 12, 47 47
County granite-gneiss syenite	30 12, 47 47
County granite-gneiss syenite Road felsite	30 12, 47 47 42, 56
County granite-gneiss syenite Road felsite	30 12, 47 47 42, 56 46
County granite-gneiss syenite Road felsite quartz-porphyry Adirondack mountains Age classification of rocks. 4, 19, 4 77, 83, 1	30 12, 47 47 42, 56 46 46 46 8, 10 40, 73, 23-138
County granite-gneiss syenite Road felsite quartz-porphyry Adirondack mountains Age classification of rocks. 4, 19, 4 77, 83, 1	30 12, 47 47 42, 56 46 46 46 8, 10 40, 73, 23-138
County granite-gneiss syenite Road felsite quartz-porphyry Adirondack mountains Age classification of rocks. 4, 19, 4 77, 83, 1	30 12, 47 47 42, 56 46 46 46 8, 10 40, 73, 23-138
County granite-gneiss syenite Road felsite quartz-porphyry Adirondack mountains Age classification of rocks4, 19, 4 77, 83, 1 See also Correlstion table to fac Agglomerate32, 62, 63, 65, 66, Analyses of limestone fragments i	30 12, 47 47 42, 56 46 46 46 46 46 46 46 46 46 46 46 46 47 46
County granite-gneiss syenite Road felsite quartz-porphyry Adirondack mountains Age classification of rocks. 4, 19, 4 77, 83, 1 See also Correlstion table to fac Agglomerate32, 62, 63, 65, 66, Analyses of limestone fragments f Belmont lake	30 12, 47 47 42, 56 46 46 46 8, 10 10, 73, 23-138 23-138 22-126 67, 84 n 65 22
County granite-gneiss syenite Road felsite quartz-porphyry Adirondack mountains Age classification of rocks. 4, 19, 4 77, 83, 1 See also Correlstion table to fac Agglomerate32, 62, 63, 65, 66, Analyses of limestone fragments f Belmont lake	30 12, 47 47 42, 56 46 46 46 8, 10 10, 73, 23-138 23-138 22-126 67, 84 n 65 22
County granite-gneiss syenite Road felsite quartz-porphyry Adirondack mountains Age classification of rocks. 4, 19, 4 77, 83, 1 See also Correlstion table to fac Agglomerate32, 62, 63, 65, 66, Analyses of limestone fragments i Belmont lake	30 12, 47 47 42, 56 46 46 8, 10 10, 73, 23-138 26 126 67, 84 n 65 32 60 \$5
County granite-gneiss syenite Road felsite quartz-porphyry Adirondack mountains Age classification of rocks. 4, 19, 4 77, 83, 1 See also Correlstion table to fac Agglomerate32, 62, 63, 65, 66, Analyses of limestone fragments f Belmont lake Madoc Photo of	30 12, 47 47 42, 56 46 46 8, 10 10, 73, 23-138 26 126 67, 84 n 65 32 60 \$5
County granite-gneiss syenite Road felsite quartz-porphyry Adirondack mountains Age classification of rocks4, 19, 4 77, 83, 1 See also Correlstion table to fac Agglomerate32, 62, 63, 65, 66, Analyses of limestone fragments i Belmont lake Madoc Photo of	$\begin{array}{cccccccccccccccccccccccccccccccccccc$
County granite-gneiss syenite Road felsite quartz-porphyry Adirondack mountains Age classification of rocks4, 19, 4 77, 83, 1 See also Correlstion table to fac Agglomerate32, 62, 63, 65, 66, Analyses of limestone fragments i Belmont lake Madoc Photo of Algoman granite. Cobalt	39 12, 47 47 42, 56 46 46 46 8, 10 10, 73, 23-138 22-138 23-138 22
County granite-gneiss syenite Road felsite quartz-porphyry Adirondack mountains Age classification of rocks. 4, 19, 4 77, 83, 1 See also Correlstion table to fac Agglomerate32, 62, 63, 65, 66, Analyses of limestone fragments f Belmont lake Madoc Photo of Algoman granite. Cobalt	30 12, 47 47 42, 56 46 46 8, 10 10, 73, 10, 73, 10, 73, 10, 73, 10, 73, 10, 73, 10, 73, 10, 73, 10, 73, 10, 73, 10, 10, 10, 10, 10, 10, 10, 10, 10, 10
County granite-gneiss syenite Road felsite quartz-porphyry Adirondack mountains Age classification of rocks. 4, 19, 4 77, 83, 1 See also Correlstion table to fac Agglomerate32, 62, 63, 65, 66, Analyses of limestone fragments f Belmont lake Madoc Photo of Algoman granite. Cobalt Confusion of with Laurentian124 Lake Huron	30 12, 47 47 42, 56 46 .8, 10 10, 73, 23-138 26, 73, 23-138 26, 784 n 65 32 60, 65 66 131 5, 130
County granite-gneiss syenite Road felsite quartz-porphyry Adirondack mountains Age classification of rocks. 4, 19, 4 77, 83, 1 See also Correlstion table to fac Agglomerate32, 62, 63, 65, 66, Analyses of limestone fragments f Belmont lake Madoc Photo of Algoman granite. Cobalt Confusion of with Laurentian124 Lake Huron	30 12, 47 47 42, 56 46 .8, 10 10, 73, 23-138 26, 73, 23-138 26, 784 n 65 32 60, 65 66 131 5, 130
County granite-gneiss syenite Road felsite quartz-porphyry Adirondack mountains Age classification of rocks4, 19, 4 77, 83, 10 See also Correlstion table to fac Agglomerate32, 62, 63, 65, 66, Analyses of limestone fragments i Belmont lake Madoc Photo of Algoman granite. Cobalt Confusion of with Laurentian Lake Huron	30 12, 47 47 42, 56 46 32 46 32 46 32 32 46 32
County granite-gneiss syenite Road felsite quartz-porphyry Adirondack mountains Age classification of rocks4, 19, 4 77, 83, 10 See also Correlstion table to fac Agglomerate32, 62, 63, 65, 66, Analyses of limestone fragments i Belmont lake Madoc Photo of Algoman granite. Cobalt Confusion of with Laurentian Lake Huron	30 12, 47 47 42, 56 46 32 46 32 46 32 32 46 32
County granite-gneiss syenite Road felsite quartz-porphyry Adirondack mountains Age classification of rocks4, 19, 4 77, 83, 1 See also Correlstion table to fac Agglomerate32, 62, 63, 65, 66, Analyses of limestone fragments i Belmont lake Madoc Photo of Algoman granite. Cobalt Confusion of with Laurentian Lake Huron Lake Savant sud Abram Manitoba, eastern Crigin of term	30 12, 47 47 42, 56 46 46 8, 10 10, 73, 23-138 22
County granite-gneiss syenite Road felsite quartz-porphyry Adirondack mountains Age classification of rocks4, 19, 4 77, 83, 1 See also Correlstion table to fac Agglomerate32, 62, 63, 65, 66, Analyses of limestone fragments i Belmont lake Madoc Photo of Algoman granite. Cobalt Confusion of with Laurentian Lake Huron Lake Savant sud Abram Manitoba, eastern Crigin of term	30 12, 47 47 42, 56 46 8, 10 (0, 73, 23-138 223-138 223-138 223-138 223-138 223-138 223-138 223-138 223-138 233-138 233-138 125 138 125 137 138 125 137 138 125 137 138 125 138 125 138
County granite-gneiss syenite Road felsite quartz-porphyry Adirondack mountains Age classification of rocks. 4, 19, 4 77, 83, 1 See also Correlstion table to fac Agglomerate32, 62, 63, 65, 66, Analyses of limestone fragments f Belmont lake Madoc Photo of Algoman granite. Cobalt Confusion of with Laurentian Lake Huron Lake Savant sud Abram Manitoba, eastern Crigin of term Relations	$\begin{array}{cccccccccccccccccccccccccccccccccccc$
County granite-gneiss syenite Road felsite quartz-porphyry Adirondack mountains Age classification of rocks. 4, 19, 4 77, 83, 1 See also Correlstion table to fac Agglomerate32, 62, 63, 65, 66, Analyses of limestone fragments f Belmont lake Madoc Photo of Algoman granite. Cobalt Confusion of with Laurentian Lake Huron Lake Savant sud Abram Manitoba, eastern Crigin of term Relations	$\begin{array}{cccccccccccccccccccccccccccccccccccc$
County granite-gneiss syenite Road felsite quartz-porphyry Adirondack mountains Age classification of rocks4, 19, 4 77, 83, 10 Agglomerate32, 62, 63, 65, 66, Analyses of limestone tragments 1 Belmont lake Madoc Photo of Algoman granite. Cobalt Confusion of with Laurentian Lake Savant sud Abram Manitoba, eastern Crigin of term Relations	$\begin{array}{cccccccccccccccccccccccccccccccccccc$
County granite-gneiss syenite Road felsite quartz-porphyry Adirondack mountains Age classification of rocks4, 19, 4 77, 83, 1 See also Correlstion table to fac Agglomerate32, 62, 63, 65, 66, Analyses of limestone fragments i Belmont lake Madoc Photo of Algoman granite. Cobalt Confusion of with Laurentian121 Lake Huron Lakes Savant sud Abram Manitoba, eastern Crigin of term Relations	30 12, 47 47 42, 56 46 46 8, 10 10, 73, 23-138 22-
County granite-gneiss syenite Road felsite quartz-porphyry Adirondack mountains Age classification of rocks4, 19, 4 77, 83, 1 See also Correlstion table to fac Agglomerate32, 62, 63, 65, 66, Analyses of limestone fragments i Belmont lake Madoc Photo of Algoman granite. Cobalt Confusion of with Laurentian121 Lake Huron Lakes Savant sud Abram Manitoba, eastern Crigin of term Relations	30 12, 47 47 42, 56 46 46 8, 10 10, 73, 23-138 22-
County granite-gneiss syenite Road felsite quartz-porphyry Adirondack mountains Age classification of rocks4, 19, 4 77, 83, 1 See also Correlstion table to fac Agglomerate32, 62, 63, 65, 66, Analyses of limestone fragments i Belmont lake Madoc Photo of Lake Huron Confusion of with Laurentian124 Lake Huron Confusion of with Laurentian Confusion of term Relations	$\begin{array}{cccccccccccccccccccccccccccccccccccc$
County granite-gneiss syenite Road felsite quartz-porphyry Adirondack mountains Age classification of rocks4, 19, 4 77, 83, 10 Agglomerate32, 62, 63, 65, 66, Analyses of limestone tragments 1 Belmont lake Madoc Photo of Algoman granite. Cobalt Confusion of with Laurentian Lake Savant sud Abram Manitoba, eastern Crigin of term Relations	$\begin{array}{cccccccccccccccccccccccccccccccccccc$

Amphibolite	AGE
Amphibolite	84
Analysis. 32,	41
Andesite	64
Almandite	91
DIECK River limestone 24	120
relate	46
Grenville limestone, see limestones	
Iron ore	26
Limestone.	
pre-Cambrian, see limestanes.	
Paleozoic, see limestones. Andesite.	
Amygdaloidal facies of	
Analysis of	63
VORTHEL OF With limontone (fac-	64
glomerate"	
photos of	65
MAGUVC	68
Fuoto or	64
ACTALION OF TO IMMETODA "	
glomerate "	62
Anglesea township	05
ATTAINCON KLOUD.	
Lake Huron123, 129, 130, 1	31
Origin of name 1	35
Photo 1	24
Relations of	25
Sudhum	26
Sutton Will labor	34
Thunder Bay	38
Western Queter 11	35
Animikie series.	34
See Animikean group.	
Antimony	01
Apatite	89
Aprile	22
Appendix 102 10	38
pie orchards	18.
nean	25
lee also Keewatin, Grenville and	
Laurentian.	
Archeozoic	25.
Deloro mine	
The the two	
Asbestos	
Asn Deds.	. •
Belmont lake 3	2
Autoclastic conglomerate.	-
Madoc	7
Gilmour	7
Dehen M. D	
Baker, M. B.	
Geology of Abitibi lake 13. Bald mountains.	2
Conglomorate	
Conglomerate	
	-
Dancroit area.	-
Geology of	-

6 5

13

10 в.м.

h

AAA

10

[139]

Bureau of Mines

No. 4

00000000

C

•

	PAOL
Map Marble quarries Bancroft, J. A.	83
Marbie quarries	120
Geology of Western Unebec.	33 134
Barite Bariow, A. E.,5, 9, 83, 84, 85, 1	105
Bariow, A. E.,5, 9, 83, 84, 85, 1	34, 135
Barrie township	.42, 58
Beimont iske	.19. 62
Eilipsoidai	131.135
Glimour area	. 86. 88
Road material	117.110
Basic dikes	40 0.0
Bass	. 18
Bathylite. See Batholith.	70, 131
Bavaria.	
Lithographic stone	119
Bay of Quinte railway Bear's Passage.	89, 121
Couchiching rocks	137
Bedding.	
Grenville series 20, 41, 43,	44, 50,
Hastings series	91, 93
Madoc .60, 61, 63, 67, 68, 69, 71,	72. 74
Beii, J. M	135
Believilie. Portiand cement	110
Beimont basait	86. 88
Comparison of, with Madoc andesi	ite 62
Beimont iron mine	106
Beimont lake. origin of	10
Beimont Lake area	.18-38
Apiite	. 32
Ash beds	. 32
Basalt dikes	80, 88 . 33
Bombs	32
Classification of rocks	. 19
Crystaliine iimestone anaiyses Gabbro-dlabase	21, 24
Gold	. 110
Grenville series	20. 34
Hastings series	26, 37
Iron formation	7, 106
Keewatin	9.34
Lava Map	. 32 . 18
Micropegmatite	. 33
Micropegmatite Paieozoic limestone analysis	. 34
Post-Hastings intrusives1 Trap	9, 31
Topography	. 14
Beimont township18. 110	. 117
Iron in	6-107
Gold in	7.110
Big island, Beimont lake.	
Congiomerate	0, 35
Crystailine limestone	26
Diabase dikes	22
Limestone analysis	24

Big ore bed106	PAO
See Biairton iron mine.	, 10
Birch island, Belmont lake.	
Congiomerate	. 36
Crystalline limestone	. 30
analysis	24
Bishop Corners.	41
Basalt, ellipsoldai	41
Congiomerate	6. 56
Greenstone schist	0, 00 56
Limestone analyses	43
PILLOW 19V9	4
Rusty schist	44
Syenne	46
Black creek	1. 54
Black River formation	
Actinolite-Clovne area	57
Delmont Lake area 10 20 04	1 077
Alaz alus Corners area	73
map, to face	73
Madoc area	62
map, to face	59
Queensporo area	04
S.E. Untario, general 4 119	120
Diairton iron mine	107
Blake crusher 111	117
Biakely iron pyrites mine93, 100,	101,
	102
Photo of	100
Blast furnace.	
Madoc	108
Marmora 106	107
pling river	128
blue crystalline ilmestone	
Actinolite-Cloyne area	43
analysis	43
Beimont Lake area	20
analyses	01
Giimour area	86
fig.	81
Hazzard's Corners area	78
analysis	177
Madoc area	
analyses Purity of	6:
Outomahore area	63
Queensboro area	101
Bombs.	3
Keewatin iava Post-Hastings	19
Bon Echo inn	32
Bouider ciay	58
Bouider, in Hastings conglomerate.	90
Chert	
Eozoon	56
Felsite	35
Grey gneiss	54 45
Granite	40 57
Limestone 28, 29, 35, 52, 59, 60,	75
fig	29
MICA SCHIST	45
Quartzite	45
	57
Breccia.	
Grenviile	7
Limestone	86
	32

	li a	
101	OY.	
	~~	

Theorem in the second sec	PAG
Breckenridge bay	. 21. 24
DINEEWELET	41 E4
See Actinolite village. Broadback river, Quebec	TI, 04
Broadhach size O	
Drundback river, Quebec	133
Map, to face	196
Broadback series	194
Brock, R. W.	190
DIOCA, R. W.	
Geology of Larder lake	132
Brown magnesian limestone, see	
Limestones.	
Analyses24, 31, 43, 62, 73,	86, 90,
DO 1	00 440
Bruce, E. L. Bruce Mines, Lake Huron128, 13	190
Bruce Minor Take Human	132
Druce Milles, Large Huron128, 1:	31, 135
Map, to face	1 26
Building stone	117.191
Burrows, A. G.	
Anolmon bu	
Analyses by	2
Reports by	132
Cambrian	-
Cambrian	8
Cadadian Goldneids Company	105
Canadian Pacine Kallway	7 110
Canadian Pyrite Syndicate	1, 110
Canadian Bulahar O Bulatare	97
Canadian Sulphur Ore Company's	
mine.	
Brecciation of nyrite	
Brecciation of pyrite	99
Content of suiphur in ore.	. 98
Description of property	97-100
Diamond drilling at Discovery of pyrite	97 00
Discovery of avaita	01, 00
Discovery of pyrice	. 97
MALLY DECENDER OF TRADATEV	07
Equipment	. 99
Geology of 0010	
Granhite schiet	0, 102
Graphite schist	. 85
FISCURY OF THE TAXABLE FOR	97
Location of	. 97
Photos of	0.0
Diam of manual.	30, 33
Plan of property	. 98
Property	00
Purity of iron pyrites at	. 99
Replacement of wall rock by pyrite	. 100
Section about of wall fock by pyrite	8 103
Section showing geology	. 102
hection showing underground	
WORKINGS	. 95
size of pyrites deposit	
Canadian Tala and Guit	. 98
Canadian Tale and Silica Company.	•
113	, 115
Central Untario Railway	1 06
Chalcocite	100
Chalconwrite Sac	. 109
Chalcopyrite. See copper pyrites.	
Chamberlin and Salisbury.	
Geology	195
Chapman, E. J., photo of, io face	140
Chapagel inc., photo of, to juce	6
Charcoal iron	107
Chert.	
Actinolite-Cloyne area4	4.54
Anelyne	*, 04
analyses	54
Belmont lake2	0, 25
photo.	25
Madoc	
Queenshare	71
Queensboro	90
Chibougamau area.	
Geology of	133
Chlorite schist	117
Clarandan Asmahl	117
Clarendon township	
Clark bay	37
Clay	94
	01

	-
Cleveland	PAGE 10
Cloyne.	
Greenstone and gnelss Pillow lava	- 40
Trond to	42
See and Actinolite-Clovne area	00
Cobalt area.	
Arsenical ores	110
Conglomerate, figs	129
ACCWALLE	
Maps	1 2 9
Table of FOCKS, to fuce	126
Cobalt bloom.	
Madoc Cobalt series.	108
Age of	123
Could and Temagami 123 125	1 2 1
Gowganga	199
	1 20
Local unconformities in131, Porcupine	132
Inunder bay	125
Cobourg	107
Coleman, A. P.	
Geology of Sudbury	134
Lake Iroquols Michipicoten	17
S.E. Ontarlo, pre-Cambrian	135
Collins, W. H.	
Gowganda area	132
Lake Savant area Conglomerate.	136
Animikle serles.	
table, to face	196
Cobalt series.	
table, to face	126
Actinolite-Cloyne area40, 48, photos49,	52
Dald mountaine	
Deimont Lake area, 19, 22, 26, 28,	35
photos	29
Big Island Bishop Corners	30
contact with Laurentian	57 55
Crow River point	28
eozoon boulder	28
Analveio	87
Golden Fleece mino	87 49
nazzaru s Corners area73. 74.	75
	76
Ompah and one Data	57
Northbrook	
	79
photos	01
relation to	
Grenville, Keewatin and	
Laurentlan. 35, 52, 54, 75, 78, 83, Post-Hastings intrusives37, 6	88
schistose 0 19	70
	26
Keweenawan series. table, to face	
1	26

Bureau of Mines

.

Na	
NO.	- 4

Laurantian	PAGE
Laurentian pebbies	9
Madon one	57
Madoc area	3, 67
photos	1, 68
Paleozoic	13
table, to face	
Temiskaming series.	120
table, to face	
Congiomerate point, Beimont iake	126
Connoliy taic mine	06
Contact bay	113
Schist	97
Contact Process company	35
Cooke, H.C.	101
Geology of Western Quebec	133
Cook mispickei property	105
Copper pyrites.	100
Eldorado	109
In diabase	94
Mining	108
With pyrite	101
Copper smelter	109
Cordova.	
Goid mine18, 104, 106, 110,	119
Iron mine.	
gabbro-diabase	31
Corkili, E. T.	
Eldorado copper mine	109
Iron pyrites mines	97
Sophia mine	111
Corllss engine	111
Correlation, pre-Cambrian123-	138
Table, to face	126
Corundum	89
Coste, Eugene	59
Couchiching Lake	119
Couchiching Series, age of 1	
	27
	37
	.27
	23
	.34 27
	08
Cross-section.	va
Tilesent- Assess to to	AF
Crow lake.	45
Lithographic stone 1	20
Magnetite deposits	40 07
Road material 1	10
	49
Crow River point	28
Crush-breccia	87
Crystalline limestone.	
See limestone.	
Cuesta.	
Black River formation 1	15
Cushing, H. P.	15
Cyanite	32 -
Dawson, G. M.	
Literature on pre-Cambrian, sum-	
mary by	7
Dana	
System of Mineralogy 9	1
Decorative material.	
Marble 12	0

-

		PAGE
	Deer Bay,	
	Congiomerate . Crystalline limestone	28
	Deer Creek	70
	Deer Lake,	
	Water power Deer River	110
	De Kalb, Courtenay	21 111
	Deloro.	
	Arsenic from	105
Į	Character of ore bodies at 105, Goid mine	110
ļ	Granite at	116
l	MISDICKEI at . 105	114
ł	Pioneer producer of white arsenic. Relation of ore to Moira granite.	110
I	White arsenic, production of	105
l	Delyea farm	97
Ī.	Denudation.	
	Pre-Hastings Department of Mines, Ottawa.	12
	Work on magnetite deposits	107
	Diabase.	
	Abitibi Beimont iake	132
		13 87
	Cobait	181
	Cordova	110
	Dikes	
	ROLD MELETIAL	48
	Sudbury 1	134
	Sutton Mill lakes	138
	Thunder bay Use of, for road material117-1	35
	Diamond gold mine	12
	Dike.	
	Acld	
	Basic	87 94
	Basic	94
	reisite	08
	Granite	
	Laurentian granite	37 51
	Тгар	94
	Dili township 1	34
	Dolomite. see also ilmestones. Grenville.	
		13
	analyses	12
	Beimont lake area	25
		36 74
	Palmerston area . 7	77
	Queensporo area	3
	Dominion iron mine	8
	Smaltite and cobalt bloom 10 Doré series	
	See also Correlation table to face 19	
	Dowling, D. B	
	Duai sub-division of pre-Cambrian 12	5
	Eldorado	
	Gold	
	Copper mine	
	Talc mill 10	5

ſ

	-
Willmandant structures of the	PAOI
Ellipsoidai structure11, 90, 131	, 136
Ellis quarry	. 43
Lille PL W.	6 44
Elsevir township	. 25
ACCINOILLE GEDOGILE	117
Congiomerate	. 54
Crossdection	. 01
Faleita	. 45
Feisite	. 54
Laurentian	. 44
Paleozoic ou 'iers	. 10
Trap	119
English river	138
Eosoon Canadense	2 9
Beimont iake	22
bouider	0 05
Debbier 00 00 0	3, 35
pebbles	0, 35
photo. of	22
Madoc	, 113
Epidote	2, 83
Epsomite	. 99
Erosion.	
Pre-Hastings	12
Erythrite	108
	TAR
Wahns tommake	
Fabre township	133
Fahiband	102
Faribault, E. R.	134
Faraday township	105
Fauits.	
In Paleozoic	13
Feldspar.	10
Industry	
Theldenen neuroleum	, 89
Feldspar-porphyry.	
Pebble in congiomerate	48
Felsite	
Analysis	46
Breccia	93
Dikes, Laurentian	46
Inclusion of rocks in62, 65, 67	40
Pabbion in conglements	, 70
Pehbies in congiomerate	
Photomicrograph of	93
Post-Hastings	48
queensnoro	. 93
Schist	93
Ferrier, W. F.	108
F190	18
Flinton village	19
Gneissic syenite	
Granita dikas	46
Granite dikes	48
Granite gneiss	12
Green schist	41
Laurentian	46
Fluor spar. See fluorite.	
Fluorite.	
	107
	105
We wanted a state of the state	105
Forestry	18
101CUR, 12, 12,	
Eldorado copperine	108
Iron pyrites	100
Frontenac county	49
Fundamentai gneiss	14
Actinolite-Cloyne	
Jabbro.	45
Gilmour	87
Jahbro-diahase.	
Belmont lake	31
Belmont lake	31 06

Cald mine to	PAOR
Goid mine in	110
Laurentian contact	87
Gananoque.	89
Taic	115
Garnet-epidote rock	
Garnet schist	101
Ece also Almandite.	TAT
Gas tips, use of soapstone in manu-	
facture of	113
Geodetic survey	14
Geological Survey of Canada11.	106.
107 108	110
Georgian bay	119
Gillespie, G. H	115
Glimour area	3-88
Congiomerate at	88
analysis of matrix of	87
origin of	83
regarding	
Elevation	83 14
Garnet-epidote rock	85
Gheiss, grey	99
Grenville series 95	. 86
analyses of ilmestones	86
analyses of rusty schist	85
relation to Keewatin and Hastings	88
Hastings series	87
relation to Keewatin and Gren-	
ville	88
Keewatin series at	84
analysis of voicanic fragmentai	~ .
materialanalyses of green schists	84
composition of	84 84
voicanic fragmentai materiai in	84
Map, to face	83
Post-Hastings intrusives	87
Giaciation	16
Uneiss,	
Actinoiite village	46
Daid mountaing	57
rungamental g 7 e	45
Grey, Queensboro	91
	51
Coraova mine	110
Magazza at in toda	110
	59
Mines	12
	10
Sopula (Diamond)	11
Jolden Fleece mine	10
COnglomerate	55
Foldinwalt, J. W.	177
USULA	.09
Geology of	32
Frand Trunk railway67, 69, 70, 1	19
Antimolitie	
	19
Baid mountains 1	25
Blotite	12 54
Deloro 1	19
	# Ø

(0

Bureau of Mines

Dikes	
Gneise :	PAGE
Cinaiaa I	27 87
CINCIPE	
Antinolite Glamma	
Actinoiite-Cioyne	. 45
perotes	4.0
Kaiadar township	1 34
Maginam labo	- 47
Masinaw lake	. 58
Anterentian 2 4	0 00
Lorrain	
Moire	, 120
- Conce In Consionerate 48 5	9 K.A
55, 56, 57, 74, 78, 79, 80	
Pegmatite,	138
· Character,	
Actinoiite village	51
dikes ,	
Quarry alto	0, 01
Quarry site	119
Crispilite	1
44 FUELY SChief	
Grasseill Chemical Commune	
Grasseili Chemicai Company	100
CHEWYCI DILB	86
Green island	1 20
Greenstone,	
Keewatin.	
Actinoiite village	38
GUUDULA	
Theseaton	134
Thessaion	130
Gienathe Berles.	
Actinolite-Cloyne area40, 41, 42	
Basement of 2 0 11, 42	43
Basement of	39,
Bolmant tale 50, 51, 90,	127
Beimont lake19, 20, 21, 22, 23,	94
	44,
Character of	26
Classification	99
23, 24, 25, 40, 41, 43 44 45 92 05	66,
23, 24, 25, 40, 41, 43, 44, 45, 83, 85, Gimour area	86
Channes and a second se	86
TI 11, 30, 40, 41,	44
Hazzard's Corners	101
	74
lilletrations on on an	17
lilustrations 22, 23, 25, 27, 45, 74,	124
Iron formation 3 4 9 11 19 74,	124
Iron formation 3 4 0 11 10 74,	124
Iron formation 3 4 0 11 10 74,	124
Iron formation 3, 4, 9, 11, 19, 25, 41, 43, 44, 45, 50, 84, 88, 131, 134, Jaspilyte	124 40, 135
Iron formation 3, 4, 9, 11, 19, 25, 41, 43, 44, 45, 50, 84, 88, 131, 134, Jaspilyte	124 40, 135
Iron formation3, 4., 9, 11, 19, 25, 41, 43, 44, 45, 50, 84, 88, 131, 134, Jaspilyte	124 40, 135 102 134
Iron formation3, 4., 9, 11, 19, 25, 41, 43, 44, 45, 50, 84, 88, 131, 134, Jaspilyte	124 40, 135 102 134
Iron formation 3, 4, 9, 11, 19, 25, 41, 43, 44, 45, 50, 84, 88, 131, 134, Jaspliyte	124 40, 135 102 134
Iron formation 2, 23, 20, 27, 45, 74, Iron formation 3, 4, 9, 11, 19, 25, 41, 43, 44, 45, 50, 84, 88, 131, 134, Jaspliyte	124 40, 135 102 134 80 40,
Iron formation	124 40, 135 102 134 80 40,
Iron formation 2, 23, 20, 27, 45, 74, Iron formation 3, 4, 9, 11, 19, 25, 41, 43, 44, 45, 50, 84, 88, 131, 134, Jaspliyte	124 40, 135 102 134 80 40, 50
Iron formation 2, 23, 20, 27, 45, 74, Iron formation 3, 4, 9, 11, 19, 25, 41, 43, 44, 45, 50, 84, 88, 131, 134, Jaspliyte	124 40, 135 102 134 80 40, 50
Iron formation3, 4., 9, 11, 19, 25, 41, 43, 44, 45, 50, 84, 88, 131, 134, 134, 134, 134, 134, 134, 134	124 40, 135 102 134 80 40, 50 93
Iron formation3, 4., 9, 11, 19, 25, 41, 43, 44, 45, 50, 84, 88, 131, 134, 134, 134, 134, 134, 134, 134	124 40, 135 102 134 80 40, 50 93
Iron formation3, 4., 9, 11, 19, 25, 41, 43, 44, 45, 50, 84, 88, 131, 134, Jaspilyte	124 40, 135 102 134 80 40, 50 93 12, 52,
Iron formation3, 4., 9, 11, 19, 25, 41, 43, 44, 45, 50, 84, 88, 131, 134, Jaspilyte	124 40, 135 102 134 80 40, 50 93 12, 52,
Iron formation3, 4., 9, 11, 19, 25, 41, 43, 44, 45, 50, 84, 88, 131, 134, Jaspilyte	124 40, 135 102 134 80 40, 50 93 12, 52,
Iron formation3, 4., 9, 11, 19, 25, 41, 43, 44, 45, 50, 84, 88, 131, 134, Jaspilyte	124 40, 135 102 134 80 40, 50 93 12, 52,
Iron formation	124 40, 135 102 134 80 40, 50 93 12, 52,
Iron formation3, 4., 9, 11, 19, 25, 41, 43, 44, 45, 50, 84, 88, 131, 134, 134, 134, 134, 134, 134, 134	124 40, 135 102 134 80 40, 50 93 12, 52,
Iron formation3, 4., 9, 11, 19, 25, 41, 43, 44, 45, 50, 84, 88, 131, 134, 134, 134, 134, 134, 134, 134	124 40, 135 102 134 80 40, 50 93 12, 52, 85, 12, 85,
Iron formation3, 4., 9, 11, 19, 25, 41, 43, 44, 45, 50, 84, 88, 131, 134, Jaspilyte	124 40, 135 102 134 80 40, 50 93 12, 52,
Iron formation3, 4., 9, 11, 19, 25, 41, 43, 44, 45, 50, 84, 88, 131, 134, Jaspilyte	124 40, 135 102 134 80 40, 50 93 12, 52, 35, 12, 35, 2, 3
Iron formation3, 4., 9, 11, 19, 25, 41, 43, 44, 45, 50, 84, 88, 131, 134, Jaspilyte3, 11, 84, Kipawa river Limestone, see Limestones. Palmerston or Ompah area77, Quartzite3, 4, 11, 24, 35, 39, 41, 44, 45, Queensboro area90, 91, 92, Relation to Hastings series3, 4, 9, 19, 29, 35, 36, 39, 40, 45, 53, 72, 74, 75, 78, 83, 88, Keewatin9, 11, 34, 39, 45,, 51, 88, 90, Laurentian3, 4, 11, 140, 51, 80 Sediments Sudbury	124 40, 135 102 134 80 40, 50 93 12, 52, 35, 12, 35, 2, 3
Iron formation3, 4., 9, 11, 19, 25, 41, 43, 44, 45, 50, 84, 88, 131, 134, 13apliyte	124 40, 135 102 134 80 40, 550 93 12, 52, 85, 12, 34 11
Iron formation3, 4., 9, 11, 19, 25, 41, 43, 44, 45, 50, 84, 88, 131, 134, 13apliyte	124 40, 135 102 134 80 40, 550 93 12, 52, 85, 12, 34 11
Iron formation	124 40, 135 102 134 80 40, 550 93 12, 52, 85, 12, 34 11
Iron formation	124 40, 135 102 134 80 40, 50 93 12, 52, 12, 15, 12, 34 11 5,
Iron formation3, 4., 9, 11, 19, 25, 41, 43, 44, 45, 50, 84, 88, 131, 134, Jaspilyte	124 40, 135 102 134 80 40, 50 93 12, 52, 12, 35, 12, 34 11 5, 00
Iron formation3, 4., 9, 11, 19, 25, 41, 43, 44, 45, 50, 84, 88, 131, 134, Jaspilyte	124 40, 135 102 134 80 40, 550 93 12, 52, 85, 12, 34 11 5, 00 44
Iron formation3, 4., 9, 11, 19, 25, 41, 43, 44, 45, 50, 84, 88, 131, 134, Jaspliyte	124 40, 135 102 134 80 40, 50 93 12, 52, 12, 35, 12, 34 11 5, 00
Iron formation3, 4., 9, 11, 19, 25, 41, 43, 44, 45, 50, 84, 88, 131, 134, Jaspliyte	124 40, 135 102 134 80 40, 50 93 12, 52, 35, 2, 34 11 5, 00 14 8
Iron formation3, 4., 9, 11, 19, 25, 41, 43, 44, 45, 50, 84, 88, 131, 134, Jaspliyte	124 40, 135 102 134 80 40, 550 93 12, 52, 85, 12, 34 11 5, 00 44
Iron formation3, 4., 9, 11, 19, 25, 41, 43, 44, 45, 50, 84, 88, 131, 134, 13apliyte3, 11, 84, Kipawa river3, 11, 124, 35, 39, 12, 12, 12, 12, 12, 12, 12, 12, 12, 12	124 40, 135 102 134 80 40, 50 93 12, 52, 35, 2, 34 11 5, 00 14 8
Iron formation	124 40, 135 102 134 80 40, 50 93 12, 52, 35, 2, 34 11 5, 00 14 8
Iron formation3, 4., 9, 11, 19, 25, 41, 43, 44, 45, 50, 84, 88, 131, 134, 13apliyte3, 11, 84, Kipawa river3, 11, 124, 35, 39, 12, 12, 12, 12, 12, 12, 12, 12, 12, 12	124 40, 135 102 134 80 40, 50 93 12, 52, 35, 2, 34 11 5, 00 14 8

(PAG
Grimstnorpe to	VDahin .
Haileybury	13
Hallburton	
Manfourton area	
i sestowe.	
Banded chert	
Iron formatio	
Dunty ashiet	n 4
Harvie, R.	107
Hastings.	134
Company	
County	
Group	1, 39, 138
Hastings series.	
Actinolity Glas	
Beimonite-Cloy	ne area
neimont Lake	area
Character of	26-31 3, 7, 12, 26, 28, 30, 81, 48, 4, 55, 56, 74, 75, 78, 79 87
52.5	4 55 58 74 80, 30, 81, 48,
Definition of t	1, 30, 30, 14, 70, 78, 79 87
Congiomorate	F, 50, 50, 74, 75, 78, 79 87 Frm
Congiomerate .	3 12, 19, 26, 28, 48, 52
54, 55,	56, 57, 74, 75, 78, 79, 87
chert pebbier	in
eozoon nebhia	a in
foisite nebble	* 111
retaite people	s in
granite pebbl	es in 12, 48, 52, 54, 56.
granite-gneise	pebbies in 46, 56
STeenstone ne	bbies in
from formette	bbles in 28, 48, 56, 57
HOD LOTHALIA	n Debbies in 99 95 40
	52, 54, 55, 56, 57, 74 bbles in. 28, 29, 35, 36,
limestone pel	bles in, 28 29 35 28
	97 40 50 50
analysis of	37, 48, 52, 53
analysis of	28
Anarratic heb	
quartz-porphy	y pebbies in. 28, 36, 45
52, 55, 1	57, 74, 75, 78, 79, 87, 08
Glimour area	.4, 19, 26, 28, 30, 74, 87
Cinotana alas	111111111111111111111111111111111111111
Greywacke	.4, 19, 26, 28, 30, 74, 87
lilustrations	23, 27, 29, 30, 35, 49, 53, 74, 75, 78, 79, 81
	74 75 70 70 01
Limestone	74, 75, 78, 79, 81
Paimonston	
F11488	
Relations to Gree	aville3, 9, 11, 12, 19,
95	26 50 50 51, 12, 19,
	36, 52, 53, 54, 55, 57,
75	78, 79, 88 vatin3, 9, 11, 12, 19,
Keer	Vatin 3 0 11 10 1A
	00. 0Z. 55 57 VV
Laur	entian3, 11, 12, 52,
54	55, 56, 78, 79
Temi	00, 00, 10, 19
1 0111	skaming 4, 19, 40,
120	b. 127
Bee	also Correlation
Schistose characte	
48 59 59 5	table, to face 126 er of12, 26, 29, 40, 4 55 56 57 78 78 87
Siste	1, 00, 00, 57, 78, 79, 87
Thisler	4, 55, 56, 57, 78, 79, 87 19, 26, 27, 28, 30, 56
a menteda VI	
ALGYCIUCK,	
Limestone	
Trap overry	····· 34
a composition of a contract of	

No.

Hawkins bay	PAG
THE PARTY OF THE P	76
Hastings conglomerate6 photos. of	2. 74. 7
photos, of	. 74. 71
Uncontormity Derween Liest	-
Hemetite	.16, 100
Henderson tale ante	107, 109
Healy Fails	113-1
Photos, of	14, 11
Ontario	
Sextland Hopkins, P. E.	••• 6 •
Iron pyrites deposits	89.104
Hornblende # hist	90
Huckleberry h .!s	70. 110
Hungerford	138
Huckleberry h .!s. Hudson bay Hungerford township	57. 59
Hunt T Stenny	1. 44
Hunt, T. Sterry	.7. 133
Huronian granite	105
Huronian system1, 6, 123, 11	. 129
withdie	100
Upper 1	10 100
Use of term by Logan and Murre	V.
10	17 100
Hydrofluoric acid	. 105
Hydrofluos licle acid	. 105
	. 17
Hypsography	. 17
Ice movement, direction of, at	
Ulleensboro	
International committee	3. 1 ²⁴
Views of, regarding Conditionin	6. T
series International Geological Compless.	137
International Geological Countess.	. 72
Algoman 129, 131, 134, 135, 130	8, 138
MUILA JEE MOILS STANICA	
Post-Hastings13, 31, 32, 33, 48, 5 See also Laurentian.	50, 87
fron Formation.	
Actinollte-Cloyne area41, 4	0 40
Deimont Lake area	0, 55
III GICHVIIIA SATIAN	V, 25
SEC GIAO GRADVIIIA BORIAN	
ron Industry	100
TOTA OLE DEBORIES 1A	6 4 / 1
Beimont lake	
36). 25
Belmont lake	0, 25
Nipigon .	0, 25
Nipigon	0, 25
Nipigon . See also Grenville series. Fon pyrites.	0, 25 184 185
Nipigon . See also Grenville series. Fon pyrites.	0, 25 184 185
Nipigon . See also Grenville series. Fon pyrites. Blakely mine	0, 25 134 135
Nipigon . See also Grenville series. fon pyrites	0, 25 134 135 100 -100

	Induces	PAGR
	Industry	104
	Paimer property Prospecting for	101
	Prospecting for	109
	Quality of	103
	Queenshang and	98
- 1	Queensboro area	-104
1	secondsry	102
- [silicious .	95
- 1	statistics	104
1	Incurate Jahr	
	lroquois lake	16
1		
	James, Joseph	117
		105
	Jamesonite.	100
ł	A month for such	
	Argentiferous	101
	JASDI(VIC.	
Ł	Belmont Lake area	98
I.	In Grenville series 1 11 94	100
I.	Pobbles in constance	103
L	reportes in conglomer	28
1	are also Grenville series	
1	Jenrey prospect	108
	Johnston, W. A	17
	Kaladar.	
1		
	Station	117
	I OWNEDID.	
1.	actinolite deposits	
	Golden Fleece mine	117
	granite	112
Ł	granite	46
	srauite-gneing	47
	trastings conglomerate	45
	syenite	45
	Kama	
	Kame	16
	ACCREEK LAKE	33
	reewalin series.	
	ctinolite-Cloyne area	4.4
	iomont of Granatilla	41
	ement of Grenville3, 9, 11, 34,	35,
	45, 50, mont lake area	88
	mont lake area	20
	Character of 3, 11, 19, 20, 40, 41, 8	13.
	84 90 1	6 7
	Cobalt	21
	Glimour area	31
	Giimour area	
		89
	Green schist4, 11, 19, 20, 40, 4	1.
	45 99 (24
	Iron formation, see Granville series.	
	Lavan 2 4 11 10 40 41 00	
	Lavas	51
	Dutario	18
	Northern Ontario	0.
	191 19	5
	Wilcensboro area	0
	Relation to Grenville 3, 9, 11, 34, 35, 4	
	FA FI A	0
	50, 51, 8	8
	Hastings3, 4, 12, 31	5,
	52-57, 8	8
	See also Correlation table to face to	-
	Suddury 10	
	Thunder bay	-
H	Thunder bay	5
-		1
_	Gnessoid granite	-
K	ennefic property	
	STRANGININ INKP	
K	eweenawan	
	Cobalt	
	Thunger bay)
	Use of term 135	

Bureau of Mines

Killarney.	PAGE
Granite	129
Map	128
King bay	24
Aingston	119
Allgston and Pembroke Railway	77
Kipawa river.	
Crystalline limestone	134
Kirkegaard, Peter	110
Kirkiand lake geology Kyanite, see Cyanite.	132
Labor costs	
Labor costs Labradorian series	106
Labradorite rocks	7
Lacloche Mts.	6
Map	128
Temiskamlan rocks	120
Lake.	140
Abram, geology of	136
Algonquin	17
Couchiching	119
Huron, geology	127
map	128
Iroquois	16
Niplgon, geology of	135
Ontario	1
Pakowagaming, see Pakowkami.	
Pakowkami	128
St. John	119
Savant	136
Temagaml	138
Temlskaming	131 125
Wanapitei	134
Winnipeg	138
L'Amable station	105
Lamprophyre dikes	4
Cobalt	131
Gowganda	132
See also Correlation table, to face	126
Sudbury	134
Thunder bay	135
Larder lake, geology Laurentian.	132
Anti- alte on	
area	46,
Clauder I are an	117
	130 127
(Im also	51
Lake Huron	129
Manltoba, eastern	138
Uriginal area	. 8
Palmerston or Ompah area77, 78.	80
Quebec, western	133
See Correlation table, to face	126
Southeastern Untario	
Syenite	46
System	
Temagami	131
	, 8 129
Weathered surface of	129
Lava.	.00
Keewatin	3
ellipsoidal	51
Illustration	42
pillow	50
submarine	50

	-
Post-Hastings.	PAG
Belmont lake area	3. 37
Lavant station	4, 77
Lawson, A. C. Algoman granite	
COUCDICDING Series 197	197
Steep Rock lake geology	194
Leith, C. K., 123, 130, 135, 197	122
Les Grandes Sables	128
Leucoxene Limestones.	33
Paleozoic,	
Actinollte-Cloyne area	0. 57
Belmont lake area 19. 33 3.	4 37
analysis	34
Hazzard's Corners	62 6 2
Marmora	120
GAAGIY OCD	120
Queensboro	D, 94
Pre-Cambrian.	
Actinollte-Cioyne area40, 41	42
45 50	6 59
analyses	. 43
peoples in conglomerate, 48, 55	2. 53
Belmont Lake area 19, 20, 21, 22 24, 25, 26, 27, 31, 34, 35, 36	, 23,
analyses	1, 37
analyses	. 29.
35, 36 blue19, 20, 21, 43, 62, 63, 70	, 37
blue 19, 20, 21, 43, 62, 63, 70), 71
73, 74, 90, 93, analyses 21, 43, 63, 74	101
Durity of	63
stratlgraphic position of	. 19,
20, 34	, 92
Hazzard's Corners area.	
analyses	, 74
pebbles in conglomerate74 Madoc area60, 61, 62, 63, 71	75
analyses	112
peobles in agglomerate and	
limestone "conglomerate"	.59,
60, 61, 65, 67, 68 magnesian or dolomitic 3 19	, 71
23, 24, 31, 34, 40, 41, 43, 62,	83
magnesian or dolomltlc3, 19, 23, 24, 31, 34, 40, 41, 43, 62, 86, 90, 92, 93, 113	00,
analyses of 23, 31, 43, 63, 73	, 86
93. stratigraphic position of19,	113
beratigraphic position 0119,	34, 92
Palmerston or Ompah arca.	
analyses	, 81
pebbles in conglomerate78 Queensboro area90, 92	, 79
analyses	, 93 93
Sudbury	³³ 134
Steep Rock lake.	
fossiliferous limestone at	136
Use in Roman stone Western Quebec	121 134
Literature, geological.	134
On S.E. Ontario	5
Lithographic stone	120
Little Current	128

	AGE
Loganian group	197
Section Stoup	191
See also Correlation table to face	126
Logan, Sir W. E	129
Painting of, to face Logan silis	5
Logan silis	138
Longwell, A.	100
Loon lake.	100
Near Port Arthur	
Near Fort Arthur	
Southeastern Ontario	40
	132
Lower Huronian4, 123, 130, 133.	136
Lunge	18
Lyell, Sir Charles	
Mandonaldia atti-	
Macdonald's siding	84
Macfariane, Thos	59
Mackenzle, G. C.	107
Madawaska lake	81
Madoc.	
Andesite, see Andesite.	
Area	-
men to face	
map, to face	59
Basic dikes	70
Blast furnace at 1	08
Eozoon	62
Felsite	70
Fluorite near 1	05
	.09
Plate quarty	63
Slate quarry	69
Talc mine near113-1	16
Town	59
	12
Magnetite.	
D-1	06
Deposite 00 00 100 1	06
	07
Manigotagan river 1	38
Manitoba, southeastern.	
D	38
	26
A	
Manitoulin Id 1	28
Maps.	
List of	v.
Distribution of pro-Combridge and	۷.
Index map of localities named in	22
aammaladi	
	26
Coolorical man f	28
Geological map of area near Cobalt 1	30
Map of Sudbury-Cobalt-Porcupine	
area 1	33
Marble 1 (89
Bancroft	
Industry	
Quarries	
Mari	
Marmora.	
Diant & and I	
Gold Blast furnace at 10	
Gold 11	
Iron smelting 10	07
Lithographic stone	20
Mispickel 11	0
Township 1	0
Maskinonge	8
Massey station	
Matagami lake. Quebec 12	

No. 1	PAGE
See also Correlation table to f	ace 126
Mazinaw lake	, 58, 80
McInnes, William	138
McMillan, J. G McNelll, W. K.	132
Analyses by	
Medina Gold Mining Company	, 91, 93
Melanterite	109
Mica	101
Mica-schiat 59	70 110
Mica-schist	10, 110
Micropegmatite	124
Middle Huronian	123
Mine.	
Blairton	33. 106
Connoily	113
Cordova	33, 110
Dominion	107
Eldorado	107
Gold	110-112
Golden Fleece	.49. 55
Iron	33, 106
Iron pyrites	41
Ore chimney	55
Sexsmith	107
Seymour	59, 107
Talc	107
Wallbridge	107
Minerals, list of	1 20
Minnitakie lake	138
Mispickel,	
Arsenic from	105
Deloro mine	110
Mines	105
Mississagi river 10	07 100
Mississagui, see Mississagi. Mississippi river	
Mississippi river	80, 81
Mistassini area	4, 138
Moira.	
Granite4, 13, 50, 57, 10	08, 125
Lake	46, 50
Monadnock	12, 46
Moore, E. S.	15
Lake Nipigon	135
Lake Savant	136
Wanipigow series	138
Moose Mt.	134
Mount Maria	14
Murray, Alexander 5, 7, 9, 28, 12	7. 129
Photo of	. 5
Nastapoka series	. 138
Newroungland.	
Geological survey	. 5
New Liskeard	121
Niagara Iormation	120
Nichols Chemical Company	100
Nickel	. 99
Nickel eruptive, Sudbury13 Nipigon lake area.	4, 135
Geology of	107
Nipissing diabase. 4, 130, 131, 132, 13	. 135
Norian series	7 10
Norite, Sudbury	12
Northbrook.	
Congiomerate	54 55
Gneiss	. 55

147

1.

	PAGE
Granite peoples	87
Northern Ontario. Keewatin	• •
Keewatin	. 20
NOTIN FIVER .	1 0.0
Northumberland county	1 1
Northwest Highlands	. 15
Northwest Highlands. Scotland	
Notionan ala a	. 12
Nottaway river	. 133
O'Brlen, M. J.	. 101
U Donnell's bridge	46
UISEAU FIVEP	138
Ulivine diabase.	
Cobalt	191
Sudbury	101
Ompah area.	134
See Palmerston.	
Ontarlo.	
Uncario,	
Lake	1
elevation	15
Map of Province	126
Northern	3 4
ROCK CO	119
photo of plant	119
Ontarlan group Ontarle group	197
Ontaric groun	197
Onbicalalto	121
Ophicalcite	89
Orchards	18
Ordovlclan system.	
Southeastern Ontarlo.	
See Paleozoic and Black River.	
Ures.	
Gold	119
Iron	112
List of	-109
Ore chimney mine	
Orlilla	55 17
Ormaby Tupotlan	
Ormsby Junction	85
	8
Valley	5
Outllers.	
Paleozolc	16
Paints, use of talc in manufacture of	112
Pakowagaming lake.	119
Sce Pakowkaml.	
Pakowkaml lake	
Palanzolo avatom	
Actinolite-Cloyne area 39, 40,	~ -
Reimonite-Cloyne area	57
Belmont Lake area19, 33, 34,	37
Hazzard's Corners area	73
Hazzard's Corners area	73
Madoc area	62
map, to face	59
Outliers	15
Queensboro area	94
Sec also limestone.	34
OT Ontente to the second	
Tonography	120
Topography	15
Palmer, H.	101
Palmer Iron pyrites deposits93, 101,	102
almerston or Ompah area	-82
Analyses of limestone at	77
Elongated pebbles in Hastings con-	
glomerate	78
Granite at	81
Grenville series at	77
	6.6

G	PAGE
Grey gnelss at	80
Hastings series	79 78
Map, to face	77
Map, to face Pegmatite at Thickness of Hastings conglomers	21
Anichitess of Hastings conglomers	78
Paper, use of taic in manufacture of.	113
Parls exhibition	6
Patricia, district of	121 138
Pebbles, sec Hastings series.	100
Pegmatlte. Granlte	
Post-Hastings	50 81
Peneplain	58
Peterborough. County1,	
Town	14
Physlography	16
Plg lron106, 107, Pillow lava.	108
Cobalt	131
S.E. Ontarlo4, 11, 40, 45, 50,	90,
131,	
Sce ellipsoidal structure. Sudbury	134
Pine	18
Plttsburg	106
Pleistocene	90 94
rievna	105
Pontlac county, Quebec	134
Porcupine.	18
Geology of 1	32
Man	41
Porphyry.	33
Sce quartz-porphyry.	
	19
Post-Hastings intrusives4. 13. 31-33.	.35 48.
50, 83, 87, 90, 93,	94
Dotadam and later	25
Pre-Animikie granite	8 25
Pre-Cambrian.	
Correlation	
Pre-Laurentian rocks 1	26 27
Pre-Laurentlan sediments	
Proterozolc	25
Pyrite.	
Sec iron pyrites.	
Pyritohedrons of pyrite 1 Pyroxene.	02
In eozoon	2
The second	99
	92
Quartz, gold 1	10
Quartz-feldspar gnelss	31
Actinolite-Cloyne area39, 40, 41, 4	4.
45, 48, 50, 5	2
	14

No. 4

148

A AN

	OE	
Belmont lake area19, 26, 28,	35	
Pebbles in Hastings conglomerate	00,	
	56 90	
Queensboro area	20	
Quarts-porphyry. Dikes46,	57	
Kaladar township	46	
Dabbles in Hestings conglomerate	28,	
36, 45, 52, 55, 57, 74, 75, 78, 79, 87	, 88	
Mlchipicoten	135	
Quebec province.		
Man	126	
Pre-Cambrian rocks1, 123, 133,	134	
Queensboro area. Gold	111	
Iron pyrites	-105	
Rusty schist	44	
Map. to face	89	
Rocks of	0-94	
Queenshoro village, pyrite mines		
near	-104	
	191	
Raliways67, 69, 70, 77, 105, 106, 119, Bay of Quinte rallway	121	
Canadian Pacific railway	-	
Central Ontario railway 105,	106	
Grand Trunk rallway67, 69, 70,	119	
Kingston and Pembroke railway	- 77	
Rainy lake, geology of Rama township	137 119	
Ramsay lake series	134	
See also Correlation table, to face.	126	
Rat Root hav	137	
Rebstock property	105	
Relationshing		
Rocks of Actinolite-Cloyne area	20-21	
" Beimont lake area19,	34-37	
" Gilmour area	10 0 0	
" Hazzard's Corners area. 7	3, 75	
" Madoc area	09-62 9 70	
" Palmerston area77, 7 " Queensboro area	90-94	
Rhyolite	5, 70	1
Analysis of	, 64	ł
Mador Iron deposits in	. 108	1
Rice bay Rice lake	107	,
Bichardson gold mine	. 108)
Road material	. 117	•
Roddy bay.		
Schist	. 35)
Rogers, W. R.	. :	2
Acknowledgments to Beimont lake map	. 1	3
Tonography of S.E. Untario	14-1	7
Roman stone	· 12	L
Round lake 15, 1	18, 3	i
Rusty schist. Actinolite-Cloyne area41, 4	14. 5	(
Actinolite-Cloyne area	. 8	
Belmont iake area	. Z	
Glimour area	. 4	
Graphite in	. 9	
Harlowe	. 9	l

	PAC	
In Grenville series		8
Iron nyrites deposits in	• •	14 92
Photomlcrograph of		91
Queensboro	1	02
Relation to pyrite deposits99	· ·	
St. Charles iron mine107	. 1	08
	. 1	19
	. 1	27
St. Mary's river St. Maurice		8
Communication of the second se	•	37
Gond	70,	94
Candstone		
Gault Ste Marie		28
Savant lake area	• •	36
Saw-mill bay.		21
Basait	91	32
Lava	<u>.</u> ,	21
Limestone	•	
Schist. Chlorite	19.	90
Felsite		93
Competitorolla	•	90
Change	•	34
Uornhlanda	13,	90
Durnitone	• •	92
Ducty Oneensboro	• •	92
Sericite	••	46
Contiand		36
Northwest Highlands	14,	36
Pre-Cambrian	••	
Section. Eizevir township		45
Sediments, see Hastings and Gre	n-	
Sediments, see mastings and or		
ville series. Seine series.		
Dainy jake	• •	137
Steep Rock lake	••	137
Galwaga		~~
Iron avrites deposits	••	99 46
Complete cohist	• •	117
Germontino	£U,	108
Sexsmith mine	J i ,	100
Seymour. 59 10	07.	108
Seymour. Mine		99
Power company Township		16
Selwyn, A. R. C.		5, 7
Ohala		92
Chohahahahahalag, see Killarney.		
Sheal lake1	36,	137
attente faiend		
Conglomerate		29
Limestone pebbles		29
Photo of	•••	27
Silis, Logan.		135
Thunder bay	• • •	37
Silver Island Silver, L. P		135
Skootamatta river.	•••	
Actinolite	45.	117
O'Donneli's bridge		46
Slate see also Hastings series.		
Madoc	• • •	60
analyses of		69
Quarry	• • •	69
Smaitite	•••	108

149

æ

	PAGE
Smelter.	
Copper	109
Eldorado	109
Madoc	07, 108
Smyth. H. L.	197
E TON FORD	84
Soapstone	113
Scdalite	1, 89
Solenhofen.	
Llthographic stone1 Spanish,	19, 120
River	129
Station	199
Sophia gold mine	20 111
Squaw point	.21, 24
Statistics.	
Actinolite Iron ore	117
Iron pyrites	. 106-7
Talc	115
Steep Rock lake, geology	136
Stewart, R. B., report by	132
Stone.	
Building	9, 120
Stony creek	119
Striæ,	
Giaciai, Queensboro	. 94
Submarine lava	50. 90
SUGDUPY	
Geology	3, 134
DUUDULY SCIES	
Sudhury Cohalt Dorouning man	7, 134
Suuuurv-Consit-Porcunine men	199
Suiphide station	. 133
Suiphide station	. 133
Suiphide station	. 133
Suiphide station	. 133 . 12 . 89 . 3
Subury-Cobait-Porcupine map Suiphuric acid. Use of pyrite in Superlor, iake Sutton Mili lakes. Geology of	. 133 . 12 . 89 . 3
Subury-Cobait-Forcupine map Suipluric acid. Use of pyrite in Superior, iake Sutton Mili lakes. Geology of Map Syenite.	. 133 . 12 . 89 . 3 . 138 . 126
Subury-Cobait-Forcupine map Suipluric acid. Use of pyrite in Superior, iake Sutton Mili lakes. Geology of Map Syenite. Filnton	. 133 . 12 . 89 . 3 . 138 . 126
Subury-Cobait-Porcupine map Suipluric acid. Use of pyrite in Superior, iake Sutton Mili lakes. Geology of Map Syenite. Filinton Gnelssic	. 133 . 12 . 89 . 3 . 138 . 126 . 46
Subury-Cobait-Forcupine map Sulphuric acid. Use of pyrite in Superior, iake Sutton Mili lakes. Geology of Map Syenite. Filnton Gnelssic Kaladar township	. 133 . 12 . 89 . 3 . 138 . 126 . 46 . 46 . 46
Subury-Cobatt-Forcupine map Suiphuric acid. Use of pyrite in Superior, iake Sutton Mili lakes. Geology of Map Syenite. Filnton Gnelssic Kaladar township Laurentian	. 133 . 12 . 89 . 3 . 138 . 126 . 46 . 46 . 46
Subury-Cobait-Forcupine map Suipluric acid. Use of pyrite in Superior, iake Sutton Mili lakes. Geology of Map Syenite. Filnton Gnelssic Kaladar township Laurentian Swastika.	. 133 . 12 . 89 . 3 . 138 . 126 . 46 . 46 . 46 . 47 . 46
Subury-Cobait-Forcupine map Suipluric acid. Use of pyrite in Superior, iake Sutton Mili lakes. Geology of Map Syenite. Filnton Gnelssic Kaladar township Laurentian Swastika. Geology of	. 133 . 12 . 89 . 3 . 138 . 126 . 46 . 46 . 47 . 46 . 46 . 47 . 46
Subury-Cobait-Forcupine map Suipluric acid. Use of pyrite in Superior, iake Sutton Mili lakes. Geology of Map Syenite. Filnton Gnelssic Kaladar township Laurentian Swastika.	. 133 . 12 . 89 . 3 . 138 . 126 . 46 . 46 . 47 . 46 . 46 . 47 . 46
Subury-Cobatt-Forcupine map Suiphuric acid. Use of pyrite in Superior, iake Sutton Mili lakes. Geology of Map Syenite. Filnton Galastic Kaladar township Laurentian Swastika. Geology of Map Talc.	. 133 . 12 . 89 . 3 . 138 . 126 . 46 . 46 . 46 . 46 . 46 . 46 . 46 . 46 . 46 . 132 . 126
Subury-Cobait-Forcupine map Suiphuric acid. Use of pyrite in Superior, iake Sutton Mili lakes. Geology of Map Syenite. Filinton Gnelssic Kaladar township Laurentian Swastika. Geology of Map Taic. Connoily mine	. 133 . 12 . 89 . 3 . 138 . 126 . 46 . 46 . 46 . 46 . 46 . 46 . 46 . 46 . 132 . 126
Subury-Cobait-Forcupine map Suiphuric acid. Use of pyrite in Superior, iake Sutton Mill lakes. Geology of Map Syenite. Filnton Gnelssic Kaladar township Laurentian Swastika. Geology of Map Taic. Connoily mine Eldorado mili	. 133 . 12 . 89 . 3 . 138 . 126 . 46 . 46 . 46 . 46 . 46 . 46 . 46 . 132 . 126 . 138 . 126 . 46 . 46 . 126 . 126 . 46 . 46 . 126 . 126 . 127 . 128 . 126 . 126
Subury-Coalt-Forcupine map Suiphuric acid. Use of pyrite in Superior, iake Sutton Milli lakes. Geology of Map Syenite. Filnton Gnelssic Kaladar township Laurentian Swastika. Geology of Map Taic. Connoily mine Eldorado mili Gananoque	. 133 . 12 . 89 . 3 . 138 . 126 . 46 . 46 . 46 . 47 . 46 . 46 . 47 . 132 . 126 . 132 . 126
Subury-Cobatt-Forcupine map Suiphuric acid. Use of pyrite in Superior, iake Sutton Mili lakes. Geology of Map Syenite. Filnton Gnelssic Kaladar township Laurentian Swastika. Geology of Map Taic. Connoily mine Eldorado mili Gananoque	. 133 . 12 . 89 . 3 . 138 . 126 . 46 . 46 . 46 . 47 . 46 . 46 . 47 . 132 . 126 . 132 . 126 . 132 . 126 . 132 . 126 . 126 . 46 . 46 . 46 . 46 . 126 . 132 . 126 . 132 . 138 . 126 . 132 . 132 . 132 . 138 . 126 . 132 . 132 . 132 . 136 . 136
Subury-Coalt-Forcupine map Suiphide station	. 133 . 12 . 89 . 3 . 138 . 126 . 46 . 46 . 46 . 46 . 46 . 46 . 46 . 132 . 126 . 113 . 115 . 115 . 115 . 116 . 3-116
Subury-Coalt-Forcupine map Suiphide station	. 133 . 12 . 89 . 3 . 138 . 126 . 46 . 46 . 46 . 46 . 47 . 46 . 132 . 126 . 126 . 132 . 126 . 132 . 126 . 132 . 126 . 46 . 46 . 46 . 46 . 46 . 46 . 46 . 132 . 126 . 138 . 138 . 126 . 138 . 126 . 46 . 46 . 46 . 46 . 46 . 132 . 126 . 138 . 138 . 138 . 138 . 126 . 46 . 46 . 46 . 46 . 132 . 126 . 136 . 132 . 126
Subury-Coalt-Forcupine map Suiphide station	. 133 . 12 . 89 . 3 . 138 . 126 . 46 . 46 . 46 . 46 . 47 . 46 . 132 . 126 . 126 . 132 . 126 . 132 . 126 . 132 . 126 . 46 . 46 . 46 . 46 . 46 . 46 . 46 . 132 . 126 . 138 . 138 . 126 . 138 . 126 . 46 . 46 . 46 . 46 . 46 . 132 . 126 . 138 . 138 . 138 . 138 . 126 . 46 . 46 . 46 . 46 . 132 . 126 . 136 . 132 . 126
Subbury-Cobatt-Forcupine map Suiphide station	. 133 . 12 . 89 . 3 . 138 . 126 . 46 . 46 . 46 . 46 . 47 . 46 . 132 . 126 . 126 . 132 . 126 . 132 . 126 . 132 . 126 . 46 . 46 . 46 . 46 . 46 . 46 . 46 . 132 . 126 . 138 . 138 . 126 . 138 . 126 . 46 . 46 . 46 . 46 . 46 . 132 . 126 . 138 . 138 . 138 . 138 . 126 . 46 . 46 . 46 . 46 . 132 . 126 . 136 . 132 . 126
Subury-Cobatt-Forcupine map Suiphuric acid. Use of pyrite in Superior, iake Superior, iake Sutton Mili lakes. Geology of Map Syenite. Filnton Geology of Kaladar township Laurentian Swastika. Geology of Map Taic. Connoily mine Eldorado mili Gananoque Henderson mine	. 133 . 12 . 89 . 3 . 138 . 126 . 46 . 46 . 46 . 46 . 46 . 46 . 47 . 132 . 126 . 113 . 115 . 115 . 116 . 3-116 . 115 . 115 . 115 . 116
Subury-Coalt-Forcupine map Suiphide station	. 133 . 12 . 89 . 138 . 126 . 46 . 46 . 46 . 46 . 46 . 46 . 46 . 46 . 47 . 46 . 47 . 46 . 132 . 126 . 113 . 115 . 116 . 115 . 115 . 117 . 21 . 131
Subury-Cobatt-Forcupine map Suiphuric acid. Use of pyrite in Superior, iake Sutton Mili lakes. Geology of Map Syenite. Filnton Gnelssic Kaladar township Laurentian Swastika. Geology of Map Talc. Connolly mine Eldorado mili Gananoque Henderson mine	. 133 . 12 . 89 . 3 . 138 . 126 . 46 . 46 . 47 . 46 . 132 . 126 . 113 . 115 . 116 . 115 . 116 . 117 . 118 . 126
Subury-Coolit-Forcupine map Suiphide station	. 133 . 12 . 89 . 3 . 138 . 126 . 46 . 46 . 46 . 46 . 46 . 47 . 132 . 126 . 113 . 115 . 115 . 116 . 115 . 116 . 115 . 116 . 115 . 116 . 113 . 126
Subury-Coolt-Forcupine map Suiphuric acid. Use of pyrite in Superior, iake Sutton Mili lakes. Geology of Map Syenite. Filinton Gnelssic Kaladar township Laurentian Swastika. Geology of Map Taic. Connoily mine Eldorado mili Gananoque Henderson mine Statistics Taylor, F. B. Taylor, F. B. Taylor, Taken Geology of Statistics Table. to face	. 133 . 12 . 89 . 3 . 138 . 126 . 46 . 46 . 46 . 46 . 46 . 46 . 47 . 46 . 47 . 46 . 47 . 132 . 126 . 113 . 115 . 115 . 116 . 115 . 115 . 115 . 115 . 115 . 115 . 115 . 126 . 131 . 126 . 127 . 128

Temiskamian sediments whoto of	AGE
Temiskamian sediments, photo of	AUE
	124
Temiskaming series. Abitibi lake	
Abitibi lake	132
COULLE	191
Congiomerate, photo of	101
Menitohe sectors	136
Manitoba, eastern	138
Michipicoten	135
Relations of4, 19, 40, 137, 181, 136,	137
See Correlation table, to face	126
see also Hastings and Sudbury	
series.	
Sudbury	
Western Quebec	134
Thessalon.	133
(monstere	
Greenstone	131
HUFUIIAN	92
	0.12
voicanic rocks	34
1 imiskaming.	
See Temlskaming.	
Timagami.	
See Temagaml.	
Thundan han	
Thunder bay123, 135, 1	38
Topography.	
S.E. Ontario14	17
Toronto	12
Torridonian series	20
Tourmaling 1	00
Trap.	0Z
Dolmo A John	
Belmout iake area	33
Dikes	94
Madoc	19
Quarry	10
Road material 1	17
Rock	
Tremolite	07
Trent river	13
Trent river	
Trout	18
Tudor township	83
1 411	67
Tweed.	
Station, conglomerate	9
10Dogranhy	
Twin islands	15
2 Istanus	50
Unconformities.	
Tradium tes.	
Hastings and Grenville4, 12, 19, 3	5-
37, 40, 52-57, 73, 75, 78, 79, 83, 8 Hastings and Keewatin4, 12, 19, 3	8
Hastings and Keewatin4, 12, 19, 3	5-
Hastings and Laurentian4, 12, 4 52-57, 78, 7	0
E0 27 70 7	,
Reewatin and Grenville	3
See also Correlation table, to face. 12 Upper Huronian	6
Upper Huronian	5
Van Hise and Leith2, 5, 123, 13	0
102 10	0
Van Norman, Mr 10	7
Velns.	(
Fluorito	-
100 me 10	5
	2
Gold	
Fluorite	5
Vennor, H. G	5 5
Gold	5 5

V

No. 4

Ļ

3

4

Index

	AOE
Vesuvianite	101
Volney, C. W.	100
	120
Wadsworth lake	88
Wallace, R. C.	138
Wallheiden homettie min	
Wallbridge hematite mine 107,	109
Wanapitei lake	134
Wanipigow river, Manitoba	138
Man	
Map	126
Wanipigow series	158
Wellington, Stephen	97
Wells, J. W.	91
On mlandalation it	
On mispickel properties	105
West Twin island	36
whitewater series.	
Sudbury	135
Willmott, A. B	192
wilson, A. W. G.	
Physiography, S. E. Ontario15.	17

	PAGE
Lake Nipigon	135
Wilson bay.	
Basalt	37
Conglomerate	01
Gravwacká	
Greywacké	30
Plne	18
Quartzite	30
Wilson, M. E.	
Larder lake	194
Pontiac county	194
Winisk river	109
Wunnumin lake.	138
Goology of	
Geology of	138
Мар	126
Zinc blende	101
Zoisite	101
Zoisite	19

,151

