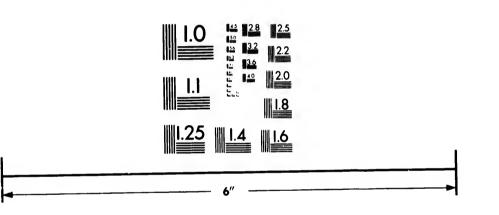


IMAGE EVALUATION TEST TARGET (MT-3)





Photographic Sciences Corporation 23 WEST MAIN STREET WEASTER, N.Y. 14580 (716) 872-4503



CIHM/ICMH Collection de microfiches.



Canadian Institute for Historical Microreproductions / Institut canadien de microreproductions historiques



1981 C)

Technical and Bibliographic Notes/Notes techniques et bibliographiques

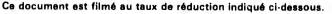
The Institute has attempted to obtain the best original copy available for filming. Features of this copy which may be bibliographically unique, which may alter any of the images in the reproduction, or which may significantly change the usual method of filming, are checked below.

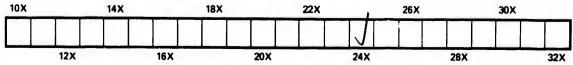
L'Institut a microfilmé le meilleur exemplaire qu'il lui a été possible de se procurer. Les détails de cet exemplaire qui sont peut-être uniques du point de vue bibliographique, qui peuvent modifier une image reproduite, ou qui peuvent exiger une modification dans la méthode normale de filmage sont indiqués ci-dessous.

	Coloured covers/	\square	Coloured pages/	
Ľ	Couverture de couleur		Pages de couleur	C
	Covers damaged/ Couverture endomnagée		Pages damaged/ Pages endommagées	b ti
	Covers restored and/or laminated/ Couverture restaurée et/ou pelliculée		Pages restored and/or laminated/ Pages restaurées et/ou pelliculées	o fi
	Cover title missing/ Le titre de couverture manque	\square	Pages discoloured, stained or foxed/ Pages décolorées, tachetées ou piquées	0
	Coloured maps/ Cartes géographiques en couleur		Pages detached/ Pages détachées	T
	Coloured ink (i.e. other than blue or black)/ Encre de couleur (i.e. autre que bleue ou noire)		Showthrough/ Transparence	T
	Coloured plates and/or illustrations/ Planches et/ou illustrations en couleur		Quality of print varies/ Qualité inégale de l'impression	N di ei
	Bound with other material/ Relié avec d'autres documents		Includes supplementary material/ Comprend du matériel supplémentaire	be ri re
\square	Tight binding may cause shadows or distortion along interior margin/ La reliure serrée peut causer de l'ombre ou de la		Only edition available/ Seule édition disponible	m
	distortion le long de la marge intérieure Blank leaves added during restoration may appear within the text. Whenever possible, thase have been omitted from filming/ Il se peut que certaines pages blanches ajoutées lors d'une restauration apparaissent dans le texte, mais, lorsque cela était possible, ces pages n'ont pas été filmées.		Pages wholly or partially obscured by errata slips, tissues, etc., have been refilmed to ensure the best possible image/ Les pages totalement ou partiellement obscurcies par un feuillet d'errata, une pelure, etc., ont été filmées à nouveau de façon à obtenir la meilleure image possible.	
	Additional comments:/			

This item is filmed at the reduction ratio checked below/

Commentaires supplémentaires:





т te

Т

p

. 0 fl e étails s du nodifier r une Image

S

rrata to

pelure, n à The copy filmed here has been reproduced thanks to the generosity of:


Library Division Provincial Archives of British Columbia

The in:ages appearing here are the best quality possible considering the condition and legibility of the original copy and in keeping with the filming contract specifications.

Original copies in printed paper covers are filmed beginning with the front cover and ending on the last page with a printed or illustrated impression, or the back cover when appropriate. All other original copies are filmed beginning on the first page with a printed or illustrated impression, and ending on the last page with a printed or illustrated impression.

The last recorded frame on each microfiche shall contain the symbol \longrightarrow (meaning "CON-TINUED"), or the symbol ∇ (meaning "END"), whichever applies.

Maps, plates, charts, etc., may be filmed at different reduction ratios. Those too large to be entirely included in one exposure are filmed beginning in the upper left hand corner, left to right and top to bottom, as many frames as required. The following diagrams illustrate the method:



L'exemplaire filmé fut reproduit grâce à la générosité de:


Library Division Provincial Archives of British Columbia

Les images suivantes ont été reproduites avec le plus grand soin, compte tenu de la condition st de la netteté de l'exemplaire filmé, et en conformité avec les conditions du contrat de filmege.

Les exemplaires originaux dont la couverture en papier est imprimée sont filmés en commençant per le premier plat et en terminant soit par la dernière page qui comporte une empreinte d'impression ou d'illustration, soit par le second plat, selon le cas. Tous les autres exemplaires originaux sont filmés en commençant par la première page qui comporte une empreinte d'impression ou d'illustration et en terminant par la dernière page qui comporte une telle empreinte.

Un des symboles suivants appareitre sur le dernière image de chaque microfiche, selon le cas: le symbole \longrightarrow signifie "A SUIVRE", le symbole ∇ signifie "FIN".


Les cartes, planches, tableaux, etc., peuvent être filmés à des taux de réduction différents. Lorsque le document est trop grand pour être reproduit en un seul cliché, il est filmé à partir de l'angle supérieur gauche, de gauche à droite, et de heut en bas, en prenant le nombre d'imeges nécessaire. Les diagrammes suivants illustrent la méthode.



1		2	3
4	ŀ	5	6







Gres retains, a treps. I seeks yes. The Propis 46. 0111 41 TEU Ľ. 10 CE 6 I Barope in the Br I۱ al detain, especially - R. 20 to cu in the di with meek " mo later show 3 some imbo fault adve chil aste B USERUL PUBLICA A est like shi he boo gu ter no 1 fat tiı th th w t)

TRAVELS

IN THE

GREAT WESTERN PRAIRIES, THE ANAHUAC AND ROCKY MOUNTAINS.

AND IN THE

OREGON TERRITORY.

BY THOMAS J. FARNHAM.

PREFACE.

It was customary, in old times, for all Authors to enter the world of letters on their knees, and with uncovered head and a bow of charming incekness, write themselves some brainless dolt's "most humble and obedient servant." In later days, the same feigned subserviency has shown itself in other forms. One desires that some other will kindly pardon the weakness and imbecility of his production; for, although these faults may exist in his book, he wrote under " most adverse circumstances," as the crying of a hopeful child-the quarrels of his poultry, and other disasters of the season.

Another, clothed with the mantle of the sweet. est self-complacency, looks out from his Preface like a sun-dog on the morning sky, and merely shines out the query, " Am I not a Sun !" while he secures a retreat for his self-love, in case any body should suppose he ever indulged such a singular sentiment.

Another few of our literary shades make no pretensions to modesty. They hold out to the world no need of aid in laying the foundations of their fainc. And, however adverse the opinions of the times may be to their claims on immortal renown, they are sure of living hereafter-and only regret they should have lived a hundred years before the tains, situated about 490 miles East of the Pacific world was prepared to receive them.

21662

There is another class who-confident tha they understand the subjects they treat of, if nothing else, and that, speaking plain truth for the information of plain men, they cannot fail to narrato matter of interest concerning seenes or incidents they have vitnessed, and sensations they have ex. perienced-trouble not themselves with qualms of inability or lack of polish, but speak from the heart right on. These write their names on their title-pages, and leave their readers at leisure to judge of their merits as they develope themselves in the work itself, without any special pleading or any deprecatory prayers to the reviews, by

"THE AUTHOR."

INTRODUCTION.

The OREGON TERRITORY forms the terminus of these travels; and, as that country is an object of much interest on both sides of the Atlantic, I have thought proper to preface my wanderings there by a brief discussion of the question as to whom it belongs.

By treaties between the United States and Spain and Mexico and Russia the southern boundary of Oregon is fixed on the 42d parallel of North Latitude; and the northern on an East and West line at 5 - 40', North. Its natural boundary on the East s the main ridge of the Rocky Moun-Ocean, which washes it on the West. From thes e

Entered according to an Act of Congress, in the year of our Lord eightein hundred and forty three. by Thomas J. FARNHAM, in the Clerk's Office of the Southern District of Name York.

data the reader will observe that it is about 600 miles in length and 400 in breath.

According to the well established laws of Nations applicable to the premises, the title to the sovereignty over it depends upon the prior discovery and occupancy of it, and upon cessions by treaty from the first discoverer and occupant... These several important matters I proceed to cxamine with Greenough's History of the Northwest coast of America and the works therein named before me as sources of reference.

From the year 1532 to 1540, the Spanish Gov. eroment sent four expeditions to explore the North. West Coast of America in search of what did not exist,—a water communication from the Pa. cific to the Atlantic. These fleets were severally commanded by Mazuela, Grijalva, Becera and Ulloa. They visited the coast of California and the South-Western shore of Oregon.

The next Naval Expedition, under the same Power, commanded by Bartoleme Ferrelo, penetrated the North as far as latitude 43° and discovered Cape Blanco.

Juan de Fuca discovered and entered the Straits that bear his name in the year 1592 .---He spent twenty days within the Straits in making himself acquainted with the surrounding country, trading with the natives, and in taking possession of the adjacent territories in the name of the Spanish Crown. The Straits do Fuca enter the land in latitude 49° North, and, running one hundred miles in a South-easterly direction, change their course North-westwardly and enter the Ocean again under latitude 51° Forth. And thus it appears that Spain discov. ered the Oregon Coast from latitude 42° to 49° North 251 years ago-and, as will appear by reference to dates, 184 years prior to the celebrated English Expedition under Captain Cook.

In 1602, and subsequent years Corran and Visenino, in the employment of Spain, surveyed many parts of the Oregon Coast, and in the following year Aguiler in the same service, discovered the month of the Umpquariver in latitude 44° North.

In August, 1774, Parez and Martinez under the Spanish flag discovered and anchored in Nootka Sound. It lies between 49 and 50 degrees of North latitude.

In 1774 and 1775 the North-West Coast was explored by Parez and Martinez of the Spanish service, as far North as the 58th parallel of latitude.

On the 6th day of May, 1789, the Spanish captain Martinez, commanding two national armed vessels, took possession of Nootka Sound and the adjoining country. Previous to this event, say the

authorities referred to, no jurisdiction had been exercised by the subjects of any civilized power on any part of the North-West coast of America between 37 and 60 degrees of North latitude.

Thus is it shown on how firm and incontrovertible data the Spanish claims rest to the prior discovery and occupancy of the Oregon Territory.

But as against England this claim was rendered if possible more ecrtain by the treaty of February 10th, 1763, between Spain, England and France -by which England was confirmed in her Canadian possessions, and Spain in her discoveries and purchased possessions west of the Mississippi. If, then, England has any claim to Oregon as derived from Spain, it must rest on treaty stipulations entered into subsequently to the 10th of February, 1763. We accordingly find her to have formed a treaty with Spain in the year 1800, settling the difficulties between the two powers in relation to Nootka Sound. By the first article of the convention, Spain agreed to restore to England those portions of the country around Nootka Sound which England had so occupied in regard to time and manner as to have acquired a right to them. The 5th article stipulates as follows :

"5th. As well in the places which are to be restored to the British subjects by virtue of the first article as in all other ports of the North-West Coast of North America, or of the Island, adjacent, situate to the north of the coast already occupied by Spain wherein the subjects of either of the two Powers shall have made settlements since the month of April 1780, or shall hereafter make any. The subjects of the other shall have free access and shall carry on their trade without any disturbance or molestation."

The inquiries that naturally arise here are, on what places or parts of the North-West Coast did this article operate; what rights were grant ' by it, and to what extent the United States, as the successors of Spain, in the ownership of Oregon, are bound by this treaty?

These will be considered in their order.

Clearly the old Spanish settlements of the Californias were not included among the places or parts of the North-West Coast on which this article was intended to operate, for the reason that England, the party in interest, has never claimed that they were. But on the contrary, in all her diplomatic and commercial intercourse with Spain since 1800, she has treated the soil of the Californias with the same consideration that she has any portion of the Spanish territories in Europe.— And since that country has formed a department of the Mexican Republic, England has set up no claims within its limits under this treaty.

Was Nootka Sound embraced among the places refered to in this article? That was the only settle jeets mont and v cle. ing. claim Not a and it of tre Ou tent o Engl define fore c Powe on the In off tae s. ry ou be enj Docs Spain has so riousu grant purpo turba cabul sover to begrant of the territ with termi the f termi of th the t selve ilizat ini th parti B treat bind Spa

> the Spa of Coa not the Par

'ï

2

on had been vilized power t of America latitude.

nd incontro. t to the prior n Territory. was rendered of February and France in her Cana. coveries and ssissippi. If. on as derived ulations en. f February, have formed sottling the in relation of the con. gland those otka Sound gard to time tht to them.

a are to be irtue of the the North-(he Island, past already ts of either settlements 11 hereafter shall have do without

ere are, on t Coast did grant: ' by ites, as the of Oregon,

er. f the Cali.

e places or ch this areason that r chained in all her vith Spain e Califore has any Europe. partment is set up aty. g the plathe only settlement on the North–West–Coast, of the subjects of Spain or England, made between the month of April, 1787, and the date of the treaty, and was undoubtedly embraced in the 5th Article. And so was the remainder of the coast, lying–Northward of Nootka on–which–Spain had claims. It did not extent South of Nootka Sound-Not an inch of soil in the valley of the Columbia and its tributaries was included in the provisions of treaty of 1763.

Our next inquiry relates to the nature and extent of the rights at Nootlea and northward which England acquired by this trenty. They are defined in the concluding phrase of the article before cited. The subjects of both the contracting Powers "shall have free access, and shall carry on their trade without disturbance or molestation." In other words the subjects of England shall have the same right to establish trading posts and carry on a trade with the Indians, as were, or should be enjoyed by Spanish subjects in those regions. Does this stipulation abrogate the Sovereignty of Spain over those Territories? England herself has searcely impudence enough to arge with seriousuess a proposition so ridiculously absurd. A grant of an equal right to settle in a country for purposes of trade-and a guaranty against "disturbance" and " molestation," does not, in any vocabulary of common reason, imply a cession of the sovereignty of the territory in which these acts are to be done. The number and nature of the rights granted to England by this trenty are simply a right of the joint occupancy of Nootka and the Spanish territories to the Northward for purposes of trade with the Indians; a joint tenancy, subject to be terminated at the will of the owner of the title to the fee and the Sovereignty; and, if not thus terminated, to be terminated by the operations of the necessity of things-the autihilation of the trade-the destruction of the Indians themselves as they should fall before the murch of eivilization. It could not have been a perpetual right, in the contemplation of either of the contracting parties.

But there are reasons why the provisions of the treaty of 1763 never have been and n ver can be binding on the United States as the successors of Spain in the Oregon Territory.

There is the evidence of private gentlemen of the most undoubled character going to show, that Spain neither surrendered to Engl-and any portion of Nootka—or other parts of the North-West Coast; for that if she offered to do so, the offer was not acted upon by England;—and testimony to the same effect in the debates of the times in the Parliament of Britain, in which this important

fact is distinctly asserted, authorise us to declare that the treaty of 1763 was annulled by Spain, and so considered by England herself. And if England did not mean to show the world that she acquiesced in the non-fulfilment of Spain, she should have reasserted her rights, if she thought she had any, and not left third parties to infer that she had quictly abundoned them. The United States had every reason to infer such abandonment; and in view of it, thus manifested, purchased Oregon of Spain. Under these circumstances, with what justice can England, after the lapse of nearly half a century, come forward and demand of the successor of Spain rights in Oregon which she thus virtually abandoned-which were refused by Spain, and to which she never had the shadow of a right on the score of prior discovery, occupancy or purchase ? The perpetually controlling impudence and selfishness of her policy is the only plea that history will assign to her in accounting for her pretensions in this matter.

England also places her claim to Oregon upon the right of discovery. Let us examine this :

The first English vessel which visited that coast was commanded by Francis Drake. He entered the Pacific in 1778; and although his own country was at peace with Spain, robbed the towns and ships along the Mexican coast with all the hardihood and recklessness of a practiced pirate, and ere. ated such a sensation along the coast that his name was a terror to the people for a century afterwards. After he had amused himself in this manner to his satisfaction, he sailed up the coast to the 45th parallel of North latitude, and then returned to the 38th degree-accepted the crown of the native Prince in the name of his Queen-called the country New Albion-returned to England, and was, in virtue of the knighthood conferred upon him, changed from a pirate to an honest gentleman.

The pertions of Oregon seen by Drake had been seen an explored by the Spaniards several times within the previous thirty years.

Sir Thomas Cavendish next eame upon the coast; but did not see so much of it as Drake had.

The celebrated Captain Cook followed Cavendish. He saw the coast in Latitude 13 and 48 degrees. He passed the Straits de Fuca without seeing them, and anchored in Nootka Sound on the 16th of February, 1779. In trading with the Indians there, he found that they had weapons of iron, ornaments of brass, and spoons of Spanishmanufacture. Nootka had been discovered and occupied by the Spaniards 4 years before Cook arrived.

the same effect in the debates of the times in the Parliament of Britain, in which this important Vancouver, and others-so far as the Oregon coas

3

was the field of their labors, were followers in the tracks pointed out by the previous discoveries of the Spaniards.

So ends the claim of England to Oregon on the right of prior discovery. As opposed to England, Sprin's rights on this principle were incontestible.

By the treaty of Florida, ratified February 22d, 1819, Spain ceded to the United States her rights in the Oregon Territory, in the following words: "His Catholic Majesty cedes to the said United States all his rights, claims and pretensions to any territories east and north of said line ; " meaning the 12d parallel of north latitude, commencing at the head waters of the Arkansas, and running west to the Pacific; " and for himself, his his heirs and successors renounces all claim to the said territorics forever."

But the United States have rights to Oregon which of themselves annihilate the pretensions not only of England but the world. Her citizens first discovered that the country on which Nootha Sound is situated was an island-they first navigated that part of the Straits de Fuca Lying between Puget's Sound and Queen Charlotte's Island, and discovered the main coast of Northwest America, from latitude 48 to 50 degrees north. American citizens also discovered Queen Charlotte's Island, sailed around it, and discovered the main land to the east of it, as far north as lat. itude 55°. England can show no discoveries between these latitudes as important as these; and consequently has not equal rights with us, as a discoverer, to that part of Oregon north of the 49th degree of latitude. We also discovered the Columbia River; and its whole valley, in virtue of that discovery, accrues to us under the laws of nations. One of these laws is that the nation which discovers the mouth of a river, by implication discovers the whole country watered by it. We discovered the mouth of the Columbia and most of its branches; and that valley is ours as against the world. Ours, also, by purchase from Spain, the first discoverer and occupant of the coast. Ours by prior occupancy of its great River and Valley, and by that law which gives us, in virtue of such discovery and occupancy, the territorics naturally dependent upon such valley. We are the rightful and sole owner of all those parts of Oregon, which are not watered by the Columbia, lying on its northern and southern border, and which, in the language of the law, are naturally dependent upon it. Oregon Territory, for all these reasons and many others which will be found in the energy with which, if necessary, our citizens will defend

TRAVELS, &c.

the

or l ing

nnii

tion

NOD

np (

ero prel

hin

dis

mo

gro

an

ma

be

CT W

tic

eje

uri

pe is Mith th th ev ar w to

D

m

in

w

ы

р м

c

CHAPTER I.

Turk Rendersons—The Destination—The Education of Males—The Nama Fe Traders—The Mornons—The Name—An Encompanence-A Loss—A Hind—The Dask Name—An Encompanence-A Loss—A Hind—The Dask River—A Meeting and Paring—Karkus Indian—An hi-dian Encompanent—Council Grove—Hales—An Indian and his Wait—Elik–A Tempest—Captain Kelly—A Com-forties Night.

On the 21st of May, 1839, the author and sixteen others arrived in the town of Independence, Mo. Our destination was the Oregon Territory. Some of our number sought health in the wilder. ness-others sought the wilderness for its own sake-and still others sought a residence among the ancient forests and lofty hights of the valley of the Columbia; and each actuated by his own peculiar reasons of interest began his preparations for leaving the frontier. Pack mules and horses and pack-saddles were purchased and prepared for service. Bacon and flour, salt and pepper, sufficient for 400 miles, were secured in sacks; our powder-casks were wrapped in painted canvass; and large oil-cloths were purchased to protect these and our sacks of clothing from the rains; our arms were thoroughly repaired; hullets were moulded; powder-horns and cap-boxes lilled; and all else done that was deemed necedful, before we struck our tent for the Indian Territory.

But before leaving this little woodland town, it will be interesting to remember that it is the usual place of rendezvous and "outfit" for the overland traders to Santa Fé and other Mexicar States. In the month of May of each year, these traders congregate here, and buy large Pennsylvania wagons, and teams of mules to convey their calicoes, cottons, cloths, boots, shoes, &c. &c., over the plains to that distant and hazardous market. Anditis quite annusing to a "green-horn," as those are called who have never been engaged in the trade, to see the mules make their first attempt at practical pulling. They are harnessed in a team two upon the shaft, and the remainder two abreast in long swinging iron traces. And then by way of initiary infiniation that they have passed from a life of monotonous contemplation, in the seclusion of their nursery pastures, to the bustling duties of the "Santa Fe Trade," a hot iron is applied to the thigh or shoulder of each with an embrace so cordially warm, as to leave there, in blistered perfection, the initials of their last owner's name.-This done, a Mexican Spaniard, as chief muleteer, mounts the right-hand wheel mule, and another the left hand one of the span next the leaders, while four or five others, as foot-guard, stand on either side, armed with whips and thongs. The team is straightened-and now comes the trial of passive obedience. The chief mulcteer gives the shout of march, and drives his long spurs into the sides of the animal that hears him; his companion before follows his example; but there is no movement. A leer-an unearthly bray, is the only response of these martyrs to human supremacy. Again the team is straightened; again the bloody rowel is applied; the body-guard on foot raise the shout; and all as one upply the lash. The untutored animals kick and leap, rear and it, is the rightful property of these United States. plunge, and fall in their harness. La fine they not

& C.

The Education of he Mornons—The dian Territory—A fluot—The Osage os lodinas—Ao fu-fluins—An fudian ais Kelty—A Com-

anthor and six. Independence, egon Territory. ss for its own sidence among ts of the valley ed by his own iis preparations ules and horses and prepared for d pepper, suffiin sacks; our inted canvass; used to protect om the rains ; ; bullets were oxes tilled ; and dful, before we itory.

dland town, it it is the usual or the overland car States. In se traders convania wagons, calicoes, cot. over the plains et. And it is as those are d in the trade, empt at pracn a team two wo abreast in en by way of passed from a the seclusion ling duties of is applied to 1 embrace so blistered perer's name .--ief muleteer, and another the leaders, rd, stand on ongs. The s the trial of er gives the purs into the his companthere is no ray, is the man suprened; again y-guard on ly the lash. p, rear and a thev set

or limb of some one of their number, and in rais. ing a tunuit that would do credit to any order of animals accustomed to long cars.

After a few trainings, however, of this description, they move off in time style. And, although some luckless one may at intervals brace himself, up to an uncompromising resistance of such eneroachment upon his freedom, still, the majority preferring passive obedience to active pelting, drag him onward, till, like themselves, he submits to the discipline of the traces.

"Independence" was the first location of the Mormon# West of the Mississippi. Here they laid out grounds for their temple, built the 'Lord's store,' and in other ways prepared the place for the permanent establishment of their community. But, becoming obnoxious to their neighbors, they crossed the Missouri, and founded the town of ' Far West.* In 1838 they recommenced certain practices of their faith in their new abode, and were ejected from the State by its military forces.

The misfortunes of these people seem to have arisen from practicing upon certain rules of action peculiar to themselves. The basis of these rules is the assumption that they are the "Saints of the Most High," to whom the Lord promised of old the inheritance of the carth; and that as such they have the right to take possession of whatever they may be inspired to desire. Any means are justifiable, in their belief, to bring about the restoration to the "Children of God" of that which He has bequeathed to them. In obedience to these rules of action, any Mornion or " Latter-Day Saint" laboring for hire on a "worldly" man's plantation, claimed the right to direct what improvements should be made on the premises; what trees should be felled, and what grounds should from time to time be cultivated. If this prerogative of saintship were questioned by the warm-blooded Missonrians, they were with great coolness and gravity informed that their godly servants expected in a short time to be in comfortable possession of their employers' premises: for that the Latter Days had come, and with them the Saints; that wars and carnage were to be expected; and that the Latter-Day Prophet had learned, in his communications with the Court of Heaven, that the Missonrians were to be exterminated on the first enlargement of the borders of "Zion;" and that over the graves of those "enemics of all rightcousness" would spring that vast spiritual temple that was "to fill the carth."

The prospect of being thus immolated upon the altar of Mormonism, did not produce so much lumility and trembling among these hardy frontiersmen as the prophet Joe had benevolently desired. On the contrary, the pions intimation that their throats would be cut to glorify God, was resisted by some ruthless and sinful act of self-defence; and the denunciations of the holy brotherhood were impiously seorned as idle words. However, in spite of the irreligious wrath of these deluded, benighted Missourians, the Saints cut timber wherever they listed on the domains that were claimed by the people of the world. And if the "Lord's hogs or horses " wanted corn, the farms in the hands of the wicked were resorted to at a convenient hour of the night for a

the mule ; and generally succeed in breaking neek supply. In all these cases, the "Saints" manifested a kind regard to the happiness even of the enemies of their faith. For whenever they took corn from fields in possession of the world's prople, they not only avoided exciting unholy wrath by allowing themselves to be seen in the act, but, in order that peace might reign in the bosoms of the wieked, even, the longest possible time, they stripped that portion of the harvest field which would be last seen by the ungodly owner

The Church militant, however, being inefficient and weak, the Prophet Joe declared that it was their duty to use whatever means the Lord might furnish to strengthen themselves. And us one powerful means would be the keeping its doings as much as possible from the world, it was, he said, the will of Heaven, revealed to him in proper form, that in no case, when called before the ungodly tribunals of this perverse and blind generation, should they reveal, for any cause, any matter or thing that might, in its consequences, bring upon the broth chood the inflictions of those pretended rules of Justice, by the world called Laws. Under the protection of this prophecy, a band of the brethren was organized, called the "Tribe of Dan," whose duty it was to take and bring to the "Lord's store," in the far West, any of the Lord's personal estate which they might find in the possession of the world, and which might be useful to the "Saints" in advancing their kingdom. Great good is said to have been done by this Tribe of Dan. For the Lord's store was soon filled, and the Saints praised the name of Joe. The Prophet's face shone with the light of an all-subduing delight at the increase of "Zion," and the efficiency of his administration.

The Missourians, however, were destitute of the Latter Day Faith, and of just views of the rights devised to those, who, in the Lord's name, should destroy his adversaries, and restore the earth to the dominion of millenial righteousness. Poor mortals and deluded sinners! They believed that the vain and worldly enactments of legislative bodies were to prevail against the inspirations of the Latter Day Prophet Joe; and in their unsonctified zeal, declared the Saints to be thieves, and unjust, and murderous; and the tribe of Dan to be a pest to the constitutional and acknowledged inherent and natural right to acquire, possess, and enjoy property. From this honest difference of opinion arose the "Mormon War," whose great events-are they not recorded in the book of the chronicles of the "Latter Day Saints"? Some events there were, however, not worthy to find record there, which may be related here.

The Governor of Missouri ordered out the State troops to fight and subdue the Mormons, and take from them the property which the "Tribe of Dan" had deposited in the "Lord's brick store" in the "citadel of Zion," called "Far West." It was in 1838 they appoared before the camp of the "Saints" and commanded them to surrender. It was done in the manner hereafter described. But before this event transpired, I am informed that the Prophet Joc opened his month in the name of the Lord, and said it had been revealed to him that the scenes of Jericho were to be reënacted in Far West; that the angelic host would appear on the day of battle, and by their power give victory to the "Saints."- " And to this end he ordered a breast-work of inch pine boards to be raised around the eamp, to show by this feeble protection against the artillery of their foes, that their strength was in the " breast. plate of rightcousness," and that they were the soldiers of the militant portion of the Kingdom of Heaven. There were moments of awful sus-pense in the camp of the "Saints." The Missouri bayonets bristled brightly near their ranks. and an occasional bullet eardessly penetrated the pine-hoard rampart, regardless of the inhibition of the Prophet. The Heavens were gazed upon for the shining bost, and listening cars turned to eatch the rushing of wings through the upper nir. The demand of surrender was again and again repeated; but Faith had seized on Hope, and Delay was the offspring.

At this juncture of affairs, a sturdy old Missourian approached the brick store, pickaxe in hand, apparently determined to do violence to the secred depository. the of the sisters in robes of white accost _____im, and with proper solemnity made known that the "Lord of the Faithful" had revealed unto Joe, the Prophet, that every hand raised against that " holy structure" would instantly be withered. The frontiersman hesitated, but the hardihood characteristic of these men of the rifle returning, he replied, "Well, old gut, I'll go it on one hand any how." The awful blow was struck; the hand did not wither ! " I doubles up now," said the daring man, and with both hands inflicted a heavy blow upon a corner brick. It tumbled to the ground, and the building quickly fell under the weight of a thousand vigorous arms. The confidence of the Saints in their Prophet waned. and a surrender followed. Some of the principal men were put in custody, but the main body were permitted to leave the State without farther molestation. We afterward met many of them with their herds, &e., on the road from Far West to Quincy, Illinois. It was strongly intimated by the planters in that section of country, that these emigrating " saints" found large quantities of the " Lord's corn" on the way, which they approprited as need suggested to their own and their animals' wants.

The origin of the "Book of Mormon" was for some time a mystery. But recent developments prove it to have been written in 1812 by the Rev. Solomon Spaulding, of New Salem, in the State Ohio. It was composed by that gentleman as a historical romance of the long extinct race who built the mounds and forts which are scattered over the valley States. Mr. Spaulding read the work while composing it to some of his friends, who, on the appearance of the book in print, were so thoroughly convinced of its identity with the romance of their deceased pastor, that search was made, and the original manuscript found among his papers. But there was yet a marvel how the work could have got into the hands of Joe Smith. On further investigation, however, it appeared that the Rev. anthor had entertained thoughts of publishing it; and, in pursuance of his intention, had permitted it to lie a long time in the printing office in which Sidney Rigdon, who has figured so prominently in the history of the Mormons, was at the time employed. Rigdon, doubtless, copied poor Spaulding's novel, and with it, and the aid saddles were overhauled, and an account taken of

of Joe Smith, has succeeded in building up a sys. tem of superstition, which, in vilences and false. bood, is searcely canaled by that of Mahometand the second

our

dian

we d

of th

115611

met

had

with

fortr

cho

heim

of t

stra

abu

the

left

the

upo

NIVO

wus

rost

win

ed |

nut

had

tim

dee

ere

the

the

we

ern

bea

ed

W

wi

nte

ca

le

to

ti

uj

0

e

o

v

t

4

Solomon Spanlding was a graduate of Dartmonth College.

Un the 30th of May, we found ourselves prepared to move for the Indian Territory. Ourpack-saddles being therefore girded upon the nnimals, our sacks of provisions & c. snugly lashed upon them, and protected from the rain that had becom to fall. and curselves well mounted and armed, we took the road that leads off southwest from Independonce in the direction of Santa Fe. But the rains that had accompanied us daily since we left Peoria, second determined to escort us still, our ill-nadured scrowls to the contrary notwithstanding .-We had traveled only three miles when such torrents fell that we found it necessary to take shelter in a mighboring school house for the night. It was a dismal one; but a blazing fire within, and a merry rong from a joyial member of our company imparted as much consolation as our circumstances seemed to demand, till we responded to the howling storm the sonorous evidences of sweet and quict shundar.

The following morning was clear and pleasant, and we were early on our route. We crossed the stream called Big Blue, a tributary of the Missouri, about 12 o'clock, and approached the border of the Indian domains. All were anxions now to see and linger over every object that reminded us we were still on the confines of that civilization which we had inherited from a thousand generations; a vast and imperishable legacy of civil and social happiness. It was, therefore, painful to approach the last frontier enclosure-the last habitation of the white man-the last semblance of home. The last cabin at length was approached. We drank at the well and traveled on. It was now behind us. All was behind us with which the sympathics of our young days had mingled their holy memories .--Before us were the treeless plains of green, as they had been since the flood-beautiful, unbroken by bush or rock ; unsolled by plough or spade ; sweetly scented with the first blossonings of the spring. They had been, since time commenced, the theatre of the Indians' prowess-of their hopes, joys and sorrows. Here, by nations, as the eve of deadly battle closed around them, they had knelt and raised the votive offering to Heaven, and implored the favor and protection of the Great Spirit who had fostered their fathers upon the whitry mountains of the North ; and when bravely dying, had forme them to the islands of light benenth the setting sun. A lovely landscape this, for an Indian's meditation! He could almost behold in the distance where the plain and sky met, the holy portals of his after state-so mazy and beautiful was the scene !

Having traveled about twenty-five miles over this beautiful prairie, we balted on the banks of a small stream at a place called Elm Grove,-Here we pitched our tent, tied our horses to stakes carried for that purpose, and after considerable difficulty having obtained fuel for a fire, cooked and ate for the first time in the Indian Territory.

At this encampment final arrangements were made for our journey over the Prairies. To this end provisions, arms, ammunition, packs and pack-

6

ilding up a sys. ences and false, of Mahomet, iduate of Diart.

isclves prepared Our pack-sad. he numals, our led upon them. d begun to fall. mied, we took tom Independ. But the mins e we left Peo. still, our ill-naithstanding .-when such tor. to take shel. for the night. g fire within ember of our lation as our Il we respond. us evidences

and pleasant, e crossed the the Missouri. border of the w to see and d us we were in which we tions; a vast social happi. oach the last of the white The last ca. drank at the hind us. All thics of our nemorice ---cen, as they ubroken by de ; sweetly the spring. d, the thea. hopes, joys the eve of had knelt n, and im. ireat Spirit he whitry ely dying, cueath the for nn In. behold in 4 the holy beautiful

niles over bunks of Grove, etostakes widerable e, cooked Cerritory. nts were To this ad pack. taken of our common stock of goods for trade with the Indians. The result of this examination was, that we determined to remain here a while and send back to the Kauzaus Indian mill for 200 pounds of flour. We were induced to take this step by assurances received from certain traders whom we met coming from the mountains, that the buffalo had not advanced so far north as to furnish us with their line hump-rikes as early by a week or fortnight as we had expected. Officers were also chosen and their powers defined; and whatever leisure we found from these duries, during a tarry, of two days, was spent in regoing ourselves with strawheries and gooseheries, which grew in great ',

-

Our friends having returned from the mill with the flour for which the had been despatched, we left Elin Grove on the det of June, traveled along the Santa Fé trail about 15 miles, and encamped upon a high knoll, from which we had an extensive view of the surrounding plains. The grass was now about four inches in hight, and bent and rose in most sprightly leastly under the gusts of wind that at intervals swept over it. We remained here a day and a half, waiting for two of our number who had gone in search of a horse that had left our encampment at Elm Grove. The time, however, passed agreeably. We were, indeed, beyond the sanctuaries of society, and severed from the kind pulsations of friendship; but the spirit of the Red Man, wild and careless as the storms he buffets, began to come over us; and we shouldcred our rifles and gallopsed away for a deer in the lines of timber that threaded the west. ern horizon. Our first hunt in the depths of the beautiful and dr adful wilderness! It was attend. ed with no success; but was worth the effort .---We had begun to himt our food.

In the afternoon of the 4th, our friends returned with the strayed animals. The keepers immediately fired the signal guns, and all were soon in camp. Our road on the 5th was through a rich, level prairie, elothed with the wild grass common to the plains of the West. A skirt of black oak timber occasionally fined the horizon or strayed up a deep ravine near the trail. The extreme care of the pioneers in the overland Santa Fe trade was every where noticeable, in the fact that the track of their richly-loaded wagons never approached within musket-shot of these points of timber. Fif. teen miles' march brought us to our place of encampiuent. A certain portion of the Company allotted to that labor, unpacked the Company's mules of the common-stock property, provisions, ammunitions, &c.; another portion pitched the tent; another gathered wood and kindled a fire : while others brought water, and still others put seething-pots and frying-pans to their appropriate duties. So that at this, as at other times before and after, a few minutes transposed our little eavalcade from a moving troop into an cating, drinking and joyous camp. A thunder storm vis-ited us during the night. The lightning was intensely vivid, and the explosions were singularly frequent and loud. The sides of the heavens warred like contending batteries in deadly conflict. The rain came in floods; and our tent, not being ditched around, was flooded soon after the comincrecement of the storm, and ourselves and baggage thoroughly drenched.

The next day we made about 15 miles through the mud and rain, and stopped for the night near a solitary tree upon the bank of a small tributary of the Konz/s river. Here fortune favored on: first-decreasing larder. One of the company killed a turtle, which furnished us all an excellent supper. This was the only game of any description that we had seen since lea ing the frontier.

On the 7th, as the sun was setting, we reached Osage River-a stream which empties into the Missouri below Jefferson City. The point where we struck it, was 100 miles southwest of Indepeadence. We pitched our tent snugly by a copse of wood within a few yards of it ; staked down our animals near at hand, and prepared and ate in the usual form, our evening repast, Our company was divided into two messes, seven in one, and eight in the other. On the ground, with each a tin pint cup and a small round plate of the samo material; the first filled with coffee, tea, or water, the last with fried side bacon and dough fried in fat; each with a butcher-knife in hand, and each mess sitting, tailor-like, around its own frying-pan, cating with the appetite of tigors, was, perhaps, the tente-ensemble of our company at supper on the banks of the Osage.

There were encamped near us some wagoners on on their return to Missouri, who had been out to Council Grove with the provisions and that part of the goods of the Santa Fe traders, which the teams of untrained mules had been unable to draw when they left Independence. With these men we passed a very agreeable evening ; they aroused us with yarns of mountain-life which from time to time had floated in, and formed the fire-side legends of that wild border. In the morning, while we were suddling our animals, two of the Kauzaus Indians came within a few rods of our camp, and waited for an invitation to approach. They were armed with muskets and knives. The manner of carrying their fire-arms was peculiar, and strongly characteristic of Indian caution. The breech was held in the right hand and the barrel rested on the left arm; thus they are always prepared to fire .---They watched us narrowly, as if to ascertain whether we were friends or foes; and, upon our making signs to them to approach, they took seats near the fire, and, with the most imperturbable colunness, commenced smoking the compound of willow-bark and tobacco with which they are wont to regale themselves. When we left the ground, one of the men threw away a pair of old boots, the soles of which were fastened with iron nails. Our sayage visiters seized upon them with the greatest engerness, and in their pantominic language, aided by harsh, guttural grunts, con-gratulated themselves upon becoming the possessors of so much wealth. At 8 o'cluck we were on march.

The morning breezes were bland, and a thousand young flowers gemmed the grassy plains. It seemed as if the tints of a brighter sky and the increasing beauty of the earth were lifting the clouds from the Future and shedding vigor upon our hopes. But this illusion lived but a moment. Three of my vahable men had determined to accompany the wagoners to the States. And as they filed off and bade adieu to the enterprise in which they had embarked, and blighted many cheering expectations of social intercourse along our weary way faring to Oregon, an expression of deep dis. If the necessity which we supposed existed of keep. couragement shaded every face. But it was of short duration. The determination to penetrate the valleys of Oregon soon swept away every feeling of depression ; and, two hunters being sent for. ward to replenish our larder, we traveled happily onward.

The Osage River at this place is 100 yards wide, with about 24 feet water. Its banks are clothed with timber of cotton-wood, ash and hickory. We crossed it at 8 in the morning; passed through the groves which border it; and continued to follow the Santa Fé trail. The portion of country over which it ran to-day, was undulating and beautiful; the soil rich, very deep, and intersected by three small streams, which appeared from their courses to be tributaries of the Osage. At night-fall, we found ourselves upon a hight over-This we supposed to looking a beautiful grove. be Council Grove. On the swell of the hill were the remains of an old Kauzaus encampment. A beautiful clear spring gushed out from the rock below. The whole was so inviting to us, weary and hungry as we were, that we determined to make our bed for the night on the spot. Accordingly, we fired signal-guns for the hunters, pitched our tents, broke up the boughs which had been used by the Indians in building their wigwams, for fuel, and proceeded to cook our supper. This encampment was made by the Kanzaus six years ago, when on their way South to their annual buffalo-hunt. A semi-circular piece of ground was enclosed by the outer lodges. The area was filled with wigwams built in straight lines running from the diameter to the eircumference .--They were constructed in the following manner : Bougha of about two inches in diameter were inserted by their butts in the ground, and withed together at the top in an arched form. Over these were spread blankets, skins of the buffalo, &c. Fires were built in front of each ; the grass beneath, covered with skins, made a delightful couch, and the Indian's home was complete .---Several yards from the outer semi-circular row of lodges and parallel to it, we found large stakes driven firmly into the earth for the purpose of se-curing their horses during the night. We appropriated to ourselves, without hesitation, whatever we found here of earth, wood or water that could be useful to us, and were soon very comfortable. About 9 o'clock our signal-guns were answered by the return of our hunters. They had seoured the country all day in quest of game, but found none. Our hopes were somewhat depressed by this result. We had but 100 pounds of flour and one side of bacon left; and the buffalo, by the best estimates we could make, were still 300 miles distant. The country between us and these animals, too, being constantly secured by Indian hunters, afforded us but little prospect of obtaining other game. We did not, however, dwell very minutely upon the evils that might await us; but having put ourselves on short allowances and looked at our horses as the means of preventing starvation, we sought rest for the fatigues of the next day's march.

In the morning we moved down the hill. Our way lay directly through the little grove already referred to; and, however we might have admired its freshness and beauty, we were deterred from entering into the full enjoyment of the scene by | by those who are wise in such matters, are that a

ing a sharp look-out among its green recesses for the lurking savage. This grove is the Northern limit of the wanderings of the Cumanches-a tribe of Indians who make their home on the rich plains along the Western borders of the Republic of Texas. Their ten thousand warriors, their incomparable horsemanship, their terrible charge, the uncoualed rapidity with which they load and discharge their fire-arms, and their insatiable hatred, make their ennity more fearful than that of any other tribe of aborigines. Fortunately for us, however, these Spartana of the plains did not appear; and right merrily did we cross the little savannah between it and Council Grove-a beautiful lawn of the wilderness; some of the men hoping for the sweets of the bee-tree; others for a shot at a turkey or a deer, and still others that among the drooping boughs and silent glades might be found the panting loins of a stately elk.

Council Grove derives its name from the practice among the traders, from the commencement of the overland commerce with the Mexican dominions, of assembling there for the appointment of officers and the establishment of rules and regulations to govern their march "rough the dangerous country South of it. They first elect their Commander-in-Chief. His duty is to appoint subordinate leaders and to divide the owners and men into watches, and to assign them their several hours of duty in guarding the camp during the remainder of their perilous journey. He also divides the caravan into two parts, each of which forms a column when on march. In these lines he assigns each team the place in which it must alwaya be found. Having arranged these several matters, the Council breaks up; and the Commander, with the guard on duty, moves off' in advance to select the track and anticipate approaching danger .---After this guard the head teams of each column lead off about thirty feet apart, and the others follow in regular lines; rising and dipping gloriously; 200 men, 100 wagons, 800 mules; shoutings and whippings, and whistlings and cheerings, are all there; and, amidst them all, the hardy Yunkeea move happily onward to the siege of the mines of Montezuma. Several objects are gained by this arrangement of the wagons. If they are attacked on march by the Cumanche cavalry or other foes, the leading teams file to the right and left and close the front; and the hindermost, by a similar movement, close the rear; and thus they form an oblong rampart of wagons laden with cotten goods that effectually shields teams and men from the small arms of the Indians. The same arrangement is made when they halt for the night.

Within the area thus formed are put, after they are fed, many of the more valuable horses and oxen. The remainder of the animals are 'staked' -that is, tied to stakes, at a distance of 20 or 30 yards, around the line. The ropes by which they are fastened are from 30 to 40 feet in length, and the stakes to which they are attached are care. fully driven at such distances apart as shall prevent their being entangled one with another .---

Among these animals the guard on duty is sta. tioned, standing motionless near them or crouching so as to discover every moving spot upon the horizon of night. The reasons assigned for this, guard upon could ble te amor obser whol twee edge guar body sally of th their all p the l were tend And who Cun of pl men The ing (wolf fron or, v bree flow to the mon V tion ap first the an 1 oſ rifle ing tra In em tle col gn the สบ ea tra sp ch ta la. ei: m ki cl st te C tl g tl 8 v 6 b

xisted of keep. en recesses for s the Northern anches—a tribe the rich plains e Republic of s, their incom. te charge, the y load and dis. atiable hatred. an that of any ly for us, how-id not appear ; ittle savannah beautiful lawn hoping for the shot at a tur. at among the night be found

from the prac. mineneement Mexican do. appointment ules and regugh the danger. rst elect their o appoint sub. ners and men their several during the rele also divides which forms e lines he as. t must always veral matters, mander, with ance to select vg danger .-each column he others foling glorious. s; shoutings heerings, are rdy Yankees the mines of ined by this are attacked or other foes, nd left and by a similar they form with cotten nd men from e same ar. r the night. t, after they horses and are 'staked' of 20 or 30 which they length, and are care. s shall preanother .--duty is sta. or crouch. ot upon the ed for this, , are that a

guard in motion would be discovered and fired upon by the cautious savage before his presence could be known; and farther, that it is impossible to discern the approach of an Indian creeping among the grass in the dark, unless the eye of the observer be so close to the ground as to bring the whole surface lying within the range of vision between it and the line of light around the lower edge of the horizon. If the camp be attacked, the guard fire and retreat to the wagons. The whole body then take positions for defence ; at one time sallying out, rescue their animals from the grasp of the Indians; and at another, concealed behind their wagons, load and fire upon the intruders with all possible skill and rapidity. And many were the bloody battles fought on the 'trail,' and such were some of the anxieties and dangers that at-tended and still attend the 'Santa FC Trade.'----And many are the graves along the track, of those who have fallen before the terrible cavalry of the Cumanches. They slumber alone in this ocean of plains. No tears bedew their graves. No lament of affection breaks the stillness of their tomb. The tramp of savage horsemen-the deep bellowing of the buffalo-the nightly howl of the hungry wolf-the storms that sweep down at midnight from the groaning caverns of the 'shining hights;' or, when Nature is in a tender mood, the sweet breeze that seems to whisper among the wild flowers that nod over his dust in the spring-say to the dead, "You are alone: no kindred bones moulder at your side."

We traversed Council Grove with the same caution and in the same manner as we had the other, a platoon of four persons in advance to see the first appearance of an ambuscade; behind these the pack animals and their drivers; on each side an unincumbered horseman; in the rear a platoon of four men, all on the look-out, silent, with rifles lying on the saddles in front, steadily winding along the path that the heavy wagons of the traders had made among the matted under-brush. In this manner we marched half a mile and emerged from the Grove at a place where the gentlemen traders had a few days before held their council. The grass in the vicinity had been gnawed to the earth by their numerous animals; still smouldering and smoking ; their fires and the ruts in the road were fresh. These indications of our vicinity to the great body of the traders produced an exhilarating effect on our spirits ; and we drove merrily away along the trail, checred with renewed hopes that we should overtake our countrymen and be saved from starvation.

The grove that we were now leaving was the largest and nost beautiful that we had passed since leaving the frontier of the States. The trees, maple, ash, hickory,black walnut, oaks of several kinds, buitternut, and a great variety of shruit of the Indian in every thing. He stood by the roudside, apparently perfectly at ease; and seemed to regard all surrounding objects with as much stream of water murnuring along a gravely bottom, and the songs of the robin and thrush, made those that warm the hearts of Pilgrims in-the those that warm the hearts of Pilgrims in-the the hils of scorehing sands the green thorn-tree and the waters of the bubbing spring. For we also were pilgrims in a land destitute of the means of substence; with a morsel only of meat and bread per day; lonely and hungy; and although sis and rapidity, the words "How de," "how,"

we were among the grassy plains instead of sandy wastes, we had freezing sterms, tempests, tormadoes of lightning and hail, which, if not similar in the means, were certainly equal to the sandstorms of the Great Sahara in the amount of disconfort they produced.

But we were leaving the Grove and the protection it might yield to us in such disagreeable circumstances. On the shrub'ess plain again ! To our right the prairie rose gradually, and stretched away for ten miles, forming a leautiful horizon. The whole was covered with a time cont of grass a foot in hight, which was at this season of the deepest and richest green. Behind us lay a dark line of imber, reaching from the Grove far into the castern limits of sight, till the leafy tops scened to wave and mingle among the grass of the wild ewelling meadows. The eyes were pained in endeavoring to embrace the view. A sense of vastness—beautiful vastness—was the single and sele conception of the mind !

Near this grove are some interesting Indian ruins. They consist of a collection of dilapidated mounds, scenning to indicate the truth of the legend of the tribes which says that formerly this was the Holy ground of the nations, where they were accustomed to meet to adjust their difficulties and exchange the salutations of peace and eement the bonds of union with smoking and dancing and prayers to the Great Spirit.

We had advanced a few miles in the open country, when we discovered, on the summit to the right, a small band of Indians. They proved to be a party of Caws or Kauzaus. As soon as they discovered our approach, two of them started in different directions at the top of their speed, to spread the news of our arrival among the remote members of the party. The remainder urged ou with all practical velocity their pack-horses laden with meat, skins, blankets, and other paraphernalia of a hunting excursion. We pursued our way, making no demonstrations of any kind, until one old brave left his party, came towards us, and stationing himself beside our path, awaited our near approach. He stood bolt upright and motionless. As we advanced, we noted closely his appearance and position. He had no clothing, save a blanket tied over the left shoulder and drawn under the right arm. His head was shaven entirely bare, with the exception of a tuft of hair, about two inches in width, extending from the centre of the occiput over the middle of the head to the forehead. It was short and coarse, and stood erect, like the comb of a cock. His figure was the perfection of physical beauty. was five feet nine or ten inches in hight, and looked the Indian in every thing. He stood by the roadside, apparently perfectly at ease; and seemed to regard all surrounding objects with as much interest as he did us. This every body knows is a distinguishing characteristic of the Indian. If a bolt of thunder could be embodied and put in living form before their eyes, it would not startle them from their gravity. So stood our savage friend, to all appearance unaware of our approach. Not a muscle of his body or face moved, until 1 tode up and proffered him a friendly hand. This he seized eagerly, and continued to shake it very

"how." As soon as one individual had withdrawn his hand from his grasp, he passed to another, repeating the same process and the same words. From the careful watch we had kept upon his movements since he took his station, we had noticed that a very delicate operation had been performed upon the lock of his gun. Something had been warily removed therefrom, and slipped into the leathern pouch worn at his side. We expected, therefore, that the never-failing appeal to our charities would be made for something; and in this we were not disappointed. As soon as the greetings were over, he showed us, with the most solicitous gestures, that his piece had no flint .---We furnished him with one; and he then signified to us that he would like something to put in the pan and barrel : and having given him something of all, he departed at the rapid swinging gait so peculiar to his race.

As we advanced, the prairie became more gently undulating. The heaving ridges which had made our trail thus far, appear to pass over an immense sea, the billows of which had been changed to waving meadows, the instant they had escaped from the embraces of the tempest, gave place to wide and gentle swells, searcely perceptible over the increased expanse in sight. Ten miles on the day's march; the animals were tugging lustily through the mud, when the advance guard shouted " Elk ! Elk" and "steaks broiled" and "fibs boiled" and " marrow hones" and "no more hunger !" " Oregon for ever, starve or live," as an appointed number of my companions filed off to the chase.

The hunters eircled around the point of the sharp ridge on which the Elk were feeding, in order to bring them between themselves and the wind; and laying closely to their horses' necks, they rode slowly and silently up the ravine towards them. While these movements were making, the eavalcade moved quictly along the trail for the purpose of diverting the attention of the Elk from the hunters. And thus were the latter enabled to approach within three hundred yards of the game before they were discovered. But the instant-that awful instant to our gnawing appetites-the instant that they perceived the erouching forms of their pursuers nearing them, tossing their heads in the air, and snuffing disdainfully at such attempt to deceive their wakeful senses, they put hoof to turf in fine style. The hunters attempt. ed pursuit; but having to ascend one side of the ridge, while the Elk in their flight descended the other, they were at least four hundred yards distant before the first bullet whistled after them .-None killed! none! And we were obliged to console our hunger with the hope that three hunters who had been despatched ahead this morning, would meet with more success. We encamped soon after this tourney of ill luck-ate one of the last morsels of food that remained-pitched our tent, stationed the night guard, &e., and, fatigued and famished, stretched ourselves within it.

On the following day we made twenty-live miles over a prairie nearly level, and occasionally marshy. In the afternoon we were favored with while we had searcely failed, for a single day to receive, since the commencement of our journey, viz: all, several and -singular the numerous henefits of a hunder-storm. As we went into camp at night, numbered thirteen. This quantity of human

the fresh ruts along the trail indicated the near vicinity of some of the Santa Fé teams. No sleep; spent the night in drying our drenched bodies and clothes.

On the 12th under way very early; and traveled briskly along, intending to overtake the traders before night-fall. But another thunder-storn for a while arrested the prosecution of our desires .---It was about 3 o'clock when a black cloud arose in the south-east, another in the south-west, and still another in the north-east; and involving and evolving themselves like those that accompany tornadoes of other countries, they rose with awful rapidity towards the zemth. Having mingled their dreadful masses over our heads, for a moment they struggled so terrifically that the winds appeared hushed at the voice of their dread artillery-a moment of direful battle; and yet not a breath of wind. We looked up for the coming of the catastrophe foretold by the awful stillness; and behold the cloud, rent in fragments, by the most terrific explosion of electricity we had ever witnessed. And then, as if every energy of the destroying elements had been roused by this mighty effort, peal upon peal of thunder rolled around, and up and down the heavens; and the burning bolts leaped from cloud to cloud across the sky, and from heaven to earth, in such feachil rapidity, that the hurid glare of one had scarcely fallen on the sight, when another followed of still greater intensity. The senses were absolutely stunned by the conflict. Our animals, partaking of the stupifying horror of the seene, madly huddled theraselves together, and became immovable. They heeded neither whip nor spur; but with backs to the tempest drooped their heads, as if waiting their doom. The hail and rain came in torrents. The plains were converted into a sea ; the sky, overflowing with floods, lighted by a continual blaze of electric fire! the creation trembling at the voice of the warring heavens! It was such a secre as no pen can adequately describe.

After the violence of the storm had in come degree abated, we pursued our way, weary, cold and hungry. About 6 o'clock we overtock a company of Santa Fe traders commanded by Captain Kelly. The gloom of the atmosphere was such when we approached his camp, that Captain K. sup iosed us Indians, and took measures accordingly to defend himself. Having stationed his twenty-nine men within the barricade formed by his wagons. he himself, accompanied by a single man, came out to reconnoitre. And he was not less agreeably affected to find us whites and friends, than were we at the prospect of society and food. Traders always carry a supply of wood over these naked plains, and it may be supposed that, drenched and pelted as we had been by the storm, we did not hesitate to accept the offer of their fire to cook our supper, and warm ourselves. But the rain continued to fall in cold, shivering floods; and, fire excepted, we might as well have been elsewhere as in company with our countrymen, who were as hadly sheltered and fed as ourselves. We therefore cast about for our own means of comfort. And while some were cooking our morsel of supper, others staked out the animals, others pitched our tent; and all, when tasks were done, huddled under its shelter. We now

in b

imp

unde

possi

a po

This

pael

the

and

or p

68.0

thor

one

10.8

ey y

eve

of a

Th

rid

in t

rith

ver

pla

the

 \mathbf{pr}

de

in.

30

th

ទម្រ

ste

ga th

ca

8V

ge

cated the near ams. No sleep; hed bodies and

y; and traveled ike the traders inder-storm for f our desires. ek cloud arose outh-west, and involving and at accompany ose with awful wing mingled ads, for a mo. that the winds cir dread artil. and yet not a the coming of wful stillness; ments, by the v we had ever energy of the oused by this thunder rolled vens; and the o cloud acruss in such fea dul e had seatecly llowed of still re absolutely als, partaking e, madly hud. ac immovable. pur; but with ir heads, as if rain came in ed into a sea ; lighted by a erention trem. rens! It was ly describe. d in some de. eary, cold and ck a company aptain Kelly. uch when we K. sup losed rdingly to de. twenty-nine v his wagons, e man, came

ot less agree-

friends, than

ty and food.

f wood over

upposed that,

by the storm,

r of their fire

ves. But the

ering floods;

Il have been

countrymen,

as ourselves.

vn ircans of

cooking our

the animals,

when tasks

r. We now y of human

flesh, standing upon an area of eighteen feet in diameter, gave off a sufficient quantity of animal heat in a short time to render our trembling forms somewhat comfortable. We ate car scanty suppers, drank the water from the puddles, and sought rest. But all our packs being wet, we had no change of wardrobe that would have enabled us to have done so with a hope of success. We however spread our wet blankets upon the mud, put our saddles under our heads, had a song from our joffy Joe, and mused and shivered until morning.

As the sun of the 13th rose, we drove our animals through Cottonwood creek. It had been very much swollen by the rains of the previous day; and our packs and ourselves were again thoroughly wet. But, once out of the mire and the dangers of the flood, our hearts beat merrily as we lessened, step by step, the distance from Oregon.

CHAPTER IL

SCARCITY of Fool-An Include The Including and Bleating-Mess S. Retit - Trude-Little Arkaness A Naneous Meal-A Fool-An One-La Miard Little-The Deliver more-The Arkaness And Arka-The Schlinde on Walworth and Alverz's Teams-A Freigh-A Nation of Iodians-Their Gamp and Hunts-A Treag-A Tem-pess-Iodin Butchering-A Hont among the Buffan-A Wumhet Man-A Delive-A Storm and the Heavier-The Ford-A Mathy and Is Consequences-Blattered Figure - Industy-Bents Ford-Database

Our hunters, who had been despatched from Council Grove in seach of game, had rejoined us in Kelly's camp. And as our larder had not been improved by the hunt, another party was sent out under orders to advance to the buffalo with all possible alacrity, and send back to the main body a portion of the first meat that should be taken.-This was a day of mud and discomfort. Our pack and riding animals, constantly annoved by the slippery clay beneath them, became restiff, and not infrequently relieved themselves of riders or packs, with little apparent respect for the wishes of their masters. And yet, as if a thousand thorns should hatchel out at least one rose, we had one incident of lively interest. For, while halting to secure the load of a pack-mule, whose obstinacy would have entitled him to that name, whatever had been his form, we espied upon the side of a neighboring ravine several clk and antelope. The men uttered pleas for their stoumens at the sight of so much fine meat, and with teeth shut in the agony of expectation, primed anew their rifles, and rushed away for the prize. Hope is very delusive when it lumts elk upon the open plain. This fact was never more painfully true than in the present instance. They were approached against the wind-the ravines that were deepest, and run nearest the elk, were traversed in such manner that the huntsmen were within 300 yards of them before they were discovered ; and then never did horses run nearer their topmost speed for a stake in dollars than did ours for a steak of meat. But plas! the little advantage gained at the start from the bewildered inaction of the game, began to diminish as soon as those theet coursers of the prairie laid their nimble hoofs to the sward, and pledged life upon speed. In this exigency a few balls were sent whistling after them, but they soon slept in the earth, instead of the vious night, and had succeeded in taking a dozen

pauting hearts they were designed to render pulse. less; and we returned to our lonely and hungry march.

We encamped at sunset on the banks of a branch of the Arkansas. Our rations were now reduced to one-eighth of a pint of flour to each man. This, as our custom was, was kneaded with water, and baked, or rather dried, in our trying-pan over a fire sufficiently destitute of combustibles to have satisfied the most fastidious miser in that line .---Thus refreshed, and our clothing dried in the wind during the day, we hugged our rifles to our hearts and slept soundly.

The sun of the following morning was unusually bright, the sky cloudless and delightfully blue. These were new pleasures. For the heavens and the earth had, till that morning, since our departure from home, scourged us with every discoursegment which the laws of matter could produce. Now all around us smiled. Dame Nature, a prude though she be, seemed pleased that she had belabored our courage with so little success. And, to add to the joy of the occasion, a herd of oxen and mules were feeding and lowing upon the opposite bank of the stream. They belonged to the Messrs. Bents, who have a trading post upon the Arkansas. One of the partners and thirty-odd men were on their way to St. Louis, with ten wagons laden with peltrics. They were also driving down 200 Santa Fé sheep, for the Missouri market. These animals are usually purchased from the Spaniards; and if the Indians prove far enough from the track to permit the purchaser to drive them into the States, his investment is unusually profitable. The Indians too residing along the Mexican frontier, not infrequently find it convenient to steal large numbers of taules, & c., from their no less swarthy neighbors; and from the case with which they acquire them, find themselves able and willing to sell them to gentlemen-traders for a very easily arranged compensation. Of these several sources of gain it would seem the Messrs. Bents avail themselves; since, on meeting the gentlemen in charge of the wagons before spoken of, he informed us that he had lost thirty Mexican nules and seven horses; and desired us, as we intended to pass his post, to recover and take them back. A request of any kind from a white face in the wildemess is never denied. Accordingly we agreed to do as he desired, if within our power.

We made little progress to-day. Our packs, that had been soaked by storm and stream, required drying, and for that purpose we went early into camp. The country in which we now were, was by no means sacred to safety of life, limb or property. The Pawnee and Cumanche war-partics roam through it during the spring and summer months, for plunder and sealps. The guards, which we had had on the alert since leaving Council Grove, were, therefore, carefully stationed at nightfall among the animals around the tent, and urged to the most careful watchfulness. But no be molested us. In the expressive language of the giant of our band, prefaced always with an appropriate sigh and arms akimbo, "We were not murdered yet."

.bont 12 o'clock of the 14th we passed the Little Arkansas. Our hunters had been there the preeat-fish. Their own keen hunger had devoured a part of them without pepper, or sail, or bread, or vegetable. The remainder we found attached to a bush in the stream, in an unwholesome state of decomposition. They were, however, taken up and examined by the senses of sight and smell alternately; and viewed and swelt again in reference to our ravenous palates; and adhough some doubt may have existed in regard to the Hebrew principle of devouring so unclean a thing, our appetites allowed of no demurring. We roasted and ate us our companions had done.

I had an opportunity at this place to observe the great extent of the rise and fall of these streams of the plains in a single day or night. It would readily be presumed by those who have a correct idea of the floods of water that the thunder-storms of this region pour upon the rolling prairies, that a few miles of the channels of a number of the creeks over which the storms pass may be filled to the brim in an hour ; and that there are phenomena of floods and falls of water occurring in this vast den of tempests, such as are found no where else. Still, with this evidently true explanation in mind, it was with some difficulty that I yielded to the evidences on the banks of the Little Arkansas, that that stream had fallen 15 feet during the last 12 hours. It was still too deep for the safety of the pack animals in an attempt to ford it in the usual way. The banks also at the fording place were left by the retiring flood, a most unfriendly quagmire : so soft that a horse without burden could with the greatest difficulty drag himself through it to the water below. In our extremity, however, we tied our lashing lines together, and, attaching one end to a strong stake on the side we occupied, sent the other across the stream and tied it firmly to a tree. Our baggage, saddles and clothing suspended to hooks running to and fro on this line, were securely passed The horses being then driven across at over. the ill-omened Ford, and curselves over by swimming and other means, we saddled and loaded our animals with their several burdens and re-commeneed our march.

The 14th, 15th and 16th were days of more than ordinary hardships. With barely food enough to support life—drenched daily by thunder storms and by swimning and fording the numerous drains of this alluvial region, and wearied by the continual packing and unpacking of our animals, and enfectibed by the dampness of any couch at night, I was so much reduced when I dismonted from my horse on the evening of the 16th, that I was unable to losen the girth of my saddle or spread my blanket for repose.

⁷ The soil thus far from the Frontier appeared to be from 3 to 6 feet in depth—generally undulating and occasionally, for on the western horizon, broken into ragged and picturesque bluffs. Between the swells we occasionally met small tracts of marshy ground saturated with brackish water.

On the hight of the 16th, near the hour of 8 o'clock, we were suddenly roused by the rapid trampling of animals near our camp. "Indians!" was the cry from the guard, "Indians !" We had expected an encounter with them as we approached the buffalo, and were consequently not unprepared for it. Each man seized his rifle and was instantly in position to give the intruders a

proper reception. On they came, rushing furiously in a dense column till within 30 yards of our tent; and then wheeling short to the left, abruptly halted. Not a rifle ball or an arrow had yet eleft the air. Nor was it so necessary that they should, as it might have been, had we not discovered that instead of bipeds of bloody memory, they were the quadrupeds that had eloped from the fatherly care of Mr. Bent, making a call of ceremony upon their compatitoi nulles, &c. tied to stakes within our camp.

17th. We were on the trail at 7 o'clock. The sun of a fine morning shone upon our ranks of beasts and men. Were I able to sketch the woshriveled visages of my starving men, contorted with occasional bursts of wrath upon Mr. Bent's nucles as they displayed their ungrateful heels to us, who had restored them from the indecencies of savage life to the dominion of civilized beings, my renders would say that the sun never looked upon braver appearances, or a more determined disregard of educated loveliness. A long march before us-the Arkansas and its hish before usthe buffalo with all the delicate bits of tender-loin and marrow-bones, the remembrance of them inspires me-with all these before us, who that has the glorious sympathics of the gastric sensibilities within him, can suppose that we did not use the spur, whip and goad with a right good will on that memorable day ? Thirty or forty miles, none but the vexed plains can tell which, were traveled by 1 o'clock. The afternoon hours, too, were counted slowly. If gh bluffs, and butes, and rolls, and salt morshes alternately appearing and falling behind us, with here and there a plat of the thick short grass of the upper plains and the stray bunches of the branching columnar and foliated prickly pear, indicated that we were approaching some more important course of the mountain waters than any we had yet seen since leaving the majestic Missouri. " On, merrily on," rang from our parched and hungry mouths; and if the cheerful shout did not allay our appetites or thirst, it quickened the pace of our mules and satisfied each other of our determined purpose to behold the Arkansas by the light of that day.

During this hurried drive of the atternoon we because separated from one another among the swells over which our track ran. Two of the advance plater v took the liberty, in the absence of their commander, to give chase to an antelope that seemed to tantalize their forbearance by exhibiting his fine surloins to their view. Never did men better earn forgiveness for disobedience of orders. One of them crept as I learned half a mile upon his hands and knees to get within rifle shot of his game ;---shot at 300 yards distance and brought him down ! And now, who, in the tameness of an enough-and-to-spare state of existence, in which every emotion of the mind is surficited and gouty. can estimate our pleasure at seeing these men gallop into our ranks with this antelope ? You may "guess," reader, you may "reekon," you may " calculate," or if learned in the demi-semi-quavers of modern exquisiteness, you may thrust rudely aside all these wholesome and fat old words of the heart, and " shrewdly imagine " and still you eannot comprehend the feelings of that moment ! Did we shout ? were we silent ? no, neither. Did we gather quickly around the horse stained with the

----bloor invo ful f anit the deli 0 how the user a lo and con vall mit sun win The oť ker wa ber COC ger 011 ren a 11 A mu kin the urg ane ып tio em dis vit qu res qu ĥa th tii NC

"

ht

tŀ

tr

d

tl

iı

tl

fi

a

tİ

l

b

۱

J

nshing furious. 0 yards of our he left, abruptarrow had yet sscry that they i we not disco. loody memory, ad cloped from aking a call of nules, &c. tied

o'clock. The 1 our ranks of sketch the wo. men, contorted on Mr. Bent's rateful heels to he indecencies ivilized beings, n never looked re determined A long march ish before uss of tender-loin e of them in-, who that has rie sensibilities id not use the good will on rty miles, none . were traveled ours, too, were utes, and rolls, ing and falling at of the thick and the stray r and foliated e approaching mountain wae leaving the on," rang from ; and if the etites or thirst, and satisfied ose to behold av.

afternoon we r among the 'wo of the ad. he absence of antelope that by exhibiting ver did men nce of orders. a mile upon fle shot of his and brought meness of an ice, in which d and gouty, iese men gal. ? You may a," you may semi-quavers hrust rudely words of the still you can. oment! Did er. Did we ied with the

blood of the suspended animal? No, nor this. An involuntary murnur of relief from the most fearful forebodings, and the sudden half of the riding animals in their tracks were the only movements, the only nets that indicated our grateful joy at this deliverance.

Our intention of seeing the Arkansas that night however soon banished every other thought from the mind. Whips and spurs therefore were freely used upon our animals as they ascended tediously a long roll of prairies covered with the wild grasses and stinted stalks of the Sun-Flower. We rightly conceived this to be the bordering ridge of the valley of the Arkansas. For on attaining its summit we saw ten miles of that stream lying in the sunset like a beautiful lake curved among the windings of the hills. It was six miles distant---The sun was setting. The road lay over sharp rolls of land that rendered it nearly impossible for us to keep our jaded animals on a trot. But the sweet water of that American Nile, and a copse of timber upon its banks that offered us the means of cooking the antelope to satisfy our insufferable hunger, were motives that gave us new energy; and on we went at a rapid pace while sufficient light remained to show us the trail.

When within about a mile and a half of the river a most annoving circumstance crossed our path .----A swarm of the most gigantic and persevering musquitees that ever gathered tribute from human kind, lighted on us and demanded blood. Not in the least serupulous as to the manner in which they urged their claims, they fixed themselves boldly and without ceremony upon our organs of sight, smell, and whipping, the last not least in our situation, in such numbers, that in consequence of the employment they gave us in keeping them at the distance which a well-defined respect for our divine faces would have rendered proper, and in conquence of the pain which they inflicted upon our restiff animals, we lost the trail. And now came quagmires, flounderings and mud, such as would have taught the most hardened rebel in morals that deviations from the path of duty lead sometimes to pain, sometimes to swamps. Long perseverance at length enabled us to reach the great " River of the Plains."

We tarried for a moment upon the banks of the stream, and east about to extricate ourselves from the Egyptian plagues around us. To regain our track in the darkness of night now mingled with a dense fog, was no easy task. We however took the lead of a swell of land that ran across it, and in thirty minutes entered a path so well marked that we could thread our way onward till we should tind wood sufficient to cook our supper. This was a dreary ride. The stars gave a little light among the mist, which enabled us to discern on the even line of the horizon, a small speek that after three hours travel we found to be a small grove of cottonwood upon an island. We encamped near it. And after our baggage was piled up so as to form a circle of breastworks for defence, our weariness was such that we sink among it supperless, and slept with nothing but the heavens over us. And although we were in the range of the Cumanche hunting as well as war-parties, the guard slept in spite of the savage eyes that might be gloating vengeance upon our little band. No fear nor warwhoop could have broken the slumbers of that

night. It was a temporary death. Nature had made its extreme effort, and sunk in helplessness till its ebbing energies should reflow.

On the morning of the 18th of June we were earty up-carly around among our animals to pull up the stakes to which they were tied, and drive them fast again, where they might graze while we should cat. Then to the care of our noble We wrestled manfully with the fryingselves. pan and roasting-stick ; and anon in the very manner that one sublime act always follows its predecessor, tore bone from bone the antelope ribs, with so strong a grip and with such unrestrained delight that a truly philosophic observer might have discovered in the tlash of our eyes and the quick energetic motion of the nether portions of our physiognomics, that eating, though an uncommon, was nevertheless our favorite occupation.-And then "eatch up," "saddles on," "packs on," "mount," "march," all severally said and done, we were on the route, hurry-scurry, with forty loose nucles and horses leering, kicking and braying; and some six or eight pack animals making every honorable effort to free themselves from servitude, while we were applying to their heads and ears certain gentle intimations that such ambitious views accorded poorly with their master's wishes.

In me course of the day we crossed several tributaries of the Arkansas. At one of these, called by the traders Big Turkey Creek, we were forced to resort again to our Chilian bridge. In consequence of the spongy nature of the soil and the searcity of timber, there was more difficulty here in procuring fastenings for our ropes, than in any previous instance. We at length, however, obtained pieces of floodwood, and drove them into the soft banks "at an inclination," said he of the axe, "of precisely 45 degrees to the plane of the horizon." Thus supported, the stakes stood sufficiently firm for our purposes; and our bags, packs, selves, and beasts were over in a trice, and in the half of that mathematical fraction of time, we were repacked, remounted, and trotting off at a generous pace up the Arkansas. The river uppeared quite unlike the streams of the East, and South, and Southwest portion of the States in all its qualities. Its banks were low—one and a half feet above the medium stage of water, composed of an alluvium of sand end loam as hard as a pub. lie highway, and, in the main, covered with a species of wiry grass that seldom grows to more than one and a half or two inches in hight. The sunflower of stinted growth, and a lonely bush of willow, or an ill-shaped sapless, cotton-wood tree, whose decayed trunk trembled under the weight of years, together with occasional bluffs of clay and sand-stone, formed the only alleviating features of the landscape. The stream itself was generally three-quarters of a mile in width, with a current of five miles per hour, water three and a half to four feet, and of a chalky whiteness ---It was extremely sweet-so delicions that some of my men deelared it an excellent substitute for milk.

Competed on the bank of the river where the common tail grass of the prairie graw plautifully-posted our night-guard, and made a part of our ment into a soup for supper. Here I shall i.c expected by those eivilized monsters who live by eating and drinking, to give a description of the manner of making this soup. It was indeed a rare dish. And my friends of the trencher-ye who have been spieed, and peppered, and salted, from your youth up, do not distort your nasal protuberances when I declare that of all the vulgar innovations upon kitchen science which civilization has patched upon the good old style of the patriarchs, nothing has produced so beastly an effect upon taste, as these self-same condiments of salt, pepper, &c. Woful heresy! human nature peppered and salted! But to our soup. It was made of simple meat and water-of pure water, such as kings drank from the streams of the good old land of pyramids and flies; and of the wild incat of the wilderness, untainted with any of the aforesaid condiments-simply boiled, and then eaten with strong, durable iron spoons and butchcr-knives. Here I cannot restrain myself from penning one strong and irrepressible emotion that I well remember crowded through my heart while stretched upon my couch after our repast. The exceeding comfort of body and mind at that moment undoubtedly gave it being. It was an emotion of condolence for those of my fellow mortals who are engaged in the manufacture of rheumatisms and gout. Could they only for an hour enter the portals of prairie life-for one hour breathe the inspiration of a hunter's transcendentalismfor one hour feed upon the milk and honey and marrow of life's pure unpeppered and unsalted viands, how soon would they forsake that ignoble employment-how soon would their hissing and vulgar laboratories of disease and graves be forsaken, and the crutch and Brandreth's pills be gathered to the tombs of the fathers ! But as I am an indifferent practitioner of these sublime teachings, I will pass and inform my readers that the next day's march terminated in an encampment with the hunters I had sent forward for game. They Four of had fared even worse than ourselves, the seven days that they had been absent from the company, they had been without food. Many of the streams, too, that were forded easily by us, were, when they passed, wide and angry floods. These they were obliged to swim, to the great danger of their lives.

On the 18th, however, they overtook Messrs. Walworth and Alvarez's teams, and were treated with great hospitality by those gentlemen. On the same day the: 'fled a buffalo bull, pulled off' the flesh from the back, and commenced drying it over a slow fire preparatory to packing. On the morning of the 19th, two of them started off for us with some strips of meat daugling over the shoulders of their horses. They met us about 4 o'clock, and with us returned to the place of drying the meat. Our horses were turned loose to cat the dry grass, while we feasted ourselves upon roasted tongue and liver. After this we " caught up" and went on with the intention of encamping with the Santa Féans, and after traveling briskly onward for two hours, we came upon the brow of a hill that overlooks the valley of Pawnee Fork, the largest branch of the Arkansas on its northern side. The Santa Fé traders had encamped on the cast bank of the stream. The wagons surrounded an oval piece of ground, their shafts or tongues outside, and the forward wheel of each abreast of the hind wheel of the one before it. This arrangement gave them a fine as-

peet when viewed from the hill over which we were passing. But we had scarcely time to see the little I described, when a terrific scream of "Pawnee!" "Pawnee!" arose from a thousand tongues on the farther bank of the river; and Indian women and children ran and shricked horribly, " Pawnee !" " Pawnee ! " as they sought the glens and bushes of the neighborhood. We were puzzled to know the object of such an outburst of savage delight as we deemed it to be, and for a time thought that we might well expect our blood to slumber with the buffalo, whose bones lay bleaching around us. The camp of the traders also was in motion ; arms were seized and horses saddled with "hot haste." A moment more and two whites were galloping warily near us; a moment more brought twenty savage warriors in full paint and plume around us. A quick reconnoitre, and the principal chief rode briskly up to me, shook me warmly by the hand, and with a clearly ap-parent friendship said "Sacrefordus" (holy league,) "Kanzaus," "Caw." His warriors followed his example. As soon as our friendly greetings were discovered by some of the minor chiefs, they galloped their fleet horses at full speed over the river, and the women and children issued from their concealments, and lined the bank with their dusky forms. The chiefs rode with us to our camping ground, and remained till dark, examining with great interest the various articles of our traveling equipage; and particularly our tent as it unfolded its broadsides like magic, and assumed the form of a solid white cone. Every arrangement being made to prevent these accomplished thieves from stealing our horses, &c., we supped, and went to make calls upon our neighbors.

thund

The

night

ing it

rumb

to the

sition and f

ter tl

zon,

men

over

and s

tricit

last

insta

eve (

tĥat

bled

atten

ourse

next

strug

could

struc

snap

rage

medi

migl

abset

give

clope

atter

stori

unal

nigh

and

rain

thes

torn

indi

adja

frot

pen

ma

goo

erit

in (

rais

ove

wo

the

vat

str

do

up

Sa

ha

in

h:

46

00

e

b

ai

в

w

The owners of the Santa Fé wagons were men who had seen much of life. Urbane and hospitable, they received us in the kindest manner, and gave us much information in regard to the mountains, the best mode of defence, &c., that proved in our experience retuarkably correct. During the afternoon, the chiefs of flie Kauzaus sent me a number of buffalo tongues and other choice bits of meats. But the filth discoverable on their persons generally deterred us from using them. For this they carred little. If their presents were ac. cepted, an obligation was, by their laws incurred on our part, from which we could only be relieved by presents in return. To this rule of Indian ctiquette we submitted; and a council was accordingly held between myself and the principal chief through an interpreter, to determine upon the amount and quality of my indebtedness in this regard. The final arrangement was, that in consideration of the small amount of property I had then in possession, I would give him two pounds of tobacco, a side-knife, and a few papers of vermillion; but that, on my return, which would be in fourteen months, I should be very rich, and give him more.

⁵ To all which obligations and pleasant prophecies, I of course gave my most hearty concurrence. The Caws, or Kauzaus, are notorious thieves. We therefore pat out a double guard at night, to watch their predatory operations, with instructions to fire upon them, if they attempted to take our animals. Neither guard nor instructions, however, proved of use; for the tempest, which the experienced old Santa Féans had seen in the heart of

14

in the Rocky Mountains, the Oregon Territory, &c.

er which we ly time to see ific scream of in a thousand iver; and Inbricked horri. ey sought the d. We were in outburst of be, and for a ect our blood e bones lay f the traders ed and horses more and two ; a moment s in full paint onnoitre, and to me, shook a clearly apholy league,) followed his cetings were fs, they gal. er the river, d from their a their dusky ur camping mining with ur traveling it unfolded ed the form ment being hieves from and went to

ts were men und hospitasumer, and the nounthat proyed t. During ius sent me choice bits n their perturn. For ts were aces incurred be relieved Indian eti. as accord. eipal chief upon the in this reat in conerty I had o pounds 'rs of verwould be rich, and

at prophecurrence. eves. We , to watch uctions to e our anihowever, he experibank of thunder-cloud in the northwest at sunset, proved a more efficient protection than the arm of man .--The cloud rose slowly during the early part of the night, and appeared to hang in suspense of excenting its awful purpose. The lightning, and heavy rumbling of the thunder, were frightful. It came to the zenith about 12 o'clock. When in that position, the cloud covered one-half of the heavens, and for some minutes was nearly stationary. After this, the wind broke forth upon it at the horizon, and rolled up the dark masses over our heads -now swelling, now rending to shreds its immense folds. But as yet, not a breath of air moved over the plains. The animals stood motionless and silent at the spectacle. The nucleus of electricity was at the zenith, and thence large bolts at last leaped in every direction, and lighted for an instant the earth and skies so intensely, that the eye could not endure the brightness. The report that followed was appalling. The ground trembled-the horses and mules shook with fear, and attempted to escape. But where could they or ourselves have found shelter ? The clouds at the next moment appeared in the wildest commotion, struggling with the wind. "Where shall we fly ?" could scarcely have been spoken, before the wind struck our tent, tore the stakes from the ground, snapped the centre pole, and buried us in its enraged folds. Every man, thirteen in number, immediately seized some portion and held it with his might. Our opinion at the time was, that the absence of the weight of a single man would have given the storm the victory-our tent would have cloped in the iron embraces of the tempest. We attempted to lit it up again after the violence of the storm had in some degree passed over, but were unable so to do. So that the remainder of the night was spent in gathering up our loose animals, and in shivering under the cold peltings of the rain. The Santa Féans, when on march through these plains, are in constant expectation of these tornadoes. Accordingly, when the sky at night indicates their approach, they chain the wheels of adjacent wagons strongly together to prevent them from being upset-an accident that has often happened, when this precaution was not taken. It may well be conceived, too, that to prevent their goods from being wet in such cases, requires a covering of no ordinary powers of protection. Bows in the usual form, save that they are higher, are raised over long sunken Pennsylvania wagons, over which are spread two or three thicknesses of woolen blankets; and over these, and extended to the lower edge of the body, is drawn a strong eanvass covering, well guarded with cords and leather straps. Through this covering these tempests seldom penetrate.

At 7 o'clock on the morning of the 27th, "Catch up, eatch up," rang around the wagons of the Santa Feans. Immediately each man had his hand upon a horse or mule; and ere we, in attempting to follow their example, had our horses by the halter, the teams were harnessed and ready for the "march." A noble sight those teams were, fortyodd in number, their immense wagons still unnoved, forming an oval breastwork of wealth, girded by an impatient mass of near 400 nules, harnessed and ready to move again along their solitary way. But the interest of the scene was much increased when, at the call of the commander, the two lipes,

team after team, straightened themselves into the trail, and rolled majestically away over the undulating plain. We crossed the Pawnee Fork, and visited the Caw Camp. Their wigwams were constructed of bushes inserted into the ground, twisted together at the top, and covered with the buffalo hides that they had been gathering for their winter lodges. Meat was drying in every direc. tion. It had been cut in long narrow strips, wound around sticks standing upright in the ground, or laid over a rick of wicker-work, under which slow fires are kept burning. The stench, and the squalid appearance of the women and children, were not sufficiently interesting to detain us long; and we traveled on for the build which were bellowing over the hills in advance of us. There appeared to be about 1,500 souls : they were almost naked ; and filthy as swine. They make a yearly hunt to this region in the spring—lay in a large quantity of dried meat-return to their own territory in harvest time-gather their beans and corn, make the buffalo hides, taken before the hair is long enough for robes, into conical tents; and thus prepare for a long and jolly winter.

They take with them, on these hunting excursions, all the horses and mules belonging to the tribe, that can be spared from the labor of their fields upon the Konzas river-go south till they meet the buffalo-build their distant wigwams, and commence their labor. This is divided in the following manner between the males, females, and children : The men kill the game. The women dress and dry the meat, and ian the hides. The instruments used in killing vary with the rank and wealth of each individual. The high chief has a lance, with a handle six feet and blade three feet in length. This in hand, mounted upon a fleet horse, he rides boldly to the side of the flying buffalo, and thrusts if again and again through the liver or heart of one, and then another of the affrighted herd, till his horse is no longer able to keep near them. He is thus able to kill five or six, more or less, at a single heat. Some of the inferior chiefs also have these lances; but they must all be shorter than that of his Royal Darkness. The common Indians use muskets and pis-tols. Rifles are an abomination to them. The twisting motion of the ball as it enters-the sharp crack when discharged-and the direful singing of the lead as it cuts the air, are considered symptoms of witchcraft that are unsafe for the red man to meddle with. They call them medicines-inscrutable and irresistible sources of evil. The poorer classes still use the bow and arrow. Nor is this, in the well-trained hand of the Indian, a less effective weapon than those already mentioned .-Astride a good horse, beside a bellowing band of wild beef, leaning forward upon the neck, and drawing his limbs close to the sides of his horse, the naked hunter uses his national weapon with astonishing dextcrity and success. Not unfrequently, when hitting no bones, does he throw his arrows quite through the buffalo. Twenty or thirty thus variously armed, advance upon a herd .--The chief leads the chase, and by the time they come along side the band, the different speed of the hores has brought them into a single file or line. Thus they run until every individual has a buffalo at his side. Then the whole line fire gans, throw arrows or drive lances as often and as long

15

as the speed of the horses will allow; and seldom do they fail, in encounters of this kind, to lay upon the dusty plain numbers of these noble animals.

A cloud of squaws that had been hovering in the neighborhood, now hurry up, astride of pack animals-strip off hides-cut off the best fleshload their pack-saddles, mount themselves on the top, and move slowly away to the camp. The lords of creation have finished their day's labor.-The ladies cure the meat in the manner described above-stretch the hides upon the ground, and with a blunt wooden adze hew them into leather. The younger shoots of the tribe during the day are engaged in watering and guarding the horses and mules that have been used in the hunt-changing their stakes from one spot to another of fresh grass, and erouching along the hights around the camp to notice the approach of focs, and sound the alarm. Thus the Konzus, Kausaus, or Caws, lay in their annual stores. Unless driven from their game by the Pawnees, or some other tribe at enmity with them, they load every unimal with meat and hides about the first of August, and commence the march back to their fields, fathers, and wigwams, on the Konsas Rivcr. This return march must present a most in-teresting scene in sayage life-700 or 800 horses or mules loaded with the spoils of the chuse, and the children of the tribe holding on to the packs with might and main, naked as cels, and shining with buffalo grease, their fathers . nd mothers loaping on foot behind, with their guns poised on the left arm, or their bows and arrows swung at their back ready for action, and turning their heads rapidly and anxiously for lurking chemics -the attack, the screams of women and children -cach man seizing an animal for a breastwork, and surrounding thus their wives and childrenthe firing-the dying-the conquest-the whoop of victory and rejoicings of one party, and the dogged, sallen submission of the other-all this and more has occurred a thousand times upon these plains, and is still occurring. But if vieto. ry declare for the Caws, or they march to their home without molestation, how many warm affections spring up in their untained bosoms, as they see again their parents and children, and the ripened harvest, the woods, the streams, and bubling springs, among which the gleeful days of childhood were spent ! And when greetings are over, and welcomes are said, embraces exchanged. and their homes seen and snilled upon; in fine, when all the holy feelings of remembrance, and their present good fortune, find vent in the wild night-dance-who that wears a white skin and sentimentalizes upon the better lot of civilized men, will not believe that the Indian too, returned from the hunt and from war, has not as much happiness, if not in kind the same, and as many sentiments that do honor to our nature, as are wrapped in the stays and tights of a fantastic, mawkish civilization-that flattering, pluming, gormandizing, unthinking, gilded life, which is beginning to measure mental and moral worth by the amount of wealth possessed, and the adornments of a slip or pew in church. But to our journey.

We traveled eight miles and encamped. A band of buffale cows were near us. In other words, we were determined upon a hunt—a determination, the consequences of which, as will hereafter appear,

were highly disastrous. Our tent having been pitched, and haggage piled up, the fleetest horses selected, and the best marksmen best mounted, we trotted slowly along a circling depression of the plain, that wound around near the herd on the leeward side. When we emerged in sight of them, we put the horses into a slow gallop till within 300 yards of our game ; and then for the nimblest heel! Each was on his utmost speed. We all gained upon the herd. But two of the horses were by the side of the lubbers before the rest were within rifle-reach; and the rifles and pistols of their riders discharged into the sleek, well-larded body of a poble bull. The wounded animal did not drop ; the balls had entered neither liver nor heart; and away he ran for dear life. But his unwieldy form moved slower and slower, as the dripping blood oozed from the bullet-holes in his loins. He rau towards our tent; and we followed him in that direction, till within a fourth of a mile of it, when our heroes of the rifle laid him wallowing in his blood, a mountain of flesh weighing at least 3000 pounds. We butchered him in the following manner: Having turned him upon his brisket, split the skin above the spine, and pared it off as far down the sides as his position would allow, we cut off the flesh that lay outside the ribs as far back as the loins. This the hunters call "the fleece." We next took the ribs that rise perpendicularly from the spine between the shoulders, and support what is termed the "hump." Then we laid our heavy wood axes upon the enormous side-ribs, opened the cavity, and took out the tender-loins, tallow, &c., —all this a load for two mules to carry into camp. It was prepared for packing as follows: The fleece was cut across the grain into slices an eighth of an inch in thickness, and spread upon a scatfolding of poles, and dried and smoked over a slow fire. While we were engaged in this process, information came that three of Mr. Bent's nules had escaped. The probability was that they had gone to the guardianship of our neighbors, the Caws. This was a misfortune to our honorable intention of restoring them to their lawful owners. Search was immediately ordered in the Indian camp and elsewhere for them. It was fruitless. The men returned with no very favor. able account of their reception by the Caws, and were of opinion that farther search would be in vain. But being disposed to try my influence with the principal chief, I gave orders to raise the camp and follow the Santa Feans, without reference to my return, and mounting my horse, in company with three men, sought his lodge. The wigwams were deserted, save by a few old women and soualid children, who were wallowing in dirt and grease, and regaling themselves upon the roasted intestines of the buffalo. I inquired for the chiefs-for the mules-whether they themselves were human or bestial ; for, on this point, there was room for doubt : to all which inquiries, they gave an appropriate grunt. But no chief or other person could be found, on whom any responsibility could be thrown in regard to the lost mules. And after climbing hights to view the plains, and riding from band to band of His Darkness's quadrupeds for three hours in vain, we returned to our camp sufficiently vexed for all purposes of comfort.

Yet this was only the beginning of the misfortunes of this day. During my absence, one

----of thes release had ar of the wound learne arone honest And a their o words more I began doubt cords upon filled show loose would every tempt hamo of the for the and of worth in ad woun Durin also v ter in gress entere anxie sened friend gent 1 were were shoul with priati mean too, 1 urow there could serta comf perm it sh of su vere blan blan joltin arra mad tena fast drow 1 by the poi oth and 1 d

mie

in the Rocky Mountains, the Oregon Territory, &c.

of these petty bickerings, so common among men released from the restraints of society and law, had arisen between two of the most quarrelsome of the company, terminating in the accidental wounding of one of them. It occurred, as I learned, in the following manner : A dispute arose between the parties as to their relative moral honesty in some matter, thing, or act in the past. And na this was a question of great perplexity in their own minds, and doubt in those of others, words ran high and abusive, till some of the men, more regardful of their duty than these warriors, began preparations to strike the tent. The redoubtable combatants were within it; and as the cords were loosed, and its folds began to swing upon the centre pole, the younger of the braves, filled with wrath at his opponent, attempted to show how terrible his ire would be, if once let loose among his muscles. For this purpose, it would seem he seized the muzzle of his rifle with every demonstration of might, power, &c. and attempted to drag it from among the baggage. The hammer of the lock caught, and sent the contents of the harrel into his side. Every thing was done for the wounded man that his condition required, and our circumstances permitted. Doctor Wulworth, of the Santa Fé caravan, then eight miles in advance, returned, examined, and dressed the wound, and furnished a carriage for the invalid. During the afternoon the high emef of the Caws also visited us; and by introducing discolored water into the upper orifice, and watching its progress through, ascertained that the ball had not entered the cavity. But notwithstanding that our anxieties about the life of Smith were much lessened by the assurances of Dr. Walworth, and our friend the Chief, yet we had others of no less nrgent nature, on which we were called to uct. We were on the hunting-ground of the Caws. They were thieves; and after the Santa Fo traders should have left the neighborhood, they would, without scruple, use their superior force in appropriating to themselves our animals, and other means of continuing our journey. The Pawnees, too, were daily expected. The Cumanchea were prowling about the neighborhood. To remain, therefore, in our present encampment, until Smith could travel without pain and danger, was deemed scrtain death to all. To travel on in a manner as comfortable to the invalid as our condition would permit-painful to him and tedious to us though it should be-appeared, therefore, the only means of safety to all, or any of us. We accordingly covered the bottom of the carry-all with grass and blankets laid Smith upon them, and with other blank solstered him in such manner that the jolting of the carriage would not roll him. Other arrangements necessary to raising camp being made. I gave the company in charge of my lieutenant : and ordering him to lead on after me as fast as possible, took the reins of the carriage, and drove slowly along the trail of the Santa Féans.

nt having been

ic fleetest horses

est mounted, we

epression of the

he herd on the

in sight of them,

allop till within

for the nimblest speed. We all f the horses were

rest were with.

pistols of their

vell-larded body

nul did not drop ;

nor heart; and

unwieldy form

dripping blood

loins. He ran

ed him in that

mile of it, when

allowing in his

ng at least 3000

following man.

nis brisket, split

red it off as far

Id allow, we cut

ribs as far back

Il " the fleece."

perpendicularly

ers, and support

hen we laid our

mous side ribs.

ne tender-loins,

o mules to carry

packing as folthe grain into

iess, and spread

engaged in this

ce of Mr. Bent's

y was that they

our neighbors,

to our honora.

o their lawful

ordered in the

them. It was

no very favor.

the Caws, and

h would be in

my influence

lers to raise the

without refer.

my horse, in

is lodge. The

lew old women

llowing in dirt

lves upon the

I inquired for r they them.

on this point, hich inquiries,

But no chief or

m any respon-

the lost mules. he plains, and

rkness's quad.

cturned to our ses of comfort.

of the misabsence, one It was continually crossed by deep paths made by the buffalo, as a thousand generations of them had, in single file, followed their leaders from point to point through the plains. These, and other obstructions, jolted the carriage at every step, and caused the wounded man to groan pitiably. I drove on, till the stars indicated the hour of indicate the hour of extremely unwell. His wound was much inflammidnight; and had hoped by this time to have

overtaken the traders, but was disappointed. In vain I looked through the darkness for the white embankment of their wagons. The soil over which they had passed was now so hard, that the man in advance of the carriage could no longer find the trail; and another storm was crowding its dark pall up the western sky. The thunder aroused and enraged the buffalo bulls. They pawed the earth and bellowed, and gathered around the carriage madly, ss if they considered it a huge animal of their own species, uttering thunder in defiance of them. It became dangerous to move. It was uscless also; for the darkness thickened so rapidly, that we could not keep the track. My men, too, had not come up-had doubtless lost the trail-or, if not, might join me if I tarried there till the morning. I therefore halted in a deep ravine, which would partially protect me from the maddened buffalo und the storm, tied down my at ... mals head to foot, and sought rest. Smith was in great pain. His groans were sufficient to prevent sleep. But had he been comfortable and eilent, the storm poured such torrents of rain and hail, with terrible wind and lightning, around us, that life, instead of repose, became the object of our solicitude. The horseman who had accompanied me, had spread his blankets on the ground under the carriage, and, with his head upon his saddle, attempted to diaregard the tempest as an old-fashioned Stoic would the toothache. But it beat too heavily for his philosophy. His Mackinaw blank. ets and slouched hat, for a time protected his ungainly body from the effects of the tumbling flood. But when the water began to stream through the bottom of the carriage upon him, the ire of the animal burst from his lank cheeks like the coming of a rival tempest. He cursed his stars, and the stars behind the storm-his garters, and the garters of some female progenitor-consigned to purgatory the thunder, lightning, and rain, and wag. on, alias poor Smith ; and gathering up the sham. bling timbers of his mortal frame, raised them bolt upright in the storm, and thus stood, quoted Shakspeare, and ground his teeth till daylight.

As soon as day dawned I found the trail again, and at 7 o'clock overtook the Santa Féans. Hav. ing changed Smith's bodding, I drove on in the somewhat beaten track that forty-odd wagons made. Still every small jolt caused the unfortunate man to scream with pain. The face of the country around Pawnee Fork was, when we saw it, a picture of beauty. The stream winds silently among bluffs covered with woods, while from an occasional ravine, long groves stretch out at night angles with its main course into the bosom of the plains. The thousand hills that swelled on the horizon, were covered with dark masses of buffalo peacefully grazing, or quenching their thirst at the sweet streams among them. But the scene had now changed. No timber, no, not a shrub was seen to-day. The soft rich soil had given place to one of flint and send, as hard as Mc-Adam's pavements—the green, tall prairie grass, to a dry, wiry species, two inches in hight. The water, too—disgusting remembrance! There was none, save what we scooped from the puddles, thick and yellow with buffalo offal. We traveled fifteen miles, and halted for the night. Smith was

17

couraged me to suppose that no danger of life was to be apprehended. My company joined me at 12 o'clock, on the 22d, and we followed in the rear of the cavaleade. After supper was over, and Smith made comfortable, I sought from some of them a relation of their fortunes during the past night. It appeared that they had found the buffalo troublesome as soon as night came on; that the bands of bulls not unfrequently advanced in great numbers within a few feet of them, pawing and bellowing in the most threatening manner; that they also lost the trail after midnight, and spent the remainder of the night in firing upon the buffalo, to keep them from running over them. Their situation was indeed dangerous in the extreme. For when buffalo become enraged, or frightened in any considerable number, and commence running, the whole herd start simultanegardless of obstacles. So that, had they been frightened by the Santa Féäns, or myself, or any other cause, in the direction of my companions, they must have trampled them to death. The danger to be apprehended from such an event was rendered certain in the morning, when we perceived that the whole circle of vision was one black mass of these animals. What a sea of life -of muscular power-of animal appetite-of bes-ttal enjoyment! And if lashed to rage by some pervading cause, how fearful the ebbing and flowing of its mighty wrath !

On the 23d the buffalo were more numerous than ever. They were arranged in long lines from the eastern to the western horizon. The bulls were forty or fifty yards in advance of the bands of cows to which they severally intended to give protection. And as the moving embankment of wagons, led by the advance guard, and flanked by + horsemon riding slowly from front to rear, and guarded in the rear by my men, made its majestie way along, these fiery cavaliers would march each to his own band of dames and misses, with an air that seemed to say "we are here ;" and then back again to their lines, with great apparent satisfac. tion, that they were able to do battle for their sweet ones and their native plains. We traveled tifteen or sixteen miles. This is the distance usually made in a day by the traders. Smith's wound was more inflamed and painful; the wash and salve of the Indian chief, however, kept it soft, and prevented, to a great extent, the natural inflammation of the case.

The face of the country was still an arid plain the water as on the 22d—fuel, dried buff-lo offal -not a shrub of any kind in sight. Another storm occurred to-night. Its movements were more rapid than that of any preceding one which we had experienced. In a few moments after it showed its dark outline above the earth, it rolled its pall over the whole sky, as if to build a wall of wrath between us and the mercies of heaven. The flash of the lightning, as it bounded upon the firmament, und mingled its thunder with the blast, that came groaning down from the mountains; the masses of inky darkness crowding in wild tumult along, as if anxious to lead the leaping bolt upon us-the wild world of buffalo, bellowing and starting in myriads, as the drapery of this funeral scene of nature, a vast cavern of fire was lighted up; the rain roaring and foaming like a cataract-all this,

a reeling world tottering under the great arm of its Maker, no eye could see and be unblenched; no mind conceive, and keep its clayey tentment crect. I drew the earryalt in which Smith and myself were attempting to sleep, close to the Santa Fe wagons, secured the enriains as firmly as I was able to do, spread blankets over the top and around the sides, and lashed them firmly with ropes passing over, under, and around the earriage in every direction ; but to little use. The penetrating powers of that storm were not resisted by such means. Again we were thoroughly drenched. The men in the tent fared still worse than ourselves. It was blown down with the first blast; and the poor fellows were obliged to lie closely and hold on strongly to prevent it and themselves from a flight less sufe than parachuting.

enca

supp

ende

jecti

Smil

ded :

asso

orde

won

with

then indu

pres tillet siret

prov

ion

tute

ище

igne ly g rìgh

and

ther

cou

reas

wer

tion

him

eur Hat

that

11121

froi

pro of

and

att

pro

ma

We

agr

wo

hii

str

the

th

nv

m

te

tiv

G

m

ni

c

p

11

tl

P U

đ

On the morning of the 24th, Smith being given in charge of my excellent Lieutenant, with the assurance that I would join him at the "Crossings," I left them with the traders, and started with the remainder of my company for the Arkansas.

The buffalo, during the last three days, had covered the whole country so completely, that it appeared oftentimes extremely dangerous even for the immense cavalcade of the Santa Fé traders to attempt to break its way through them. traveled at the rate of fifteen miles a day. Wo The length of sight on either side of the trail, 15 miles; square miles of country so thickly covered with these noble animals that when viewed from a hight it scarcely afforded a sight of a square league of its surface. What a quantity of food for the sustenance of the Indian and the white pilgrim of these plains !! It would have been gratifying to have seen the beam kick over the immense frames of some of those bulls. But all that any of us could do, was to 'guess' or 'reckon' their weight, and contend about the indubitable certainty of our several suppositions. In these disputes, two butchers took the lead; and the substance of their discussions that could interest the reader is, "that many of the large bulls would weigh 3,000 pounds and upwards ; and that, as a general rule, the buffalo were much larger and heavier, than the domesticated cattle of the States." We were in view of the Arkansas at 4 o'clock, P.M. The face of the earth was visible again ; for the buffalo were now seen in small herds only, fording the river, or feeding upon the bluffs. Near nightfall we killed a young bull, and went into eamp for the night.

On the 25th we moved slowly along up the bank of the river. Having traveled ten miles, one of the men shot an antelope, and we went into eamp to avoid, if possible, another storm that was lowering upon us from the North-West. But in spite of this precaution, we were again most uncomfortably drenched.

On the 26th we struck across a southern bend in the river, and made the Santa Fé "Crossings" at 4 o'clock, P. M., twenty-seventh, we lay at the "Crossings" waiting for the Santa Feans, and our wounded companion. On this day a nuttiny, which had been ripening ever since Snith was wounded, assumed a clear aspect. It now appeared that certain individuals of my company had determined to leave Smith to perial in the in the Rocky Mountains, the Oregon Territory, Sc.

great arm of its unblenched; no y tentment crect. and myself were inta Fé wagons, was able to do, round the sides. es passing over, every direction ; powers of that means. Again The men in the a. It was blown ie poor fellows d on strongly to flight less safe

ith being given nant, with the at the "Crossrs, and started ny for the Ar.

irec days, had pletely, that it gerous even for a Fé traders to h them. We a day, The trail, 15 miles; 15:< 30=1,350 eovered with iewed from a t of a square antity of food and the white ald have been kick over the ulls. But all s' or 'reckon' ic indubitable ns. In these ad; and the could interest e bulls would and that, as a h larger and of the States." o'clock, P.M. ; for the bufy, fording the lear nightfall nto camp for

g up the bank les, one of the into camp to it was lower. But in spite nost uncom-

uthern bend "Crossings" we lay at the Fcans, and y a mutiny, Smith was It now ap. y company erial in the

cneampment where he was shot; but failing in supporters of so barbarous a proposition, they now endeavored to accomplish their design by less ob-jectionable means. They said it was evident if Smith remained in the company, it must be divided; for that they, pure creatures, could not longer associate with so impure a man. And that, in order to preserve the unity of the company, they would propose that arrangements should be made with the Santa Feans to take him along with them. In this wish a majority of the company, induced by a laudable desire for peace, and the preservation of our small force entire, in a ecuntry tilled with Indian focs, readily united. I was desired to make the arrangement ; but my efforts proved fruitless. Gentlemen traders were of opinion that it would be hazardous for Smith, destitute of the means of support, to trust himself among a people of whose language he was ignorant, and among whom he could consequently get no employment ; farther, that Smith had a right to expect protection from his comrades; and they would not, by any act of theirs, relieve them from so sacred a duty. I reported to my company this reply, and dwelt at length upon the reasons assigned by the traders. The mutincers were highly displeased with the strong condemnation contained in them, of their intention to desert him; and holdly proposed to leave Smith in the carry-all, and secretly depart for the mountains .-Had we done this informan act, 1 have no doubt that he would have been treated with great hus! manity and kindness, till he should have recovered from his would. But the meanness of the proposition to leave a sick companion on the hands of those who had shown us unbounded kindness, and in violation of the soleum agreement we had all entered into on the frontier of Missouri-"to protect each other to the last extremity"-was so manifest, as to cause C. Wood, Jourdon, Oakly, J. Wood, and Blair, to take open and strong ground against it. They declared that "however unworthy Smith might be, we could neither leave him to be eaten by wolves, nor upon the mercy of strangers; and that neither should be done while they had life to prevent it."

Having thus ascertained that 1 could rely upon the co-operation of these men, two of the company made a litter, on which the unfortunate man might be borne between two mules. In the afternoon of the 28th, 1 went down to the traders. tive miles below us, to bring him up to my camp. Gentlemen traders generously refused to receive any thing for the use of their carriage, and furnished Smith, when he left them, with every little comfort in their power for his future use. It was past sunset when we left their eamp. Deep darkness soon set in, and we lost our course among the winding bluffs. But as I had reasons to suppose that my presence in the camp the next morning with Smith was necessary to his welfare, I drove on till 3 o'clock in the morning. It was of no avail : the darkness hid heaven and earth from view. We therefore halted, tied the mules to the wheels of the carriage, and waited for the sight of morning. When it came, we found that we had traveled during the night at one time up and at another time down the stream, and were then within a mile and a half of the traders' camp. On reaching my encampment, I found every thing ing sun, with a high fever, and three broken ribe,

ready for marching-sent back the earryall to its owners, and atteropted to swing Smith in his litter for the march; but to our great disappoint-ment, it would not answer the purpose. How it was possible to convey him, appeared an inquiry of the most painful importance. We deliberated long; but an impossibility barred every attempt to remove its difficulties. We had no carriage; we could not carry him upon our shoulders; it seemed impossible for him to ride on horseback ; the mutineers were mounted; the company was atraid to stay longer in the vicinity of the Cumanche Indians, with so many animals to tempt them to take our lives; the Santa Fé wagons were moving over the hills ten miles away on the other side of the river; I had abjured the command, and had no control over the movements of the company ; two of the individuals who had deelared for mer y toward Smith had gone with the traders; there was but one course left-one effort that could be made; he must attempt to ride an easy, gentle mule. If that failed, those who had befriended him would not then forsike him.-About 11 o'clock, therefore, on the 29th, Smith being earefully mounted on a pacing mule, our faces were turned to Bent's trading-post, 160 miles up the Arkansas. One of the principal nutincers, a hard-faced villain of no honest memory among the the traders upon the Platte, assumed to guide and command. His malice toward Smith was of the bitterest character, and he had an opportunity now of making it felt. With a grin upon his long and withered physiognomy, that studowed out the fiendish delight of a heart long incupable of better emotions, he drove off at a rate which nooe but a well man could have long endured. His motive for this was easily understood. If we fell behind, he would get rid of the wounded man, whose presence seemed to be a living evidence of his murderous intentions, thwarted and cast back blistering upon his already sufficiently fonl character. He would, also, if rid of those persons who had devoted themselves to saving him, be able to induce a large number of the remainder of the company to put themselves under his especial guardianship in their journey through the mountains; and if we should be destroyed by the Cumanche Indians that were prowling around our way, the blackness of his heart might be hidden, awhile at least, from the world.

The rapid riding, and the extreme warmth, well-nigh prostrated the remaining strength of the invalid. He fainted once, and, had like to have fallen headlong to the ground; but all this was delight to the self-constituted leader; and on he drove, belaboring his own horse unmereifully to keep up the guit; and quoting Richard's soliloquy with a satisfaction and emphasis, that seemed to say "the winter" of his discontent had passed away, as well as that of his ancient prototype in villany.

The Buffalo were seldom seen during the day : the herds were becoming fewer and smaller .-Some of the men, when it was near night, gave chase to a small band near the track, and succeeded in killing a young bull. A fine fresh steak, and night's rest, cheered the invalid for the fatigues of a long ride the following day. And a long one it was. Twenty-live miles under a burnrequired the greatest attention from his friends, and the exercise of the utmost remaining energies of the infortunate man. Base though he was in every thing that makes a man estimable and valuable to himself and others, Smith was really an object of pity, and the most ussidous care. His couch was spread—his cup of water fresh from the stream, was always by his side—and his food prepared in the most palatable manner which our circumstances permitted. Every thing indeed that his friends (no, not his friends, for he was inequecitated to attach either the good or the had to his person, but those who commiscrated his condition,) could do, was done to make him comfortable.

In connection with this kindness lastowed on Smith, should be repeated the name of Blair. an old mechanic from Missouri, who joined my company at the Crossings of the Arkansas. A man of a kinder heart never existed. From the place where he joined us to Oregon Territory, when myself or others were worn with fatigue, or disease, or starvation, he was always ready to administer whatever relief was in his power. Hut, towards Smith in his helpless condition he was especially obliging. He dressed his wound daily. He slept near him at night, and rose to supply his least want. And in all the trying difficulties that occurred along our perilous journey, it was his greatest delight to diffuse peace, comfort, and contentment, to the extent of his influence. I can never forget the good old man. He had been cheated out of his property by a near relative, of pretended piety ; and had left the chosen scenes of his toils and hopes in search of a residence in the wildcmess beyond the mountains. For the purpose of getting to the Oregon Territory, he had hired himself to a gentleman of the traders' caravan, with the intention of going to the country by the way of New Mexico and Colifornia. An honest man-an honorable man-a benevolent, kind, sy mpathizing friend-he deserves well of those who may have the good fortune to become acquainted with his unpretending worth.

On the 30th, twenty-five miles up the river,— This morning the miscreant who acted as leader, exchanged horses that he might render it more difficult for Smith to keep in company. During the e tire day's march, Shukspeare was on the tapis, Yoor old gentleman's dust and ashes! If there be ears of him about the ugly world, to hear his name bandied by boobies, and his immorth verse mangled by barbarians in civilized clothing, those cars stood creet, and his dust crawled with indignation, as this savage in nature and practice, discharged from his polluted month the inspirations of his genius.

The face of the country was such as that found ever since we struck the river. Long sweeping bhffs swelled away from the water's edge into the boundless plains. The soil was a composition of sund and eday and gravel. The only vegetation the short farzy grass, several kinds of prickly pear, a stinted growth of the sun flower, and a few decrepid cotton-wood trees on the margin of the stream. The south side of the river was blackened by the noisy bulfield. And it was anusing when our trail led us near the bank, to observe the rising wrath of the bulls. They would walk with a stately tread upon the verge of the bank, at times almost i

yelling out their rage ; and tramping, pawing, falling upon their knees, and tearing the earth with their horns; till, as if mable to keep down the safety-valve of their courage any longer, they would tumble into the stream, and thunder, and wade, and swim, and whip the waters with their tails, and thus throw off a quantity of bravery perfeetly irresistible. But, like the wrath and courage of certain members of the biped race, these manifestations were not bullet-proof; for the crack of a rifle, and the snug fit of a bullet about their ribs, operated instantaneously as an anodyne to all such like nervous excitation. We pitched our tent at hight near the river. There was no timber near. But after a long and tedions search we gathered fire-wood enough to make our evening fire.

The fast riding of the day had wearied Smith exceedingly. An hour's rest in camp had restored ed him, however, to such an extent, that our auxiety as to his ability to ride to Hent's was much diminished. His noble null proved too nimble and casy to grafify the unifice of the vagabond leader. The night brought us its usual tribute—a storm, It was as severe as any we had experienced. If we may distinguish between the severifies of these awful tunnits of nature, the thinder was heavier, deeper, more like the expiring group of the would. The wind also was very severe. It came in long gusts, leaded with large drops of rain, that struck through the canvass of our tent, as if it had been gauze.

The last day of June gave us a lovely morning. The grass looked green upon the flinty plains .-Nor did the apparent fact that they were doomed to the constant recurrence of long draughts take from them some of the interest that gathers around the hills and dales within the lines of the States. There is indeed a wide difference in the outline of the surface and the productions of these regions. In the plains there are none of the evergreen ridges, the cold clear springs, and snng flowering vallies of New-England; none of the pulse of busy men that beats from the Atlantic through the great body of human industry to the western border of the republic; none of the sweet. villages and homes of the old Saxon race. But there are the vast savannahs, resembling molten seas of emerald sparkling with flowers, arrested, while stormy, and heaving, and fixed in eternal repose. Nor are there lowing herds there, and blea. ting flocks, that dependence on man has rendered subservient to his will. But there are there thousands of fleet and silent antclope, myriads of the bellowing buffelo, the perpetual patrimony patri-mony of the wild, uncultivated red man. And however other races may prefer the haunts of their childhood, the well-fenced domain and the stall-pampered beast-still, even they cannot fail to perceive the same fitness of things in the beantiful adaptation of these conditions of nature to

the wants and pleasures of her uncultivated lords. We made 15 miles on the 1st of July. The bluffs along the river began to be striped with strata of line and sand-stone. No trees that could claim the denomination of timber appeared in sight. Willows of various kinos, a cottonwood tree at intervals of miles, were all. And so utterly sterile was the whole country, that, as night spproached, we were obliged carefully to sarch along the river's bends for a plat of grass com inter 111111 incor men, cnee the s mem in t serve quot leade was. that a hoi plum the " hor thus the r of or an a not i in it It. reade it is that prais try, dúty ſľ in w hty men mig lo a Mes DOSC form ed a ing in, ' I of pov $\dot{\mathbf{cr}}$ 1 of of me ane hai any 501 fre 11 16 D m en นก at 111 a se us

w

of su emm

Here

quar

And a state of the
ng, pawing, fall. g the earth with krep down the ly longer, they d thunder, and aters with their of bravery perath and conrage ice, these mani. or the crack of a about their ribs, idyne to all such hed our tent at no timber near. ch we gathered ming fire.

wearied Smith up had restored to a start a start to an imble and to an imble and to an imble and to an imble and bute—a storm, perioneed. If e severities of e thunder was iring groan of ry severe. It large drops of large drops of tent,

wely morning. linty plains .--were doomed draughts take that gathers e lines of the ference in the ctions of these ne of the ev. igs, and snug the Atlantic adustry to the e of the sweet n race. But abling molten ers, arrested, ed in eternal erc, and blea. has rendered e there thou. vriads of the rimony patriman. And ie haunts of nain and tho v cannot fail in the beau. of nature to ivated lords. July. The striped with trees that ber appeared s, a cottonre all. And try, that, as carefully to lat of grass

in the Rocky Mountains, the Oregon Territory, Sc.

of sufficient size to fred our animals. Our eneninpment was 12 miles above Choteau's Island. Here was repeated, for the twentieth time, the quarrel about the relative moral merits of the company This was always a question of deep interest with the mutineers; and many were the annusing arguments adduced and insisted upon as incontestible, to prove themselves great men, pure men, and saints. But as there was much difference of opinion on many points introduced into the debate, the author will not be expected to remember all the important judgements rendered in the premises. If, however, my recollection serves me, it was adjudged, on the authority of a quotation from Shakspeare, that our distinguished leader was the only man omong us that ever saw the plains or mountains-the only one of us that ever drove an ox-wagon up the Platte-stole a horse and rifle from his employers-opened and plundered a "cache" of goods-and ran back to the States with well-founded pretensions to an "honest character." Matters of this kind being thus satisfactorily settled, we gave ourselves to the musquitors for the night. These companions of our sleeping hours were much attached to usan amiable quality that " runs in the blood ;" and not unlike the birthright virtues of aonther race in its effect upon our happiness.

It can searcely be imparting information to my readers to say that we passed asleepless night. But it is due to the gnards outside the tent, to remark, that each and every of them, manifested the most prineworthy vigilance, watchfulness, and industry, during the entire night. So keen a sense of duty dd musquito leads impart.

The next day we traveled 12 miles, and fell in with a band of buffalo. There being a quantity of wood near at hand wherewithal to cure meat, we determined to dry, in this place, what might be needed, till we should fall in with buffalo ngain beyond the hunting-grounds of the Messre. Bents. Some of the men, for this purpose, filed off to the game, while the remainder formed the encomponent. The chase was spirited and long. They succeeded, however, in bringing down two hole buffacks; and led their horses in, loaded with the choicest meat.

In preparing and jerking our meat, our man of the stolen ritle here assumed extraordinary powers in the management of affairs. Like other braves, arm in hand, he recounted the exploits of his past life, consisting of the entertainment of serious intentions to have killed some of the men that had left, had they remained with us; and, also, of how dangerous his wrath would have been in the settlements and elsewhere, had any indignity been offered to his honorable person, or his plantation; of which latter he held the fee simple title of a "squatter." On this point "let any man, or Government even," said he, "attempt to deprive me of my inborn rights, and my rifle shall be the judge between us." "Government and laws ! what are they but impositions upon the freeman." With this ebullition of wrath at the possibility that the institutions of society might demand of him a rifle, or the Government a price of a portion of the public lands in his possession be appeared satisfied that he had convinced us of his moral acumen, and sat himself down, with his well-fed and corpulent coadjutor, to slice

the meat for drying. While thus engaged, he again raised the voice of wisdom, "These demoeratic parties for the plains !! what are they l what is equality any where l A fudge." "One nmst rule; the rest olsey, and no grumbling, by G**!" The mutineers were vasily odified by these timely instructions; and the man of parts censing to speak, directed his attention to trying the meat. He, however, soon broke forth again, tound fault with every arrangement that had been made-and with his own mighty arm wrought the changes he desired. God, angels, and devils were alternately invoked for aid to keep his patience up in the trials of his "responsible station." Meanwhile he was rousing the fire, already burning ficreely, to more activity and still more, till the dropping grease blazed, and our scaffold of ment was wrapped in flames. " Take that meat off," roared the man of power. No one obeyed, and His Greatness stood still. " Take that meat off," he cried again, with the emphasis and mich of an Emperor; not deigning himself to soil his rags, by obeying his own command. No one obeyed. The meat barned rapidly. His ire waxed ed high; his teeth ground upon each other; yet, strange to record, no mortul was so much frigh-ened as to heed his command. At length his sublime forbearance had an end. The great man seized the blazing meat, in the spirit in which Napoleon seized the bridge of Lodi, dashed it upon the ground, raised the temperature of his fingers to the blistering point, and rested from his labors.

The moral sense is said to have been coëval and coëxtensive with the human race. Indeed, there are many facts to support this opinion. But a doubt is sometimes thrown over the existence of this substratum of human responsibility, by the preponderating influence of the baser passions over all the hallowed impulses of the social affections, and the desire to be just. When the bandit enters the cave of the lonely forest, filled with the fruits of his crimes, or the pirate treads the gory deck of his vessel far at sea, does not the social principle, the sentiment of right, of humanity, wither, if it ever existed there, before the often-heated furnace of habitual vice ? Nor is the case changed in the arid plains of the West .-The mind that has gloated itself on dishones acts, has wrenched from the widow and orphan the pittance of comfort that the grave has spared them, has rioted upon the corpse of every virtue that adorns our nature, finds no alleviation of its baleful propensities, when nothing but desolation and the fearful artillery of the skies oppose their manifestation. Hut still, when reason controls, who does not believe that in the composition of our mental being, there is a sentiment of moral fitness. And, indeed, in my little band there were some in whose bosoms its sacred fires burned brightly under the most harrassing difficulties, and I believe will continue to adorn their characters with its holy subduing light under the darkest sky that malevolence and misfortune will ever cast over them. Nor would I be understood to confine this tribute of my affection and good will to those that penctrated the mountains with me, and endured hardships, hunger, and thirst with me, among its desolate vallies. There were oth-ers who left the company for the Platte, Santa F6, and the States, who descrive the highest praise for their generous sentiments, and patient and manly endurance of suffering.

Three days more fatiguing travel along the bank of the Arkansas brought us to the tradingpost of the Messrs, Bents. It was about 2 o'clock in the afternoon of the 5th of July, when we came in sight of its noble battlements, and struck our caravan into a lively pace down the swell of the neighboring plain. The stray mules that we had in charge belonging to the Bents, scented their old grazing ground, and gallopped cheerfully onward. And our hearts, relieved from the auxietics that had made our camp, for weeks past, a traveling babel, leaped for joy as the gates of the fort were thrown pen ; and " welcome to Fort William"---the hearty welcome of fellow-countrymen in the wild wilderness-greeted us. Peace again-roofs again-safety again from the winged arrows of the savage-relief again from the depraved suggestions of inhumanity-bread, ah ! bread again-and a prospect of a delightful tramp over the snowy hights between me and Oregon, with a few men of true and generous spirits, were some of the many sources of pleasure that struggled with my slumbers on the first night's tarry among the hospitalities of "Fort William."

My company was to disband here—the property held in common to be divided—and ca.h individial to be left to his own resources. And while these and other things are being done, the reader will allow me to introduce him to the Great Prairie Wilderness, and the beings and matters therein contained.

CHAPTER III.

THE Great Prairie Wilderness-its Rivers and Soil-its Poole and their Territories-Chucia ass-Librickaaws-Cherokeet-Crecks-Scores and Shawnees-Scourvies -Pottawotanits-Weat-Pionkablas-Peorias and Kas-Inskias-Uniwas-Shawnees or Shawamost-Delawares-Kensut-Kickapoos-Staks and Hoze-Lovaw-Dors-Omehas-Pincais-Pweets or Shawamot-Delawar-Otes-Comanobe, remaants-Koldinau-Nandowis-es or Shout -Chippeways, and their radiitons.

This tract of country to which 1 have thought, it fitting to apply the name of the "Great Prairie Wildences," enbraces the territory lying hetween the States of Louisiana, Arkausas, and Missouri, and the Upper Mississippi on the cast, and the Black Hills, and the eastern range of the Kocky and the Cordilleras monitains on the west. One thousand miles of longitude, and two thousand miles of latitude, 2,000,000 square miles, equal to 1,289,000,000 neres of an almost unbroken plain! ! The subline Prairie Wilderness ! !

The portion of this vast region 200 miles in width, along the coast of Texas and the frontier of the States of Louisiana, Arkamsas, and Missouri, and that lying within the same distance of the Upper Mississippi in the Iowa Territory, possers a rich, deep, alluvial soil, capable of producing the most abundant crops of the grains, vegetables &c. that grow in such latitudes.

Another portion lying west of the irregular western line of that just described, 500 miles in width, extending from the mouth of St. Peters River to the Rio Del Norte, is an almost unbroken plain, destitute of trees, save here and there one scattered at intervals for many miles along the banks of the streams. The soil, except the intervals of some of the Rivers, is composed of

coarse sand and clay so thin and hard that it is difficult for travelers to penetrate it with the stakes they earry with them wherewithal to fasten their animals or spread their tents. Nevertheless it is covered thickly with an extremely nutritious grass peculiar to this region of country, the blades of which are wiry and about 2 inches in hight.

The remainder of this Great Wilderness lying three hundred miles in width along the Eastern Radices of the Black Hills and that part of the Rocky mountains between the Platte and the Arkansas, and the Cordilleras range east of the Rio Del Norte, is the arid waste usually called the ' Great American Desert,' Its soil is composed of dark gravel mixed with the sand. Some small portions of it, on the banks of the streams, are covered with tall Prairie and bunch grass ; others, with wild wormwood; but even these kinds of vegetation decrease and finally disappear as you approach the mountains. A scene of desolation searce'y equaled on the continent is this, when viewed in the dearth of mid-summer from the bases of the Hills. Above you rise in sublime confusion, mass upon mass, of shattered cliffs through which are struggling the dark foilage of stinted shrub-eedars; while below you spreads far and wide the burnt and arid desert, whose solemn silence is seldom broken by the tread of any other animal than the wolf or the starved and thirsty horse that bears the traveller across its wastes.

The principal streams that intersect the Great Prairie wilderness are the Colorado, the Brasos, Trinity, Red. Arkansas, Great Platte and the Missouri. The latter is in many respects a noble stream. Not so much so indeed for the intercourse it opens between the States and the plains, as the thestre of agriculture and the other pursuits of a densely populated and distant interior; for these plains are too barren for general cultivation. But as a channel for the transportation of heavy artillery, military stores, troops, &c., to posts that must ultimately be established along our northern frontier, it will be of the highest use. In the months of April, May, and June it is navigable for steam-boats to the Great–Falls ; but the searcity of Water during the remainder of the year, as well as the searcity of wood and coal along its banks, its steadily rapid current, its tortuous course, its falling banks, timber imbedded in the mud of its channel, and its constantly shifting sand bars, will ever prevent its waters from being extensively navigated, how great soever may may be the demand for it. In that part of it which lies above the month of the Little Missouri and the tributaries flowing into it on either side, are said to be many charming and productive vallies, separated from each other by secondary rocky ridges sparsely covered with evergreen trees; and high over all, far in the South West, West, and North West, tower into view, the ridges of the Rocky Mountains, whose inexhanstible magazines of ice and snow have from age to age supplied these valleys with refreshing springs-and the Missouri-the Great Plattethe Cohunbia-and Western Colorado rivers with their tribute to the Seas.

Lewis and Clark, on their way to Oregon in 1805, made the Portage at the Great Falls, 18 miles. feet. 19, the make 1 passing baggag the tur Rocky of the mere f Gallati in the 248 m king fr started the sul The Fork c Fork H its entr these rises i Great Mount Fork r within escape Latitu for stea spring trader But ev ning t by wa thence summ shallo in ice. it is d spect. The and C its be the F its Te of thi for the ican (abode destre ernme produ can p mout Colui Fran my r given trave north that : tance and t

At th

one;

leavi

West

deper

whie

word

hard that it is the it with the withal to fastents. Neveran extremely ion of country, about 2 inches

Iderness lying g the Eastern at part of the te and the Arast of the Rio ally called the 1 is composed d. Some small e streaois, are grass ; others, these kinds of suppear as you of desolation is this, when mer from the se in sublime hattered cliffs ark foilage of yon spreads ert, whose sole tread of any e starved and ller across its

sect the Great o, the Brasos, atte and the respects a noed for the intates and the ture and the d and distant ren for generfor the trans. stores, troops, be established e of the highlay, and June Great Falls: the remainder of wood and id current, its imber imbedits constantly nt its waters low great so. r it. In that th of the Liting into it on harming and each other by cred with ev. · in the South er into view, , whose inex. w have from ith refreshing reat Plattedo rivers with

to Oregon in cat Falls, 18 miles. In this distance the water descends 362 feet. The first great pitch is 98 feet, the second 19, the third 48, the fourth 26. Smaller rapids make up the remaininder of the descent. After passing over the Portago with their boats and baggage, they again entrusted themselves to the turbulent stream—entered the clasms of the Rocky mountains 71 miles above the upper rapids of the Falls, penetrated them 180 miles, with the mere force of their oars, against the current, to feallatin, Madison and Jefferson's Portes—and in the same manner ascended Jefferson's River 248 miles to the extreme head of navigation, making from the mouth of the Missouri whence they started 3096 miles;—429 of which tay among the subline erags and eliffs of the Mountains.

The Great Platte has a course by its Northern Fork of about 1500 miles ;---and by its Southern Fork somewhat more than that distance; from its entrance into the Missouri to the junction of these Forks about 400 miles. The North Fork rises in Wind River Mountain-north of the Great Pass through Long's range of the Rocky Mountains, in Latitude 42° North. The South Fork rises 100 miles West of James Peak and within 15 miles of the point where the Arkansas escapes from the chasms of the Mountains, in Latitude 39° North. This river is not navigable for steamboats at any season of the year. In the spring floods, the Battaux of the American Fur traders descend it from the Forts on its Forks .----But even this is so hazardous that they are beginning to prefer taking down their furs in wagons by way of the Konsas River to Westport, Missouri, thence by steam-boat to St. Louis. During the summer and autumn months its waters are too shallow to float a cance. In the winter it is bound in ice. Useless as it for purposes of navigaation, it is destined to be of great value in another respect.

The overland travel from the States to Oregon and California will find its great highway along its banks. So that in years to come when the Federal Government shall take possession of its Territory West of the Mountains, the banks of this stream will be studded with fortified posts for the protection of countless caravans of American citizens emigrating thither to establish their abode; or of those that are willing to endure or destroy the petty tyranny of the Californian Government, for a residence in that most beautiful, productive country. Even now loaded wagons can pass without serious interruption from the month of the Platte to navigable waters on the Columbia River in Oregon, and the Bay of San Francisco, in California. And as it may interest my readers to peruse a description of these routes given me by different individuals who had often traveled them, I will insert it. "Land on the north side of the mouth of the Platte; follow up that stream to the Forks, 400 miles; in this distance only one stream where a raft will be needed, and that near the Missouri; all the rest fordible. At the Forks, take the north side of the North one ; 14 days travel to the the Black Hills ; thence leaving the river's bank, strike off in a North West direction to the Sweet-water branch, at " Independence Rock," (a large rock in the plain on which the old trappers many years ago carved the word " Independence" and their own names ; oval

in form ;) follow up the Sweetwater 3 days; cross it and go to its head; eight or ten day's travel this; then cross over westward to the head waters of a small creek running Southwardly into the Platte, thence westward to Big Sandy creek 2 days, (this creek is a large stroam coming from Wind river Mountains in the North ;) thence 1 day to Little Sandy creek-thence westward over 3 or 4 creeks to Green River, (Ind in name Sheetskadee,) strike it at the mouth of Horse ereck-follow it down 3 days to Pilot Bute; thence strike westward one day to Hams Fork of Green River-2 days up Hams Fork-thenco West one day to Muddy Branch of Great Bear River-down it one day to Great Bear Riverdown this 4 days to Soda Springs; turn to the right up a valley a quarter of a mile below the Soda Springs; follow it up in a North West direction 2 days to its head; there take the left hand valley leading over the dividing ridge ; 1 day over to the waters of Snake River at Fort Hall ; thence down snake River 20 days to the junction of the Lewis and Clark Rivers-or 20 days travel westwardly by the Mary's River-thence through a natural and easy passage in the California Mountains to the navigable waters of the San Joiquin -a noble stream emptying into the Bay of San Francisco." The Platte therefore when considered in relation to our intercourse with the habitable countries on the Western Ocean assumes an unequaled importance among the streams of the Great Prairie Wilderness! But for it, it would be impossible for man or beast to travel those arid plains, destitute alike, of wood, water and grass, save what of each is found along its course. Upon the head water, of its North Fork too is the only way or opening in the Rocky Mountains at all practicable for a corriage road through them. That traversed by Lewis and Clark is covered with perpetual snow; that near the debouchure of the South fork of the river is over high, and nearly impassable precipices ; that traveled by myself farther south, is, and ever will be impassable for wheel carriages. But the Great Gap, nearly on a right line between the mouth of Missouri and Fort Hall on Clark's River-the point where the trails to California and Oregon diverge-seems designed by nature as the great gateway between the nations on the Atlantic and Pacific seas.

The Red River has a course of about 1,500 miles. It derives its name from a reddish color of its water, produced by a rich red earth or marl in its banks, far up in the Prairie Wilderness. So abundantly is this mingled with its waters during the spring freshets, that as the floods retire they leave upon the lands they have overflowed a deposit of half an inch in thickness. Three hundred miles from its mouth commences what is called "The Raft," a covering formed by drift-wood, which conceals the whole river for an extent of about 40 miles. And so deeply is this immense bridge covered with the sediment of the stream, that all kinds of vegetable common in its neighborhood, even trees of a considerable size, are growing upon it. The annual inundations are said to be cutting a new channel near the hills. Steamboats ascend the river to the Rait, and might go fifty leagues above, if that obstruction were removed Above this latter point the river is said to be embarrassed by many rapids, shallows, falls, and sandbars. Indeed, for 700 miles its broad bed is represented to be an extensive and perfect sand bar; or rather a series of sand bars; among which during the summer months, the water stands in ponds. As you approach the mountains, however, it becomes contracted within narrow limits over a gravelly bottom, and a swift, clear, and abundant stream. The waters of the Red River are so brackish when low, as to be unif for common use.

The Trinity River, the Brazos, and the Rio Colorado, have each a course of about 1200 miles, rising in the plains and mountains on the North and Northwest side of Texas, and running South Southeast into the Gulf of Mexico.

The Rio Bravo del Norte bounds the Great Prairie Wilderness on the South and South-west. It is 1650 miles long. The extent of its naviga-tion is little known. Lieutenant Pike remarks in regard to it, that "for the extent of four or five hundred miles before you arrive near the mountains, the hed of the river is extensive and a perfect sand bar, which at a certain season is dry, at least the waters stand in ponds, not affording sufficient to procure a running course. When you come nearer the mountains, you find the river contracted, a gravelly bottom and a deep navigable stream. From these circumstances it is evident that the sandy soil imbibes all the waters which the sources project from the mountains, and renderr the river in dry seasons less navigable five hundred miles, than 200 from its source," Perhaps we should understand the lieutenant to mean that 500 miles of sand har and 200 miless immediately by ... w its source being taken from its whole course, the remainder, 950 miles, would be the length of its navigable waters.

The Arkansas, ofter the Missouri, is the most considerable river of the country under consideration. It takes its rise in that elester of secondary mountains which lie at the caster - base of the Anahuac Ridge, in latitude 41° North-80 or 90 miles North-west of James Peak. It runs about 200 miles-first in a southerly and then in a southeasterly direction among these mountain ; at one time along the most charming valleys and at another through the most awful chasms-till it rushes from them with a foaming current in latitude 39° North. From the place of its debouchure to its entrance into the Mississippi is a distance of 1981 miles; its total length 2173 miles. About 50 miles below, a tributary of this stream, called the Grand Saline, a series of sand-bars commence and run down the river several hundred miles. Among them, during the dry season, the water stands in isolated pools, with no apparent current. But such is the quantity of water sent down from the mountains by this noble stream in the time of the annual freshets, that there is sufficient depth even upon these bars, to float large and heavy boats; and having once passed these obstructions, they can be taken up to the place where the river escapes from the crags of the mountains. Boats intended to ascend the river, should start from the mouth about the 1st of February. The Arkansas will be useful in conveying munitions of war to our southern frontier. In the dry season, the waters of this river are strongly impregnated with salt and nitre.

There are about 135,000 Indians inhabiting the tions that this country is a suitable dwelling-place Great Provie Wilderness, of whose social and civil for a race of men which is passing from the sayage

1

condition, manners and customs, &c. I will give a brief account. And it would seem natural to commence with those tribes which reside in what is called " The India Territory ;" a tract of coun-try bounded south by the Red River, east by the States of Arkansas and Missouri-on the northeast and north by the Missouri and Punch Rivers, and west by the western limit of habitable country on this side of the Rocky Mountains. This the National Government has purchased of the indigenous tribes at specific prices ; and under treaty stipulations to pay them certain annuities in cash, and certain others in facilities for learning the useful arts, and for acquiring that knowledge of all kinds of truth which will, as is supposed, in the end excite the wants-create the industry-and confer upon them the happiness of the civilized state.

These benevolent intentions of Government, however, have a still wider reach. Soon after the English power had been extinguished here, the enlightened men who had raised over its ruins the temples of equal justice, began to make efforts to restore to the Indians within the colonies the few remaining rights that British injustice had left within their power to return; and so to exchange property with them, as to secure to the several States the right of sovereignty within their several limits, and to the Indians, the functions of a sovereign power, restricted in this, that the tribes should not sell their lands to other person or body corporate, or civil authority, beside the Government of the United States; and in some other respects restricted, so as to preserve peace among the tribes, prevent tyranny, and lead them to the greatest happiness they are capable of enjoying.

And various and runnerous were the efforts made to raise and ameliorate their condition in their old haunts within the precincts of the States. But a total or partial failure followed them all. In a few eases, indeed, there seemed a certain prospect of final success, if the authorities of the States in which they resided had permitted them to remain where they were. But as all experience tended to prove that their proximity to the whites induced among them more vice than virtue; and as the General Government, before any attempts had been made to elevate them, had become obligated to remove them from many of the States in in which they resided, both the welfare of the Indians, and the duty of the Government, urged their colonization in a portion of the western domain, where, freed from all questions of conflicting sovercignties, and under the protection of the Union, and their own municipal regulations, they might find a refuge from those influences which threatened the annihilation of their race.

The "Indian Territory" has been selected for this purpose. And assuredly if an inextanustible soil, producing all the necessarice of life in greater abundance, and with a third less labor than they are pool aced in the Atlantic States, with excellent water, fi to groves of timber growing by the streams, rocky cliffs rising at convenient distances for use among the deep allwidl plains, mines of iron and lead ore and coal, lakes and springs and streams of salt water, and innumerable quantities of buffalo ranging through their lands, are sufficient indications that this country is a suitable dwelling-place for a trace of men which is passing from the sware to the been w people, years, the jur 'Tho

emigra the Te

erect fence ers of a horses port te vision of the thems necess not or behind encou and ha Not great | fer up than t gested and it vield, tion o tue. most ruters each f State Gener to that

> tribes vernn to ho Terri the I tende place was | ble tr squa from and conr tem west tribe prop T Ter Ka the Pu The Sta inc me 5,5 clu Ch Cr Se

the

Pi

An

..... cc. I will give m natural to reside in what tract of couner, cast by the on the north-Punch Rivers, itable country is. This the d of the indiunder treaty lities in cash. rning the use-wledge of all posed, in the dustry-and the civilized

Government, oon after the here, the enits ruins the ake efforts to onics the few lice had left to exchange the several their several ns of a sovetribes should body corporvernment of respects reg the tribes, the greatest

the efforts condition in the States. icm all. In rtain prosof the States hem to reexperience the whites virtue ; and y attempts come obliie States in of the Inent, urged vestern do. conflicting on of the tions, they ecs which

elected for xhaustible in greater than they excellent e streams, es for use treams of of buffalo nt indicaing-place a savage

to the civilized condition, the Indian Territory has || 142; the Ottowas, 240; the Shawnees, 823; the been well chosen as the home of these unfortunate people. Thither the Government, for the last thirty years, has been endeavoring to induce those within the jurisdiction of the States to emigrate.

The Government purchase the land which the emigrating tribes leave-giving them others within the Territory ; transport them to their new abode ; creet a portion of their dwellings; plough and fence a portion of their fields; furnish them teachers of agriculture, and implements of husbandry, horses, cattle &c.; creet school houses, and support teachers in them the year round; make provision for the subsistence of those who, by reason of their recent emigration, are unable to subsist. themselves; and do every other act of benevolence necessary to put within their ability to enjoy, not only all the physical comforts that they left behind them, but also every requisite facility and encouragement to become a reasoning, cultivated, and happy people.

Nor does this spirit of liberality stop here. The great doctrine that Government is formed to confer upon its subjects a greater degree of happiness than they could enjoy in the natural state, has suggested that the system of hereditary chieftancies, and its dependant evils among the tribes, should yield, as circumstances may permit, to the ordination of nature, the supremacy of intellect and virtue. Accordingly it is contemplated to use the most efficient means to abolish them-making the rulers elective-establishing a form of government in each tribe, similar in department and duties to our State Governments, and uniting the tribes under a General Government, like in powers and functions to that at Washington.

And it is encouraging to know that some of the tribes have adopted this system; and that the Government of the Union has been so far encouraged to hope for its adoption by all those in the Indian Territory, that in 1837 orders were issued from the Department of Indian affairs, to the Superintendent of Surveys, to select and report a suitable place for the Central Government. A selection was accordingly made of a charming and valuable tract of land on the Osage river, about 7 miles square; which, on account of its equal distance from the northern and southern line of the Territory, and the beauty and excellence of the surrounding country, appears in every way adapted to its con-templated use. It is a little over 16 miles from the western line of Missouri. Any member of those tribes that come into the confederation, may own

property in the district, and no other. The inalgenous, or native tribes of the Indian Territory, are-the Osages, about 5,510; the Kauzaus or Caws, 1,720; the Omahas, 1,400; the Otoc and Missouri, 1,600; the Pawnee, 10,000; Puncah, 800; Quapaw, 600-making 21,660.-The tribes that have emigrated thither from the States, are-the Choctaw, 15,600. This estimate includes 200 white men, married to Choctaw women, and 600 negro slaves. The Chickasaws, 5,500; the Cherokees, 22,000. This estimate includes 1,200 negro slaves, owned by them. The Cherokees (including 900 slaves) 22,000; the Creeks (including 393 negro slaves) 22,500; the Senecas and Shawnees, 461 ; the Seminoles, 1,600; the Pottawatamies, 1,650; the Weas, 206; the Piankashas, 157; the Peorias and Kaskaskias' ernment, similar to the Constitution of the Uni-C

Delawares, 921; the Kickapoos, 400; the Sanks, 600; the lowas, 1,000. It is to be understood that the numbers assigned to the emigrant tribes represent only those portions of them that have actually removed to the Territory. Large numbers of several tribes are still within the borders of the States. It appears from the above tables, then, that 72,900 have had lands assigned them; and, abating the relative effects of births and deaths among them in increasing or diminishing their numbers, are actually residing in the Territory .---These, added to 21,000 of the indigenous thes, amount to 94,860 under the fostering care of the Federal Government, in a fertile and delightful country, 600 miles in length from north to south, and east and west from the frontier of the Republie to a.e deserts of the mountains.

The Choetaw country lies in the extreme south of the Territory. Its boundaries are: on the south, the Red River, which separates it from the Republic of Texas; on the west, by that line running from the Red River to the Arkansas River, which separates the indian American Territory from that of Mexico; on the north, by the Arkansas and the Canadian Rivers; and on the cast, by the State of Arkansas. This tract is eapable of producing the most abundant crops of the small grains, Indian corn, flax, hemp, tobacco, cotton, &c. The western portion of it is poorly supplied with timber; but all the distance from the Arkansas frontier westward, 200 miles, and extending 160 miles from its northern to its southern boundary, the country is capable of supporting a population as dense as that of England.-19,200,000 acres of soil suitable for immediate settlement, and a third as much more to the westward that would produce the black locust in ten years after planting, of sufficient size for fencing the very considerable part of it which is rich enough for agricultural purposes will, doubtless, sustain any increased population of this tribe that can reasonably be looked for during the next 500 vears.

They have suffered much from sickness incident to settlers in a new country. But there appear to be no natural causes existing, which, in the known order of things, will render their location permanently unhealthy. On the other hand, since they have become somewhat inured to the change of climate, they are quite as healthy as the whites near them; and are improving in civilization and comfort ; have many large farms ; much live stock, such as horses, mules, cattle, sheep, and swine; three flouring-mills, two cotton-gins, eighty-eight looms, and two hundred and twenty spinning-wheels ; carts, wagons, and other farming utensils. Three or four thousand Choctaws have not yet settled on the lands assigned to them. A part of these are in Texas, between the rivers Brazos and Trinity, 300 in number, who located themselves there in the time of the general emigration; and others in divers places in Texas, who emigrated thither at various times, twenty, thirty, and forty years ago. Still another band continues to reside cast of the Misissippi.

The Choetaw Nation, as the tribe denominates itself, has adopted a written constitution of Govted States. Their Declaration of Rights secures to all ranks and sects equal rights, liberty of conscience, and tria, by jury, &c. It may be altered or amended by the National Council. They have divided their country into four judicial districts. Three of them annually elect nine, and the other thirteen, members of the National Assembly. They meet on the first Monday in October annually; organize by the election of a Speaker, the necessary clerks, a light-horseman, (sergeant-at-arms,) and door-keeper ; adopt bylaws, or rules for their governance, while in session; and make other regulations requisite for the systematic transaction of business. The journals are kept in the English language; but in the progress of business are read off in Choc. taw. 'The preliminary of a law is, "Be it en-acted by the General Council of the Choctaw Nation."

By the Constitution, the Government is conposed of four departments, viz : Legislative, Ex-Three judges ceutive, Judicial, and Military. are cleeted in each district by popular vote, who hold inferior and superior courts within their res-pective districts. Ten light-horse men in each district perform the duties of sherifls. An act has been passed for the organization of the militia. Within each judicial district an officer is elected denominate i a chief, who holds his office for the term of four years. These chiefs have honorary scats in the National Council. Their signatures are necessary to the passage of a law. If they veto an act, it may become a law by the concurrence of two-thirds of the Council. Thus have the influences of our institutions began to tame and change the savages of the western wilderness.

At the time when the lights of religion and science had scarcely begun to dawn upon themwhen they had searcely discovered the clouds of ignorance that had walled every avenue to rational life-even while the dust of antiquated barbarism was still hanging upon their garments-and the night of ages of sloth and sin held them in its cold embraces-the fires on the towers of this great temple of civil freedom arrested their slum-bering facultics—and they read on all the holy battlements, written with beams of living light, "All men are, and of right ought to be, free and equal." This teaching leads them. It was a pillar of fire moving over the silent grave of the past-culightening the vista of coming yearsand, by its winning brightness, inviting them to rear in the Great-Prairie wilderness, a sanctuary of republican liberty-of equal laws-in which to

deposite the ark of their own future well being, The Chickasaws have become merged in the Choctaws. When they sold to the Government their lands cast of the Mississippi, they agreed to furnish themselves with a home. This they have furnish themselves with a home. This they have done in the western part of the Choetaw country, for the sum of \$530,000. It is called the Chickasaw district; and constitutes an integral part of the Choetaw body politic in every respect, except that the Chickasaws, like the Choctaws, receive and invest for their own sole use, the annuities and other moneys proceeding from the sale of their lands cast of the Mississippi.

The treaty of 1830 provides for keeping 40

the President of the United States, for the term of 20 years. Also, the sum of \$2,500 is to be applied to the support of three teachers of schools among them for the same length of time. There is, also, an unexpei ded balance of former annuitics, amounting to about \$25,000, which is to be applied to the support of schools, at twelve different places. School-houses have been crected for this purpose, and paid for, out of this fund. Also, by the treaty of 1825, they are entitled to an annuity of \$6,000, for the support of schools within the Choctaw District.

lar p

of er

com T

each

two

of v

okee

first

whie

Cou

peop to th

they

law

The

low upp is n

may

seve

the

And

whe

Lig

ties

hory

con

ven

to ji

18-

nu

cd

Uni

in I

Als

pre

18

suj

ins

in

ad vi

wl

th

ar

e

P

it

ir

d

e

8

The treaty of the 24th of May, 1834, provides that \$3,000 annually, for fiftcen years, shall be applied, under the direction of the Sceretary of War, to the education of the Chickasaws. These people have become very wealthy, by the ecssion of their lands cast of the Mississippi to the United States. They have a large fund applicable to various objects of civilization ; \$10,000 of which is, for the present, applied to purposes of education.

The country assigned to the Cherokees is bounded as follows : beginning on the north bank of Arkansas River, where the Western line of the State of Arkansas crosses the River ; thence North 7° 35' West, along the line of the State of Arkansas, 77 miles to the South West corner of the State of Missouri; thence North along the line of Missouri, eight miles to Sencea River; thence West along the Southern boundary of the Senceas to Neosho River; thence up said River to the Osage lands ; thence West with the South boundary of the Osage lands, 2881 miles ; thence South to the Creek lands, and East along the North line of the Crecks, to a point about 43 miles West of the State of Arkansas, and 25 miles North of Arkansas River; thence South to Verdigris River, thence down Verdigris to Arkansas River; thence down Arkansas River to the mouth of Neosho River; thence South 53° West one mile; thence South 18° 19' West 33 miles ; thence South 4 miles, to the junction of the North Fork and Canadian Rivers; thenee down the latter to the Arkansas; and thence down the Arkansas, to the place of beginning.

They also own a tract, described, by beginning at the South East corner of the Osage lands, and running North with the Osage line, 50 mles; thence East 25 miles to the West line of Missouri; thence West 25 miles, to the place of beginning.

They own numerous Salt Springs, three of which are worked by Cherokees. The amount of Salt manufactured is probably about 100 bushels per day. They also own two Lead Mines.-Their Salt Works and Lead Mines are in the Eastern portion of their country. All the settlements yet formed are there also. It embra-ees about 2,500,000 acres. They own about 20,000 head of cattle, 3,000 horses, 15,000 hogs, 600 sheep, 110 wagons, often several ploughs to one farm, several hundred spinning wheels, and 100 looms. Their fields are enclosed with rail fences. They have creeted for themselves good log dwellings, with stone chimneys and plank floors. Their houses are furnished with plain tables, chairs, and bedsteads, and with table and kitchen furniture, nearly or quite equal to the dwellings of white people in new countries .--Choctaw youths at school, under the direction of They have seven native merchants, and one regu-

for the term of 00 is to be apers of schools time. There former annuiwhich is to be twelve differ. en crected for s fund. Also, tled to an an. schools within

834, provides years, shall be Secretary of asaws. These by the cession to the United licable to va-0 of which is, f education. herokees is e north bank stern line of iver : thence the State of est corner of th along the neca River ; ndary of the p said River th the South iles; thence st along the at about 43 sas, and 25 ence South digris to Ar. as River to South 53° l' West 33 junction of ers; thence and thence ginning. y beginning lands, and

, 50 mles; of Misson. e of begin.

s, three of amount of 00 bushels Mines are in the ll the set. It embra. wn about ,000 hogs, ploughs to heels, and with rail lves good nd plank plain ta. table und ul to the untries. one regu.

lar physician, beside several "quacks." Houses of entertainment, with neat and comfortable accommodations, are found among them.

Their settlements are divided into four districts ; each of which elects for the term of two years, two members of the National Council-the title of which is, "The General Council of the Cher-okee Nation." By law, it meets annually on the first Monday in October. They have three chiefs, which till lately, have been chosen by the General Conneil. Hereafter, they are to be cleeted by the people. The approval of the Chiefs is necessary to the passage of a law; but an act upon which; they have fixed their veto, may become a law by a vote of two thirds of the Conneil.-The Council consists of two branches. The lower, is denominated the Committee, and the upper, the Council. The concurrence of both is necessary to the passage of a law. The Chiefs may call a Council at pleasure. In this, and in several other respects, they retain in some degree the authority common to hereditary Chiefs. Two Judges belong to each district, who hold courts when necessary. Two officers, denominated Light-horsemen, in each district perform the dutics of Sheriffs. A company of six or seven Lighthorsemen, the leader of whom is styled Captain, constitute a National Corps of Regulators, to prevent infractions of the law, and to bring offenders to justice.

It is stipulated in the treaty of the 6th of May, 1823, that the United States will pay \$2,000 annually to the Cherokees for 10 years, to be expended under the direction of the President of the United States, in the education of their children, in their own country, in letters and mechanic arts. Also \$1,099 toward the purchase of a printingpress and types. By the treaty of December 29, 1835, the sum of \$150,090 is provided for the support of common schools, and such a literary institution of a higher order as may be established in the Indian country. The above sum is to be added to an education fund of \$50,000 that previously existed, making the sum of \$200,000, which is to remain a permanent school fund, only the interest of which is to be consumed. The application of this money is to be directed by the Cherokce Nation under the supervision of the President of the United States. The interest of it will be sufficient constantly to keep in a boarding school two hundred children; or eight hundred, if boarded by their parents.

The country of the Creeks joins Canadian River and the lands of the Choctaws on the South, and the Cherokee lands on the East and North. Their Eastern limit is about 62 miles from North to South. Their Western limit the Mexican boundary.

Their country is fertile, and exhibits a healthy appearance; but of the latter Creek Emigrants who reached Arkansus in the Winter and Spring of 1837, about 200 died on the road ; and before the first of October succeeding the arrival, about 3,500 more fell victims to bilious fevers. In the same year, 300 of the earlier emigrants died,-They own Salt Springs, cultivate corn, vegetables, &c., spin, weave and sew, and follow other pursuits of civilized people. Many of them have These people, also, are in some measure civil-large stocks of cattle. Before the erops of 1837 had been gathered, they had sold corn to the fields enclosed with rail fences, and raise corn and

amount of upwards of \$39,000; and vast quan itics still remained unsold. Even the Emigrants who arrived in their country during the winter and spring, previous to the cropping season of 1837, broke the turf, fenced their fields, raised their crops for the first time on the soil, and sold their surplus of corn for \$10,000. They have two native merchants.

The civil government of this tribe is less perfeet than that of the Cherokees. There are two lands; the one under McIntosh, the other under Little Doctor. That led by the former, brought with them from their old home written laws which they enforce as the laws of their band. That under the latter made written laws after their arrival. Each party holds a General Conneil. The members of each are hereditary chiefs, and a class of men called Councilors. Each of these great bands are divided into lesser ones; which severally may hold courts, try civil and criminal causes, sentence, and execute, &c. Laws, however, are made by the General Councils only --and it is becoming customary to entertain trials of eases before these bodies, and to detail some of their members for executioners. The Legislative, Judicial, and Executive departments of their Government are thus becoming strangely united in one.

The treaty of the 6th March, 1832, stipulates that an annuity of \$3,000 shall be expended by the United States, under the direction of the President, for the term of twenty years, in the education of their children. Another \$1,000 by the treaty of the 14th of February, 1833, is to be annually expended during the pleasure of Congress, for the same object, under the direction of the President.

In location and government, the Seminoles are merged in the Creeks. In the spring of 1836, about 400 of them emigrated from the East, and settled on the North tork of Canadian River. In October, 1837, they were reduced by sickness nearly one-half. During these awful times of mortality among them, some of the dead were deposited in the hollows of the standing and fallen trees, and others, for want of these, were placed in a temporary enclosure of boards, on the open plains. Guns and other articles of property were often buried with the dead, according to ancient custom. And so great is said to have been the terror of the time, that, having abandoned themselves awhile to their wailings around the burial places of their friends, they fled to the Western deserts, till the pestilence subsided. Of the 2,023 emigrants who had reached their new homes prior to October 1832, not more than 1,600 remained alive.

The Senecas consist of three bands, to wit: Senecas 200, Senecas and Shawanoes 211, Mohawks 50; in all 461. The lands of the Senecas proper adjoin those of the Cherokees on the South, and, abutting on the Missouri border, the distance of 13 miles, extend North to Neosho River. The lands of the mixed band of Senecas and Shawanoes, extend North between the State of Missouri and Neosho River, so far as to include 60,000 acres.

vegetables sufficient for their own use. They own about 800 hores, 1200 eattle, 13 yoke of oxen, 200 hogs, 5 wagons, and 67 ploughs—dwell in neat, hewed log enhins creeted by themselves, and farnished with bedsteads, chairs, tables, &e., of their own manufacture; and own one grist and saw-mill, creeted at the expense of the United States.

The country of the Osuges lies North of the Western portion of the Cherokee lands, commencing 25 miles West of the State of Missouri, and thence, in a width of 50 miles extends westward as far as the country can be inhabited. In 1817, they numbered 10,500. Wars with the Siorr, and other causes, have left only 5,500. About half the tribe reside on the eastern portion of their lands (the residue in the Cherokee country, in two villages on Verdigris River.

This tribe has made scarcely any improvement. Their fields are small and hadly fenced. Their huts are constructed of poles inserted in the ground, bent together at the top, and covered with bark, mats, &c., and some of them with huffalo and elk skins. The fire is placed in the centre, and the smoke escapes through an aperture at the top. These huts are built in villages, and crowded together without order or arrangement, and destitute of furniture of any kind, except a platform raised about two feet upon stakes set in the ground. This extends along the side of the hut, and may serve for a seat, a table, or a bedstead. The leggings, and moccasins for the feet, are seldom worn, except in cold weather, or when they are traveling in the grass. These, with a temporary garment fastened about the loins, and extending downward, and a buffalo robe or blanket thrown loosely around them, constitute the sole ward-robe of the males and married females. The unmarried females wear also a strip of plain cloth eight or nine inches wide, which they throw over one shoulder, draw it over the breasts, and fasten under the opposite arm.

The Osage, were, when the whites first knew them, brave, warlike, and in the Indian sense of the term, in affluent circumstances. They were the hardiest and fiercest enemics of the terrible Sioux. But their independent spirit is gone; and they have degenerated into the miserable condition of insolent, starving thieves. The Government has been, and is making the most generous efforts to elevate them. The treaty of 1825 provides, "that the President of the United States shall employ such persons to aid the Osages in their agricultural pursuits, as to him may seem expedient." Under this stipulation, \$1,200 an. nually have been expended, for the last fifteen years. This bounty of the Government, however, has not been of any permanent benefit to the tribe. The same treaty of 1825, required fiftyfour sections of land to be laid off and sold under the direction of the President of the United States, and the proceeds to be applied to the edu. cation of Osage children. Early in the year 1838, Government made an arrangement by which they were to be paid \$2 per acre, for the whole tract of fifty-four sections, 34,560 acres. This commutation has secured to the Osage tribe, the sum of \$69,129 for education ; a princely fund for 5,510 individuals. Government hered. itary chieftaincies.]

The band of Quapaws, was originally con-nected with the Osuges. Their lands lie immediately north of the Senecas and Shawanoes, and extend north between the State of Missouri on the cast, and Neosho River on the west, so far as to include 96,000 acres. Their country is southeast of, and near to the country of the Osages. Their habits are somewhat more improved, and their circumstances more comfortable, than those of the last named tribe. They subsist by industry at home, cultivate fields enclosed with rail fences, and about three-fourths of them have erected for themselves small log dwellings with chimneys. Unfortunately for the Quapaws, they settled on the lands of the Senceas and Shawanoes, from which they must soon remove to their own. A small band of them, forty or fifty in number, have settled in Texas; and about thirty others live among the Choctaws.

The Pottawatamies, in emigrating to the West, have unfortunately been divided into two bands. One thousand or fifteen hundred have located themselves on the Northeast side of the Missouri River, 210 miles from the country designated by Government as their permanent residence. Negotiations have been had to effect their removal to their own lands, but without success. About fifteen hundred others have settled near the Sauks. on the Mississippi, and manifest a desire to re-main there. The country designated for them lies on the sources of the Osage and Neosho rivers. It commences sixteen nules and four chains West of the State of Missouri-and in a width of twenty-four miles extends West two hundred miles. By the treaty of 1833, they are allowed the sum of \$70,000 for purposes of education and the encouragement of the useful arts. Also by the same treaty, is secured to them the sum of \$150,000, to be applied to the crection of mills, farm-houses, Indian houses, and blacksmiths' shops; to the purchase of agricultural implements, and live stock, and for the support of physicians, millers, farmers, and blacksmiths, which the President of the United States shall think proper to appoint to their service.

¹⁷The Weas and Piankashas are bands of Mianis. Their country lies north of the Pottawatanies, adjoins the State of Missouri on the east, the Shawanees on the north, and the Porias and Kaskaskas on the west—160,000 acres. These people own a few cattle and swine. About one-half of their dwellings are constructed of logs; the remainder of bark, in the old native style. Their fields are enclosed with rails ; and they enliver eorie and vegetables sufficient for a conibirable subisistence. The Piankasha band is less inproved than the Weas. The former have a field of about 50 acres, made by the Governent. The latter have made their own improvements.

The Peorias and Kaskaskias are also bands of the Miamis. Their land lies immediately west of the Weas; adjoins the Shawanoes on the north, and the Ottowas on the west. They own 96,000 acros. They are improving, live in log-houses, have small fields generally cuclosed with railfences, and own considerable numbers of cattle and swine.

The lands of the Ottowas lie immediately west of the Peorias and Kaskaskias, and south of the Shawanoes, 'The first band of emigrants received se of ath indianal POSSR a third m Los ty Mys o with day in a

36

40

go fer

ga ha

in

th

riginally conands lie imme. hawanocs, and of Missouri on west, so far as untry is sonthof the Osages. improved, and ble, than those st by industry ith rail fences, ve crected for ith chimneys, wy settled on twances, from heir own. A number, have v others live

to the West. to two bands. have located the Missouri lesignated by idence, Ne. their removal cess. About ar the Sanks, desire to reted for them Neosho rivd four chains d in a width two hundred are allowed of education larts. Also 1 the sum of ion of mills, blacksmiths implements, physicians, ich the Preik proper to

of Miamis, dunnics, adthe Shawa-Kaskaskias ople own a df of their remainder remainder ' tields are e corn and ubsistence, than the t 50 acres, ave made

bands of ly west of he north, m 96,000 og-houses, with railof cattle

tely west h of the received 36,000 acres, and one which arrived subsequently, 40,000 acres, adjoining the first. They all live in good log-cahins, have fields enclosed with railfences, raise a comfortable supply of corn and garden vegetables, are beginning to raise wheat, have horses, eartie and swine, a small grist-mill in operation, and many other conveniences of life that indicate an increasing desire among them to seek from the soil, rather than the chase, the means of life. About 5,000 Uttowas, residing in Michigan, are soon to be removed to their bretheren in the Territory. The country of the Ottowas lies upon the western verge of the contemplated Indian settlement, and consequently opens an unfimited range to the westward. Their Government is based on the old system of Indian

Immediately on the north of the Weas and Piankashas, the Peorias and Kaskaskias and Ottowas, lies the country of the Shawnees, or Shawanoes. It extends along the line of the State of Missouri north 28 miles to the Missouri River at its junction with the Konzas, thence to a point 60 miles on a direct course to the lands of the Kauzaus, thence south on the Kauzaus line 6 miles; and from these lines, with a breadth of about 19 miles to a north and south line, 120 miles west of the State of Missouri, containing 1,600,000 acres. Their principal settlements are on the north-castern corner of their country, between the Missouri border and the Konzas River. Most of them live in neat-hewed log-cabins, erected by themselves, and partially supplied with furniture of their own manufacture. Their fields are inclosed with rail-fences, and sufficiently large to yield plentiful supplies of corn and culinary vegetables. They keep cattle and swine, work oxen, and use horses for draught, and own some ploughs, wagons and earts. They have a saw and grist-mill, erected by Government at an expense of about \$8,000. This, like many other emigrant tribes, is much scattered. Besides the two bands on the Neosho, already mentioned, there is one on Trinity River, in Texas, and others in divers places.

Under the superintendence of Missionaries of various denominations, these people are making coniderable progress in Education and the Mechanic Arts. They have a Printing-Press among them, from which is issued a monthly periodical, cutitled the "Shanwawnone Kesauthwau"—Shawanoe Sun.

The lands of the Delawares lie north of the Shawanoes, in the forks of the Konzas and Mis. sonri Rivers; extending up the former to the Kanzaus lands, thence north 21 miles, to the north, cast corner of the Kanzaus survey, up the Missouri 23 miles in a direct course to Candoment Leavenworth, thence with a line westward to a point 10 miles north of the north-east corner of the Kanzaus survey, und then in a slip not more than 10 miles wide, it extends westwardly along the northern boundary of the Kanzaus, 210 miles from the State of Missouri.

They live in the castern portion of their country, near the junction of the Konzas and Missouri furniture in them in 1825, 36 sections, or furniture in them; inclose their fields with rail fences; keep cattle and hogs; apply horses to draught; use oxen and ploughs; cultivate corn and garden vegetables sufficient for use; have lit is said, will scarcely sell at any price, so utterly

commenced the culture of wheat ; and own a grist and saw-mill, crected by the United States, Some of these people remain in the Lake country ; a few are in Texas ; about 100 reside on the Choetaw bands near Arkansas. These latter have acquired the State of Arkansas. These latter have acquired the languages of the Cumanches, Keaways, Paw-, ces, &z., and are extensively employed as interpreters by traders from the Indian Territory. The Treaty of September, 1829, provides that 36 acctions of the lowest end within the district at that time ceded to the United States, be selected and sold, and the proceeds applied to the support of Schools for the caluention of Delaware children. In the year 1828, the Delawares agreed to a commutation of \Re^2 per acre, which secures to them an Education Fund of \$16,000.

The country of the Kauzaus lies on the Konzas River. It commences 60 miles west of the State of Missouri, and thence, in a width of 30 miles, extends westward as far as the plains can be inhabited. It is well watered and timbered; and, in every respect, delightful. They are a lawless, dissolute race. Formerly they committed many depredations upon their own traders, and other persons ascending the Missouri River. But. being latterly restrained in this regard by the United States, they have turned their predatory operations upon their red neighbors. In langnage, habits and condit on in life, they are, in effect, the same as the O ages. In matters of Peace and War the two tribes are blended. They are virtually one People.

Like the Osages, the Kanzans are ignorant and wretched in the extreme; uncommonly servile, and easily managed by the white men who reside among them. Almost all of them live in villages of straw, bark, flag and carth buts. These latter are in the form of a cone; wall two feet in thickness, supported by wooden pitlars within. Like the other huts, these have no floor except the earth. The fire is built in the centre of the interior area. The smoke escapes at an opening in the apex of the cone. The door is a mere hole, through which they crawl, closed by the skin of some animal suspended therein. They cultivate small patches of corn, beans and melons. They dig the ground with hocs and sticks. Their fields generally are not fenced. They have one, however, of 300 acres, which the United States six years ago plonghed and fenced for them. The principal Chiefs have log-houses built by the Government Agent.

It is encouraging, however, to know that these miserable creatures are beginning to yield to the elevating influences around them. A Missionary has induced some of them to leave the villages, make separate settlements, build log-houses, &c. The United States have furnished them with four yokes of oxen, one wagon, and other means of cultivating the soil. They have succeeded in stealing a large number of horses and mules; own a very few hogs; no stock cattle. By a treaty formed with them in 1825, 36 sections, or 23,010 acres, of good land were to be selected and sold to educate Kanzaus children within their Territory. But proper care not having been taken in making the selection, 9,000 acres only have been sold. The remaining 14,040 acres of the tract, worthless is it. Hence only \$11,250 have been realized from this munificent appropriation. By the same treaty, provision was made for the application of \$600 per annuun, to aid them in Agriculture.

The Kickapoo lands lie on the north of the Delawares; extend up the Missonri river 30 miles direct, thence westward about 45 miles, and thence south 20 miles to the Delaware line, embracing 768,000 acres.

They live on the southeastern extremity of their lands, near Cantonmeut Leavenworth. In regard to civilization, their condition is similar to that of the Peorias. They are raising a surplus of the grains, &c,-have eattle and hogs-\$700 worth of the latter, and 340 head of the former from the United States, in obedience to treaty stipulations; have about 30 yoke of oxen-11 yoke of them purchased chiefly with the produce of their farms; have a saw and grist mill, creeted by the United States. Nearly one-half of the tribe are unsettled and scattered-some in Texas, others with the southern tribes, and still others ranging the mountains. The treaty of October 24, 1832, provides that the United States shall pay \$500 per annum for 10 successive years, for the support of a school, purchase of books, &c. for the benefit of the Kickapoo tribe on their own lands. A school house and teacher have been furnished in conformity with this stipulation. The same treaty provides \$1,000 for labor and improvements on the Kiekapoo lands.

The Sauks, and Reynards or Foxes, speak the same language, and are so perfectly consolidated by intermarriages and other ties of interest, as, in fact, to be one nation. They formerly owned the northwestern half of the State of Illinois, and a large part of the State of Missouri. No Indian tribe, except the Sionx, has shown such daring intrepidity and such implacable hatred towards other tribes. Their cumity, when once excited, was never known to be appeased, till the arrow and tomahawk had for ever prostrated their focs. For centuries the prairies of Illinois and Iowa were the theatre of their exterminating prowess; and to them is to be attributed the almost entire destruc. tion of the Missouris, the Illinois, Cahokias, Kas-kaskias, and Peorias. They were, however, steady and sincere in their friendship to the whites; and many is the honest old settler on the borders of their old dominion, who mentions with the warmest feelings, the respectful treatment he has received from them, while he cut the logs for his cabin, and ploughed his "potato patch" on that lonely and approtected frontier.

Like all the tribes, however, this also dwindles away at the approach of the whites. A saddening fact. The Indian's bores nust enrich the soil, before the plough of civilized man can open it.— The noble heart, educated by the tempest to endure the last pang of departing file without a eringe of a muscle; that heart, educated by his condition to love with all the powers of being, and to hate with the exasperated malignity of a demon; that heart, educated by the voice of its own existence —the sweet whisperings of the streame—the boly flowers of spring—to trust in, and adore the Great producing and sustaining Cause of itself, and the broad world and the lights of the nper skies, must

sturdy plant of the wilderness droops under the encryating culture of the garden. The Indian is buried with his arrows and bow,

In 1832 their friendly relations with their white neighbors were, I believe, for the first time, seriouiously interrupted. A treaty had been formed between the chiefs of the tribe and commissioners, representing the United States, containing, among other stimulations, the sale of their lands north of the Rock River, &c., in the State of Illinois .-This tract of country contained the old villages and hurial places of the tribe. It was, indeed, the sanctuary of all that was venerable and sacred among them. They wintered and summered there long before the date of their historical legends, And on these flowering plains the spoils of warthe loves of early years-every thing that delights man to remember of the past, clung closely to the tribe, and made them dissatisfied with the sale. Black-Hawk was the principal chief. He, too, was unwilling to leave his village in a charming glen, at the mouth of Rock River, and increased the dissatisfaction of his people by declaring that "the white chiefs had deceived himself and the other contracting chiefs" in this, " that he had never, and the other chiefs had never consented to such a sale as the white chiefs had written, and were attempting to enforce upon them." They dug up the painted tomahawk with great enthusiasm, and fought bravely by their noble old chief for their beautiful home. But, in the order of nature, the plough must bury the hunter. And so it was with this truly great chief and his brave tribe.— They were driven over the Mississippi to make room for the marshalled host of veteran husband. men, whose strong blows had leveled the forests of the Atlantic States; and yet unwearied with planting the rose on the brow of the wilderness, demanded that the Prairies also should yield food to their hangry sickles.

The country assigned them as their permanent residence, adjoins the southern boundary of the the Kickapoos, and on the north and northeast the Missouri river. They are but little improved .--Under treaty stipulations, they have some few houses and fields made for them by the United States, and are entitled to more. Some live stock has been given them, and more is to be furnished. The main body of the Sauks, usually denominated the Sauks and Foxes, estimated at 4,600 souls, reside on the Iowa river, in Iowa Territory. They will ultimately be removed to unappropriated lands adjoining those already occupied by their kindred within the Indian Territory. Both these bands number 12,100. By the treaty of Prairie du Chien of 1830, the Sauks are entitled to \$500 a year for the purposes of education. By treaty of September, 1836, they are entitled to a school-master, a farmer, and blacksmith, as long as the United States shall deem proper. Three com-.ortable houses are to be creeted for them; 200 acres of prairie land fenced and ploughed; such agricultural implements furnished as they may need for five years; one ferry-boat; 205 head of cattle; 100 stock hogs; and a flouring mill.-These benefits they are receiving ; but are making an improvident use of them.

producing and "sustaining Cause of itself, and the broad world and the lights of the upper skies, must fatten the com-hills of a more civilized race ! The with the Missouri river on the northeast, and the ops under the The Indian is

ith their white t time, serioni. en formed bemmissioners, ining, among ands north of of Illinois .--old villages s, indeed, the and sacred nunared there ical legends. poils of warthat delights closely to the with the sale. ef. He, too, a charming and increased eclaring that iself and the • that he had consented to written, and cm." They rent enthusi. old chief for er of nature, nd so it was ave tribe .--pi to make in husband. he forests of aried with wilderness, d yield food

permanent lary of the ortheast the nproved,some few the United live stock furnished. nominated) souls, re. y. They ated lands r kindred ese bands rairie du o \$500 a treaty of a school. ng as the ree comcm; 200 ed; such icy may head of mill.-making

00 acres e Sanks, and the great Nemaha river on the north. Their condition is similar to that of the Sauks. The aid which they have received, and are to receive from the Government, is about the same in proportion to their numbers. The village of the Sauks and lowas, are within two miles of each other.

The Otoes, are the descendants of the Missouris, with whom they united after the reduction of the latter tribe by the Sanks and Foxes. They claim a portion of land lying in the fork between Mis-souri and Great Platte rivers. The Government of the United States understand, however, that their lands extend southward from the Platte down the Missouri to Little Nemaha river, a distance of about forty miles; thence their southern boundary extends westward up Little Nemaha to its source, and thence due West. Their western and northern boundaries are not particularly defined. Their souther boundary is about twenty-five miles North of the Iowa's land. By treaty, such of their tribe as are related to the whites, have an interest in a tract adjoining the Missouri river, and extending from the Little Nemalia to the Great Nemaha, a length of about twenty-eight miles, and ten miles

wide. No Indians reside on this tract. The condition of this people is similar to that of the Osages and Kauzaus. The United States Government has fenced and ploughed for them 130 acres of land. In 1838, they cultivated 300 acres of corn. They own six ploughs, furnished by Government. Their progenitors, the Missouris, were, when the French first knew the country, the most numerous tribe in the vicinity of Saint Louis. And the great stream, on whose banks they reside, and the State which has risen upon their hunting grounds when the race is extinct, will bear their name to the generations of coming time. They are said to have been an energetic and thrifty race, before they were visited by the small pox and the destroying vengeance of the Sauks and Foxes. The site of their ancient village is to be seen on the north bank of the river, honored with their name, just below where Grand river now enters it. Their territory embraced the fertile country lying a considerable distunce along the Missouri, above their village-and down to the mouth of the Osage, and thence to the Mississippi. The Osages consider them their inferiors, and treat them oftentimes with great indignity.

The Omahas own the country north of the month of the Great Platte, The Missouri river is considered its northeastern limit; the northern and western boundary are undefined. This tribe was formerly the terror of their neighbors. They had, in early times, about one thousand warriors, and a proportionate number of women, and children. But the small pox visited them in the year 1802, and reduced the tribe to about three hun-dred souls. This so disheartened those that survived, that they burnt their village and became a wandering people. They have at last taken possession again of their country, and built a village on the southwest bank of the Missouri, at a place chosen for them by the United States. Their huts are constructed of earth, like those of the Otoes. A treaty made with them in July, 1839, provides that an annuity of \$500 shall be paid to them in agricultural implements, for ten years thereafter, and longer if the President of the United States thinks proper. A blacksmith also, ing North of the Great Platte river.

is to be furnished them for the same length of time. Another treaty obligates the United States to plough and fence one hundred acres of land for them, and to expend for the term of ten years, \$500 nnnually, in educating Omaha children.

The Puncahs or Ponsars, are the remnant of a nation of respectable importance, formerly living upon Red river, of Lake Winnipeg, Having been nearly destroyed by the Sioux, they removed to the west side of the Missouri river, where they built a fortified village, and remained some years; but being pursued by their ancient enemies, the Sioux, and reduced by continual wars, they joined the Omahas, and so far lost their original character, as to be undistinguishable from them. They however, after a while, resumed a separate existence, which they continue to maintain. They reside in the northern extremity of the Indian Territory. Their circumstances are similar to those of the Pawnees.

The Pawnees own an extensive country, lying west of the Otocs and Omahas, on the Great Platte river. Their villages are upon this stream, and its lower tributaries. They are said to have about 2500 warriors. Among them are still to be found every custom of old Indian life. The earth hut-the sealping knife-the tomahawkand the scalps of their foce, dangling from the posts in their smoky dwellings-the wild warcrics-the venerated medicine bag, with the caluumet of peace-the sacred wampum, that records their treatics-the feasts and dances of peace, and of war-those of marriage, and of sacrifice-the moccasins, and leggins, and war-caps, and horrid paintings-the moons of the year, as March, the 'worm moon,' April the 'moon of plants,' May the 'moon of flowers,' June the 'hot moon,' July the 'buck moon,' August the 'sturgeon moon,' September the 'corn moon, October the 'traveling moon,' November the 'beaver moon,' December the 'hunting moon,' January the 'cold moon,' February the 'snow moon ;' and in reference to its phrases, the "dead moon," and "live moon;" and days are counted by 'sleeps,' and their years by 'snows.' In a word, the Pawnees are as yet unchanged by the enlightening influences of knowledge and religion. The philanthropy of the United States Government, however, is putting within their reach every inducement to improvement. By treaty, \$2,000 worth of agricultural implements are to be furnished them annually, for the term of five years or longer, at the discretion of the President of the United States; also, \$1,000 worth of live stock, whenever the President shall believe them prepared to profit thereby ; also \$2,000 annually, to be expended in supporting two smitheries, with two smiths in each ; for supplying iron, steel, &c., for the term of ten years; also four grist mills, propelled by horse power; also four farmers during the term of five years. Also, the sum of \$1,000 annually, for ten years, is to be allowed for the support of schools among them.

These are the emigrant and native Indians within the 'Indian Territory," and their several conditions and circumstances, so far as I have been able to learn them. The other Indians in the Great Prairie Wilderness will be briefly noticed under two divisions-those living South, and those livThere are living on the head waters of Red river, and between that river and the Rio Bravo del Norte, the remains of twelve different trikes-ten of which have an average population of two humdred souls; none of them number more than four hundred. The Carankonas and Tetaus or Cumanches, are more numerous. The former live about the Bay of St. Remard. They were always inimical to the Maxienas and Spaniards; never would succumb to their authority, or receive their religious teachers. And many hard battles were fought in maintaining their independence in these respects. In 1817, they amounted to about three thousand individuals; of which six hundred were warriors.

The Cumanches are supposed to be twenty thousand strong. They are a brave, vagrant tribe, and never reside but a few days in a place; but travel north with the buffalo in the summer, and as winter comes on, return with them to the plains west of Texas. They traverse the immense space of country extending from the Trinity and Brazos to the Red River, and the head waters of the Arkansas, and Colorado of the west, to the Pacifie Ocean, and thence to the head streams of the Missouri, and thence to their winter haunts. They have tents, made of neatly dressed skins, in the form of cones. These, when they stop, are pitched so as to form streets and squares. They pitch and strike these tents in an astonishingly short space of time. To every tent is attached two pack-horses, the one to carry the tent, and the other the polished cedar poles, with which it is spread. These loaded in a trice-the saddle horses harnessed in still less time-twenty thousand sayages--men, women, children, warriors and chiefsstart at a signal whoop, travel the day, again raise their city of tents to rest and feed thenaselves and animals, for another march.

Thus passes life with the Cumanches. Their plains are covered with buffalo, elk, deer, and wild horses. It is said that they drink the blood of the buffalo warm from the veips. They also cat the liver in its raw state, using the gall as sauce. The dress of the women is a long loose robe that reaches from the chin to the ground, made of deer skin dressed very neatly, and painted with figures of different colors and significations. The dress of the men is close pantaloons, and a hunting-shirt or frock made of the same beautiful material. They are a warlike and brave race, and stand in the relation of conquerors among the tribes in the south. The Spaniards of New Mexico are all acquainted with the strength of their enemy, and their power to punish those whom they hate. For many are the scalps and death dances among these Indians, that testify of wars and tomahawks which have dug tombs for that poor apology of European extraction. They are exceedingly fond of stealing the objects of their enimies' affection. Female children are sought with the greatest avidity, and adopted or married. " About sixty years ago," as the tale runs, "the daughter of the Governor-General at Chihuahua, was stolen by them. The father immediately pursued, and by an agent after some weeks had elapsed, purchased her ransom. But she refused to return to her parents, and sent them these words : 'That the Indians had tattooed her face according to their style of beauty-had given her to be the wife of a young man by whom she believed herself enciente—that her husband treated her well, and reconciled her to his mode of life—that she would be made more unhappy by returning to her father under these circumstances, than by remaining where she was.' She continued to live with her husband in the nation, and raised a family of children.''

There are the remains of fifteen or twenty tribes in that part of the Great Prairie Wilderness north of the Great Platte, and north and west of the Indian Territory. They average about 800 cach. The Sioux and the small-pox have reduced them thus.

The Knisteneau chiefly reside in the British possessions along the northern shores of Lake Superior. Some bands of them have established themselves south of halitude 49 degrees North, near the head waters of these branches of Red River of Lake Winnipeg, which rise south of the sources of the Mississippi. They are moderate in stature, well proportioned, and of great activity. Maekenzie remarks that their countenances are trank and agreeable—that the females are wellformed—and their features are more regular and comely than those of any other tribe he saw upon the continent. They are warlike—number about 3,000; but the Sionx are annihilating them.

The Sioux claim a country equal in extent to some of the most powerful empires of Europe.— Their boundaries "commence at the Prairie des Chiens, and ascend the Mississippi on both sides to the river De Corbeau, and up that to its source; from thence to the sourcers of the St. Peters, thence to the 'Montaigne de la Prairie,' thence to the Missouri, and down that river to the Omaluss, thence to the sources of the river Des Moins, and thence to the place of beginning." They also claim a large territory south of the Missouri.

The country from Rum River to the River de Corbeau is claimed by them and the Chippeways, and has been the source of many bloody encounters for the past 200 years. These Indians have conquered and destroyed immense numbers of their race. They have swept the banks of the Missouri from the Great Falls to the mouth of Great Platte and the plains that lie north of the latter stream, between the Black Hills and the Mississippi. They are divided into six bands, viz : the Menowa Kontong, which resides around the falls of St. Anthony, and the lower portion of St. Peter's River; the Washpetong, still higher on that stream; the Sussetong, on its head waters and those of Red River, of Lake Winnipeg; the Yanktons of the North, who rove over the plains on the borders of the Missouri valley south of the sources of the St. Peter's ; the Youktons Ahnah, who live on the Missouri near the entrance of James River; the Tetons Ilrules; Tetons Okandandas; Tetons Minnekincazzo, and Tetons Sahone, who reside along the banks of the Missouri from the Great flend northward to the villages of the Ricearces. Theirs is the country from which is derived the coloring matter of that river. The plains are strongly impregnated with Glauber salts, alum, copperas, and sulphur. In the spring of the year immense bluffs fall in the stream; and these, together with the leachings from these medicated prairies, give to the waters their mud color, and purgative qualities.

These bands comprise about 28,000 souls. They

well, and she would her father emaining with her family of

enty tribes iess north est of the 800 cach. reed them

e British Lake Su. stablished es North. s of Red th of the moderate activity. are well. gular und aw upon er ubout em. extent to urope.-rairie des oth sides s source : s, thence e to the Omahas, ins, and hey also ouri. River de peways, encounus have ibers of of the jouth of 1 of the und the ds, viz : ind the n of St. her on waters g; the) plains of the Ahnah, nce of Okan. ns Sa. issouri iges of which The r øelts. ú _≦ of ; and medi.

The lean parts of the buffalo are cut into thin slices, dried over a slow fire, in the sun, or by exposing it to frost-pounded fine, and then, with a portion of berries, mixed with an equal quantity of fat from the humps and brisket, or with marrow, in a boiling state, and sowed up tightly in sacks of green hide, or packed closely in baskets of wieker work. This "pemican," as they call it, will keep for several years. They also use much of the wild rice-avena fatua-which grows in great abundance on the St. Peter's, and among the lakes and head streams of Red River, of Winnipeg, and in other parts of their territory. It grows in water from four to seven feet deep with a muddy bottom. The plant rises from four to cight feet above the surface of the water, about the size of the red cane of Tennessee, full of joints, and of the color and texture of bull-rushes; the stalks above the water, and the branches which bear the grain, resemble oats. To these strange grain fields the wild duck and geese resort for food in the summer. And to prevent it from being devoured by them, the Indians tie it, when the kernel is in the milky state, just below the head, into large bunches. This urrangement, prevents these birds from pressing the heads down within their reach. When ripe, the Indians pass among it with canoes lined with blankets, into which they bend the stalks, and whip off the grain with sticks; and so abundant is it, that un expert squaw will soon fill a canoe. After being gathered, it is dried and put into skins or baskets for use. They boil or parch it, and cat it in the winter season with their pemican. This plant is found no farther south than Illinois, no farther east than Sandusky Bay, and north nearly to Hudson's Bay. The rivers and takes of the Sioux and Chippeway country are said to produce annually several million bushels of it. It is equally as nutritious and palatable as the Carolina rice. Carver also says that the St. Peters flows through a country producing spontaneously all the necessaries of life in the greatest abundance. Besides the wild rice, he informs us that every part of the valley of that river "is filled with trees bending under their loads of plums, grapes, and apples the meadows with hops, and many sorts of vegetables-while the ground is stored with edible roots, and covered with such amazing quantities of sugar-maple, that they would produce sugar enough for any number of inhabitants."

subsist upon buffido mer '. and the wild fruits of

their forests. 'The form. , is prepared for winter,

and for traveling use, in the following manner :-

Mr. Carver seems to have been, to say the least. rather an enthusiastic admirer of nature; and although later travelers in the country of the Naudowessies (Sioux) have not lsen able to find grouped within it all the fruits and flowers of an Eden; yet that their lands lying on the Missis. sippi, the St. Peters, and the Red Rivers, produce a luxuriant vegetation, groves of time timber separated by open plains of the rich wild grasses, and by lakes and streams of pure water well stored with fish ; and that there are many valuable edible roots there; and the whortleberry, blackberry, wild pumb and crab-apple ; other and later trayclers have seen and declared; so that no doubt can be entertained that this talented and victori. ous tribe possess a very desirable and beautiful | that of the outer one without. Thus arrayed,

country. A revolted band of the Sioux called Osinipoilles, live near the Rocky Mountains upon the Sascatchiwine River, a pleasant champaign country, abounding in game. They subsist by by the chase, and the spoils of war. Their numby the chase, and the spoils of war. Their num-ber is estimated to be 8,000. Their dwellings are neat conical tents of tanned buffalo skins.

The Chippewyansor Chippeways, were supposed by Lewis and Clark to inhabit the country lying between the 60th and 65th parallels of north latitude, and 100 and 110 degrees of west longitude. Other authorities, and I believe the more correct, assert that they also occupy the head waters of the Mississippi, Ottertail and Leach, De Corbeau and Red Rivers, and Winnipeg lake. They are a numerous tribe, speak a copious language, are timorous, vagrant, and selfish ; stature rather low ; features coarse; hair lank, and not infrequently a sunburnt brown ; women more agreeable (and who can doubt the fact) than the men; but have an awkward side-at-a-time gait; which proceeds from their being accustomed, nine months in the year, to wear snow-shoes, and drag sledges of a weight from 200 to 400 pounds. They are entirely submissive to their husbands; and for very triffing causes are treated with such cruelty as to produce death. These people betroth their children when quite young ; and when they arrive at puberty the ceremony of marriage is performed; that is, the bridegroom pays the market price for his bride, and takes her to his lodge, not " for better or for worse," but to put her away and take another when he pleases. Plurality of wives is customary among them. They generally wear the hair long. The braves sometimes clip it in fantastic forms. The women always wear it of great length, braided in two queues, and dangling down the back. Jealous husbands sometimes despoil them of these tresses. Both sexes make from one to four bars of lines upon the forchead or cheeks, by drawing a thread dipped in the proper color beneath the skin of those parts.

No people are more attentive to comfort in dress than the Chippeways. It is composed of decrand fawn skins, dressed with the hair on, for the win-ter, and without the hair for summer wear. The male wardrobe consists of shoes, leggins, frock and cap, &c. The shoes are made in the usual moccasin form, save that they sometimes use the green instead of the tanned hide. The leggins are made like the legs of pantaloons unconnected by a waistban.1. They reach to the waist; and are supported by a belt. Under the list a small piece of leather is drawn, which serves as an apron before and behind. The shoes and leggins are sewed together. In the former are put quantitics of moose and reindeer hair ; and additional pieces of leather as socks. The freek or hunt. ing-shirt is in the form of a peasant's frock. When girded around the waist it reaches to the middle of the thigh. The mittens are sewed to the sheeves, or suspended by strings from the shoulders. A kind of tippet surrounds the neek. The skin of the deer's head furnishes a curious covering to the head ; and a robe made of several deer or fawn skins sewed together, covers the whole. This dress is worn single or double, as circumstances suggest; but in winter the hair side of the undersuit is worn next the person, and

the Chippeway will lay himself down on the ice, in the middle of a lake, and repose in comfort; and when rested, and discucumbered of the snowdrifts that have covered him while asleep, he mounts his snow-shoes, and travels on without fear of frosts or storm. The dress of the women dillers from that of men. Their leggins are tied below the knee; and their frock or chemise extends down to the ankle. Mothers make these garments large enough about the shoulders to hold an infant; and when traveling carry their little ones upon their backs next the skin.

Their arms and domestic apparatus, in addition to gams, &c., obtained from the whites, are bows and arrows, fishing-nets, and lines made of green deer skin thongs, and nets of the same material for eatching the beaver, as he escapes from his lodge into the water; and sledges and snow-shoes. The snow-shoes are of very superior workmanship. The inner part of the frame is straight ; the outer one is curved; the ends are brought to a point, and in front turned up. This frame done, they are neatly placed with light thongs of deer skin. Their sledges are made of red fir-tree boards, neatly polished and turned up in front. The means of sustaining life in the country claimed by these Indians are abundant ; and if sufficient forethought were used in laying in food for winter, they might live in comparative comfort. The woodless hills are covered with a moss that sustains the deer and moose and reindeer; and when boiled, forms a gelatinous substance quite ac. ceptable to the human palate. Their streams and takes are stored with the greatest abundance of valuable fish. But although more provident than any other Indians on the continent, they often suffer severely in the dead of winter, when, to prevent death from cold, they flee from their lishing stations to their seanty woods.

They are superstitious in the extreme. Almost every action of their lives is influenced by some whinisical notion. They believe in the existence all a good and evil spirit, that rule in their several departments over the fortunes of men; and in a state of future rewards and punishments. They have an order of priests who administer the rites of their religion-offer sacrifices at their solemn feasts, &c. They have conjurors who cure discases-as rheumatism, flux and consumption.

" The notion which these people entertain of the creation is of a very singular nature. They believe that at first the earth was one vast and entire occan, inhabited by no living creature except a mighty Bird, whose eyes were fire, whose glances were lightning, and the flapping of whose wings was thunder. On his descent to the ocean, and touching it, the earth instantly arose, and remained on the surface of the waters. This omnipotent Bird then called forth all the variety of animals from the earth except the Chippeways, who were produced from a dog. And this circumstance occasions their aversion to the flesh of that animal, as well as the people who cat it. This extraordinary tradition proceeds to relate that the great Bird, having finished his work, made an arrow, which was to be preserved with great care and to remain untouched; but that the Chippeways were so devoid of understanding as to carry it away; and the sacrilege so enraged the great Bird that he has never since appeared."

" They have also a tradition among them that they originally came from another country, inhabited by very wicked people, and had traversed a great lake, which was narrow, shallow and full of islands, where they had suffered great miseryit being always winter, with ice and deep snow. At the Coppermine River, where they had made the first land, the ground was covered with cop. per, over which a body of earth had since been collected to the depth of a man's hight. They believe, also, that in ancient times, their ancestors lived till their feet were worn out with walking, and their throats with eating. They describe a deluge when the waters spread over the whole earth, except the highest mountains, on the tops of which they preserved themselves. They believe that immediately after their death they pass into another world, where they arrive at a large river, on which they embark in a stone canoe; and that a gentle current bears them on to an extensive lake, in the centre of which is a most beautiful island; and that in view of this delightful abode they receive that judgement for their conduct during life which determines their final state and unalterable allotment. If their good actions are declared to predominate, they are landed upon the island, where there is to be no end to their happiness; which, however, to their notion, consists in an eternal enjoyment of sensual pleasure and carnal gratification. But if there be bad actions to weigh down the balance, the stone canoe sinks at once, and leaves them up to their chins in water, to behold and regret the reward enjoyed by the good, and eternally struggling, but with unavailing endeavors, to reach the blissful island from which they are excluded for ever."

It would be interesting, in closing this notice of the Great Prairie wilderness, to give an account of the devoted Missionaries of the various denominations who are laboring to cultivate the Indian in a manner which at once bespeaks their good sense and honest intentions. But as it would require more space and time than can be devoted to it merely to present a skeleton view of their multifarious doings, I shall only remark, in passing, that they appear to have adopted, in their plan of operations, the principle that to civilize these people, one of the first steps is to create and gratify those physical wants peculiar to the civilized state; and also, that the most successful means of civilizing their mental state, is to teach them a languago which is filled with the learning and sciences and the religion which have civilized Europe, that they may enter at once and with the fullest vigor ioto the immense harvests of knowledge and virtue which past ages and superior races have prepared for them.

CHAPTER IV.

FORT WILLIAM-in STRUCTURE, OWNERS, People, Animais, Business, Adventures, and Hazardis-A. Divsion-A. March -Fort El Paelta-Trappers and Wiskey-A. Genus-An Adventurous Troquois-A. Kentuckian-Horset and Servaul-A. Trafe-A. Start-Arkansas and Country-Walfano Mou talus-Greeks-Ken Walfaun-A Plague of United Start-Arkansas and Country-Walfano Mou talus-Greeks-Ken Walfaun-A Plague of United Start-Arkansas - Eutran-e of the Rocky Mountain-A Vale.

FORT WILLIAM or Bent's Fort on the north side of the Arkansas 80 miles north by east from Taos in the Mexican dominions, and about 160 miles from the mountains, was crected by gentlemen in

owners in 1832, for put Spaniards of Santa Fe a Cheyenne and Cumanche of a parallelogram, the ne of which are about 15 western 100 feet in leng seven fect in thickness a or eighteen feet in hig through a large gatew. which swing a pair of in the north-west and sou cylindrical bastions, abo 30 fect in hight. The for the use of the cam command the fort and t interior area is divided and the larger of them portion. It is nearly a story houses, the well, are on the north side ; ranges of one-story hou smith shop, the gate, a the place of business. servants have their sl ments, and here are th the Indians in the seas numbers and barter, an guardianship of the loaded with grape, and this area a passage lea wall and the one-story vard, which occupies within the walls. Th inules, &c. to repose i dations at night. Be and adjoining the wal strongly built, and la 15 of those large vehi veying the peltries thence to the post. mer renders it necess.

> The walls of the fe are constructed of ac mented together with floors of the building moistened and beater lets; the upper floors the roofs of all are n the same material, c transverse timbers co of the houses being fine promenade in th charming climate. in the business of th to be about 60. F charge of one of the ing to market the I gathered at the fort them new stocks o Another party is e meat in the neighbo in guarding the a daily food on the bar party still, under trader, goes into s trade. One or more onother of these par post defend it and company, &c. Er

sun

owners in 1832, for purposes of trade with the Spaniards of Santa Fe and Taos, and the Eutaw. Cheyenne and Cumanche Indians. It is in the form of a parallelogram, the northern and southern sides of which are about 150 feet, and the castern and western 100 feet in length. The walls are six or seven feet in thickness at the base, and seventeen or eighteen feet in hight. The fort is entered through a large gateway on the eastern side, in which swing a pair of immense plank doors. At the north-west and south-east corners stand two cylindrical bastions, about 10 feet in diameter and 39 feet in hight. These are properly perforated for the use of the cannon and small arms; and command the fort and the plains around it. The interior area is divided into two parts. The one and the larger of them occupies the north-eastern portion. It is nearly a square. A range of two story houses, the well, and the blacksmith shop are on the north side; on the west and south are ranges of one-story houses ; on the east the blacksmith shop, the gate, and the outer wall. This is the place of business. Here the owners and their servants have their sleeping and cooking apartments, and here are the storehouse. In this are the Indians in the season of trade gather in large numbers and barter, and trade, and buy, under the guardianship of the carronades of the bastions loaded with grape, and looking upon them. From this area a passage leads between the eastern outer wall and the one-story houses, to the caral or cavyyard, which occupies the remainder of the space within the walls. This is the place for the horses, mules, &c. to repose in safety from Indian depredations at night. He ond the caral to the west and adjoining the wall, is the wagon-house. It is strongly built, and large enough to shelter 12 or 15 of those large vehicles which are used in conveying the peltries to St. Louis, and goods thence to the post. The long drought of summer renders it necessary to protect them from the sun.

The walls of the fort, its bastions and houses, are constructed of adobics or unburnt bricks, ce. mented together with a mortar of elay. The lower floors of the building are made of clay a little moistened and beaten hard with large wooden niallets; the upper floors of the two-story houses and the roofs of all are made in the same way and of the same material, and are supported by heavy transverse timbers covered with brush. The tops of the houses being flat and graveled, furnish a fine promenade in the moonlight evenings of that charming climate. The number of men employed in the business of this establishment is supposed to be about 60. Fifteen or twenty of them in charge of one of the owners, are employed in taking to market the Buffalo robes, &c. which are gathered at the fort, and in bringing back with them new stocks of goods for future purchases. Another party is employed in hunting buffalo meat in the neighboring plains; and still another in guarding the animals while they cut their daily food on the banks of the river. And another party still, under command of an experienced trader, goes into some distant Indian camp to trade. One or more of the owners, and one or onother of these parties that chances to be at the post defend it and trade, keep the books of the company, &c. Each of these parties encounters daunted, mounted quickly, and drove his horse at

dangers and hardships from which persons within the borders of civilization would shrink,

The country in which the fort is situated is in a manner the common field of several tribes upfriendly alike to one another and the whites. The Eutaws and Chevennes of the mountains near Santa Fé, and the l'awnees of the Great Platte, come to the Upper Arkansas to meet the buffalo in their annual migrations to the north; and on the trail of these animals follow up the Cumanches. And thus in the months of June, August and September, there are in the neighborhood of these traders from fifteen to twenty thousand savages ready and pant. ting for plunder and blood. If they engage in bat ! tling out old causes of contention among themselves, the Messrs. Hents feel comparatively safe in their solitary fortress. But if they spare each other's property and lives, there are great anxieties at Fort William; every hour of day and night is pregnant with danger. These untameable savages may drive beyond reach the buffalo on which the garrison subsists ; may begint the fort with their legions and cut off supplies; may prevent them from feeding their animals upon the plains; may bring upon them starvation and the knawing their own flesh at the door of death ! All these are expectations which as yet the ignorance alone of the Indians of the weakness of the Post, prevents from becoming realities. But at what moment some chieftain or white desperado may give them the requisite knowledge, an uncertainty around which are assembled at Fort William many well grounded fears for life and property. Instances of the daring intrepidity of the Cu-

manches that occurred just before and after my arrival here, will serve to show the hazards and dangers of which I have spoken. About the middle of June, 1839, a band of sixty of them under cover of night crossed the river and concealed theniselves among the bushes that grow thickly on the bank near the place where the animals of the establishment feed during the day. No sentinel being on duty at the time, their presence was unobserved; and when morning came the Mexican horse-guard mounted his horse, and with the noise and shoutings usual with that class of servants when so employed, drove his charge out of the fort; and riding rapidly from side to side of the rear of the band, urged them on and soon had them nibbling the short dry grass in a little valc within grape shot distance of the guns of the bastions. It is customary for a guard of animals about these trading-posts to take his station beyond his charge; and if they stray from each other, or attempt to stroll too far, to drive them together, and thus keep them in the best possible situation to be hurried hastily to the earal, should the Indians, or other evil persons, swoop down upon them. And as there is constant danger of this, his horse is held by a long rope, and grazes around him, that he may be mounted quickly at the first alarm for a re-treat within the walls. The faithful guard at Bent's on the morning of the disaster I am relating, had dismounted after driving out his animals, and sat upon the ground watching with the greatest fidelity for every call of duty ; when these 50 or 60 Indians sprang from their hiding-places, ran upon the animals, yelling horribly, and attempted to drive them across the river. The guard, however, nothing full speed among them. The mules and horses hearing his voice amidst the frightning yells of the savages, immediately started at a lively pace for the fort ; but the Indians were on all sides, and bewildered them. The guard still pressed them onward, and called for help; and on they rushed. despite the efforts of the Indians to the contrary. The battlements were covered with men. They shouted encouragement to the brave guard-" On. ward, onward," and the injunction was obeyed, He spurred his horse to his greatest speed from side to side, and whipped the hindermost of the band with his leading rope. He had saved every animal : he was within 20 yards of the open gate : he fell: three arrows from the bows of the Cumanches had cloven his heart. And relieved of him, the lords of the quiver gathered their prey, and drove them to the borders of Texas, without injury to life or limb. I saw this faithful guard's grave. He had been buried a few days. The wolves had been digging into it. Thus 40 or 50 mules and horses, and their best servant's life, were lost to the Messrs. Bents in a single day. I have beer informed also that those horses and uniles, which my company had taken great pleasure in recovering for them in the plains, were also storen in a similar manner soon after my departure hom the post; and that gentlemen owners were in hourly expectation of an attack upon the fort itself.

The same liability to the loss of life and property attends the trading expeditions to the encampments of the tribes.

An anecdote of this service was related to me. An old trapper was sent from this fort to the Eutaw camp, with a well assorted stock of goods, and a body of men to guard them. After a tedious march among the snows and swollen streams and deeliv. itics of the mountains, he came in sight of the village. It was situated in a sunken valley among the hidcously dark cliffs of the Eutaw mountains, And so small was it, and so deep, that the overhanging hights not only protected it from the blasts of approaching winter, but drew to their frozen embrace the falling snows, and left this valley its grasses and flowers, while their own awful heads were gliatering with perpetual frosts. The traders encamped upon a small sy ell of land that overlooked the smoking wigwams, and sent a deputation to the elucit to parley for the privilege of opening a trade with the tribe. They were received with great haughtiness by those monarcles of the wilderness, and were asked " why they had dared enter the Entaw mountains without their permission." Being answered that they "had traveled from the fort to that place in order to ask their highnesses permission to trade with the Eastaws; ' the principal cluef replied, that no permission had been given to them to come there, nor to remain. The interview ended ; and the traders returned to their eamp with no very pleasant anticipations as to the result of their expedition .--Their baggage was placed about for breastworks; their animals drawn in nearer, and tied firmly to stakes; and a patrol guard stationed, as the evening shut in. Every preparation for the attack, which appeared determined upon on the part of the Indians, being made, they waited for the first ray of day--that signal of dreadful havoe among all the tribes-with the determined anxiety which | wards heaven, and then round upon the ground ;

fills the bosom, sharpens the sight, nerves the arm, and opens the car, to the slightest rustle of a leaf, so remarkably, among the grave, self-possessed, and brave traders of the Great Prairie and Mountain Wilderness. During the first part of the night, the Indians hurrying to and fro through the village-their war speeches and war dances and the painting their faces with red and black, in alternate stripes, and an occasional scout warily approaching the camp of the whites indicated an appetite for a conflict that appeared to fix with prophetic certainty the fate of the traders. Eight hundred Indians to fifty whites, was fearful odds. The morning light streamed faintly up the East at last. The traders held their rilles with the grasp of dying men. Another and another beam kindied on the dark blue vault, and one by one quenched the stars. The silence of the tomb rested on the world. They breathed heavily, with teeth set in terrible resolution. The hour-the moment -had arrived. Behind a projecting ledge the dusky forms of three or four hundred Entaws mdulated near the ground, like herds of bears intent on their prey. They approached the ledge, and for an instant lay flat on their faces, and motion. Two or three of them gently raised their loss. heads high enough to look over upon the camp of the whites. The day had broken over half the tirmament ; the rifles of the traders were leveled from behind the baggage, and glistened faintly; a crack-a wheop-a shout-a rout! The scalp of one of the peepers over the ledge bad been bored by the whistling lead from one of the the riflesthe chief warrior had fallen. The Indians retreated to their camp, and the whites retained their position; each watching the other's movements. The position of the traders was such as to command the country within long rifle-shot on all sides .-The Indians, therefore, declined an attack. The numbers of their focs, and perhaps some prudential consideration as to having an advantageous location, prevented the traders from making an Well would it have been for them had assault. they continued to be careful. About 9 o'clock, the warlike appearances gave place to signs of peace. Thirty or forty unarmed Indians, dennded of clothing and of paint, came towards the camp of the traders singing, and dancing, and bearing the Sacred Calumes, or Great Pine of Peace, A chief bore it who had acted as lieutenant to the warrior that had been shot. Its red marble bowl, its stem broad and long, and carved into hierologlyphies of various colors and significations, and adorned with feathers of beautiful birds, wi + soon recog. nized by the traders, and scenred the bearer and his attendants a reception into their camp. Both parties seated themselves in a great circle; the pipe was filled with tobacco and herbs from the venerated medicine hag; the well-kindled coal was reverently placed upon the bowl ; its sacred stem was then turned towards the heavens to invite the Great Spirit to the solemn assembly, and to implore his aid : it was then turned towards the carth, to evert the influence of malicious demons : it was then borne in a horizontal position, till it completed a circle, to call to their help in the great. smoke, the beneficent, invisible agents which live on the earth, in the waters, and the upper air : the chief took two whifts, and blew the smoke first to-

4

and so -the b earth a are sup the lun said, in east of anxion parties the tra present \$700. proceed could t ing tril countr Eutaw that th compl presen reply. sell ge could that if and h suffici broke the wa eilspaint and renz garní aroan seen wrath destr their visal cable fires silent mule ing t in re India sease Onr and from the s outli reac Was cess hand for t by t song gear deal beer the veni the thei upo tain furr fort

es the arm. le of a leaf, f-possessed, and Moun. part of the hrough the dances d 'Aack, in out wardy dicated an o fix with rs. Eight arful odds, p the East h the grasp beam kinne by one omb rested with teeth he moment ledge the entaws m. ears intent ledge, and nd motion. wised their he camp of er half the ere leveled d faintly ; The scalp been bored the riflesas retreated their posi-neuts. The command all sides.ack. The ne prudenvantageouk naking an them had velock, the is of peace. lenuded of ie cann of earing the e. A chief he warrior vl, its stem ologlyphics d adorned oon recor. bearer and np. Both mele; the s from the ndled coat its sacred as to invite ly, and to wards the s demons : ion, till it the great which live r air : the se first to. ground :

-the breath of Indian fidelity-and blown it to the earth and heaven loaded with the pions yows, that are supposed to mingle with it while it curls among the lungs near the heart. The couef then rose and said, in the Spanish language, which the Eutaws east of the mountains speak well, "that he was anxions that peace might be restored between the parties ; that himself and people were desirous that the traders should remain with them; and that if presents were made to him to the small amount of \$700, no objection would remain to the proposed proceedings of the whites; but on no account could they enter the Eutaw country without paying tribute in some form. They were in the Eutaw country-the tribute was due-they had killed a Eutaw chief, and the blood of a chief was due ; but that the latter could be compromised by a prompt compliance with his proposition in regard to the presents." The chief trader was explicit in his presents." "That he had come into the country to reply. self goods, not to give them away ; that no tribute could be paid to bim or to any other Eutaw; and that if lighting were a desideratum with the chief and his people, he would do his part to make it sufficiently lively to be interesting." The conneil broke up tumultuously. The Indians carried back the wampum belts to their camp-held war couneils-and whipped and danced around posts painted red, and recount d their deeds of valorand showed high in air, as they leaped in the trenzy of minnic warfare, the store of scalps that garnished the doors of the family lodges. And around their camp-tires, the following night, were seen features distorted with the most ghastly wrath. Indeed, the savages appeared resolved to destroy the whites. And as they were able by their superior numbers to do so, it was deemed advisable to get beyond their reach with all practicable haste. At midnight, therefore, when the fires had smonldered low, the traders saddled in silent haste-bound their bales upon their packmules-and departed while the wolves were bowling the hour; and succeded by the dawn of day in reaching a gorge where they had suspected the Indians-if they had discovered their departure in season to reach it-would oppose their retreat.-On reconnoitering, however, it was fe I clear; and with joy did they enter the defile, and behold from its castern opening, the wide cold plains, and the sun rising, red and cheerful, on the distant ontline of the morning sky. A few days after, they reached the post-not a little glad that their flesh was not rotting with many who had been less suecessful than themselves, in escaping death at the hands of the Utaws. Thus runs the tale. But for the insults, robberies, and murders, committed by this and other tribes, the traders Bents have sought opportunities to take well-measured vengeance; and liberally and bravely have they often dealt it out. But the consequence seems to have been the exciting of the bitterest enmity between the parties : which results in a tritle more inconvenience to the truders than to the Indians. For the latter, to gratify their propensity to theft, and their hatred to the former, make an annual levy upon the eavy-yard of the fortress, which, as it contains usually from 80 to 100 horses, mules, &c., famishes to the men of the tomahawk a very com-

and so did others, until all had inhaled the smoke

tion of the owners of their upon their immomorial right to rob and murder, in manner and form as as prescribed by the customs of their race.

The business within the walls of the post, is done by clerks and traders. The former of these are more commonly young gentlemen from the cities of the States : their duty is to keep the books of the establishment. The traders are generally scheeted from among those darug individuals who have traversed the Prairie and Mountain Wilderness with goods or traps, and understand the best mode of dealing with the Indians. Their duty is to weigh sugar, coffee, powder, &.e., in a Connection pintemp), and uncasure red baize, beads, kee, and speak the several Indian Languages that have a name for beaver skins, buildo robes, and money. They are time fellows as can any where be found.

Fort William is owned by three-brothers, by the name of Bent, from St. Louis. Two of them were at the post when we arrived. They seemed to be thoroughly initiated into Indian life; dressed like chiefs—in moccasins thoroughly garnished with heads and porenpine quilk; in trowsers of deer skin, with long fringes of the same extending along the outer scan from the ancle to the hip; in the splendid hunting-shift of the same material, with sheeves fringed on the elbow scan from the wrist to the shoulder, and ornamented with figures of porcupine quilks of various colors, and leathern fringe around the lower edge of the body. And chiefs they were in the authority exercised in their wild and koney fortress.

A trading establishment to be known must be sren. A solitary abode of men, seeking wealth in the teeth of danger and hardship, rearing its towers over the unenflivated wastes of nature, like an old baronial castle that has withstood the wars and desolations of centuries; Indian women tripping around its battlements in their glittering moceasins and long deer skin wrappers; their children, with most perfect forms, and the carnation of the Saxon check straggling through the shading of the Indian, and chattering now Indian, and now Spanish or English; the grave owners and their clerks and traders, seated in the shade of the piazza smoking the long native pipe, passing it from one to another. drawing the precious smoke into the lungs by short hysterical sucks till tilled, and then ejecting it through the nostrils; or it may be, seated around their rude table, spread with coffee or tea, jerked buffalo meat, and bread made of unbolted wheaten meal from Taos; or, after cating, laid comfortably upon their pallets of straw and Spanish blankets, and dreaming to the sweet notes of a flute; the d trappers withered with exposure to the rending

The insults, robberies, and nurders, committee to the higher's wintered wintry possible to mix returns for the insults, robberies, and higher's dimensional weak the sought opportunities to take well-nureasured weak their mean server seems to have been the exciting of the bitterest ennity between been the exciting of the bitterest ennity between the bitterest en

of a winter's morning-the cantious sliding in and out of the Indians whose tents stand around the fort, till the whole area is fitled six feet deep with their long hanging black locks, and dark watchful flashing eyes; and traders and clerks busy at their work; and the patrols walking the battlements with loaded muskets; and the guards in the bastions standing with burning matches by the carronades; and when the sun sets, the Indians retiring again to their camp outside, to talk over their newly purchased blankets and beads, and to sing and drink and dance; and the night sentinel on the fort that treads his weary watch away ; we shall present a tolerable view of this post in the season of business.

It was easy summertime with man and beast when I was there. The fine days spent in the enjoyment of its hospitalities were of great service. to ourselves, and in recruiting our jaded anim (The man, too, who had been wounded on t. Santa Fé trade, recovered astonishingly.

The mutimers, on the 11th of July, started for Bent's Fort, on the Platte ; and myself, with three sound and good men, and one wounded and bad one, strode our animals and took trait again for the mountains and Oregon Territory. F ve miles above Fort William we came to Fort E: Puebla. It is constructed of adobies, and consists of a series of one-story houses built around a quadrangle, in the general style of those at Fort William. It belongs to a company of American and Mexican trappers, who, wearied with the service, have retired to this spot to spend the remainder of their days in raising grain, vegetables, horses, mules, &c. for the various trading establishments in these regions. And as the Arkansas, some four miles above the post, can be turned from its course over large tracts of rich land, these individuals might realize the happiest results from their industry;-for, as it is impossible, from the looseness of the soil and the searcity of rain, to raise any thing thereabout without irrigation; and, as this is the only spot, for a long distance up and down the Arkansas, where any considerable tracts of land can be water, they could supply the market with these articles without any fear of con settion.

Lut these, like the results of many honest intentions, are wholly crippled by a puncity of money and a superabundance of whisky. The proprietors are poor, and when the keg is on tap, dream away their existence under its dangerous fascinations. Hence it is that these men, destitute of the means to carry out their designs in regard to farming, have found themselves not wholly uneuployed in reeling, rolling and vomiting; a substitute which many indidividuals of undeniable taste have before been known to prefer. They have, however, a small stock, consisting of horses and mules, cattle, sheep and goats; and still maintain their original intention of irrigating and cultivating the land in the vicinity of their establishment.

We arrived here about 4 o'clock in the afternoon; and, being desirous of purchasing a horse for one of the men, and making some farther arrangements for my jour my. I concluded to stop for the night. At this place I found a comber of independent trappers, who, after the pang-hunt, had come down from the mountains, taken rooms

whisky. One skin, valued at \$1, buys in that market one pint of whisky; no more, no less; unless, indeed, some theorists, in the vanity of their dogmas, may consider it less, when plent.fully mollified with water-a process that inercises in value, as the faucet falters in the en-ergy of its action. For the seller knows that if the pare liquid should so mollify the whisky as to delay the hopes of merriment too long, another beaver-skin will be taken from the jolly trapper's pack, and another quantity of the joyful mixture obtained. And thus matters will proceed until the stores of furs, the hardships of the hunt, the toils and exposures of trapping, the icy streams of the wilderness, the bloody fight, foot to foot, with the knife and tomahawk, and the long days and nights of thirst and starvation, are satisfacto be canceled in the dreamy felicity that whisky, rt. - brandy and ipecacuanha, if properly add, are accustomed to produce.

Une of these trappers was from New-Harapshire; he had been educated at Dartmouth College, and was, altogether, one of the most remarkable men I ever knew. A splendid gentleman, a finished scholar, a critic on English and Roman literature, a polifician, a trapper, an Indian ! His stature was something more than six feet; his shoulders and chest were broad, and his arms and lower limbs well formed and very nuscular. His forchead was high and expansive; Cansality, Comparison, Eventuality, and all the perceptive organs, to use a phrenological description, remarkably large; Locality was, however, larger than any other organ in the frontal region ; Benevolence, Wonder, Ideality, Secretiveness, Destructiveness and Adhesiveness, Combativeness, Self-Esteem and Hope were very high. The remaining organs were low. His head was clothed with hair as black as jet, 2½ fect in length, smoothly combed and hanging down his back. He was dressed in a deer-skin ' wk., grings and moccasins; not a shred of c! a on hes person. On my first in-terview with cold formation ere co-scious of his own importance; as a assurer that he thought unobserved, seruting the movement of every muscle of my face and every word that 1 uttered. And when any thing was said of political events a 4b States or Europe, he gave silent and intense att tion. Heft him without any very good imon . This character ; for I had induced him to open ...is compressed mouth but once, and then to make the no very agreeable inquiries—" When do you start?" and "What roate do you take?" At my second interview, he was more familiar. Having ascertained that he was proud of his learning, I approached him through that me. dium. 11 seemed pleased at this compliment to his superiorary over these around him, and at once became easy and talkative. His • Alma Mater" was a served and redescribed ; all the fields and walks and rivulets, the beautiful Connecticut, the evergreen primitive ridges lying along its banks, which, he said, " had smiled for a thousand ages on the march of decay"; were successive themes of his gigantic imagination. His descriptions were minute and exquisite. He saw in every thing all that Science sees, together with all that his capacious Intellect, instructed free of rent, stored their fur, and opened a trade for and imbued with the wild fancyings and legends of his 1 his leav in the w ture of cannot how be monies neither mighty tion, ea they liv eternal vale. As a the ca weeds. extentmentsspread and se wealth for the the pla tality, Henco of mo thous: abridg mind nature of exi and p flow rules under forms vices, Red But v given Wou mont legen rants hows green the a ever occu Seie of tl occu Seie te hi ered its e of V hùn whie gran whie life. be a able the loin with And an a time

of his race, could see. I inquired the reason of his leaving civilized life for a precarious livelihood in the wilderness. "For reasons found in the nature of my race," he replied. " The Indian's eye cannot be satisfied with a description of things, how beautiful soever may be the style, or the harmonics of verse in which it is conveyed. For neither the periods of burning eloquence, nor the mighty and beautiful creations of the imagination, can unbosom the treasures and realities as they live in their own native magnificance on the eternal mountains, and in the secret, untrodden vale.

As soon as you thrust the ploughshare under the earth, it teems with worms and useless weeds. It increases population to an unnatural extent-creates the necessity of penal enactments-builds the jail-erects the gallowsspreads over the human face a mask of deception and selfishness--and substitutes villany, love of wealth, and power, and the slaughter of millions for the gratification of some royal cut-throat, in the place of the single-minded honesty, the hospitality, the honor and the purity of the natural state. Hence, wherever Agriculture appears, the increase of moral and physical wretchedness induces the thousands of necessities, as they are termed, for abridging human liberty; for fettering down the mind to the principles of right, derived, not from nature, but from a restrained and f reed condition of existence. And hence my race, with mental and physical habits as free as the waters that flow from the hills, become restiff under the rules of civilized life; dwindle to their graves under the control of laws, and customs, and forms, which have grown out of the endless vices, and the factitious virtues of another race. Red men often acquire and love the Sciences. But with the nature which the Great Spirit has given them, what are all their truths to them ? Would an Indian ever measure the hight of a mountain that he could climb? No, never. The legends of his tribe tell him nothing about quadrants, and base lines and angles. Their old braves, however, have for ages watched from the cliffs the green life in the spring, and the yellow death in the autumn, of the', holy forests. Why should be ever calculate an eclipse ? He always knew such occurrences to be the doings of the Great Spirit. Science, it is true, can tell the times and seasons of their coming; but the Indian, when they do occur, looks through Nature, without the aid of Science, up to its Cause. Of what use is a Lunar te him ? His swift canoe has the green embowered shores, and well-known headlands, to guide its course. In fine, what are the arts of Peace, of War, of Agriculture, or any thing civilized, to him ? His nature and its elements, like the pine which shadows its wigwam, are too mighty, too grand, of too strong a fibre, to form a stock on which to engraft the rose or the violet of polished life. No. I must range the hills ; I must always be able to out-travel my horse ; I must always be able to strip my own wardrobe from the backs of the deer and buffalo ; and to feed upon their rich loins; I must always be able to punish my enemy with my own hand, or I am no longer an Indian. And if I am any thing else, I am a mere imitation, an age." The enthusiasm with which these sentiments were ultered, impressed me with an awe I ded from its rich bosom seem to leap and clap

had never previously felt for the unborrowed dignity and independence of the genuine, original character of the American Indians. Enfectled, and reduced to a state of dependence by disease and the crowding hosts of ci ilized news, we find among them still, too much of their own, to adopt the character of another race; too much bravery to feel like a conquered people; and a preference of annihilation to the abandonment of that course of life consecrated by a thousand generations of venerated ancestors.

This Indian has been trapping among the Rocky Mountains for seventeen years. During that time, he has been often employed as an express to carry news from one trading-post to another, and from the mountains to Missouri. In these journeys he has been remarkable for the directness of his courses, and the exceedingly short spaces of time required to accomplish them .--Mountains that neither Indian nor white man dared attempt to scale, if opposing his right-line track, he has crossed. Angry streams, heavy and cold from the snows, and plunging and roaring among the girding caverns of the hills, he has swim; he has not the tempest as it groaned over ...e plains, and hung upon the trembling towers of the everlasting hills; and without a horse, or even a dog, traversed often the terrible and boundless wastes of mountains, and plains; and desert valleys, through which I am traveling ; and the ruder the blast, the larger the bolts, and the fonder the peals of the dreadful tempest, when the carth and the sky seem joined by a moving cataract of flood and flame driven by the wind, the more was it like himself, a free, unmarred manifestation of the sublime energies of Nature. He says that he never intends again to visit the States, or any other part of the earth " which has been torn and spoiled by the slaves of agriculture." "I shall live," says he, " and die in the wilderress." And assuredly he should thus live and die. The music of the rushing waters should be his requiem, and the Great Wilderness his tomb.

Another of these peculiar men was an Iroquois from Canada; a stout, old man, with a flat nose, broad face, small twinkling black eyes, a swarthy, dirty complexion, a mouth that laughed from car to car, and always relating some wonderful tale of a trapper's life. He was particularly fond of describing his escapes from the Sionx, and Blackfeet, while in the service of the Hudson's Bay Company. On one cecasion he had separated from his fellow-trappers and traveled far up the Missouri into a particularly beautiful valley. It was the very spot he had sought in all his wanderings, for a retreat for himself and his squaw to live in till they should die. It appeared to him like the gateway to the Isles of the Blest. The lower mountains were covered with tall pincs; and above and around, except in the east, where the morning sun sent in his rays, the bright glittering ridges rose high against the sky, decked in the garniture of perpetual frosts. Along the valley lay a clear, pure lake, in the centre of which played a number of fountains, that threw their waters many feet above its surface, and sending tiny waves rippling away to the pebbly shores, made the mountains and groves that were reflect-

s in that no less; vanity of en plentithat inn the envs that if isky as to , another trapper's l mixture reed until hunt, the y streams t to foot, long days satisfac. t whisky, operly ad-

a apshire: lege, and ble men l hed scho!. ure, a po. iture was ders and ver limbs forchead mparison, ns, to use ly large; iny other ice, Won. mess and eem and ig organs hair as y combed s dressed sins; not y first inthe stiff. own im. : thought of every 1 attered. al events id intense good imnced him and then -" When n take ? " familiar. d of his that mediment to , and at • " Alma ; all the ful Cones lying miled for "; were gination. site. He together nstructed l legends

their hands for joy, at the sacred quiet that reigned among them.

The old Indian pitched his skin tent on the shore, in a little copse of headock, and set his traps. Having done this, he explored carefully every part of the neighboring mountains for ingress and egress, "signs," &c. His object in this was to ascertain if the valley were frequented by human beings; and if there were places of escape, if it should be entered by hostile persons through the pass that led hindself to it. He found no other pass, except one for the waters of the lake through a deep chasm of the mountain ; and this was such that no one could descend it alive to the lower valleys. For as he waded and swam by turns down its still waters, he soon found himself drawn by an increasing current, which sufficiently indicated to him the cause of the deep roar that resonneed from the caverns beyond. He accordingly made the shore, and climbed along among the projecting rocks till he overlooked an abyss of fallen rocks, into which the stream poured and foamed and was lost in the mist. He returned to his camp satisfied. He had found an undiscovered valley, stored with beaver and trout, and grasses for his horses, where he could trap and fish and dream awhile in safety. And every morning, for three delightful weeks, did he draw the beaver from the deep pools into which they had plunged when the quick trap had seized them; and stringing them two and two together over his pack-horse, bore them to his camp ; and with his long side knite stripped off the skins of fur, pinned them to the ground to dry, and in his camp kettle cooked the much-prized tails for his mid-day repast. "Was it not a fine hunt that ?" asked he, "beaver as thick as musquittes, tront as plenty as water." "But the ungodly Black-feet!" The sun had thrown a few bright rays upon the rim of the eastern firmament, when the Blackfeet war-whoop rang around his tent-a direful "whoop-ah-hooh," ending with a yell, piercing harsh and shrill, through the elenched teeth. He had but one means of escape—the lake. Into it he plunged beneath a shower of poisoned arrows---plunged deeply---and swam under while he could endure the absence of air ; he rose; he was in the midst of his focs swimming and shouting around him; down again; up to breathe; and on he swam with long and powerful sweeps. The pursuit was long ; but at last our man entered the chasm he had explored, plunged along the cascade as near as he dared, chung to a shrub that grew from the crevice of the rock, and lay under water for the approach of his pursuers. On they came, they passed, they shricked and plunged for ever into the abyss of mist.

Another individual of these veteran trappers was my guide, Kelly, a blacksmith by trade, from Kentucky. He left his native State about from Kentucky. He left his native State about twelve years ago, and entered the service of the America Fur Company. Since that time, he heas been in the States but once, and that for a few weeks only. In his opinion, every thing was so dull and tirescome that he was compelled to her to the mountains again. The food, too, had well migh killed him : "The villainous pies and caste, bacon and beef, and the nicknacks that one is obliged to cat among comsins, would destroy the constitution of an ostrich." And if he could eat

such stuff, he said he had been so long away from civilization that he could never again enjoy it. As long as he could get good buffalo cows to eat, the fine water of the snowy hills to drink, and good buckskins to wear, he was satisfied. The mountaineers were free; he could go and come when he chose, with only his own will for law. My intercourse with him, however, led me afterwards to assign another cause for his abandonment of home. There were times when we were encamped at night on the cold mountains about a blazing fire, that he related anecdotes of his younger days with an intensity of feeling which discovered that a deep fountain of emotion was still open in his bosom, never to be sealed till he slumbers under the sands of the desert.

We passed the night of the 11th of July at the Puebla. One of my companions who had, previously to the division of my company, used horses belonging to an individual who left ns for Santa Fé, and the excellent Mr. Blair, were without riding animals. It became, therefore, un object for them to purchase here: and the more

s, as there would be no other opportunity to do so for some hundreds of miles. But these individuals had no money nor goods that the owners of the horses would receive in exchange. They wanted clothing or eash. And as I had a surplus quantity of linen, I began to bargain for one of the animals. The first price charged was enormous. A little bantering, however, brought the owner to his proper senses; and the articles of payment were overhauled. In doing this, my whole wardrobe was exposed, and the vender of horses became extremely enamored of my dress coat, the only one remaining not out at the elbows. This he determined to have. I assured him it was impossible for me to part with it; the only one I possessed. But he with quite as much coolness, assured me that it would then be impossible for him to part with his horse. These two impossibilities having met, all prospects of a trade were suspended, till one or the other of them should yield. After a little, the idea of walking cast such evident dissatisfaction over the countenances of my friends, that the coat was yielded, and then the pants and overcoat, and all my shirts save four, and various other articles to the value of three such animals in the States. The horse was then transferred to our keeping. And such a horse! The biography of her mischief, would it not fill a volume ? And that of the vexations arising therefrom to us poor mortals—would it not fill two volumes of "Pencilings by the Way," whose only deficiency would be the want of a love incident ? Another horse was still necessary; but in this, as the other case, a coat was a ' sine qua non.' And there being no other article of the kind to dispose of among us, no bargain could be made. The night came on amidst these our little preparations. The owners of the horses and mules belonging to El Puebla, drove their animals into the court or quadrangle, around which their houses were built. We gathered our goods and chattels into a pile, in a corner of the most comfortable room we could obtain, and so arranged our blankets and bodies, that it would be difficult for any one to make depredations upon them during the night, without awaking us. And

ong away from igain enjoy it. lo cows to eat, to drink, and satisfied. The satisfied. go and come will for law. , led me after-ir his alandonwhen we were centains about needotes of his feeling which of emotion was sealed till he

sert. of July at the who had, precompany, used who left us for r. Blair, were c, therefore, an ; and the more portunity to do But these indihat the owners change. They as I had a surbargain for one irged was enorer, brought the the articles of doing this, my the vender of d of my dress it at the elbows. assured him it the it; the only as much cooln be impossible tese two innos. of a trade were f them should f walking cast e countenances elded, and then ny shirts savo o the value of The horse was And such a schief, would it the vexations -would it not by the Way," want of a love till necessary ; at was a ' sine other article of bargain could nidst these our of the horses ola, drove their angle, around e gathered our corner of the obtain, and so hat it would be redations upon aking us. And ath friend concerning the mountainous country through which art. Embattlements raised by the commotions of we were to travel, and the incidents of feasting warring elements-by the storms that have gathand battle that had hefallen him during his trap. ping excursions, we retired to our couches.

At 8 o'clock on the 12th, we were harnessed and on route again for the mountains. It was a fine unclow morning. The snowy peaks of the Walfano mountains, 170 miles to the southwest, rose high and clear in view. The atmosphere was bland like that of the Indian summer in New England. Five miles travel brought us to the encampment of Kelly's servant, who had been sent abroad the night before to find grass for his horses. Here another horse was purchased of a Mexicon, who had followed us from Puebla. But on adjusting our baggage, it appeared that three animals were required for transporting it over the broken country which lay before us. Messrs, Blair and Wood would, therefore, still have but a single saddle-horse for their joint use. This was felt to be a great misfortune, both on account of the hardships of such a journey on foot, as well as the delay it would necessarily cause in the prosecution of it. But these men felt no such obstacle to be insurmountable, and declared that while the plain and the mountains were before them, and they could walk, they would conquer every difficulty that lay between them and Oregon. After we had caten, Kelly's horses were rigged, and we moved on four or five miles up the river, where we halted for the night. Our provisions consisted of a small quantity of wheat mcal, a little salt and pepper, and a few pounds of sugar and coffee. For meat we depended on our rifles. But as no game appeared during the day, we spent the evening in attempting to take cat-fish from the Arkansas. One weighing a pound, after much practical angling, was caughta small consolation surely to the keen appetites of seven men. But this, and porridge made of wheat meal and water, constituted our supper that night, and breakfast next morning.

July 13, 15 miles along the banks of the Arkansas; the soil composed of sand slightly intermixed with clay, too loose to retain moisture, and too little impregnated with the nutritive salts to produce any thing save a sparse and stinted growth of hunch grass and sun-flowers. Occasional bluffs of sind and limestone bordered the valley of the stream. In the afternoon the range of low mountains that lie at the eastern base of the Great Cordilleras and Long's ranges became visible; and even these, though pigmies in the mountain race, were, in mid-summer, partially covered with snow. Pike's peak in the southwest, and James's peak in the northwest, at sunset showed their hoary heads above the clouds which hung around them.

On the 14th, made 20 miles. Kelly relieved his servant by surrendering to him his riding horse Wood in a similar manner. The face of the plain became more broken as we approached the mountains. The waters descending from the lower hills, have cut what was once a plain into isolated bluffs 300 or 400 feet in hight surmounted and they could have been by the best suggestions of two principal branches. The one originates in

ered and marshalled their armies on the hights in view, and poured their desolating power over these devoted plains !

The Arkansas since we left Fort William had preserved a medium width of a quarter of a mile, the water still turbid; its general course cast southeast; soil on either side as far as the eye could reach, light sand, and claycy loam, almost destitute of vegetation.

On the 15th traveled about 18 miles over a soil so light that our animals sunk over their fetlocks at every step. During the forenoon we kept along the bottom lands of the river. An occasional willow or cotton-wood tree, ragged and gray with age, or a willow bush trembling, it almost seemed, at the tale of desolation that the winds told in passing, were the only relieving features of the The usual color of the soil was general dearth. a gravish blue. At 12 o'clock we stopped on a plat of low ground which the waters of the river moistened by filtration through the sand, and baited our horses. Here were forty or fifty decrepid old willows, so poor and shriveled that one felt, after enjoying their shade in the heat of that sultry day, like bestowing alms upon them. At 12 o'clock we mounted and struck out across the plain to avoid a southward bend in the river of 20 miles in length. Near the centre of this bend is the mouth of the river Fontequebouir, which the trappers who have traversed it for beaver say rises in James's Peak 80 miles to the northwest by north. We came upon the banks of this stream at sunset. Kelly had informed us that we might expect to find deer in the groves which border its banks. And, like a true hunter, as soon as we halted at the place of encampment, he sought them before they should hear or scent us. He traversed the groves, however, in an. The beautiful innocents had, as it afterwards appeared, been lately hunted by a party of Delaware trappers; and in consideration of the ill usage received from these gentlemen in red, had forsaken their old retreat for a less desirable but safer one among the distant hills in the north. So that our expectations of game and meat subsided in a supper of 'tole'plain water porridge. As our appetites were keen, it relished well with all, except the Mexican servant, who declared upon his veracity that 'tole was no bueno.' Our guide was, if possible, as happy at our evening fire as some one else was when he "shouldered his crutch and told how battles were won ;" and very much for the same reasons. For, during the afternoon's tramp, much of his old hunting ground had loomed in sight .-Pikes and James's peaks showed their bald, cold, shining heads as the sun set. And the mountains on each side of the upper river began to show the irregularities of their surfaces. No that as we rode for short distances ; and others relieved Blair and along gazing at these stupendous piles of rocks and carth and ice, he would often direct his attention to the outlines of chasms, faintly traced on the shadings of the cliffs, through which various streams on which he had trapped, tumbled into the plains. I was particularly interested in his ac-count of Rio Walfano, a branch of the Arkansas surrounded with columnar and pyramidal rocks, In the distance they resemble immense fortresses, on the Mexican side; the mouth of which is 19 with towers and bastions as skillfully arranged as a miles below that of the Fontequebouir. It has Pike's peak, 70 or 80 miles in the south ; the other rises far in the west among the Eutaw mountains, and has a course of about 200 miles, nearly parallel with the Arkunsas.

We traveled 28 miles on the 16th over broken barren hills sparsely covered with shrub cedars and pines. The foliage of these trees is a very dark green. They cover, more or less, all the low hills that lie along the roots of the mountains from the Arkansas north to the Missouri. Hence the name "Black Hills" is given to that portion of them which lie between the Sweetwatter and the mouth of the Little Missouri. The soil of our track to. day was a gray barren loam, gravel knolls, and bluils of sand and lincestone.

About 4 o'clock, P. M., we nict nn unlicard of annoyance. We were crossing a small plain of red sand, gazing at the mountains as they opened their outlines of rock and snow, when, in an instant, we were enveloped in, a cloud of flying a nts with gray. ish wings and dark bodics. They lit upon our horses' heads, necks, and shoulders, in such numbers as to cover them as bees do the sides of a hive when about to swarm. They flew around our own heads too, and covered our hats and faces. Our eyes seemed special objects of their attention. We tried to wipe them off; but while the hand was passing from one side of the face to the other, the part that was left bare was instantly covered as thickly as before with these creeping, hovering, nanscous insects. Our animals were so much annoyed by their pertinacity, that they stopped in their tracks; and finding it impossible to urge them along, guide them and keep our faces clear of the insects at the same time, we dismounted and led them. Having by this means the free use of our hands and feet, we were able in the course of half an hour to pase the infested sands, and once more see and breathe like Christians.

We dined at the mouth of Kelly's Creek, another stream that has its source in James's peak. Encamped at the mouth of Oakley's creek, another branch of the Arkansas. It rises in the hills that lie 35 miles to the north. It is a clear, cool little brook. with a pebbly bottom, and banks clothed with shrab codars and pines. We had a pleasant evening here, a cloudless sky, a cold breeze from the snow-clad mountains, a blazing cedar-wood fire, a song from our merry Joe, a dish of 'tole' and a fine couch of sand. Who wants more comforts than we en. sand. Who wants more conforts than we enjoyed? My debilitated system had begun to thrive under the bracing influence of the mountain air; my companions were well and happy; our horses and mules were grazing upon a plat of rich grass; we were almost within touch of those stupendous ridges of rock and snow which stay or send forth the tempest in its course, and gather in their rug. ged embrace the noblest rivers of the world.

July 17. We made 20 miles to day among the deep gullies and natural fortresses of this great gateway to the mountains. All around gave evidence that the agents of nature have struggled here in their mightiest wrath, not the volcano, but the floods of ages. Ravines hundreds of feet in depth; yast insular mounds of earth towering in all directions, sometimes surmounted by fragments of nountains; at others with stratified rocks; the whole range of vision was a flowerless, blade. less desolation ! Our encampment for the night was at the mouth of Wood's creek, 5 miles from

the debouchure of the Arkansas from the mountains. The ridges on the south of the river, as viewed from this place, presented an embankment of congregated hills, piled one above another to the region of snow, and scored into deep and irregular chasms, frowning precipices, tottering rocks, and black glistening strata, whose recent fractures indicated that they were continually sending upon the humble hills below weighty testimony of their own superior hight and might. Nothing could be more perfectly wild. The summits were capped with ice. The ravines which radiated from their apiecs were filled with snow far down their course; and so utterly rough was the whole mass, that there did not appear to be a foot of plain surface upon it. Eternal, subline confusion !

tl

51

8

B

ly si t

e

h W

a

t

μ

a

r f

5

1

t

H

n Hi

a

h

b

s it

r

c

μ

g

This range runs down the Arkansas, bearing a little south of a parallel with it, the distance of about 50 miles, and then turning southward hears off to Taos and Santa Fé. Black of this ridge to the westward, and connected with it, there is said to be a very extensive tract of mountains which embrace the sources of the Rio Bravo del Norte. the Wolfano, and other branches of the Arkansas ; and a number of streams that fall into Rio Colorado of the West, and the Gulf of California. Among these hights live the East and West bands of the Eutaws. The valleys in which they reside are said to be overlooked by mountains of shining glaciers, and in every other respect to resemble the valleys of Switzerland. They are a brave, treacherous race, and said to number about 8.000 souls. They raise mules, horses, and slicep, and cultivate corn and beans-trap the beavermanufacture woolen blankets with a darning. needlo-and intermarry with the Mexican Spaniards.

Sixty miles cast of these mountains, and 50 south of the Arkansas, stands, isolated on the plain, Pike's Peak, and the lesser ones that cluster around it. This Pcak is covered with perpe-tual snow and ice down one-third its hight. The subordinate ones rise near to the line of perpetual congelation, and stand out upon the sky like giant watchinen, as if to protect the vestal snows above them from the polluting tread of man. On the north side of the river a range of mountains, or hills, as they have been called by those who are in the habit of looking on the Great Main Ridges, rise about 2,000 feet above the plain .--They resemble, in their general characteristics, those on the south. Like them, they are dark and broken-like them, sparsely covered on their sides with shrub pines and cedars. They diverge also from the river as they descend : and after descending it 40 miles, turn to the north and lose themselves in the hights which congregate around James's Peak.

On the morning of the 18th we rose early, made our simple repast of tole, and prepared to enter the mountains. A joyful occasion this.— The storms, the mud, the swollen streams, the bleakness and barrenness of the Great Prairie Wilderness, in an hour's ride, would be behind us; and the deep, rich vales, the cool streams and breezes, and trunsparent atmosphere of the more elevated regions, were to be entered. Wood's creek, on which we had passed the night, is a cold, heavy torrent, from the northern hills. At the ford, it was about three feet deep and seven the mounhe river, as mbankment nother to the and irregular rocks, and fractures inending upon ony of their thing could nuits were ich radiated ow far down is the whole foot of plain nfusion !

us, bearing a distance of hward hears this ridge to there is said tains which o del Norte, ie Arkansas ; dl into Rio of California. and West n which they nountains of respect to re-They are a umber about s, and sheep, the beavera darning. exican Spa-

ains, and 50 ated on the es that cluswith perpe-hight. The of perpetual ky like giant snows above an. On the nountains, or hose who are Great Main the plain .--aracteristics, ey are dark red on their They diverge 1: and after orth and lose gate around

ve rose early, prepared to asion this, streams, the Streat Prairie Id be behind the behind streans and of the more ed. Wood's to night, is a m hills. At p and seven vards wide. But the current was so strong as to bear away two of our suddle-horses. One of these was my Puebla animal. She entered the stream with all the caution necessary for the re-sult. Stepping alternately back, forward, and sidewise, and examining the effect of every folling stone upon the laws of her own gravity, she finally gathered her ugly form upon one of sufficient size and mobility to plunge herself and rider into the stream. She floated down a few yards, and, contrary to my most fervent desire, came upon her feet again, and made the land. By dint of wading, and partially drowning, and other like agreeable ablutions, we found ourselves at last on the right side of the water : and having bestowed upon it sundry commendatory epithets of long and approved use under like circumstances, we remounted; and shivering in the freezing winds from the neighboring snows, trotted on at a pace so merry and fast, that three-quarters of an hour brought us to the buttress of the cliffs, where the Arkansas leaps foaming from them.

This river runs 200 miles among the moun-The first half of the distance is among a tains. series of charming vallies, stocked with an endless number of deer and elk, which, in the summer, live upon the nutritious wild grass of the vales, and in the winter, upon the buds and twigs and bark of trees. The 100 miles of its course next below is among perpendicular chilfs rising on both sides hundreds, and sometimes thousands of feet in hight. Through this distual channel, with a rapid current down lofty precipices, and through compressed passes, it plunges and roars to this point, where it escapes nobly and gleefully, as if glad for having fled some fearful edict of nature, consigning it to perpetual imprisonment in those dismal caverns.

Here we entered the Rocky Mountains through a deep gorge at the right, formed by the waters of a little brook which comes down from the north. It is a sweet stream. It babbles so delightfully upon the ear, like those that flowed by one's home, when youth was dreaming of the hopes of coming years in the shade of the hemlock by the family spring. On its banks grew the dandelion, the angelica, the clder, the alder and birch, and the mountain-flax. The pebbles, too, seemed old acquaintances, they were so like those which I had often gathered with a lovely sister long since dead, who would teach me how to select the prettiest and best. The very mountains were dark and mighty, and overhanging and striped with the departing snows, like those that I viewed in the first years of remembrance as I frolicked with my brothers on the mossy rocks. We soon lost sight of the Arkansas among the small pines and cedars of the valley, and this we were sorry to do. The good old stream had given us many a fine cat-fish, and many a bumper of delicious water while we traveled wearily along its parched banks. It was like parting with an old companion that had ministered to our wants, and stood with us in anxious, danger ous times. And it was, therefore, pleasant to hear its voice come up from the eaverns like a sacred farewell while we wound our way up the valley.

This gorge or valley runs about ten miles in a them. So that our animals were almost connorthwardly direction from the d-bouchure of the stantly falling, and tettering upon the brink of

Arkansas, to the dividing ridge between the waters of that river and those of the southern headwaters of the south fork of the Great Platte.

About midway its length, the trail or Indian track divides : the one branch makes a circuit among the hights to the westward, terminates in the great valley of the South Fork of the Platte, within the mountains, commonly called " Boyou Salade ;" and the other and shorter leads northwardly up the gorge to the same point. Our guide earefully examined both trails at the diverging point; and finding the more western one most traveled, and believing, for this reason, the castward one least likely to be occupied by the Indians, he led us up it to the foot of the mountain which separates it from the vales beyond .--We arrived at a little open spot at the base of the hight about 12 o'clock. The steepest part of the trail up the declivity was a loose, moving surface of sand and pebbles, constantly falling under its own weight. Other portions were precipiteas, lying along overhanging cliffs and the beings of deep ravines strewn with fallen rocks. To ascend it seemed impossible ; but our old Kentuckian was of a different opinion.

In his hunting expeditions he had often as-cended and descended worse steeps with packs of beaver, traps, &c. And after a description of others of a much more difficult nature, which he had made with worse animals and heavier packs, through storms of hail and heaps of snow; and after the assurance that the Eutaw village of tents, and women and children, had passed this not many moons ago, we felt nettled at our own ignorance of possibilities in these regions, and drove off to the task. Our worthy guide led the way with his saddle-horse following him; the pack animals, each under the encouraging guardianship of a vigorous goad, and the men and myself feading our riding animals, brought up the rear. Now for a long pull and a strong pull and a pull, not altogether, but each leg on its own account. Five or six rods of a zigzag clambering and slipping and gathering and tugging, advanced us one on the ascent; and then a halt for breath and strength for a new effort. And the puffing and blowing over, a general shout, "go on, go on," started the cavaleade again. The pack animals, with each 150 pounds weight, struggled and floundered, as step after step gave way in the sliding sand; but they labored madly, and advaneed at intervals of a few yards cud resting, and on again, till they arrived at the rocky surface about midway the ascent. Here a short pause upon the declivity was interrupted by a call of "onward" from our guide ; and again we climbed. The track wound around a beetling cliff, which crowded the animals upon the edge of a frightful precipice. In the most dangerous part of it my Puebla mare ran her pack against a projecting rock, and for an instant reeled over an abyss 300 feet in depth. But her fortune favored; she blundered away from her grave, and lived to The upper half, though less steep, proved to be the worst part of the ascent. It was a bed of rocks, at one place small and rolling, at another large and fixed, with deep openings between them. So that our animals were almost conthe cliffs, as they rose again and made their way among them. An hour and a half of this most dangerous and tiresome clambering deposited this most in a grove of yellow pines near the summit. Our animals were covered with sweat and dirt, and trembled as if at that instant from the race-track. Nor were their masters free from every ill of weariness. Our knees smote each other with fatigne, as Belshazzar's did with fear.

Many of the pines on this ridge were two feet in diameter, and a hundred feet high, with small clusters of limbs around the tops. Others were low, and clothed with strong limbs quite near the ground. Under a number of these latter we had scated ourselves, holding the reins of our riding horses, when a storm arose with the rapidity of a whirlwind, and poured upon us hail and rain and snow with all imaginable liberality. A most re-markable tempest was this. Unlike those whose monotonous groans are heard among the Green Mountains for days before they assemble their fury around you, if came in its strength at once, and rocked the stately pines to their most distant roots. Unlike those long "blows," which, generated in the frozen zone of the Atlantic seas, bring down the frosty blasts of Greenland upon the warmer climes of the States, it was the meeting of different currents of the aërial seas, lashed and torn by the live thunder, among the sounding mountains. Unlike any thing but itself, one portion of it had gathered its electricity and mist around James's Peak in the cast ; another among the white hights northwest; and a third among the snowy pyramids of the Eutaws in the southwest; and, marshalling their hosts, met over this connecting ridge between the eastern and central ranges, as if by general battle to settle a vexed question as to the better right to the Pass; and it was sublimely fought. The opposing storms met nearly at the zenith, and fiercely rolled together their angry masses. And as if to carry out the simile I have here attempted, at the moment of their junction, the electicity of each leaped upon its antagonist transversely across the heavens, and in some instances fell in immense bolts upon the trembling cliffs; and then instantly came a volley of hail as large as grape-shot, sufficient to whiten all the towers of this horrid war. It lasted an hour. I never before, not even on the plains, saw such a movement of the elements.-And if anything had been wanting to establish the theory, this exhibition sufficed to convince those who saw its movements and felt its power, that these mountains are the great laboratory of mist and wind and electricity, which, formed into storms, are sent in such awful fury mon the great plains or prairies that stretch away from their bases to the States ; and that here alone may be witnessed the extreme power of the warring elements.

After the violence of the tempest had abated, we traveled up the remainder of the ascent and bulled a few minutes on the summit to view the cold wind from the snow soon drove us scene around us. Behind was the valley up which we had traveled, covered with evergreen shrubs. On the case of this, rose a precipitous wall of stratified rock, 2,000 or 3,000 feet high, tere and there with the small shrub jine struggling whice. This is the birth-place of the Platte. From the's is the birth-place of the Platte.

into the semblance of the sky. To the cast of our position, there was nothing in sight but piles ereased in hight and magnitude till they towered in naked grandeur around James's Peak. From that frozen hight ran off to the north that secondary range of mountains that lie between the head-waters of the South Fork of the Platte and the plains. This is a range of brown, barren, and broken ridges, destitute alike of earth and shrub, with an average hight of 3000 feet above the plain. On the western side of it, and north of the place where we were viewing them, hills of a constantly decreasing hight fall off for 50 miles to the northwest, till they sink in the beautiful valley of Hoyon Salade, and then rising again tower higher and higher in the west until lost in the haze about the base of the Anahuae range; a vast waste of undusted rocks; without a flower or leaf to adora it, save those that hide their sweetness from its eternal winters in the glens down which we were to travel.

amo

pesti

fron

dow

babł Indi

anin

ficul

com

whe

imp

ston

brai

of the

the

end our

judg cne

to p

groy

inel

eve blas

fore

how

mo

only

we

like

Wil

to a tha

kan tair

saie

fou

fron

the

101

tha

Fpo lad

we

sni Oi 1 1

es A

pr hi

ho lei

us.

en ta stelation to the total

S C. 2 E

0

The Anahuae ridge of the snowy range was viaible for at least 100 miles of latitude ; and the nearest point wass of ar distant that the dip of the horizon concealed all that portion of it below the line of perpetual congelation. The whole mass was purely white. The principal irregularity perceptible was a slight undulation on the upper edge. There was, however, perceptible shading on the lower edge, produced, perhaps, by great lateral swells protruding from the general outline. But the mass, at least 90 miles distant, as white as milk, the home of the frosts of all ages, stretching away to the north by west full a hundred miles, unscaled by any hving thing, except perhaps by the bold bird of our national areas;

" Broad, high, eternat and sublime. The mock of ages, and the twin of time."

is an object of amazing grandeur, unequaled probably on the face of the globe,

We left this interesting panorama and traveled down five miles to the side of a little stream run. ning north, and encamped. We were wet from bead to foot, and shivering with cold. The day had indeed been one of much discomfort ; yet we had been well repaid for all this by the absorbing freshness and sublimity that hung around us. The lightning bounding on the erags; the thunder breaking the slumber of the mountains ; a cooler climate, and the noble pine again; a view of the Great Main snowy range of the "Rocky," "Stone" or "Shining" mountains, south of the Great Gap, from a hight never before trodden by a civilized tourist, the sight of the endless assemblage of rocky peaks, among which our weary feet were yet to tread along unexplored waters, were the delights which lay upon the track of the day, and made us happy at our evening fire. Our supper of water porridge being caten, we tried to sleep. But the cold wind from the snow soon drove us from our blankets to our fire, where we turned ourselves like Christioas turkies till morning. The mountain flax grew around our encampment.

44

pests, 12 miles north of the Arkansas's depouche. ment from the mountains, and 40 miles due west from James's Peak.

On the 19th we traveled in a northward course down the little streams bursting from the hills and babbling among the bushes. We were upon an Indian trait full of sharp gravel that annoved our animals exceedingly. The pines were often difficult to pass, so thick were they. But the right course was easily discovered among them, even when the soil was so hard as to have received no impression from previous traveling, by small stones which the Eutaws had placed among the branches. About mid.day we saw scattering spears of the wild flax again, and a few small shrubs of the black birch near the water courses. The endless climbing and descending of hills prevented our making much progress. At 2 o'clock we judged ourselves but 10 miles from the last night's cucampment. A cloud of hail then beginning to pelt and chill us, we took shelter in a small grove of pines. But as the hail had fallen two inches in depth over the whole adjolning country, every movement of the atmosphere was like a blast of December. Too cold to sleep; we there. fore built fires and dried our packs, &c. till the howl of the wolves gave notice of the approach of morning. Tole for breakfast. It had been our only food for nine days. It seemed strange that we should have traveled 180 miles in a country like that we had passed through since leaving Fort William, without killing an animal. But it ceased to appear so, when our worthy guide informed us that no individual had ever come from the Arkausas, in the region of the Fort, to the mountains, with as little suffering as we had. " It is," said he, "a starving country; never any game found in it. The buffalo come into these valleys from the north through the Hull Pen; and go out there when the storms of the autumn warn them to flee to the south for warm winter quarters. But that valley on there, (pointing to a low smooth spot in the horizon) looks mighty like Boyou Sahide, my old stamping ground. If it should be, we will have meat before the sun is behind the snow." We were well pleased with this prospect. Our Mexican servant cried at the top of his voice " Esta muy bueno, Senor Kelly, si, muy bueno, este Boyou Salade; mucho carne por nosotros." And the poor fellow had some reasons for this expression of joy; for the tole regimen had been to him what the water gruel of the mudfrog work-house was to Oliver Twist, except that its excellent flavor had never induced the Mexican "to ask for more." He had, on previous occasions, in company with Kelly, gnawed the ribs of many a fat cow in Boyou Salade; and the instincts of his stomach put him in such a frenzy at the recollection, that although he could only understand the words "Boyou Salade," these were sufficient to induce him to cross himself from the forestep to the abdomen, and to swear by Santa Gaudaloupe that tole was not food for a Christian mouth.

On the 20th we were early on our way. The small prairie wolf that had howled us tosleep every evening, and howled us awake every morning since we left Independence, was continually no not done yet; mighty good eating to come. greeting us with an ill-natured growl, as we rodo Take a rest upon it if you like, while I cook an-along among his hiding places. The streams that other turn; but I'll insure you to eat till day peeps.

among the sturdy solemn pines and mursing tem, were more rivulets 20 miles back, having received a thousand tributaries, were now heavy and deep torrents. The peaks and mountain swells were clad with hail and snow. Every thing, even ourselves, shivering in our blankets, gave evidence that we were traversing the realms of winter. Still many of the grasses and flowers that usually flourish in high latitudes and elevated places were growing along the radices of the hills, and aided much in giving the whole scene an unusually sin-gular aspect. We were in fine spirits, and in the enjoyment of a voracious appetite. Our expectations of having a shot soon at a buffalo, were perhaps an accessory cause of this last. But be that as it may, we dodged along among the pines and sprace and hemlock and firs about 10 miles, and rose over a swell of land covered with small trees in full view of a quiet little band of buffalo. Ye dcities who presided of old over the trencher and goblet, did not our palates leap for a tender loin ? A halt-the creeping away of our famous old Kentuckian around a copsc of wood-the crack of his deadly rifle -- the writhing of the buffalo ! He lays himself gently down ; all is silent, intense anxiety if he will rise again and run, as they often do under the smart of a wound, beyond our reach among the hills. No! he carls his tail as in the last agony; he vomits blood and choaks; he is ours! he is ours !! Our knives are quickly hauled from their sheaths-he is rolled upon his brisket-his hide is slit along the spine, and pealed down mid rib; one side of it is cut off and spread upon the sand to receive the meat ; the flesh on each side of the spine is parred off'; the mouth is opened, and the tongue wrenched from his jaws; the axe is laid to his rib ; the cavity opens ; the heart-the fatthe tender loins-the tepid blood-the intestines, of glorious sayory sausage memory, are torn outhis legs are rifled of their generous marrow bones; all wrapped in the green hide, and loaded on animals, and off to eamp in a charming grove of white pine by a cold stream of water under a woody hill !

Ah! yes! Who that had seen us stirring our fires that night in the starlight of bright skes among the mountain forests; who that had seen the buffalo ribs propped up before the erackling blaze-the brisket boiling in our camp-kettles; who that had seen us with open countenances yield to these well cooked and dripping invitations to " drive dull care away," will not believe that we accepted them, and chewed and swallowed against time, and hunger, and tole ? Yes, we ate that blessed night till there was a reasonable presumption that we had caten enough. And when we had spent a half hour in this delightful employ. ment, that presumption was supported by a pile of gnawed bones, that if put together by Buffon in his best style, would have supported not only that but another presumption to the like effect. But our hearty old Kentuckian was at home, and we were his guests. He sat at the head of his own board, and claimed to dictate the number of course with which we should be served. " No, no," said he, as we rolled away from the bare ribs strewn around us, to our couches of pine leaves, " no, no, I have eaten with you, fared well, and now you must put courage up while you cat with me; no,

above faded cast of t piles ses inowered From ccoud. n the tte and w. and shrub, ove the orth of lls of a miles to ful val. 1 tower in the nge; a Hower le their ie glens

was vis. he near. he horie line of s purely le was a ere was. dge,pro. struding at least home of he north by any d bird of

• led pro-

traveled am ran. et from The day ; yet we bsorbing us. Tho thunder a cooler v of the locky, " h of the dden by assem. eary feet rs, were he day, Jur supto sleep. drove us turned r. The npment. of the e harred Platte. xialence,

Our meat here in the mountains never pains one. Nothing harms here but pills and lead; many's the time that I have starved six and eight days ; and when I have found meat, ate all night: that's the custom of the country. We never borrow trouble from hunger or thirst, and when we have a plenty, we cat the best pieces first, for fear of being killed by some brat of an Indian before we have enjoyed them. You may cat as much as you can; my word for it, this wild meat never hurts one. But your chickens and bacon, &e, in the settlements, it came right near shoving meinto the Kenyon when I was down there last." While the excellent man was giving vent to these kind feelings, he was busy making preparations for another course. The marrow bones were undergoing a severe flagellation; the blows of the old hunter's hatchet were cracking them in pieces, and laying bare the rolls of "trapper's butter" within them. A pound of marrow was thus extracted, and put into a gallon of water heated nearly to the boiling point. The blood which he had dipped from the eavity of the huffado was then stirred in till the mass became of the consistency of rice soup. A little salt and black pepper finished the preparation. It was a fine dish ; too rich, perhaps, for some of my estcemed acquaintances, whose digestive organs partake of the general laziness of their habits ; but to us who had so long de. sired a healthful portion of bodily exercise in that quarter, it was the very marrow and life-blood ofnot Grahamism, for our friend Graham I think does not believe in marrow and fatness-the marrow and fatness and life-blood of whatsoever is good and wholesome for famished carniverous animals like ourselves. It was excellent, most excellent. It was better than our father's foaming ale. For while it loosed our tongues and warmed our hearts towards one another, it had the additional effect of Aaron's oil ; it made our faces to shine with grease and gladness. But the remembrance of the palate pleasures of the next course, will not allow me to dwell longer upon this. The erowning delight was yet in store for us.

While enjoying the soup, which I have just described, we believed the humper of our pleas. ures to be sparkling to the brim; and if our ex. cellent old trapper had not been there, we never should have desired more. But how true is that philosophy which teaches, that to be capable of happiness, we must be conscious of wants ! Our friend Kelly was in this a practical as well as theo. retical Epicurean. "No giving up the beaver so," said he; "another bait and we will sleep." Saving this, he seized the intestines of the buffalo, which had been properly cleaned for the purpose, turned them inside out, and as he proceeded stuffed them with strips of well salted and peppered tenderloin. Our "boudies" thus made, were stuck upon sticks before the fire, and roasted till they were thoroughly cooked and browned. The sticks were then taken from their roasting position and stuck in position for cating. That is to say, each of us with as fine an appetite as ever blessed a New-England boy at his grandsire's Thanksgiving Dinner, seized a stick spit, stuck it in the earth near our couches, and sitting upon our haunches ate our last course-the desert of our mountain host's entertainment. These wilderness sausages would have gratified the appetite of those upon a fresh trail, distinctly marked by hoofs and

who had been deprived of meat a less time than we had been. The envelopes preserve the juices of with which while cooking, the adhering fat, turned within, mingles and forms a gravy of the finest flavor. Such is a feast in the momitains.

Since leaving Fort William we had been oceasionally crossing the trails of the Entaw war parties, and had felt some solicitude for the safety of our little band. An overwhelming number of them might fall upon us at night and annihilato us at a blow. But we had thus far selected such encampments, and had such confidence in our rifles and in our dog, who never failed to give us notice of the least movement of a wolf or panther at night, that we had not stationed a guard since leaving that post. Our guide too sanctioned this course; always saying when the subject was introduced that the dawn of day was the time for Indian attacks, and that they would rise early to find his eyes shut after the howl of the wolf on the hills had announced the approach of light. We however took the precaution to encamp at night in a deep woody glen, which concealed the light of our fires, and slept with our equipments upon us, and our well primed rifles across our breasts.

On the morning of the 21st we were awakened at sunrise, by our servant who had thus early been in search of our animals. The sun rose over the eastern mountains brilliantly and gave promise of a fine day. Our route lay among vast swelling hills, the sides of which were covered with greves of the large yellow pine and aspen. These 1st' r trees exclude every other from their society, they stand so closely that not the half of their number live until they are five inches in diameter. Those also that grow on the borders of the groves are generally destroyed, being deprived of their bark seven or eight feet up, by the elk which resort to them yearly to rub off the annu-al growth of their horns. The snow on the tops of the hills was melting, and along the lower edge of it, where the grass was green and tender, herds of bullido were grazing. So far distant were they from the vales through which we traycled, that they appeared a vast collection of dark speeks on the line of the sky. By the side of the pebbly brooks, many beautiful plants grew. A species of convolvations and honeysuckle, two species of wild hops and the mountain flax, were among them. Fruits were also beginning to appear; as wild plums, currants, yellow and black; the latter like those of the same color in the gardens, the former larger than either the red or black, but of an unpleasant astringent flavor .-We had not, since entering the mountains, seen any indication of volcanic action. The rocky strata and the soil appeared to be of primary form-ation. We made 15 miles to-day in a general course of north by west.

c

On the 22d we traveled 8 miles through a country similar to that passed the day before. We were still on the waters of the Platte ; but seldom in sight of the main stream. Numerous noisy brooks ran among the rolling hills over which we rode. During the carly part of the morning buffalo hulls were often seen crossing our path : they were however so poor and undesirable that we shot none of them. About 10 o'clock we came ne than we ic juices of fat, turned e finest fla-

been occa. w war pure safety of number of annihilate ected such tee in our to give us olf or pand a guard sanctioned he subject day was that they shut after announced took the rep woody fires, and d our well

awakened early been TONC OVER ave prommong vast e covered und aspen. from their the half of ches in diborders of g deprived v the clk the annu. n the tops the lower nd tender. ar distant we tray. n of dark ide of the grew. A kle, two llax, were ng to apnd black ; the garhe red or flavor .--ins, seen he rocky try form. general

a counre. We at seldom us noisy thich we ning bufh : they that we vo came oofs and

dragging loege poles. Kelley judged these "signs" to be not more than 24 hours old, and to have been made by a party of Eutaws which had passed into Bayou Salado to hunt the buffalo. Hostile into Bayou Salado to nunt the onneather indians in our immediate neighborhood was by no Indians in our immediate neighborhood was by no means an agreeable circumstance to us. could not contend with any hope of success against 150 tomahawks and an equal number of muskets and bows and arrows. They would also frighten the huffalo back to the Bull pen and thus prevent as from laying in a stock of meat farther along to support us across the desert in advance of us. We therefore determined to kill the next bull that we should meet, cure the best pieces for packing, and thus prepare ourselves for a siege or a retreat, as circums'ances might dictate; or if the Indians should prevent our obtaining other and better meat and yet not interrupt as by any hostile de-monstratior, in pursuing our journey, we might, by an economical use of what we could pack from this point, be able to reach, before we should perish with hunger, the game which we hoped to find on tributaries of Grand River. We therefore moved on with great caution ; and at about 2 o'clock killed a fine young bull. He fell in a glen through which a little brook murmured along to a copse just below. The bulls in considerable number were belching their surplus wrath on the other side of the little wood with as much apparent complacency as certain animals with fewer legs and horns often do, when there is not likely to be any thing in particular to oppose them. But fortunately for the reputation of their pretentions, as sometimes happens to their biped brethern, a circumstance chanced to occur, when their courage seemed waxing to the bursting state, on which it could expend its energies. The blood of their slaughtered companion scented the breeze, and on they came, 20 or more, tail in air, to take proper vengeance. We dropped our butcher knives, mounted quickly, and were about to accommodate them with the contents of our ritles, when, like many perpendicular bellowers, as certain danger comes, they fled as bravely as they had approached. Away they racked, for buffalo never trot, over the brown barren hills in the northeast, looking neither to the right nor left, for the long hair around the head does not permit such aberrations of their optics; but onward gloriously did they roll their massive bulks-now sinking in the vales and now blowing up the ascents; stopping not an ustant in the career of their indomitable course until they looked like creeping insects on the brow of the distant mountain. Having thus vanquished by the most consummate generalship and a stern patriotism in the ranks never surpassed by Jew or Gentile, these "abandoned rebels," we butchered our meat, and as one of the works of returning pcace, loaded it upon our animals, and traveled in search of quakingsap wood wherewithal to dry The traders and trappers always prefer this it. wood for such purposes, because it is, when dry, more inodorous than any other; and consequently does not so sensibly change the flavor of the meat dried over a fire made of it. Half an hour's ride brought us to a grove of this timber, where we encamped for the night-dried our meat, and Eutaws near or far, slept soundly. In this remark I should except, perhaps, the largest piece of human nature among us, who had, as his custom || ed by the chills and snows of November, they

was, curled down hard-by our brave old guide and slept at intervals, only an eye at a time, for fear of Indians.

23d. Eighteen miles to-day among rough precipices, overhanging crags, and rouring torrents. There were, however, between the declivities and among the copses of cotton-wood, quakingasp and fir, and yellow pine, some open glades and beautiful valleys of green verdure, watered by the rivulets gushing from the stony hills, and sparkling with beautiful flowers. Five or six miles from our last encampment we came upon the brow of a woody hill that overlooked the valley, where the waters on which we were traveling unite with others that come down from the mountains in the north, and from what is properly called the South Fork of the Great Platte, within the mountains. Here we found fresh Indian tracks; and on that account deemed it prudent to take to the timbered hights bordering the valley on the west, in order to ascertain the position of the Indians, their numbers, &c., before venturing within their reach. We accordingly for three hours wound our way in silence among fallen timber and thick-set colton-wood-climbed every neighboring height and examined the depressions in the plain which could not be seen from the lower hills. Having searched the valley thoroughly in this manner, ond perceiving from the peaceable and careless bearing of the small bands of buffalo around its borders, that if there were Indians within it they were at some distance from our trad, we descended from the heights and struck through a deep ravine across it, to the junction of the northern and southern waters of the stream.

We found the river at this place 150 yards wide, and of an average depth of about 6 feet, with a current of five miles the hour. Its course hence is E. N. E. about 100 miles, where its rushes through a magnificent kenyon or chasm in the custern range of the Rocky Mountains to the plains of the Great Prairie Wilderness. This valley is a congeries or collection of valleys. That is, along the banks of the main and tributary streems a vale extends a few rods or miles, and is nearly or quite separated from a similar one beyond, by a rocky ridge or bute or a rounded hill covered with grass or timber, which protrudes from the height towards the stream. This is a bird's eve view of Boyon Salade-so named from the circumstence that native rock salt is found in some parts of it. We were in the central portion of it. To the north and south and west its isolated plains rise one above another, always beautiful and covcred with verdure during the months of spring and summer. But when the storms of autumn and winter come, they are the recepticles of vast bodies of snow which fall or aro drifted there from the Anahnae Ridge, on its western horizon. A sweet spot this, for the romance of the future as well as the present and past. The buffalo have for ages resorted here about the last days of July, from the arid plains of the Arkansas and the Platto; and thither the Eutaws and Cheyennes from the mountains around the Santa Fé, and the Shoshonies or Snakes and Arrapahoes from the west, and the Blackfeet, Crows and Sioux from the north, have for ages met and hunted and fought and loved .--And when their battles and hunts were interrupt-

e'

6

have separated for their several winter resorts .--How wild and beautiful the past as it comes up fledged with the plannage of the imagination !-These vales studded with a thousand villages of conical skin wigwams, with their thousands of fires blazing on the starry brow of night! I see the dusky forms crouching around the glowing piles of ignited logs, in family groups whispering the dreams of their rude love; or gathered around the stalwart form of some noble chief at the hour of midnight, listening to the harangue of vengeance or the whoop of war that is to east the deadly arrow with the first gleam of morning light. Or may we not see them gathered, a circle of braves around an aged tree, surrounded each by the musty trophies of half a century's daring deeds. The cldest and richest in scalps rises from the centre of the ring and advances to the tree. Hear him.-" Fifty winters ago, when the seventh moon's first horn hung over the green forests of the Entaw hills, myself and five others creeted a lodge for the Great Spirit on the snows of the White Ilute, and carried there our wampum and skins and the hide of a white buffalo. We hung them in the Great Spirit's lodge and sented ourselves in silence till the moon had descended the western mountain, and thought of the blood of our fathers that the Cumanches had killed when the moon was round and lay on the castern plain. My own father was scalped, and the fathers of five others were scalped, and their bloody heads were gnawed by the worlf. We could not live while our father's lodges were empty and the scalps of their murderers were not in the lodges of our mothers. Ourhearts told us to make these offeridge to the great spirit who had fostered them on the mountains; and when the moon was down and the shadows of the White Bute were as dark as the heir of a bear, we said to the Great Spirit, 'No man can war with the arrows from the quiver of thy storms; no man's word can be heard when thy voice is among the clouds; no man's hand is strong when thy hand lets loose its winds. The wolf gnawed the heads of our fathers and the scalps of their murderers hang not in the lodges of our mothers. Great father spirit, send not thine anger out ; hold in thy hand the winds; let not thy great voice drown the death yell while we hunt the nurderers of our fathers.' I and the five others then built in the middle of the lodge a fire, and in its bright light the Great Spirit saw the wampum and the skins and the white buffalo hide. Five days and nights I and the five others danced and smoked the Medicin and beat the board with sticks and chronited away the power of the great edicin Mmcn that they might not be evil to us and bring sickness into our bones. Then when the stars were shining in the clear sky we swore, (I must not tell what, for it was in the ear of the Great Spirit,) and went out of the lodge with our bosoms full of anger against the murderers of our fathers, whose bones were in the jaws of the wolf; and went for their scalps to hang them in the lodges of our mothers." See him strike the aged tree with his war elub, again, again, nine times. "So many Cumanches did I slay, the murders of my father, before the moon was round again and lass upon the castern plain." This is not merely an imagined scene of former times in Bayou Salade. All the essential

other hunting grounds, whenever the old braves assembled to celebrate the valorous deads of their younger days. When these exciting relations were finished, the young men of the tribe, who had not yet distinguished themselves, were exlorted to seek glory in a himilar way. And woo to him who passed his manhead without ornamenting the door of his lodge with the sealps of his emenics. th

ha

centhe tip pu 20

An,

-HONDYDW BILCO

18

of

pla

. wa

oſ

tre

080

8W)

fati

ini

the

of

bef

bea

bor

W

a v

ani

too

and

wh

jus

exp

syn

wh

bee

be

gid

the

nta

der

nes

ren

me

we

and

pro

thi

This valley is still frequented by some of these trikes as a summer hount when the heat of the plains renders them uncomfortable. The Entuws were scouring it when we passed. We therefore crossed the river to its northern bank and followed up its northern branch eight miles, with every eye keonly searching for the appearance of focs; and made our encampment for the night in a deep chasm overluing by the long branches of a grove of white pines. We built our fire in the dry bed of a mountain torrent, shaded by bushes on the side toward the valley, and alsoye, by a dense mass of boughs, so effectually, as not only to conceal the blaze from any one in the valley, but also to prevent the reflection from guilding too high the conspicuous foilage of the neighboring trees.-Aft our horses had fed themselves we tied them

our couches, that they might not, in case nck, be driven away before we had an y of defending them, and when we re-

c y of actentianty them, and when we retired, threw water upon our fire that it might not guide the Indians in a search for us; just new caps upon our arms, and trusting to our dog and mule, the latter in such cases always the most skilful, to seem. Their approach, tried to skeep.— But we were too near the snows. Chilling winds sucked down the vale and drove us from our blankets to a shivering watch during the remain. Also for our brave intentions, they ended in an ague fit.

Our guide informed us that the Eutaws reside on both sides of the Entaw or Anshuae mountans; that they are continually migrating from one side to the other; that they speak the Spanish language; that some few half breeds have embraced the Uatholic faith; that the remainder yet hold the simple and sublime faith of their forefathers, in the existence of one great creating and sustaining cause, mingled with a belief in the ghostly visitations of their deceased Medicin men, or diviners: that they number 1000 families. He also stated that the Cheyennes are a band of renegadoes from the Eutaws and Camanches; that they are less brave and more thievish than any other tible living in the plains south of Arkansas.

they might not be evil to us and bring siekness into our bones. Then when the stars were shining in the clear sky we swore, (I must not tell what, if it was in the car of the Great Spirit,) and went it was in the car of the Great Spirit,) and went it was in the car of the Great Spirit,) and went it was in the car of the Great Spirit,) and went it was in the car of the Great Spirit,) and went it was in the car of the Great Spirit,) and went it was in the car of the Great Spirit,) and went it was in the car of the Great Spirit,) and went see any was on the height of land between the were in the jaws of the wolf; and went for their scalps to hang them in the lodges of our mothers." See him strike the aged tree with his war club, if a law, the murders of my father, before the plain." This is not merely an imagined secret of former times in Bayou Salade. All the essential incidents related, happened yearly in the was at the ball head of James Peak, to the cast 100 miles distant were the boken and from plain." through which the south fork of the Platte, after having gathered all its mountain tributaries, forces its roaring, enscade course to the plains. To the north, the low, timbered and grassy hills, some tipped with mow and others crowned with fofty pines, faded into a smooth, dim and regular horizon.

CHAPTER V.

An Ascent-A Misfortune-A Death-The Monutain of the Halvy Cross-Lesping Fluers-Killing & Buffalo-Asses and Tyrants-Pentler, &c. - Geography-Something about Descending the Scherick of the Water Davage Mittee-ter and the Scherick of the Water Davage Mittee-ter and Scherick of the Water Davage Mittee-Mittee Scherick of the Water Davage Mittee-Mittee Scherick of the Water Davage Mittee-Assess of the Scherick of the Scherick of the Mitterset-Two White Men a Ngawe and Child-A Dava Mana-What is Tastelu-Trapping-Blackfoot and Namar-A Bioody Incident -A Care-I Lit Spring-The Davage Terrer, Mitter Actional Scherick of the The Water Mitter-tild Peris-David Before Terrer-Wolves and their Pare-Doc Schlog-Tu Ute Nake River-Talics Description David Crockett-Fliendatup-to Givine and their Pare-Doc Schlog-Tu Ute Make River-Talics Booldoniet - Wolve and its Hillsrittee-Grinder Schlore The Coherator of the Water The Array Given and Guianabia anong them-Water Partes-Longe River March Schlog Ceremonies-The Array Longe of the Great Schlog Terrer More and the Mitter The Arrise Schlore The first Stochnie who awa Walke Man.

The ascent to this hight was not as laborious as the one near the Arkansas. It lay up the face of a mountain that formed a larger angle with plane of the horizon than did the other. But it was clothed with a dense forest of pines, a species of double leaved hemlock, and spruce and fir trees, which prevented our animals from falling over the precipices, and enabled us to make long sweeps in a zigzag course that much relieved the fatigue of the ascent. We however met here a misfortune of a more serious nature to us, than the storm that pelted us on the other ridge. One of the horses belonging to our guide sickened just before arriving at the summit and refusing to bear farther the burden which he had theretofore borne with case and apparent pride, sunk under it. We roused him-he rose upon his legs and made a willing attempt to do his duty-but the poor animal failed in his generous effort. We therefore took off his pack, put it upon my saddle horse, and drove him before us to the summit, from whence we enjoyed the beautiful prospect I have just described. But we felt little interest in the expanse of sublimity before us; our eyes and sympathies too, were turned to the noble animal which was now suffering great pain. He had been reared in the mountains ; and it seemed to be his highest pleasure to tread along their giddy brinks. Every morning at his post, with the other horse belonging to his master, he would stand without being fastened and receive his burden; and with every demonstration of willingness, bear it over the mountains and through tor. rents till his task was ended in the night encampment. Such a horse in the desolate regions we were traversing, the bearer of our wearing apparel and food, the leader of our band of animals, the property of our kind old Kentuckian, the onethird of all his worldly estate was no mean obr

ject of interest. After noticing him awhile, we perceived symptoms of his being poisoned, administered whatever medicines we possessed suited to the case, and left him to his fate for the night. Rain during the day, frost during the night; ice in our camp kettles an inch in thickness.

We were out early on the morning of the 25th, and found our guide's horse living. We according. ly saddled, packed and started down the valley of a small head stream of Grand River. The sick horse was driven slowly along for about five miles when he refused to go farther. It now became evident that he had been eating the wild pars. nips at our last encampment on the other side of the ridge. That he must die became, therefore, certain, and we unpacked to see the breath from his body before he should be left to the merciless wolves. He died near daylight down, and as thu path before us was rough and bushy, we concluded to remain on the spot for the night. Our anxiety for the life of this excellent animal had well nigh led us to pass unobserved one of the most singular cusiosities in nature-a cross of crystalized quartz in the castern face of a conical mountain !

There were, on the western side of the stream which we were following down, a collection of butes or conical peaks clustered around one, whose top was somewhat in the form of the gable end of an ancient church. This cluster was flanked on each side by vast rolls or swells of earth and rock, which rose so high as to be capped with snow. In the distance to the West, were seen through the openings between the butes, a number of spiral peaks that imagination could have said formed the western front of a vast holy edifice of the eter. nal hills. On the eastern face of the gable bute there were two transverse seams of what appeared to be crystalized quartz. The upright was about 60 feet in length ; the cross seam about 20 feet, thrown athwart the upright near its top and lying parallel to the plane of the horizon. I viewod it ba the sun rose over the castern mountains and fell upon the glittering crystals of this emblem of the Saviour's suffering ; built with the foundations and treasured in the bosom of these granits solitudes. A cross in a church, however fallen we may sup. pose it to be from the original purity of worship, excites, as it should, in the minds of all reasonable men, a sacred awe arising from the remembrance of the scene in Judea which spread darkness like the night over the earth and the sun. But how much more impressive was this cross of living rock-on the temple of nature where priest never trod; the symbol of redeeming love, engraven when Eden was unscathed with sin, by God's own hand on the brow of his everlasting mountains .---The trappers have reverently named this peak the " Mountain of the Holy Cross." It is about 800 feet in hight above the level of the little brook, which runs a few rods from its base. The upper end of the cross is adout 100 feet below the summit. There are many dark and stately groves of pine and balsani fir in the vicinity. About the brooks grow the black alder and the laurei; the honcysuckle and a great variety of wild flowers adorn the crevices of the rocks. The virgin snows of ages whiten the lofty summits around; the voice of the low murmuring rivulets trembles in the sacred silence : " O solitude, thou art here," the lip moves to speak. " Pray, kneel, adore," one

ild braves a of their relations ribe, who were ex. And woo rument. ha of his

of these sat of the c Eutaws therefore 1 followed every eye fers; and in a deep if a grove e dry bed m the side lense mass to conceal aut also to high the r trees.tied them ot, in case we had an ien we re. might not put new r dog and the most o sleep .-ing winds from our ie remain. was burst. ided in an

ws reside nountans ; n one side anish lan. embraced yet hold orefathers, d sustain. he ghostly en or di. He also of renegathat they any other Isas. ng of the direction. np to jerk frosts and idge, Our ween the nd River, olerade of had a fine Anahuac the ridge waters of at towered cast 100 ning alitis seems to hear softly breathed in every breeze. " It is holy ground. "

26th. On march at 6 o'clock and traveled down the small strear.1 which had accompanied us on the 24th and 25th. As we advanced the vallies opened, and the trees, pine, fur, white oak, cotton wood, quakingasp, &c. became larger and taller. The wild flowers and grass became more luxuriant. As we were on an Indian trail, our course, was as nearly a right line as the eye of that race could trace among the lower hills. Hence we often left the stream and crossed the woody swells; not hills; not mountains; but vast swelling tracts of land that rise among these vales like half-buried spheres, on which, frequently for miles about us, pine and fir trees of the largest size had been prostrated by the winds. To leap our animals over these, and among them, and into them, and out of them, and still among them, floundering, tearing packs and riders-running against knots and tumbling upon splintery stubs and rocks, were among the annuscements of getting through them. The groves of small quakingasp, too, having been killed by the elk, in some places, had fallen across our track so thickly that it be. came necessary to raise the foot over one at almost every step. Here my Puebla mare performed meny a feat of "high and lofty tumbling." She could leap the large pines, one at a time, with satisfaction to herself; that was worthy of her blood. But to step, merely step, over one small tree and then over another, seemed to be too much condescension. Accordingly she took a firm un. alterable stand upon her reserved rights, from which naither pulling nor whipping seemed likely to move her. At length she yielded, as great men sometimes do, her own opinion of constitutional duty to the will of the people, and leaped among them with a desperation that ought to have annihilated a square mile of such obstacles. But instead thereof, she turned a summerset into about the same quantity of them, and there lay " alone in her glory," till she was tumbled out and set up

again. The valley during the day's journey had apdark mountains of rock, some of which, lying westward, were tipped with shining ice. Far beyond these appeared the Anahuae ridge. Snow in the south was yet in sight-none seen in the east and north. The valley itself was much broken, with minor rocky declivities, bursting up between the "swells," and with fields of large loose stones laid bare by the torrents. The buffalo were seen grazing in small detached herds on the slopes of the mountains near the lower none of these animals were seen. Our guide informed me that the habit of them is to " follow the snow." In other words, that as the snow in summer melts away from the lowlands, they fol. low its retiring banks into the mountains. And when it begins in autumn to descend again, they descend with it, and pass the winter in the valley. He also accounted for the absence of the male deer in a similar way; and added that the does, when they bring forth their young, forsake their male companions until the kids are four or

unnatural male is disposed to destroy his offspring during the period of its helplessness. Some rain fell to.day.

27th. We commenced our march this morning at 6 o'clock, traveled as our custom usually was, till the hour of 11, and then halted to breakfast, on the bank of the stream. The face of the country along the morning's trail was much the same as that passed over the day before; often beau tiful but oftener sublime. Vast spherical synchis covered with buffalo, and wild flowering glens echoing the voices of a thousand cascades, and countless numbers of lofty peaks crowding the sky, will give perhaps a faint idea of it. As the stream that we had been following bore to the westward of our course, we in the afternoon struck across a range of low hills to another branch of it that came down from the eastern mountains, and encamped upon its banks. These hills were composed of hard gravel, covered with two or three inches of black loan. In the deep vales the mountain torrents had swc1t away the soil and left the strata bare for miles along their courses. The mountain flax and the large thistle flourished everywhere. The timber was the same in kind as we had passed the three last days. The groves were principally confined to the lower portions of the ravines which swept down from the snowy hights. The Anahuae range in the west appeared to dip deeper in the horizon, and recede farther from us. Une half only of its altitude as seen from the dividing ridges was now visible. We were doubtles lessening our own altitude materially, but the difference in the apparent hight of this ridge was in part produced by its increased distance. It had evidently begun to tend rapidly towards the Pacific.

An aged knight of the order of horns strode across our path near 4 o'clock, and by his princely bearing invited our old trapper to a tilt. His Kentucky blood could not be challenged with impunity. He dropped upon one knee-drew a close sightclove the bull's heart in twain and sent him groaning upon the sand. He was very poor, but as we had reason to fear that we were leaving the buffalo "beat," it was deemed prudent to increase the weight of our packs with the better portion of his flesh. Accordingly the tongue, heart, leaf fat and the "fleece" were taken, and were being lashed upon our mule, when an attack of billious bravery seized our giant in the extremities, and he began to kick and heat his horse for presuming to stand on four feet, or some similar act, without his permission, in such gallant style, that our mule on which the meat was placed leaped affrighted from us and dropped it on the sand. We were all extremely vexed at this, and I believe made some disparaging comparisons between the intellects of asses and tyrants. Whether our mule or Smith felt most aggrieved thereby we were never informed. But the matter was very pleasantly disposed of by our benevolent old guide. He turned the most with his foot and kicked it good naturedly from him, and said in his blandest manner, " No dirt in the mounting but sand-the teeth can't go that ; " and mounted his horse for the march, we traveled 20 miles and encamped.

their male companions until the kids are four or 28th. 18 miles down the small valleys between five months old; and this for the reason that the sharp and rugged hills; crossed a number of

in the second sni tai any we cal of bro ing tim the side ma 13 gre wes me the trai high leav this by (fyin seri niag skir plai taik mou bear Parl fres foun Am ter, ciou mix male DOILIT blac with and blac. hahi here. prev from shall villa their gene or pe to b is in The poure out t more readi a da are re squir rous. or th nuna burro town " v is. ner."

2

is offspring Some rain

is morning sually was, breakfast, ace of the s much the fore ; often rical synchis ering glens scades, and owding the it. As the bore to the e afternoon to another the eastern nks. These overed with In the deep t away the along their large thistle as the same last days. to the lower down from inge in the porizon, and y of its alties was now g our own in the aprt produced ently begun

strode across cely bearing s Kentucky punity. He ose sightt him groanr, but as we ing the bufto increase r portion of art, leaf fat were being k of billious mitics, and for presumsimilar act, t style, that need leaped n the sand. and 1 bearisons bes. Whether ved thereby matter was nevolent old us foot and nd said in e mounting nd mounted ed 20 miles

ys between number of small streams running westward. The mountains along our way differed in character from any we had heretofore passed. Some of them were composed entirely of earth, and semi cliptical in form; others embraced thousands of acress of what seemed to be mere elevations of fine brown gravel, rising swell above swell and sweeping away to the hight of 2000 feet; desitute of timber save a few slender strips which grew along the rills that trickled at long intervals down their sides. We encamped again on the bank of the main stream. It was 100 yards in width; water 14 feet deep, entrent 6 miles the hour.

29th. Today we struck Grand River, (the great southern branch of the Colorado of the west,) 20 miles from our last night's encampment. It is here 300 yards wide, current 6 miles the hour; water from 6 to 10 feet in depthtransparent, but like the atmosphills of much higher temperature than we had met with since leaving the Arkansas. The vallies that lie upon this stream and some of its tributaries, are called by the hunters "The Old Park." If the qualifying term were omitted, they would be well described by their name. Extensive meadows running up the valleys of the streams, woodlands skirting the mountain bases and dividing the plains, over which the antelope, black and white tailed deer, the English hare, the big horn or mountain sheep, the gristy, grey, red and black bears, and the buffalo and clk, range,-a splendid Park indeed; not old, but new as in the first fresh morning of the creation. Here also are found the prairie and the large grey wolf, the American panther, beaver, pole cat, and land otter. The grisly bear is the largest and most ferocious-with hair of a dirty brown color, sparsely mixed with those of a yellowish white. The males not unfrequently weigh 5 or 6 hundred pounds. The grey bear is less in size, hair nearly black, interspersed along the shoulders and hips with white. The red is still less, say the trappers, and of the color indicated by the nume. The black bear is the same in all respects as those inhabiting the States. The prairie dog is also found here, a singular animal partially described in a previous page ; but as they may be better known from Lieutenant Pike's discription of them, I shall here introduce it. "They live in towns and villages, having an cylicent police established in their communities. The sites of these towns are generally on the brow of a hill, near some creek or pond, in order to be convenient to water and to be exempt from inundation. Their residence is in burrows, which descend in a spiral form." The Lieutenant caused 140 kettles of water to be poured into one of their holes in order to drive out the occupant, but failed. "They never travel more than half a mile from their homes, and readily associate with rattle snak s. They are of a dark brown color, except their bellies, which are red. They are something larger than a grey squirrel, and very fat ; supposed to be graminivorous. Their villages sometimes extend over two or three miles square, in which there must be innumerable hosts of them, as there is generally a burrow every ten steps. As you approach their towns, you are saluted on all sides by the ery of "*v* ishtonwish," uttered in a shrill piercing manner." The birds of these regions are the sparrow,

hawk, the jackdaw, a species of grouse, of the size of the English grouse; color brown, a tuffed head, and lumbs feathered to the fect; the raven, very large, turkey, turkey-buzzards, geese, all the varieties of ducks known in such latitudes, the bald and grey eagle, mendow lark and robin red breast. Of reptiles, the small striped lizard, horned frog and garter snake, are the most common. Rattle snakes are said to be found among the elifts, but I saw none.

We forded Grand River, and encamped in the willows on the northern shore. The mountains in the west, on which the snow was lying, were still in sight. The view to the cast and south was shut in by the neighboring hills; to the north and north-cast, it was open, and in the distance appeared the Wind River and other mountains, in the vicinity of the 'Great Gap.' During the evening, while the men were angling for trout, Kelly gave me some account of Grand River and the Colorado of the West. Grand River, he said, is a branch of the Colorado. It rises far in the cast among the precipitous hights of the castern range of the Rocky Mountains, about midway from the Great Gap and the Kenyon of the South Fork of the Platte. It interlocks the distance of 60 miles with the waters of the Great Platte; its course to the point where we crossed, is nearly due west. From thence it continues in a west by north course 160 miles, where it breaks through the Analman Ridge. The cliffs of this Kenyon are said to be many hundred feet high, and overhanging ; within them is a series of caseades, which roar like Niagara when the river is swollen by the freshets in June. After passing this Kenyon, it is said to move with a dashing, foaming current in a westerly direction 50 miles, where it unites with Green River, or Sheetskadee, and forms the Colorado of the West. From the junction of these branches the Colorado has a general course from the northeast to the south-west, of 700 miles to the head of the Gulf of California. Four nundred of this 700 miles is an almost unbroken chasm of kenvonwith perpendicular sides hundreds of feet in hight, at the bottom of which the waters rush over continuous caseades. This kenyon terminates 30 miles above the Gulf. To this point the river is mavigable. The country on each side of its whole course is a rolling desert of brown loose earth, on which the rains and dews never fall.

A few years since, two Catholic Missionaries and their servants, on their way from the mountains to California, attempted to descend the Color-65. They have never been seen since the morning they commenced their fatal undertaking. A party of trappers and others made a strong boat and manned it well, with the determination of floating down the river to take the beaver that they supposed lived along its banks. But they found themselves in such danger after entering the kenyon, that with might and main they thrust their frembling boat ashore and succeeded in leaping upon the crags and lightening it before it was swallowed in the dashing torrent. But the death which they had escaped in the stream, still threatened them on the erags. Perpendicular and overhanging rocks frowned above them ; these they could not ascend ; they could not cross the river; they could not ascend the river, and the foaming cascades below forbade the thought of committing themselves

Night enme on, and the ngain to their boat. difficulty of keeping their boat from being broken to pieces on the rocks, increased the anxieties of their situation. They must have passed a horrible night,-so full of fearful expectations, of the certainty of starvation on the crags, or drowning in the stream. In the morning, however, they examined the rocks again, and found a small projecting crag, some 20 feet above them, over which, after many efforts, they threw their small boat-rope and drew the noose taught. One of the number then climbed to explore. He found a platform above the erag, of sufficient size to contain his six companions, and a narrow chasm in the overhanging wall, through which it appeared possible to pass to the upper surface. Having all reached the platform, they unloosed their lassoo, and, bracing themselves as well as they could, with their ritles in the moving, dry earth beneath their feet, they undertook the ascent. It was so steep that they were often in danger of being phinged together in the abyss below. But by digging steps in the rocks, where they could be dug with their rifle-barrels, and by making use of their lassoo where it could be used, they reached the upper surface near sunset, and made their way back to the place of departure. The above is a mountain-legend, interesting indeed, but

"I cannot tell how the trath may be, I tell the tale as 't was told to me."

At day-light, on the 30th, our cavalcade was moving across the woody ridges and verdant valleys between the crossings of Grand River and its great north fork. We struck that stream about 10 o'clock. Its water was beautifully clear,average depth 2 fect, and current 4 miles the hour. It is said to take its rise in the mountains, near the south side of the 'Great Gap,' and to flow, in a south-westerly course, through a country of broken and barren plains, into Grand River, 20 miles below the crossings. We ascended rapidly all the day. There was no trail to guide us ; but our worthy guide knew every mountain top in sight. Bee lines through immense fields of wild sage and wormwood, and over gravelly plains-a short halt for a short breakfast-a constant spurring, and trotting, and driving, deposited us at sunset at the foot of a lofty mountain, clothed with heavy timber. It was the dividing ridge between the waters of Grand and Green Rivers. We must cross it. We therefore turned out the animals to feed-ate a scanty morsel of dried meat, and went to our conches, for the strength requisite for the task. About the middle of the night the panthers on the mountain gave us a specimen of their growling capacities. It was a hideous noise : deep and broken by the most un-earthly screams! They were gathering for prey; for our horses and ourselves. We drove up the animals, however, tied them near the camp, built a large and bright fire, and slept till daylight.

At sunrise, on the morning of the 31st, we stood on the summit of the mountain, at the base of which we had slept the previous night. It was the very place from which I wished to view the outline of the valley of Grand River, and the snowy ridge of the Anahuac. And it was as favorable an hour for my purpose as I could have selected from the

hights, sufficiently to give the valley of the Grand River to the south-east of me, those strong contrasts of light and shade which painters know so well how to use when sketching a mountainscene at early morning, or when the sun is half hidden at night. The peaks were bright, the dcep shadows sprang off from the western sides, above faintly, and deepening as they descended to the bases, where the deep brown of the rocks and earth gave the vales the semblance of undisturbed night. The depression of the valley, as 1 have termed it, was in truth a depression of a vast tract of mountains; not unto a plain or vale; but a great ravine of butes and ridges, decreasing in hight from the limit of vision in the north-cast, east and southand falling one below another toward the stream, into the diminutive bluffs on its banks. The valley below the crossing was less distinctly seen. Its general course only could be distinguished among the bare hills upon its borders. But the great main chain, or Analiuac range, came sweeping up from the Arkansas more sublime, if possible, in its aspect than when viewed from the hights farther south. It was about 100 miles distant, the length of the section in view about 160; not a speek on all its vast outline. It did not show as glaciers do; but like a drift of newly-fallen snow heaped on mountains-by some mighty efforts of the elements ; piled from age to age ; and from day to day widening and hightening its untold dimensions. Its width, its hight, its cubic miles, its mass of rock, of earth, of snow, of ice, of waters ascending in clouds to shower the lowlands or renew its own robes of frosts, of waters sent rushing to the seas, are some of the vast items of this sublimity of existence. The light of the rising sun falling upon it through the remarkably transparent atmosphere of these regions, made the view exceedingly distinct. The intervening space was thickly dotted with lesser peaks, which, in the lengthened distance, melted into an apparent plain. But the elevation of the great Anahuae ridge, presenting its broad, white side to the morning light in that dry, clear, upper air, seemed as distinctly seen as the tree at my side. An immensity leaning on the vault of heaven ! In the north-west it manifestly trended toward the north end of the Great Salt Lake. But I must leave this absorbing scene for the journey of the day. The ascent of the dividing ridge, from which I took this extensive survey of all this vast, unknown, unexplored portion of the mountains, was comparatively easy. We threaded, indeed, some half-dozen precipices in going up, within an inch of graves 500 feet deep. Yet, as none of us lost our brains on the rocks below, these narrow and slippery paths cannot be remembered in connection with incidents either remarkable or sad.

With this notice of mountain turnpikes, I will be obliged to my readers to step along with me over the bold summit and look at the descent, yes, the descent, my friends. It is a bold one : one of the men said " four miles of perpendicular;" and so it was. Or if it was not, it ought to have been, for many very good reasons of mathematical propriety that are as difficult to write as to comprehend. It was partially covered with bushes and t.ecs, and a soft vegetable mould that yielded to our horses' feet, but we, by dint of holding, bracing, and sliding, arrived safewhole day. The sun had just risen over the eastern | ly at the bottom, and jogged on merrily six or

sev WO hac can lyı our in t trac sup An insi 868 tha tion fore the bro Kel own the the the joy side dug pan the tha the our wer froi Hol falo Pla ing Sont the the selv diar on goo anti and Bro and tha and to s sno fron kim Aft retu stre regu and Tu four But am a pe left hills fork very busľ

seven miles over harren ridges, rich plains, and woody hills to the head of Tumbleton park. We had turned out our animals to eat, hung our camp-kettle over the fire to boil some bits of grisly meat that we had found among the rubbish of our packs, and were resting our wearied frames in the shade of the willows, conversing about the tracks which we had seen five miles back; one supposing that they were made by Indians, the Arrapahoes or the Shoshonics, while our old guide insisted that they were made by white men's horses; and assigned as a reason for this opinion, that no Indians could be traveling in that direction, and that one of the horses had shoes on its fore feet; when the Arrapahoe war-whoop and the clattering of hoofs upon the side hill above, brought us to our feet, rifle in hand, for a conflict. Kelley seemed for a moment be in doubt as to his own conclusions relative to the tracks, and as to the color of those unceremonious visiters. But as they dashed up, he leaped the brook, and seized the hands of three old fellow-trappers. It was a joyful meeting. They had often stood side by side ... battle; and among the solemn mountains dug the lonely grave of some slaughtered com-panion; and together sent the averging lead into the hearts of the Blackfeet. They were more than brothers, and so they met. We shared with them our last scraps of meat.

They informed us that they had fallen in with our trad, and followed us under a belief that we were certain friends whom they were expecting from St. Louis with goods for the post at Brown's Hole; that the Arrapahoes were fattening on buf. falo in the Bull Pen, on the north fork of the Platte ; that the S homes or Snakes were starying on roots on G Bear River; that the Blackfeet and Sioux wer the neighborhood; that there was no game in the mounth os except on the head-waters of Snake River ; I that themselves were a portion of a party of white men. Indians, and squaws, on their way to Bent's Fort on the Arkansas, to meet Mr. Thompson with the goods before named; that we might reasonably anticipate starvation and the arrows of the Sioux. and other kindred comforts along our journey to Brown's Hole. Mr. Craig, the chief of the party, and part owner with Mr. Thompson, assured us that the grass on the Columbia was already dry and scarce ; and if there should prove to be enough to sustain our horses on the way down, that the snows on the Blue Mountains would prevent us from reaching Vancouver till the spring, and kindly invited us to pass the winter at his Post. After two hours' tarry with us he and his party returned to their camp. Tumbleton's Park is a beautiful savannah,

stretching northwesterly from our camp in an irregular manner among groves of pine, spruce, fir, and oak. Three hundred yards from us rose Tumbleton's Rock, one of those singular spires found in the valley of the mountains, called Butes. It was about 80 feet in hight, 20 in diameter at the base, and terminated at the top in a point. Soon after our new neguaintances had left us, we "caught up" and struck across the hills in a north-easterly course toward the north fork of Little Bear River. The traveling was very rough, now among fields of loose stones and bushes, and now among dense forests; no trail to || modato yourself with a dish of " ranscendental-

aid us in finding the way; new ground even to our guide. But he was infallible. Two hours' riding had brought us upon an Indian trail that he had heard of ten years before; and on we rushed, reader, among the fallen pines, two feet, three feet in diameter, raised, as you see, one foot, two feet from the ground. The horses and mules are testing their leaping powers. Over they go, and tip off riders and packs, &c., &c. A merry time this. There goes my Puchla mare, head, heels, and neck, into an acre of cravy logs. Ho, halt ! Puebla's down, mortally wounded with want of strength ! She 's unpacked, and out in a trice ; we move again. Ho ! whistle that mule into the track ! he'll be off that ledge there. Movo them on ! move ! cut down that sapling by the low part. of that fallen tree ! drive over Puebla ! There she goes ! long legs a benefit in bestriding forests. Hold ! hold ! hold ! that pack horse yonder has anchored upon a pine ! Dismount ! back her out ! she has hung one side of herself and pack upon that knot! away! ho! But silence! a deer springs up in yonder thicket ! Kelly creeps forward --halt ! hush ! hu---! Ah ! the variet ! he is gone ; a murrain on his fat loins ! a poor supper we'll have to-night ! no meat left, reader, not a particle ; nor coffee, tea, nor salt ! custom of society here to starve! suppose you will conform ! Stay, here 's trouble! but they movel one goes down well! another, another, and another! My Puebla mare, reader, that six foot frame standing there, hesitating to descend that narrow track around the precipice ! she goes over it ! bravely done! A ten feet leap! and pack and all stuck in the mud. That mule, also, is down in the quagmire ! a lift at the pack there, man ! the active, tireless creature ! he's up and off. Guide, this forest is endle s! sha'n't get out to-night. But here we go merrily onward ! It is dark enough for the frogs of Egypt ! Halt ! halt ! ho ! Pue-ble down again—laid out among the logs ! Pull aw upon that pack there, man ! help the sinner to het feet again for another attempt to kill herself. Beautiful pines, firs, and hemlocks, these, reader; but a same of hurricanes has been let loose among they not long since. The prostrate shin. "le tumber, ch ? 't would cover a roof over the city f London; and make a railroad to run the Thames into Holland. Halt ! halt ! unpack ! we camp here to night. A little prairie this, embosomed, nestled, &c., among the sweet evergreen woodlands. Wait a little now, reader, till we turn 1 -> animals loose to feed, and we'll strike ne where withal to dry your wet garments,

disperse a portion of this darkness. It is difficult kindling this wet bark. Joseph, sing a song ! tind a hollow tree ! get some dry leaves ! That horse is making into the forest ! better tie him to a bough ! That 's it; Joseph ! that's a youthful blaze ! give it strength ! feed it oxygen ! it grows ! Now for our guest. Seat yourself, sir, on that log ! rather damp comfort ! the best we have! homespun fare! the ton of the country ! We're in the primeval state, sir, where the soul goes back to its elementary impulses-to the repose of first principles. We regret our inability to furnish you food, sir. But as we have not, for the last few days, indulged much in that merely animal gratification, we beg you, sir, to accom-

of the Grand strong coners know so n mountain. sun is half bright, the estern sides, descended to he rocks and f undisturbed r, as I have f a vast tract ; but a great in hight from and south-I the stream, s. The valtly seen. Its ished among ie great main ping up from , in its aspect arther south. ength of the cck on all its eiers do; but ed on mounements; piled widening and Its width, its k, of earth, of in clouds to own robes of cas, are some of existence. on it through re of these reistinct. The d with lesser ance, melted vation of the broad, white , clear, upper he tree at my the vault of festly trended t Salt Lake. cene for the the dividing e survey of all of the mounthreaded, ining up, within et, as none of w, these narmembered in rkable or sad. apikes, I will ong with me the descent, s a bold one : f perpendicunot, it ought d reasons of s difficult to vas partially a soft vegetaet, but we, by arrived safe. nerrily six or

ism ; and with us await patiently a broiled steak, a few days along the track of time to come.

It was 10 o'clock at night when we arrived at this encampment. It had been raining in tor-rents ever since night-fall. The rippling of a small stream had guided us after the darkness shut in. Drenched with rain, shivering with cold, destitute of food, and with the appetite of wolves, we availed ourselves of the only comforts within our reach-a cheering pine-knot fire, and such sleep as we could get under the open hea-vens in a pelting storm. The general face of the country through which the afternoon's travel had carried us, was much broken; but the inequalities or hills and valleys, to a very considerable extent, were covered with a rich vegetable loam, supporting a heavy growth of pine, spruce, quaking-asp, &c. The glader that intervened were more beautiful than I had seen. Many were covcred with a heavy growth of timothy or herds grass, and red top in blossom. Large tracts in the skirts of the timber were thickly set with Sweet-sicily. The mountain flax, was very abundant. I had previously seen it in small patches only; but here it covered acres as densely as it usually stands in fields, and presented the beautiful sheet of blue blossoms so grateful to the lords of the plough. I had noticed some days previous, a few blades of the grasses just named, standing in a clump of bushes; but we were riding rapidly, and could not stop to examine them and I was disposed to think that my sight had deceived me, What ! the tame grasses of Europe, all that are valuable for stock, the best and most sought by every intelligent farmer in Christendom; these indigenous to the vales of the Rocky mountains ? It was even so.

August Ist. As our horses had found little to eat during the past night, and seemed much worn. by the exceeding fatigues of the previous day, we at early dawn, drew them around our camp, loaded the strongest of them with our packs, and led and drove the poor animals through three miles more of standing and fallen timber, to the opening on Little Bear River, and turned them loose to feed upon the first good grass that we found. It chanced to be in one of Kelly's old encampments ; where he had, some years before, fortified himself with logs, and remained 7 days with a sick fellow trapper. At that time, the valley was alive with creases in height. The consistency of the whole hostile Indians ; but the good man valued the holy principles of humanity more than his life, and readily put it at hazard to save that of his companion. "A fearful time that," said he "the redskips saw every turn of our heads during those seven days and nights. But I baited our horses within reach of my sifle during the day, and put them in that pen at night; so that they could not rush them off, without losing their brains. The buffalo were plenty here then. The mountains were then r. h. Why, say, the bulls were so hold that they would come close to the fence there at night, and bellow and roar till I cased them of their blood by a pill of lead in the liver. So you see I did not go far for meat. Now, the mountains are so poor that one would stand a right good chance of starving if he were obliged to hang up here for seven days. The game is all driven out. No place here for a white man now.

is bull beef. Formerly, we ate nothing but cows, fat and young. More danger then to be sure ; but more beaver too; and plenty of grease about the buffalo ribs. Ah! those were good times; but a white man has now no more business here."

Our general course since entering the mountains at the Arkansas, had been north by west .---It now changed to northwest by north.

Our horses and mules, having caten to their satisfaction the rich grass about our gnide's old encampnicht, we moved on down Little Bear River. The country, as we descended, became more and more barren. The hills were destitute of timber and the grasses; the plains bore nothing but prick-ly pear and wild wormwood. The latter is a shruh growing from 2 to 6 feet in hight. It branches in all directions from the root. The main stem is from 2 to 4 inches in diameter at the ground, the bark rough, of a light greyish col or and very thin. The wood is firm, fine grained, and difficult to break. The leaves are larger, but resemble in form and color those of the common wormwood of the gardens. The flavor is that of a compound of garden wormwood and sage: hence it has received the names of "wild worm-wood and "wild sage." Its stiff and knotty branches are peculiarly unpleasant to the traveler among them. It stands so thickly over thousands of acres of the mountain vallies that it is well nigh impossible to urge a horse through it; and the individual who is rash enough to attempt it, will himself, be likely to be deprived of his moccasins, and his horse of his natural covering of his legs. There are two species of the prickly pear (cactus) here. The one is the plant of low growth, thick eliptical leaves armed with thoms. the same as is found in the gardens of certain en-rious people in the States. The other is of higher growth, often reaching 3 fect. The color is a deep green. It is a columnar plant without a leaf; the surface of the stalk is checked into diamonds of the most perfect proportions, swelling regularly from the sides to the centre. At the corners of these figures grow strong thorns from an inch to an inch and a bilt in length. Six inches from the groun i, branches shoot from the parent stalk in all directions, making an angle with it, of about 45 degrees, and growing shorter as the point of union with the central stalk inplant is alternately pulpy and fibrous. We were making our tedious way among these thorny companions, musing upon our empty stomachs, when we were overtaken by two men, a squaw and child, from Craig's party. They made their camp with us at night. Nothing to cat, starving and weak, we followed the example of the squaw, in cating the inner portion of large thistle stalks. 2d. We rose at daybreak, somewhat refreshed

by sleep, but weak, weak, having eaten but little for four days. The longings of appetite-they are horrible ! Our guide was used to long fasts, and was, therefore, little incommoded. He, however, had been out with his rifle, since the peep of day, and as we were lifting the packs upon our mules, it cracked in the direction of the trail we were about to travel. We hestened away to him with the eagerness of starving men, and found him resting unconcernedly upon his rifle, waiting Too poor, too poor. What little we get, you see I for us to enjoy with him the roasted loins of an elk, v in ob dle-h passe willo first ' build thoug camp enou overl leath laid After anha good. to the and s piece cover meth knots perie to bu elk. the c broile or ve cions excel good with must fact sprin ctabl food croed tion indu depa 3d anim Duri a res verte from amoi trapp and, of fa dead denc alwa Ður deatl trapy anot head cove robb ance mals loss (and nten cove erct 1y; pros

iu the Rocky Mountains, the Oregon Territory, &c.

out cows. be sure : ise about l times : ss here." ie mounwest .----

their sats old enar River. nore and of timber out prick. tter is a ight. It ot. The meter at eyish col grained, rger, but common is that of id sage: d worm. l knotty traveler housands it is well it; and attempt ed of his covering e prickly it of low h thorns. rtain cuof higher olor is a ut a leaf : liamonda regularly orners of i inch to c inches om the an angle g shorter stalk inho whole We were my comhs, when naw and eir camp ving and quaw, in talks. efreshed but little te-they ng fasts, le, howe peep of upon our trail we y to him nd found , waiting ns of an

elk, which had tumbled from a neighboring cliff, in obedience to his unerring aim. Leaving his saddle-horse to pack the meat on, our little cavalcade passed along a mile, and encamped among the willows on the bank of Little Bear River. The first work, after turning loose our animals, was to build a fire to cook meat. Our squaw companion thought otherwise. She selected a place for her camp beneath the willows, cleared a spot wide enough for her bed, formed an arch of the boughs overhead, covered it with a piece of huffalo tent leather, unloosed her infant from its prison, and laid it upon skins in the shade she had formed. After this, the horses of herself and husband were unharnessed and turned loose to feed. She was a good, cleanly, affectionate body, equally devoted to the happiness of her child, husband, and horses; and seemed disposed to initiate us into every little piece of knowledge that would enable us to discover the wild edible roots of the country, the best method of taking fish, hoppling horses, tying knots in ropes, repairing saddles, &c., which ex-perience had taught her. Our fire had just began to burn brightly, when our guide arrived with the elk. It was very much truised by its fall from the cliff when shot. Yet it was meat; it was broiled ; it was eaten ; it was sweet. No bread, or vegetables, or salt, to the contrary, it was delicious. Four days' fasting is confessed to be an excellent panacea for a bad appetite; and as all good and wholesome rules work both ways, it is, without doubt, a tasteful addition to bad food. must, however, bear my humble testimony to the fact that meat alone, unqualified with gravy, unsprinkled with salt or pepper, unaided by any vegctable or farinacious accompaniment, is excellent food for men. It neither makes them tigers nor crocodiles. On the contrary, it prevents starva. tion when nothing else can be had, and cultivates industry, the parent of virtue, in all the multiplied departments of the gastric system.

3d. Remained in camp all day to refresh our animals, to eat, and hear yarns of mountain life. During these conversations, the great dangers of a residence among the mountains was often reverted to. One class of them, was said to arise from the increasing scarcity of buffalo and beaver among them. This circumstance compelled the trappers to rove over a wider range of country, and, by consequence, multiplied the chances of of falling in with the Sioux and Blackfeet, their deadliest enemics-enemics on whom no dependence could be placed other than this, that they always fight well whenever and wherever met. Our new friends related, in this connexion, the death of one of their old companions, a brave old trapper by the name of Redman. This man, and another called Markhead, were trapping on the head-waters of Green River, when they were discovered by a war party of young Sioux, and robbed of their horses. This was a great annoyance to them. The loss of the value of their animals was inconvenient for the poor men ; but the loss of their services in transporting their traps and furs, and "possibles," (clothing, cooking utensils, &c.,) was severely felt. They must recover them or " cache ;" that is, bury in some secret place in the dry sand their remaining property; forsake their hunt, and abaudon all their lived with the Sioux, and relying on their former friendship for him in their village, determined to go with Markhead and attempt to reason a Sioux war party into a surrender of their plunder. They approached them rifle in hand, and held a parley near the Pilot Bute. The result was, that the Indians demanded and obtained their rifles, discharged them at their owners, killed Redman instantly, and severely wounded his companion.---This occurred in the spring of 1839.

4th. We were early on route this morning, down the banks of Little Bear River ; course northwest. Our track lay so low, that the mountains were seldom seen. A portion of the Anahu. ac ridge in the southwest, was the only hight constantly in view. The plains, as they are called, on cither side of the river, were cut into vast ravines and bluffs. In their side sometimes appeared a thin stratum of slate. Few other rocky strata were seen during a march of 15 miles. About 12 o'clock, we came upon a cave formed by the line. stone and sulphur deposit of a small stream that burst from a hill, hard by. The water had, by constant depositions, formed an elevated channel somo five rods down the face of the hillside; at the termination of which, it spread itself over a circular surface of 150 or 200 feet in circumference. In the centre of this, was an orifice, down which the water trickled into the cave below. As little of the cave could be seen from the ground above, myself and two others attempted to explore it. We found the roof hung with beautifully chrystalized sulphur, and the bottom strown with large quantities of the same material in a pulverized state .--The odor was so offensive, however, that we wero glad to retreat before we had formed a very perfect estimate of its extent and contents. It was about six rods long, eight feet wide, and four feet high. Near it were a number of warm springs. On the bluff, a few rods above it, was a small tract of fused rocks. In all the eircle of vision, however, there were no elevations that indicate any powerful volcanic action in former times; nor any from which these rocks could have tumbled or been thrown. The warm springs, however, in the vicinity may, perhaps, indicate their origin.

The face of the country passed to-day, was dry and barren. A single quaking asp tree here and there, on the sterile bottom lands, and small strips of cotton-wood, whose tops peered from the deep gorges just above the level of the wormwood plains, and a few withered patches of the wild grasses among the patched bluffs, present its whole as-

pect. The sur had nearly set before we arrived at the two principal forks of Little Bear River. When within half a mile of it, one of the trappers who had joined us suddenly started his horse into a quick We gallop in advance of the rest of the party. were surprised by this sudden movement, and hastened after him. As we rose a sharp knoll, our surprise was changed to pleasure, on seeing him in triendly converse with a white face, a fellowtrapper, one of the " white men" of the mountains. He was a French Canadian, fourteen days from Brown's Hole. We were soon across the river, and in his camp among the cotton-wood. Here we found three others to welcome us and give us prospects of gain for the season. Redman had || information of the movements of the Indians .--

They had been attacked by a Sioux war party, a few days before, on Little Snake River, but had es. caped with no other loss than that of a hat and favorite dog. Their opinion was, that we should have the pleasure of meeting them on their way to Brown's Hole. This prospect was extremely grat-ifying to our noble old Kentucky guide. "D—n their eyes," said he, " I'll try to pick up one of the rascals. Redman was as fine a fellow as ever came to the mountains, and they shot him with his own rifle. He was a fool to let them have it, he ought to have shot one of them, d-n 'em, and then died, if he must."

Our elk meat was diminishing fast, under the kind administration of our own and our friend's appetites. And the certain prospect that we should obtain no more for 8 days, wus a source of no in-considerable unensiness to us. And yet we gave Ward, Burns, the squaw, and the four French trappers, being destitute of food, as freely as they would have given to us under similar circumstances, the best piece and as much as they would eat for supper and breakfast. These solitary Frenchmen were apparently very happy. Neither hunger nor thirst annoys them, so long as they have strength to travel and trap and sing. Their camps are always merry, and they cheer theniselves along the weary march in the wilderness with the wild border songs of "Old Canada." The American trappers present a different phase of character .---Habitual watchfulness destroys ever frivolity of mind and action. They seldom snile; the expression of their countenances is watchful, solemn and determined. They ride and walk, like men whose breasts have so long been exposed to the bullet and arrow, that fear finds within them no resting place. If a horse is descried in the distance, they put spurs to their animals, and are at his side at once, as the result may be, for death or life. No delay, no second thought, no cringing in their stirrups; but crect, firm, and with a strong arm, they seize and overcome every danger "or perish," say they, " as white men should," fight-ing promptly and bravely. 5th. This morning we were to part with Burns

and Ward, and the French trappers. The latter pursued their way to the "Old Park," as they called the valley of Grand River, in pursuit of beaver; the former went into the hights in the southwest, for the same object, and the additional one of waiting there, the departure of the Sioux and Blackfeet. These Americans had interested us in themselves by their frankness and kindness ; and before leaving them, it was pleasant to know that we could testify our regard for them, by inoreasing their scanty stock of ammunition. But for every little kindness of this description, they sought to remunerate us ten fold by giving us moecasins, dressed deer and elk skins, &c. Every thing, even their hunting shirts upon their backs. were at our service ;---always kindly remarking when they made an offer of such things, that "the country was filled with skins, and they could get a supply when they should need them." About 10 o'clock, we bade these fearless and generous fellows a farewell, as hearty and honest as any that was ever uttered ; wishing them a long and happy life in their mountain home, and they us a plea-mant and prosperous journey, and took up our march again, down little Bear River for Brown's was fir from satisfying to our exceeding weari-

Hole. It was six or eight "camps" or day's travel ahead of us; the way infested with hostilo Indians -destitute of game and grass ; a horrid journey ! We might escape the Sioux ; we might kill one of our herses and so escape death by starvation ! But these few chances of saving our lives were enough. Dangers of these kinds were not so appalling to us then, as they would have been when leaving the frontier. We had been 60 odd days among the fresh trails of hostile tribes, in hourly expectation of hearing the war whoop raised around us; and certain, that if attacked by a warparty of the ordinary number, we should be des. troyed. We had however crept upon every hight which we had crossed, with so much caution, and examined the plains below with so much care; and when danger appeared near, wound our way among the timber and hights till we had passed it, with so much success, that our sense of danger was blunted to that degree, and our confidence in our ability to avoid it so great, that I verily be-lieve we thought as little of Indians as we did of the lizards along our track.

We still clung to the stream. It was generally about 50 yards wide, a rapid current 6 inches deep, rushing over a bed of loose rocks and gravel, and falling at the rate of about 200 feet to the mile .---During the day a grisly bear and three cubs and an elk showed themselves. One of the men gave chase to the bears with the intention of killing one of them for food. But they eluded his pursuit by running into brush through which a horse could not penetrate with sufficient speed to overtake them. The man in pursuit however, found a charming prize among the brash-a mule-an excellent pack mule, that would doubtless be worth to him, at Brown's Hole, \$100. It was feeding quetly, and so tame as to permit him to approach within ten yards, without even raising its head over the hazle bushes that partly concealed it .---A double prize it was, and so accidental ; obtained at so little expense; ten minutes time only-ten dollars a minute !! But alas for the \$100 ! He was preparing to grasp it, and the mule most subdenly-most wonderfully-most cruelly metamor-phosed itself into an elk !- fat as marrow itself, and sufficient in weight to have fed our company for 12 days-and fled away before our " maid and and her milk pail" companion could shake his astonished locks, and send a little lead after it by way of entreaty to supply us starving wretches with a morsel of meat. After this incident had inparted its comfort to our disappointed appetites we passed on, over, around, in and among deep ravines, and parched, sterile and flinty plams, 'or the remainder of our ten miles' march, and encamped on the bank of the river. The last of our meat was here cooked and eaten. A sad prospect. No game ahead, no provisions in possession ! We caught 3 or 4 small troat from the river for break. fast, and slept. I was much debilitated by want of food and the fatigues of the journey. I had appropriated my saddle borse to bear the packs that had been borne by Kelley's before its death : and had, consequently, been on foot ever since that event, save when 'y guide could relieve me with the use of his sadule beast. But as our Spanish servant, the owner and myself, had only his horse's services to bear us along, the portion to each

ncss. horse ill cor thirst out fe

6th of th pear powe lation earth No 1 notor it we show halte had I trapp relish the w end ; way Our recoi guide ťhat . him. For. faile forta unus on th made man as th ailen 7t ward deser ter i with dang Kell deter whil battl the e to be and stop and ran so th agai WOR woo belie with mer dark food thire lowi rive pude wate no a thirs evile w.00

s travel Indians ourney ! kill one vation ! s were t so apn when ld days hourly raised a warbe des. y hight on, and re; and ur way passod danger ence in rily bee did of

enerally en deep, rel, and mile .--ubs and en gave ing one is pura horse o overfound a -an exworth to feeding proach its head cd it .--btained ly-ten): Ho ost sub. etamor. w itself, ompany wid and kc his er it by retches ent had petites ig deep ins, tor and enst of our rospect. n! We breaky want I had c packs death ; ice that ne with Spanish horse's o cach

wcari-

ness. Blair and Wood also, had had only one horse from El Peubla. We were, therefore in an ill condition to endure a journey of 7 days-over a thirsty country, under a burning sun-and without food.

6th. 18 miles to day over the barren intervales of the river. The wild wormwood and prickly pear were almost the only evidences of vegetative powers which the soil presented. A rugged desolation of loam and sand bluffs, barren vales of red earth, and an occasional solitary boulder of granite. No mountains even, to relieve the dreary mo-notony of the sickening sight. About 12 o'clock it was pleasant to see a small band of aniclope show themselves on the brink of a bluff. We halted, and attempted to approach them ; but they had been hunted a few days before by the French trappers whom we had met, and by no means relished our companionship. Away they ran like the wind. Our hopes of finding game were at an end; the French trappers had seen on all their way out, no other game than this band of antelope. Our faithful grey hound could be eaten as a last recourse, and we traveled on. Our excellent guide insisted upon walking nearly all the way that I might ride. This was inestimably kind in him. But the act flowed from his own goodness. For, during our long journey together, he had never failed to take every opportunity to make me comfortable. We arranged our camp to night with unusual care. The Sioux were among the hills on the right, and every preparation was therefore made to receive an attack from them. But like many other expectations of the kind, this vanished as the beautiful mountain morn dawned upon the silent desert.

7th. To-day we traveled across a great southward bend in the river ;-face of the country a desert-neither free nor shrub, nor grass, nor water in sight. During the afternoon we fell in with an old grisly bear and two cubs. It was a dangerous business, but starvation knows no fear. Kelly and Smith, having horses that could run, determined to give chase and shoot one cub, while the grey hound should have the honor of a battle with the other. Under this arrangement the chase commenced. The old bear, unfaithful to her young, ran ahead of them in her fright, and showed no other affection for them than to stop occasionally, raise herself on her hind feet, and utter a most pitcous scream. The horses soon ran down one cub, and the grey hound the other, so that in half an hour we were on the route again with the certain prospect of a supper when we should encomp. Ilad we found water and wood where we killed our meat we should have believed it impossible to have proceeded further without food. But as necessity seldom deals in merey, she compelled us in this case, to travel till dark before we found wood enough to cook our food, and water enough to quench our parching thirst. At last turning from our track and following down a deep ravine that ran toward the river, we came upon a filthy, oozing sulphurous puddle which our horses, though they had had no water the entire day, refused to drink. There was no alternative however between drinking this and thirsting still, and we submitted to the lesser of two evils. We drank it; and the aid of dry wormwood for fuch boiled our meat in it. These cubs was finished, we saddled up and rode over the

were each of about 12 pounds weight. The livers, hearts, heads, and the fore quarters of one of them, made us a fifthy supper. It however served the purpose of better food as it prevented starva-tion. We had traveled 18 miles.

8th. The morning being clear and excessively warm, we thought it prudent to neek the river again, that we might obtain water for ourselves and animals. They had had no grass for the last 24 hours; and the prospect of finding some for the poor animals upon the intervales, was an additional inducement to adopt this course. We accordingly wound down the ravine two or three miles, struck the river at a point where its banks were productive, and unpacked to feed them, and treat ourselves to a breakfast of cub meat. Boiled or roasted, it was miserable food. To cat it however, or not to cat at all, was the alternative. Furthermore, in a region where lizards grow poor, and wolves lean against sand banks to howl, cub soup, without salt, pepper, &c., must be acknowleged to be quite in style.

Having become somewhat comfortable by feasting thus, we traveled on down this river of deserts 20 miles, and encamped again on its banks. At this encampment we ate the last of our meat ; and broke the bones with our hatchet for the oily marrow in them. The prospect of suffering from hunger before we could arrive at Brown's Hole, became every hour more and more certain. The country between us and that point was known to be so sterile, that not even a grisly bear was to be hoped for in it. It was a desert of black flint, sand and marl, rendered barren by perpetual drought.

9th. Traveled 23 miles along the river-nothing to cat, not even a thistle stalk. At night we tried to take some fish : the stream proved as ungenerous as the soil on its banks.

10th. Made 15 miles to-day ; country covered with wild wormwood ; at intervals a little hunch grass-dry and dead; face of the country formerly a plain, now washed into hills. Our dog was frantic with hunger; and although he had treated us to a cub, and served us with all the fidelity of his race, we determined in full council to-night, if our hooks took no fish, to breakfast on his faithful heart in the morning. A horrid night we passed : 48 hours without a morsel of food ! Our camp was 8 miles above the junction of Little llear and Little Snake Rivers.

11th. This morning we tried our utmost skill at fishing. Patience often ericd 'hold,' but the appearance of our poor dog would admonish us to continue our efforts to obtain a breakfast from the stream. Thus we fished and fasted till eight o'clock. A small fish or two were caught-three or four ounces of food for 7 starving men! Our guide declared the noble dog must die! He was accordingly shot, his hair burnt off, and his fore qua ters boiled and caten !! Some of the men declared that dogs made excellent mutton; but on this point, there existed among us what politicians term an honest difference of opinion. To me, it tasted like the flesh of a dog, a singed dog ; and appetite keen though it was, and edged by a fast of fifty hours, could not but be sensibly alive to the father at, whether cooked or barking, a dog is still a dog, every where. After our repast

plains in a northerly direction for Brown's Hole. We had been traveling the last five days, in a westerly course; and as the river continued in that direction, we left it to see it no more, I would hnmbly hope, till the dews of Heaven shall cause its deserts to blossom and ripen into something more nutritive than wild wormwood and gravel.

We crossed Little Snake River about 10 o'clock. This stream is similar in size to that we had just left. The water was clear and warm, the channel rocky and bordered by barren bluffs.-No trees grew upon its banks where we struck it ; but I was informed that higher np, it was skirted with pretty groves of cotton wood. But as the Sioux war party which had attacked the French trappers in this neighborhood, were probably not far from our trail, perhaps on it, and near us, we spent little time in examining either groves or deserts. For we were vain enough to suppose that the mere incident of being scalped here would not be as interesting, to ourselves at least, as would be our speedy arrival at Craig and Thomson's post -where we might eat christian food and rest from the fatigues of our journey. For these, and several other palpable reasons, we drove on speedily and silently, with every eye watchful, every gun well primed, every animal close to his fellows, till ten o'clock at night. We then halted near a place where we had been told by the French trappers, we could find a spring of water. The day had been excessively warm, and our thirst was well nigh insufferable. Hence the long search for the cooling spring to slake its burnings. It was in vain. Near midnight therefore it was abandoned by all, and we wrapped ourselves in our blankets, hungry, thirsty, and weary, and sunk to rest upon the sund. Another dreadful night ! Thirst, burn-ing thirst ! The glands cease to moisten the mouth, the throat becomes dry and feverish, the lungs cease to be satisfied with the air they inhale, the heart is sick and faint ; and the nerves preternaturally active, do violence to every vital organ. It is an incipient three of death.

21th. We arose at break of day, and pursued our journey over the gray, barren wastes. This region is doomed to perpetual sterility. In many portions of it there appears to be a fine soil. But the trappers say that very little rain or snow falls upon it; hence its unproductiveness. And thus it is said to be with the whole country lying to the distance of hundreds of miles on each side of the whole course of the Colorado of the West. Vast plateaux of desolation, yielding only the wild wormwood and prickly pear. So barren, so hot, so destitute is it of water, that can be obtained and drunk, that the mountain sheep and hare even, animals which drink less than any others that inhabit these regions, do not venture there. Travelers along that stream are said to be compelled to carry it long distances upon animals, and draw it where it is possible so to do, with a rope and skin bucket from the chasm of the stream. And yet their animals frequently die of thirst and hunger; and men often save their lives by eating the carcasses of the dead, and by drinking the blood which they from time to time draw from the veins of the living. Between this river and the Great Salt Lake, there is a stream called Severe River, which rises in the high platoaux to the S. E. of the lake, and running some arise when, after having been long cut off from

considerable distance in a westerly course-terminates in its own lake. On the banks of this river there is said to be some vegetation, as grasses, trees and edible roots. Here live the "Pintes" and "Land Pitches," the most degraded and least intellectual Indians known to the trappers. They wear no clothing of any description-build no shelters. They eat roots, lizards and snails. Their persons are more disgusting than those of the Hottentots. Their heads are white with tho germs of crawling filth ! They provide nothing for future wants. And when the lizard and snail and wild roots are buried in the snows of winter, they are said to retire to the vicinity of timber, dig holes in the form of ovens in the steep sides of the sand hills, and, having heated them to a certain degree, deposite themselves in them, and sleep and fast till the weather permits them to go abroad again for food. Persons who have visited their haunts after a severe winter, have found tho ground around these family ovens strown with the unburied bodies of the dead, and others crawling among them, who had various degrees of strength, from a bare sufficiency to gasp in death, to those that crawled upon their hands and feet, cating grass like cattle. It is said that they havo no weapons of defence except the club, and that in the use of that they are very unskilful. These poor creatures are hunted in the spring of the year, when weak and helpless, by a certain class of men, and when taken, are fattened, carried to Santa Fé and sold as slaves during their minority. "A likely girl" in her teens brings oftentimes \$300 or \$400. The males are valued less.

At about 11 o'clock, we came to a stream of good water and halted to slake our thirst, and cook the remainder of our dog mutton. Our animals' sufferings had nearly equalled our own. And while we ate and rested under the shade of a tree, it added much to our enjoyment to see the famished beasts regale themselves upon a plat of short wiry grass beside the stream. Some marks of dragging lodge poles along the now well defined trail, indicated to us that a portion of the Shoshonie or Snake tribe had lately left Brown's Hole. From this circumstance we began to fear what afterwards proved true, that our hopes of finding the Snakes at that post and of getting meat from them would prove fallacious. Our filthy meal being finished, we gathered up our lit-the earavan and moved forward at a round pace for three hours, when the bluff's opened before us the beautiful plain of Brown's Hole. As we entered it we crossed two cool streams that tumbled down from the stratified cliffs near at hand on tho right; and a few rods beyond, the whole area became visible. The Fort, as it is called, peered up in the centre, upon the winding bank of the Sheetskadee. The dark mountains rose around it sublimely, and the green fields swept away into the deep precipitous gorges more beautifully than I can describe.

How glad is man to see his home again after n weary absence! Every step becomes quicker as he approaches its sacred portals ; and kind smiles greet him; and leaping hearts beat upon his, and warm lips press his own. It is the holy sacrament of friendship. Yet there is another class of these eniotions that appears to be not less holy. They

every wane the e tho s stary men their the h the t cyes, ous s gras not brac soul and even ceive hear Croc ately the rang us f nmie far f from those their tivat give Suel only have only serts eom Day А Clai wor latit Riv Coc tha pea in risi dee bea WOS ene hig Th 1110 eot via of the ble of VEL an sea wi nie in he gra th every habit and sympathy of civilized life, long wandering among the deep and silent temples of the eternal mountains, long and hourly exposed to the scalping knife of savages and the agonics of starvation, one beholds the dwelling of eivilized men-kindred of the old Patriot blood, rearing their hospitable roofs among those hights, inviting the houseless, wayworn wanderer to rest'; to relax the tension of his energies, close his long watching eyes, and repose the heart awhile among generous spirits of his own race. Is not the hand that grasps your's then, an honest hand ? And does it not distil by its sacred warmth and hearty embrace, some of the dearest emotions of which the soul is capable; friendship unalloyed, warm, holy and heavenly? Thus it seemed to me, at all events, as we rode into the hollow square and received from St. Clair, the person in charge, the hearty welcome of an old hunter to " Fort David Crockett." A room was appropriated immediately for our reception, our horses were given to the care of his horse guard, and every other arrangement within his means, was made, to make us feel, that within that little nest of fertility, amid the barrenness of the great Stony Range; far from the institutions of law and religion; far from the sweet ties of the family relations, and all those nameless endearing influences that shed their rich fragrance over human nature in its cultivated abiding places-that there even could be given us the finits of the sincerest friendship. Such kindness, can be appreciated fully by those only, who have enjoyed it in such places; who have seen it manifested in its own way; by those only, who have starved and thirsted in these deserts and been welcomed, and made thrice welcome, after months of weary wandering, to " Fort David Crockett."

After partaking of the hospitality of Mr. St. Clair, 1 strolled out to examine more minutely this wonderful little valley. It is situated in or about latitude 42 degrees north ; 100 miles south of Wind River mountains, on the Sheetskadce (Prairie Cock) River. Its elevation is something more than 8,000 feet above the level of the sea. It appeared to be about six rulles in diameter ; shut in, in all directions, by dark frowning mountains, rising 1,500 feet above the plain. The Sheetskadee, or Green River runs through it, sweeping in a beautiful curve from the north-west to the southwest part of it, where it breaks its way through the encirching mountains, between cliffs 1,000 feet in hight, broken and hanging as if poised on the air. The area of the plain is thickly set with the rich mountain grasses, and dotted with little copses of cotton wood and willow trees. The soil is alluvial and capable of producing abundantly all kinds of small grains, vegetable, &c. that are raised in the northern States. Its climate is very remarkable. Although in all the country within 100 miles of it, the winter months bring snows and the severe cold that we should expect in such a latitude, and at such an elevation above the level of the sca, yet in this little nook, the grass grows all the winter. So that, while the storm rages on the mountains in sight, and the drifting snows mingle in the blasts of December, the old hunters here, heed it not. Their horses are cropping the green grass on the banks of the Sheetskadee, while they, themselves, are reasting the fat loins of the moun- victim ; her alone who was a " particeps criminis"

tain sheep, and langhing at the merry tale and song.

The Fort is a hollow square of one story log cabins, with roofs and floors of mud, constructed in the same manner as those of Fort William. Around these we found the conical skin lodges of the squaws of the white trappers who were away on their " fall hunt," and also the lodges of a few Snake Indians, who had preceded their tribe to this, their winter haunt. Here also were the lodges of Mr. Robinson, a trader, who usually stations himself here to traffic with the Indians and white trappers. His skin lodge was his warehouse ; and buffalo robes spread upon the ground, his counter, on which he displayed his butcher knives, hatchets, powder, lead, fish-hooks and whiskey. In exchange for these articles, he receives beaver skins from trappers, money from travelers, and horses from the Indians. Thus, as one would believe, Mr. Robinson drives a very snug little business. And indeed when all the "independent trappers" are driven by approaching winter into this delightful retreat ; and the whole Snake village, 2 or 3,000 strong, impelled by the same necessity, pitch their lodges around the Fort, and the dances and merry makings of a long winter are thoroughly commenced, there is no want of customers.

These winters in Brown's Hole are somewhat like winters among the mountains of New-England, in the effects they produce on the rise and progress of the art of all arts-the art of love. For as among the good old hills of my nativo clinic, quiltings, and singing schools, and evening dances, when the stars are shining brightly on the snow crust, do soften the heart of the mountain lad and lassic, and cause the sigh and blush to triumph over all the counsels of maiden aunts and fortune tellers ; so here in this beautiful valley and in the skin lodge village of the Snakes, there are bright evenings, beaming stars and mellow moons, and social circles for singing the wild dittics of their tribe, and for sewing with the sinews of the deer, their leggins, moccasins and buffalo robes, and for being bewitched with the tender passion. The dance, too, enlivens the village. The musician chants the wild song and marks the time by regular beatings with a stick upon a sounding board. And light heels, and sturdy forms, and buxom forms respond to his call. To these and other gatherings, the young go, to see who are the fairest and best and most loved of the throng. Our friend Cupid goes there too. Yes, Cupid at an Indian dance ! And there measuring bow and arrow with these who invented them, he often lays at his feet, I am told, the proudest hawk's feather that adorns the brow of Chief or Chiefess. For, on the morning after the dance it not unirequently happens that he of the beard is compelled by force of certain uncasy sensations about the heart, to apply to some beardless one for the balm of sweet smiles for his relief. He does not wait for the calm hour of a Sunday night. Nor does he delay putting the question by poetleal allusions to the violet and tirmament. No! calm hours and the poetry of nature have no charms for him. He wants none of these. Our friend Cupid has east an arrow into his heart, bearded with the stings of irresisti. ble emotion; and he seeks that mischievous fair one, her alone, who selected the arrow and the

-termiis river grasses, Pintes " ed and appers. —build snads. hose of rith tho nothing id snail winter, timber. p sides m to a m, and n to go visited and the n with crawl. rees of death, nd feet. y havo that in These of the n class rried to inority. ntimes έ., cam of d cook nimals And a tree. c famf short ırks of defined Shorown's to fear pes of retting Our our lit_ 1 pace ore us ve enmbled on the e area peered of the round y into 7 than fter a

ker as smiles s, and iment these They from

in the loss of that great central organ of his life \$ before the influence of our rich daddies' daughcalled in the annals of Christian countries, "the heart." "No! his course is vastly more philo. sophical and singlo minded (I mean no offence to my countrymen, none to you, ye Britons over the waters,) than the ginger-bread sugar-candy courtships of Christian people. He first pays his ad-dresses to his band of horses; selects the most beautiful and valuable of them all, and then goes with his chosen horse to the lodge of his chosen girl's father or mother, or if both these be dead, to the lodge of her eldest sister, ties the animal to the tent pole, and goes nway. After his depart. ure the inmates of the lodge issue from it, and in due form examine the horse ; and if it oppears to be worth as much as the girl whom the owner seeks, an interview is had, the horse taken by the parents or sister as the case may be, and the lover takes the girl. A fuir business transaction, you perceive, my readers—" a quid pro quo"—a compensation in kind. The girl received in exchange for the horse becomes the absolute personal property of the enamored jockey, subject to be resold whenever the state of the market and his own affection will allow. But if those, whose right it is to judge in the matter, are of opinion that the girl is worth more than the horse, another is brought; and if these are not enough, he of the beard may bring another or get Cupid to shoot his heart in another direction. There are many benefits in this mode of obtaining that description of legal chattles called a wife, over the mode usually adopted among us. As for example : By this mode there is a price given for a valuable article. Now to my apprehension, this is an improvement upon our plan. For it removes entirely from certain old daddies, the necessity of disposing of their daughters by gift, to certain worthless, portionless young men, who are merely virtuous, talented, honest and industrious. An evil of no small magnitude, as may be learned by inquiry in the proper quarter. But the Indian system of matrimony extirpates it. Wealth measures off affection and property by the peck, yard or dollar's worth, as eircumstances require; and no young lady of real genuine property, respectability and standing, and family, will think of placing her affections upon a talented, virtuous and industrious, promising and prosperous coxcomb of poverty; nor, vice versa, will a young man of these vulgar qualities. have the unfathomable barefacedness to propose himself to a young lady of real genuine property respectability, property form, property face, pro. perty virtue, property modesty, and property in-telligence. No, bless the day! such impudence will cease to interfere with the legitimate pretentions of those who are able-while they declare their passion mighty, unalterable and pure-to place in the hands from which they receive the dear object of their property love, the last quoted prices of the family stock. But I pass to the consideration of another view of this matter that I deem, if possible, of still greater importance. As, if in disposing of young ladies in marriage, a valuation in money should be made of their property beauty, property modesty, property intelligence, &c., and required to be paid before marriage,, the false opinion that honesty, probity, intelligence, integrity, virtue and respectability can exist without a property basis, would gradually fade away

ters. Oh the nge that would then bless our earth ! The piety of the church would fan itself in the property pew. The forum of jurisprudence would then echo to the lofty strains of property eloquence. The graves of Academus would breathe the wisdoni of property philosophy. The easel of the artist would cast upon the canvass the inspirations of property genius. And music, and sculpture, and poetry, born in garrets, would give place to another race of these arts-a property race, that could be kept in one's apartments without compelling one to blush for their origin. We should then have a property fitness of things, that would place our property selves in a state of exalted property beatitude. It is hoped that the Legislators of the world will bestow upon this matter, their most serious attention, and from time to time pass such laws as will aid mankind in attaining this splendid and brilliant exaltation of our nature, when the precious metals shall be a universal measure of value.

th

peo thi

be

m

ю

of

8.1

'1a

da

an

m

th

w

th

to Ct ga m

it

te pe pl th di

Et

ci FL

tÌ Н

p

a

'n

n b

0 ta

ŋ

р І

8

v

i

ť

This is diverging. But after my reader is informed that the only distinct aim I proposed to myself in writing my journal, was to keep the day of the month correctly, and in other respects " keep a blotter," the transition from this strain of true philosophy, to a notice of the white men and their squaws, will be thought easy and natural.

If then a white man is disposed to take unto himself a squaw among the Snakes, he must conform to the laws and customs of the tribe, that have been ordained and established for the regula. tion of all such matters. And, whether the color in any individual case be of black or white, does not seem to be a question ever raised to take it out of the rules. The only difference is, that the property, beauty, &c. of the whites frequently gives them the preference on 'change, and enables them to obtain the best squaws of the nation. These connections between the white trappers and squaws I am told, are the cause of so many of the former remaining during life in these valleys of blood .-They seem to love them as ardently as they would females of their own color.

A trader is living there with a young Eutaw squaw, for whose charms he has forsaken friends, wealth and case, and civilization, for an Indian lodge among all the dangers and wants of a wilder. ness. This gentleman is said to have a standing offer of \$700 for his dear one, whenever, in the course of a limited time, he will sell her graces. But it is believed that his heart has so much to do with his estimation of her value, that no consideration could induce him voluntarily to deprive himself of her society.

The above anecdotes, &c. were related to me during the first evening I spent at Fort David Crockett. It was a bright etherial night. The Fort stood in the shade of the wild and dark cliffs, while the light of the moon shone on the western peaks, and cast a deeper darkness into the inaccessible gorges on the face of the mountains. The Sheetskadee flowed silently ameng the alders-the fires in the Indian lodges were smouldering ; sleep had gathered every animate thing in its embrace. It was a night of awful solitude-the grandeur of an immensity of silence ! I enjoyed the lovely seene till near midnight in company with Mr. St. Clair; and when at last its excitcments and the

in the Rocky Mountains, the Oregon Territory, &c.

daughr earth ! in the e would quence. he wis. of the irations ulpture. place to ce, that compelld then d place propert y s of the ir most ne pass ng this nature, al mea-

is inored to the day respects train of hen and ural. ke unto ust con-

be, that regula. ie color te, does e it out he proy gives s them These squaws former lood.would

Entaw riends, Indian wilderinding in the graces. i to do siderae him.

to me David The cliffs, cetern acces. The the alecp brace. rur of ovely r. St. d the

thrilling pleasure of being relieved from the prospect of death from hunger allowed me to slumber, that gentleman conducted me to his own room and bed, and hade me occupy both while I should re-main with him. He expressed regret that he had so little provisions in the Fort ;-- a small quantity of old jerked meat ; a little tea and sugar. "But," said he, "share it with me as long as it lasts; I ave hunters out ; they will be here in ten or twelve days; you have been starving ; eat while there is any thing left-and when all is gone we'll have a mountain sheep, or a dog to keep off starvation till the hunters come in." My companions and guide were less fortunate. We purchased all the meat that either money or goods could induce the Indians to sell. It amounted to one day's supply for the company. And as there was supposed to be no game within a circuit of 100 miles, it became matter of serious inquiry whether we should seek it in the direction of Fort Hall, or on the head waters of Little Snake River, 100 miles off our proper route to Oregon. In the latter place there were pienty of fine, fat buffalo; but on the way to the other point there was nothing but antelope, difficult to kill, and poor. A collateral circumstance turned the scale of our deliberations. That circumstance was dog meat. We could get a supply of these delectable animals from the Indians; they would keep life in us till we could reach Fort Hall; and by aid thereof we could immediately proceed on our journey, cross the Blue Mountains before the snow should render them impassable, and reach Vancouver on the lower Columbia during the autumn. On the contrary, if we sought meat on the waters of Little Snake River, it would be so late before we should be prepared to resume our journey, that we could not pass those mountains until May or June of the following spring .--The dogs, therefore, were purchased; and preparations were made for our departure to Fort Hall, as soon as ourselves and our animals were sufficiently recruited for the undertaking. Meanwhile my companions ate upon our stock of barking mutton. And thus we spent 7 days-delightful days. For although our fare was humble and scanty, yet the flesh began to ercep upon our skeletons, our minds to resume their usual vivacity, and our hearts to warm again with the ordinary emotions of human existence.

The trials of a journey in the western wilderness can never be detailed in words. To be un-derstood, they must be endured. Their effects upon the physical and mental system are equally prostrating. The desolation of one kind and prostrating. another which meets the eye every where; the sense of vastness associated with dearth and barrenness, and of sublimity connected with eternal, killing frosts; and of loncliness coupled with a thousand natural causes of one's destruction; perpetual journeyings over endless declivitiesamong tempests-through freezing torrents; one half the time on foot, with nothing but moccasins to protect the feet from the flinty gravel and the thorns of the prickly pear along the unbeaten way; and the starvings and thirstings wilt the muscles, send preternatural activity into the nervous system, and through the whole animal and mental economy a feebleness and irritability altogether indescribable. But at Fort David

and old Father Time, as he mowed away the passing moments and gathered them into the great garner of the Past, cast upon the Future a few blossoms of hope, and sweetened the hours now and then with a bit of information about this portion of his ancient dominion. I heard from various persons, more or less acquainted with the Colorado of the West, a confirmation of the account of that river given in the journals of previous days; and also that there resides at the lower end of its great kenyon a band of the Club Indians-very many of whom are seven feet in hight, and well proportioned ; that these Indians raise large quantities of black beans upon the sandy intervals on the stream ; that the oval-leaf prickly-pear grows there from fifteen to twenty feet in hight; that these Indians make molasses from its fruit; that their principal weapon of warfare is the club, which they wield with amazing dexterity and force; that they inhabit a wide extent of country north-west and south-east of the lower part of this river; that they have never been subdued by the Spaniards, and are inimical to all white people. Subsequent inquiry in California satisfied me that this river is navigable only 30 or 40 miles from its month, and that the Indians who live upon its barren banks near the Gulf are such as I have described.

The Snakes, or Shoshenics, are a wandering tribe of Indians who inhabit that part of the Rocky Mountains which lies on the Grand and Green River branches of the Colorado of the West, the valley of Great Bear River, the habitable shores of the Great Salt Lake, a considerable portion of country on Snake River above and below Fort Hall, and a tract extending two or three hundred miles to the west of that post. Those who reside in the place last named, are said to subsist principally on roots; they however kill a few deer, and clothe themselves with their skins. The band living on Snake River subsist on the fish of the stream, buffalo, deer and other game. Those residing on the branches of the Colorado live on roots, buffalo, elk, deer, the mountain-sheep, and antelope. The Snakes own many horses. These, with their thousands of dogs, constitute all the domestic animals among them. They have conical skin-lodges, a few camp-Many of arrow. In kettles, butcher-knives and guns. them, however, still use the bow and arrow. dress, they follow the universal Indian costumemoccasins, leggings, and the hunting-shirt. Nothing but the hair covers the head ; and this, indeed, would seem sufficient, if certain statements made in relation to it be true; as that it frequently grows four and five feet in length, and in one case cleven feet. In these instances, it is braided and wound around the head in the form of a Turkish turban. If only two or three feet in length, it is braided on the female head in two queues, which hang down the back : on the male it is only combed behind the ears, and lays The female disheveled around the shoulders. dress differs from that of the male in no other respect than this : the shirt or chemise of the former extends down to the feet. Beaver, otter, bear and buffalo skins, and horses are exchanged by them with the Arrapahoes, and the American and Brit. ish traders, for some few articles of wearing ap-Crockett there were rest, and food, and safety ; parel ; such as woolen blankets and hats. But as

their stock of skins is always very limited, they the lips of a savage-sends to our ears the start. find it necessary to husband it with much care to obtain therewith a supply of tobacce, arms and us the strong reater. It prostrates your superior ammunition.

From the first acquaintance of the whites with them, these people have been remarkable for their aversion to war, and those erucltics so generally practiced by their race. If permitted to live in peace among their monntains, and allowed to hunt the bullalo-that wandering patrimony of all the tribes-where necessity requires, they make war upon none, and turn none hungry away from their humble abodes. But these peaceable dispositions in the wilderness, where men are left to the protection of their impulses and physical energies, have yielded them little protection. The Black-feet, Crows, Sioux and Eutaws have alternately fought them for the better right to the Old Park, and portions of their Territory, with varied success; and, at the present time, do those tribes yearly send predatory parties into their borders to rob them of their horses. But as the passes through which they enter the Snake country are becoming more and more destitute of game on which to subsist, their visits are less frequent, and their number less formidable. So that, for several years, they have been in a great measure relieved from these annovances.

From the time they met Lewis and Clark on the head-waters of the Missouri to the present day, the Snakes have opened their lodges to whites, with the most friendly feelings. And many are the citizens of the States, and the subjects of Britain, who have sought their villages, and by their hospitality been saved from death among those awful solitudes. A guest among them is a sacred deposite of the Great Spirit. His property, when once arrived within their camp, is under the protection of their honor and religious principle. And should want, eupidity, or any other motive, tempt any individual to disregard these laws of hospitality, the property which may have been stolen, or its equivalent, is returned, and the offender punished. The Snakes are a very intelligent mee. This appears in the comforts of their homes, their well-constructed lodges, the elegance and useful form of their wordrobe, their horsegear, &c. But more especially does it exhibit itself in their views of sensual excesses and other immoralities. These are inhibited by immemorial usages of the tribe. Nor does their code of customs operate upon those wrong doings only which originate among a savage people. Whatever indecency is offered them by their intercourse with the whites, they avoid. Civilized vice is quite as offensive as that which grows up in their owr. nntrained natures. The non-use of intoxicating liquor is an example of this kind. They abjured it from the commencement of its introduction among them. And they give the best of reasons for this custom :-- " It unmans us for the hunt. and for defending ourselves against our enemies : it causes mmatural dissensions among ourselves ; it makes the Chief less than his Indian; and by its use, imbecility and ruin would come upon the Shoshonic tribe." Whatever difference of opinion may exist among civilized men on this matter. these Indians certainly reason well for them. these Indians certainly reason well for them-selves, and, I am inclined to think, for all others. this hour do the bones of 7,000 or 8,000 Black-

ling rebuke-" Make not, vend not, give not to knowledge-your enlarged capacities for happiness-your cultivated understandings. It breaks your strong laws; it rots down your strong houses ; it huries you in the filthiest ditch of sin. Send it not to us; we would rather dio by the arrows of the Blackfeet."

The Crows are a wandering tribe that is usually found in the upper plains around the head-waters of the north fork of Great Platte, Snuke, and Yellowstone rivers. Their number is estimated to be about 5,000. They are represented as the most arrant rascals among the mountains. The traders say of them that " they have never been known to keep a promise or do an honorable act." No white man or Indian trusts them. Murder and robbery are their principal employments. Much of their country is well watered, timbered, and capable of yielding an abundant reward to the husbandman.

The Blackfeet Indians reside on the Marias and other branches of the Missouri above the Great Falls. In 1828 they numbered about 2,500 lodges or familes. During that year, they stole a blan. ket from the American Fur Company's steamboat on the Vellowstone, which had belonged to a man who had died of the small-pox on the passage up the Missouri. The infected article being carried to their energian in upon the "left hand fork of the Missouri," spread the dreadful infection among the whole tribe. They were amazed at the uppearance of the disease. The red blotch, the bile, congestion of the lungs, liver, and brain, were all new to their medicin-men; and the rotten corpse falling in pieces while they buried it, struck horror into every heart. In their phrenzy and ignorance, they increased the number of their sweat ovens upon the banks of the stream, and whether the burning fever or the want of nervous action prevailed; whether frantic with pain, or tottering in death, they were placed in them, sweated profusely and plunged into the snowy waters of the river. The mortality which followed this treatment was a parallel of the plague in Lou-They endcavored for a time to bury the don. dead, but these were soon more numerous than the living. The cyll-minded medicin-men of all ages had come in a body from the world of spirits, had entered into them, and were working the annihilation of the Blackfoot race. The Great Spirit also had placed the floods of his displeasure between himself and them; He had cast a mist over the eyes of their conjurors, that they might not know the remedial incantation. Their hunts were ended ; their bows were broken ; the fire in the Great Pipe was extinguished forever; their graves called for them; and the call was now answered by a thousand dying groans. Mad with superstition and fear, brother forsook sister ; father his son ; and mother her sucking child ; and fled to the elevated vales among the western hights, where the influences of the climate, operating upon the already well-spent energies of the discase, restored the remainder of the tribe again to health. Of the 2,500 families existing at the time the pestilence commenced, one or more members A voice from the depths of the mountains-from lifect, lie unburied among the decaying lodges of they and T The try Col tan huf " C Ind nm it a Th ing рШ dog rap wo ore and the be and the 1181 111: wh On ove ear be the 10 an the ter wi sau his lea ha til hi ta. **c**0 A at ły 60 th вh ... th m 65 ar th ol a h te 0 0 b

their

nton

ized

their deserted village, on the banks of the Yellow. Mone. But this infliction has in no wise humanized their blood-thirsty nature. As ever before, they wage exterminating war upon the traders and trappers, and the Oregon Indians.

The Arrapahoes reside south of the Snakes .-They wander in the winter season over the country about the head of the Great Kenyon of the Colorado of the West, and to a considerable distance down that river; and in summer hunt the buffalo in the New Park, or " Bull Pen," in the " Old Park" on Grand River, and in " Bayon Salade," on the south fork of the Platte. Their number is not well ascertained. Some estimate it at 3,000, others more, and others still less.-They are said to be a brave-fearless, thrifty, ingenious, and hospitable people. They own large numbers of horses, nucles, dogs, and sheep. The dogs they fatten and eat. Hence the name Ar-rapahoes—dog eaters. They manufacture the wool of their sheep into blankets of a very superior quality. I saw many of them ; possessed one ; and believe them to be made with something in the form of a darning-needle. They appeared to be wrought, in the first place, like a fishing-net; and on this, as a foundation, darned so densely that the rain will not penetrate them. They are usually striped or checked with yellow and red.

There is in this tribe a very enfous law of naturalization; it is based upon property. Any one, whether red or white, may avail himself of it. One horse, which can run with sufficient speed to overtake a buffalo cow, and another horse or nule, capable of bearing a pack of 200 pounds, must be possessed by the applicant. These being delivered to the principal chief of

the tribe, and his intentions being made known, le is declared a citizen of the Arrapahoe tribe, and entitled to a wife and other high privileges thereunto appertaining. Thus recognized, he caters upon a life of savage independence. His wife takes care of his horses, manufactures his saddles and bridles, and leash ropes and whips, his moccasins, leggings, and lunnting-shirts, from leather and other materials prepared by her own hands ; beats with a wooden adz chis butlido robes, till they are soft and pleasant for his couch ; tans hides for his tent covering, and drags from the distant hills the clean white-pine poles to support it ; cooks his daily food and places it before him .--And should sickness overtake him, and death rap at the door of his lodge, his squaw watches kindly the last yearnings of the departing spirit. His sole duty, as her lord in life, and as a citizen of the Arrapahoe tribe, is to ride the horse which she saddles and brings to his tent, kill the game which she dresses and cures; sit and slumber on the couch which she spreads; and fight the encmics of the tribe. Their language is said to be essentially the same as that spoken by the Soakes and Cumanches.

This, and other tribes in the mountains, and in the upper plans, have a custom, the same in its objects as was the ceremony of the "toga virilis" among the Romans. When ripened into manhood, every young man of the tribes is expected to do some act of bravery that will give promise of his disposition and ability to defend the rights of his tribe and family. Nor can this expectation be disregarded. So, in the spring of the year, these

of the age alluded to, associate themselves 40 or 50 in a band, and devote themselves to the duties of man's estate in the following manner : They take leave of their friends, and depart to some seeret place near the woodlands; collect poles 20 or 30 fect in length, and raise them in the form of a cone; and cover the structure so thickly with leaves and boughs as to secure the interior from the gazo of persons outside. They then hang a fresh huffalo head inside,-near the top of the lodge where the poles meet; and below this, around the sides, suspend cump-kettles, scalps, and blankets, and the skin of a white buffelo, as offerings to the Great Spirit. After the lodge is thus arranged, they enter it with much solemnity, and commence the ceremonics which are to consecrate themselves to war, and the destruction of their own enemies, and those of thetribe. Tho first act, is to seat themselves in a circle around a fire built in the centre of the lodge, and " make medicin;" that is,-invoke the presence and aid of protecting syirits, by smoking the Great One of their number tills it with Mystic Pipe, tobacco and herbs, places upon the bowl a bright coal from the fire within the lodge, draws the smoke into his lungs, and blows it hence through his nostrils. He then seizes the stem with both hands, and leaning forward, touches the ground between his feet with the lower part of the bowl, and smokes again as before. The feet, and arms, and breast, are successively touched in a similar way; and after each touching, the sacred smoke is inhaled as before. The pipe is then passed to the one on his right, who smokes as his fellow had done. And thus the Great Pipe goes round, and the smoke rises and mingles with the votive offer. ings to the Great Spirit that are suspended above their heads. Immediately after this smoking, is believed to be a favored time for offering prayer to the Great Spirit. They pray for courage, and victory over their foes in the campaign they are about to undertake; and that they may be protected from the spirits of evil-minded medicin men. They then make a solemn and irrevocable vow, that if these medicin men do not make them sick-do not enter into their bosoms and destroy their strength and courage, they will never again see their relatives and tribe, onless they do so in garments stained with the blood of their enemics.

Having passed through these ceremonics, they rise and dance to the music of war chants, till they are exhausted and swoon. In this state of insensibility, they imagine that the spirits of the brave dead visit them and teach them their duty, and inform them of the evente that will transpire during the campaign. Three days and nights are passed in performing these coremonics; during which time, they neither cat nor drink, nor leave the lodge. At early dawn of the fourth day they select a leader from their number, appoint a distant place of meeting ; and emerging from the lodge, each walks away from it alone to the place of rendezvous. Having arrived tilere, they determine whose horses are to be stolen, whose scalps taken; and commence their march. They always go out on foot, wholly dependent upon their own energies for food and every other necessary. Among other things, it is considered a great disgrace to be long without meat and the means of riding.

to start. not to superior r happi. t breaks strong t of sin. by the

s usnal-

cad.wa. ke, and nated to he most • traders nown to o white robbery of their pable of ndman. rias and Great 0 lodges a blan. amboat o a man passage ing car. and fork nfection azed at blotch, d brain, the rot. uried it, ohrenzy of their m, and rvous ain, or them, wy wa. əllowed in Loniry the us thun n of all of spir. ng the Great leasure a mist might r hunts fire in their s now d with father nd fled hights. erating ie dis. gain to e time mbers ven to Blackges of

It sometimes happens that these parties are unable to satisfy the conditions of their consecration during the first season; and therefore are compelled to resort to some ingenious and satisfactory evasion of the obligations of their vow, or to go into winter quarters till another opening spring allows them to prosecute their designs .-The trappers relate a case of this kind, which led to a curious incident. A war party of Blackfeet had spent the season in seeking for their enemies without success. The storms of approaching winter had begun to howl around, and a wish to return to the log fires and buffalo meat, and hilaritics and friendships of the camp of the tribe in the high vales of the Upper Missouri, had become ardent, when a forlorn, solitary trapper, who had long resided among them, entered their camp .-Affectionate and sincere greetings passed at the moment of meeting. The trapper, as is the custom, was invited to cat; and all appeared friendly and giad. But soon the Indians became reserved, and whispered ominously among themselves. At length came to the car of the trapper high words of debate in regard to his life. They all agreed that his white skin indubitably indicated that he belonged to the "Great Tribe of their atural enemies, and that with the blood of r white upon their garments, they would have fulfilled the terms of their yow, and could return to their friends and tribe. But a part of them seriously questioned whether the sacred names of friend and brother, which they had for years ap. plied to him, had not so changed his natural relationship to them, that the Great Spirit, to whom they had made their vow, had sent him among them in the character which they themselves had given him-as a friend and brother. If so, they reasoned that the sacrifice of his life would only anger Him, and by no means relieve them from the obligations of their vow. Another party reasoned that the Great Spirit had sent this victim among them to test their fidelity to Him .--He had indeed been their friend ; they had called him brother; but he was also their natural enemy; and that the Great One to whom they had made their vow, would not release them at all from its obligations, if they allowed this factitious relation of friendship to interfere with obedience to Himself. The other party rejoined, that although the trapper was their natural enemy, he was not one within the meaning of their vow ; that the taking of his life would be an evasion of its sacied obligations-a blot upon their courage-and an outrage upon the laws of friendship; that they could find other victims, but that their friend could not find another life. The other party rebutted, that the trapper was confessedly their natural enemy; that the conditions of their vow required the blood of their natural enemy ; and that the Great Spirit had sufficient. ly shown His views of the relativa obligations of triendship and obedience to Himself in sending the trapper to their camp. The trapper's friends perceiving that the obstinacy of their opponents was unlikely to yield to reason, proposed as a compromise, that, since, if they should adjudge the trapper their enemy within the requirements of their vow, his blood only would be needed to stain their garments, they would agree to take from him

and that in consideration of being a brother, he should retain enough to keep his heart alive .-As their return to their tribe would be secured by this measure, little objection was raised to it .-The flint lancet was applied to the veins of the white man; their garments were died with his blood; they departed for their nation's village, and the poor trapper for the beaver among the hills.

My worthy old guide, Kelly, had often seen these medicin lodges. He informed me that many of his votive offerings before mentioned are permitted to decay with the lodge in which they are hung ; that the penalty to any mortal who should dare appropriate them to his use was death. A certain white man, however, who had been robbed of his blanket at the setting in of winter, came upon one of these sacred lodges erected by the young Arrapahocs, which contained, among other things, a blunket that seemed well calculated to shield him from the cold. He spread it over his shivering frame, and very unadvisedly went into the Arrapahoe village. The Indians knew the sacred deposite, held a council, called the culprit before them, and demanded why he had stolen from the Great Spirit ? In exculpation, he stated that he had been robbed; that the Great Spirit saw him naked in the wintry wind; pitied him; showed him the sacred lodge, and bade hun take the blanket. "That seems to be well," said the principal chief, to his fellow-counsellors, "the Great Spirit has an undoubted right to give away his own property ;" and the trader was released.

Among the several personages whom I chanced to meet at Brown's Hole, was an old Snake In-dian, who saw Messrs. Lewis and Clark on the head waters of the Missouri in 1805. He is the individual of his tribe, who first saw the explorers' cavalcade. Hc appears to have been galloping from place to place in the office of sentinel to the Shosonie camp, when he suddenly found himself in the very presence of the whites. Astonishment fixed him to the spot. Men with faces pale as ashes, had never been seen by himself or nation. "The head rose high and round, the top flat; it jutted over the eyes in a thin rim; their skin was loose and flowing, and of various colors." His fears at length overcoming his curiosity, he fled in the direction of the Indian encampment. But being seen by the whites, they pursued and brought him to their camp; exhibited to him the effects of their fire-arms-loaded him with presents, and let him go. Having arrived among his own people, he told them he had seen men with faces pale as ashes, who were makers of thunder, lightning, &c. This information astounded the whole tribe. They had lived many years, and their ancestors had lived many more, and there were many lo-gends which spoke of many wonderful things; but a tale like this they never had heard. A council was therefore assembled to consider the The man of strange words was summatter. moned before it ; and he rehearsed, in substance, what he had before told to others; but was not believed. "All men were red, and therefore he could not have seen mon as pale as ashes." "The Great Spirit made the thunder and the lightning ; he therefore could not has seen men of any color that could produce it. He had seen Inothing ; be so much as might be necessary for that purpose; | had lied to his chief, and should die." At this stag of th pale pale hav plac peor be e con he d of de mer with leas love mou

poor

Cro

An A tur Co

110

er M Bu

HW UF.V.Pa

Iu

1

day

thre

Ya

vor

of (

a p

Ser

acc

of (

ten

Col

Me

sho

we

ane

had

rec

ble

dis

sle

cor

քհ

fitl

So

opi sai

ca

tra

no

of

CO

rai

rei

In

an

wl

of

in the Rocky Mountains, the Oregon Territory, &c.

brother, he rt alive .--secured by d to it .ins of the with his 's village, mong the

often seen

that many ed are perh they are vho should death. A ren robbed nter, came d by the nong other leulated to it over his went into knew the the culprit had stolen , he stated reat Spirit tied him ; e him take " said the lors, " the give away cleased. I chanced Snake Inark on the IIc is the explorers' galloping inel to the nd himself onishment cs pale as

or nation.

op flat; it

r skin was

ors." His

, he fled in

ent. But

id brought

effects of

ts, and let

wn people,

es pale as

lightning,

hole tribe.

ancestors

e many le-

il things;

leard. A

nsider the

was sum-

substance.

t was not

erefore he

es," "The

lightning;

any color

thing ; be

' At this

stage of the proceedings, the culprit produced some of the presents which he had received from the pale men. These being quite as new to them as pale faces were, it was determined " that he should have the privilege of leading his judges to the place where he declared he had seen these strange people; and if such were found there, he should be exculpated; if not, these presents were to be considered as conclusive evidence against him, that he dealt with evil spirits, and that he was worthy of death by the arrows of his kinfolks." The pale men-the thunder-makers-were found, and were witnesses of the poor fellow's story. He was released; and has ever since been much honored and loved by his tribe, and every white man in the mountains. He is now about 80 years old, and poor. But as he is always about Fort David Crockett, he is never permitted to want.

CHAPTER VI.

CHAPTER VI. CHAPTER VI. An Arrival from Fort Unil—An Account from Oregon—Re-ture of two of my Conjunctions to the States—A Silerting Gondilion—An Indian Guide—A Fareweil—How a Hurse Staties Geology—A Camp—Dax Mution super-ercedetd—A Scene-Shreekhufer-Butes—Desolation— Midnight Scene in the Montaios—Indian Jim and the Buffalo—Hungry Stomachi—A Fast Nota-Fine Ryesight —Au Old Trapper Picked Up—Beautiful Desert—Too, Hos?—Meek the Bear Killer—A 'uld Vile=Zimmernan Writings of, as they Influenced a Starving Horse— "U—gb—u-ugh" Steamboat Spring—Natural Sota Fountains—Neighboring Landscape—A Hard Drive— Valley of Chastm—Nature's Yans-a Heavy March— Passing the Mountains—Mailguity—A Charming Gorge —Entrance iuto Oregon—The South Branch of the Co-luminia—Pirt Hall and its Hospitalities. Toth. An event of Great interest occurred this

17th. An event of Great interest occurred this day. It was the arrival of Paul Richardson and three of his companions from Fort Hall. This old Yankee woodsman had been upon one of his favorite summer trips from St. Louis to the borders of Oregon. He had acted as guide and hunter to a party of missionaries to the Oregon Indians .-Several other persons from the western States had accompanied them : One with the lofty intention of conquering California; and others with the intention of trading, farming, &c., on the lower Columbia; and others to explore the Rocky Mountains, and the wonders of Nature along the shores of the Pacific. The events of their tour were freely discussed. They had storms of hail and human wrath. The conqueror of California had been disposed to act the general before he had received his epaulettes; had proved to be so trou-blesome that he was expelled from camp a short distance from the frontier; and obliged to ride, sleep, and cat, at a comfortable distance from his companions, during the remainder of the journey. The missionaries, too, Messrs. Monger and Grif. fith, and their ladies, had had causes of irritability. So that, between all the conflicting feelings and opinions of the party, their httle camp, it was said, was frequently full of trouble. Oregon also came under discussion. Mr Richardson had traveled over the territory; knew it well; it was not as productive as New England; 15 bushels of wheat to the acre was an extraordinary crop; corn and potatoes did not yield the seed planted; rain fell incessantly five months of the year; the remainder was m. lessed even with dew; that the Indians and white: residing there, had the fever and ague, or bilious fever, the year about; that what little of human life was left by these causes of destruction, was consumed by musquitoes and \mathbf{P}

fleas; that the Columbia river was unfit for navigation-fit only for an Indian fish-pond. Such a description of Oregon-the part of the American domain represented by traders, trappers, and travellers, as most delightful, beautiful, and productive-was astonishing, unlooked for, and dis-couraging. And did I not recollect that Mr. Richardson had reasons for desiring to increase the strength of his party through the dangerous plains towards the States, I should, after having seen Oregon, be at a loss to divine the purpose of such a representation of it. 18th. Mr. Richardson's descriptions of Oregon

had the effect to draw off two of my companions. They had no evidence to oppose to his account ; he had resided two years in the Territory, and on the knowledge acquired by that means, had reprecented it to be in no sense a desirable place of abode. They therefore forsook the chase after a desert, and joined him for the green glades of tho valley States. On the morning of the 18th, they left me. It was the most disheartening event which had befellen me on the journey. Oakley and Wood had stood by me in the trials and storms of the plains-had evinced a firmness of purpose could to every emergency that had occurredwere men on whom reliance could be placed-humane men-always ready to do their duty prompt-ly and cheerfully. It was painful, therefore, to part with them at a time when their services were most needed. Alone in the heart of the Rocky Mountains-a traveler through the range of the Blackfoot jwar-partics-in bad health-no men save poor old Blair, and the worse than useless vagabond Smith, alias Carroll, to aid me in resisting these savages. I felt alone. I was indeed kindyl offered quarters for the winter at Brown's Hole. But if I accepted them, I should find it impossible to return to the States the next year. I determined therefore to reach the Columbia river that season, be the risk and manner what it might .--Accordingly I engaged a Snake Indian, whom the whites called "Jim," to pilot me to Fort Hallmarch to commonce on the morning of the 19th -distance 200 miles-compensation 50 loads of ammunition, and three bunches of beads.

There is in this valley, and in some other parts of the mountains, a fruit called bullberry. It is the most delightful acid in the vegetable kingdom; of the size of the common red currant, with larger seeds than are found in that fruit; color deep red; grows upon bushes 8 or 10 feet high, which in general appearance resemble a young beech tree. Of these berries I obtained a small quantity, had a dog butchered, took a jound or two of dried buffalo meat which Mr. St. Clair kindly gave me, purchased a horse of Mr. Robinson for the use of Blair, and on the morning of the 19th of August left the hospitalities of Fort David Crockett for the dreary wastes and starving plains between it and Fort Hall. Blair, Smile and my guide Jim, constituted my whole force. Numerous war parties of Blackfeet and Sioux were hovering over my trail. If discovered by them, death was certain ; if not, and starvation did not assail us, we might reach the waters of Snake River. At all events the trial was to be mode; and at 10 o'clock A. M. we were winding our way up the Sheetskadee.

Of the regrets at leaving this beautiful little val-

þ

ey, there was no one that I remember more vividly than that of parting with my old guide. Kelly was a man of many excellent qualities. He was brave without ostentation, kind without making you feel an obligation; and preferred on all occasions the happiness of others to his own case or safety. The river during the twelve miles travel of the day, appeared to be about 100 yards wide, a rapid current two feet deep, water limpid. The mountains on either side rose half a mile from the river in dark stratified masses, 1,000 feet above the level of the stream. On their sides were a few shrub cedars. The lower hills were covered with the hated wild wormwood and prickly pear. The banks were of white clay, alternated with the loose light colored sandy soil of the mountain districts. The rocks were quartz, red sand stone and lime stone Our camp was pitched at night on the high bank of the stream among the bushes ; and a supper of stewed dog meat prepared us for sleep.

20th. At 7 o'clock in the morning we had breakfasted and were on our way. We traveled three miles up the cast bank of the river and came to a mountain through which it broke its way with a noise that indicated the fall to be great, and the channel to be a deep rugged chasm. Near the place where it leaves the chasm, wo turned to the right and followed up a rough, deep gorge, the distance of five miles, and emerged into a plain. This gorge had been formed by the action of a tributary of Green River upon the soft red sand stone that formed the precipices around. It winds in the distance of five miles to every point of compass. Along much of its course also the cliffs hang over the stream in such manner as to render it impossible to travel the water side. Hence the necessity, in ascending the gorge of clambering over imn ense precipices, along brinks of yawning cave ns, on paths twelve or fourteen inches in width, with not a bush to cling to in the event of a false step. And yet our Indian horses were so well used to passes of the kind, that they traveled the m without fear or accident till the worst were behind us.

How delusive the past as a test of the future? I was felicitating myself upon our good fortune as the caravan wound its way slowly over a sharp cliff before me, when the shout from the men in advance, "well done Puebla," hastened me to the top of the ridge. My Pucbla mare had left the track. Instead of following a wide, well-beaten way down the mountain, she in her wisdom had chosen to thread the shelf of a cliff, which, wide at the place where it sprang from the pathway, gradually became narrower till it was lost in the perpendicular face of the Mountain. She was under a high bulky back at the time, and before she had quite explored the nethermost inch of the interesting stratum she seemed disposed to trace to its lowest dip, the centre of gravity was suddenly thrown without the base; and over she reeled, and felt ten or twelve fect among broken rocks, and rolled and tumbled 600 feet more of short perpendicular descents and inclined plains into the stream below. On descending and axamining her, I found her horribly mangled-the blood running from the nostrils, cars and other parts of the body. As it was apparent she would soon die, I stripped her of hor packs and gear, drove her to a plat of grass where she could find food, should she need it, and left her to her fate.

This accident being disposed of we omerged from this gorge, traveled over barren gravelly plains dotted with pyramidal hills of the same material, whose sides were belted with strata of coarse gray sand stone. About 4 o'elock P. M., Jim halted beeide a little brook, and pointing ahead said "wat, ugh, u-gh;" by which I understood that the next water on our way was too far distant to be reached that night; and we encamped. The scenery to the west wasvery beautiful. An hundred rodsfrom our camp in that direction rose an apparently perfect pyramid of regular stratified black rocks, about 600 feet in hight, with a basilar diameter of about 800 feet, and partially covered with bushes. Beyond it some 500 yards, crept away a circling ridge of the same kind of rocks, leaving a beautiful lawn between. And still beyond, 60 miles to the southwest, through a break in the hills that lay in clusters over the intervening country, a portion of the Analmac Range was seen, sweeping away in the direction of the Great Salt Lake.

No

few

the

hor

dev

the

had

mil

on

far

ton

the

cou

nor

a ti

the

im

upo

at t

in 1

sai

Th

a r

in 1

tan

mo

bly

ble

sha

thi

ane

reg

Se

a p

ing

abo

the

801

rea

ho

ion

boa

the

we

wo

ing

.wl

1103

tai

hu

tin

eta

ate

up

an

8.10

sta

ha

th

11

les

Fe

ьte

m

we

vie

th

m

Jim had turned his horse loose as soon as he saw we were disposed to encamp according to his wishes, and was away with his rifle to the hills. In an instant he was on their hights, creeping stealthily among the bushes and rocks, and the crack of his rifle and the tumbling of some kind of game over the cliffs immediately succeeded. More nimble and sure of step than the mountain goat, he sprang down again from cliff to cliff reached the plain, and the next moment was in camp crying "hos, ugh, yes." I sent my horse and brought in his game-a noble buck antelope of about forty pounds weight. In consequence of this windfull our dog meat was thrown among the willows for the behoof of the wolves. My guide, poor fellow had eaten nothing since we left the Fort. His tribe have a superstition of some kind which forbids them the use of such meat. A "dog eater" is a term of reproach among them. If one of their number incurs the displeasure of another, he is called "Arrapahoe," the name of the tribe previously described, who fatten these a nimals for some great annual fcast. Jim's creed, however, raised no objections to the flesh of his antelope. He ate enormously-washed himself neatly-combed his long dark hairpulled out his beard with right thumb and left fore finger nails, and "turned in."

21st. Twenty miles to-day. The ride of the foreneon was over plains and hills of coarse gravel, destitue of grass, timber, or brush, the every where present wild wormwood excepted. That of the afternoon was among broken hills, alternately of gravel and brown sand, here and there dotted with a tuft of bunch grass. From some few of the hills protruded strata of beautiful slate. The bottom lands of the river even, were as barren as Sahara. The only living things seen, were the small prairie wolf and flocks of magpie. This bird inhabits the most dreary portions of the mountains, and seems to delight in making the parched and silent deserts more lonely by its ominous croak of welcome to its desolate habitation. The raven, indeed, was about us throwing his functeal wing upon the light of the setting sun. In fine, to-day, as often before, I found nothing in nature from which to derive a single pulse of pleasure, save the vastness of desolate wastes, the tombs of the washings of the Flood !

66

ged from lains dot. al, whose ray sand l beside a vat, ugh, ext water hed that the west our camp ect pyrat 60fl feet 800 feet, eyond it ridge of ful lawn to southin cluson of the ay in the

she saw r to his the hills. creeping and the me kind cceeded. nountain to cliff t was in ny horse antelope equence among cs. Mv we left of some h meat. g them. asure of name of n these Jim's he flesh washed hairand left

gravel, every That , alterd there a some il slate. as barn, were This of the ng tho by its habita. rowing setting found single osolate Flood !

of the

Near night, however, we were gratified to find a the mountains, was at intervals taken up by kenthe Sheetskadee among which to encamp. Our horses having had little food for the last 48 hours. devoured with cager appetite the dry grass along the banks. Since leaving Brown's Hole, our course had been nearly due north.

22d. Traveled up Green River about three miles, crossed if three times and took to the hills on its western side. The course of the river as far as seen in this vall, y, is nearly south ; the bottom and banks generally of gravel; the face of the country a dry, barren, undulating plain. Our course, after leaving the river, was northwest by north. About 2 o'clock we struck Ham's Fork, a tributary of Green River, and encamped near the water side. This stream probably pours down immenso bodies of water when the snow melts upon the neighboring highlands; for its channel, at the place where we struck it, was half a mile in width and 200 feet deep. Very little water is said to run in it in July, August and September. The current was three or four inches in depth, a rod wide and sluggish. Three butes appeared in the northeast, about 12 o'clock, 15 miles dis. tant. One of them resembled a vast church, surmounted by a perpendicular shaft of rock, probably 300 feet in hight. The swelling base resembled in color the sands of this region. The rock shaft was dark, probably basalt. By the side of this, springing immediately from the plain, rose another shaft of rock, about 150 feet high, of regular outline and about 15 feet in diameter .---Seven or eight miles to the north rose another bute. a perpendicular shaft 50 or 60 feet in hight, resting upon a base of hills which rise about 300 feet above the plain. Heyond these butes to the cast, the country seemed to be an open plain. To the south of them extends a range of dark mountains reaching far into the dinily-discerned neighborhood of Long's Peak. The whole circle of vision presented no other means of life for man or beast than a few small patches of dry grass, and the water of the stream. Many of the sandy bluffs were covered with the prickly pear and wild wormwood. Generally, however, nothing green, nothing but the burnt unproductive waste appeared, which no art of man can reclaim. Yet far in the north, the snowy peaks of Wind River Mountains, and to the southwest a portion of the Anahuae ridge, indicated that it might he possible to find along the borders of this great grave of vegctation, green vales and purling brooks to alleviate the desolation of the seene.

We traveled 15 miles to-day and encamped upon the bank of the stream; cooked supper and wrapping ourselves in our blankets, with saddles for pillows, and curtained by the starry firmament, slept sweetly among the overhanging willows. Near midnight the light of the moon aroused me. It was a lovely night. The stars seemed smaller than they do in less elevated situations, but not less beautiful. For, although they are not so brilliant, they burn steadily, brightly on the hours of night in these magnificent wastes. It was midnight. The wolves are correct time-keepers. I had scarcely viewed the delightful scene around me, when these sloepless sentinels of the deserts raised their midnight how!. It rung along the chambers of pleasant variety in the matter of starvation. The

few decrepid old cotton-wood trees on the bank of nel after kennel, till, in the deep and distant vales it yielded again to the all-pervading silence of night. This is one of the habits that instinct has taught their race. As soon as the first light of morning appears in the cast, they raise a reveille howl in the prairies of the Western States, which, keeping company with the hours, swells along the vast plains from Texas to the sources of the Mississippi, and from Missouri to the depths of the Rocky Mountains. All day they lurk in silence. At midnight another howl awakens the sleeping wilderness-more horrible and prolonged; and it is remarkable with what exactness they hit the hour.

> 23d. We were up this morning before the light; and while the sun rose in the Great Gap, mounted our jaded horses for the days' ride. As we moved onway mon the clevated bluffs which border the rive., the light of the morning showed the butes clearly on the castern horizon. Jim paid little regard to the course of the stress to-day; but struck a bec live for some object, unseen by us, across the hills-at times among wild wormwood, at others among sharp, flinty stones, so thickly laid over the ground that none but an Indian horse would travel over them. We occasionally approached the stream, and were gratified with the appearance of a few solitary old cotton-wood trees on its banks. A poor, stinted shrub willow, too, made great effort here and there to prolong existence, but with little success. Even in one little nook the wild rose, currant and bullberry bushes had the effrontery to bear leaves. About 4 o'clock, P. M., small patches of dry grass were seen in the ravines. On one of these were five buffalo; but they proved to us mere delightful to the sight than to any other sense ; since I was unable to induce my guide to halt and hunt them. This apparently unpardonable stul bornness was afterward explained. He had the only animal which could run fast enough to opproach them -he alone could ride him-and laving lost his right thumb, protested that he could not discharge his piece from a running horse. But having no interpreter with us to render his furious protestations intelligible, 1 attributed his unwillingness to lay in a supply of good meat here to mere malicious indifference. At 5 o'clock we came upon a plat of excellent grass around a clump of yellow pines. Near this, weary and hungry, we made our eamp for the night; ate the half of the meat in our possession-a mere mite-and gorged ourselves with wild purrants, which grew plentifully among the pines, until the darkness bade us cease. Course as yesterday; the butes out of sight dur-ing the afteroom. We supposed we had traveled 20 miles; weather exceedingly warm.

> 21th. Rode on a fast trot till about 3 o'clock, P. M. Made about 25 miles. Our route lay over sardy and gravelly swells, and the bottom lands of flam's Fork ; the latter, like the former, were well nigh destitute of vegetation. When about to cneamp we had the excellent fortune to espy an antelope on a bluff hard by. He fell before the well-leveled rifle of our one-thumbed guide. A fat one he was too; just such an one as the imaginations of our hungry stomachs had, all the day, been figuring to themselves would afford a

circle of vision, the last day or two, had been very much circumscribed by the increasing size o, the undulating bluffs, among which our way usually ran. And from their tops, whenever we chanced to go over them, neither the Wind River Mountains nor the Anahuae Range were visible. In all directions, to the limit of sight, rolled away the dead, leafless, thirsty swells. Wolves and ravens live among them j but whence they der've subsistence is a difficult problem even for themselves to solve. Their howlings and eroakings evidently came from familished mouths.

25th. Fifteen miles to-day along the river; course as on the 21th, N. W. by W., among the bluffs that border the stream. Or if that were tortous, we traveled from bend to bend over the table lands on either side. In the valley of the stream small groves of young and thrifty cotton-wood trees, currant bushes, and the black alder, gave us hopes of soon seeing the grasses and flowers, and the cool springs of the highlands, between us and the Great Beaver River. The day, however, was sultry; searcely a breath of wind moved; the dust that rose from our track lay on the air as the smoke of a village does on a still May morning .-So that these occasional appearances of vegetable life imparted 'less pleasure than they would have done if we had been able to see them through another medium than the dripping mud, manufactured from dust and perspiration. Near mid-day, we crossed the river from its northern to its southern side, and were emerging from the bushes which entangled our egress, when Jim, uttering a shrill whoop, pointing to a solitary horseman urging his horse up the bluff an half mile below us. Beekoning him to us, we dismounted to allow our jaded animals to feed until he should arrive. In the style of a true mountaineer, he dashed up to us on a rapid gallop, greeted us with as hearty as ake of the hand as he could have bestowed upon a brother, and asked our names and destination : said his name was " Madison Gordon, an independent drapper, that he was bound to Brown's Hele for his squaw and 'possibles,' and was glad to see us," in less time than is usually employed in saying half as much; and accepting an invitation to encamp with us, he continued to express his pleasure at seeing us till our attention was diverted from him by a halt for the night.

These remnants of the great trapping parties of the American Fur Company, commonly make Brown's Hole their winter quarters. Indeed 1 believe the owners of that post to be old trappers of the Company, who, having lost all their relish for former habits of life, by a long residence in the mountains, have established themselves there in order to bring around them, not only the means of subsistence according to their tastes, but their merry old companions with their tales, jests, and songs, and honest and brave hearts. Gordon, like all other trappers whom I saw in the mountains, was convinced that there were so few beaver, so little meat, and so many dangers among them, that "a white man had no business there." He therefore was going for his squaw and "possibles," preparatory to descending the Columbia to open a farm in the valley of the Willamette. He said that was also the intention of nearly all his fellow trappers. They proposed to take with them their Indian wives and children, settle in one neighbor-

hood and cultivate the earth or hunt, as inclination or necessity might suggest, and thus pass the evening of their days among the wild pleasures of that delightful wilderness.

26th. Course northwest; distance 20 miles; some times on the banks of the river, and again over the swells to avoid its windings. The country through which we passed to-day, was in some respects more interesting than any we had seen since leaving Brown's Hole, Instead of plateaux, baked and flinty, or hills of loose unproductive loam and sand, shorn by perpetual drought of flower, shruh and tree, a journey of 20 miles over which would hardly cross grass enough to feed a dozen horses a single day, the slopes of a thousand spherical hills, as green as the fields of the States in May, sent forth the sweet fragrance of teeming vegetation; little streams ran away among the black, white and orange pebbles; and the dandelion, anemone, and other flowers rejoiced in the spring day breezes which crept over them. It was May indeed here. The snow had lately disappeared, and the rains had still later been falling as they do in April in other places. The insects were piping the note of an opening year. It was the dividing ridge between the tributaries of the Sheetskadee and Great Bear River ; and yet not a ridge. When viewed from its highest points, it appeared an elevated plateau of slightly conical swells, so raised above the vast deserts on the east of it, as to attract moisture from the clouds. The soil of this region is however poor, not sufficient to bear timber. The grasses grow rankly over most of its surface; and those parts which are barren, are covered with red or white sand, that contrasts beautifully with the matted green of other portions. In a word it was one of those places among the moun-tains, where all is pure. There the air is densethe water cold-the vegetation fresh; there the snow lies nine months of the year, and when it eventually flees before the warm suns of June and July, the earth is clothed with vegetation almost in a day. About sunset we descended a sharp declivity of broken rocks, and encamped on a small steam running north. My indefatigable Jim Shoshonie killed an antelope for our suppers. An unexpected favor this. For, from the representations given me of this part of my route, I expeeted to commence here, a long consuming fast, which would not be broken till I reached Fort Hall or my grave.

27th. Our last night's encampment proved to have been on a branch of the Great Bear Riverthe principal, if not the only feeder of the Great Salt Lake. We started down along its verdant little valley about 7 o'clock in the horning, and reached the main river abont 2 st. It was 20 yards wide-water two feet command transparent, current four miles per hour, ' m of brown sand and gravel. After feeding our an als we descended the river till 1 o'clock, and ha' on its banks for the night. We had traveled 50 miles. The mountains which benuned in the valley were generally of a conical form, prin titve, and often verdant. Their height varied from 500 to 2500 feet above the level of the stream. The bottom lands were from one to three miles wide, of a loose, dry, gravelly soil, covered with withered bunch grass. By the water-side grew various kinds of trees, as quakingasp, black birch and willows; also : smal Servi TION luxu 2: rapio from dle cam in tl like new cled to as nne solit utm plac feet app seer pen Jim lope of t ous reco vie self hea Mc 1100 his he ani ·· (mo mo me (a) an for eoe CO 'P1 we the $()_1$ bi: go sta α **W** hh T ſo F m ci 80 fu ge ıŀ m in 11 clination he evens of that

miles; id again he counin some had seen dateanx, oductive bught of iles over o feed a housand e States teeming ong the · danded in the It was y disap. alling as cts were was the ic Sheeta ridge. ppcared wells, so it, as to il of this ear tim. fits sur-'e cover. beantims. In ie monndensehere the when it of June ution al. inded a nped on atigable suppers. e reprete, I ex. ng fast, ort Hall

River e Great verdant ag, and was 20 sparent, vn sand seended niks for The y were all often bottom a loose,

roved to

bunch ands of illows; also shrubs of various kinds, as the black alder, small willow, wild wormwood, black currant and service berry. In the ravines of the mountains gloves of trees sometimes appeared peering up hysteriantly among the black projecting chills.

28th. An early rising, a hurried meal, and a rapid saddling and packing of horses, started us from eamp at 6 o'clock. While girding our saddle animals-the last act done in breaking up camp in mountain life-Jim's eagle eye discerned in the distance down the river, "hos, hos." Indian like, for we had become such in our habits, we put new caps on our rifles, mounted quickly, and cir. cled out behind a harrieade of brush-wood in order to ascertain the number, color and purpose of such unceremonious intruders upon the territories of our solitude. Jim pecred through the leaves with the utmost intensity of an Indian's vision. It was the place for war-parties of Crows, Sioux and Blackfeet; and this carly appearance of individuals approaching our eamp, was a circumstance that seented strongly of bows and arrows. But suspense became certainty, a pleasant certainty, as Jim reined his horse from concealment and galloped away to the stranger, now within rifle shot of us.

A strong and warm shake of the hand and various contortions of the face and uncouth gestures of recognition between them, completed their interview, and the swarthy old trapper approached my. self and men. He was no less a personage than the hear killer, Meek, who figures in the St. Louis Museum, with the paws of an immense grisley bear upon his shoulders in front, the fingers and thumb of his left hand bitten off, while with his right hand he holds the hunter's knife, plunged deeply in the animal's jugular vein. He accosted me with "Good morning, how are ye? stranger in the mountains, ch?" And before I could make a monosyllibie reply he continued "Have you any meat? Come, I've got the shoulder of a goat, (antelope,) let us go back to your camp and eook and eat, and talk awhile." We were harnessed for the day's ride, and felt unwilling to lose the cool hours of the morning ; and much more so, to consume the generous man's last pound of meat. Thanking him therefore for his honest kindness, we satisfied him with our refusal by the assurance that we had meat, and had already breakfasted.-On hearing that we were traveling to the Columbia river, he informed us that we might probably go down with the Nezierces Indians, who, he stated, were encamped at the time on Salmon river, one day's journey from Fort Hall. He was on his way to Brown's Hole for his squaw and "possibles," with the design of joining their eamp .--These Indians would leave their hunting grounds for their homes about ten days from that date .---

This was is another remnant of the American Fur Company's trapping partices. The came to the mountains many years ago—and has so long associated with Indiaus, that his manners much resemble theirs. The same wild, unsettled, watchful expression of the cycs; the same unnatural gesticulation in conversation, the same unnutural ingmess to use words when a sign, a contortion of the face or body or movement of the hand will manifest thoughd; in standing, walking, riding in all but complexion he was an Indian. Bidding us good morning and wheeling away to the day's

ride, he said, "Kcep your eye shining for the Blackfoet. They are about the 'Beer Springs;' and stay, my white horse tired, one camp down the river; was obliged to 'cache' my pack and leave him : use him if you can, and take him on to the Fort; and look here, I have told you I am Meek, the bear killer, and so I am. But I think the boys at the museum in St. Louis might have done me up as it really was. The beast only jumped on my back and stripped off my blanket; scratched some, but did n't pull my shoulder blade off. Well, after he had robbed me of my blanket, I shoved my rifle against him and blew out his heart. That's all-no fingers bitten off, no knifing ; I merely drove a little lead into his palpitator."-So saying he spurred his weary animal to a trot, and was soon hidden among the underbrush of the intervales. Meek was evidently very poor. He had searcely clothing enough to cover his body. And while talking with us the frosty winds which sucked up the vally, made him shiver like an aspen leaf. He reverted to his destitute situation, and complained of the injustice of his former employers; the little remuneration he had received for the toils and dangers he had endured on their account, &c.; a complaint which I had heard from every trapper whom I had met on my journey .---The valley opened wider as we pursued our way along its northern side; the soil, the water and vegetation much the same in quantity and quality as those which we had passed on the 27th. The mountains on either hand spread into rocky precipitous ridges, piled confusedly one above another in dark threatening masses. Among them hung, in beautiful wildness from the erevices of the eliffs, numerous shrub eedars. The mountain flax was very abundant, and ripe. The root resembled that of perennial plants-the tibres that of the annual bluebowl of the States, the flower the same, the seed vessels the same ; but the seeds themselves were much smaller, and of a very dark brown color. This valley is the grain field and root garden of the Shoshonic Indians; for there grow in it a number of kinds of edible roots, which they dig in August, and dry for winter use. There is also here a kind of grass bearing a seed of half the size of the common ryc, and similar in form. This they also gather and parch and store away in leather sacks, for the season of want. These Indians had been gathering in their roots, & e. a few days previous to our arrival. I was informed, however, that the crop was barely sufficient to subsist them while harvesting it. But in order to prevent their enemies from finding whatever might have escaped their own search, they had burned over large sections of the most productive part. This day's ride was estimated at 30 miles. Our camp at night was in a dense copse of black alders by the water-side. Ate our last meat for supper. No prospect of getting more until we should arrive at Fort Hall, four days ride.

29th. Up with the sun and on 'march. After an hour's ride we came upon Mcek's white horse. He came to ns on as fast a gallop, and with as noisy a neighing, as if Zimmerman had never dipt his quill in solitude, and wrote the laws for destroying nature for nature's good. Jim now put spir to his noble animal with the regularity of the march of the tread-mill. And by way of a apology for his haste pointed to the ground, and laying his head on one shoulder and snoring, said "u-gh, ugh;" which being interpreted, meant that our next snoring place was a very, very long day's journey away. And one acquainted with Indian firmness, would have read in his courtenance while making this communication, a determination to reach it before night-fall, whatever might be the consequences. And so we did. At sunset our camp kettle was bubbling over the bones of a pelican at the "Steamboat spring," The part of the valley seen to-day was generally covered with a stout coat of bunch grass. This and other indications led me to suppose it fertile. And yet it appeared questionable if it world yield the ordinary fruits of agriculture without being irrigated. I noticed however during the day's ride a number of points at which the waters of the river might be conducted over very large tracts of ex-cellent soil. The scarcity of fencing timber appeared an 'obstacle, certainly; but other than this there seemed to me no considerable cause of doubt that the valley of the Great Bear River will, in the course of time, become one of the most prosperous abodes of cultivated life. Its situation, so remote from either ocean, only increases our expectation of such an event, when it is recollected that the most practicable wagon route between the States and Oregon Territory and the Californias, runs through it.

The north end of the the Great Salt Lake is 30 miles from our present encampment, and the mountains on the borders of the valley are more abrupt and eraggy, the water of the stream more abundant, and the soil more productive, than in the part already described. A number of crecks also entering the main stream from the a East, open up among the black hights a number of lesser and charming vales; and around the union of the river with the Lake there are excellent water, soil and timber, under skies of perpetnal spring. Of the Lake itself I heard much from different individuals who had visited different portions of its coast. The substance of their statements, in which they all agree, is that it is about 200 miles long, 80 or 100 wide; the water exceedingly heavy ; and so salt, say they in their simple way, that pieces of wood dipped in it and dried in the sun are thickly frosted with pure white salt; that its coasts are generally composed of swells of sand and barren brown loam, on which sufficient moisture does not fall to sustain any other vegetation than the wild wormwood and prickly pear; that all attempts to go around it in canoes have, after a day or two of trial, been abandoned for the want of fresh water; that the Great Bear River is the only considerable stream putting into it; that high land is seen near the centre of it;but whether this be an island or a long peninsula there was a difference of opinion among my informants. The valleys of the Great Bear River and its tributaries, as well as the northern portion of the Lake, are supposed to be within the territory of the States.

The immediate neighborhood of our encampment is one of the most remarkable in the Rocky Mountains. The facts that the trail to Oregon and California will forever of necessity, pass within 300 yards of the place where our camp lire is hurning; that near this spot must be creeted a resting place for the long lines of caravans between the harbors of the Pacific and the waters of the

Missouri, would of themselves interest all who are witnessing the irresistible movements of civilization upon the American continent. But this spot has other objects of interest: Its Geology and its Mineralogy, and I might well say the Chemistry of it, for there are laboratories and gases here in the greatest profusion will hereafter occupy the attention of the lovers of these sciences. da Springs, called by the fur traders Beer Springs, are the most remarkable objects of the kind within my knowledge. They are situated on the north-west side of the river, a few rods below a grove of shrub cedars, and about 200 yards from the shore. There are six groups of them; or in other words, there are six small hollows sunken about 2 feet bolow the ground around, of circular form 7 or 8 feet in diameter, in which there are a number of fountains sending up large quantities of gas and water, and emitting a noise resembling the boiling of immense cauldrons. These pools are usually clear, with a gravelly bottom. In some of them however, grow bogs or hassocks of coarse grass, amor g which are many little wells, where the water bubbled so merrily that I was tempted to drink at one of them. But as I proceeded to do so, the sufficienting properties of the gas instantly drove me from my purpose. After this rebuff however, I made another attempt at a more open fountain, and drank with little difficulty. The waters appoared to be more highly impregnated with soda and acid than those of Sarotoga; were extremely pleasant to the taste, and fumed from the stomach like the soda water of the shops. Some of them threw off at least 4 gallons of gas a second. And although they cast up large masses of water continually, for which there appeared no outlet, yet at different times of observation I could perceive no increaseor dimuni-tion of the quantity visible. There are five or six other springs in the bank of the river just below, whose waters resemble those I have described. One of them discharges about 40 gallons a minute.

т

with

The

the

of a

nun

peri

jets,

face

stitu

Stea

rive

and

tern

act.

18 V

upp cith

over

sout

On

rocl

wit

belo

shal

mon

not

ness

cen

from

fest

will

with

con

nig

me

by :

abl

the

ma

dle

dov

Bu

the

mo

our

era

it i

tiv

bee

811

thi

in

bo

ev

me

fр

wł

de

th

m

lo

ley

VB

w

3

Т

т

One fourth of a mile down stream from the Soda Spring, is what is called "The Steamboat spring." The orifice from which it casts its water is in the face of a perpendicular rock on the brink of the stream, which seems to have been terned by the depositions of the fountain. It is 8 inches in diameter. Six feet from this, and on the horizontal plane of the rock, is another orifice in the cavern below On approaching the spring, a deep gurghing, hissing sound is heard underground. It appears to be produced by the generating of gas in a cavernous receiver. the chamber is filled, bursts through another cavern filled with water, which it thrusts frothing and foaming into the stream. In passing the smaller orifice, the pent gas escapes with very much the same sound as steam makes in the escape-pipe of a steamboat. Hence the name. The periods of discharge are very irregular. At times, they occur once in two, at others, once in three, four or five minutes. The force of its action also, is subject to great variation. Those who have visited it often, say that its noise has been heard to echo far among the hills. When I visited it I could not hear it at the distance of 200 yards. There is also said to be a difference at different times in the temperature of the water. When I examined it, it was a little above blood heat. Others have seen it much higher.

The most remarkable phenomenon connected with these springs, remains yet to be noticed .---The whole river, from the Steamboat spring to the Soda springs, a distance of more than a fourth of a mile, is a sheet of springs, thousands in number, which bursting through two feet of snperincumbent running water, throw their foaming jets, some six inches, and some less, above the surface. The water is much the same in its constituent qualitics, as that of the Soda springs.

There are in the immediate vicinity of the Steamboat spring, and on the opposite side of the river numerous rocks with orifices in their centres, and other evidences of having been formed by intermittant eprings that have long ago ceased to aet.

The seencry around these wonderful fountains, is very wild. To the east northcast, opens up the upper valley of Great Bear River, walled in on either side by dark primitive mountains, beetling over the vale, and towering on the sky. To the south sonthwest sweeps away the lower valley .---On either side of it, rise lofty mountains of naked rocks, whose wild sublimity contrasts strikingly with the sweet beauty of the stream and vale below.

And although statements in regard to what shall transpire in the future, are always a work more befitting a seer than a journabit, yet I can-not forbear expressing the belief that the healthiness and beauty of their locality-the magnificence of the scenery on the best routes to them from the States and from the Pacific, the manifest superiority of these waters over any others, will cause "The Soda Springs" to he thronged with the gay and fashionable of both sides of the continent.

30th. Our sleep had been interrupted at midnight by the blazing fires of an Indian eneanipment on a neighboring hill. And once awakened by such a cause, the tracks of a war party, probably of Blackfeet, which we had crossed during the day, were sufficient to put us on duty the remainder of the night. At early dawn, we saddled and moved in silence a few hundred yards down the river turned to the right around the Bute in the rear of the Steamboat spring, entered the "Valley of chasms," and soon brought the mountains on its northern border between us and our suspicious neighbors.

This valley derives its name from the numerous cracks or chasms in the volcanic rocks on which it rests. They are so wide and deep that the natives, for many miles at the lower part of it, have been obliged to run their trail over the lower swells of the hills on its northwestern side. Up this trail Jim rode on a brisk trot, beckoning us in an ominous manner to follow, and keep in a body near him. The "cut rock" and scorize lay every where, and erippled the poor animals at almost every step. Onward he led us, with all the speed which the severest inflictions of spur and whip could produce, till the shutting in of night deposited us among the willows on the stream of the valley 40 miles from our last night's eneampment. The rapidity of our traveling to-day, allowed me little time to examine this singular valley. I noticed merely that it was, like the inter. vales of Bear River, covered with hunch grass pelican; the two last past days, nothing. But I which the thirsty suns of summer had dried to suffered less from the gnawings of hunger than I

hay. A curious gas spring also attracted my at. tention about 9 o'clock in the morning. Ita bub. bling and its beautiful reservoir appeared to arouse the admiration even of my dogged guide Jim : he halted to look at it. Yes, it was even so .---Jim, for the first time since I had had the honor of his acquaintance, absolutely stopped to look at and admire a portion of the earth. It was a fine specimen of Nature's masonry. The basin was about six feet in diameter; tho bottom a circular horizontal plane; around the edge rose a rim or flanche, eight inches in hight; all one solid rock. In the centre of the bottom, arose the gas and water: the latter was six inches deep, limpid, and slightly acid. This fountain was situated a few rods to the right of the trail.

31st. We took to our saddles, and in three hours reached the foot of the mountains which divide the "Valley of chasms" from Snake River. There is a wide depression through the hights here of so gentle a declination, that loaded wagons can pass from one valley to the other without difficulty. Up this we turned. It was covered with green grass and shrubs and trees; among which a little brook was whispering to the solitude. The small birds, too, were chirping among the bright flowers and bending boughs; and on either hand, as if to guard so much lovelinees from the winds of surrounding desolation, the black erags rose and frowned 1,500 feet in air. But hunger ! ! Every bud was fed ; every bird had its nourishment; the lizards even were not starving. We were. When about half way up the gorge, one of Smith's horses tired and refused to go farther. The fellow's wound, received in the plains, had healed; and with strength from time to time, his petty tyranny towards his animals increased till being entirely recovered, he seemed to have resumed a degree of malignity toward them whenever they did not chance to comprehend his wishes or were unable to comply with them, that would be incredible if described. In this case, he cut a strong gad ; and following the slow steps of the worn-out animal, struck her lengthwise over the almost denuded ribs as frequently and as long as he had strength to do it; and then would rest and strike again with renewed vengeance, until his beast dropped her heed and received his blows without a movement. Remonstrance, and the astonished gazing of my savage guide, only increased his severity. And thus he continued to beat the poor animal, till, being convinced against his will, that he even could not make a dying horse heed his command, he bestowed upon her a farewell kick and curse and left her.

About four o'clock we stood on the high ground which divides the waters of the little brook which we had followed up, from a small head stream of Portneuf. The valley of the great southern branch of the Columbia, was spread out before us. Slaking our thirst at a cool spring, we traveled five miles down the mountain, and encamped in sight of the Trois Butes. When we halted, I was too much exhausted with hunger and fatigue to unsaddle my horse. We had been on short allowance most of the time since leaving Fort David Crocket. The day on which we arrived at the Soda Springs, 1 ate the eighth part of a

I who are civiliza. this spot y and its hemistry s here in py the at. The So. Springs, id within lie northgrove of he shore. er words, 2 feet bem 7 or 8 umber of gas and c boiling e usually of them se grass, o the wa-Ito drink lo so, the ly drove wever, 1 tain, and appeared and acid pleasant like the ew off at ugh they or which times of dimuni-COT NIX t below, ed. One nute. the So. amboat its wac on the ve been . It is and on orifice spring, under. geners, when er cay. ng and smaller ich the pipe of riods of hey oc. four or is subvisited o echo could There mes in ramins have

had on the previous night. A deadly stupor pervaded the gastrie and nervous systems; a sluggish action of the heart, a dimness of vision and painful prostration of every energy of life were creeping upon me. After a little rest, however, I crept to the bushes, and after a long scarch, found two red rose buds ! These I gladly ate, and went to my couch to dream of feasts.

The 1st of September was a fine day. The sun was bright and unclouded, as he came in his strength over the eastern mountains, and awakened us from our slumbers among the alders on the bank of Portneuf. Hunger, indeed, was still gnawing at our vitals. But sleep had banished weariness, and added something to the small stock of our remaining strength; and the recollection of past perils-perils of floods, of tempests, of Indian focs-death threatened at every step during a journey of three months in the plains and mountains-the inspiring view of the vale of the great southern branch of the Columbia, so long promised us in hope along our weary way-the fact that we were in Oregon, unmoored the mind from its anxieties, and shed over us a gladness that can only be comprehended by those who, having suffered as we had, have viewed as we did, from some bright hight, their sufferings ended, in the rich, ripe possession of the objects so ar-dently sought. We were in Oregon. Fort Hall lay in the plain before us. Its hospitalities would be enjoyed ere sunset. Our wardrobes were overhauled, our razors put on daty, our sun-burnt frames bathed in the Portneuf; and equipped in our best, our hearts beat joyfully back the rapid elattering of our horses' hoots on the pavements of the mountains, as we rushed to the plains. An hour among the sands and wild wormwood-an hour among the oozing springs, and green grass around them-an hour along the banks of Sap. tin River-and we passed a line of timber springing at right angles into the plain; and before us rose the white battlements of Fort Hall ! As we emerged from this wood, Jim intimated that we should discharge onr rifles ; and as we did so, a single armed horseman issued from the gate of the Fort, approached us warily, and skulking among the copses, scanned us in the most inquisitive manner. Having satisfied himself at last that our skins were originally intended to be white, he came alongside ; and learning that we were from the States; that we had no hostile intentions : that we knew Mr. Walker to be in the Fort, and would be glad to have our compliments conveyed to him, he returned; and Mr. Walker immediately appeared. A friendly salutation was followed by an invitation to enter the Fort; and a "welcome to Fort Hall," was given in a man-ner so kind and obliging, that nothing seemed wanting to make us feel that we were at home. A generous flagon of Old Jamaica, wheaten bread, and butter newly churned, and buffalo tongues fresh from the neighboring mountains, made their appearance as soon as we had rid ourselves of the equipage and dust of journeying, and allayed the dreadful sense of starvation.

CHAPTER VII.

CHAPTER VII. The Rocky Mountains and their Spurs-Gengraphy of the Mountain Hegion - Wyelh-Preparations Made - The Onstet-The Berger Catchers Brite-Trois B. ites-Addi-ion from a Monastry-Orisoni-A. Merry Mountain the Mountain - Monastry-Orisoni-A. Merry Mountain the Mountain - Control and Springe-Vicanic Henrihs and Charger-Source of Trade-The Boaks Min-Botash River-Incident Of Trade-The Boaks Min-Botash River-Incident Of Trade-The Boaks Min-Desta Mainer-The Granderr of Them-Their Prets, Flowers and Torrens-Prets of the Mnustains -Plain, a Christian Grane-Arrival at Dr. Whitmany Mashim-Wallawalla - People-Farme Mill-Learning Thought-Iteligion-Mr. Kraitinger-Blair-Nez Perces -Richg-Indian Horse Training-Sabath and its joys in the Wilderness.

It will not be uninteresting while pausing here, and making preparations to descend Snake, Lew. is, or Saptin river, to lead my readers back over that portion of my journey which lay among the mountains. I do not design to retrace my steps here, however, in order again to attempt a des. cription of sufferings which can never be des. They are past; and let their rememcribed. brance die. But a succint account of the region lying west of the Anahuae ridge, and between latitudes 39 and 42 degrees north-its mountains, its plains, its rivers, &e., will, I persuade myself, be new, and not without interest to the reader.

James's Peak, Pike's Peak, and Long's Peak may be called the outposts of a lofty range of rocky mountains, which, for convenience in des. eription, I have called Long's Range, extending nearly due north from the Arkansas, in latitude 39 degrees, to the Great Gap in latitude 42 degrees north.

This range is unconnected with any other .-It is separated from the Wind River Mountains by the Great Gap or Great Southern Pass, and from the Great Anahuac Range by the upper val-leys of the Arkansas, those of the South Fork of the Platte, and those of Green and Grand Rivers. Two spurs spring off from it to the west : the one from James's Peak, the other from Long's Peak. These spurs, as they proceed westward, dip lower and lower till they terminate-the first in the rough eliffs around the upper waters of the Arkansas, and the latter in spherical sand-hills around the lower waters of Grand River. The Anahuac Mountains were seen from about latitude 39 degrees to 42 degrees north. This range lies about 200 miles west of Long's Range, and be tween latitude 39 and 40 degrees, has a general course of north northwest. It appeared an unbroken ridge of ice and snow, rising in some points, I think, more than 15,000 feet above the level of the sea. From latitude 41 degrees it tends to the northwest by west, past the northeastern shore of the Great Salt Lake to the northern end of it; and thence westwardly to a point south of Portneuf, where it unites with the range of the Snowy Mountains.

The Snowy Mountains are a transverse range or spur of the Rocky Mountains, which run from the Wind River Mountains latitude 42 degrees north, in nearly a right line to Cape Mendocino, latitude 40 degrees, in Upper California. Many portions of this range, east as well as west of Fort Hall, are very lofty, and covered with perpetual snow. About 100 miles from the coast of the Pacific it intersects that range of snowy peaks called the President's Range, which comes down

++ -== == from plain Wei

Ŧ shoo calle gree ROUT dern or 6 0 are tin Swe Nor нide ern nort tuin the 0 Gra do e tity sout the of t С or (degi 'I rang that tain fied Boy tion con F ton, Ind the saln his to with pan mil I oft oth Ro the ven him and kin to t in (вkil J age bel tak est ing

wi the

wl

plains about the mouth of the Colorado of the West.

The Wind River Mountains are a spur which shoots from the great northern chain, commonly called the Rocky Mountains, in latitude 42 degrees and odd minutes north; and running in a southeasterly direction into the Great Prairie Wilderness, forms the northern wall of the Great Gap or Great Southern Pass.

On the northern side of the Wind River Peaks, are the sources of Jefferson, Madison, and Gallatin Rivers; on the southeastern side rises the Sweetwater, the northwesternmost branch of the North Fork of the Great Platte ; on the southern side the Sheetskadee or Green River, the northern branch of the Colorado of the West; on the northwestern side and north of the Snowy Mountains, spring the Saptin, Snake, or Lewis River, the great southern branch of the Columbia.

On the western side of Long's Range, rises the Grand River, the principal branch of the Colora. do of the West. It furnishes four times the quantity of water that Green River does. Further south, in the vicinity of James's Peak, and on the west side of this range, rises the South Fork of the Great Platte.

Close under the eastern base of the Anahuac or Great Main Range, and nearly in latitude 391 degrees north, are the sources of the Arkansas. The immense parallelogram lying within these

ranges of mountains, may be described by saying that it is a desert of arid plains and minor mountains. And if this general appellation be qualified by the accounts given on previous pages of Boyon Salade—Old Park, &c., very small por-tions of the whole area—the description will be complete.

Fort Hall was built by Captain Wyeth, of Boston, in 1832, for the purposes of trade with the Indians in its vicinity. He had taken goods into the lower part of the Territory, to exchange for salmon. But competition soon drove him from his fisherics to this remote spot, where he hoped to be permitted to purchase furs of the Indians without being molested by the Hudson Bay Company, whose nearest post was seven hundred miles away.

In this he was disappointed. In pursuance of the avowed doctrine of that company, that no others have a right to trade in furs west of the Rocky Mountains, while the use of capital and their incomparable skill and perseverance can prevent it, they established a fort near him, preceded him, followed him, surrounded him every where, and cut the throat of his prosperity with such kindness and politeness, that Wyeth was induced to sell his whole interest, existent and prospective, in Oregon, to his generous but too indefatigable, skilful, and powerful antagonists.

From what I saw and heard of Wyeth's management in Oregon, I was impressed with the belief that he was, beyond comparison, the most talented business-man from the States that ever established himself in the Territory.

The business of this post consists in exchanging blankets, ammunition, guns, tobacco, &c., with the neighboring Indians, for the skins of the beaver and land otter; and in furnishing white men with traps, horses, saddles, bridles, I trapper in the love of an Indian beauty. σ

from Puget's sound, and terminates in the arid provisions, &c., to enable them to hunt these animals for the benefit and sole use of the ownersthe Hudson Bay Company. In such cases, the horses are loaned without price ; the other artieles of the "outlit" sold on credit till the termination of the hunt. And the only security which the company requires for the return of their animals, is the pledge of honor to that effect, and that the furs taken shall be appropriated at a stipulated price to the payment of arrearages.

Goods are sold at this establishment 50 per cent. lower than at the American posts. White trappers are paid a higher price for their furs than is paid the Indians ; are charged less for the goods which they receive in exchange ; and are treated in every respect by this shrewd company with such uniform justice, that the American trappers even are fast leaving the service of their countrymen, for the larger profits and better treatment of British employment. There is also a company of men connected with this Fort, under the command of an American mountaineer, who, following various tribes in their inigratory expeditions in the adjacent American and Mexican domain, collect whatever furs may chance to be among them.

By these means, and various others subsidiary to them, the gentlemen in charge of this trading establishment, collected, in the summer of 1839, more than thirty packs of the best beaver of the mountains.

We spent the 2d and 3d most agreeably with Mr. Walker, in his hospitable adobic castle-exchanged with him our wearied horses for fresh ones; and obtained dried buffalo meat, sugar, cocoa, tea, and corn meal, a guide, and every other necessary within that gentleman's power to furnish for our journey to Wallawalla. And at 10 o'clock, A. M., of the 4th of September, we bade adicu to our very obliging countryman, and took to our saddles on the trail down the desert banks of the Saptin. As we left the Fort, we passed over the ground of an affray, which originated in love and terioinated in death. Yes, love on the western declivity of the Rocky Mountains ! and love of a white man for a murky Indian dame ! It appeared, from the relation I had of it, that a certain white trapper had taken to himself a certain bronze damsel of the wilderness to be his slave-wife, with all the solemn ceremonics of purchase and payment for the same in sundry horses, dogs, and loads of ammunition, as required by the custom in such affairs governing; and that by his business of trapping for beaver, &c., he was, soon after the banns were proclaimed, separated from his beloved one, for the term of three months and upwards, much against his tender inclination and interest, as the following showeth : For during the term of his said absence, another white man, with intent to injure, &c., spoke certain tender words unto the said trapper's slavewife, which had the effect to alienate from him the purchased and rightfully possessed affections of his slave spouse, in favor of her seducer. In this said condition did the beaver-catcher find his bride when he came in from the hunt. He loaded his rifle, and killed the robber of his heart. The grave of the victim is there, a warning to all who would trifle with the vested rights of an American

phy of the de — The tes—Addi-Mountain Volcanic - Volcanic A Bioff-naks-The of Mearly - Passing m-Their Moustains Whitman's Learning Jez Perces nd its joys

ing here, ke, Lewack over nong the ny steps nt a desbe des. remente region between untains, myself, eader. r's Peak range of in des. stending latitude e 42 de-

other .--ountains ass, and pper val-Fork of l Rivers. the one 's Peak. dip lowst in the the Ars around Anahu. itude 39 nge lics and be has a appeared in some ove the egrees it ie north. ie northly to a with the

se range un from degrees ndocino, Many t of Fort erpetual t of the vy peaks es down

We made r bout ten miles, and halted for the night. Our guide displayed himself a five feet nine inch stout Wallawalla. He had been in the service of the Hudson Bay Company many years, white man is long in their service without learn. ing his place, and becoming active and faithful in doing his duty. As soon as we entered camp, our pack horses were stripped of their burdens, and turned loose to feed ; wood was gathered, and a fire blazing under the kettles, and "ull out doors" immediately rendered as comfortable to us, ns skies spangled with stars, and earth strewn with snowy sand could be made. Wallawalla was a jolly oddity of a mortal. The frontal re-gion of his head had been pressed in infancy most aristocratically into the form of the German idi. ots ; his eyes were forced out upon the corners of the head; inis nose hugged the face closely like a bunch of affectionate leeches; hair black as a raven, and flow gover a pair of hereulean shoulders; and feet-but who can describe that which has not its like under the skies. Such was Carbe, our Palinurus over the burnt plains of Snako River.

The short ride of the day, had shown us the western limit of the partial fertility about Fort Hall. The earth had begun to be red, burnt, and barren ; grass sparse and dry ; the shrubs and cotton woods stinted and shrivelled.

The plain of the Trois Butes is situated between the Snowy mountain range on the south, and another ridge which, diverging from it above the sources of Saptin River, follows that stream down to the Bluo Mountains near Wallawalla. This plain, by experiment, is found to be 8,000 feet above the level of the sea. In the vicinity of the post, there is an abundance of grass for the subsistence of many thousands of animals. The soil in various parts of it, also, appears well adapted to the cultivation of the small grains and esculent roots. But the fact that frosts occur almost every month of the year, shows the extent to which the arable sections can be rendered available for such purposes.

The Trois Butes rise on the plain 15 or 20 miles cast of the Fort. They are pyramidal peaks, probably of volcanic origin, of 2,000 feet in hight above the plain-and 12,000 feet above the level of the sea. Around their dark bases grow evergreen trees; from their sides burst small brooks, rendering verdant strips of the plain which radiate beautifully in all directions from them; and over all, during most of the year, hang their crests of glittering snows! East of the Butes vegetation continually decreases till it ceases in the black erags which embosom the head streams of the river.

On the 5th traveled 30 miles down the western bank of the river; soil sandy and volcanic, bear ing wild wormwood-in fact a desert ; crossed a number of small streams putting into the Saptin; on these a little bunch of grass and a few alders and willows tried to grow. While baiting at noon, we were agreeably surprised with an addition to our company, of a young Swiss trapper, eight years in the mountains; he learned the silver smith business when in youth; afterward entered a monastery and studied Latin &c. for the order rocks the distance of 200 feet. The country, an

of Priests; ran away from the monnstery, entered the French army, deserted, came to America; sickened, was visited by a Roman priest who had been a classmate with him at the monastery; and having had a more numerous family than was required by the eanons of his order, had fled to America where his orisons would not be disturbed by the cries of infants. On his entering our trapper's chamber they mutually recognized each other; and horror immediately seized the pious priest at the recollection of the trapper's sinfulness; and particularly the sin of forsaking the holy places of the mother church ; of taking earnal weapons in hands that had been employed in making crosses in the sacred precincts of the eloister. The trapper had contracted the dangerous habit of thinking for himself, and replied to the godly man in a sharp and retaliatory manner ; and among other things drew a very ungracious comparison between escaping from prayers and chants, and fleeing from an unlawful family.— This reference to former delinquencies in a country to which he had fled to escape the remembranco of them, aroused the holy indignation of the priest to such an extent, that he immediately consigned the witness of his fault to worms, and and his soul to an apprenticeship at fire eating in purgatory. But our trapper had become a heretic ! In the blindness of his heart he had forgotten that the power to save and destroy the soul of man, had been committed to an order of men chosen and set apart as the repositories of that portion of Omnipotence; and that whatever errors of conduct may occur in the life of these men, the efficiency of the anathematizing and saying commission is not thereby annulled; and he rose from his bed and hurled at the priest sundry counter anathemas in the form of chairs and shovel and tongs; and he of the conscerated gown left him without the benefits of his potent absolution. I could perceive in him no returning belief in the Omnipotent key of the "Roman Catholic apostolical mother church." Instead of saying his prayers and counting the beads of his rosary, he talked of the stirring scenes of a trapper's life, and recounted the wild adventures of the mountains. Instead of the sublime Te Deum, he sang the thrilling martial airs of his native land. Instead of the crosier, he bore the faithful Instead of the robes of sacred office, he rifle. wore the fringed deer skin froek of the children of the wilderness. He was a trapper-a merry mountain trapper.

6th. Twenty-five miles to-day; face of the country, black, hard and barren swells; encamped on a small tributary of the Saptin, very little grass for the animals; found here a family of the Root Digger Indians; the man half clad, children naked, all filthy; dirt lay in nodules on the woman's face and cars. She was clad in a wrapper of mountain sheep skin.

7th. Twenty miles. About mid day heard a loud roaring of waters; descended the chasm of the river and discovered two enormous springs bursting from the basaltic cliffs of the opposite shore. Their roaring was heard three miles. The lower one discharged water enough to turn the machinery of 20 ordinary manufactorics. The water foamed and rushed down inclined plains of nn eu wo нy on riv ing riv ele ter ap str hig ran nes om

er: 1

pas fee mo nea dia wit kil the hav 030

pla

wo GUL alo cro cas

the

tire

six tuo alo fee oth mil the ⊨tr ho ele wit thr wa thi rus lip by his rid era

lar

sti

ba

we o'e

ge He

ա

str Ca his

undulating, barren, volcanic plain; near the river ent into bluffs; lava every where; wild wormwood and another shmb two feet in hight bearing a yellow blossom, the only wood seen; encamped on a small stream about three miles from the river. Found here the only grass observed during the day.

MIT ST.

8th. Still on the western bank of the Saptin; river one-fourth of a mile wide; water extremely clear; current five miles the hour; depth of water about four fect. On the castern side, the soil appeared a dark mass of imbedded fused rock, stretching in broken undulations to the distant highlands. In that direction 20 miles, lay a range of mountains like an irregular line of dark-ness on the horizon. Every thing touched by our horses feet claimed a volcano for its birthplace. Thirty miles to-day.

9th. Face of the country the same as that passed over on the 8th—scarcely grass enough to feed our animals, and that dried to hay. The mountains on the west side of the river gradually nearing it. No timber since we left the immediate vicinity of Fort Hall. We cooked our food with the willow bushes which the Indians had killed and rendered dry for such purposes. All the rocks more or less fused ; many large tracts of lava; a number of clear little brooks bubbling over the einders of this great hearth of Nature's Made 40 miles.

10th. Fifteen miles over "eut rock" and wormwood deserts; and at mid-day descended about 600 feet in the chasm of the Saptin, and traveled along the brink of the river a short distance, crossed at a place called "The Islands," to the castern shore.

The river has been dipping deeper in the plain the last three days. A bird's eye view of it for sixty miles above the Islands would present a tortuous chasm, walled by basalt, trap, & c., and sunt. along the centre of the valley, from 100 to 850 feet deep, a black chasm, destitute of timber and other evidences of fertility, from a quarter to half a mile in width. In the centre of the bottom rushes the Saptin; over rocks and gravel a clear, pure, strong stream, with a current of five miles to the hour : water three and four feet in depth. Travcled seven or eight miles from the ford and fell in with eight or tensprings of limpid water, bubbling through the flinty crust of the plain. The sun was pouring upon us his fiercest rays, and our thirst was excessive. A halting, dismounting and rushing to the water, the application of our giant's lips to the liquid-a paralysis of his thirst produced by the boiling hot sensation which it imparted to his swearing apparatos, prepared us to resume our ride. Hot springs, boiling hot-no apparent mincral properties. 11th. Traveled to-day 35 miles over an irregu-

tar, rough, unseemly desert ; volcanic stones strewn every where on a black, impenetrable, baked surface; soil too poor to bear the wormwood-trail too far east to see the river. At 10 o'clock met a petty chief of the Snake Root Diggers and his son on horseback, from Boisais river. He was dressed in a blanket coat, deer skin pants, and moccasins gamished with cut glass beads and strips of red tlannel; the boy entirely naked .--Carbo having learned from him the situation of trail at sunrise; traveled rapidly down the grassy

could reach floisais river the next day, that we could probably obtain fresh horses there, his coppercolored highness was left to pursue his way to Fort Hall to get his guns repaired, and we continued ours to the lower Columbia, to get out of this grave of desolution. I had not seen an acre of land since leaving Fort Hall capable of producing the grains or vegetables. Encamped on a small brook run-ning westwardly towards the Saptin.

12th. On route at 6 o'clock of the morning ; horses weary and crippling pitifully on the "cut rock ;" face of the country absolute sterility ; our trail near the mountains, about 200 miles east of the Saptin. At 9 o'clock came to the bluff overlooking Boisais river. Here the valley is sunken six or seven hundred feet; the whole of it below, to the limit of sight, appears to have subsided nearly to a level with the waters of the Saptin .-Lines of timber ran along the Hoisais, the plats of green grass and shrubs dotted its banks. The mountains, whence the river came, rose in dark stratified ridges. Where the stream escaped from them there was an immense chasm, with perpendicular sides, which seemed to open into their most distant bases. Horrid erags beetled over its dismal depths. Lofty, rocky ridges extended far into the north. In the west and northwest towered the Illue Mountains. We descended the bluff, followed down the Boisais three or four miles, and crossed the river into an encampanent of Snake tishermen. They were employed in laying in their winter store of salmon. Many horses were feed. ing on the plain. We turned ours loose also for a bite at the fresh grass, while we bought fish, &c., and made other arrangements to improve digestion and our speed in travelling. And our business was transacted as follows: For one targe fish-hook we bought one salmon ; for one paper of vermillion, six hunches of spawn; for one butcher knife, one leathern fish rope. Carbo exchanged horses; disposed of one worth five shillings for one worth three, and gave a blanket and ten loads of ammunition as boot. He was vastly pleased with his bargain, and endeavored to show himself so, by trying to grin like a white man; but he was not skilled in the science of manufacturing laughter, and made a deplorable failure of it. One of my own horses, whose feet were worn and tender, was exchanged with like profit to the shrewd jockies.

These Indians are more filthy than the Hotten. tots. They cat the vermin from each other's heads ! Both sexes were nearly naked. Their shelters were made with rush mats wrapped around cones of poles.

Having finished our trading, we traveled about ten miles down the stream and encamped upon its bank. The plains were well covered with grass; many portions seemed susceptible of cultivation. The bed of the river presented the usual characteristics of a mountain torrent; broad, shallow, with extensive bars of coarse gravel crossing the channel in all directions. The water limpid; and its quantity might be expressed by saying that the average depth was six inches-width ten yardsrate of current three miles an hour. In the month of June, however, it is said to bring from its maternal mountains immense floods.

13th. A breakfast of boiled spawn, and on his tribe, a few bits of Indian scandal, that we intervales of Boisais; passed many small groves

entered nerica; the had y; and was re. fled to sturbed ing our ed cach e pious sinfuling the ing curoyed in of the danger. plied to nanner ; gracious ers and unily. a counrememation of acdiately ins, and ating in e a hered forgote soul of of men of that tever er. of these sing and led; and icst sunairs and secrated is potent returning " Roman nsicad of ds of his of a trapntures of 'e Deum, is native e faithful office, he children -a merry

neamped cry little ily of the ad, child. es on the lad in a

e of the

heard a chasm of s springs : opposite iles. The turn the es. The plains of untry, an of timber. Many Indians employed in drying salmon, nearly naked, and dirty, and miserable, ran after us for tobacco, and to trade horses. All Indians have a mania for barter. They will trade for good or ill to themselves, at every opportunity. Here they beset us on every side. And if at any moment we began to felicitate ourselves on having at last escaped from their annoying petitions for "shmoke" and "hos," the next moment the air would resound with whips and hoofs, and "stanoke," "stanoke," "hos," from half a dozen new applicants more troublesome than their predecessors. No Jew with old clothes and a pinchbeek watch to sell, ever pressed customers with more assiduity than did these savages. But when we had traveled about 30 miles from our night camp they all suddenly disappeared ; and neither hat nor Shoshonic were seen more. They dare not pass the boundary between themselves and the Bonaks.

Soon after being relieved from these pests, our guide, Carbo, intimated that it would be according to the rules of etiquette in that country for him to leave us, unacquainted though we were with the right trail among the 10,000 that crossed the country in every direction, and proceed to Fort Boisais to make the important announcement that four white faces were approaching the post. I remonstrated. But remonstrance was mere air in comparison with the importance of doing his duty in the most approved style ; and away he shot like an arrow from the bows of his tribe, over hillock and through the streams and copses till lost from view. It was about 4 o'clock. The trails were so numerous that we found it uscless to continue on any of them. For if we selected any single one, that one branched into many every half mile. So that we deemed it best to 'take our course' as the mariner would say, and disregard them altogether. In following this determination we crossed the Boisais again and again; floundered in quagmires and dodged along among whipping boughs and underbrush; and, when unimpeded by such obstacles, pelted the dusty plain with as sturdy a trot as ever echood there, till the san went down and his twilight had left the sky. No Fort yet ! Nor had we yet seen the Saptin. We halted, held a council, determined to " hold our course" westward; listened, heard nothing but the muttering Boisais, and traveled on. In half an hour came to us a frightful, mournful yell, which brought us to an instantaneous halt. We were within fifty yards of the Bonak Indians-and were discovered !

This is a ficree, warlike and athletic tribe, inhabiting the banks of that part of Saptin or Snake River which lies between the mouth of Boisais or Reed's River and the Blue Mountains. They make war upon the Blackfeet and Crows; and for that purpose often cross the Mountains through a gap between the track of Lewis and Clarke and the 'Great Gap.' By these wars their number has been much reduced. They are said to speak a language peculiar to themselves; and are regarded by the whites as a treacherous and dangerous race. We had approached so near their camp that whatever might be their disposition toward as it was impossible to retreat. Darkness concealed the surrounding country-hid the river and the trails. We could not escape Fort Boisnis was established in 1832, as the without their permission and aid. Our young post whence to oppose Wyeth's operations at

Swiss trapper was the very man to grapple the dilemma. He bribed their good will and their safe conduct to the Fort. Five or six of them suddle or bridle, led the way. While these things were being done, horrid wails earno from their huts among the bushes. And those who were with us responded to them. The only word uttered was one which sounded like ' yap." This they spoke at first in a low, plaintive key, and slowly; and then, on a higher note and rapidly, as if under stronger conotions of grief; and then fell away again to the low plaint of desponding sorrow. I noticed, as we rode along, that the tails of many of their horses were shorn of the hair in the most uncouth manner. The mance also were miserably haggled. The men who rode them wept, and at intervals wailed. I was afterward informed that their tribe was mourning the death of some of their number who had lately died; and that it is a custom with them and other western tribes, on the death of friends, in war or by disease, for all the surviving relatives to shear the manes and tails of their horses to the skin-kill all the animals of the deceasedpile all his personal property around his burial-place, and mourn, in the manner I have described, for several days. Their camp was eight miles south of Fort Iloisais. We rode the distance in three-quarters of an hour. Other Bonak horsemen joined us along the way. Each one, as he overtook us, uttered the wail ; and then one and another took it up and bore it along the scattered line of the envalcade. It was not very darkbut it was night-and all its air was filled with these expressions of savage grief. Tears flowed, and sobs arrested, oftentimes, the wail half spoken. The sympathy of the poor creatures for each other appeared very sincere, and afforded strong induce. ments to doubt the correctness of the usually received opinion that the American Indians possess little of the social affections. They certainly manifested enough on this occasion to render the hour I passed with them more oppressively painful than I hope ever again to experience.

Mr. Payette, the person in charge at Boisais, received us with every mark of kindness; gave our horses to the care of his servants, and introduced us immediately to the chairs, table and edibles of his apartments. He is a French Canadian ; has been in the service of the II. B. Company more than 20 years, and bolds the rank of Clerk ; is a merry, fat old gentleman of 50, who, although in the wilderness all the best years of his life, has retained that manner of benevolence in trifles, in his mode of address, of seating you and serving you at table, of directing your attention continually to some little matter of interest, of making you speak the French language ' perfuit. ment' whether you are able to do so or not, so strikingly agreeable in that mercurial people. The 11th and 15th were spent very pleasantly with this gentleman. During that time he feasted us with excellent bread, and butter made from an American cow, obtained from some of the Missionarics; with baked, boiled, fried and broiled salmon-and, at my request, with some of his adventures in the wilderness.

Fort Boisnis was established in 1832, as the

Fo Her in oľ by Ai On stra its. rig pos ina Bri on hay ont Pn tai the ing An Pa Th thr per be-30 Saj or abc of on ROU stri roo the sto ser ove is t Mo aro aw dor we hor car thr of t lief Mo sha cas vel W suf Ou Sa it, for ret kin mo tar tw and eui

Fort Hall. From it, the Hudson Bay Company sent their trading parties over the country south, in advance and rear and around every movement of Wyeth. And by using liberally the fund laid by annually for that purpose, they undersold the American till he was forced from the country. On the part of the II. B. Co npany, I see nothing strange or unmanly in this ec.duct, if looked at as a business transaction. People having equal rights in trade, assume necessarily the relative positions which their skill and capital can command. This is the position of Americans and Britons in Oregon. Hy a pusillanimous policy on the part of the American Government, we have given British subjects an equal right with our own citizens to trade in all that , art of, the Public Domain lying west of the Rocky Mountains. In the exercise of the rights thus granted, the II. B. Company employ their incomparable ingenuity and immense wealth in driving every American trader from the coasts of the North Pacific. And who is to be blamed for this? The Government of the United States, that has, through want of wisdom or firmness or justice, permitted these important rights of its citizens to be monopolized by foreign capitalisis for the last

30 years. This Fort stands on the eastern bank of the Saptin, eight miles north of the mouth of Boisais or Reed's River. It consists of a parallelogram about 100 feet square, surrous ded by a stockade of poles about 15 feet in hight. It was entered on the west side. Across the area north and south runs the principal building. It is constructed of logs, and contains a large diningroom, a sleeping apartment and kitchen. On the north side of the area, in front of this, is the store; on the south side, the dwellings of the servants; back of the main building, an out-door oven ; and in the north-east corner of the stockade is the bastion. This was Fort Boisais in 1839. Mons. Payette was crecting a neat adobie wall around it. He expected soon to be able to tear away the old stockade, and, before this, has doubtless done so.

Among the euriosities of 'ais establishment were the fore wheels, axterree and thills of a onehorse wagon, said to have been run by the American Missionaries from the State of Connecticut through the nountains thus far toward the mouth of the Columbia. It was left here under the belief that it could not be taken through the Blue Mountains. But fortunately for the next that shall attempt to cross the continent, a safe and casy passage has lately been discovered by which vehicles of the kind may be drawn through to Wallawalla.

At 10 o'clock on the 16th we found onscives sufficiently rested to recommence our journey. Our packs and ourselves were sent across the Saptin in a canoe; and our horses having swann it, and having been packed and saddled firmly for a rapid march, and a 'bon jour' having been returned by Mons. Payette, with the additional kind wish of a 'bon voyage' to us, over the mountains, we left the old gentleman to his solitary dominon. He usually collects, during a twelvemonth, twelve or fifteen packs of beaver, and employs hunself in the salmon senson in curing large quantities of that fish for the supply of other posts. Our course was down the west bank of the river. The soil was sand and clay mixed in nearly equal proportions. Its composition is such as to render it fruitful; but the absence of dews and mins folds the expectation that it will ever be so. Vegetation, bunch-grass and wild wormwood. Traveled 15 miles and encamped near a small bute, at the foot of which ran a little tributary of the Saptin. From the south bank of this stream near our camp barst a great number of hot springs—water impregnated with suphur—temperature at the boiling point.

17th. Soil as on the track of the I6th, save that the bills became higher and more gravely.— In the forenoon crossed: a brook perting into the Saptin. At mid-day tonched the Saptin and left it again for the bills. Mid-aftermoon struck another small stream and followed up its valley til night. Estimated our day's journey at 30 miles.

18th. The hills higher and more rocky. Those in the distance to the west and northwest partially covered with pines and cedars. Those immediately around our track thickly clothed with dry bunch grass. Some of them had been burned over by the Indians. Many heautiful little valleys were seen among the highlands. Black birch, rose and willow shruhs, and quaking asp trees on the banks of the little brocks. Encamped under the chills of a bute. The moor was in the first quarter. Its cold beams harmonized well with the chilling winds of the mountains. The atmosphere all the day smoky, as in Indian summertime in the highlands of New England. Estimated distance travelled, 25 miles.

19th. Forenoon over gently rising conical hills clothed with bunch grass; soil in the valleys sand and clay. Cooked dinner at L'Arbor seul, a lonely pine in an extensive plain. Encamped at night on a stream coming from the Blue Mountains in the north west. Distance to-day 30 miles.

20th. Track up the valley in which we encamped the preceding night, over gently undula ting hills; high broken mountains on either side, About 12 o'clock came to a very steep descent, a mile in length. The upper part of it was so precipitous that the animals with packs were obliged to make a zigzag track of a mile, to descend the half that distance. The lower part was less precipitous, but covered with loose volcanic rocks .-Among these the horses plunged and bruised themselves badly; but fortunately none were se riously injured. Some rich soil in the valleys; heavy groves of yellow pine, spruce and hemlock ; quaking asp on the streams and in the ravines .--From high swells over which ran the trail, we saw an extensive valley, deeply sunken among the lofty mountains in the north east. It appeared to be thickly coated with grass; some portions dry, others green. The meadow lark made its appearance to-day. Toward night we came again into the valley which we had entered at mid-day, and encamped under a majestic yellow pine. Freezing breezes swept down from the woody mountain around us, and made our fire, blazing high under the dark groaning boughs, xtremely agreeable. Traveled 25 miles.

twelvemonth, twelve or fifteen packs of beaver, and employs himself in the salmon season in curing large quantities of that fish or the supply swelling one above another in long and gentle

71

their them ithout three from who only yap. e key, e and grief; int of along. shorn The n men ed. I nourno had them riends. g rela. horses nsed--burial. cribed, miles nce in horse. , no he ne and ttered lark-I with lowed, poken. n other nduce. illy re-XOSSC BS rtainly er the / painloisais, gave introle and Cana-Com. ank of , who, of his nce in ou und ention est, of erfait. not, so people. santly

le the

ed and some as the ons at

ne he

: made

ome of

ascents, covered with noble forests of yellow pine, fir and hemlock. Among these were frequent glades of rich pasture land; grass green-and numerous brooks of pure water leaping from the cliffs, or murmuring among the shrubbery. The snow-ball, the wax plant, the yellow and black currant-a species of whortleberry-the service berry-choke cherry-the elder-the shrub maple -and all the beantiful flowers that gem a mountain landscape during its short summers, clothed the ground. At 12 o'elock we entered a deep ravine, at the bottom of which ran a brook of sweet clear water, and dined on its bank. A dish of rich cocoa, mush and sugar, and dried buffalo tongue, on the fresh grass by a cool rivulet on the wild mountains of Oregon ! Nature stretched her bare and mighty arms around us! The mountains hid the lower sky and walled out the lower world ! We looked upon the beautiful hights of the Blue Mountains and ate among its spring blossoms, its singing pines and holy battlements. 10,000 feet above the seas. In the afternoon we continued to ascend ; vast rolls lifted themselves over one another in a northerly direction higher and higher, till in the distance their tops mingled with the blue of the sky.

We followed this grassy ridge till near 4 o'clock, when we commenced descending. A mile over slowly declining hills and the descent became frightful. It appeared to stand 45° to the plane of the horizon. The horses when they turned at of the horizon. The horses when they turned at the angles of the zigzag trail, often found the greatest difficulty to keep on their feet. Two miles of such descent, of bracing with might and main, deposited us in a ravine of great depth, and hung far and near with cliffs and abrupt earthy borders, partially covered with pines. At the bottom a brook running in a northerly direction, struggled and roared among the fallen rocks. We nade our way with much difficulty down its banks a short distance, crossed it and proceeding in a northwesterly direction to another scream flowing castward, encamped among the pines .--These valleys were filled with cold winds which rushed through them in irregular gusts, chilling every thing they touched. But we set fire to large piles of dry pine logs in camp, spread our couches, and wayworn as men ever were, enseoneed ourselves in them for repose. Carbo did not retire; but went whistling about among the horses-untied his wallet of provisions and ate a second time-punched the fires and looked at the castern sky with evident interest. The vales below had been set on fire by Indians; and I more than half supposed that he expected to see some of his tribe at our quarters. But my supposition was untrue.

As soon as the moon peeped over the eastern hights he roused me to hear in broken French that our horses had nothing to cat in the place where they were; and that we being rested must climb the mountain to find food for them.-No proposition, and the facts brought to urges adoption, could have been more unfortunately reasonable and true-at that particular time. My first impulse was to order him to his couch ; but a hungry whinney from my roan pony browsing near me, awakened me fully to the propriety of the measure proposed. I therefore summoned my weary limbs und feet, bruised and ule red, to . His camp equipage was very comfortable-four

their best efforts, and at 12 o'clock of the night we were on march.

Awhile we led our animals through the tangled wood, and then along a steep gravelly side of the chasm, where the foothold slid at every step; then awhile among rolling stones so thickly strewn upon the ground, that the horses touched it only when their weight drove their fect down between them; and again awhile we seemed to hang on the cliffs, and pause between advancing and following the laws of gravitation to the bed of the torrent that battled its way in the eaverns far helow ; and then in the desperation of a last effort, climbed the bank to a place of safety. At length we arrived at a large indentation in the face of the mountain, up the encirching rim of which the trail for half a' mile was of comparatively casy ascent. At the end of this distance. another difficulty was superadded to all we had yet experienced. The steeps were covered to the depth of several feet with "cut rock"—dark shining cubes from one to three inches in diameter. with sharp corners and edges. It was well nigh impossible to force our horses on them. The most obedient one, however, was at length led and scourged upon them; and by repeating the same inflictions, the remainder were finally induced to follow. All walked except Smith. His horse was " a d-d brote, and was made to carry him or die." The poor animals would slip, and gather, and cripple; and when unable longer to endure the cutting stone under their teet, would suddenly drop on their knees; but the pain caused by that position would soon force them to rise again, and struggle up the ascent. An half hour of such traveling passed us over this stony surface to the smooth grassy swells, the surface of which was carthy and pleasant to the lacerated feet of our horses. The green grass grew thickly all around : the moon poured her bright beams through the frosty air on the shunbering hights ; in the deep pine-elad vales, burned dimly the Indian fires; from mountain to mountain sounded the deep hass of a thousand cascades.

We encamped in a grove of pines that crowned the mountain at 3 o'clock in the morning.

2d. We saddled early, and ascending for two hours a line of gentle grassy clevations, came to the beginning of the northwestern declivities of the Blue Mountains. The trail ran down the ravines of small brooks flowing northwest, and occasionally over high swells which stretched down the plain, that lies about the south western branches of the Wallawalla River, and halted to dine. In the afternoon we struck off' northwestterly over the rolling plain. The soil in the depressions was a light and loose compound of sand and clay, and sparsely covered with bunch grass. The swells were of gravel, and generally barren; trees on the brooks only, and these few, small, and of little value. About 3 o'clock we came into the camp of a middle-aged Skyuse Indian, who was on his onward march from the buffalo hust in the mountain vallies east and northeast of Fort Hall. He was a spare man of five feet eight inches, dressed in a green camlet frock coat, a black vest, striped cotton shirt, lesther pants, moccasins, and a white felt hat. They had two children, boys, neatly clad in deerskin.

or f pail mei SUC van buff bor oth five from sple the der and end 1 W Hide ten lea М١ inte wit wa a v tur out ow int go riv my coi wł gra wi gra ru 6.0 m the of en ea ne ha T as ha du m

۱h

th

ag

ha

w

ya

fe

dı

th

he

Pro o se n

fr

pails with covers, a leathern tent, and an assortment of fine buffalo robes. He had had a very successful hunt. Of the 17 horses in his caravan, six were loaded with the best flesh of the buffalo cow, eured in the best manner; two others bore his tent, utensils, clothing, robes, &c.; four others were ridden by himself and family; the five remaining were used to relieve those that, from time to time, might tire. These were splendid animals, as large as the best horses of the States, well knit, deep and wide at the shoulders, a broad loin, and very small lower limbs and feet; of extreme activity and capacity for endurance.

Learning that this Indian was going to Dr. Whitman's mission establishment, where a considerable number of his tribe had pitched their tents for the approaching winter, I determined to leave the eavaleade and accompany him there. My guide Carbo, therefore, having explained my intentions to my new acquaintance, departed with the remainder of his charge for Fort Wallawalla. Crickie, (in English "poor crane,") was a very kind man. Immediately after the departure of Carbo and company, he turned my wornout animals loose, and loaded my packs upon his own, gave me a splendid saddle-horse to ride, and intimated by significant gestures that we would go a short distance that afternoon, in order to arrive at the mission early the next day. I gave my assent, and we were soon on the way. Our course was northeasterly over sharp swells, among which ran many clear and beautiful brooks; soil gravel, loam, sand, and clay, and well covered with dry bunch grass, incapable of producing the grains without irrigation. The swells and streams run northwesterly from the Blue Mountains. Our course was diagonally across them. Having made about 10 miles at sunset, we encamped for the night. I noticed, during the drive, a degree of forbearance towards the animals whenever they erred, and of affection and benevolence towards each other, in this family of savages which I had never before observed in that race. When we halted for the night the two boys were behind. They had been frolicking with their horses, and as the darkness came on, lost the trail. It was a half-hour before they made their appearance, and during this time, the worthy parents exhibited the most affectionate solicitude for them. Une of them was but three years old, and was lashed to the horse he rode ; the other only seven years of age. Young pilots in the milderness at night ! But the elder, true to the magacity of his race, had taken his course, and struck the brook on which we had encamped, without three hundred yards of us. The pride of the parents at this feat, and their ardent attachment to the r children, were perceptible in the pleasure with which they received them at their evening fire, and heard the relation of their childish adventure.

The weather was so pleasant that no tent was pitched. The willows were bent, and buffalo robes spread over them. Underneath were laid other robes, on which my Indian host seated himself with his wife and children on one side, and myself on the other. A fire burned brightly in front. Water was brought, and the evening ab-

or five camp-kettles with tin covers, a number of a dish of meat to her husband, and one to myself. There was a pause. The woman scated herself between her children. The Indian then bowed his head and prayed to God ! A wandering savage in Oregon calling upon Jehovah in the name of Jesus Christ ! After the prayer, he gave meat to his children, and passed the dish to his wife.

While eating, the frequent repetition of the words Jehovah and Jesus Christ, in the most reverential manner, led me to suppose they were conversing on religious topics; and thus they passed an hour. Meanwhile, the exceeding wea-riness of a long day's travel admonished me to seek rest.

I had slumbered, I know not how long, when a strain of music awoke mc. I was about rising to ascertain whether the sweet notes of Tallis's Chant came to these solitudes from earth or sky, when a full recollection of my situation, and of the religious habits of my host, easily selved the rising inquiry, and induced me to observe instead of disturbing. The Indian family was our aged in its evening devotions. They were saying a hymn in the Nez Perces language. It, ving finished it, they all knelt and bowed their faces upon the buffalo robes, and Crickie prayed long and fervently. Afterwards they sang another hymn and retired. This was the first breathing of religious feelings that I had seen since leaving the States. A pleasant evidence that the Oregon wilderness was beginning to bear the rose of Sharon on its thousand hills, and that on the barren soil of the Skyuse heart was beginning to bud and blossom and ripen the golden fruits of faith in Jehovah, and hope in an after state.

23d. We were on our way before the sun rose. The dawn on an Oregon sky, the rich plue entbankment of mountains over which the great day. star raised his glowing rim, the blandness of the air, the welv ambling of the caravan toward the neighboring abode of my countryman, imparted to my mind and body a most agreeable exhilaration. Cnekie and his wife and children also, appeared to enjoy the atmosphere and scenery of thep-native valley; and we went on together mer. rily over the swelling plains and murmuring streams till about eight o'clock, when Crickio spurred his horse in advance of the cavalcade, and motioned me to follow him.

We rode very rapidly for about three hours over a country gently undulating, well set with bunch grass, and intersected with small streams flowing northwest The dust had risen in dark clouds during our ride, and rendered it necessary to bathe before presenting ourselves at the mission. We therefore halted on the bank of a little brook overhung with willows, and proceeded to make our toilet. Crickie's paraphernalia was ample for the purpose, and showed that among his other excellencies, cleanliness held a prominent place. A small mirror, pocket-comb, soap and a towel, were immediately produced ; and the dust was taken from his person and wardrobe with a nicety that would have satisfied an exquisite on payements.

A ride of five miles afterward brought us in sight of the groves around the mission. The plains far and near were dry and brown. Every form of vegetation was dead save the forest trees, lutions having been performed, the wife presented, whose roots drank deeply of the waters of the

of the step; hickly arched down ned to incing he bed e cav. n of a safety. in the rim of mpara. stance. ve had to the irk shi. umeter. Il nigh ie most ed and e same leed to horse ry him rather. endure ddenty y that in, and of such e to the e'i was of our round : igh the ie deep i fires :

e deep owned or two

une to ties of the raind oe. down estern lted to hwesthe deof sand grase. arren : small. came ndian. buffalo theast c feet froek esther They erskin. -four

stream. We crossed the river, passed the Indian encampment hard by, and were at the gate of the mission fields in presence of Dr. Whitman. He was speaking Skyuse at the top of his voice to some lazy Indians who were driving their eattle from his garden; and giving orders to others to yoke their oxen, get the axes, and go into the forest for the lower sleepers of the new mission house. Mr. Hall, printer at the Sandwich Islands, soon appeared in working dress, with an axe on his shoulder; next came Mr. Monger, pulling the pine shavings from his foreplane. All seemed desirons to ask me how long a balloon line had been running between the States and the Pacific by which single individuals crossed the continent .-The oxen, however, were yoked, and axes glistening in the sun, and there was no time to spend, if they would return from their labor before nightfall. So that the whence and wherefore of my sudden appearance among them, were left for an after explanation. The doctor introduced me to his excellent lady, and departed to his labor.

The afternoon was spent in listless rest from the toils of my journey. At sunset, however, 1 strolled out and look a bird's-eve view of the plantation and plain of the Wallawalla. The old mission-house stands on the northeast bank of the over, about four rods from the water-side, at the northeast corner of an enclosure containing about 250 acres; 200 of which are under good cultivation. The soil is a thin stratum of clay. mixed with sand and a small proportion of vege table mould, resting on a base of coarse gravel.-Through this gravel, water from the Wallawalla filtrates, and by capillary attraction is raised to the roots of vegetation in the incumbent earth --The products are wheat, Indian corn, onions, turnips, ruta baga, water, musk and nutmeg melons, squashes, asparagus, tomatoes, encumbers, peas, & c. in the garden-all of good quality, and abundant crops.

The Wallawalla is a pretty stream. Its channel is paved with gravel and sand, and about three rods in width ; water two feet deep running five or six miles the hour, and is limpid and cool through the year. A hundred yards below the house, it makes a beautiful bend to the southwest for a short distance, and then resumes its general direction of northwest by north, along the border of the plantation. On the opposite bank is a line of timber and underwood, interlaced with flowering brambles. Other small groves occur above and below along the banks. The plain about the waters of this river is about 30 miles square. A great part of this surface is more or less covered with bunch grass. The branches of the river are distributed over it in such manner that most of it can be grazed. But from what came under my own observation, and the information received from respectable American citizens, who had examined it more minutely than I had time to do, 1 suppose there to be scarcely 2,000 acres of this vast extent of surface, which can ever be made available for the purposes of cultivation .-The absence of rains and dews in the season of crops, and the impossibility of irrigating much of t on account of the hight of the general surface above the streams, will afford sufficient reasons for entertaining this opinion.

ber-one chn and a number of quaking-asp sticks ; and appeared gratified that he had been able to find the requisite number of sufficient size to support his floor. Tea came on, and passed away in carnest conversation about native land and friends left there-of the pleasure they derived from their present occupation-and the trials that befel them while commencing the mission and afterward .-Among the latter, was mentioned the drowning of their child in the Wallawalla the year beforea little girl two years old. She fell into the river at the place where they took water for family use. The mother was in the house, the father a short distance away on the premises. The alarm was conveyed to them almost instantly, and they and others rushed to the stream, and sought for a vir child with frantic cagerness. But the strong heavy current had carried it down and lodged it in a clump of bushes under the bank on which they stood. They passed the spot where it lay, but found it too late. Thus these devoted people were hereft, in the most afflicting manner, of their only child-left alone in the wilderness.

The morning of the 24th opened in the loveliest lines of the sty. Still none of the beauty of the harvest field-none of the fragrance of the ripened fruits of autumn were there. The wild horses were frolieking on the plains; but the plains smoked with dust and dearth. The green woods and the streams sent up their harmonies with the breeze; but it was like a dirge over the remains of the departed glories of the year. And yet when the smoking vegetables, the hissing steak, bread white as snow, and the newly-churned golden butter graced the breakfast table, and the happy countenances of countrymen and countrywomen shone around, I could with difficulty lelieve myself in a country so far distant from, and so unlike my native land, in all its features. But during breakfast, this pleasant illusion was dispelled by one of the causes which induced it .--Our steak was of horse-flesh ! On such meat this poor family subsist most of the time. They do not complain. It enables them to exist to do the Indian good; and thus satisfies them. But can it satisfy those who give money for the support of missionaries, that the allowance made by their agents for the support of those who abandon parents and freedom and home, and surrender not only themselves to the mercy of the savages, but their offspring also, should be so meagre, as to compel them to eat horse-flesh? This accessity existed in 1839 at the mission on the Wallawalla, and I doubt not exists in 1843.

The breakfast being over, the doctor invited me to a stroll over his premises. The garden was first examined; its location, on the curving bank of the Wallawalla; the apple trees, growing thriftily on its western border; the heautiful tomato and other vegetables, burdening the grounds. Next to the fields. The doctor's views of the soil, and its mode of receiving moisture from the river, were such as I have previously expressed. "For," said he "in those places where you perceive the stratum of gravel to be raised so as to interrupt the capillary attraction of the superincumbent earth, the crop failed." Then to the new house. The adobie walls had been erected tertaining this opinion. The doctor returned near night with his tim-a half stories high. The interior area consisted

and maki very Dr. ' the 1 the ' Ame hogs on th spher diam of th perm wate was that opera coffe docte hims feed heat me made But day, very great perh bility fund busir inter orch open wild dutio stati h the 1 fifty seve the bell. on ra wrot tenc blae first lette lang and thor oper and time And nvie new that ted Per

of tw

an ac

one e

tion

apart

anoth with

of two parlors of the ordinary size, separated by an adobic portion. The outer door opened into one of them; and from this a door in the partition led to the other. Above were to be sleeping apartments. To the main building was attached another of equal hight designed for a kitchen, with chambers above for servants. Mr. Monger and a Sandwich Islander were laying the floors, making the doors, &c. The lumber used was a very superior quality of yellow pine plank, which Dr. Whitman had cut with a whip saw among the Blue Mountains, 15 miles distant. Next to the " cara! " A fine yoke of oxen, two cows, an American - ull, and the beginning of a stock of hogs were thereabout. And last to the grist-mill on the other side of the river. It consisted of a spherical wrought iron burr four or five inches in diameter, surrounded by a commerburred surface of the same material. The spherical burr was permanently attached to the shaft of a horizontal water-wheel. The surrounding burred surface was firmly fastened to umbers, in such a position that when the water-wheel was put in motion, the operation of the mill was similar to that of a coffice-mill. It was a crazy thing, but for it the doctor was grateful. It would, with the help of himself and an Indian, grind enough in a day to feed his family a week, and that was better than to beat it with a pestle and mortar. It appeared to me quite remarkable that the doctor could have made so many improvements since the year 1834. But the industry which crowded every hour of the day, his untiring energy of character, and the very efficient aid of his wife in relieving him in a great degree from the labors of the school, are, perhaps, circumstances which will render possibility probable, that in five years one man without funds for such purposes, without other aid in that business than that of a fellow missionary at short intervals, should fence, plough, build, plant an orchard, and do all the other laborious acts of opening a plantation on the face of that distant wilderness; learn an Indian language, and do the duties, meanwhile, of a physician to the associate stations on the Clear Water and Spokan.

In the afternoon, Dr. W. and his lady assembled the Indians for instruction in reading. Forty or fifty children between the ages of 7 and 18, and several older people gather on the shady side of the new mission-house at the ringing of a handbell, and scated themselves in an orderly manner on ranges of wooden benches. The doctor then wrote monosyllables, words, and instructive sentences in the Nez Perces language, on a large blackboard suspended on the wall, and proceeded first to teach the nature and power of the letters in representing the simple sounds of the language, and then the construction of words and their uses in forming sentences expressive of thought. The sentences written during these operations were at last read, syllable by syllable, and word after word, and explained until the sentiments contained in them were comprehended. And it was delightful to notice the undisguised avidity with which these people would devour a new idea.

It seemed to produce a thrill of delight that portion of their trade is nearly destroyed. In that kindled up the countenance and anima, the winter season, a band of them usually destended the whole frame. A hymn in the Nez endots to the Dalles, barters with the Chinoks for Perces language, learned by rote from their teach station, and holds councils over that mean and

ers, was then sung, and the exercises closed with prayer by Dr. W. in the same tongue.

25th. I was awakened at early dawn by the merry sounds of clapping boards, the hammer, the uxe and the plane; the sweet melodies of the parent of virtue, at this cradle of civilization. When I rose every thing was in motion. Dr. W.'s little herd was lowing in the river; the wild horses were neighing at the morning breeze; the birds were caroling in the groves. I said every thing was alive. Nay, not so. The Skyuse village was in the deepest slumber, save a few solitary individuals who were stalking with slow and stately tread up a neighboring bute, to deserv the retreat of their animals. Their conical skin lodges dotted the valley above the mission, and imparted to the morning landscape a peculiar wildness. As the sun rose, the inmates began to emerge from them. It was a chilly hour; and their buffalo robes were drawn over their shoulders, with the hair side next the body. The snow white flesh side was fringed with the dark fur that crept in sight around the edges, and their own long black glistening tresses fell over it far down the back The children were out in all the buoyancy of young life, shouting to the prancing steed, or betting gravel stones that the arrows upon their little bows would be the first to clip the sturdy thistle head upon which they were waging mimic war. The women were busy at their fires, weaving mats from the flag; or sewing moccasins, leggings or hunting shirts. Crickie was giving meat to his friends, who the past winter had fed him and taken care of him while lying sick.

This is the imperial tribe of Oregon. They formerly elaimed a prescriptive right to exercise jurisdiction over the country down the Columbia to its mouth; and up the North and South Forks to their sources. In the reign of the late high Chief, the brother of him who now holds that station, this claim was acceded to by all the tribes within those districts. But that talentedand brave man left at his death but one son, who, after reeeiving a thorough education at the Selkirk set-tlement, on Red River of Lake Winnepeg, also died-and with him the imperial dignity of the The person in charge at Fort Skyuse tribe. Wallawalla, indeed dressed the present incumbent in better style than his fellows; proclaimed him high chief, and by treating him with the formality usually tendered to his deceased brother, has obtained for him the name, but not the respect and influence belonging to the office. He is a man of considerable mental power, but has none of the fire and energy attributed to his pre-decessor. The Wallawallas and Upper Chenooks are the only tribes that continue to recognize the Skyuse supremacy.

The Skyuse are also a tribe of merchants. Before the establishment of Forts Hall and Boisais, they were in the habit of rendezvousing at " La Grande Rounde," an extensive valley in the Blue Mountains, with the Shoshonies and other Indiaus from the valley of the Saptin, and exchanging with them their horses for furs, buffalo robes, skin tents, &c. Bur since the building of these posts, hat portion of their trade is nearly destroyed. In the winter season, a band of them usually descends to the Dalles, barters with the Chinooks for sahnon, and holds councils over that mean and

ble to supay in riends their then erd.vning ore river y use. short 11238 and Al air trous red if which t lay,

rople

their

......

icks:

reliest of the pened OFSCS lains voods h the nains d yet steak. urned d the intryty be-, and But s disit .--meat They to do But suple by indon er not s, but as to

vited arden rving wing ul to. unds. f the n the essed. per-13 10 erin-> the ected e and isted

essity

valla,

miserable hand to ascertain their misdemeanors, and punish them therefor by whipping. The Wallawallas, however, are their most numerous and profitable customers. They may well be termed the fishermen of the Skyuse camp. They live on both banks. of the Columbia, from the Blue Moantains to the Dalles, and empley themselves principally in taking salmon. For the se, their betters, who consider fishing a mental busi. ass, give them horses. They own large numbers of these animals. A Skyuse is thought to be poor who has but 15 or 20 of them. They generally have many more. One fat, hearty old fellow, owns something over 2,000; all wild except so many as he needs for use

To these reports of the Indians, Doctor Whitman gave little credence; so at variance were some of the facts related, with what he presumed the Hudson's Bay Company would permit to be done by any one in their employment, or under their patronage—the abuse of American citizens, and the ungentlemanly interference with their characters and calling.

On the morning of the 27th, the arrival of Mr. Ermetinger, the senior clerk at Fort Hall from Fort Wallawalla, ercated quite a sensation. His uniform kindness to the missionari has endcared him to them. My companion, Bk r, accompanied him. The poor old man had becom lonely and discouraged, and as I had encouraged him to expect any assistance from me which his circumstances might demand, it afforded me the greatest pleasure to make his merits known to the missionaries, who needed an artisan to construct a mill at the station on the Clear Water. Dr. Whitman contracted with him for his services, and Blair was happy. I sincerely hope he may forever be so.

I attended the Indian school to-day. Mrs. Whitman is an indefatigable instructress. The children read in monosyllables from a primer lately published at the Clear Water station. After reading, they repeated a number of hymnis in the Nez Perces, composed by Mr. Smith, of the Spokan station. These were afterward sung. They learn music readily. At nightfall I visited the Indian lodges in company with Dr. Whitman. In one of them we saw a young woman who imagined that the spirit of a Medicin man, or conjuror, had entered into her system, and was wasting her life. She was resorting to the native remet, for such evils—singing wild incantations and weeping loudly. This tribe, like all others west of the mountains, believe in witeheraft under various forms-practice sleight-of-hand, tire-cating, S.e. They insert rough sticks into their throats, and draw them up and down till the blood flows' freely, to make them long-winded on march. They flatten the head, and perforate the septum or partition of the nose. In this orifice they wear various ornaments. The more common one that I noticed was a wolf's tooth.

The Skyusc have two distinct languages: the one used in ordinary intercourse, the other on extraordinary occasions; as in war-councils, &c. Both are said to be copious and expressive. They also speak the Nez Perces and Wallawalla.

On the 28th, Mr. Ermetinger started for Fort Hall, and Blair for the Ulear Water. Early in the day the Indians brought in large numbers of their of brightness, mellow, beautiful brightness; the

horses to try their speed. These are a fine race of animals; as large and of better form and more activity than most of the horses in the States. There is every variety of color among them, from the shining coal-black to the milk-white. Some of them are pied very singularly; as a roan body with bay ears, and white mane and tail. Some are spotted with white on a roan, or bay, or sorrel ground, with tail and ears tipped with black. They are better trained to the saddle than those of civilized countries. When an Indian wishes un increase of his serving animals, he mounts a fleet horse, and, lassoo in hand, rushes into his band of wild animals, throws it upon the neck of a chosen one, and chokes him down; and while in a state of insensibility, ties the hind and fore fect firmly together. When consciousness returns, the animal struggles, vio. lently and in vain, to get locse. His fear is then attacked by throwing bear-skins, wolf-skins and blankets at his head, till he becomes quiet. He is then loosened from the cord, and rears and plunges furiously at the end of a long rope, and receives another introduction to bear-skins, &c. After this, he is approached and handled; or, if still too timid, he is again heset with blankets and bear-skins as before, until he is docile. Then come the saddling and riding. During this train. ing they uniformly treat him tenderly when near, and rudely when he pulls at the end of the halter. And thus they make of their wild steeds the most fearless and pleasant riding-animals 1 ever mounted.

The course pursued by Mr. Whitman, and other Presbyterian Missionaries, to improve the Indians, is to teach them the Nez Perces language, according to fixed grammatical rules, for the purpose of opening to them the Arts and Religion of eivilized Nations through the medium of books. They also teach them practical Agriculture and the useful Arts, for the purpose of eivilizing their physical condition. By these means, they hope to make them a better and happier people. Perhaps it would be an easier way to the same result, if they would teach them the English language, and thus open to them at once the treasures which centuries of toil by a superior race have dug from the mines of Intelligence and Truth.

⁷ This was the evening before the Sabbath, and Dr. Whitman, as his custom was, invited one of the most intelligent Indians to his Study, translated to him the text of Scripture from which he intended to teach the trike on the morrow, explained to him its doctrines, and required of him to explain in turn. This was repeated again and again, until the Indian obtained a clear understanding of its doctrines.

The 29th was the Sabbath, and I had an opportonity of noticing its observance by the Skyuse. I rose before the cun. The stars were waxing dim on the morning sky—the most charming dawn I ever witnessed. Every possible circumstance of sublimity conspired to make it so. There was the pure atmosphere; not a wisp of cloud on all its transparent depths. The light poured over the Blue Mountains like a cataract of gold; first on the upper sky, and deepening its course through the lower air, it gilded the plain with a flood of brightness, mellow, beautiful brightness; the chan less rustle drun sound and of th

 \mathbf{A} in th the 1 the p and The the 1 Whit dian nigh proce grapl the's benc was. desir prope CCSS, Sche lar 1 cond ship, conv hear solve the i was ligio the i \mathbf{O} Dall with iny

Partin -3 Da ing zer Epitades - Tu R and t-il З o'cle face not gras End wal C lv r Ťhi arm that Fre fast bree ehil

charms of morning light, on the brown, bound-less solitudes of Oregon. The breeze scarcely less solitudes of Oregon. rustled the leaves of the dving flowers: the drumming of the woodpecker on the distant tree, sounded a painful discord; so grand, so awful, and yet so sweet, were the unuttered symphonics of the sublime quict of the wilderness.

race of

more

States.

i, from

Some

1 body

Some

ay, or

with

saddle

an In-

nimals.

hand.

rows it

es him

ty, ties When

es, vio.

is then

ns and

t. He

irs and

pe, and

ns, &c.

; or, if

lankets

Then

s train-

n near,

halter.

eds the

I ever

in, and

ove the

es lan-

iles, for

and Re-

nedium

al Agri-

pose of

y these

ter and

n ensier

ch them

hem at

il by a Intelli-

ith, and one of

7. trans.

hich he

ow, ex.

of him

ain and

under-

a oppor-

yuse. I

ing dim

dawn I

ance of

re was

d on all

over the

first on

through

a flood

is; the

At 10 o'clock the Skyuse assembled for worship in the open air. The exercises were according to the Presbyterian form; the invocation, the hymn, the prayer, the hymn, the sermon, a prayer, a hymn, and the blessing ; all in the Nez Perces tongue. The principal peculiarity about the services was the mode of delivering the discourse. When Dr. Whitman arose and announced the text, the Indian who had been instructed on the previous night, rose and repeated it; and as the address proceeded, repeated it also by sentence or para-graph till it was finished. This is the custom of the Skyuse in all their public speaking. And the benefit resulting from it in this case, apparently was, the giving the doctrines which the Doctor desired to inculeate, a clearer expression in the proper idiom of the language. During the rccess, the children were assembled in Sabbath School. In the afternoon, the service was similar to that of the morning. Every thing was conducted with much solemnity. After worship, the Indians gathered in their lodges, and conversed together concerning what they had heard. If doubt arose as to any point, it was solved by the instructed Indian. Thus passed solved by the instructed Indian. Thus passed the Sabbath among the Skyuse. The day itself was one of sublimity; that day on which the re-ligious affections of the race go up to their source, the incomprehensible origin of the world.

On the 29th I hired Crickie to take me to the Dalles; and, Mrs. Whitman having filled my sacks with bread, com-meal and other edibles, I lashed my packs once more for the lower Columbia.

CHAPTER VIII.

tatity

30th. Left the kind people of the mission, at 10 o'clock, for Fort Wallawalla. Traveled 15 miles; face of the country dry, barren, swelling plains; not an acre capable of cultivation; some bunch grass, and a generous supply of wild wormwood. Encamped on the northern branch of the Wallawalla River.

October I. At 10 o'clock, to-day, I was kind-ly received by Mr. Pambrun at Fort Wallawalla. This gentieman is a half-pay officer in the British army. His rank in the Hudson Bay Company is that of "clerk in charge" of this post. He is of French extraction, a native of Canada. I breakfasted with him and his family. His wife, a halfbreed of the country, has a number of beautiful children. The breakfast being over, Mr. Pam-

brun invited me to view the premises. The fort is a plank stockade, with a number of buildings within, appropriated to the several uses of a store, blacksmith-shop, dwellings, &c. It has a bastion in the northeast corner, mounted with eannon. The country around about has sometimes been represented as fruitful and beautiful. I am obliged to deny so foul an imputation upon the fair fame of dame Nature. It is an ugly desert ; designed to be such ; made such, and is such .--About seven miles up the Wallawalla River are two or three acres of ground feneed with brush, capable of bearing an inferior species of Yankee pumpkin; and another spot, somewhere, of the fourth of an aere, capable of producing any thing that grows in the richest kind of unmoistened sand. But aside from these distinguished exceptions, the vicinity of Fort Wallawalla is a desert. There is, indeed, some beauty and sublimity in sight, but no fertility. The wild Columbia sweeps along under its northern wall. In the east, roll up to heaven dark lofty ridges of mountains; in the northwest, are the ruins of extinct and terrible volcanic action; in the west, a half mile, is the entrance of the river into the vast chasm of its lower course, abutted on either side by splendidly castellated rocks-a magnificent gateway for its floods.

But this is all. Desert describes it as well as it does the wastes of Arabia. I tarried only two hours with the hospitable Mr. Pambrun. But as if determined that I should remember that I would have been a welcome guest a much longer time, he put some tea and sugar and bread into my packs, and kindly expressed regrets that our mu-tual admiration of Napoleon should be thus crowded into the chit-chat of hours instead of weeks. A fine companionable fellow ; I hope he will command Fort Wallawalla as long as Britons occupy it, and live a hundred years afterward.

Traveled down the south bank of the Columbia along the water-side; the river half a mile in width, with a deep strong current ; water very clear. A short distance from its brink, on both sides, rose the cinbankments of the chasm it has worn for itself, in the lapse of ages-a noble gorge, worthy of its mighty waters. The northern one might properly be termed a mountain running continuously along the water's edge, 700 or 800 feet in hight, black, shining, and shrubless. The southern one consisted of earthy bluffs, alternating with chil's from 100 to 400 feet above the stream, turreted with basaltic shafts, some tweny others 100 feet above the subjacent hills .--Passed a few horses traveling industriously from one wise of dry hunch grass to another. Every one wisp of dry bunch grass to another. thing unnatural, dry, brown, and desolate .-Climbed the hights near sunset, and had an extens ve view of the country south of the river. It was a treeless, brown expanse of dearth, vast rolling swells of sand and clay too dry to bearwormwood. No mountains seen in that direction. On the north they rose precipitously from the river, and hid from view the country beyond. The Wallawalla Indians brought us drift-wood and fresh salmon, for which they desired "shmoke," tobacco.

2. Continued to descend the river. Early in the day, basalt disappeared from the bluffs ; and the country north and south opened to view five or

s'x miles from the stream. It was partially covcred with dry bunch grass; groups of Indian horses occasionally appeared. But I was im-pressed with the beliet that the journeyings from one quid of grass to another, and from these to water, were sufficient to enfectle the constitution of the best horse in Christendom. The wild worniwood, of "blessed memory," greeted my eyes and nose, wherever its scrags could find sand to nonrish them.

During the day I was gratified with the sight of five or six trees, and these a large species of willow, themselves small and bowed with age; stones and rocks more or less fused. A strong westerly wind buffeted me ; and much of the time filled the air with drifting sand. We en-camped at the water side about three o'clock. I had thus a fine opportunity of ascending the hights to view the southern plain. The slopes were well covered with grass, and scened easy of ascent; but on trial proved extremely laborions. I however climbed slowly and patiently the long sweeps, for two hours, and gained nothing. Nay, I could see the noble river, like a long line of liquid fire blazing with the light of the western sun; and the rush wigwams of the Wallawallas, dotting the sands of the opposite shore; and the barren bluffs and rocks beyond them piled away into space. But to the south my vision was hemmed in by the constantly rising swells. No extensive view could be obtained from any of the hights. The sun was fast sinking, and the hills rose as I advanced. I was so weary that I could go little further. But taking a careful view of the peaks which would guide me back to my camp, I determined to travel on till it should become too dark to see what might open before me. I climbed slowly and tediously the seemingly endless swells, lifting themselves over and beyond each other in beautiful, but to my wearied limbs and longing eyes in most vexations continuity, till the sun dipped his lower rim beneath the horizon. A volcano burst the hills, thought I; and on I trudged with the little strength that a large quantity of vexation gave me. Fires blister your beautiful brows, I half ottered, as I dragged inyself up the erowning eminence, and saw the platean declining in irregular undulations far into the southwest-a sterile waste, clothed in the glories of the last rays of a splendid sunset. crests of the distant swells were fringed with bunch grass; not a shrub or a tree on all the field of vision; and evidently no water nearer than the Columbia. Those cattle which are, in the opinion of certain travelers, to depasture these plains in future time, must be of sound wind and limb to gather food and water the same day. 1 found myself so wearied on attaining this goal of my wishes, that, notwithstanding the lateness of the hour, I was literally compelled to seek some rest before attempting to descend. I therefore seated myself, and in the luxury of repose perimitted darkness to commence creeping over the landscape, before I could rouse myself to the effort of moving. And when I did start, my style of locomotion was extremely varied, and withal sometimes not the most pleasant to every portion of the mortal coil. My feet were presumfrequently twice or thrice the length of that measure in

suppose that this circumstance diminished my speed. No, I continued to slide down the hills, using as vehicles the small sharp stones beneath me, until an opportunity offered to put my nether extremities under me again. Once I had nearly plunged headlong from a precipice some 50 fect high, and saved myself by catching a wormwood bush standing within three feet of the brink. Finally, without any serious mishap, I arrived in camp, so completely exhausted, that, without tasting food, I threw myself on my couch for the night.

3d. The earthy bluffs continued to bind the chasm of the river till mid day, when buttresses of basalt took their place. A little bunch grass grew among the wild wormwood. Tarkeys, grouse, and a species of large hare frequently appeared ; many ducks in the stream. For three hours before sunset the trail was rugged and precipitous, often overhanging the river, and so nar row that a mis-step of four inches would have plunged horse and rider hundreds of feet into the boiling flood. But as Skyuse horses never make such disagreeable mistakes, we rode the steeps in safety. Encamped in a small grove of willows The river along the day's march was benimed in by lofty and rucged mountains. The rocks by lofty and rugged mountains. The rocks showed indubitable evidences of a volcanic origin. As the sun went down, the Wallawalla village on the opposite shore sang a hymn in their own language, to a tune which I have often heard sung in Catholic churches, before the image of the Virgin. The country in the south, as seen from the hights, was broken and barren ; view limited in all directions, by the unevenness of the sprface.

4th. Awakened this morning by the fall of an hundred tons of rock from the face of the mountain near us. The earth trembled as if the slumbering volcanoes were wrestling in its bowels. We were brought to our feet, and opened and rubbed our eyes with every mark of despatch. My "poor crane" and his hopeful son condescended to appear shocked; an event in an Indian's life that occurs as seldom as his birth. I had stationed myself near the fallen rocks as the sun's first rays awoke the morning hymn of the Indian village. It was a sweet wild tune that they sung to God among the dark mountains of the Columbia. And sweeter, perhaps, in such a place, where every motion of the heart is a monition that one is alone, and every thought brings with it the remembrance that the social affections are separated from the objects of their fondness, and where every moral sensibility is chilled by a sense of desolation and danger, calling into exereise the resisting and exterminating propensities, and where the holy memories of home find no response but in some loved star in the unchanging heavens. In such a place how far sweeter than anything beside is the evidence of the religious principle-the first teaching of a mother's love, rising over the wastes of nature from the altar of a pure heart-the incense of love going up to the heavenly presence. At 8 o'clock we were on route; at 9 o'clock approached the bend in the river, where it changes from a southwest to a northwest course. At this place the eliffs which ly twice or thrice the length of their measure in overhang the southern bank presented a fine col-advance of my body. But the reader must not lection of basaltic columns. Along the margin of the r over then on w ing. feet more hom serie dow form from Isaat colu ธมาท the l ron trae way the. cam whie E_{m} in b mai ('oh elin 5 gnie as I heig tion tow perf viev whi On ill-h reas Dal for the to h But tery and can kie givi boy with hora way hoù all I in t 1 le ont his way for ride tun deri only cou sout inde ing

hori

in the Rocky Mountains, the Oregon Territory, Sc.

hed my wen the ones beput my ce I had ice some tching a it of the ishap, I cd, that, ay couch

and the uttresses ch grass Furkeys, equently for three and pred so nar ald have into the er make steeps in willows nmed in e rocks e origin. village heir own n heard mage of as seen n; view ss of the

H of an s mounhe slum- bowels. ned and lespatch. condes. an Inbirth. 1 s as the 1 of the me that tains of such a a monit brings ffections ondness, led by a ito exerensities, id no rehanging ter than religious r's love, e altar of ip to the were on in the vest to a is which fine col. argin of

the river lay hillocks of scorige, piled together in every imaginable form of confusion. Among them grew considerable quantities of bunch grass, on which a band of Wallawalla horses were feed. ing. Sand-hills on the opposite shore rose 1000 fect in the air. Basalt occurred at intervals, in a more or less perfect state of formation, till the hour of noon, when the trail led to the base of a reries of columns extending three-fourths of a mile down the bank. These were more perfectly formed than any previously seen. They swelled from a large curve of the mountain side, like the bastions of ancient eastles; and one series of lofty columns towered above another, till the last was surmounted by a crowning tower, a little above the level of the plain beyond. And their pentagonal form, longitudinal sections, dark shining fracture, and immense masses strown along my way, betokened me if not in the very presence of the Giant's Causeway, yet on a spot where the same mighty energies had exerted themselves which builded that rare, beautiful wonder of the Emerald Isle. The river very tortuous, and shut in by high dykes of basalt and sand hills the remainder of the day ; saw three small rapids in the Columbia; encamped at sunset; too weary to climb the hights.

5th. Arose at break of day, and ordering my guide to make arrangements for starting as soon as I should return, I ascended the neighboring heights. Grassy undulating plains in all directions south of the river. Far in the northeast towered the frozen peak of Mount Washington, a perfect pyramid, clothed with eternal snows. The view in the north was henuned in by mountains which rose higher than the place of observation. On descending, my guide Crikic complained of ill-health; and assigned that circumstance as a reason why he should not proceed with me to the Dalles. I was much vexed with him at the time, for this unseasonable desertion, and believed that the real inducement to his course was the danger to be apprehended from the Indians at the Shutes, But I was sorry to learn from Dr. Whitman afterwards that the poor fellow was actually sick, and that he suffered much at the sand bank encampment, where I left him. After paying Crikie for his faithful services thus far along, and giving him four days' provision for himself and boy, a Wallawalla Indian who had encamped with us the previous night, took charge of Crikic's horses, bearing myself and packs, and led the way down the river. The "poor crane" was an honest, honorable man; and I can never think of all his kind acts to me, from the time 1 met him in the plains beyond the Wallawalla mission, till I left him sick on the bank of the Columbia, without wishing an opportunity to testify my sense of bis moral worth and goodness of heart in some way which shall yield him a substantial reward for all he suffered in my service. Two hours' ride brought to my cars the music of the "tum tum orter;" the Indian-English for the "thundering waters" of the Shutes. These are the only perpendicular falls of the Columbia, in its course from the junction of its great northern and southern branches, to the ocean. And they do indeed thunder. A stratum of black rock forming the bed of the river above, hy preserving its

natural surface of the stream, and forms an abrupt precipiec, hanging 60 feet in hight over the bed below. The river, when I passed was unfortunately at its lowest stage-still the Shutes were terribly grand. The main body of the water swept around near its southern bank, and being there compressed into a narrow rough channel, chafed its angry way to the brink, where, bending a massive curve, as if hesitating to risk the leap, it plunged into a narrow cavern 60 feet deep, with a force and volume which made the earth tremble. The noise was prodigious, deafening, and echoed in awful tunult among the barren mountains. Further towards the other shore, smaller jets were rushing from the imprisoned rocks which clustered near the brow of the chiff, into other eaverns; and close under the north bank, and farther down the stream, thundered another, nearly equal in grandeur to the one first described.

On the portions of the rocky stratum left by the chafing waters, in wearing out numerous channels below the present situation of the Shutes, were the flag huts of 100 Wallawalla fishermen. They were taking salmon with scoop nets and bone pointed spears. These people were filthy and naked. Some sat by fires swallowing roasted salmon ; others greasing themselves with the oil of that fish; others were dressing and drying them; others stood down on the projections in the chasms, sweeping their nets in the foaming waters; others, mothers, were devouring the vermin from the heads of their children ; untaught, unelevated, least intelligent, least improvable human nature! It was not deemed safe to remain long among these savages, who had begun to examine my packs with more interest than strictly honest intentions towards them seemed to require, and I took to the trail again on a fast trot. Some of them endeavored to follow on foot, demanding a tribute of "smoke" for the privilege of passing But having none at hand 1 their dominions. pushed on, without regarding their suit, over sand hills, beds of volcanic stones, and hanging de clivitics, till rounding a basaltic buttress, I came in view of the little plain on the seuth western shore of the Dalles "The "Dalles," a French term for "flat stones," is applied to a portion of the river here, where, by a process similar to that going on at Niagara, the waters have cut channels through an immense stratum of black rock, over which they used to fall as at the Shutes,-At low stages these are of sufficient capacity to pass all the waters. But the annual floods overflow the "flat stones," and produce a lashing and leaping, and whirling of waters, too grand for the imagination to conceive. These "Dalles" are covered with the huts of the Chenooks, a small band of a tribe of the same name, which inhabits the banks of t'olumbia from this place to its month. They flatten their heads and perforato the septum of the nose, as do the Wallawallas, Skyuse and Nez Perces.

dering waters" of the Shutes. These are the only perpendicular fails of the Columbia, in its course from the junction of its great northern and southern branches, to the ocean. And they do indeed thunder. A stratum of black rock forming the bed of the river above, hy preserving its horizontal position, rises at this place above the oaks; and on the highlands in that direction are forests of pine, spruce and other evergreeens, clothing the whole country westward to the snow peaks of the President's Range. In the southwest, speeked with elusters of bunch grass, is an open rolling plain, which stretches beyond the reach of vision. In the north rise sha', mountains, thinly elad with every entrees' arough an opening among the peaks of which, appeared the shining apex of Fount Adams. In the northeast sweeps away in brown barrenness, naked eliffs and sandy wastes. I had taken a bird's-eye view of the Dalles and the region round about, when wy Indian eried out "Lee house." And there it was, a mission house of the American P. E. Methodist Church, in charge of Messrs. Lee and Perkins.

I spent a week at the Dalles mission, eating salmon and growing fat; an event that had not lately occurred in the republic of the members of my mortal confederacy.

The buildings of the mission, are a dwelling. house, a house for worship and for school purposes, and a wernshop, &c. The first is a log structure 30 by 20 feet, one and a half stories high, shingle roof, and floors made of plank cut with a whip-saw from the pines of the hills. The lower story is divided into two rooms-the one a dining-room, the other the family apartment of Mr. Perkins and lady. These are fined overhead and at the sides with beautiful rush mats manufactured by the Indians. The upper story is partitioned into six dormitorics, and a school-room for Indian children; all neatly lined with mats. Underneath is an ex-cellent cellar. The building designed for a house of worship, was being built when I arrived. Its architecture is a curiosity. The frame is made in the usual form, save that instead of four main posts at the corners, and others at considerable distances, for the support of lateral girders, there were eleven on each side, and six on each end, beside the corner posts-all equal in size and length. Between these billets of wood were driven transversely, on which as lathing, mortar made of elay sand and straw was laid to a level with their exterior and interior faces. There is so little falling weather here, that this mode of building was considered sufficiently substantial.

Messrs. Lee and Perkins were formerly connce. ted with the mission on the Willamette. Eighteen months before I had the happiness of enjoying their hospitality, they came to this spot with axes on their shoulders, felled trees, ploughed, fenced, and planted 20 acres of land with their own hands, and crected these habitations of civilization and christianity on the bosom of the howling wilderness. Their premises are situated on elevated ground, about a nule southwest from the river. Immediately back is a grove of small white oaks and yellow pines; a little north, is a sweet spring bursting from a ledge of rocks which supplies water for house use, and moistens about an acre of rich soil. About a mile to the south, are two or three hundred acres of fine land, with groves of oaks around, and an abundan, supply of excellent water. Here it was the intention of the mission to open a farm under the care of a layman from the States. A mile and a half to the north, is a tract of about two hundred acces, susceptible of being plentifully irrigated by a number of large streams that pour down upon it from the

western mountains. Here, too, they intended to locate laymen to open farms, and extract from the idle earth the means of feeding themselves, the Indians, and the way-worn white man from the burnt solitudes of the mountains. No location, not even the sacred precincts of St. Bernard, on the snows of the Alps, could be better chosen for the operations of a holy benevolence. The Indians from many quarters flock to the Dalles and the Shutes in the spring, and autumn, and winter to purchase salmon : the commercial movements between the States and the Pacific, will pass their door ; and there in after days, the sturdy emigrants from the States will stop, as did the pilgrims on Plymouth rock, to give grateful praise to 11im who stood forth in their aid, not indeed while struggling on the foamy billow, but on the burning plain and the icy cliff, and in the deadly turnoil of Indian battles on the way, and seek food and rest for their emaciated frames, before entering the woody glens and flowering everglades of Lower Oregon.

A saw-mill, a grist-mill, and other machinery necessary to carry out a liberal plan of operations, are in contemplation. The fruit of the oak, it is supposed, will support 1,000 hogs from the middle of August to the middle of April. The products of the arable soil will suffice to make that numher into marketable pork. And us the grass and other vegetation grow there during the winter months, twenty-five or thirty square miles of pasturage around about, will enable them to raise, at a triffing expense, immense numbers of sheep, horses and cattle. Five acres of ground cultivated in 1839, produced 25 bushels of the small grains, 75 bushels of potatoes, and considerable quantities of other vegetables. This was an experiment only on soil not irrigated. Gentlemen suppose it capable of producing double that amount, if irrigated. The season, too, was unusually dry.

Around about the mission are clusters of friable sandstone rocks of remarkable form. Their hight varies from 10 to 30 feet; their basilar diameters from 3 to 10 feet; their shape generally resembles that of the obclisk. These, 15 or 20 in number, standing among the oaks and pines, often in clusters, and sometimes solitary, give a strange interest of antiquity to the spot. And this illusion is increased by a rock of another form, an immense boulder resting upon a short, slender pedestal, and strikingly resembling the Egyptian sphynx. The Indian tradition in regard to them is, that they were formerly men, who, fee some sin against the Great Spirit, were changed to stone.

• At the Dalles is the upper village of the Chenooks. At the Shutes, five niles above, is the lower village of the Wallawallas. Accordingly one of the missionaries, Mr. Lee, learns the Chenook language, and the other, Mr. Perkins, the Wallawalla. And their custom is to repair, ou Sablath days, each to his own people, and teach them the Unistian religion. The Chenooks flatten their heads more, and are more stupid than any other tribe on the Columbia. There was one among the Dalles bane, who, it was said, resisted so obstinately the kind efforts of his parents to erush his skull into the arstocratic shape, that they abandened hum to the care of nature in this

regi his eve den nar his Ind the Bay mei erg the bag doi dia the dep stra also in i des rou the a n my I B воli chi plai wo arn bee beg per dia wai far the but anı thin be by we rol wh par ien me rus we and du hea bro org fiv m it an sel bra diz the thi ac eu

regard; and much to the scandal of his family, || tribe was threatened with invasion, and all the his head grew in the natural form. I saw him every day while 1 tarried there. He was evidently the most intelligent one of the band. His name is Boston; so called, because the form of his head resembles that of Americans, whom the Indians call "lloston," in order to distinguish them from "King George's men,"—the Hudson Day Company gentlemen. Boston, although of mcan origin, has, on account of his superior energy and intelligence, become the war chief of the Dalles.

On the morning of the 14th, 1 overhauled my baggage preparatory to descending the river. In doing so, I was much vexed to find that the Indians had, in some manner, drawn my saddle to the window of the work-shop in which it was deposited, and stripped it of stirrups, stirrup-straps, surcingle, gitths, and erupper. They had also stolen my bridle. The loss of these articles in a region where the like could not be purchased -articles so necessary to me in carrying out my designs of traveling over the lower country, roused in methe bitterest determination to regain them at all hazards. And without reflecting for a moment upon the disparity of numbers between my single self and 40 or 50 able bodied Indians, I armed myself completely, and marched my solitary battalion to the camp of the principal chief, and entered it. He was away. I cxplained to some persons there by signs and a few words, the object of my search, and marched my army to an elevated position and halted. 1 had been stationed but a short time, when the Indians began to collect in their chief's lodge, and whisper earnestly. Ten minutes passed thus, and Indians were constantly arriving and entering. I was supported in the rear by a lusty oak, and so far as I remember, was ready to exclaim with the renowned antagonist of Roderick Dhu,

" Come one, come all," &c.;

but never having been a hero before or since. I am not quite certain that I thought any such thing. My wrath, however, was extreme. То he robbed for the first time by Indians, and that by such cowardly wretches as these Chenooks were-the filthiest scales of human nature; and robbed too of my means of exploring Oregon, when on the very threshold of the most charming part of it, was an ignominy and an inconvenience worth a battle to remove. Just at the mo-ment of this lofty conclusion, 38 or 40 Indians rushed around me; eight or ten loaded muskets were leveled at my chest, within ten feet of me, and the old chief stood within five feet with a ducling pistol loaded, cocked, and pointed at my hcart. While this movement was being made, I brought my rifle to bear upon the old cluet's vital organs. Thus both armics stood for the space of five minutes, without the movement of tongue or muscle. Then one of the braves intimated that it was "not good" for me to be out with arms; and that I must immediately accommodate myself within doors. But to this proposition the bravery of my army would not submit. I accordingly informed him to that effect. Whereupon the opposing army went into a furious rage. At this juncture of affairs, Mr. Lee came up, and acted as interpreter. He inquired into the difficulty, and was told that the "whole Chenook When within a quarter of a mile of it, two Ame-

horrors of a general war, and on what account they knew not." The commander of my army reported that they had robbed him, and deserved such treatment; and that he had taken arms to annihilate the tribe, unless they restored to him what they had stolen. I was then told that " it was not good for me to appear in arms, that To it was good for me to go into the house." this, my army with one voice replied, "nay, never, never leave the ground or the Chenooks alive, tribe or chief, if the stolen property be not restored;" and wheeling my battalion, drove first one llank and then the other of the opposing hosts, 50 yards into the depthe of the forests,-During this movement, worthy of the best days of Spartan valor, the old chief stood amazed to see his followers with guns loaded and cocked, flee before such inferior numbers. After ellecting the complete route of the opposing infantry, the army under my command took up the old position without the loss of a single man. But the old chief was still there as dogged and sullen as Indian ever was. On approaching him, he presented his pistol again near my chest, whereupon my rifle was instantly in a position to reach his. And thus the renowned leaders of these mighty nosts stood for the space of an hour, without bloodshed. Perhaps the like of that chief was never seen ; such unblenching coolness-excepting always the heat which was thrown off in a healthful and profuse perspiration-and such perfect undauntedness, except an unpleasant knocking of the knees together, produced proba-bly by the anticipated blasts of December. But while these exhibitions of valor were being enacted, one stirrup was thrown at my feet, and then the other, and then the straps, the crupper, &c. &c., until all the most valuable articles lost, were piled before me. The conquest was complete, and will doubtless shed immortal lustre upon the gallant band, who, in the heart of the wilderness, dared to assert and maintain, against the encroachments of a numerous and well-dis-cipjined foe, the "clite" of the Chenook army, the rights and high prerogative of brave freemen and soldiers. The number of killed and wounded of the enemy had not been ascertained, when the troops under my command departed for the lower country.

In the evening which succeeded this day of carnage, the old chief assembled his surviving followers, and made war speeches until midnight .--His wrath was immicusurable. On the following morning, the Indians in the employ of the mission left their work.

About 10 o'clock one of the tribe appeared with a pack-horse to convey Mr. Lee's and my own packs to the water side. The old chief also appeared, and bade him desist. He stood armed before the house an hour, 'making many threats against the Bostons, individually and collectively ; and finally retired. As soon as he had entered his lodge, the horse of his disobedient subject was loaded, and rushed to the river. An effort was made togget oarsmen for our canoe, but the old hero of a legion of devils told them " the high Boston would kill them all, and that they must not go with him." Mr. Lee, however, did not despair. We followed the baggage towards the river.

87

nded to om the ees, the om the eation. ard, on osen for The Inlics and winter cments uss their iigrants rims on to Him le strugburning turmoil ood and ring the Lower

chinery rations, ik, it is middle products at numass and e winter of pasraise, at f sheep, nd cultiie small siderable s an exntlemen ole that vas unu-

of friable Their ısilar dienerally 15 or 20 d pines, , give a t. And another a short, ling the n in rely men, it, were

the Chee, is the ordingly the Checins, the pair, ou id teach oks flatpid than was one resisted arents to pe, that e in this

ricans, members of Richardson's party, Mr. Lee and an Indian or two. that the old chief had not succeeded in frightening, took the canoe from the bushes, and bore it to the river on their shoulders. The natives were stationed beyond rifle-shot upon the rocks on either side of the way, bows and arrows, and gups in hand. Indian Boston was in command. He stood on the lofticst rock grinding his teeth, and growling like a blood-hound, " Hostons ugh;" and springing upon his low, drove his arrows into the ground with demoniac madness. I stopped, and drew my rifle to my face, whereupon there was a grand retreat behind the rocks. My army marched slowly and majestically on, as became the dignity of veteran victors. The women and children fled from the wigwams by the way! and the fear of the annihilation of the whole tribe only abated when my wrath was, to their understanding, appeased by the interference of Mr. Lee. Thus the tribe was saved from my vengeance-the whole number, fifty or sixty stont savages, were saved! An instance of clemency, a parallel to which will scarcely bo found in the history of past ages.

Being convinced at last, that my intentions toward them had become more pacific, six oarsmen, a bowsman, and steersman were readily engaged by Mr. Lee, and he shoved off' from that memorable battle-ground on a voyage to the Willamette. This band of Indians have been notorious thieves ever since they have been known to the whites. Their meanness has been equally well known .-Destitute of every manly and moral virtue, they and their fathers have hung around the Dalles, eaten Salmon, and rotted in idleness and vice; active only in mischief, and honest only in their crouching cowardice towards those they suppose able to punish their villainy. There is some very curious philosophy among them : as for example, they believe human existence to be indestructible by the laws of nature; and never diseased, unless made so by the Medicin men or conjurers, who are believed to enter into the system in an unseen manner, and pull at the vitals. They also hold patient, and does not succeed in restoring him to health, he is believed to be accessory to his death, and is punished as such by the relatives of the deceased.

Their mode of treating patients is to thrust them into a sweat oven, and thence recking with perspiration into the cold streams. After this, they are stretched out at length on the ground, wrapped very warmly, and kneaded and rolled and rabbed with great severity. The abdomen is violently pressed down to the spine, and the forehead pressed with the might of the operator ; the arms and limbs punched and rubbed, rolled and bruised. Meanwhile the conjuror is uttering most heastly noises. As might be supposed, patients laboring under the febrile diseases are soon destroyed. In order, however, to keep up their influence among the people, the conjurors of a tribe, male and tcmale, have cabalastic dances. After the darkness of night sets in, they gather together in a wigwam, build a large fire in the centre, spread the floor with elk skins, set up on end a wide cedar board, and suspend near it a stick of wood in a horizontal position. An individual seizes the end of the

stick, swings the other end against the eedar board, and thus beats noisy time to a still mero noisy chant. The dance is commenced sometimes by a man alone, and often by a man and woman. And various and strange are the ladily contor-tions of the performers. They jump up and down, and swing their arms with more and more violence as the noise of the singing and thumping accompaniment increases, and yelp, and froth at the mouth, till the musician winds up with the word "ugh"-a long strong gutteral grunt; or until some one of the dancers falls apparently dead. When the latter is the case, one of the number walks around the prostrate individual, and calls his or her name loudly at each ear, at the nose, fingers, and tocs. After this ceremony, the supposed dead shudders greatly, and comes to life. And thus they continue to sing, and thump, and dance, and die, and come to life through the night. They are said to be very expert at sleight of liand.

w

b

cl

la

d

fr

M

01

ыł

T

w B

ti

at

te

B1

ri

in

e

 $\frac{d}{T}$

re

in

S

w

e

tl

w

11

a

a

ła

ci

81

h

g

8

0

d

a

t l

The Chenooks, tike all other Indians, believe in existence after death; but their views of the conditions of that existence, I could not learn. The conjurors teach them that they themselves shall be able to visit their tribe after the body shull have decayed; and when approaching the end of their days, inform the people in what shape they will munifest themselve. Some choose a horse, others a deer, others an elk, &c., and when they die, the image of their transmigrated state is erceted oyer their remains.

The reader is desired to consider Mr. Lee and myself gliding, arrow-like, down the dccp elear Columbin, at two o'clock in the afternoon of the 15th, and to interest himself in the bold mountain embankments clothed with the deep, living green of lofty pine and fir forests, while I revert to the kind hospitalities of the Dalles mis-sion. Yet how entirely impossible it is, to relate all that one enjoys in every muscle of the body, every nerve and sense, and every affection of the spirit when he flees from the hardships and loneliness of deserts to the comforts of a bed, a chair, and a table, and the holy sympathy of hearts moulded and controled by the higher sentiments. 1 had taken leave of Mr. and Mrs. Perkins, with the feelings that one experiences in civilized lands, when leaving long tried and congenial friends .--The good man urged me to return and explore with him, during the rainy season in the lower country, some extensive and beautiful prairies, which the Indians say lie sixty or seventy miles in the north, on the cast side of the President's range; and Mrs. P. kindly proposed to well have my return for that object with a spleadid su. of buckskin, to be used in my journeyings.

But L innust leave my friends, to initroduce the reader to the "Island of the tombs." Mr. Lee pointed to it, as the tops of the cedar board houses of the dead peered over the hillocks of sand and reek among which they stood. We moored our canoe on the western side, and climbed up a precipice of black shining rocks 200 feet; and winding among drifts of sand the distance of 100 yards, came to the tombs. They consisted of boxes 10 or 12 feet square on the ground, 8 or 10 high, made of cedar boards fastened to a rough frame, in an upright position at the sides, and horizontally over the top. On them and aboat them

were the cooking utensils and other personal property of the deceased. Within were the dead bodies, wrapped in many thicknesses of deer and elk skins, tightly lashed with leather thongs and laid in a pile with their heads to the east. Un. demeath the undecayed bodies were many bones from which the flesh and wrappings had fallen ; in some instances a number of wagon loads. Three or four of the tombs had gone to mins; and the skulls and other bones lay strewn on the ground. The skulls were all flattened. I picked up one with the intention of bringing it to the States. But as Mr. L. assured me that the high veneration of the living for the dead would make the nttempt very dangerous, 1 reluctantly returned it to its resting place. We glided merrily down the river till sunset,

and landed on the northern shore to sup. The river had varied from one to one and a half miles in width, with rather a sluggish current; water clear, cool, and very deep. Various kinds of ducks, divers, &c. were upon its beautiful surface. The hair seal was abundant. The mountains rose abruptly on either side from 500 to 2,000 feet, in sweeping hights, clad with evergreen trees. Some few small oaks grew in the nooks by the waterside. Among these were Indian wigwams, constructed of boards split from the red cedar on the mountains. I entered some of them. They were filthy in the extreme; fleas and other ver-min sufficiently abundant. In one of them was a sick man. A withered old female was kneading and pinching the devil out of him. He was laboring under a bilious fever. But as a " Mediein man" was pulling at his gall, it was neecs. sary to expel him; and the old hag pressed his head, bruised his abdomen, &e. with the fury and groaning of a bedlamite.

Not an acre of arable land appeared along the shores. The Indians subsist on fish, and acorns of the white oak. The former they eat fresh during the summer; but their winter stores they dry and preserve in the following manner : 'The spine of the fish being taken out, and the flesh being slashed into cheeks with a knife, so as to expose as much surface as possible, is laid on the rocks to dry. After becoming thoroughly hard, it is bruised to powder, mixed with the oil of the leaf fat of the tish, and packed away in tlag sacks. Although no salt is used in this preparation, it remains good till May of the following year. The acorns, as soon as they fall from trees, are buried in sand constantly saturated with water, where they remain till spring. By this soaking their bitter flavor is said to be destroyed.

After supper Mr. Lee ordered a launch, and the Indian paddles were again dipping in the bright waters. The stars were out on the clear night, twinkling as of old, when the lofty peaks around were heaved from the depths of the volcano. They now looked down on a less grand, indeed, but more lovely seene. The fires of the natives blazed among the woody glens, the light canoe skimmed the waters near the shore, the winds groaned over the mountain tops, the eascades sang from eliff to cliff, the loon should and dove beneath the shining wave; it was a wild, almost uncarthly scene, in the deep gorge of the Columbia. The rising of the moon changed its features. The profoundest silence reigned, save But when it is swollen by the annual freshets,

the dash of paddles that echoed faintly from the shores; our canoe sprang lightly over the rippling waters, the Indian tires smouldered among the waving pince; the stars became dim, and the depths of the blue sky glowed one vast nebula of mellow light. But the custern mountains hid awhile the orb from sight. The south western hights shone with its pale beams, and cast into the deeply sunken river a bewitching dancing of light and shade, unequaled by the peneil of the wildest imagination. The grandeur too of grove, and cliff, and mountain, and the mighty Columbia wrapped in the drapery of a golden midnight! I was wholly lost. It was the new and rapidly open. ing panorama of the sublime wilderness. And the scene changed again when the moon was high in heaven. The cocks crew in the Indian villages; the birds twittered on the boughs; the wild fowls sereamed, as her light gilded the chasne of the river, and revealed the high rock Islands with their rugged erags and mouldering tombs. The winds from Mount Adams were loaded with frosts, and the poetry of the night was fast waning into an ague, when Mr. L. ordered the steersman to moor. A crackling pine fire was soon blazing, and having warned our slivering frames, we spread our blankets and slept sweetly till the dawn.

Early on the morning of the 16th, our Indians were pulling at the paddles. The sky was overcast, and a dash of rain occasionally fell,-the first 1 had witnessed since leaving Bayon Salade. And although the air was chilly, and the heavens gloomy, yet when the large elear drops pattered on my hat, and fell in glad confusion around our little bark, a thrill of pleasure shot through my heart. Dangers, wastes, thirst, starvation, eternal dearth on the earth, and dewless heavens, were matters only of painful recollection. The present was the reality of the past engrafted on the hopes of the future; the showery skies, the lofty green mountains, the tumbling cataracts. the mighty forests, the sweet saver of teening groves-among the like of which I had breathed in infancy-hung over the threshold of the lower Columbia-the goal of my wayfaring. Hearken to that roar of waters! see the hastening of the flood ! hear the sharp rippling by yonder rock ! The whole river sinks from view in advance of us! The bowsman dips his paddle deeply and quickly-the frail canoe shoots to the northern shore between a string of islands and the main land-glides quickly down a narrow channel; passes a village of eedur board wigwams on a beautiful little plain to the right; it rounds the lower island; behold the Cascades ! An immense trongh of boulders of rocks, down which rushes the "Great River of the West !" The baggage is ashore; the Indians are conveying the canoo over the portage,-and while this is being done the reader will have time to explore the lower falls of the Columbia, and their vicinage.

The trail of the Portage runs near the torrent, along the rocky slope on its northern bank, and terminates among large loose rocks, blanched by the floods of ages, at the foot of the trough of the main rapid. It is about a mile and a half long. At its lower end voyagers reëmbark when the river is at a low stage, and run the lower rapids.

e cedar Il mora actimes voman. contor. I down. ore vio. umpinter froth at vith the ant tor arently of the ividual. ear, at emony. omesto thump. ugh the


lieve in the con-1. The es shall dy shall e end of ipe they a horse, en they state is

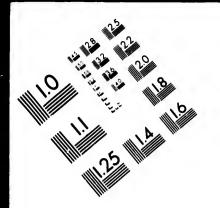
Lee and

sleight

cp clear noon of he bold ie deep, while I lles misto relate he body, n of the d Ioneli. a chair, f hearts timents. ns, with ed lands. iends.explore he lower prairies, y mles endont's velcome d su.: of

luce the Mr. Lee d houses and and ared our p a pred wind-0 yards, ioxes 10 () high, ı frame, horizonat them





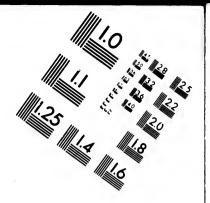
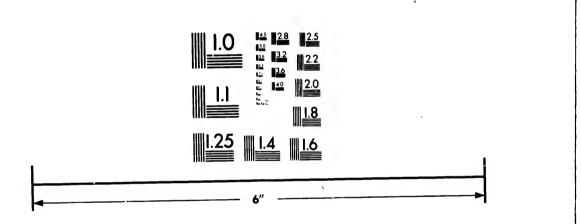




IMAGE EVALUATION TEST TARGET (MT-3)





Photographic Sciences Corporation 23 WEST MAIN STREET WEBSTER, N.Y. 14580 (716) 872-4503



they bear their boats a mile and a half farther down, where the water is deep and less tumultuous. In walking down this path, I had a near view of the whole length of the main rapids. As I have intimated, the bed of the river here is a vast inclined trough of white rocks, sixty or eighty feet deep, about 400 yards wide at the top, and diminishing to about half that width at the bottom. The length of this trough is about a mile. In that distance the water falls about 130 feet; in the rapids, above and below it, about 20 feetmaking the whole descent about 150 feet. The quantity of water which passes here is incalculable. But an approximate idea of it may be obtained from the fact that while the velocity is so great that the eye with difficulty follows objects floating on the surface-yet such is its volume at the lowest stage of the river, that it rises and bends like a sea of molten glass over a channel of immense rocks, without breaking its surface, except near the shores; so deep and vast is the mighty flood! In the June freshets, when the melted snows from the western declivities of 700 miles of the Rocky Mountains, and those on the eastern sides of the President's Range, come down, the Caseades must present a spectacle of sublimity equalled only by Niagara. This is the passage of the river through the President's Range, and the mountains near it on either side are worthy of their distinguished name. At a short distance from the southern shore they rise in long ridgy slopes, covered with pines and other terebinthine trees of extraordinary size, over the tops of which rise bold black erags, which, clevating themselves in great grandeur one beyond another, twenty or thirty miles to the southward, cluster around the icy base of Mount Washington. On the other side of the caseades is a similar seene. Immense and gloomy forests, tangled with fallen timber and impenetrable underbrush, cover mountains, which in the States, would excite the profoundest. admiration for their majesty and beauty, but which dwindle into insignificance as they are viewed in presence of the shining glaciers and massive grandeur of Mount Adams, hanging over them.

The river above the cascades runs north westwardly; but approaching the descent it turns westward-and, after entering the trough, south westwardly; and having passed this, it resumes its course to the north west. By this bend, it leaves between its shore and the northern mountains, a somewhat broken plain, a mile in width, and about four miles in length. At the upper end of the rapids this plain is nearly on a level with the river : so that an inconsiderable freshet sets the water up a natural channel half way across the bend. This circumstance, and the absence of any serious obstructions in the form of hills, &c. led me to suppose that a canal might be ent around the cascades at a trifling expense, which would not only open steamboat navigation to the Dalles, but furnish at this interesting spot, an incalculable amount of water power.

The canoe ind been deposited among the rocks at the lower end of the trough, our cocoa and looied salmon, bread, butter, polatocs, etectera, had been located in their proper depositories, and wo were taking a parting gaze at the rushing flood, when the sound of footsteps and an order given

in French to deposite a bale of goods at the water side, drew our attention to a hearty old gentleman of fifty or fifty-five, whom Mr. Lee immediately recognized as Dr. McLaughlin. He was about five feet eleven inches in hight, and stoutly built, weighing about 200 pounds, with large green blucish eyes, a ruddy complexion, and hair of snowy whiteness. He was on his return from London with depatches from the II. B. Company's Board in England, and with letters from friends at home to the hundreds of Britons in its employ in the northwestern wilderness. He was in high spirits. Every crag in sight was familiar to him-had witnessed the energy and zeal of thirty years successful enterprise-had seen him in the strength of ripened manhood-and now beheld his undiminished energies crowned with the frosted locks of age. We spent ten minutes with the doctor, and received a kind invitation to the hospitalities of his post; gave our canoe, freighted with our baggage, in charge of the Indians, to take down the lower rapids; and ascended the bluff to the trail that leads to the tide-water below them. We climbed two hundred feet among small spruce, pine, fir, and hemlock trees, to the table land. The track was strewn with fragments of petrified trees, from three inches to two feet in diameter, and rocks, (quartz and granite, ex loco,) mingled with others more or less fused. Soon after striking the path on the plain, we come to a beautiful little lake, lying near the brink of the hill. It was clear and deep. And around its western, northern, and castern shores, drooped the boughs of a thick hedge of small evergreen trees, which dipped and rose charmingly in its waters. All around stood the lofty pines, sighing and groaning in the wind. Nothing could be seen but the little lake and the girding forest ; a gem of perfect beauty, reflecting the deep shades of the unbroken wilderness. A little stream creeping away from it down the bluff, babbled back the roar of the Cascades.

me

to

5W

sid

ha

im

dia an

tar

ou

TÌ

tra

អងរ

fev

cre

an

nn

ph of

ex

a t

the

gra tic

mo

hig

In

col

mo

ret

F

wh

the

an

dis

ca

ap of

8U/

co

tai

pe

w

gr pl

th

th

w

pt

a

b

Ы

ri

g

c

0

te

a

v t

R

v

b

1

The trail led us among deep ravines, clad with heavy frosts, the soil of which was a coarse gravel, thinly covered with a vegetable mould. A mile from the lake, we came upon a plain level again. In this place was a collection of Indian tombs, simi-lar to those upon the "Island of tombs." 'There were six or eight in number, and contained a great quantity of bones. On the boards around the sides were painted the figures of death, horses, dogs, The great destroyer bears the same grim &c. aspect to the sayage mind that he does to ours. A skull and the fleshless bones of a skeleton piled around, were his symbol upon these rude resting places of the departed. One of them, which our Indian said contained the remains of a celebrated "Medicin man," bore the figure of a horse rudely earved from the red cedar tree. This was the form in which his posthumous visits were to be made to his tribe. Small brass kettles, wooden pails, and baskets of curious workmanship, were piled on the roof.

Thence onward half a mile over a stony soil, sometimes open, and again covered with forests, brought us to our eance by the rocky shore at the foot of the rapids. Mr. Lee here pointed me to a strong eddying current on the southern shore, in which Mr. Cyrus Shepard and Mrs. Doctor White and child, of the Methodist Mission on the Willa-

mette, were capsized the year before, in an attempt to run the lower rapids. Mr. Shepard could not swim—had sunk the second time, and rose hy the side of the upturned cance, when he scized the hand of Mr. White, who was on the opposite side, and thus sustained hinself and her, until some indians eame to their relief. On reaching the shore, and turning up the cance, the child was found entangled among the cross-bars, deal !

at the

old gen.

Lee im.

in. Ile

rht, and

ds, with

on, and

s return

B. Com-

ers from

us in its

He was

familiar

zeal of

en him

low be-

vith the

es with

1 to the

eighted

ians, to

led the

t below

g small

ie table

ents of

feet in

(loco,)

oon af-

ne to a

of the

ınd its

ed the

trees,

vaters.

groan.

ut the

perfect

roken

rom it

e Cas-

d with

ravel, Mile

in. In

, simi. There

great

sides

LOTS.

grin

piled

h our

rated

udely

s the

to be

oden

were

soil,

rests,

it the

toa

re, in

Vhite

Villa-

Vr8.-

The current was strong where we reëntered our cance, and bore us along at a lively rate .-The weather, too, was very agreeable ; the sky transparent, and glowing with a mild October The seenery about us was truly grand. A sun. few detached wisps of mist elung to the dark erags of the mountains on the southern shore, and numerous cascades shot out from the peaks, and tumbling from one shell to another, at length plunged hundreds of feet among confused heaps of rocks in the vale. The erags themselves were extremely pieturesque; they beetled out so boldly, a thousand feet above the forests on the sides of the mountain, and appeared to hang so easily and gracefully on the air. Some of them were basal-One I thought very remarkable. tic. The mountain on which it stood was about 1,200 feet high. On its side there was a deep rocky ravine. In this, about 300 feet from the plain, arose a column 30 or 40 feet in diameter, and, I judged, more than 200 feet high, surmounted by a cap resembling the pediment of an ancient church .--Far up its sides grew a number of shrub codars, which thad taken root in the ercvices, and, as they grew, sunk down horizontally, and formed an irregular fringe of green around it. A short distance further down was seen a beautiful cas. cade. 'The stream appeared to rise near the very apex of the mountain, and having run a number of rods in a dark gorge between two peaks, it suddenly shot from the brink of a cliff into the copse of evergreen trees at the base of the moun-The hight of the perpendicular fall, aptain. peared to be about 600 feet. Some of the water was dispersed in spray before reaching the ground; but a large quantity of it fell en the plain, and sent among the hights a noisy and thrilling echo. On the north side of the river, the mountains were less precipitous, and covered with a dense forest of pines, cedars, firs, &c.

The bottom lands of the river were ulternately prairies and woodlands. The former, clad with a heavy growth of the wild grasses, dry and brown; the latter, with pine, tir, cotton-wood, black ash, and vario as kinds of shrubs. The river varied in width from one to two miles, generally deep and still, but occasionally crossed by sand-bars. Ten or twelve miles helow the caseades we came upon one, that, stretching two or three miles down the river, turned the eurent to the southern shore. The wind blew freshly, and the waves ran high in that quarter; so it was deemed expedient to lighten the canoe. To this end Mr. Lee, the two Americans and myself, landed on the northern shore for a walk, while the Indians should paddle around to the lower point of the bar. We traveled along the beach. It was generally hard and gravelly.— Among the pebbles, I noticed several splendid specimens of the agate. The soil of the flats was a vegetable mould, eighteen inches or two feet in

depth, resting on a stratum of sand and gravel, and evidently overflown by the annual floods of June. The flats varied from a few rods to a mile in width. While enjoying this walk, the two Americans started up a deer, followed it into the woods, and, loth to return unsuccessful, pursued it till long after our canoe was moored below the bar. So that Mr. Lee and myself had abundant time to amuse ourselves with all manner of home. ly wishes toward our persevering companions till near sunset, when the three barges of Doctor Mc Laughlin, under their Indian blanket sails and saplin masts, swept gallantly by us, and added the last dreg to our vexation. Mr. Lee was calm; I was furious. What, for a paltry deer, lose a view of the Columbia hence to the Fort ! But I remember with satisfaction that no one was materially injured by my wrath, and that my truant countrymen were sufficiently gratified with their success to enable them to bear with much resignation three emphatic scowls, as they made their appearance at the canoe.

The dusk of night was now creeping into the valleys, and we had twenty miles to make. The tide from the Pacific was setting up, and the wind had left us; but our Indians suggested that the force of their paddles, stimulated by a small present of "shmoke" (tobacco,) would still carry us in by 11 o'clock. We therefore gave our promises to pay the required quantum of the herb, enseonced ourselves in blankets, and dozed to the wild music of the paddles, till a shower of hail aroused us. It was about 10 o'clock. An angry cloud hung over us; and the rain and hail fell fast ; the wind from Mounts Washington and Jefferson chilled every fibre of our systems ; the wooded hills, on both sides of the river, were wrapped in cold brown clouds; the owl and wolf were answering each other on the hights ; enough of light lay on the stream to show dimly the isl. ands that divided its waters; and the fires of the wigwams disclosed the naked groups of savages around them. It was a scene that the imagina-tion loves. The cance, thirty feet in length, the like of which had cut those waters centuries before; the Indians, kneeling two and two, and rising on their paddles ; their devoted missionary surveying them and the villages on the shores, and rejoicing in the anticipation, that soon the songs of the redeemed savage would break from the dark vales of Oregon ; that those wastes of mind would soon teem with a harvest of happiness and truth, cast a breathing unutterable charm over the deep hues of that green wilderness, dimly seen on that stormy night, which will give me pleasure to dwell upon while I live. " On the bar," eried Mr. Lee; and while our Indians leaped into the water, and dragged the canoe to the channel, he pointed to the dim light of the Hudson Hay Company's saw and grist mill, two miles above on the northern shore. We were three miles from Vancouver. The Indians knew the bar, and were delighted to find themselves so near the termination of their toil. They soon found the channel, and leaping aboard, plied their their paddles with renewed energy. And if any one faltered, the steersman rebuked him with his own hopes of "shinoke" and "schejotecut," (the Fort) which never failed to bring the delinquent to duty. Twenty minutes of vigorous rowing

moored us at the landing. A few hundred yards below floated a ship and a sloop, scarcely seen through the fog. On 'he shore rose a levce or breastwork, along which the dushy savages were gliding with stealthy and silent tread. In the distance were heard voices in English speaking of home. We landed, ascended the levce, entered a lane between cultivated fields, walked a quarter of a mile, where, under a long line of pickets, we entered Fort Vancouver-the goal of my wanderings, the destination of my weary footsteps !

Mr. James Douglass, the gentleman who had been in charge of the post during the absence of Dr. McLaughlin, conducted us to a room warmed by a well-fed atove; insisted that I should exchange my wet garments for dry ones, and proffered every other act that the kindest hospitality could suggest to relieve me of the discomforts resulting from four months' journeying in the wilderness.

CHAPTER IX.

CHAPTER IX. CHAPTER IX. Departure from Vancouver-Wappotto Island-The Wil-timette River-Jis Moult-The Mountaine-Falle-River above the Falls-Arrival at the Lower Sterileneath - A Ken-techian-Mr. Johnson and his Cubin-Thumas McKay and his Mill-Doctor Bailey and Wile and Jone-The Neighboring Parmers-The Methodist Episcopal Mission and Missioneries-Their Improvement, &c.-Hiehron to Vancouver-Mr. Young-Mr. Leves Misforture-De-wers of the Willsmailer-Their Improvement, &c.-Hiehron to Vancouver-Mr. Young-Mr. Leves Misforture-De-ment of the Willsmailer-Their Mission of Chapter Neighboring for the Sandwitch Islands-Life at Vancouver-Descent of the Colombin-Axio in-On the Pacific Nea-The Last View of Oregen-Accound to Oregon, by Licot. Wilkes, Commander of the late Exploring Eaperdition.

On the morning of the 21st, I left the Fort and dropped down the Columbia, five miles, to Wappatoo Island. This large tract of low land is bounded on the south-west, south and south-cast, by the mouths of the Willamette, and on the north by the Columbia. The side contiguous to the latter river is about fifteen miles in length; the side bounded by the eastern mouth of the Willamette about seven miles, and that bounded by the western mouth of the same river about twelve miles. It derives its name from an edible root called Wappatoo, which it produces in abundance. It is generally low, and, in the central parts, broken with small ponds and marshes, in which the water rises and falls with the river. Nearly the whole surface is overflown by the June freshets. It is covered with a heavy growth of cotton-wood, chn, white-oak, black-ash, alder, and a large species of laurel, and other shrubs. The Hudson Bay Company, some years ago, placed a few hogs upon it, which have subsisted entirely upon roots, acorns, &c., and increased to many hundreds.

I found the Willamette deep enough for ordinary steamboats, the distance of 20 miles from its western mouth. One mile below the falls are rapids, on which the water was too shallow to float our cance. The tide rises at this place about 14 inches. The western shore of the river, The tide rises at this place from the point where its mouths diverge to this place, consists of lofty mountains rising immediately from the water-side, and covered with pines. On the castern side, beautiful swells and plains extend from the Columbia to within five or six miles of the rapids. They are generally covered with pine, white-oak, black-ash, and other kinds of timber. From the point last

down to the verge of the stream. Just below the rapids a very considerable stream comes in from the cast. It is said to rise in a champaign country, which commences two or three miles from the Willamette, and extends castward 20 or 30 miles to the lower hills of the President's range. This stream breaks through the mountain tumultuously, and enters the Willamette with so strong a current, as to endanger boats attempting to pass it. Here were a number of Indian huts, the inmates of which were busied in taking and curing salmon. Between the rapids and the falls, the country adjacent to the river, is similar to that just described ; mountains clothed with impenetrable forests. The river, thus far, appeared to have an average width of 400 yards ; water limpid. As we approached the falls, the eastern shore presented a solid wall of basalt, 30 feet in perpendicular hight. On the top of this wall was nearly an acre of level area, on which the Hudson Bay Company have built a log-house. This plain is three or four feet below the level of the water above the falls, and protected from the floods by the intervention of a deep chasm, which separates it from the rocks over which the water pours. This is the best site in the country for extensive flouring and humber-mills. The valley of the Willamette is the only portion of Oregon from which grain can ever, to any extent, become an article of export ; and this splendid waterfall can be approached at all seasons, from above and below, by sloops, schooners, &c. The Hudson Bay Company, aware of its importance, have commenced a race-way, and drawn timber on the ground, with the apparent intention of erecting such works. On the opposite side is an acre or two of broken ground, which might be similarly occupied.

The falls are formed by a line of dark rock, which stretches diagonally across the stream. The river was low when I passed it, and all the water was discharged at three jets. Two f these were near the western shore. The other was near the eastern shore, and fell into the chasm which divides the rocky plain before named, from the clifts of the falls. At the mouth of this chasm my Indians unloaded their canoe, dragged it up the erags, and having borne it on their shoulders eight or ten rode, launched it upon a narrow neck of water by the shore ; reloaded, and rowed to the deep water above. The scene, however, was too interesting to leave so soon, and I tarried a while to view it. The entaract roared loudly among the caverns, and sent a thousand foaming eddies into the stream below. Countless numbers of valuon were leaping and falling upon the fretted waters ; savages almost naked were around me, untrained by the soothing influences of true knowledge, and the hopes of a purer world ; as rude as the rocks on which they trod ; as bestial as the bear that growled in the thicket. On either hand was the prince all wilderness, with its decaying and per-petually renewing energies! Nothing could be nore intensely interesting. I had but a moment in these pleasant yet painful reflections, when my Indians, becoming impatient, called mo to pursue inv voyage.

n

p

è

A mile above the falls a large creek comes in from the west. It is said to rise among the named to the rapids, wooded mountains crowd mountains near the Columbia, and to run south and south-east and eastwardly through a series of fine prairies, interspersed with timber. Above the fulls, the mountains rise immediately from the water's edge, clothed with noble forests of pine, &c.; but at the distance of 15 miles above, their green ridges give place to grassy and wooded swells on the west, and timbered and prairie plains on the eastern side. This section of the river appeared navigable for any craft that could float in the stream below the tails.

It was dark when I arrived at the level country; and emerging suddenly in sight of a fire on the western bank, my Indians cried " Boston ! Boston !" and turned the canoe ashore to give me an opportunity of speaking with a fellow country. man. He was sitting in the drizzling rain, by a large log-fire-a stalwart six foot Kentucky trapper. After long service in the American Fur Companies, among the Rocky Mountains, he had come down to the Willamette, accompanied by an Indian woman and his child, selected a place to build his home, made an 'improvement,' sold it, and was now commencing another. He entered my canoe, and steered across the river to a Mr. Johnson's. "I'm sorry I can't keep you," said he, "but I reckon you 'll sleep better under shingles, than this stormy sky. Johnson will be glad to see you. Ho's got a good shantee, and something for you to cat." We soon crossed the stream, and entered the cabin of Mr. Johnson. It was a hewn log structure, about 20 feet square, with a mud chimney, hearth and fire-place. Tho furniture consisted of one chair, a number of wooden benches, a rude bedstead covered with flag mats, and several sheet-iron kettles, earthen plates, knives and forks, tin pint cups, an Indian wife, and a brace of brown boys. I passed the night pleasantly with Mr. Johnson; and in the morning rose early to go to the Methodist Episcopal Mission, 12 miles above. But the old hunter detained me to breakfast ; and afterward insisted that I should view his premises, while his boy should gather the horses to convey me on my And a sight of fenced fields, many acres way. of wheat and oat-stubble, potato-fields, and garden-vegetables of all descriptions, and a barn well stored with the gathered harvest compensated me for the delay. Adjoining Mr. Johnson's farm were four others, on all of which there were from fifty to a hundred acres under en ivition, and substantial log-houses and barns. One of these belonged to Thomas McKay, son of McKay who figured with Mr. Astor in the doings of the Pacific Fur Company.

After surveying these marks of civilization, I found a Dr. Bailey waiting with his horses to convey me to his home. We accordingly mounted, bade adieu to the old trapper of Hudson Bay and other parts of the frozen north, and went to view McKay's mill. A grist-mill in Oregon ! We found him working at his dam. Near by lay French burr stones, and some portions of substant tial and well-fashioned iron work. The frame of the mill-house was raised and sbingled ; and an excellent structure it was. The whole expense of the establishment, when completed, is expected to be \$7,0000 or \$8,000. McKay's mother is a trange compound of the two races. The constrange compound of the two races. The contour of his frame and features, is Scotet ; his chained for the mission tour of his frame and features, is Scotet ; his chained for the mission to and frame and features, is Scotet ; his chained for the mission tour of his frame and features, is Scotet ; his chained for the mission tour of his frame and features is Scotet ; his chained for the mission to the stablishment for the mission for the mis

manners and intellections strongly tinctured with the Indian. He has been in the service of the Fur Companies all his life, save some six or seven years past; and by his daring enterprise, and courage in battle, has rendered himself the terror of the Oregon Indians.

Leaving McKay's mill, we traveled along a circuitous track through a heavy forest of fir and pine, and emerged into a beautiful little prairie, at the side of which stood the doctor's nest hewn log cabin, sending its cheerful smoke among the lofty pine tops in its rear. We soon sat by a blazing fire, and the storm that had pelted us all the way, lost its unpleasantness in the delightful society of my worthy host and his amiable wife. I passed the night with them. The doctor is a Scotchman, his wife a Yankee. The former had seen many adventures in California and Oregon -had his face very much slashed in a contest with the Shasty Indians near the southern border of Oregon. The latter had come from the States, a member of the Methodist Episcopal mission, and had consented to share the bliss and ills of life with the adventurous Gael; and a happy little fam-ily they were. The next day Mrs. Bailey kindly undertook to make me a blanket coat by the time I should return, and the worthy doctor and myself started for the mission. About a mile on our way, we called at a farm occupied by an American, who acted as blacksmith and gunsmith for the settlement. He sppcared to have a good set of tools for his mechanical business, and plenty of custom. He had also a considerable tract of land under fence, a comfortable house and outbuildings. A mile or two farther on, we came upon the cabin of a Yankee tinker: an odd fellow, he; glad to see a fellow countryman, ready to serve him in any way, and to discuss the matter of a canal across the isthmus of Darien, the northern lights, English monopolies, Symmes's Hole, Tom Paine, and wooden nutmegs. Farther on, we came to the catholic chapel, a low wooden brilding, 35 or 40 feet in length; and the parson 52, a comfortable log cabin. Beyond these, scattered over five miles of country, were 15 or 20 farm, occupied by Americans, and re-tired servants of the Hudson Bay Company.-Twelve or this on miles from the doctor's, we came in sight of the mission premises. They consisted of three log eabins, a blacksmith shop, and outbuildings, on the cast bank of the Willamette, with large and well cultivated farms round about ; and a farm, on which were a large frame house, hospital, barn, &c., half a mile to the eastward. We alighted at the last-named establishment, and were kindly received by Dr. While ... I lady. This gentleman is the physician of the n.ssion, and is thoroughly devoted to the amelioration of the physical condition of the natives .-For this object, a large hospital was being erected near his dwelling, for the reception of patients. I passed the night with the doctor and his family, and the following day visited the other mission families. Every one appeared happy in his be-nevelent work—Mr. Daniel Leslie, in preaching and superintending general matters; Mr. Cyrus Shepard in teaching letters to about thirty half. breed and Indian children; Mr. J. C. Whitecomb in teaching them to cultivate the earth; and Mr.

below the in from hampaign ree miles tward 20 resident's ie moun. *illamette* ger boats umber of busied in he rapids e river, is s clothed thus far, 0 yards ; falls, the asalt, 30 p of this on which g.house. level of from the n, which he water y for ex. valley of gon from come an rfall can end be. lson Bay ve com. on the crecting acre or similarly

rk rock, stream. l all the of these us near a which rom the chasm d it up oulders w neck d to the was too a while ong the 's into rahnon waters; trained ge, and e rocks ar that vas the ad peruld be oment en my pursuo

nes in og tho south

and the Indians, and instructing a few young men || of this national delinquency, and, therefore, adin his art. I spent four or five days with these peoplo, and had a fine opportunity to learn their characters, the objects they had in view, and the means they took to accomplish them. They belong to that zcalous class of Protestants called Methodist Episcopalians. Their religious feelings are warm, and accompanied with a strong faith and great activity. In energy and fervent zeal they reminded me of the Plymouth pil-grims. So true in heart, and so deeply interested were they with the principles and emotions which they are endeavoring to inculcate upon those around them. Their hospitality and friendship were of the purest and most disinterested charae. ter. I shall have reason to remember long and gratefully the kind and generous manner in which they supplied my wants.

Their object in settling in Oregon, I understood to be twofold : the one and principal, to civilize and christianize the Indians; the other and not less important, the establishment of religious and literary institutions for the bencht of white emigrants. Their plan of operation on the Indians, is to learn their various languages, for the purposes of itincrant preaching, and of teaching the young the English language. The scholars are also instructed in agriculture, the regulations of a wellmanaged household, reading, writing, arithmetic and geography. The principles and duties of the Christian religion, form a very considerable part of the system. They have succeeded very satisfactorily in the several parts of their undertaking .---The preachers of the mission have traversed the wilderness, and by their untiring devotion to their work, wrought many changes in the moral condition of those proverbially debased savages; while with their schools they have afforded them ample means for intellectual improvement. They have a number of hundred acres of land under the plough, and cultivated chiefly by the native pupils. They have more than 100 head of horned cettle, 30 or 40 horses, and many swine. They have granaries filled with wheat, oats, barley, and peas, and cellars well stored with vegetables.

A site had already been selected on the opposite side of the river for an academical building. a court of justice had been organized by the popular voice; a military corps was about to be formed for the protection of settlers, and other measures were in progress, at once showing that the American, with his characteristic energy and enterprise, and the philanthropist, with his holy aspirations for the betterment of the human condition, had crossed the snowy harrier of the mountain, to mingle with the dashing waves of the Pacific seas the sweet music of a busy and virtuous civilization.

During my tarry here, several American citizens unconnected with the mission, called on me to talk of their fatherland, and inquire as to the probability that its laws would be extended over them. The constantly repeated inquiries were, "Why are we left without protection in this part of our country's domain ? Why are foreigners permitted to domineer over American citizens, drive their traders from the country, and make us as dependent on them for the clothes we wear as are their own apprenticed slaves?" I could return no answer to these questions, exculpatory || prospect of getting back to the States by that

vised them to embody their grievances in a petition, and forward it to Congress. They had a meeting for that purpose, and afterwards put into my hand, a petition signed by 67 "citizens of the United States, and persons desirous of becoming such," the substance of which was a description of the country-their unprotected situation-and, in conclusion, a prayer that the Federal Government would extend over them the protection and institutions of the Republic. Five or six of the Willamette settlers, for some reason, had not on opportunity to sign this paper. The Catholic priest refused to do it.

rou

ful,

My

forr

Sta

plis

was

not

hop

only

ring

San

or (

the

TRCC ket.

Unc

hast

on t

and

cane

foun

tabli

plie

stati

two

noc.

Indi

land

mess

had

into

scen

in at

the v

ther

lost.

when

upon

who

inerl

beav

thori

and,

or to

mett

ereci

Hel

cattl

fine

me

whic

ber o

to se

no o duri

port

act i

treat

be, ver e

nigh

and

with

mett

nigh

peck

com

alon

eirc

These people have put fifty or sixty fine farms under cultivation in the Willamette valley, amidst the most discouraging circumstances. They have creeted for themselves comfortable dwellings and outbuildings, and have herds of excellent cattle, which they have, from time to time, driven up from California, at great expense of property and even life. And the reader will find it difficult to learn any sufficient reasons for their being left by the Government without the institutions of civilized society. Their condition is truly deplorable. They are liable to be arrested for debt or erime, and conveyed to the jails of Canada! Arrested on American territory by British officers, tried by British tribunals, imprisoned in British prisons, and hung or shot by British executioners ! They cannot trade with the Indians. For, in that case, the business of British subjects is interfered with, who, by way of retaliation, will withhold the supplies of clothing, household goods, &c., which the settlers have no other means of obtaining. Nor is this all. The civil condition of the territory being such as virtually to prohibit the emigration, to any extent, of useful and desirable citizens, they have nothing to anticipate from any considerable increase of their numbers, nor any amelioration of their state to look for, from the accession of female society. In the desperation incident to their lonely lot, they take wives from the Indian tribes around them. What will be the ultimate consequence of this unpardonable negligence on the part of the Government upon the future destinies of Oregon cannot be clearly predicted. But it is manifest that it must be disastrous in the highest degree, both as to its claims to the sovereignty of that territory, and the moral condition of its inhabitants

A Mr. W. H. Wilson, superintendent of a branch mission on Puget's sound, chanced to be at the Willamette station, whose polite attentions it affords me pleasure to acknowledge. He accompanied me on a number of excursions in the valley, and to the hights, for the purpose of showing me the country. I was also indebted to him for much information relative to the Cowelitz and its valley, and the region about the sound, which will be found on a succeeding page.

My original intention had been to pass the winter in exploring Oregon, and to have returned to the States the following summer, with the American Fur traders. But having learned from various creditable sources, that little dependence could be placed upon meeting them at their usual place of rendezvous on Green river, and that the

in the Rocky Mountains, the Oregon Territory, etc.

d to be entions Ic acin the bose of bted to owclitz sound,

e winned to Amerm vandence r usual nat the y that

route would, consequently, be exceedingly doubtful, I felt constrained to abandon the attempt. My next wish was to have gone by land to Cali. fornia, and thence home through the northern States of Mexico. In order, however, to accomplish this with safety, a force of twenty-five men was indispensable; and as that number could not be raised, I was compelled to give up all hopes of returning by that route. The last and only practicable means then of seeking home during the next twelve months, was to go to the Sandwich Islands, and ship thence for New York or California, as opportunity might offer. One of the company's vessels was then lying at Vancover, receiving a cargo of lumber for the Island mar-ket, and I determined to take passage in her. Under these circumstances, it behoved me to hasten my return to the Columbia. Accordingly, on the 20th I left the mission, visited Dr. Bailey and lady, and went to Mr. Johnson's to take a canoe down the river. On reaching this place, I found Mr. Lee, who had been to the mission establishment on the Willamette for the fall supplies of wheat, pork, lard, butter, &c., for his station at the " Dalles." He had left the mission two days before my departure, and giving his canoe, laden with these valuables, in charge of his Indians, proceeded down to the highlands by land. He had arrived at Mr. Johnson's, when a message reached him to the effect that his canoe had been upset, and its entire contents discharged into the stream. He immediately repaired to the scene of this disaster, where I found him busied in attempting to save some part of his cargo. All the wheat, and a part of the other supplies, together with his gun and other paraphernalia, were lost. I made arrangements to go down with him when he should be ready, and left him to call npon a Captain Young, an American ex-trader, who was settled near. This gentleman had formerly explored California and Oregon in quest of beaver-had been plundered by the Mexican authorities of \$18,000 or \$20,000 worth of fur; nnd, wearied at last with his ill-luck, settled nine or ten years ago on a small tributary of the Willamette coming in from the west. Here he has erected a saw and grist mill, und opened a farm. He has been a number of times to California for cattle, and now owns about one hundred head, a fine band of horses, swine, &c. He related to me many incidents of his hardships, among which the most surprising was, that for a number of years, the Hudson Bay Company refused to sell him a shred of clothing. And as there were no other traders in the country, he was compelled, during their pleasure, to wear skins. A false report that he had been guilty of some dishonorable act in California was the alleged cause for this treatment. But, perhaps, a better reason would be, that Mr. Young occasionally purchased beaver skins in the American territory. I spent the night of the 12th with the excellent old captain, and in the afternoon of the 13th, in company with my friend Mr. Lee, descended the Willamette as far as the Falls. Here we passed the night, more to the apparent satisfaction of three pecks of fleas than of ourselves. These creature comforts abound in Oregon. But it was not these alone that made our lodging at the Falls a reay circunstance for memory's wastes. The melli-

fluent odor of saluon ofial regaing our nasal sensibilities, and the squalling of a copper-colored baby, uttered in all the sweetest intonations of such instruments, falling with the livelicat notes upon the ear, made me dream of war to the knife, till the sum called us to our day's travel.

Five miles below the Falls, Mr. Lee and myself left the canoe, and struck across about fourteen miles to an Indian village on the bank of the Columbia opposite Vancouver. It was a collection of mud and straw huts, surrounded and filled with so much filth of a certain description, as to be smelt two hundred yards. We hired one of these cits to take us across the river, and at sunset of the 15th, were comfortably seated by the stove in " Bachelor's Ital" of Fort Vancouver.

The rainy season had now thoroughly set in.— Traveling any considerable distance in open boats, or among the tangled underbruish on foot, or on horseback, was quite impracticable. I therefore determined to avail myself of whatever other means of information were in my reach. And as the gentleman in charge of the various tradingposts in the Territory, had arrived at Vanceuver to meet the express from London, I couldnot have had, for this objest, a more fovorable opportunity. The information obtained from these gendlemen, and from other residents in the country. I have relied on as correct, and combined it with my own observations in the following general account of Oregon :

Oregon Territory is bounded on the north by the parallel of 54 deg. 40 min. north latitude; ou the east by the Rocky Mountains; on the south by the parallel of 42 deg. nerth latitude; and on the west by the Pacific Ocean.

Mountaina of Oregon. Different sections of the great chain of highlands which stretches from the straits of Magellan to the Arctic sea, have received different names-as the Andes, the Cordilleras, the Anahuac, the Rocky and the Chipe-wayan Mountains. The last mentioned appellation has been applied to that portion of it which lies between the 58 deg. of north latitude and the Arctic Sea. The Hudson Bay Company, in completing the survey of the Arctic coast, have ascertained that these mountains preserve a strongly defined outline entirely to the sea, and hang in towering cliffs over it ; and by other surveys have discovered that they gradually increase in hight from the sea southward. The section to which the term Rocky Mountains has been applied, extends from latitude 58 deg. to the Great Gap, or southern pass, in latitude 42 deg. north. Their altitude is greater than that of any other range on the northern part of the continent. Mr. Thompson, the astronomer of the Hudson B. Co., reports that he found peaks between latitudes 53 and 56 north, more than 26,000 feet above the level of the sea. That portion lying east of Oregon, an 1 dividing it from the Great Prairie Wilderness, v 1 be particularly noticed. Its southern point i in the Wind River cluster, latitude 42 deg. north, and about 700 miles from the Pacific Ocean. Its northern point is in latitude 54 deg. 40 min., about 70 miles north of Mount Browne, and about 400 miles from the same sea. Its general direction between these points is from N. N. W. to S. S. E.

This range is generally covered with perpetual

snows; and for this and other causes is generally impessable for man or beast. There are, however, several gaps through which the Indians and others eross to the great Prairie Wilderness. The northermmost is between the peaks Browne and Hooker. This is used by the fur traders in their journeys from the Columbia to Canada. Another lies between the head waters of the Flathead and the Marias rivers. Another runs from Lewis and Clarke's river to the southern head waters of the Missouri. Another lies up Henry's fork of the Saptin, in a northeasterly course to the Big-lorn branch of the Yellow.stone. And still another, and most important of all, is situated between Wind river cluster and Long's mountains.

There are several spurs or lateral branches protruding from the main chain, which are worthy of notice. The northernmost of these puts off north of Fraser's river, and embraces the sources of that stream. It is a broad collection of hights, sparsely covered with pines. Some of its tops are covered with snow nine months of the year. A spur from these passes far down between Fraser's and Colum-bia rivers. This is a line of rather low elevations, thickly clothed with pines, cedar, &c. The highest portions of them lie near the Columbia. Another spur puts out on the south of Mount Hooker, and lies in the bend of the Columbia, above the two lakes. These are lofty and bare of vegetation. Another lies between the Flatbow and Flathead rivers; another between the Flathead and Spokan rivers; another between the Coos-cooskie and Wayicakoos rivers. These spurs, which lie between the head waters of the Columbia and the last mentioned river, have usually been considered in connection with a range running off S. W. from the lower part of the Saptin, and called the Blue Mountains. But there are two sufficient reasons why this is error. The first is, that these spurs are separate and distinct from each other, and are all manifestly mercly spurs of the Rocky Mountains, and closely connected with them. And the second is, that no one of them is united in any one point with the Blue Mountains. They cannot therefore be considered a part of the Blue Mountain chain, and should not be known by the same name. The mountains which lie between the Wapicakoos river and the upper waters of the Saptin, will be described by saying that they are a vast cluster of dark naked hights, descending from the average elevation of 15,000 feet-the altitude of the great western ridge-to about 8,000 feetthe elevation of the eastern wall of the valley of the Saptin. The only qualifying fact that should be attached to this description is, that there are a few small hollows among these mountains, called "holes;" which, in general appearance, resemble Brown's hole, mentioned in a previous chapter .-But unlike the latter, they are too cold to allow of cultivation.

The last spur that deserves notice in this place is that which is called the "Snowy Mountains." It has already been described in this work; and it can only be necessary here to repeat that it branches off frem the Wind River peak in latitude 41 degrees north, and runs in an irregular broken line to Cape Mendocino, in Upper California.

The Blue Mountains are a range of hights Mount Jackson is in latitude 41 degrees 10 minwhich commence at the Saptin, about 20 miles utes. It is the largest and lofticst pinnacle of the

above its junction with the Columbia, near the 46th degree of north latitude, and run southwesterly about 200 miles, and terminate in a barren, rolling plain. They are separated from the Rocky Mountains by the valley of the Saptin, and are unconnected with any other range,— Some of their loftiest peaks are more than 10,000 feet above the level of the sea. Many beautiful valleys, many tills covered with hunch grass, and very many extensive swells covered with heavy wellow non foresite are found among them

heavy yellow pine forests, are found among them. The President's rango is in every respect the most interesting in Oregon. It is a part of a chain of highlands, which commences at Mount St. Elias, and genly diverging from the coast, terminates in the ard bills about the head of the Gulf of California. It is a line of extinct volcanoes, where the fires, the evidences of whose intense power are seen over the whole surface of Oregon, found their principal vents. It has 12 lofty peaks; two of which, Mount St. Elias and Mount Fairweather, lie near latitude 55 degrees north; and ten of which lie south of latitude 49 degrees north. Fivo of these latter have received names from British navigators and traders.

The other five have received from an American traveler, Mr. Kelley, the names of deceased Presidents of the Republic. Mr. Kelly, I believe, was the first individual who suggested a name for the whole range. For convenience in description I have adopted it. And although it is a matter in which no one can find reasons for being very much interested, yet if there is any propriety in adopting Mr. Kelley's nama for the whole chain, there might seem to be as much in following his suggestion, that all the principal peaks should bear the names of those distinguished men, whom the suffrages of the people that own Oregon have from time to time called to administer their national government. I have adopted this course. Mount Tyler is situated near latitude 49 degrees north, and about 20 miles from the castern shore of those waters between Vancouver's Island and the continent. It is clad with perpetual snow. Mount Harrison is situated a little more than a degree south of Mount Tyler, and about 30 miles east by north of Puget's Sound. It is covered with perpetual snow. Mount Van Buren stands on the Isthmus be-tween Puget's Sound and the Pacific. It is a lofty, wintry peak, seen in clear weather 80 miles at sea. Mount Adams lies under the parallel of 45 degrees, about 25 miles north of the cascades of the Columbia. This is one of the finest peaks of the chain, clad with eternal snows, 5,000 feet down its sides. Mount Washington lies a little north of the 44th degree north, and about twenty miles south of the Cascades. It is a perfect cone, and is said to rise 17,000 or 18,000 feet above the level of the sea. Two-thirds of its hight is covered with perpetual snows. Mount Jefferson is an immense peak under latitude 411 degrees north. It received its name from Lewis and Clark. Mount Madison is the Mount McLaughlin of the British fur-traders. Mount Monroe is in latitude 43 degrees 20 minutes north, and Mount John Quincy Adams is in 42 degrees 10 minutes; hoth covered with perpetual snow.— Mount Jackson is in latitude 41 degrees 10 min-

Pr pa . m fro de the wi of wh rix cui ead Prc the Ast 150 the ure cov the run app fore coa to t of t pile ined serv tire side and I sout by t ley o well its 90 n follo only their sribe T its jı 8 m boat tains dista 500 cd by at w on b the S wast of sa tion. strea: short speei five f willo solita nothi far as whos the n **Piona** arid s

1

~~

near the n south. in a bar. from the e Saptin, range.beautiful ch grass, red with mg them. spect the part of a at Mount the coast, ad of the ict volcawhose in. urface of It has 12 Elias and 5 degreea titude 49 e received lers. n Amerily, I begested a nvenienco although d reasons iere is any me for the s much in principal tinguished that own to admine adopted near lati. niles from veen Van-It is clad on is situ. of Mount th of Puual snow. thmus be-. It is a 80 miles parallel of cascadea icst peaka 5,000 feet ies a littlo ut twenty fect cone, abovo the ht is covfferson is degrees ewia and IcLaugh-Monroe is orth, and egrees 10 snow .-10 mincle of the President's range. This chain of mountains runs parallel with the Rocky Mountains—between 300 and 400 miles from them. Its average distance from the coast of the Pacific, south of latitude 49 degrees, is about 100 miles. The spaces between the peaks are occupied by elevated hights, oevered with an enormous growth of the several spaces of pines and firs, and the red cedar; many of which rise 200 feet without a limb; and are five, six, seven, eight, and even nine futhoms in circumference at the ground. On the south side of the Columbia, at the Cas-

cades, a range of low mountains puts off from the President's range, and running down parallel to the river, terminates in a point of land on which Astoria was built. Its average hight is about 1500 feet above the river. Near the Cascades they rise much higher; and in some instances are beautifully castellated. They are generally covered with dense pine and fir forests. From the north side of the Cascades, a similar range runs down to the sea, and terminates in Cape Disappointment. This range also is covered with forests. Another range runs on the brink of the coast, from Cape Mendocine in Upper California to the Straits de Fuca. These are generally bare of trees,; mere masses of dark stratified rocks, piled many hundred feet in hight. They rise immediately from the borders of the sea, and preserve nearly a right line course, during their entire length. The lower portion of their castern sides are clothed with heavy pine and spruce, fir and cedar forests.

I have described on previous pages the great southern branch of the Columbia, culled Saptin by the natives who live on its backs, and the valley of volcanic deserts through which it runs, as well as the Columbia and its envernous vale, from its junction with the Saptin to Fort Vancouver, 90 miles from the sea. I shall, therefore, in the following notice of the rivers of Oregon, speak only of these parts of this and other streams, and their valleys about them, which remain undessribed.

That portion of the Columbia, which lies above its junction with the Saptin, latitude 46 degrees 8 minutes north, is navigable for batteaux to the boat encampment at the base of the Rocky Mountains, about the 53d degree of north latitude, a distance by the course of the stream, of about 500 miles. The current is strong, and interrupted by five considerable and several lesser rapids, at which there are short portages. The country on both sides of the river, from its junction with the Saptin to the mouth of the Spokan, is a dreary waste. The soil is a light yellowish composition of sand and clay, generally destitute of vegeta. In a few nooks, irrigated by mountain tion. streams, there are found small patches of the short grass of the plains interspersed with another species which grows in tufts or bunches four or five feet in hight. A few shrubs, as the small willow, the sumac, and furze, appear in distant and solitary groups. There are no trees; generally nothing green ; a mere brown drifting desert ; as far as the Oakanagan River, 208 miles, a plain, whose monotonous desolation is relieved only by the noble river running through it, and an occa. sional cliff of volcanic rocks bursting through its arid surface.

The river Oakanagan is a large, fine stream, originating in a lake of the same name situate in the mountains, about 100 miles north of its mouth. The soil in the neighborhood of this stream is generally worthless. Near its union, however, with the Columbia, there are a number of small plains tolerably well clothed with the wild grasses; and near its lake are found hills covered with small timber. On the point of land between this stream and the Columbia, the Pacific Fur Company, in 1811, established a trading-post. This, in 1814, passed by purchase into the hands of the N. W. Fur Co. of Canada, and in 1819, by the union of that body with the Hudson Bay Company, passed into the possession of the united company under the name of the Hudson Bay Company. It is still occupied by them under its old name of Fort Oakanagan.

From this post, latitude 48 deg. 6 min., and longitude 117 deg. west, along the Columbia to the Spokan, the country is as devoid of wood as that below. The banks of the river are bold and rocky, the stream is contracted within narrow limits, and the current strong and vexed with dangerous eddics.

The Spokan River rises among the spurs of the Rocky Mountains cast southeast of the mouth of the Oakanagan, and, after a course of about 50 miles, forms the Pointed Heart Lake 25 miles in length, and 10 or 12 in width; and running thence in a northwesterly direction about 120 miles, empties into the Columbia. About 60 miles from its mouth, the Pacific Fur Company erected a trading-post, which they called the "Spokan House," Their successors are understood to have abandoned it. Above the Pointed Heart Lake, the banks of this river are usually high and bold mountains, and sparsely covered with pines and cedars of a fine size. Around the lake there are some grass lands, many edible roots, and wild truits. On all the remaining course of the stream, there are found at intervals, productive spots capable of yielding moderate crops of the grains and vegetables. There is considerable pine and cedar timber on the neighboring hills; and near the Columbia are large forests growing on sandy plains. In a word, the Spokan valley can be extensively used as a grazing district; but its agricultural capabilities are limited. Mr. Spanlding, an American missionary, made a journey across this valley to Fort Colville, in March of 1837; in relation to which, he writes to Mr. Levi Chamberlain of the Sandwich Islands, as follows : "The third day from home we came to snow, and on the fourth came to what I call quicksands-pains mixed with pine trees and rocks. The body of snow upon the plains, was interspersed with bare spots under the standing pines. For these, our poor animals would plunge whenever they came near, after wallowing in the snow and mud until the last nerve seemed about exhausted, naturally expecting a resting-place for their struggling limbs: but they were no less disappointed and discouraged, doubtless, than I was astonished to see the noble animals go down by the side of a rock or pine tree, till their bodies struck the surface."— The same gentleman, in speaking of this valley and the country generally, lying north of the Columbia, and claimed by the United States and

Great Britain, says: "It is probably not worth half the money and time that will be spent in talking about it."

The country from the Spokan to Kettle Falls, is broken into hills and mountains thinly covered with wood, and picturesque in appearance; among which there is supposed to be no arable land. A. little below Kettle Falls, in latitude 48 deg. 37 min. is a trading post of the Hudson Bay Company, called Fort Colville. Mr. Spaulding thus describes it : "Fort Colville is 200 miles west of north from this, (his station on the Clear Water,) three day's below Flatland River, one day above Spokan, 100 miles above Oakanagan, and 300 miles above Fort Wallawalla. It stands on a small plain of 2,000 or 3,000 acres, said to be the only tillable land on the Columbia, above Vancouver. There are one or two barna, a black. smith shop, a good flouring mill, several houses for laborers, and good buildings for the gentlemen in charge. Mr. McDonald raises this year (1837,) about 3,500 bushels of different grains-such as wheat, peas, barley, oats, corn, buckwheat, &c., end as many potatoes; has 80 head of cattle, and 100 hogs. This post furnishes supplies of provisions for a great many forts north, south, and west. The country on both sides of the stream from Kettle Falls to within four miles of the lower Lake, is covered with dense forests of pine, spruce, and small birch. The northwestern shore is rather low, but the southern high and rocky .-In this distance, there are several tracts of rich bottom land, covered with a kind of creeping red clover, and the white species common to the states. The lower lake of the Columbia, is about 35 miles in length and four or five in breadth .-Its shores are bold, and elad with a heavy growth of pine, spruce, &c. From these waters the voyager obtains the first view of the snewy hights in the main chain of the Rocky Mountains.

The Flathcad River enters into the Columbia a short distance above Fort Colville. It is as long and discharges nearly as much water as that part of Columbia above their junction. It rises near the sources of the Missouri and Sascatchawine .-The ridges which separate them are said to be easy to pass. It falls into the Columbia over a confused heap of immense rocks, just above the place where the latter stream forms the Kettle Falls in its passage through a spur of the Rocky Mountains. About 100 miles from its mouth. the Flathcad River forms a lake 36 miles long and seven or eight wide. It is called Lake Kullers. pelm. A rich and beautiful country spreads off from it in all directions to the bases of lofty mountains covered with perpetual snows. Forty or fifty miles above this lake, is the "Flathead House"-a trading post of the Hudson Bay Company.

¹ McGillivray's or Flat Bow River, rises in the Rocky Mountains, and running a torthons westerly course about 300 miles, among the snowy hights and some extensive and somewhat productive vallics, enters the Columbia four miles below the Lower Lake. Its hanks are generally mountainous, and in some places covered with pine forests. On this stream, also, the indefaitgable British fur traders have a post, "Fort Kootania".--situated about 130 miles from its mouth. Between the lower and upper lakes of the Columbia, are

"The Straits," a narrow, compressed passage of the river among jutting rocks. It is four or five miles in length, and has a current awird, whirling, and difficult to stem. The upper lake is of less dimensions than the lower; but, if possible, surrounded by more hoken and romantic sceneryforests overhung by lofty tiers of wintry mountains, from which rush a thousand torrents, fod by the melting snows.

0

p

0

p

t

e

v

k

1

8

t

C

te

tl

8

i

u

S

a

a: P

g pe

ti

р гі

de fi

by

đ

w

b

oi R

ye sh

pe sc

in

re

li

pe

m

fa

oí

D

ha

w

ne

ne

25

ot

th

et:

by the melting snows. Two miles above this lake, the Columbia runs through a narrow, rocky channel. This place is called the Lower Dalles. The shores are strewn with immense quantities of fallen timber, among which still stand heavy and impenetrable forcate. Thirty-five miles above is the Upper Dalles : the waters are crowded into a compressed channel, among hanging and slippery rocks, foaming and whirling fearfully. A few miles above this place, is the head of navigation-" The Boat encamp. ment," where the traders leave their batteaux, in their overland journeys to Canada. The coun-try from the upper lake to this place, is a collection of mountains, thickly covered with pine and spruce and fir trees of very large size. Here commences the "Rocky Mountain portage" to the navigable waters on the other side. Its track runa leading up a wide and cheerless valley; on the north of which, tiers of mountains rise to a great hight, thickly studded with immense pines and cedars ; while on the south, are seen towering cliffs partially covered with mosses and stinted pincs, over which tumble, from the ices above, numerous and noisy cascades. Two days' travel up this desolute valley, brings the traveler to "La Grande Cote," the principal ridge. This they climb in five hours. Around the base of this ridge, the trees-pines, &c., are of enormous size. But in ascending, they decrease in size, till on the summit they become little else than shrubs.

On the table land of this hight, are found two lakes a few hundred yards apart; the waters of one of which, flows down the valley just described to the Columbia, and thence to the North Pa. cific ; while those of the other, forming the Rocky Mountain River, run thence into the Athabasca, and thence through Peace River, the Great Slave Lake, and McKenzie's River into the Northern Arctic Occan. The scenery around these lakes is highly interesting. In the north, rises Mount Browne 16,000 feet, and in the south, Mount Hooker, 15,700 feet above the level of the aea .---In the west, descends a vast tract of secondary mountains, bare and rocky, and noisy with tumbling avalanches. In the vales are groves of the winter loving pine. In the east roll away undulations of barren hights beyond the range of sight. It seems to be the very citadel of desolation ; where the god of the north wind, claborates his icy streams and frosts and blasts in every scason of the year.

Frazer's fiver rises between latitudes 55 degrees and 56 degrees north, and after a course of about 150 miles nearly due south, falls into the straite de Fuea, under latitude 49 degrees north. It is so much obstructed by rapids and falls, as to be of little value for purposes of navigation. The face of the country about its mouth, and for 50 miles above, is mountainous and covered with dense forests of white pine, cedar and other ever-green frees. The soil is an indifferent vegetable depo site 6 or 7 inches in depth, resting on a stratum of sand or coarse gravel. The whole remaining portion of the valley is said to be cut with low mountains running northwestwardly and southcastwardly; among which are immense tracts of marshes and lakes, formed by cold torrents from the hights that encircle them. The soil not thus occupied, is too poor for successful cultivation .-Mr. Macgillivray, tha person in charge at Fort Alexandria, in 1827, says : "All the vegetables we planted, notwithstanding the utmost care and precaution, nearly failed ; and the last crop of potatoes did not yield one-fourth of the seed plant-ed." The timber of this region consists of all the varietics of the fir, the sprace, pine, poplar, willow, cedar, cyprus, birch, and alder.

The climate is very peculiar. The spring opens about the middle of April. From this time the weather is delightful till the end of May. In June the south wind blows, and brings incessant tains. In July and August the heat is almost in. supportable. In September, the whole valley is enveloped in fogs so dense, that objects 100 yards distant cannot be seen till 10 o'clock in the day. In October the leaves change their color and begin to fall. In November, the lakes, and portions of the rivers are frozen. The winter months bring snow. It is seldom severely cold. The mercury in Fahrenheit's scale sinks a few days only, as low as 10 or 12 degrees below zero.

That part of Oregon bounded on the north by Shmillamen River, and on the east by Oakanagan and Columbia Rivers, south by the Columbia, and west by the President's Range, is a broken plain, partially covered with the short and bunch grasses; but so destitute of water, that a small portion only of it, can ever be depastured. The portion only of it, can ever be depastured. e. 'ern and middle portions of it, are destitute of timber ;--- a mere simburnt waste. The northern part has a few wooded hills and streams, and prairie valleys. Among the lower hills of the President's Range, too, there are considerable pine and fir forests; and rather extensive prairies, watered by small mountain streams. But nine tenths of the whole surface of this part of Oregon, is a worthless desert.

The tract bounded north by the Columbia, cast by the Blue Mountains, south by the 42d parallel of north latitude, and west by the President's Range, is a plain of vast rolls or swells, of a light, yellowish, sandy clay, partially covered with the short and bunch grasses, mixed with the prickly pear and wild wormwood. But water is so very scarce, that it can never be generally fed; unless indeed, as some travelers in their praises of this region seem to suppose, the animals that usually live by cating and drinking, should be able to dispense with the latter, in a climate where nine months in the year, not a particle of rain or dew falls, to moisten a soil as dry and loose us a heap of ashes. On the banks of the Luhon, John Days, Umatalla and Wallawalla Rivers-which have an average length of 30 miles-there are, without doubt, extensive tracts of grass in the neighborhood of water. But it is also true that not more than a fifth part of the surface within 25 miles of these streams, bears grass or any other vegetation. The portion also which borders the Columbia, produces some grass. But of a strip 6 miles in width, and extending from the on the south, and the ocean on the west, is the

Dalles to the month of the Saptin, not an hundredth part bears the grasses; and the sides sides of the chasm of the river are so precipitous, that not a fiftieth part of this can be fed by animals which drink at that stream. In proceeding southward on the head waters of the small streams, John Days and Umatalia, the face of the plain rises gradually into vast irregular awells, destitute of timber and water. On the Blue Mountains are a few pine and spruce trees of an inferior growth. On the right, tower the white peaks and thickly wooded hills of the President's Range. The space southeast of the Blue Mountains is a barren thirsty waste, of light, sandy and claycy soil-strongly impregnated with nitre. A few small streams run among the sand hills. But they are so strongly impregnated with various kinds of salts, us to be unfit for use. These brooks empty into the lakes, the waters of which are salter than the ocean. Near latitude 43 degrees north, the Klamet River rises and runs westerly through the President's Range. On these waters are a few productive valleys. But westwardly from them to the Saptin the country is dry and worthless

The part of Oregon lying between the Straits de Fuca on the north, the Presidents' Range on the cast, the Columbia on the south, and the occan on the west, is thickly covered with pines, cedars and firs of extraordinary size ; and beneath these, with a growth of brush and brambles that defy the most vigorous foot to penetrate them. There are indeed along the banks of the Colum. bia, strips of prairie varying from a few rods to 3 miles in width, and often several miles in length ; and even amidst the forests are found a few open spaces. The banks of the Cowelitz, too, are de. nuded of timber for 40 miles; and around the Straits de Fuca and Pugets Sound, are large tracts of open country. But the whole tract lying with. in the boundaries just defined, is of little value except for its timber. The forests are so heavy and so matted with brambles, as to require the arm of a Hercules to clear a farm of 100 acres in an ordinary lifetime; and the mass of timber is so great that an attempt to subdue it by girdling would result in the production of another forest before the ground could be discnenimbered of what was thus killed. The small prairies among the woods are covered with wild grasses, and are useful as pastures. The soil of these, like that of the timbered portions, is a vegetable mould, 8 or 10 inches in thickness, resting on a stratum of hard blue elay and gravel. The valley of the Cowelitz is poor-the soil, thin, loose, and much washed, can be used as pasture grounds for 30 miles up the stream. At about that distance some tracts of fine land occur. The prairies on the banks of the Columbia would be valuable land for agricultural purposes, if they were not monerally overflown by the freshets in June-the " th of all the year when crops are most injured by such an occurrence. And it is impossible to dyke out the water ; for the soil rests upon an immense bed of gravel and quicksand, through which it will leach in spite of such obstructions.

The tract of the territory lying between the Columbia on the north, the Presidents' range on the cast, the parallel of 42 deg. of north latitudo

sage of or five hirling, of less de. surenerymouants, fod

bia rune

place is strewn among forcate. les ; the channel, ing and is place, encamp. eaux, in ic couna collec. pine and . Here tage" to ts track lley; on rise to a nse pinea towering d stinted bove, nutravel up to "La his they e of this nous size. ill on the bs. ound two waters of t describforth Pahe Rocky habaaca, eat Slave Northern ese lakes s Mount , Mount he aca.econdary isy with proves of oll away range of f desolalaborates

5 degrees of about straits de It is so to be of The face 50 miles th dense er-green ble depo

very sea-

most beautiful and valuable portion of the Oregon Territory. A good idea of the form of its surface may be derived from a view of its mountains and rivers as laid down on the map. On the south tower the hights of the Snowy Mountains; on the west the naked peaks of the coast range; on the north the green peaks of the river range; and on the cast the lofty shining comes of the Presidents' range,—around wisse frozen bases cluster a vast collection of minor mountains, elad with the mightiest pine and cedar forests on the face of the earth ! The principal rivers are the Klamet and the Umpqua in the south west, and the Willaunette in the north.

The Umpqua enters these a in latitute 43 deg. 30 min. N. It is three-fourths of a mile in width at its mouth ; water 21 fathoms on its bar ; the tide sets up 30 miles from the sea; its banks ar steep and covered with pines and cedars, &c. Above tide water the stream is broken by rapids and falls. It has a westerly course of about 100 miles. The face of the country about it is somewhat broken; in some parts covered with heavy pine and eedar timber, in others with grass only; said to be a fine valley for cultivation and pasturage. The pines on this river grow to an enormous size : 250 feet in hight---and from 15 to more than 50 feet in circumference ; the cones or seed yes. sels are in the form of un egg, and often times more than a foot in length; the seeds are as large as the castor bean. Farther south is another stream, which joins the ocean 23 miles from the outlet of the Umpqua. At its mouth are many bays; and the surrounding country is less broken than the valley of the Umpqua.

Further south still, is another stream called the Klamet. It rises, as is said, in the plain cast of Mount Madison, and running a westerly course of 150 miles, enters the ocean 40 or 50 miles south of the Umpqua. The pine und cedar disappear upon this stream; and instead of them are found a myrtaceous tree of small size, which when shaken by the least breeze, diffuses a delicious fragrance through the groves. The face of the valley is grathy undulating, and in every respect desirable for cultivation and grazing.

The Willamette rises in the Presidents' range, near the sources of the Klamet. Its general course is north northwest. Its length is some-thing more than 200 miles. It falls into the Co. lumbia by two mouths; the one 85 and the other 70 miles from the sea. The arable portion of the valley of this river is about 150 miles long, by 60 in width. It is bounded on the west by low wooded hills of the coast range; on the south by the highlands around the upper waters of the Umpqua; on the cast by the Presidents' range; and on the north by the mountains that run along the southern bank of the Columbia. Its general appearance as seen from the hights, is that of a rolling, open plain, intersected in every direction by ridges of low mountains, and long lines of evergreen timber; and dotted hero and there with a grove of white oaks. The soil is a rich vegetable mould, two or three feet deep, resting on a straunm of coarse gravel or clay. The prairie portions of it are capable of producing, with good cultivation, from 20 to 30 bushels of wheat to the acre; and other small grains in proportion. Corn cannot be raised without irrigation. The vegeta-

bles common to such latitudes yield abundantly, and of the best quality. The uplands have an inferior soil, and are covered with such an enormons growth of pines, cedars and firs, that the expense of clearing would be greatly beyond their value. Those tracts of the second bottom lands, which are covered with timber, might ls worth subduing, but for a species of fern growing on them, which is so difficult to kill as to render them nearly worthless for agricultural purposes.

The eliniate of the country between the Presidents' range and the sea, is very temperate. From the middle of April to the middle of October, the westerly winds prevail, and the weather is warm and dry. Scarcely a drop of rain falls. During the remainder of the year the southerly winds blow continuedly, and bring rains; sometimes in howers, and at others in terrible storms, that continue to pour down incessantly for a number of weeks.

There is searcely any freezing weather in this section of Oregon. Twice within the last forty years the Columbia has been frozen over; but this was chiefly caused by the accumulation of ice from the upper country. The grasses grow during the winter months, and wither to huy in the summer time.

C

(

(

e t

n

t

ti ti

0

I

n

n

te

Δ

iı

р

0

C

8

p tl

c: al

n H

go

n

er ac T

ci pe pe pe

in GN th an fo el re re

The mineral resources of Oregon have not been investigated. Great quantities of hituminous coal have however lscen discovered on Puget's Sound, and on the Willamette. Sult springs also abound : and other fountains highly impregnated with sulplur, soda, iron, & c. are numerous.

There are many wild fruits in the territory that would be very desirable for cultivation in the gar. dens of the States. Among these are a very large and delicious strawberry-the service berry-a kind of whortleberry-and a cranberry growing on bushes 4 or 5 feet in hight. The crab apple, choke cherry, and thornberry are common. Of the wild animals, there are the white tailed, black tailed, jumping and moose deer; the elk; red and black and grey wolf; the black, brown, and grisley bear; the mountain sleep; black, white, red and mixed foxes; heaver, lynxes, martin, ofters, minks, muskrats, wolverines, marmot, cr. mines, woodrats, and the small curled tailed short cared dog, common among the Chippeways.

Of the feathered trike, there are the goose, the brant, several kinds of eranes, the swan, many varieties of the duck, hawks of several kinds, plovers, white cagles, ravens, erows, vultures, thrush, guis, woodpeckers, pheasants, pelicans, partridges, grouse, snowbirds, &c.

In the rivers and lakes are a very superior quality of salmon, brook and salmon trout, surdines, sturgeon, rock cod, the hair seal, &c.; and in the bays and inlets along the coast, are the sea ofter and an inferior kind of oyster.

The trade of Öregon is limited entirely to the operations of the British Hudson Bay Company. A concise account of this association is therefore deemed opposite in this place.

A charier was granted by Charles 2d in 1.70, to certain British subjects associated under the name of "Dhe Indson's Bay Company," in virtue of which they were allowed the exclusive privilege of establishing trading factories on the Hudson's Bay and its tributary rivers. "Soon discr the grant, the company took possession of the territory, and enjoyed its trade without opposition till 1787; when was organized a powerful rival under the title of the "North American Fur Company of Canada." This company was chiefly composed of Canadian-born subjects-men whose native energy and thorough acquaintance with the Indian character, peculiarly qualified them for the dangers and hardships of a fur trader's life in the frozen regions of British America. Accordingly we soon find the Northwesters outreaching in enterprize and commercial importance their less active neighbors of Hudson's Hay; and the jealousies naturally arising between parties so situated, leading to the most barbarous battles, and the sacking and burning each other's posts. This state of things in 1821, arrested the attention of Parliament, and an act was passed consolidating the two companies into one, under the title of "The Hudson's Bay Company."

This association is now, under the operation of their charter, in sole possession of all that tract of country bounded north by the northern Aretic Ocean ; cust by the Davis' Straits and the Atlantie Ocean; south and southwestwardly by the northern boundary of the Canadas and a line drawn through the centre of Lake Superior; thenee northwestwardly to the Lake of the Wood; thence west on the 49th parallel of north latitude to the Rocky Mountains, and along those moun-tains to the 54th parallel; thence westwardly on that line to a point 9 marine leagues from the Pacific Ocean; and on the west by a line commencing at the last mentioned point, and running northwardly parallel to the Pacific ceast till it interrects the 141st parallel of longitude west from Greenwich, Eng., and thence due north to the Arctic Sea.

They have also leased for 20 years, commencing in March, 1810, all of Russian America except the post of Sitka ; the lease renewable at the pleasure of the II. B. C. They are also in possession of Oregon under treaty stipulation between Britain und the United States. Thus this powerful company occupy and control more than one-ninth of the soil of the globe. Its stockholders are British capitalists, resident in Great Britain. From these are elected a board of managers, who hold their meetings and transact their business at "The Hudson's Bay House" in London. This board buy goods and ship them to their territory, sell the furs for which they are exchanged, and do all other business connected with the company's transactions, except the execution of their own orders, the actual business of collecting furs, in their territory. This duty is entrusted to a class of men who are called partners, but who in fact receive certain portions of the annual net profits of the company's business, as a compensation for their services.

These gentlemen are divided by their employers into different grades. The first of these is the Governor-General of all the company's posts in North America. He resides at York Factory, on the west shore of Hudson's Bay. The second class are chief factors; the third, chief traders; the fourth, traders. Below these is another class, called clerks. These are usually younger members of respectable Scottish families. They are not directly interested in the company's profits, but re. ceive an annual salary of £100, food, suitable raging between England and the States-the

clothing, and a body servant, during an apprenticeship of seven years. At the expiration of this term they are eligible to the traderships, factorships, &c. that may be vacated by death or retirement from the service. While waiting for advancement they are allowed from £80 to £120 per annum. The servants employed about their posts and in their journeyings are half-breed Iroquois and Canadian Frenchmen. These they enlist for five years, at wages varying from \$68 to \$80 per annun.

An annual Council composed of the Governor-General, chief factors and chief traders, is held at York Factory. Before this body are brought the reports of the trade of each district ; propositions for new enterprises, and modifications of old ones; and all these and other matters deemed important, being acted upon, the proceedings had thes on and the reports from the several districts are forwarded to the Board of Directors in London, and subjected to its final order.

This shrewd company never allow their terri-tory to be overtrapped. If the annual return from any well trapped district be less in any year than formerly, they order a less number still to be taken, until the beaver and other fur bearing animals have time to increase. The income of the company is thus rendered uniform, and their business perpetual.

The nature and unnual value of the Hudson Bay Company's business in the territory which they occupy, may be learned from the following table, extracted from Bliss' work on the trade and adustry of British America, in 1831 :

adducting of	Third ?		11.14	,					
SELNS.	No.	each	£.	8. 0	1	£.			
Beaver	126,911	43	1	.5	0	158,680	0	0	
Muskrat	.375,731	86	U	- 0	6	9,393	5	6	
Lynx	58,010	64	ti	8	Ð	23,204	0	Ø	
Wolf	5,917	+6	0	8	0	2,378	16	0	
Bear	3,850		1	Ü	0	3,850	0	0	
Fox	8,765	66	0	10	0	4,382	10	0	
Mink		**	0	2	0	929	16	0	
Raccoon		**	0	1	б	24	7	6	
Tails	2,290	**	0	1	11	114	10	0	
Wolverine .			0	а	0	261	12	0	
Deer	615	**	0	3	0	96	15	0	
Weasel	. 31	84	t)	0	6	00	16	0	

£203,316 9 0

Some idea may be formed of the net profit of this business, from the facts that the shares of the company's stock, which originally cost £100, are at 100 per cent premium, and that the dividends range from ten per cent upward, and this too while they are creating out of the net proceeds an immense reserve fund, to be expended in keeping other persons out of the trade.

In 1805 the Missouri Fur Company established a trading-post on the head-waters of the Saptin. In 1806 the North-West Fur Company of Canada established one on Frazer's Lake, near the northern line of Oregon. In March, 1811, the American Pacific Fur Company built Fort Astoria, near the mouth of the Columbia. In July of the same year, a partner of the North-West Fur Company of Canada descended the great northern branch of the Columbia to Astoria. This was the first appearance of the British fur traders in the valleys drained by this river.

On the 16th of October, 1813-while war was

a attest antly, e an enorst the eyond ottom ht be wing

ender

Presi-

From

RCH.

r, the warm Juring winds acs in , that anber

n this forty it this of ice v dur. in the

e not ninous uget's rs also nated

y that

e gar. large rry-a owing apple, 1. Of ۱. black c; red n, and white, in, ot. ot, cr. 1 short ٩.

se, the many kinds, dures. licans,

quality s, sturic bays and an

to the upany. ercfore

1.70, der the a virtue ivilege idson's grant. ry, and

Pacific Fur Company sold all its establishments in Oregon to the North-West Fur Company of Canada. On the 1st of December following, the British sloop.of.war Raccoon, Captain Black com. manding, entered the Columbia-took formal possession of Astoria-and changed its name to Fort George. On the 1st of October, 1818, Fort George. was surrendered by the British Government to the Government of the States, according to a stipulation in the Treaty of Ghent. By the same Treaty, British subjects were granted the same rights of trade and settlement in Oregon as belonged to the citizens of the Republic, for the term of 10 years; under the condition-that as both nations claimed Oregon-the occupancy thus authorized should in no form affect the question as to the title to the country. This stipulation was, by treaty of London, August 6, 1827, indefinitely extended ; under the condition that it should cease to be in force 12 months from the date of a notice of either of the contracting powers to the other, to annul and abrogate it; provided such notice should not be given till after the 20th of October, 1828. And this is the manner in which the British Hudson's Bay Company, after its union with the North-West Fur Company of Canada, came into Oregon.

They have now in the territory the following trading-posts :- Fort Vancouver, on the north bank of the Columbia, 90 miles from the ocean, in latitude 451°, longitude 122° 30'; Fort George, (formerly Astoria,) near the month of the same river ; Fort Nasqually, on Puget's Sound, latitude 47°; Fort Langly, at the cutlet of Fraser's River, latitude 49° 25'; Fort McLaughlin, on the Millbank Sound, latitude 52°; Fort Simpson, on Dundas Island, latitude 5110. Frazer's Fort. Fort James, McLcod's Fort, Fort Chilcotia, and Fort Alexandria, on Frazer's river and its branches between the 51st and 511 parallels of latitude ; Thompson's Fort, on Thompson's river, a tributary of Frazer's river, putting into it in latitude 50° and odd minutes; Kootania Fort, on Flat-bow river; Flathead Fort, on Flathead river; Forts Hall and Boisais, on the Saptin; Forts Colville and Oakanagan, on the Columbia, above its junction with the Saptin ; Fort Nez Perces or Wallawalla, a few miles below the junction ; Fort McKay, at the mouth of the Unipqua river, lati-tude 43° 30', and longitude 124° west.

They also have two migratory trading and trapping establishments of 50 or 60 men cach.— The one traps and trades in Upper California; i the other in the country lying west, south, and east of Fort Hall. They also have a steam-vessel, heavily armed, which rune along the coast, and among its bays and inlets, for the twofold purpose of trading with the natives in places where they have no post, and of outbidding and outselling any American vessel that attempts to trado in those seas. They likewise have five sailing vessels, neasuring from 100 to 500 tons burthen, and anned with cannon, muskets, cutlasses, &c. These are employed a part of the year in various kinds of trade about the coast and the islands of the North Pacific, and the remainder of the time in bringing goods from London, and hearing back the furs for which they are exchanged.

. One of these ships arrives at Fort Vancouver in the spring of each year, laden with coarse wool.

ens, cloths, baizes, and blankets; hardware and entlery; cotton cloths, calicoes, and cotton handkerchiefs; tea, sugar, collce, and cotoa; rice, tobacco, soap, heads, guns, powder, lead, rum, winebrandy, gin, and playing cards; boots, shoes, and ready-made clothing, &c.; also, every description of sea stores, canvas, cordage, paints, oils, chains and chain cables, anchors, &c. Havung discharged these "supplies," it takes a cargo of lumber to the Nandwich Islands, or of flour and goods to the Russians at Sitka or Kamskatka; returns in August; receives the fars collected at Fort Vanceuver, and sails again for England. and

choi

land

vail

the

iga

abu

Its

wou

mu

hov

in t

wa

ing

in (

stru

tra

duc

brig

Md

vas

gre the

tan

low

fro

ble

the

the

bla

wh

Va

hu

fce

ret

me

anı

ant

kin

wit

spi

wi

con felt

Th

ha

do

arr

cle

an

er

ha

Va

tin

co

wł

pla

ed

va

or

It

18

tio

on

the

12

'n

froi

The value of peltrics annually collected in Oregon, by the Hudson Bay Company, is about \$140,000 in the London or New-York market. The prime cost of the goods exchanged for them is about \$20,000. To this must be added the per centage of the officers as governors, factors, &c. the wages and food of about 400 men, the expense of shipping to bring supplies of goods and take back the returns of furs, and two years' interest on the investments. The Company made arrangements in 1839 with the Russians at Sitka and at other ports, about the sea of Kamskatka, to supply them with flour and goods at fixed prices. And as they are opening largo farms on the Cowelitz, the Umpqus, and in other parts of the Territory, for the production of wheat for that market; and as they can afford to sell goods purchased in England under a contract of 50 years' standing, 20 or 30 per cent. cheaper than American merchants can, there seems a certainty that the Hudson's Bay Company will engross the entire trade of the North Pacific, as it has that of Oregon.

Soon after the union of the Northwest and Hudson's Bay Companies, the British Parliament passed an act extending the jurialiction of the Canadian courts over the territories occupied by these fur traders, whether it were "owned" or "claimed by Great Britain." Under this act, certain gentlemen of the fur company were sppointed justices of the peace, and empowered to entertain prosecutions for minor offences, arrest and send to Canada criminals of a higher order, and try, render judgement, and grant exceution in civil suits where the amount in issue should not exceed £200; and in case of non-payment, to imprison the debtor at their own forts, or in the just of Canada.

And thus is shown that the trade, and the civil and criminal jurisdiction in Oregon are held by British subjects; that American critizens are deprived of their own commercial rights : that they are liable to be arrested on their own terntory by officers of British courts, tried in the American domain by British judges, and imprisoned or hung necording to the Laws of the Eritish empire, for acts done within the territorial limits of the Republic.

It has frequently been asked if Oregon will hereafter assume great importance as a thoroughfare between the States and China? The answer is as follows:

The Straits de Fuca and arms of the sea to the eastward of it furnish the only good harbors on the Oregon coast? Those in Puget's Sound offer every requisite facility for the most extensive commerce. Ships beat out and into the straits with any winds of the coast,

and find in summer and winter fine anchorage at short intervals on both shores; and among the islands of the Sound, a safe harbor from the prevailing storms. From Puget's Sound castward, there is a possible route for a rail road to the navigable waters of the Missouri; flanked with an abundance of fuel and other necessary materials. Whether it Its length would be about 600 miles. would answer the desired end, would depend very much upon the navigation of the Missouri. As however the principal weight and bulk of cargoes in the Chinese trade would belong to the homeward voyage, and as the lumber used in constructing proper boats on the upper Missouri would sell in Saint Louis for something like the cost of construction, it may perhaps be presumed that the trade between China and the States could be conducted through such an overland communication.

The first day of the winter months came with bright skies over the beautiful valleys of Oregon. Mounts Washington and Jefferson reared their vast pyramids of ice and snow among the fresh green forests of the lower hills, and overlooked the Willamette, the lower Columbia and the distant sea. The herds of California cattle were lowing on the meadows, and the flocks of sheep from the Downs of England were scampering and bleating around their shepherds on the plain ; and the plane of the carpenter, the adze of the cooper, the hammer of the tinman, and the anvil of the blacksmith within the pickets, were all awake when I arose to breakfast for the last time at Fort Vancouver. The beauty of the day and the busy hum of life around me, accorded well with the feelings of joy with which I made preparations to return to my family and home. And yet when I met at the table Dr. McLaughlin, Mr. Douglass, and others with whom I had passed many pleas-ant hours, and from whom I had received many kindnesses, a sense of sorrow mingled strongly with the delight which the occasion naturally inspired. I was to leave Vancouver for the Sandwich Islands, and see them no more. And I confess that it has seldom been my lot to have felt so deeply pained at parting with those whom I had known so little time. But it became me to hasten my departure; for the ship had dropped down to the mouth of the river, and awaited the arrival of Mr. Simpson, one of the company's clerks, Mr. Johnson, an American from St. Louis, and myself. And while we were making the lower mouth of the Willamette, the reader will perhaps be amused with the sketch of life at Fort Vancouver.

Fort Vancouver is, as has been already in. timated, the depot at which are brought the furs collected west of the Rocky Mountains, and from which they are shipped to England; and also the place at which all the goods for the trade are landed ; and from which they are distributed to the various posta of that territory by vessels, batteaux or pack animals, as the various routes permit .--was established by Governor Simpson in 1824, as the great centre of all commercial operations in Oregon; is situated in a beautiful plain on the north bank of the Columbia, 90 miles from the sea, in latitude 451° north, and in longitude 122° west; stands 400 yards from the waterside. The noble river before it is 1670 yards wide, and from 5 to 7 fathoms in depth; the whole sur!

rounding country is covered with forests of pine, cedar and fir, &c., interspersed here and there with small open spots; all overlooked by the vast snewy pyramids of the President's Range, 35 miles in the east.

The fort itself is an oblong square 250 yards in length, by 150 in breadth, enclosed by pickets 20 feet in hight. The area within is divided into two courts, around which are arranged 35 wooden buildings, used as officers' dwellings, lodging apartments for clerks, storehouses for furs, goods and grains; and as workshops for carpenters, blacksmiths, coopers, tinners, wheelwrights, &c. One building near the rear gate is occupied as a school house; and a brick structure as a powder magazine. The wooden buildings are construct. ed in the following manner. Posts are raised at convenient intervals, with grooves in the facing sides. In these grooves plank are inserted hori. zontally; and the walls are complete. Rafters raised upon pletes in the usual way, and covered with boards, form the roofs.

Six hundred yards below the fort, and on the bank of the river, is a village of 53 wooden houses, generally constructed like those within the pickets. In these live the company's servants .-Among them is a hospital, in which those of them who become diseased are humanely treated .--Back and a little east of the fort, is a barn containing a mammeth threshing machine ; and near this are a number of long sheds, used for storing grain in the sheaf. And behold the Vancouver farm, stretching up and down the river-3,000 acres, fenced into beautiful fields-sprinkled with dairy houses, and herdsmen and shepherds' cottages! A busy place is this. The farmer on horse. back at break of day, summons 100 half-breeds and Iroquois Indians from their cabins to the fields. Twenty or thirty ploughs tear open the the generous soil; the sowers follow with their aced-and pressing on them come a dozen harrows to cover it. And thus thirty or ferty acres are planted in a day, till the immense farm is un. der crop. The season passes on-teeming with daily industry, until the harvest waves on all these fields. And then sickle and hoe glisten in tircless activity to gather in the rich reward of .nis toil ;- the food of 700 people at this post, and of thousands more at the posts on the deserts in the east and north. The saw mill, too, is a scene of constant toil. Thirty or forty Sandwich Islanders are felling the pines and dragging them to the mill; sets of hands are plying two gangs of saws by night and day. Three thousand feet of lumber per day-900,000 feet per annum; constantly being shipped to foreign ports. The grist mill is not idle. It must furnish

The grist mill is not idle. It must furnish bread stuff for the posts, and the Russian market in the northwest. And its deep music is heard daily and nightly holf the year.

But we will enter the fort. The blacksmith is repairing ploughsharce, harrow teeth, chains, and mill irons; the tinman is making cups for the Indians, and camp kettles, &c.; the wheelright is making wagens, and the wood parts of ploughs and harrows; the carpenter is repairing houses and building new ones; the cooper is making barrels for pickling salmon and packing furs; the elerks are posting books, and preparing the annual returns to the board in Londen; the sales7

go of r and atka ; ed at н. Oreabout arket. them d the ctors, h, the goods vears' made Sitka atka. rices. Cow-Terrirket ; ed in iding, mer-Hud. trade m. t and ment f the cd by l" or act, e sp. red to arrest order, ution hould ment, in the civil ild by: re dethey: ry by

and

hand-

e, to-

wine.

, and

scrip.

oila.

nving

hung hung c, for e Re-

i will oughic ane sea

good e in ty for it out coast,

men are receiving beaver and dealing out goods. But hear the voices of those children from the school house ! They are the half-breed offspring of the gentlemen and servants of the company, educated at the company's expense, preparatory to being apprenticed to trades in Canada. They learn the English larguage, writing, arithmetic, and geography. The gardener, too, is singing out his honest satisfaction, as he surveys from the northern gate ten acres of apple trees laden with fruit-his bowers of grape vines-his beds of vegetables and flowers. The bell rings for dinner ; we will see the " Hall " and its convivialities.

The dining hall is a spacious room on the second floor, eciled with pine above and at the sides. In the south west corner of it is a large close stove, sending out sufficient caloric to make it comfortable.

At the end of a table 20 feet in length stands Governor McLaughlin-directing guests and gentlemen from neighboring posts to their places; and chief traders, traders, the physician, clerks, and the farmer, slide respectfully to their places, at distances from the Governor corresponding to the dignity of their rank in the service. Thenks are given to God, and all are seated. Roast beef and pork, boiled mutton, baked salmon, boiled ham; beets, carrots, turnips, cabbage and potatoes, and wheaten bread, are tastefully distributed over the table among a dinner set of elegant Queen's ware, burnished wish glittering glasses and decanters of various colored Italian wines. Course after course goes round, and the Governor fills to his guests and friends; and each gentleman in turn vies with him in diffusing around the board a most generous allowance of viauds, wines, and warm fellow feeling. The cloth and wines are removed together, eigars are lighted, and a strolling smoke about the premises, enlivened by a courteous discussion of some mooted point of natural history or politics, closes the ceremonies of the dinner hour at Fort Vancouver.

These are some of the incidents of life at Vancouver. But we moor on the lower point of Wappatoo Island, to regale ourselves with food and fire. This is the highest point of it, and is said never to be overflown. A bold rocky shore, and the water deep enough to float the largest vessels. indicate it a site for the commercial mart of the island. But the southern shore of the river, a half mile below, is, past a doubt, the most important point for a town site on the Columbia. It lies at the lower month of the Willamette-the natural outlet of the best agricultural district of Oregon. It is a hillside of gentle aeclivity, co. vered with pine forests. There is a gorge in the mountains through which a road from it to the prairies on the south can easily be constructed. At this place the H. B. Company have creeted a house, and occupy it with one of their servants.

Having eaten our cold lunch, we left Wappatoo Island to the dominion of its wild hogs, and took again to our boat. It was a drizzly, cheerless day. The clouds ran fast from the southwest, and obseured the snu. The wind fell in irregular gusts upon the water, and made it difficult keep. ing our boat afloat. But we had a sturdy old Sandwich Islander at one oar, and some four or five able-bodied Indians at others, and despite below the Cowclitz. Thus far below Vancouver, the Columbia was generally more than 1,000 yards wide, girded on either side by mountains rising, very generally, from the water side, 2,000 or 3,000 feet in height, and covered with dense forests of pine and fir. These mountains are used by the Chenooks as burial places. During the epidemic fever of 1832, which almost swept this portion of the Columbia valley of its inhabitants, vast numbers of the dead were placed among them. They were usually wrapped in skins, placed in canoes, and hung to the boughs of trees 6 or 8 feet from the ground. Thousands of these were seen.

They hung in groups near the water side. One of them had a canoe inverted over the one containing the dead, and lashed tightly to it. We were often driven close to the shore by the heavy wind, and always noticed that these sepulchral canoes were perforated at the bottom. I was informed that this is always done for the twofold purpose of letting out the water which the rains may deposite in them, and of preventing their

ever being used again by the living. The 3d was a blustering day. The southerly winds drove in a heavy tide from the Pacific, and lashed the Columbia into foam; but by keeping under the windward shore, we made steady pro-gress till sunset, when the increased expanse of the river indicated that we were about 15 miles from the sea. The wind died away, and we pushed on rapidly; but the darkness was so great that we lost our course, and grounded upon a sandt ar three miles to the north of Tongue Point. After considerable trouble, we succeeded in get. ting off, steered to the northern shore, and in half an honr were again in deep water. But "the ship-the ship," was on every tongue. Was it above or below Tongue Point? If the latter, we could not reach it that night, for the wind freshened again every instant, and the waves grew angry and fearful, and dashed into the boat at every sweep of the paddles. Wo were beginning to calculate our prospects of another hour's breathing when the shadowy ontline of the ship was brought between us and the open horizon of the month of the river, a balf mile below us. The oars struck fast and powerfully now, and the frail boat shot over the whitehed waves for a few minutes, and lay dancing and surging under the ice of the noble "Vancouver." A rope was hastily thrown us, and we stood upon her beautife deck, manifestly barely saved from a watery grave. For now the sounding waves broke awfully all around us. Captain Dumean received us very kindly, and introduced us immediately to the cordial hospitalities of his cabin. The next morning we dropped down to Astoria, and anchored 100 yards from the shore. The captrin and passengers landed about 10 o'clock ; and as 1 feit peculiar interest in the spot, immortalized no less by the genius of Irving than the enterprise of John Jacob Astor, I spent my time very indus. trionsly in exploring it.

The site of this place is three quarters of a mile above the point of land between the Columbia and Clatsop Bay. It is a hillside, formerly co. vered with a very heavy forest. The space that has been cleared may amount to four acres. It is winds and waves, slept that night a dozen miles rendered too wet for cultivation by numberlees

springs bursting from the surface. The back ground is still a forest rising over lofty hills; in the foreground is the Columbia, and the broken pine hills of the opposite shore. The Pacific opens in the west.

Astoria has passed away; nothing is left of its buildings but an old hatten cedar door; nothing remaining of its basicions and pickets, but a half dozen of the latter, tottering among the underbrush. While scrambling over the grounds, we came upon the trunk of an immense tree, long since prostrated, which measured between six and seven fathoms in circumference. No information could be obtained as to the length of time it had been decaying.

The Hudson's Bay Company are in possession, and call the post Fort George. They have creeted three log buildings, and occupy them with a clerk, who acts as a telegraph keeper of events at the mouth of the river. If a vessel arrives, or is seen laying off and on, information of the fact is sent to Vancouver, with all the rapidity that can be extracted from arns-rad paddles.

This individual also earries on a limited trade with the Chenook and Chatsop Indians. And such is his influence over them, that he beers among the company's gentlemen the very distinguisled title of "King of the Chenooks." He is a fine, lusty, companionable fellow, and I am disposed to believe, wears the crown with quite as little injury to his subjects as to himself.

In the afternoon we bade adieu to Astoria, and dropped down toward Cape Disappointment.-The channel of the river runs from the fort in a northwestern direction to the point of the Cape, and thence close under it in a southwesterly course the distance of four miles, where it crosses the bar. The wind was quite baffling while we were crossing to the northern side ; and we consequently began to anticipate a long residence in Baker's Bay. But as we neared the Cape, a delightful breeze sprang up in the east, filled every sail, and rushed the stately ship through the heavy seas and swells most merrily. The lead is dipping, and the sailors are chanting each measure as they take it ; we approach the bar ; the soundings decrease; every shont grows more and more awful! the keel of the Vancouver is within fifteen inches of the bar ! Every breath is suspended. and every eye fixed on the leads, as they are quickly thrown again ! They sink ; and the chant for five fathoms enables us to breathe freely. We have passed the bar; and Captain Duncan grasps his passengers by the hand warmly, and congratulates them at having escaped being lost in those wild waters, where many a noble ship and brave heart have sunk together and forever.

Off the mouth of the Columbia—on the deep, long awells of the Pacific seas. The rolling surges boom along the mountainous shores! Up the vale 100 miles the white pyramid of Mount Wushington towers above the clouds, and the green forests of Lower Oregon! That seene I shall never forget. It was too wild, too uncurtily to be deseribed. It was seen at sunset; and a night of horrid tempest shut in upon this, the author's last view of Oregon.

The following abstract of Commander Wilkes' Report on Oregon came to hand while this work was in press, and the author takes great pleasure in appending it to his work. Mr. Wilkes' statistics of the Territory, it will be seen, agree in all essential particulars with those given on previous pages. There is one point only of any importance that needs to L3 named, in regard to which truth requires a protest ; and that is contained in the commander's concluding remarks. It will be seen on reference to ihem, that the agricultural capabilitics of Oregon are placed above those of any part of the world beyond the tropics. This is a most surprising conclusion ; at war with his own account of the several sections which he visited, and denied by every intelligent man living in the territory. What ! Oregon, in this respect, equal to California, or the Valley of the Mississippi ! This can never be until Oregon be blessed with a vast increase of productive soil, and California and our own unequalled Valley be greatly changed.

Extracts from the Report of Lieu enant Wilkes to the Sceretary of the Nacy, of the examimation, by the Exploring Expedition, of the Oregon Territory.

The Territory embraced under the name of Oregon, extends from latitude 42° north to that of 542-40' oreth, and west of the Rocky Mountains. Its natural boundaries, were they attended to, would confine it within the above geographical boundaries.

On the east it has the range of Rocky Mountains along its whole extent; on the south those of the Klannet range, running on the parallel of 42° , and dividing it from California; on the west the Pacific Ocean; and on the north the western trend of the Rocky Mountains, and the chain of lakes neur and along the parallels of 54° and 55° north, dividing it from the British territory. It is remarkable that, within these limits, all the rivers that flow through the Territory take their rise.

The Territory is divided into three natural belts or sections, viz:

1st. That between the Pacific Ocean and Cascade Mountains, (President's range) or Western section;

2d. That between the Cascade mountains and Blue mountain range, or middle section;

3d. That between the Blue and Rocky Mountain chains, or castern section.

And this division will equally apply to the soil, climate, and productions.

The moundain ranges run, for the most part, in parallel lines with the coast, and, rising in many places above the snow line, there found to be 5,500 feet,) would naturally produce a difference of temperature between them, and also affect their productions.

Our surveys and explorations were enfined, for the most part, to the two first, elaining more interest from being less known, and more in accordance with my instructions.

MOUNTAINS .- The Caseade range, or that near

ouver, 0 yards rising, 000 or use foe used ng the pt this itants, among skins, of trees f these

One c con-. We heavy ulchral was intwofold c rains g their

utherly ic, and ceping dy proanse of 5 miles and we o great upon a Point. in get. in half t "the Was it ter, we d freshrew ant every ing to eathing p was of the The • nd the 'a few der the as has autifd waterv ke aw. ived us tely to e next nd ancaptrin nd as] ized no

a mile Jumbia rly coce that . It is berlees

prise of

indus.

est the coast, runs from the southern boundary, on a parallel with the sea coast, the whole length of the Territory, north and South, rising, in many places, in high peaks, from 12,000 to 14,000 feet above the level of the sea, in regular cones.— Their distance from the coast line is from 100 to 150 miles, and they almost interrupt the communication between the sections, except where the two great rivers, the Columbia and Frazer's force a passage through them.

There are a few mountain passes, but they are difficult, and only to be attempted late in the spring and summer.

A small range (the Claset) lies to the northward of the Columbia, between the coast and the waters of Puget's Sound, and along the strait of Juan de Fuca. This has several high peaks, which rise above the snow line, but, from their proximity to the sca, they are not at all times covered.

Their general direction is north and south, but there are many spurs or offsets that cause this portion to be very rugged.

The Blue mountains are irregular in their course, and occasionally interrupted, but generally trend from north by cast to northeast, and from south to southwest.

In some parts they may be traced as spurs or offsets of the Rocky Mountains. Near the southern boundary they unite with the Klamet range, which runs cast and west from the Rocky Mountains.

The Rocky Mountains are too well known to need description. The different passes will, however, claim attention hereafter. North of 48° the ranges are nearly parallel, and have the rivers flowing between them.

Istaxos.—Attached to the Territory are groups of Islands, bordering its northern cosst. Among these are the large islands of Vancouver and Washing on or Queen Charlotte; the former being 260 miles in length and 50 in width, containing about 15,000 square miles, and the latter 150 miles in length and 30 in breadth, containing 4,000 square miles.

Though somewhat broken in surface, their soil is said to be well adapted to agriculture.

They have many good harbors, and have long been the resort of those engaged in the fur trade; it they enjoy a mild and salubirons climate, and have an abundance of fine fish frequenting their waters, which are taken in krge quantities by tho natives. Coal of good quelity is found, specimena of which I obtained. The Hudson's Bay Company have made a trial of it, but, owing to its having been taken from near the surface, it was not very highly spoken of. Veins of minerals are also said to exist by those acquainted with these islands.

They both appear to be more densely inhabited than other portions of the Territory. The natives are considered a treacherous race, particularly those in the vicinity of Johnson's straits, and are to be closely watched when dealing with them.

At the southeast end of Vancouver's there is a small archipelago of islands, through which the canal do Arro runs. They are for the most part uninhabited, well wooldd, and composed of granite and pudding stone, which appear to bo the

prevailing rock to the northward of a line east from the strait of Juan de Fuea. They are generally destitute of fresh water, have but few anchorages, and strong currents render navigation among them difficult.

The islands nearcr the main land, called on the maps Pitt's Banks, or the Prince Royal islands, are of the same character, and are only occasionally resorted to by the Indians, for the purpose of fishing.

The coast of the main land, north of the parallel of 49°, is broken up by numerous inlets called canals, having perpendicular sides, and very deep water in them, affording no harbors, and but few commercial inducements to frequent them.

The land is equally cut up by spurs from the Cascade range, which here intersects the country in all directions, and prevents its adaptation for agriculture.

Its value is principally in its timber, and it is believed that few if any countries can compare with it in this respect.

There is no part on this coast where a settlement could be formed between Frazer's river, or 49° north, and the northern boundary of 54° 40' north, that would be able to supply its own wants.

The Hudson's Bay Company have posts within this section of the country—Fort McLaughlin, in Milbank sound, in latitude 52° 10' north, and Fort Simpson, in latitude 54° 30' north, within Dundas island, and at the entrance of Chatham sound; but they are only posts for the fur trade of the coast, and are supplied twice a year with provisions, &c.

It is believed that the company have yet no establishment on any of the islands; but I understood it was in contemplation to make one on Vancouver's island, in the vicinity of Nootka Sound, or that of Clyoquot.

Owing to the dense fogs, the coast is extremely dangcrous; and they render it at all times difficult to spytoach and navigate along. The interior of this portion of the Territory is traversed by the three ranges of mountains, with the several rivers which take their rise in them, and is probably unequalled for its ruggedness, and, from all accounts, incapable of any thing like cultivation.

'The Columbia in its trend to the westward, along the parallel of 48°, cuts off the central or Blue mountain range, which is not again met with until on the parallel of 45°. From 45° they trend away to the southward and westward, until they fall into the Klaniet range. This latter portion is but partially wooded.

Rivers.—'The Čolumbia claims the first notice. Its northern branch takes its rise in the Rocky mountains in latitude 50° north, horgitude 116° west; from thence it pursues a northern route to near McGillivary's Pass, in the Rocky mountains. At the boat encampnent the river is 3,600 feet above the level of the sca, (here it receives two small tributaries, the Cance river and that from the Committee's Punch Bowl;) from thence it turns south, having some obstructions to its safe navigation, and receiving many tributaries in its conres to Colville, among which see the Kootanie, or Flat Bow, and the Flat Head or Clarke river from the east, and that of Colville from tho west.

This great river is bounded thus far on its course by a range of high mountains, well-wooded, and in places expands into a line of lakes before it reaches Colville, where it is 2,049 feet above the level of the sea, having a fall of 550 feet in 220 miles. To the south of this it trends to the westward, receiving the Spokan river from the east, which is not navigable, and takes its rise in the Lake of Cour d'Alene. Thence it pursues a westerly course for about 60 miles, receiving several smaller streams, and at its bend to the south it is joined by the Okanagan, a river that has its source in a line of lakes, affording canoe and boat navigation for a considerable extent to the northward.

The Columbia thence passes to the southward until it reaches Wallawalla, in the latitude of 45° a distance of 166 miles, receiving the Piscous, Y'Akama, and Point de Boise, or Entyatecoom, from the west, which take their rise in the Cas. cade range, and also its great southeastern branch, the Saptin or Lewis, which has its source in the Rocky mountains, near our southern boundary, and brings a large quantity of water to increase the volume of the main stream. The Lewis is not navigable, even for canoes, except in reaches. The rapids are extensive and of frequent occur. rence. It generally passes between the Rocky mountain spurs and the Blue mountains. It receives the Koos-koos-ke, Salmon, and several other rivers, from the east and west-the former from the Rocky mountains, the latter from the Blue mountains-and, were it navigable, would much facilitate the intercourse with this part of the country. Its length to its junction with the Co. lumbia is 520 niles.

The Columbia at Wallawalla is 1,286 feet above the level of the sea, and about 3,500 feet wide ; it now takes its last turn to the westward, receiving the Umatilla, Quisnel's, John Day's, and de Chute rivers from the south, and Cathlatate's from the north, pursuing its rapid course of 80 miles, previous to passing through the range of Cascade mountains, in a series of falls and rapids that obstruct its flow, and form insurmountable barriers to the passage of boats by water during the floods. These difficulties, however, are overcome by portagea.

From thence there is still-water navigation for forty miles, when its course is again obstructed by rapids.

Thence to the ocean, 120 miles, it is navigable for vessels of 12 feet draught of water at the lowest state of the river, though obstructed by many sand-bars.

In this part it receives the Willamette from the south, and the Cowelitz from the north. The former is navigable tor small vessels 20 miles, to the mouth of the Klackamus, three miles below its falls; the latter cannot be called navigable except for a small part of the year, during the floods, and then only for canoes and barges.

The width of the Columbia, within 20 miles of its mouth, is much increased, and it joins the ocean between Cape Disappointment and Point Adams, forming a sand-spit from each by deposit, and causing a dangerous bar, which greatly impedes its navigation and entrance.

of Canoe river, taking a northwesterly course of 80 miles; it then turns to the southward, receiv. ing the waters of Stuart's river, which rises in a chain of lakes near the northern boundary of the Territory.

It then pursues a southerly course, receiving the waters of the Chileotin, Pinkslitsa, and several smaller streams, from the west, and those of Thompson's river, Quisnell's, and other streams, from the cast, (these take their rise in lakes, and are navigable in canoes, by making portagea;) and under the parallel of 49° it breaks through the Cascade range in a succession of falls and rapids, and, after a westerly course of 70 miles, it empties into the Gulf of Georgia, in the latitude of 49° 07' north. This latter portion is navigable for vessels that can pass its bar drawing 12 feet water; its whole length being 350 miles.

The Chikcelis is next in importance. It has three sources among the range of hills that intersect the country north of the Columbia river .---After a very tortuous course, and receiving some small streams issuing from the lakes in the high ground near the head-waters of Hood's canal and Puget's Sound, it disembogues in Grey's harbor ; it is not navigable except for canoes ; its current is rapid, and the stream much obstructed.

To the south of the Columbia there are many small streams, but three of which deserve the name of rivers : the Umpqua, Too-too-tut-na, or Rogues' river, and the Klamet, which latter empties into the ocean south of the parallel of 42 degrees. None of these form harbors capable of receiving a vessel of more than eight feet draught of water, and the hars for most part of the year are impassable from the surf that sets in on the coast. The character of the great rivers is pecuhar-rapid and sunken much below the level of the country, with perpendicular banks; indeed they are, as it were, in trenches, it being extremely difficult to get at the water in many places, owing to the steep basaltic walls; and during the rise they are in many places confined by dalles, which back the water some distance, submerging islands and tracts of low prairie, giving the appearance of extensive lakes.

LAKES .- There are in the various sections of the country many lakes. The Okanagan, Stuart's, Quisnell's, and Kamloop's are the largest in the northern section.

The Flat Bow, Cour d'Alène, and Kulluspelm, in the middle section, and these forming the headwaters of the large rivers in the eastern section.

The country is well watered, and there are but few places where an abundance of water, either from rivers, springs, or rividets, cannot be obtuined.

The smaller lakes add much to the picturesque heauty of the country. They are generally at the headwaters of the smaller streams. The map will point out more particularly their extent and locality.

HARBORS .- All the harbors formed by the rivers on the sea coast are obstructed with extensivo sand bars, which make them difficult to enter. The rivers bring down large quantities of sand, which is deposited on meeting with the ocean, causing a gradual increase of the impediments Frazer's river next claims attention. It takes already existing at their mouths. None of them its rise in the Rocky mountains, near the source can be deemed safe ports to enter. The entrance

ie east re gen. ew nn. gation

led on val isl. nly oc. ne pur-

paral. called y deep ut few

om the ountry on for

nd it is ompare

settlever, or 4º 40' wants. within hlin, in h, and within atham radeof

no es. under. one on Vootka

th pro-

treme. les dif. ie inteversed e seve. and is ultiva.

tward, ral or n met ° they l, until cr por.

notice. Rocky 116 ute to ataina. 0 feet s two from nce it a safe in ite Kootake riv. n tho

to the Columbia is impracticable two-thirds of the year, and the difficulty of leaving is equally great.

The north sands are rapidly increasing, and extending further to the southward. In the memory of several of those who have been longest in the country, Cape Disappointment has been encroached upon some hundred feet by the sea, and, during my short experience, nearly half an acre of the middle sands was washed away in a few days. These sands are known to change every season.

The exploration made of the Clatsop or South channel, it is believed, will give more safety to vessels capable of entering the river. The depth of water on the bur seems not to have changed, though the passage has become somewhat narrow.

Grey's harbor will admit of vessels of light draught of water, (10 feet.) but there is but little room in it on account of the extensive mud and sand fints. A survey was made of it, to which I refer for particulars.

This, however, is not the case with the harbors formed within the straits of Juan de Fuca, of which there are many; and no part of the world affords finer inlund sounds or a greater number of Inarbors than can be found here, capable of receiving the largest class of vessels, and without a danger in them that is not visible. From the rise and fail of the tides, [18 fect,] all facilities are afforded for the creetion of works for a great maritime nation. For further information, our extensive surveys of these waters are referred to.

CLIMATE.—That of the western section is mild throughout the year—neither experiencing the cold of winter nor the heat of summer. By my experiments, the mean temperature was found to be 54° of Fahrenheit.

The prevailing winds in the summer are from the northward and westward, and in the winter from the southward and westward and southeast, which are tempestuous. The winter is supposed to last from December to February ; rains usually begin to fall in November and last till March, but they are not heavy though frequent.

Snow sometimes falls, but it seldom lies over three days. The frosts are early, occurring in the latter part of August; this, however, is to be accounted for by the proximity of the mountains. A mountain or easterly wind invariably causes a great fall in the temperature; these winds are not frequent. During the summer of our operations, I found but three days noted of casterly winds.

The nights are cold, and affect the 'vegetation so far that 'Indian corn will not ripen. Fruit trees blosson early in April at Nisqually and Vancouver ; and at the former place on the 12th of May peas were a foot high, strawherries in full blosson, and salad had already gone to seed.

The mean hight of the barometer during our stay at Nisqually was 30.046 inches, and of the thermometer 66° 58. Fahrenheit. The thermometer at 4 A. M. on the 4th of July was at 50° Fahrenheit, and on the same day at 2 P. M. 90° Fahrenheit. The lowest degree was 39° at 4 A. M. May 22d, and at 5 P. M. of the same day the temperature was 32° of Fahrenheit.

From June to September, at Vancouver, the mean hight of the barometer was 30.32 inches, and of the thermometer 66° 33' of Fahrenheit. Outof 106 days 76 were fair, 19 cloudy, and 11 rainy. The rains are light; this is evident from

the hills not bring washed, and having a sward to their tops, although of great declinity. ri

dl

tl

n

a

g

"

ν

a

ť

t

o

a

p

The second or middle section is subject to droughts. During the summer the atmosphere is much drier and warmer, and the winter much coller than in the western section. Its extremes of heat and cold are more frequent and greater, the mercury at times falling as low as minus 18° of Fahrenheit in the winter, and rising to 180° in the shade in summer; the duily difference of temperature is about 40° Fahrenheit. It hus, however, been found extremely salubrious, possessing a pure and headthy air.

The stations of the missionaries and posts of the Hudson Bay Company have afforded me the means of obtaining information relative to the elimate. Although full data have not been kept, yet these observations afford a tolerably good knowledge of the weather.

In summer the utmosphere is cooled by the strong westerly breezes, which replaced the vacuum produced by the heated prairie grounds. No dews fall in this section.

The climate of the third or castern section is extremely variable. The temperature during the day, differing from 50° to 60°, renders it unfit for agriculture, and there are but few places in its northern part where the climate would not effectually put a stop to its ever becoming settled.

In each day, from the best accounts, one has all the changes incident to spring, summer, autumm, and winter. There are places where small farms might be located, but they are few in number.

Som.—That of the first or western section varics in the northern parts from a light brown loam to a thin vegetable earth, with gravel and sand as a sub-soil; in the middle parts from a rich heavy loam and unctuous clay to a deep heavy black loam on a trap rock; and in the southern the soil is generally good, varying from a black vegetable loam to decomposed basalt, with stiff clay, and portions of loose gravel soil. The hills are generally basalt, and stone, and state.

Between the Unpqua and the boundary the rocks are primitive, consisting of taleon slate, hornblende, and grannite, which produce a gritty and poor soil; there are, however, some places of rich prairie covered with oaks.

The soil of the record or middle section is for the most part a light sandy loam, in the valleys rich alluvial, and the hills are generally barren.

The third ∞ stern section is a rocky, broken, and barren country. Stopendous mountain spurs traverse it in all directions, affording little level ground; snow lies on the mountains nearly if not quite the year through.

AGRICULTURE, PRODUCTIONS, &C.—The first section, for the most part, is a well-timbered country; it is intersected with the spurs or offsets from the Cascade mountains, which render its surface much broken: these are covered with a dense forest. It is well watered, and communication between the northern, southern, and middle parts is difficult, on account of the various rivers, spurs of mountains, &c.

The timber consists of pines, firs, spruce, oaks, (red and white,) asl, arbutus, arbor vite, eedar, poplar, maple, willow, cherry, and tew, with a close undergrowth of bazel, rubus, roses, &c. The

a sward

bject to phere is r much xtremes greater. nus 18º to 180° rence of It has, us, poa-

posts of me the to the en kept, y good

by the the vaids. No

ection is ring the at unfit cs in its effectu-

one has ner, attre small in num-

tion vavn loam sand as heavy y black the soil getable ay, and e gene.

lary the n slate, a gritty laces of

n is for valleys rren. broken, n spurs le fevel y if not

ie first l coun. ts from surface i dense ication le parta , spurs

, oaks, cedar, with a :. The richest and best soil is found on the second or middle prairie, and is best adapted for agriculture, the high and low being excellent for pasture land.

The line of woods runs on the east side, and near the foot of the Cascade range. The elimate und soil ure admirably adapted for all kinds of grain, wheat, ryc, oats, barley, peas, &c. Indian corn does not thrive in any part of this territory where it has been tried. Many fruits appear to succeed well, particularly the apple and pear .-Vegetables grow exceedingly well, and yield most abundantly.

The surface of the middle section is about one thousand feet above the level of the first or western section, and is generally a rolling prairie country. That part lying to the north of the parallel of 48° is very much broken with mountain chains and rivers, consequently barren and very rugged. From the great and frequent changes in its temperature, it is totally unfit for agriculture, but is well supplied with game of all the kinds that are

found in the country. The mountain chains on the parallel of 48° are cut off by the Columbia as before stated. leaving an extensive rolling country in the centre of the Territory, which is well adapted for grazing.

The southern part of this section is destitute of timber or wood, unless the worm wood (artimesia) may be so called. To the northward of the parallel of 49° it is covered with forests. Wheat and other grains grow well in the bottoms, where they can be irrigated. The soil in such places is rich, and capable of producing abrost any thing.

The missionaries have succeeded in raising good crops. Stock succeeds here even better than in the lower country. Notwithstanding the severe cold, the eattle are not housed, nor is provender laid in for them, the country being sufficiently supplied with fodder in the natural hay that is abundant every where on the prairie, which is preferred by the cattle to the fresh grass at the bottoms.

No attempts at agriculture have been made in the third section, except at Fort Fall. The small grains thrive tolerably well, togeti. " with vegetables, and a sufficient quantity has been obtained to supply the wants of the post.

The ground is well adapted for grazing in the prairies, and, despite its changeable climate, stock is found to thrive well and endure the severity of the winter without protection.

This section is exceeding dry and arid, rains seldom falling, and but little snow. The country is partially timbered, and the soil much impregnated with salts. The missionary station on the Kooa koos.ke, near the western line of this sec. tion, is thought by the missionaries to be a wet climate.

The soil along the river bottoms is generally alluvial, and would yield good crops, were it not for the overflowing of the rivers, which check and kill the grain. Some of the finest portions of the land are thus unfitted for cultivation; they are generally covered with water before the banks are overflown, in consequence of the quick sands that exist in them, and through which the water percolates.

The rivers of this Territory afford no fertilizing properties to the soil, but, on the contrary, are des. soil in many places is very good, is yet so heavily titute of all substances. The temperature of the timbered as to make it, in the present state ' ? the

Columbia in the latter part of May was 42°, and in September 68°.

The rise of the streams flowing from the Cascade mountains takes place twice a year, in Feb. mary and November, from the rains; that of the Columbia in May and June, from the melting of the snows. Sometimes the rise of the latter is very sudden, if heavy rains occur at that period ; but usually it is gradual, and reaches its greatest hight from the 6th to the 15th of June. Its perpendicular rise is from 18 to 20 feet at Vancouver, where a line of embankment has been thrown up to protoct the lower prairie ; but it has been generally flooded, and the crops in most esses destroyed. It is the intention to abandon its cultivation, and devote it to pasturage.

The greatest rise in the Willamette takes place in February; and I was informed that it rose sometimes 20 to 25 feet, and quite suddenly, but soon subsides. It occasionally causes much damage.

Both the Willamette and Cowelitz are much swollen by the backing of their waters during the hight of the Columbia, and all their lower grounds submerged. This puts an effectual bar to their prairies being used for any thing but pasturage, which is fine throughout the year, excepting in the season of the floods, when the eattle are driven to the high grounds.

My knowledge of the agriculture of this Territory, it will be well to mention, is derived from visits made to the various settlements, except Fort Langley and Fort Hall.

The Indians on the different islands in Puget's Sound and Admiralty inlet cultivate potatoes principally, which are extremely fine and raised in great abundance, and now constitute a large portion of their food.

At Nisqually the Hudson Bay Company had fina crops of wheat, oats, peas, potatoes, &c. The wheat, it was supposed, would yield fifteen bushels to the acre. The farm has been two years under cultivation, and is principally intended for a graz-ing and dairy farm. They have now seventy milch cows, and make butter, &c., to supply their contract with the Russians.

The Cowelitz farm is also in the western section, the produce of wheat is good-about twenty bushels to the acre. The ground, however, has just been brought under cultivation. The company have here 600 acres, which are situated on the Cowelitz river, about thirty miles from the Columbia, and on the former are about creeting a saw and grist mill. The farm is finely situated, and the harvest of 1811 produced 7,000 bushels of wheat.

Several Canadians are also established here, who told me that they succeeded well with but little work. They have erected buildings, live comfortably, and work small farms of 50 acres.

I was told that the stock on these farms did not thrive as well as elsewhere. There are no low prairie grounds on the river, in this vicinity, and it is too far for them to resort to the Kamas plains, a fine grazing country, but a few miles distant. The wolves make sad depredations with the increase of their flock, 'f not well watched.

The hilly portion of the country, although ita

country, valueless; this is also the case with many fine portions of level ground. There are, however, large tracts of fine prairie, suitable for cultivation, and ready for the plough.

The Willamette valley is supposed to be the finest portion of the country, though I am of opinion that many parts of the southern portion of the Territory will be found far superior to it. The largest settlement is in the northern part of the valley, some 15 miles above the falls. About 60 families are settled there, the industrious of whom appear to be thriving. They are composed of American missionarics, trappers, and Canadians, who were formerly servants of the Hudson's Bay Company. All of them appeared to be doing well ; but I was on the whole disappointed, from the reports that had been made to me, not to lind the settlement in a state of greater forwardness, considering the advantages the missionaries have had.

In comparison with our own country, I would say that the labor necessary in this Territory to acquire wealth or subsistence is in the proportion of one to three; or, in other words, a man must work through the year three times as much in the United States, to gain the like competency. The care of stock, which occupies so much time with us, requires no attention three, and on the increase only a inan might find support.

The wheat of this valley yields 35 to 40 bushcls for one sown, or 20 to 35 bushels to the aere; its quality is superior to that grown in the United States, and its weight nearly four prounds to the bushel heavier. The above is the yield of new land; but it is believed it will greatly exceed this after the third erop, when the land has been broken up and well tilled.

After passing into the middle section, the climate undergoes a decided change; in place of the cool and moist atmosphere, one that is dry and arid is entered, and the crops suffer from drought.

The only wood or bush seen, is the worm wood, (artimesia,) and this only in places. All endivation has to be more or less carried on by irrigation.

The country bordering the Columbia, above the Dalles, to the north and south of the river, is the poorest in the Territory, and has no doubt led many to look upon the middle section as perfectly useless to man. Twenty or thirty miles on either side of the river are so; but beyond that a fine grazing country exists, and in very many places there are portions of it that might be advantage. ously farmed. On the banks of the Wallawalla, a smiall stream emptying into the Columbia, about 25 miles from the company's post, a missionary is established, who raises very fine wheat on the low bottoms, by using its waters for the purpose of ir-rigation. This is also the case at the mission station at Lapwai, on the Loos-koos-ke, where fine crops are raised; grains, vegetables and some fruits thrive remarkably well, In the northern part of this section, at Chimekaine, there is another missionary station. Near the Spokan, and at Colville, the country is well adapted for agriculture, and it is successfully carried on.

Colville supplies all the northern posts, and the missionaries in its vicinity are doing well. The northern part of this section will be able to supply the whole southern part with wood. At Colville the changes of temperature are great during the

24 hours, but are not injurious to the small grain. The cultivation of fruit has been successful.

FISHERIES.—It will be almost impossible to give an idea of the extensive fisherios in the rivers and on the coast. They all abound in salmon of the finest flavor, which run twice a year, beginning in May and October, and appear inexhanstibie; the whole population live upon them. The Columbia produces the largest, and probably affords the greatest numbers. Thece are some few of the branches of the Columbia that the spring fish do not enter, but they are plentifully supplied in the fall.

The great fishery of the Columbia is at t_{hc} Dalles; but all the rivers are well supplied. The last one on the northern branch of the Columbia is near Colville, at the Kettle falls; but salmon are found above this in the river and its tributaries.

In Frazer's river the salmon are said to be very numerous, but not large; they are unable to get above the falls some 80 miles from the sea.

In the rivers and sounds are found several kinds of salmon, salmon trout, sturgeon, cod, earp sole, founders, ray, perch, herring, lamprey cels, and a kind of smelt, called "shroe," in great abundance; also large quantities of shell fish, viz : crabs, clauns, oysters, muscles, &c., which are all used by the natives, and constitute the greater proportion of their food.

Whales in numbers are found along the coast, and are frequently captured by the Indians in and at the mouth of the straits of Juan de Fuca.

GANE.—Abundance of game exists, such as elk, deer, antelope, bears, wolves, foxes, muskrats, martins, beavers, a few grizzly bears and silleurs, which are eaten by the Canadians. In the middlo section, or that designated as the rolling prairie, no game is found. In the castern section the buffalo is met with. The fur-hearing animals are decreasing in numbers yearly, particularly south of the parallel of 48°; indeed it is very doubtful whether they are sufficiently numerous to repay the expense of hunting them.

The iIndson's Bay Company have almost the exelusive monopoly of this business. They have decreased, owing to being hunted without regard to season. This is not, however, the case to the north; there the company have been left to exereise their own role, and prevent the indiscriminate shaughter of either old or young, out of the proper season.

In the spring and fall, the rivers are literally covered with geese, ducks, and other water fowl.

In the eastern section, the buffilo abound, and are hunted by the Oregon Indians, as well as the Black Feet. Wolves are troublesome to the settlers, but they are not so numerous as formerly.— From the advantages this country possesses, it bids fair to have an extensive commore on advantageous terms with most ports of the Pacific. It is well calculated to produce the following, which, in a few years after its settlement, would become its staples, viz: furs, salted beef and pork, fish, grain, flour, wool, hides, tallow, lumber and perhaps coal. A ready market for all these is now to be found in the Pacific; and in return for them sugars, coffice, and other tropical productions, may be had at the Sandwich Islands—advantages that few new countries posses, viz: the facility of a

nav sect of their fere side clos rive any of 1 cific abu may the tute or n I be cou S they the tage time chea S belo whe The Sim qual Úmp Chil Oka dle; Fort a mi т palis the h to pr way and e Tł ncar dians &e., yearl Va all su are n At fort a the de now a Sound gener Bay (cessfu ly, Co about

well s

200

ms

me

beli

any

---grain.

le to rivers ion of egin. austi. The ly afe few spring pplied

e Dalie last bia is on are rics. e verv to got

lkinds p sole, , and a abun-, viz: are all greater

coast, ans in Fuca.

uch as iskrats, fileurs, ie mid. ig praiion the nals are south oubtful p repay

the ex-, have regard to the o exerseriniof the

iterally

r fowl. d, and as the he seterly .-sses, it on ad-Pacific. lowing. would d pork, ber and is now br them 18, may res that ty of a

Manufacturing power .- This country, it is believed, affords as many sites for water power as any other, and in many places within reach of navigable waters. The timber of the western section, to the south of 49°, is not so good as that of the north. This is imputed to the climate being milder and more changeable. A great difference is found between the north and south sides of the trees, the one being of a hard and close grain, while the other is open and spongy.

To the north of the parallel of 49°, on Frazer's river, an abundance of fine timber, for spars of any dimensions, is easily obtained.

There will always be a domand for the timber of this country at high prices throughout the Pacific. The oak is well adapted for ship timber, and abundance of ash, cedar, cypress, and arbor vitw, may be had for fuel, fencing, &c. ; and, although the southern part of the middle section is destitute of timber, it may be supplied from the castern or northern sections by water carriage.

Intercommunication would at first appear to be difficult between the different parts of the country, but I take a different view of it.

Stock of all kinds thrive exceedingly well, and they will in consequence always abound in the Territory. The soil affords every advan-tage for making good roads, and, in process of time, transportation must become comparatively cheap.

Settlements .- They consist principally of those belonging to the Hudson's Bay Company, and where the missionaries have establiseed themselves. They are as follows : In the western section, Fort Simpson, Fort McLaughlin, Fort Langley, Nisqually, Cowclitz, Fort George, Vancouver, and Umpqua ; Fort St. James, Barbine, Alexandria, Chilcothin, Kamloop's, (on Thompson's river ;) Okanagan, Colville, and Wallawalla, in the middle; and in the eastern, Kootanie and Fort Hall. Fort Boise has been abandoned, as has also Kaima, a missionary settlement on the Koos-kooske.

These are all small settlements, surrounded by palisades, with bastions at their corners, enclosing the houses and stores of the company, sufficient to protect them against the Indians, but in no way to be considered as forts. A few Indians reside near them, who are dependent for their food and employment on them.

These forts, being situated for the most part near the great fisheries, are frequented by the Indians, who bring their furs to trade for blankets, &c., at the same time they come to lay in their yearly supply of salmon.

Vancouver is the principal depot from which all supplies are furnished, and to which returns are made.

At Vancouver, the village is separated from the fort and nearer the river. In addition to its being the depot of the Hudson's Bay Company, there is now attached to it the largest farm of the Puget Sound Company, the stockholders of which are generally the officers and servants of the Hudson's Bay Company. They have now farms in successful operation at Vancouver, Cowclitz, Nisqually, Colville, Fort Langley, and the Fualitine plains. about 10 miles from Vancouver, all of which are well stocked, and supply the Russian post at Sit-

market, and one that in time must become of im-mense extent. They have introduced large herds and flocks into the Territory from California, and during our stay there several thousand head were imported. They are thus doing incal-culable good to the Territory, and rendering it more valuable for future settlers. At the same time, this exerts an influence in domesticating the Indians, not only by changing their habits, but food, and attaching them to a locality. The Indians of the Territory are not a wander-

ing race, as some have asserted, but change for food only, and each successive season will ngeerally find them in their old haunts, seeking it.

The settlements established by the missionaries are at the Willamette falls and valley, Nisqually and Clatsop, in the western section, and at the Dalles, Wallawalla, Lapwei, and Chimekaine, on the Spokan, in the middle,

Those of the middle section are succesding well; and although little progress has been made in the conversion of the Indians to christianity, yet they have done much good in reforming some of the vices and teaching some of the useful arts, particularly that of agriculture, and the construction of houses, which has had the effect in a measure to attach them to the soil. The men now rear and tend their cattle, plant their potatoes and corn, which latter they exchange for buffalo meat with those who hunt. The squaws attend to their household, and employ themselves in knitting and weaving, which they have been taught. They raise on their small patches corn, potatoes, melons, &c., irrigating the land for that purpose. There are many villages of Indians still existing, though greatly reduced in numbers from former estimates.

Population .- It is extremely difficult to ascertain, with accuracy, the amount of population in the Territory. The Indians change to their different abodes as the fishing seasons come round, which circunstance, if not attended to, would produce very erroneous results.

The following is believed to be very nearly the truth ; if any thing, it is overrated : Vancouver or Washington island 5.000 From the parallel of 50° to 54° north 2.000Penn's Cove, Whidby's island, main land 650 (Shatchet tribe)..... Hood's canal, (Suquamish and Toando tribe)..... 500At and about Okanegan..... 300 About Colville, Spokan, &c 450Willamette falls and valley..... 275Pillar rock, Oak point, and Columbia 300 river..... Port Discovery.....150 Fort 'Townsend.... 70 New Dungeness...200 420 Wallawalla, including the Nezperces, 1,100 Snakes, &c..... Killamouks, north of Umpqua..... 400 Cape Flattery and Queen Hythe to Point 1 250 Granville, (Classet tribe)..... Black Feet tribes that make incursions west of the Rocky Mountains 1,000 Birch bay..... 300 Frazer's river (Neamitch tribe) 500209 Chenooks Clatstops 220 At the Cascades 150

At the Dalles	250
Y'Akama river	100
De Chute river	125
Umpquas	400
Roger's river	500
Klamets	300
Shastys	500
Kallapugas	600
Nisonally	200
Chikelis and Puget's Sound	700
Cowelitz or Klakataeks	350
Port Orchard	150

19,199

The whole Territory may be estimated as containing 20,000. Of whites, Canadians and hultbreeds, there are between 700 and 800, of whom about 150 are Americans; the rest are settlers, and the officers and servants of the company.— The Indians are rapidly decreasing in all parts of the country; the causes are supposed to be their rude treatment of diseases, and the dissipated lives they lead.

The white American population, as far as I have been able to judge of them, are orderly, and generally industrious; although they are, with the exception of the missionaries, men who have led, for the most past, dissolute lives.

The absence of spirits, as long as it continues, will probably secure them from excesses. Very much to their credit, they have abandoned the use of spirithous liquors, by consent of the whole community.

I cannot but view this Territory as peculiarly liable to the viece of drunkenness. The ease with which the wants of man are obtained, the little labor required, and consequent opportunities for idleness, will render it so. The settlers of tho Willamette valley have, with a praiseworthy spirit, engaged to prevent the establishment of distilleries, and there are, as yet, no places where spirits can be bought (to my knowledge) in the Territory.

It is highly creditable to the Hudson's Bay Company, that on a vessel arriving on the coast with some spirits on board, in order to prevent its introduction, they have purchased the whole carge, while, at the same time, their storehouses were filled with run. They have, with praiseworthy zeal, interdicted its being an article of trade, being well satisfied that it is contrary to their interest, and demoralizing in its effects on all the tribes and people with whom they have to deal, rendering them difficult to manage, quarrelsome among themselves, and preventing their success in hunting. Endeavors have likewise been made, by the officers of the company, to induce the Russians, on their side, to adopt this example, and do away with it as an article of trade, but hith-erto without success.

It no doubt has been one of the causes effecting the decrease of the native tribes, as it was formerly almost the only article of trade. In the event of this Territory being taken pos-

In the event of this Territory being taken possession of, the necessity of crecumscribing the use and sale of spirits cannot be too strongly insisted upon by legal enactment, both to preserve order and avoid expense.

As far as the Indians have come under my notice, they are an inoffensive race, except those in the northern parts. The depredations committed on the whites may be traced to injuries received, or arise from superstitious motives.

MISSIONARIES.—Little has yet been effected by them in christianizing the natives. They are principully engaged in the cultivation of the nission farms, and in the care of their own stock, in order to obtain flocks and herds for themselves, nost of them having selected lands. As far as my personal observation went, in the part of the country where the missionaries reside, there are very few Indians to engage their attention; and they seemed more occupied with the settlement of the country alors.

When there, I made particular inquiries whether laws were necessary for their protection, and I feel fully satisfied that they require none at present, besides the moral code it is their duty to inculeate.

The Catholic portion of the settlement, who form a large majority, are kept under good control by their pricet, who is disposed to act in unison with the other missionaries in the proper punishment of all bad conduct.

I cannot close this report without doing justice to the officers of the Hudson Bay Company's service for their kind and gentlemanly treatment to us while in the Territory, and bearing testimony that, during all my intercourse, and in their dealings with others, they seemed to be guided by but one rule of conduct highly creditable to them, not only as business men, but gentlemen.

They afforded us every issistance that was in their power both in supplies and in means to accomplish our dutics; there are many persons in the country who hear testimony to the aid and kindness rendered them in their outset; and of their hospitality it is needless to speak, for it has become proverbial.

To conclude, few portions of the globe, in my opinion, are to be found so rich in soil, so diversified in surface, or so capable of being rendered the happy abode of an industrious and civilized community. For beauty of scenery and salubrity of elimate, it is not surpassed. It is peculiarly adapted for an agricultural and pastoral people, and no portion of the world beyond the tropics can be found that will yield so readily with moderate labor, to the scants of man. es effect.

aken posbing the ongly inpreserve

r my no. those in ommitted received,

flected by They are 'the misvn stock, emselves, As far as rt of the ion; and ettlement uits than

whethon, and I t present, neuleate. ent, who ood conet in unioper pun-

ng justice any's serdiment to estimony heir dealed by but them, not

t was in ns to accreans in aid and ; and of or it has

c, in my so diverrendered civilized nd saluis pecupastoral yond the *readily* n.





